
# BEDFORD, NEW HAMPSHIRE

# 1997ANNUAL REPORTS



Walk the Heritage Trail and enjoy the beauty of the Merrimack River Special Thanks to Resident, Roger Bourque for the photograph

#### **TOWN MEETING CALENDAR**

Budgetary Town Meeting - March 4, 1998 - 7:00 P.M. *Old Town Hall*Town and School District Elections - Tuesday, March 10, 1998 - McKelvie School

#### ANNUAL REPORT

#### for the

#### TOWN OF BEDFORD, NEW HAMPSHIRE

for the Year Ending December 31, 1997

TOWN ELECTED OFFICIALS APPOINTED OF		APPOINTED OFFICI	ALS
COUNCILORS		Assessor	Don Ingalls
Paul Goldberg, Chairman	1998	Assistant Treasurer	Janet Jesperson
Dick Como	1998	Building Inspector	Bill Hallock
Dave Danielson	2000	Environmental Coordina	ator Steve Crean
Edward Moran, Jr.	1999	Executive Assistant	Martha Gaudes
Jeanene Procopis	1998	Finance Director	Keith Hickey
Thomas Riley	2000	Fire Chief	Joseph Clow
Dick Stonner	1999	Library Director	Frances Wiggin
		Police Chief	David Bailey
TOWN CLERK/TAX COLLI	ECTOR	Planning Director	Karen White
Edith P. Schmidtchen	1999	Public Works Director	Ed Kelly
		Recreation Director	Brian Ross
MODERATOR	`	Town Manager	Artie Robersen
Eugene Van Loan, III	1998	Treasurer	Richard Larson
SUPERVISORS OF THE CHECKLIST		STATE ELECTED OFFICIALS	
Betty Folsom, Chairman	2000		
Beatrice Miller	1998	Governor Jeanne Shahee	en
Dorothy Witzel	2002	U. S. Senators Judd Gregg & Robert Smith	
		U.S. Reps. John Sunum	u; Charles Bass
TRUSTEES OF THE TRUST	FUNDS	Executive Councilor Jan	nes Normand
David Matta, Chair	1998	State Senator Sheila Rol	berge
Loyd Dollins,	2000		
Roy Stewart	1999	Representatives to the	General Court
		Virginia Burke	
LIBRARY TRUSTEES		Maurice Goulet	
William Wickham	1998	Evelyn Letendre	
Parsons Richmond	1999	Kathleen Flora	
Robert Brooks	2000	Peter Bergin	

#### TABLE OF CONTENTS

Town Elected Officials	Inside Front Cover
State Elected Officials	Inside Front Cover
Appointed Boards & Commissions	Inside Front Cover
Minutes of 1997 Budgetary Town Meeting	2.
1998 Warrant	8.
Schedule of Property Owned by the Town	11.
Planning Board	12.
Planning & Zoning Department	12.
Southern New Hampshire Planning Commission	13.
Zoning Board of Adjustment	13.
Historic District Commission	14.
Cemetery Trustees	14.
Parks & Recreation Commission & Department	15.
Capital Improvement Plan Summary 1998	16.
Town Council	17.
Town Manager	17.
Statement of Bonded Debt	17.
Public Works Department	18.
Transfer Station	18.
Wastewater	18.
Bedford Community Television	19.
Library	20.
Library Accounts Statistics & Information	21.
Finance & Personnel Department	21.
Conservation Commission	22.
Assessing Department	23.
Supervisors of the Checklist	23.
Results of 1997 Zoning Ballot	23.
1998 Proposed Budget - Digest of Major Char	
1998 Budget Summary	25.
1998 Proposed Budget	26.
Ten Year Landfill Closure Financial Plan	27.
Road Rehabilitation Program	28.
Road Budget Growth Charts	29.
Fire Department	30.
Forest Fire Warden	31.
Fire Department Statistics	31.
Police Department	32.
Police Department Activities	32.
Building/Health Department	33.
Building Valuation Report	33.
Tax Collector's Report	33.
Town Clerk/Tax Collector	34.
Tax Sales & Liens	35.
Trust Funds	36.
Births	40.
Marriages	43.
Deaths	45.
Audit Report - 1996	50.
Treasurer's Report	52.
Population and Tax Rate	Inside Back Cover
Appointed Boards and Commissions	Inside Back Cover
Office Hours	Outside Back Cover
Phone Numbers	Outside Back Cover

#### TOWN OF BEDFORD

#### **BUDGETARY TOWN MEETING**

#### MARCH 4, 1997 - MCKELVIE SCHOOL

The annual Budgetary Town Meeting was held on Tuesday, March 4, 1997 at the McKelvie School. Moderator Eugene Van Loan opened the meeting at 7 PM and led in the Pledge of Allegiance. Moderator Van Loan introduced those seated on the stage including Councilors William Bradlee, Richard Como, David Danielson, Paul Goldberg, Edward Moran, Thomas Riley and Richard Stonner. Also, Artherline Robersen, Town Manager; Edith Schmidtchen, Town Clerk/Tax Collector; Keith Hickey, Finance Director; and Martha Gaudes, Town Council Clerk.

Earl Isham, Commander of VFW Post 8401 gave commendations to two firefighters and one patrolman. Those honored were Patrolman Tom Maille and Lt. Firefighter Keith Folsom and Lt. Firefighter Glenn Wiggin.

There were approximately 80 people in the audience. Moderator Van Loan reviewed the rules of procedure for the meeting. He indicated that Article 3 will be voted on by secret ballot, and the polls will remain open for 1 hour.

ARTICLE 3: To see if the Town will vote to raise and appropriate a sum not to exceed \$1.5 million plus interest for the purpose of costs related to the final closure of the Chubbuck Road Landfill. Such sum to be partially funded by capital reserves and a State grant, and to authorize the Town

Council to enter into financing under the State of New Hampshire revolving loan fund, and to take such other action as may be necessary to effect the financing as shall be in the best interests of the Town of Bedford, and pass any vote relating thereto.

Mr. Goldberg moved the article; motion seconded.

Mr. Goldberg gave an overview of the landfill closure. He stated the Chubbuck Road Landfill was developed in 1970 to accept domestic solid waste. During 25 vears of operation, over 200,000 tons of solid waste has been landfilled at the site. Over its 25 years of operation, the Town has taken many steps to protect the quality of the ground water in the area of the Landfill. In 1984 the Bedford Conservation Commission and Normandeau Associates installed ground water testing wells around the landfill. In TWM Northeast prepared hydrological investigation of the site. From 1986 to the present, the Town has had a program of testing ground water wells around the Landfill. In May of 1995 the Town opened the new Transfer Station and stopped accepting solid waste at the Landfill. Over the last 8 years the Town has been working with the State of NH, Dept. of Environmental Services and private consultants to develop a plan to permanently The final cap involves cap the Landfill. placing a plastic liner much like a swimming pool liner over the 10 acre site. The main function of the cap is to prevent rain water

from flowing through the solid waste and contaminating the ground water. Over the last 20 years there has been a lot of development around the Landfill, and protection of ground water has always been the Town's priority. If the State approves the Town's plan, construction could begin in 1997. The cost is estimated at \$1,600,000 and will be paid by a combination of state grants, state loans, and money set aside by the Town over the last several years.

Ed Comiskey, 12 Three Corners Road, said the total cost is listed on page 26 as \$1.85 million, the article is for \$1.5 million, and Mr. Goldberg just read \$1.6 million. He asked how is the additional \$350,000 going to be funded. He also notes that retiring the debt is to be raised by taxes. He asked if any consideration was made to moving more of that to the front. Mr. Goldberg said we have already paid for the engineering reports, but we can include them in the amount to the State so that we can get 20% of that money back That is the reason for the difference. Those other funds were authorized at previous town meetings. As far as the taxes, with our Capital Improvement Plan it is set up to have the least amount of impact on the tax rate as we can foresee over the next 10 years. It also gives us the ability that if other grants become available we can get that help and reduce the tax burden.

Ted Bara, Sebbins Pond, asked if anything is going over that sheet to protect it. Mr. Goldberg said there will be a green field with grass and flowers. That is included in that money.

Sue Holstein, 33 Ministerial Branch, asked what is the percentage of various funds. Mr. Goldberg said 20% from the State. We have in capital reserve \$440,000. The rest we pay with the interest. By getting in the state revolving loan program we save bond counsel fees and get very low interest rates.

Gary Hoffman, 64 Cider Mill Road, asked if this is an unfunded federal mandate. Mr. Goldberg said the EPA mandate came out 15 years ago.

There being no further comment, Moderator Van Loan closed debate and opened the polls at 7:30 PM and announced they would stay open until 8:30 PM.

ARTICLE 4: To see if the Town will vote to raise and appropriate such sums of money as may be necessary to defray Town charges for the ensuing year.

Town General Fund	\$8,269,463.00
Police Contract Work	200,000.00
Summer Day Camp	58,376.00
Sewer Fund	644,526.00
Total Appropriations	\$9,172,365.00

Mr. Goldberg moved Article 4 at \$9,172,365.00; motion seconded by Mr. Stonner. Moderator Van Loan announced that the \$1.5 million in Article 3 is not included in this \$9,172,365.00.

Moderator Van Loan read each line item.

Town Council \$73,079.00

Eleanor Freedman, Kalmia Way, asked the difference between the Town Manager's proposed budget and Town Council's budget. Mr. Goldberg said if you look on the revenue side you will see an increase in revenue of \$50,000 under Town Council. The reason it is put there is the Town has some land they are going to put on the market and feel it will bring \$50,000. In order to utilize that money, it has to be on the appropriation side.

Mike Scanlon, 15 Caron Road, asked what is the difference in expenses over last year. Mr. Goldberg said this is to account for the \$50,000 that we receive from the sale of land, and we have to appropriate it. Mr. Scanlon asked where the money is going. Mrs. Robersen said there are a couple of pieces of land the Town is looking to buy for recreation/conservation. The revenue will either come from the Capital Reserve or by selling the piece of land.

Town Manager's Office	\$170,142.00
Elections & Registration	\$16,233.00
Town Clerk/Tax Collector's	\$127,238.00
Finance & Personnel Dept.	\$321,955.00

Margaret Comiskey, 40 Maple Drive said there seems to be a considerable increase in this line. Mr. Danielson said the first increase is in regular wages. There is a 30% increase in regular wages. What has happened is we have 2 part-time people which are to become full time which makes for an increase in the full-year's wage as well as an increase in benefits. Another place you will see an 88% increase in data processing. For half a year we had a data processing person who will now be on board

for a full year. The largest increase is in machinery and equipment which is 400% from last year. Three years ago we said we had a 3-year plan on information technology. This year is the third year, and we are buying the remainder of the software and hardware which completes the overall program. Mrs. Comiskey asked for dollars instead of percentages. Mr. Danielson said purchasing \$46,000 \$900,000. from to went expenditures from \$47,000 to \$112,000, and data processing person from \$4,000 to \$7,500. The increase in wages went from \$62,000 to \$109,000. Maintenance of the equipment went from \$15,000 to \$25,000.

Assessing	\$54,470.00
Legal Expense	\$35,000.00
Planning Board	6,740.00
Zoning Board	1,863.00
Historic District Commission	675.00
Planning Department	161,357.00

Mr. Scanlon asked what the increase is. Mr. Moran said that is largely the Capital Reserve Fund for Back River Road of \$57,000.

Town Hall	\$10,860.00
Building Maintenance	\$163,776.00
<u> </u>	
Public Safety Complex	\$273,930.00
Cemeteries	\$44,575.00
Insurance	\$135,000.00
NH Municipal Association	\$8,040.00

Virginia Burke, 46 Meadowcrest Drive, asked what is the increase. Mr. Stonner said the increase is dues. There are 2 reasons for it. One is they needed to update the computer system. The other reason is a one-time increase that will become an annual increase for a 5-year program of having one

dedicated staff member to work on utility projects.

South. NH Planning Comm.	\$ 8,800.00
Manchester Transit	\$38,400.00
Town Publications	\$10,000.00
Compensation Adjustments	\$95,000.00

Dan Murphy asked the increase. Mr. Goldberg said the Town operates under the merit pay system. This gives the ability to compensate people based on merit. All the increases for every department comes out of this item. After those raises have been made during the year, that amount is taken out and put into the regular salary account for each department. Mr. Murphy asked about the \$10,000. Mr. Goldberg said that is the increase from what we started with last year. Sue Holstein asked as you spend it on salary increases do you take it out, and is that what the minus \$53,000 is. Mr. Goldberg said this is not a year end figure. It is as of October 31. Mrs. Robersen said we do not transfer the money out of the adjustment account every time someone gets a raise. We do it every 2-3 months as they accumulate. Mrs. Holstein asked if we did give employees the amount we expected to. Mrs. Robersen said yes. Mr. Murphy asked if we budget \$95,000 this year, and it is up \$10,000 from last year, is it safe to assume we are going to have an \$85,000 merit Mrs. Robersen said in 1996 we increase. gave out \$85,000 in merit increases.

Unallocated Reserve	\$	85,000.00
Police - Administration	\$	259,318.00
Police - Communications	\$	254,658.00
Police Patrol	\$1	,005,351.00

Edward Comiskey asked about the increases in the Police Department. Mr. Stonner said we had some part-time people through last year who are full time now, and we now have the canine officer with the dog. About 30% of the increases are in workmen's compensation and health insurance increases.

Police - Detectives	\$193,699.00
Police - Animal Control	\$ 15,288.00
Fire - Administration	\$113,278.00
Fire	\$853,087.00
Fire - Hilltop	\$ 57,343.00
Building Inspection	\$ 74,721.00
Emergency Management	\$ 21,500.00
Fire Hydrant Rental	\$ 45,000.00
Public Works	
Administration	\$118,485.00
Road Resurfacing	\$614,922.00

Eleanor Freedman asked if the board could assure her they have done the arithmetic. She said she used to live on the worst road in town but now everyone else has caught up She said one way to handle this is to spread it out over 20 years, and assuming the inflation stays at about 3%, that means at the end of that period of time it is going to cost us 60% more. She hopes the Council will compare that with the possibility of bonding this as a capital improvement. She said our infrastructure is in desperate condition. Mr. Stonner said in the past 5 years the road budget has gone from \$225,000 to over \$600,000. It is being addressed in a variety of ways. All the roads have been categorized from 1 to 5. There are several major roads that would require a great deal of money for major surgery. The Town has developed a very aggressive high quality, high standard road program taking

all the roads that have not deteriorated and bring them up to a condition where they will not deteriorate for a long time. Another phase is taking the ones that are in bad shape each season to repair. Then taking the major arteries and starting those into the The Council debated last year a program. \$20 million bond. By the time that is paid off we would be starting all over again. The Town Highway Dept. used to physically go out and build/rebuild roads, leaving little time for maintenance. Today we are able to put these out to bid and let the big contractors do that while the local crews maintain the roads which helps keep them Through this program going a lot longer. and by increasing it every year, we are able to get better roads over the long haul, and hopefully some day we will get caught up. Mr. Stonner said we are getting a lot more for our dollar than we were 5 years ago. This has been a major topic of discussion for the past few years. Every year the Council goes on a bus tour of the Town and reviews the roads. Mrs. Freedman said it is not clear. It is still a 20-year program and you will never come to an end. Mr. Stonner said it is never going to end. Mrs. Freedman asked if the Council has satisfactorily compared the cost of what you are doing versus floating a Mr. Stonner said we did that last vear, and it is more economical and beneficial to the Town not to do a bond.

Mr. Riley said we have 5 classes of roads. By the end of this year we will have all the class 1, II and III roads completed. By then we will be up to 10% of the additional roads that need work. That brings us down to a 10-year plan. If we keep after it and keep

increasing it the way we have, it will be down below 10 years. Gary Hoffman asked who pays for the maintenance of New Boston Road. Mr. Stonner said that is a state road.

#### Public Works - Highway

Dave Gilbert asked why this is \$160,000 lower than last year. Mr. Riley said this is additional roads for sand, salt and maintenance. Mr. Goldberg said the biggest difference is vehicles. We are buying less vehicles this year.

Public Works				
Winter Maint.	\$326,880.00			
Traffic Control	\$ 67,500.00			
Solid Wast	\$474,530.00			
Landfill	0			
General Assistance	\$ 60,000.00			
Social Service Agencies	\$ 8,976.00			
Recreation				
Administration	\$ 54,614.00			
Programs	\$ 41,641.00			
Pool	\$ 76,694.00			
Fields	\$153,860.00			
Community Television	\$ 46,993.00			
Library	\$658,028.00			
Town Events	\$ 11,000.00			
Conservation Commission	\$ 2,320.00			
Economic Dev. Corp	1,000.00			
Interest, Short Term Notes	00			
Police Special Details	\$200,000.00			
Recreation- Day Camp	58,376.00			
Public Works - Sewer	\$644,526.00			

There being no further discussion on the budget, the vote on the budget passed unanimously at \$9,172,365.

Eugene Van Loan, Jr., Wallace Road, asked what the tower is at the Safety Complex. Mr. Goldberg said a few years ago the government auctioned off the radio airwaves. Part of the deal of auctioning off the airwaves was the federal government received \$20 million dollars that guaranteed companies who bid on these the right to put the antennas in various locations. Spectrum chose Route 101 for this new digital cellular telephone service. They came before the Town to place the antennas. One is being built at the Safety Complex where they are leasing space from the Town and allowing our communication antenna on top. Mr. Stonner said these are only temporary because in 10-15 years when satellite systems become more profitable, they will be removed.

Mr. Riley said Bedford Community TV will show this on March 9, 10 and 11.

Mr. Scanlon asked what roads are on tap for this year. Mr. Stonner said the main one is the reconstruction of Liberty Hill Road. Mrs. Robersen read a preliminary list and indicated how much of this will get done depends on what the bids come in at. They include: Hersey Street, Hull Road, Kennedy Drive, Oak Drive, Orchard Hill Circle, Oriole Drive, Seabee Street, Beaudoin Street, Carriage Lane, Chickadee Court, Mack Street, Maiden Lane, Nathan Cutler Drive, Park Drive, Presidential Road, Roosevelt Drive, Savoie Street, Tiffany Lane and Winchester

Lane.Moderator Van Loan announced that the polls were closed at 8:30 PM.

Virginia Burke asked which social service agencies the Town is donating to. Mrs. Robersen said St. Joseph's Hospital, Visiting Nurse Association and Moore Center. She said this is for services received, it is not a donation.

Moderator Van Loan announced the results of the voting on Article 3 as 75 yes and 3 no.

A motion was made, seconded and passed to adjourn at 8:32 PM.



Bedford's National Champion Big Tree; the largest apple tree in the U.S. is located on the Heritage Trail just south of Moore's Crossing Road

#### TOWN OF BEDFORD 1998 WARRANT

To the inhabitants of the Town of Bedford in the County of Hillsborough in the State of New Hampshire qualified to vote in Town Affairs:

You are hereby notified to meet at McKelvie School on Tuesday, March 10, 1998 at 7 o'clock in the forenoon to act on the following articles numbers 1, 2, and 3. Polls are to close no later than 7:00 P.M. Action on the Town Budget Article 4 and 5 will be held on Wednesday, March 4, 1998 at 7:00 P.M. at the Town Hall.

Article 1. To elect necessary Town Officers for the ensuing two, three, and six years.

Article 2. To see how the Town will vote on the following zoning amendments.

ZONING AMENDMENTS PROPOSED BY PLANNING BOARD:

AMENDMENT NO. 1 Are you in favor of the adoption of Amendment No. 1 as proposed by the Planning Board for the Bedford Zoning Ordinance as follows: To amend Article 45-3 ESTABLISHMENT OF DISTRICTS. Section 45-3-2 Location of Districts, as follows: To amend the Official Zone Map of the Town of Bedford, NH by expanding the Highway Commercial district on Route 101, identified as Map 20 Lot 8 (Mobil gas station) to enlarge the Highway Commercial district on Route 101, identified as Map 20 Lot 8 and owned by Mobil Oil Corp., by widening the boundary line approximately 35 feet to the northeast onto Map 20 Lot 62 and approximately 100 feet to the northwest onto Map 20 Lot 9 for a total expansion of approximately 22,000 square feet.

[This amendment is intended to expand the Highway Commercial zone located at the Mobil gas station on Route 101 across from Pinecrest Drive so that Mobil Oil can demolish the existing gas station and construct a new station in order to enhance safety— in harmony with the architecture of the Historic District — with deeper building and pump island setbacks from Route 101.]

AMENDMENT NO. 2 Are you in favor of adoption of Amendment No. 2 as proposed by the Planning Board for the Bedford Zoning Ordinance as follows: To amend Article 45-4, USE AND DIMENSIONAL REGULATIONS, Section 45-4-4 (a) Non-Conforming Lots, by inserting the words in bold print as follows: (2). If two or more lots of record are contiguous and in single ownership on or after the effective date of this Ordinance (March 13, 1991) and if any of said lots are vacant and do not comply with the dimensional requirements of frontage and area, then those lots shall be considered to be an undivided parcel for the purposes of this Ordinance.

[This amendment is intended to clarify that adjacent undersized lots purchased on March 13, 1991 and also after March 13, 1991 are regulated as a single parcel for zoning purposes.]

AMENDMENT NO. 3 Are you in favor of adoption of Amendment No. 3 as proposed by the Planning Board for the Bedford Zoning Ordinance as follows: To amend Article 45-9 US ROUTE 3 CORRIDOR PERFORMANCE ZONING DISTRICT, Section 45-9-6 Permitted Uses, (s) Gasoline Service Stations, Footnote (2) by adding the words in bold print as follows: Gasoline

service stations and their accessory uses may be permitted in the PZ zone only by the granting of a Conditional Use Permit by the Planning Board. Applications for a Conditional Use Permit shall address the following: purpose of the Route 3 Performance Zoning District, dimensional standards, highway improvements, sewer water connections. setbacks. landscaping, signage, parking, screening pumps, refuse and lighting, safeguards, nuisance environmental market data to support the odors. proposed location, access to a signalized intersection, existing and future traffic analysis, identification of existing stations within a 5-mile radius, and provisions for the Conditional Use termination of Permit if the station is abandoned.

[This amendment is intended to remove the 2-mile separation requirement for gas stations only in the Route 3 PZ zone and instead to regulate the location of gas stations along this highway through a special set of criteria. The minimum 2-mile separation will still be imposed on gas stations in Highway Commercial zones throughout the remainder of Bedford.]

AMENDMENT NO. 4 Are you in favor of adoption of Amendment No. 4 as proposed by the Planning Board for the Bedford Zoning Ordinance as follows: To amend Article 45-13, ADMINISTRATION AND ENFORCEMENT, Section 45-13-4 (b) Prosecution of Violations, by inserting the following words in bold print: (1) Any violation of this Ordinance... shall be subject to a civil penalty not to exceed two hundred seventy-five dollars (\$275.00) for each day that such violation is found to continue....

[This amendment is intended to reflect the revised State Statute RSA 676:17 which increases the amount for civil penalties that can be levied, from \$100.00 per day to \$275.00 per day.]

AMENDMENT NO. 5 Are you in favor of adoption of Amendment No. 5 as proposed by the Planning Board for the Bedford Zoning Ordinance as follows: To amend Article 45-14, ZONING BOARD OF ADJUSTMENT, Section 45-14-4 Powers and Duties, as follows: Insert a new subsection (e) Authorize upon appeal in specific cases equitable waivers of dimensional requirements as provided for in RSA 674:33-a.

[This amendment is intended to reflect a new State Statute which gives the Zoning Board of Adjustment the power to grant waivers of dimensional requirements or physical layouts when it is discovered that there is a violation that was not intentionally caused by the owner of the property. This State Statute is adopted by reference.]

AMENDMENT NO. 6 Are you in favor of adoption of Amendment No. 6 as proposed by the Planning Board for the Bedford Zoning Ordinance as follows: To amend APPENDIX 45-A, TABLE OF USES, Footnote (12) by inserting the following words shown in bold print: A gasoline service station is not permitted to be located within two (2) miles of an existing station in the Highway Commercial zones. In the PZ zone, gas stations are permitted only by a Conditional Use Permit granted by the Planning Board.

[This amendment is intended to distinguish between the existing two mile separation for gas stations in the Highway Commercial zone and the proposal for a new set of criteria for siting gas stations in the Route 3 Corridor Performance Zone

# ZONING AMENDMENTS PROPOSED BY CITIZEN PETITION:

AMENDMENT NO. 7 We the undersigned Bedford, NH residents do hereby petition and request to the town to vote to rezone the following parcels of land on Route 114 and White Ave. from the current Service Industrial zone to Highway Commercial use. Said parcels are identified as: Tax Map #1 Lot #30 and Tax Map #1 Lot #31 along the Northerly side of White More particularly described as follows: Tract #1 on the Northern side of White Ave. and Easterly side of Route 114. Parcels are bounded by Route 114 to the East, Lot 1-29 New England Power Co. to the North. White Ave./Goffstown Truck Center School Bus Garage to the South, & Bowman Brook/Power lines to the East. A total of approximately 3.7 Acres. The owner of record is Goffstown Truck Center, Inc., East Union Street, Goffstown, NH '03045.

# THE PLANNING BOARD APPROVES ADOPTION OF THIS AMENDMENT.

# Article 3. CHARTER CHANGE PROPOSED BY THE TOWN COUNCIL

To amend the Town Charter, Section 1-4-8 Departments, (a) establishment: To remove "Town Clerk" from the following effective with the election of March 1999. "The following departments are hereby established, the head of which shall be appointed by the Town Manager pursuant to section 1-4-6: Police, Fire, Public Works, and Town Clerk-Tax Collector."

Article 4. To see if the Town will vote to raise and appropriate \$500,000 in addition to

the \$1.5 million already appropriated by affirmative vote by article 3 of the 1997 warrant for the purpose of costs related to the final closure of the Chubbuck Road Landfill and to authorize the Town Council to enter into financing under the State of New Hampshire revolving loan fund, and to take such other action as may be necessary to effect the financing as shall be in the best interest of the Town of Bedford, and pass any vote relating thereto.

Article 5. To see if the Town will vote to raise and appropriate such sums of money as may be necessary to defray Town charges for the ensuing year.

Town General Fund	\$8,857,415
Police Contract Work	300,000
Summer Day Camp Fund	71,026
BCTV Fund	45,000
Landfill Closure	500,000
Sewer Fund	870,552
Center Park Fund	350,000

Total Appropriation \$10,993,993

This warrant was approved by the Bedford Town Council on the February 11, 1998.

Given under our hands and seal this 11th day of February, 1998.

Paul Goldberg, Chairman

Richard Como Jeanene Procopis
David Danielson Thomas Riley
Edward Moran, Jr. Richard Stonner

Richard Como, Vice Chairman

Goldberg, Chairman

#### PROPERTY OWNED BY THE TOWN OF BEDFORD

	<u>PROPEI</u>	RTY OWNED BY THE TOW	VN OF BEDFO	RD	
Map #	Location	Value	Size		Restrictions
6-36-001	New Boston Road	835,200	193.8	Acres	Pulpit Rock
8-04-000	Chubbuck Road	1,007,200	123.8	Acres	Landfill
8-16-121	9 Chubbuck Road	763,100	76.9	Acres	Garage/Legacy Park
10-08-000	Hazen Road	8,300	11.1	Acres	Under Power Lines
12-51-000	Route 101	1,300	14,810	s.f.	Road Ramp
13-05-030	Pilgrim Drive	64,100	5.1	Acres	Open Space
13-37-005	Constitution Drive	1,341,900	2.3	Acres	Safety Complex
13-37-019	Constitution Drive	128,5001	2.6	Acres	Open Space
13-56-000	101 & Meetinghouse	25,600	27,878	s.f.	Road Widening
13-67-000	Meetinghouse Road	1,083,900	3.0	Acres	Town Hall, Fire Dept
14-26-000	Church Road	116,300	15.5	Acres	Cemetery
15-01-000	Wallace Road	206,800	30.2	Acres	Landfill
16-18-000	Joppa Hill & King	5,600	22,000	s.f.	Road widening
16-21-000	Joppa Hill Road	31,000	1.15	Acres	Cemetery
16-38-085	Golden Drive	63,300	1.3	Acres	Future Fire Needs
20-01-000	Meetinghouse Road	1,257,400	4.7	Acres	Library & Guild
20-02-001 20-07-000	Meetinghouse Road	1,200	.2	Acre	Next to Library Town Center Park
20-09-000	Rt. 101 & Bell Hill Road 135 Route 101	106,700 141,400	4.5 1.6	Acres Acres	Town Center Park
20-11-000	Nashua Road	380,100	29.6	Acres	Riley Field
20-23-000	Nashua Road Nashua Road	570,000	6.2	Acres	Little League
20-46-000	18 N. Amherst Road	172,700	1.2	Acres	Marconi Museum
20-74-062	Rockwood Court	36,500	25,700	s.f.	Cul-de-sac
20-74-002	N. Amherst Road	130,700	14.0	Acres	Scouts & Open Space
20-95-000	24 N. Amherst Road	712,700	5.3	Acres	Town Offices
21-09-06A	Patten Road	600	13,503	s.f.	10wii Offices
21-09-12B	Matthew Patten Dr.	14,300	1.8	Acres	
21-62-000	Route 101	39,700	1.2	Acres	Town Center Park
23-03-001	South River Road	96,900	37,026	s.f.	Pump Station
24-09-001	South River Road	172,200	7.0	Acres	Eagle Roost
24-09-002	South River Road	154,900	2.3	Acres	Eagle Roost
24-09-003	South River Road	79,200	1.2	Acres	Eagle Roost
24-17-000	Moores Crossing	35,100	9.6	Acres	Heritage Trail
25-20-000	Back River Road	12,300	37,254	s.f.	1101111111
25-66-000	Back River Road	5,600	1.5	Acres	Old Cemetery
25-77-000	Back River Road	78,500	6.1	Acres	Partially Power Lines
25-92-011	Forest Drive	45,200	2.2	Acres	Open Space or Recreation
26-06-057	Old Sawmill Road	19,600	1.0	Acres	Town Benefit
26-14-010 .	Appleleaf Dr.	23,500	1.0	Acres	
26-14-019	Appleleaf Dr.	25,000	1.7	Acres	
26-14-025	Appleleaf Drive	23,500	1.0	Acres	
28-31-000	Hardy Road	112,500	15.0	Acres	Conservation
28-43-000	Route 101	29,500	8.2	Acres	Conservation Ash Bog
29-23-000	Perry Road		10020	s.f.	Align Road
29-17-000	N. Amherst Road	70,800	3.6	Acres	Practice Field
30-08-014	Beech Street	57,000	7.6	Acres	Waterfowl Sanctuary
30-15-014	Bracken Circle	91,600	3.6	Acres	Conservation
30-18-000	Route 101 & Stowell	200	4,356	s.f.	Widen Intersection
31-44-000	Route 101	3,500	20,473	s.f.	Widen 101
31-44-030	Dearborn Lane	44,400	74.0	Acres	Conservation Ash Bog
33-09-082	Liberty Hill Road	70,000	3.9	Acres	Conservation
33-09-083	Meadowcrest Dr.	73,300	4.9	Acres	Conservation
33-17-017	Liberty Hill Road	67,700	3.9	Acres	Recreation/Conservation
34-13-000	Everett Highway	50,700	14.7	Acres	
34-30-000	Back River Road	35,800	2.0	Acres	
34-67-000	Off Back River Road	80,800	7.0	Acres	XX
35-15-000	South River Road	11,300	3.0	Acres	Waterfront
36-17-000	South River Road	16,100	4.3	Acres	Waterfront
38-09-000	Liberty Hill Road	118,100	31.5	Acres	
39-13-000	Wallace Road	39,600 25,500	1.3	Acres	
39-37-000 40-03-036	Jenkins Road McOyada Brook Pd	25,500 15,200	6.8	Acres	
40-03-036 43-31-000	McQuade Brook Rd. Dery Street	22,800	4.1 29,621	Acres s.f.	
46-16-000	Eastman Avenue	60,800	5,000	s.f.	
40-10-000	Lasulian Avellue	00,000	2,000	5.1.	

#### PLANNING BOARD

Paul Drahnak, Chairman

The development boom continued through 1997, with more than 90% of the new projects proposed in the Route 3 Corridor. For the first time ever, proposals for attached townhouses and apartment units replaced the historical demand for single-family house lots, with 164 townhouses and 240 apartments, and only 26 new single-family lots. Phenomenal commercial and industrial growth continued, averaging 200,000 square feet for the fourth year in a row.

#### Final approval was granted for:

- 11 Subdivision Plans 26 new residential lots - 8 new industrial lots
- 8 Lot Line Adjustment Plans
- 9 Site Plans 190,065 sq. ft. new commercial/ industrial buildings or additions
- 1 Site Plan 240 rental apartments
- 2 Site Plans 164 townhouses
- 8 Site Plans 19,039 sq. ft. change-of-use commercial/industrial buildings
- 11 Home Occupation Permits
- 1 Communications Tower
- 30 Misc. Plans signage for Bedford Mall, church fellowship hall, cemetery expansion, etc.

#### Major developments reviewed included:

Commons Development - Comprehensive plan for 132 townhouses, 100 apts., 3 retail sites Walker's Falls - 240 apartments Rose Hill - 84 townhouses EPE Corporation - 123,000 sq. ft. manufacturing Rising Stars Sports Complex - 27,000 sq. ft. addition

Your Planning Board is dedicated to the promotion of quality development which will have lasting value, both economically and aesthetically, for all of the property owners and residents in Town. Towards this end, we have been honored to serve the Town.

#### PLANNING DEPARTMENT

Director: Karen White, AICP

The economic health of Bedford continued to be vibrant in 1997, with almost 200,000 square feet of new commercial and industrial space choosing to locate in the Route 3 Corridor. For the first time, applications for townhouses and apartments dominated the residential reviews, with only 26 new single-family house lots applying for subdivision approval. Detailed fiscal impact analysis and architectural review of these townhouses and apartments indicate that they will provide a positive tax base for the Town, as well as offering housing opportunities for the employees of our new businesses.

#### **Zoning Administration**

backlog of zoning violation investigations was eased by the addition of a new Administrative Assistant, Nancy Larson. Now the Planning Department has two staff members available perform to site inspections investigate and zoning complaints.

#### **Highway Improvements**

There are three new NH Department of Transportation proposals for highway improvements in Bedford: a new ramp from Route 101 onto Kilton Road; widening of Route 3 from the Bedford Mall and a new signal at Back River Road; and the Airport Access Highway, which is a new interchange and bridge across the Merrimack River and into the Manchester Airport.

# SOUTHERN NH PLANNING COMM. Moni Sharma, Director

The Commission has a range of services available to help members deal with a variety of issues. Technical assistance is provided by a staff whose expertise is supplemented by consultants selected for specialized skills. The staff carries out significance programs ofarea-wide mandated under State and Federal laws or regulations, as well as local or site-specific projects exclusive to your community.

Technical assistance is provided in a professional manner at the request of your Planning Director, Town Manager, and the Town Council. The Commission conducts planning studies and carries out projects of common interest and benefit to all members, keeps officials apprised of planning and land use regulations, and offers training for Board members.

Services performed for Bedford during 1997 include: 1) Co-sponsored Municipal Law series; 2) Conducted counts at several locations; traffic Prepared the Regional Transportation Plan, and the draft Transportation Improvement Program including Bedford intersection 4) The "Suggested Schedule" for projects: the March 1998 Annual Town Meeting; 5) Provided a video entitled "Community Growth Management"; 6) Is preparing a traffic plan for the US Route 3 corridor; and an open space overlay of the Town maps. representatives Bedford's to the Eugene Van Loan, Jr., Commission are: P. Moran, Jr. and David J. Danielson (Executive Committee Member).

#### BOARD OF ADJUSTMENT Sandra LaMontagne, Chairman

In 1997, the Zoning Board of Adjustment heard 44 applications for variances, special exceptions, and administrative appeals. Twelve commercial and 21 residential requests were approved. Three commercial and 8 residential requests were denied.

The Zoning Administrator handles inquiries from the public regarding zoning questions, and advises citizens on the Board's application procedure. The Board hears evidence for and against a variance, appeals from administrative decisions, and approvals of special exceptions. After hearing the evidence, the Board discusses the requests and votes in public session. Zoning Administrator, Karen White, attends our meetings and, provides information to Board members on the applications.

When an applicant makes a presentation before the Board for a variance, the following five criteria must be addressed:

- No diminution in value of surrounding properties would be suffered.
- Granting the variance would be of benefit to the public.
- Denial of the variance would result in unnecessary hardship to the owner seeking it.
- 4. By granting it, substantial justice would be done.
- 5. Use must not be contrary to the spirit of the ordinance.

Applicants not present at a meeting who wish to have someone speak for them must give written authorization for the representative.

#### **HISTORIC DISTRICT COMMISSION**

D. Laurence Gott, Chairman

In 1997 the HDC conducted 20 hearings. There were 9 commercial, 8 residential and 3 town related. All applications were approved.

One change at the HDC was the retirement of Madonna Repeta after 6 years as a member. While we miss Madonna's contributions, we were pleased with the addition of Ray Minichiello of the Marconi Museum.

At the end of the year, the HDC has begun work on two projects that we hope will have a lasting and positive impression on the Town. The first will be the installation of new street signs within the district. second project involves something called Landmarking which are properties not within the Historic District, but may be added to the district. These properties are of historic, aesthetic interest, or represent one or more eras in the Town's history. This can be done only with the consent of homeowner and must be included in the Zoning Ordinance as voted on by the Town. If anyone is interested in landmarking, please notify the HDC at the Town Office Building.

#### **CEMETERY TRUSTEES**

Chairman: Robert Sundeen Ralph Wiggin & Doris Peck Spurway

Work on the cemetery expansion continued this year with the land being cleared of trees, stumpage removed, and the ground leveled. The next phase will be to erect suitable fencing across the back boundary line and along both sides of the area. Then the driveways within the new section will be laid out to access the area and make it contiguous with the present cemetery driveways. After loaming, seeding and plantings are satisfactorily completed, the final phase will be to lay out the gravesites and record the information. When the spring weather arrives, the Trustees invite you to look at the progress made to date for a better visualization of this expansion.

Thirteen cemetery plots sold this year, six four-place, five two place and two one place. Two deeds were issued where the originals were lost. Total burials included 10 full burials and nine cremations. There are four cemeteries in Bedford cared for by a superintendent under the direction of the Cemetery Trustees. Any inquiries or questions should be directed to a Trustee.



The Legacy family at the November 8, 1997 park dedication <u>PARKS & RECREATION DEPARTMENT</u> <u>& COMMISSION</u> Scot Pollock, Chair Brian Ross, Recreation Director

The Parks and Recreation Department's major event was our dedication of the Earl G. Legacy Park on November 8<sup>th</sup>. Following remarks of Paul Goldberg, Dick Como, and Chris Legacy, the plaque dedicating the Park with Earl's bronze profile was unveiled. The ceremony was attended by over 125 friends, family and town guests. The facilities at the Park will include a softball field, soccer/multi-purpose field, baseball field, skateboard park, tennis courts, basketball area and cross country ski trails.

In 1997 the softball field, soccer field and cross country ski trails are near completion. In 1998 the senior field and skateboard park will be constructed. Many have contributed to the park's success including Components Technology, Maine Drilling and Blasting on behalf of Bedford Little League, Gilford Well, Bedford Garden Club, Bedford Nordic Ski Club, Bedford Water Center, Jenkins Construction, Bedford Rotary Club. Fidelity Restoration Service and **JGE** Construction. Thank vou for your generous assistance.

A small multi-purpose field was constructed on the corner of North Amherst Road and Joppa Hill Road to be used for practices and pick up games for soccer and baseball. In December of 1997 the Town acquired an eighteen plus acre parcel off Sebbins Pond Drive to be used for additional fields that are needed in town for various sport leagues. Twelve acres on the corner of Route 101 and

Bell Hill Road are planned for a Town Center Park with a skating pond and warming shelter, a bandstand area, a bird house display/sanctuary area, picnic area and walking trails. It will serve as a Town Information Center. It will definitely be a park that residents can be proud of.

The Heritage Trail along Merrimack River saw many users this year and the Third Annual Business Luncheon was a big success with approximately 150 employees of local businesses attending. In 1998 the Heritage Trail is planning to complete at least another mile of trail south of Moores Crossing Road.

The pool was busy with an average use per day of 223 June, 187 in July and 162 in August. A record amount of \$31,000 was collected from fees, lessons and concessions.

Overall 1997 was a big year for using as well as expanding our recreation facilities in the community. But the most amazing part is most of it has been done without property tax revenue. Make the most of your leisure time by participating in one of your recreation facilities. The benefits are endless.



The dedication plaque at Legacy Park.

# CAPITAL IMPROVEMENT PLAN 1998 SUMMARAY

	Bennits Retention	40.00	20.000	30.000	50.000	50.000					
	Town Office Building Reserve	5.000	5 000	5.000	5.000	5 000	5.000	5 000	5 000	5 000	5 000
	Compliance & Inspection System	15,000			2		1	)	200		5
	Town Mapping	37,500	37,500	37,500	37,500	37,500	37,500	37,500	37,500		
	Radio System Reserve	25,000	25,000	25,000	25,000	25,000	25,000	25,000	25,000	25,000	25,000
	Safety Complex Reserve	5,000	5,000	5,000	5,000	5,000	5,000	5,000	5,000		5,000
	Cemetary Expansion										
	Wetlands Mapping	5,000	5,000	5,000	5,000	5,000	5,000				
1000000	Voting Scanner		12,000								
	Apparatus Replacement & Reserve	95,000	75,000	525,000	50,000	100,000	50,000	50,000	85,000		
211111	South River Road Substation			300,000							
	Legacy Park	100,000									
-200000	Park Development - Various Sites	10,000	20,000	50,000	50,000						
	Land Acquisition					100,000	100,000				
20000	Tennis Lights	20,000									
	Community Center		000000000000000000000000000000000000000								
-000000	Band Concert Area		10,000								
	Park Development - Various Sites		0.0000000000000000000000000000000000000			150,000	150,000	200,000			
	Field Maintenance Building	50,000									
	Pool/Playground Parking		10,000								
400000	Master Plan	60,000									
	Route 3 Improvements	33,000					166,000				
0000000	Roads & Lights	200,000	200,000	260,000	200,000	200,000	200,000	200,000	200,000		
	Route 3 Laterals	150,000	150,000	200,000	150,000	150,000	150,000	150,000	150,000	150,000	
ww.	Constance Street	100,000									
	Replace Equipment								100,000		
90000	Drainage	25,000	75,000	50,000	75,000	90,000	50,000	50,000	25,000	25,000	
	Road Repairs & Maintenance	750,000	800,000	000'006	1,000,000	000'000'1	1,000,000	1,000,000	1,000,000,1	1,000,000	000000000000000000000000000000000000000
	Guardrail Replacement & Installation	25,000	25,000	25,000	25,000	25,000	25,000	25,000		168,000	
	Equipment Replacement	25,000	25,000	25,000	25,000	25,000	25,000	25,000	25,000	25,000	
000000	New Equipment	270,000	355,700	151,500	40,000	316,000	261,000	217 700	426,600		
2	Widen South River Road			8	3,000,000						
3											

# TOWN COUNCIL & TOWN MANAGER Chairman Paul Goldberg and Manager Artie Robersen

1997 was another year of growth in Bedford. We are blessed with the ability to maintain a relatively low tax rate, which attracts more development, which if not controlled could rapidly increase those taxes. We are to have a good group of fortunate volunteers on our land use boards which constantly oversee the combined effect of all of these issues. While not everyone will be happy with all the results, it is the combined effort and thought to the entire effect which keeps Bedford's taxes down and maintains the atmosphere of the Town.

The Town Council's road improvement plan was enhanced this year with the start of Liberty Hill Road as the first large project, and the paving of Meetinghouse Road to save it for another few years. The budget increase of another \$65,000 allowed more roads to be saved rather than face expensive reconstruction. While this defers work on many of the worse roads, it will reduce the overall cost and provide more flexibility than attempting to do them all at once with a \$20 million bond issue.

The Council spent a great amount of time on plans to assure a smooth transition as we face a major change in administration with the retirement of Town Manager, Artie Robersen. We are not only concerned about the transition period, but want to be sure many of the plans and philosophies from which we've been working are documented for the new Manager and future Council members.

STATI	EMENT OF BO	NDED DEBT 12	-31-96
	Principal	Interest	Total
Series	1992 Sewer Bo	onds	
1998	75,000.00	116,590.00	191,590.00
1999	80,000.00	112,352.50	192,352.50
2000	85,000.00	107,672.50	192,672.50
2001	90,000.00	102,572.50	192,572.50
2002	95,000.00	97,082.50	192,082.50
2003	100,000.00	91,192.50	191,192.50
2004	110,000.00	84,892.50	194,892.50
2005	115,000.00	77,852.50	192,852.50
2006	125,000.00	70,435.00	195,435.00
2007	130,000.00	62,310.00	192,310.00
2008	140,000.00	53,600.00	193,600.00
2009	150,000.00	44,220.00	194,220.00
2010	160,000.00	34,170.00	194,170.00
2011	170,000.00	23,450.00	193,450.00
2012	180,000.00	12,060.00	192,060.00
Total	1,805,000.00	1,094,540.00	2,899,540.00
Sarrias	1994 Public Sa	ofatry Commitant	Dondo
1998	100,000.00	96,950.00	
1999	100,000.00	91,550.00	196,950.00 191,550.00
2000	100,000.00	86,150.00	186,150.00
2001	100,000.00	80,750.00	180,750.00
2002	100,000.00	75,350.00	175,350.00
2003	100,000.00	69,950.00	169,950.00
2003	100,000.00	64,550.00	
2005	100,000.00	59,150.00	164,550.00 159,150.00
2006	100,000.00	53,500.00	153,500.00
2007	100,000.00	47,750.00	147,750.00
2008	100,000.00	41,900.00	141,900.00
2009	100,000.00	36,000.00	136,000.00
2010	100,000.00	30,000.00	130,000.00
2011	100,000.00	24,000.00	124,000.00
2012	100,000.00	18,000.00	118,000.00
2013	100,000.00	12,000.00	112,000.00
2014	100,000.00	6,000.00	106,000.00
Total	1,700,000.00	898,950.00	2,598,950.00
	2,,,,,,,,,,,,,,,,,,,,,,,,,,,,,,,,,,,,,,	0,0,000	2,00,000
Series	1995 Library	Bond	
1998	110,000.00	109,395.00	219,395.00
1999	110,000.00	103,675.00	213,675.00
2000	110,000.00	97,955.00	207,955.00
2001	110,000.00	92,235.00	202,235.00
2002	110,000.00	86,515.00	196,515.00
2003	110,000.00	80,795.00	190,795.00
2004	110,000.00	75,075.00	185,075.00
2005	110,000.00	69,355.00	179,355.00
2006	110,000.00	63,635.00	173,635.00
2007	110,000.00	57,915.00	167,915.00
2008	110,000.00	52,195.00	162,195.00
2009	110,000.00	46,420.00	156,420.00
2010	110,000.00	40,535.00	150,535.00
2011	110,000.00	34,540.00	144,540.00
2012	110,000.00	28,435.00	138,435.00
2013	110,000.00	22,220.00	132,220.00
2014	110,000.00	15,923.00	125,923.00
2015	110,000.00	9,570.00	119,570.00
2016	110,000.00	3,190.00	113,190.00
Total	2,090,000.00	1,154,286.00	3,244,286.00
Grand Total	CE 505 000 00	f2 147 777 00	60 742 777 00
Total	\$5,595,000.00	\$3,147,776.00	\$8,742,776.00

#### PUBLIC WORKS DEPARTMENT

Edward S. Kelly, P. E., Director

The Department has four Divisions: Administrative, Highways, Solid Waste, and Wastewater. There are 20 full-time, 1 seasonal and 2 part-time employees.

#### **HIGHWAY DIVISION**

Paul Belanger, Superintendent

During 1997, we had snow/ice storms. The type of heavy snow we have been encountering in recent winters is becoming typical. The Department responded to 40 incidents, a new high. We monitor the data-base for tracking the storms in order to continue with safe and reliable service in a cost-effective manner.

The major contracted road project in 1997 was Phase I reconstruction of Liberty Hill Road. The Town crews spent the summer on general maintenance and drainage in preparation for rehabilitation and reconstruction. Other roads paved include: Beaudoin, Carriage, Chicadee Ct., Dery, Donald, Hamilton, Hersey, Hull, Jefferson, Kennedy, Lawes, Legacy Park, Mack, Maiden, Meetinghouse, Nathan Cutler, Orchard Hill Circle, Oriole, Park, Random, Roosevelt, Savoie, Seabee, Strawberry Hill, Tiffany, and Winchester.

Two other projects were the reconstruction of a portion of Joppa Hill Road, south of North Amherst Road which was accomplished with off-site funding from an adjoining subdivision. The asphalt overlay on Meetinghouse Road was intended to "buy" five years or so of time, before major rehabilitation and reconstruction takes place. The major project targeted for 98 is Phase II of Liberty Hill Road with the final

wearing course (asphalt) to be applied in 2000. The major target for implementation by the state will be the funding of the airport-access road near the Bedford toll-booths. The Town Council has steadily been increasing the annual allocation for roads and hopes to begin funding about \$1,000,000 annually before too long.

Hopefully, the Kilton Road Interchange and the Back River Road intersection improvements with Route 3 (South River Road) will be approved and funded by the NHDOT with construction of the improvements to follow.

#### **SOLID WASTE DIVISION**

The Transfer Station has been operating for over two years and the final milestone with the Landfill is about to be reached. The bid-opening for the closure of the Landfill was in December with construction targeted for the spring of 1998. The continued testing of the monitoring wells at Chubbuck Road and Nashua Road are still meeting the EPA and NH DES standards.

#### WASTEWATER DIVISION

Stephen R. Crean, Superintendent

Sanitary sewer targeted for 1998 is the Constance Street expansion approved in 1997. The project has been designed, and will be constructed in 1998. Other connections include: Greenfield Waterford Farms. Green. Homeowners Assistance Group, Village Green (25 new connections), Expansion of Car Components Technology (CCT), Alzheimer's Facility on Hawthorne Drive. Commons, and The Commons Development. The average daily flow has increased to 250,000 gallons a day, representing 25% of the total flow available from Manchester.

#### **BEDFORD COMMUNITY TELEVISION**

1997 was the year when Bedford Community Television began to realize its resources. As the founding members of the Board of Overseers look back, two full years to March, 1996, it is apparent the growth has been the result of many of the civic-minded organizations in town and, in fact, the Town itself, making a major investment in the development of the channel.

In February, BCTV's first employee, Roger Richard, began as Station Coordinator. One of his first tasks was to turn an old fire station into a television studio. With the generous help of several townspeople, nearly \$5,000 worth of used, but very usable, office furniture and fixtures were donated and trucked to Bedford. Lauren Horton and Paul Suerman have never been thanked publicly for their efforts until now.

Some of Bedford's non-profit organizations became major resources of support. Men's Club gave \$3,500 toward the purchase and installation of a satellite receiver, dish and translator, allowing the national-quality channel provide to educational programming from resources like NASA, Sea World San Diego, and the Annenberg Consortium. The Newcomers Club donated a CD player and began our music library to offer local amateur producers another production capability.

The Bedford Basketball League, in appreciation of the coverage provided of the 97 season, made a significant contribution to BCTV's operating fund. An anonymous friend of BCTV provided funds for audio

equipment. BCTV was a beneficiary of Olde Town Day 1997, which provided funds to add more playback video decks to our studio, resulting in expanded programming hours.

Throughout the summer of 1997, Jonathan Wellington, an Eagle Scout candidate from Bedford's Troop 5 coordinated and mobilized the manpower to redesign and construct the channel's facility infrastructure. BCTV must be moving in for the long run ..... the station finally has walls!

As we begin our third full year, we must thank the founding members of the Board of Overseers for countless hours of service, and we reluctantly accept the resignation of Mike Abbene and Bill Robersen.

So, BCTV has begun to realize its resources, but there is a substantial way to go before One important they are maximized. resource is still only at a minimal level - you the townspeople. Community-based public access television has at it's foundation the interests and efforts of the people it serves. BCTV still needs active liaison with each of the thirty-plus non-profits in Town so we can at least share your stories on the Bulletin Board. We need students, professionals, parents and people with a hobby to share, a story to tell, or an interest to investigate, to take advantage of the free training and equipment resource which BCTV offers.



Bedford's new bird sanctuary is located on Beech Street

#### LIBRARY

Director: Frances M. Wiggin

One year ago, we reported on the dedication of the library. We are now pleased to announce the Library designers were awarded a 1997 Gold S.A.M. Award for Commercial and Municipal Projects.

As Bedford grows, so does library use. As amazing as 1996's 33% circulation increase was, this year it's up another 25%. Patrons increased by 11%, reaching over 14,200. The library's popularity as a meeting place has grown to where reservations are difficult to get and we have established policies and fees to manage the demand.

1997 began with Sue Holstein's retirement as Trustee. Sue played a key roll in developing the new library, and remains active with the Friends of the Library. Bob Brooks, member of the library-development team, was elected to replace Sue. We thank Sue for her tireless and dedicated service.

Other changes included the departure of Diane Hojlo of the Children's room. Virgina Penrod became our first, Young-Adult Librarian and Kathleen Flahive and Wilson Thomas became desk attendants. The staff, with 700 hours support from 52 volunteers, produced another increase in reading from last year's state record, over 10%, totaling 16,784 books read by 892 children.

Unfortunately, our capacity has been reached. Community demand for children's programming is incessant. On registration day, lines form early and extend out the lower level, into the parking lot. Our staff is

unable to meet the requests for additional programs. We were able to produce year-round programming and with the school programs, served 1280 young readers.

The library would not exist without the kind donations of many. A gift from the Conn-Frederic family, with help from the Friends and Bedford Boomers, saw the installation of an model train exhibit in the gallery. The Friends association hosted their annual bake sale in addition to the historic community tradition of an annual holiday Wassail Party. The Library Foundation, with support from the Bedford Village Inn, hosted a successful Gala Evening. In addition to a great meal, fun entertainment and fund raising, Bedford Rotary Club, announced their Annual Citizen of the Year to a surprised trustee. Bob Brooks. The Foundation continues to play a crucial role for the library and we thank them for their support. The Foundation has been recognized within New England as a great success and model.

The N. H. School Administrator's Assn. presented the 1997 South Central Region - Champion For Children Award to Fran Wiggin. Cindi Ellen O'Connor was elected President of the New England Roundtable of Children's Librarians and appointed to the Education and Research Committee of the American Library Association's Library Service to Children. Susan Rotch serves on the NH State Library ILL Protocol committee and Bill Wickham, Trustee, continues to serve on the NH State Advisory Council.

#### 1997 SPECIAL ACCOUNT

Cash on Hand 1-1-97	\$38.74
Income	
Fines	\$8,951.86
Gifts	2,858.30
Book Sales	1,186.90
Non Resident Cards	590.00
Trust Funds	760.37
Interest	<u>68.49</u>
<b>Total 1997 Income</b>	\$14,454.66

#### Disbursements

Media	\$7,821.83
Technology	4,729.11
Miscellaneous	217.41
Library Equipment	1,560.00
Federal Tax	28.91
<b>Total 1997 Disbursements</b>	\$14,357.71

Cash on Hand 12-31-97 \$96.95

#### 1997 LIBRARY STATISTICS

Books on accession (12-31-96)	49,831
Books Purchased	1,705
Giftș	1,571
Subtotal	53,107
Withdrawals	2,929

Books on Accession (12-31-97) 50,178

#### **LIBRARY HOLDINGS**

Books	50,178
Magazines	195
Newspapers	11
Cassettes	280
Videos	1,152
Compact Discs	801
Audio Books	1,166
Films & Filmstrips	<u>184</u>
Total	53,967

#### 1997 CIRCULATION STATISTICS

Books	123,196
Periodicals	11,795
Compact Discs	3,197
Videos	12,074
Audio Cassettes	9,497
Museum Passes	165
Total	159,924

#### FINANCE & PERSONNEL DEPARTMENT

Director: Keith R. Hickey

The Finance Department completed many projects over the past year in a number of areas. The installation of the new financial software was completed and is now being utilized by all departments. In addition, as part of the three year computer upgrade plan, 24 new desktop computers were purchased allowing all departments to be connected to the same computer network. As part of the 1998 proposed budget, the Town is planning to purchase a web server which will enable the Town to have a web page. Information from meeting schedules to property assessment information will be available by dialing into the Town web page.

With health insurance costs continuing to increase, the Town searched for alternative carriers. After considerable research, the Town changed health insurance carriers and saved up to 25% of the annual premium without sacrificing the quality of coverage.

Public assistance decreased considerably from 1996. The decrease was due to the economy continuing to improve as well as better control of how funds are distributed.

The Town instituted the collection of property taxes through a lock box. The lock box allows property tax collections to be deposited into the bank quicker which earns more interest for the Town.

#### **CONSERVATION COMMISSION**

Jon Levenstein, Chairman

This past year was a busy one for the Commission, and amount of building activity brought with it an active agenda. The Commission has a variety of duties including responsibility for recommendations to the State Wetlands Board on all wetland dredge and fill applications in Bedford. The Commission holds hearings, considers comment from the public, and conducts site walks of proposed projects. In 1997, we acted on 21 applications.

In addition to making recommendations to the State, the Commission frequently provides advice to the Zoning and Planning Boards involving issues such as variances to build within setback areas, conditions imposed upon approval of a subdivision and input to the Town's Zoning Ordinance.

One important role of the Commission is the identification of land which might be purchased by the Town for conservation purposes. This year the Commission participated in the purchase of a parcel of land abutting the Pulpit Rock Conservation Area, thereby increasing the area of this Town resource. The Pulpit Rock SubCommittee was involved with the property that will be the new Center Park.

The Pulpit Rock Subcommittee has been very active for the past two years as the Area has increased in size thanks to land donations and sales from the Campbell Heirs, June Hoyt, Verna Szkutnik, and Dorothy Reynolds. Accomplishments of the Subcommittee included the establishment of

two new trails; the publication of a revised brochure; the refurbishing of the bulletin board (with new displays on the back); maintenance of the existing trails and bridges; and May educational day walk through the area which included talks on the geology of Pulpit Rock, its history as a tourist attraction in the 1800's and early 1900's and birds and wildflowers.

During the past year, several members retired from the Commission after years of dedicated service. The retiring members include Ben Frost, Roberta Amero, Jeanene Procopis and Donna Clement. New members appointed during the last year are Thomas Ducharme and D. J. Withee.



BCTV, Bedford's own television station moved into the old Fire Station on Meetinghouse Road

#### ASSESSING DEPARTMENT

Joseph W. Lessard, Jr., C.N.H.A. and Donald A. Ingalls, C.N.H.A.

1997 has been a year of unprecedented growth. Parcels have increased 202 from 6,565 to 6,767 and the town experienced a gross valuation increase of \$71,264,921.

	1996	1997	%Total
Res	1,040,995,889	1,106,299,180	77.02%
Com/Ind	276,581,100	282,809,721	19.67%
Exempt	47,564,800	47,497,801	3.31%
-	1,365,141,789	1,436,406,710	

While 1997 figures are not available, a comparison of 1996 Hillsborough County tax rates indicates Bedford continues to benefit with one of the lowest tax rates.

Application forms for veteran credits and elderly exemptions are available at this office. There is also an exemption for the blind as is a Tax Deferral for the Elderly and Disabled. Keep in mind there are conditions to qualify for exemptions. Both the elderly exemption and the Tax Deferral for Elderly and Disabled carry with it verifiable age, asset and income limitations.

Assessor's records and personnel are available Monday through Friday from 8:00 a.m. to 4:30 p.m. In 1997 a public access computer terminal was made available to search for specific property by parcel number, location, or owners name. A second menu offers selective property characteristics and simply selecting the letter (P) (enter) prints a property card for a nominal fee.

#### SUPERVISORS OF THE CHECKLIST

As of November 1997 the voting list recorded 2,270 Democrats, 5,351 Republicans, 2,308 undeclared for a total of 9,929 registered voters.

The Supervisors hold evening and Saturday sessions for registration of voters before each election. These sessions are posted in the Town Office, the Library, and published in local newspapers. Residents may also register or change their party at the Town Office during regular office hours. Eligible residents are also allowed to register to vote at the polls on voting days. The Supervisors wish to thank Edith Schmidtchen, Town Clerk, and her staff for handling the majority of the registrations.

#### 1996 Zoning Amendment Results

No. 1 Adopt definitions of "accessory attached apartment" - Passed.

No. 2 Adopt definition of "wireless telecommunications facilites" - Passed.

No. 3 Allow wireless telecommunications facilities under 6 feet and 200 sq. ft. in all zones - Passed.

No. 4 To allow wireless telecommunications facilities up to 200 feet in height as a Special Exception in all zones - Passed.

No. 5 Modify the definition of "wetlands" - Passed.

No. 6 To refer to "wetlands" as Hydric A and Hydric B soils - Passed.

No. 7 To amend the side and rear landscape strips in the PZ zone - Passed.

<u>No. 8</u> Amend PZ zone to remove "multiple residential dwellings" as a use - Passed.

<u>No. 9</u> Amend Off-Street Parking by adding the category called "banks" - Passed.

No. 10 Amend the political sign ordinance - Passed.

No. 11 To allow the Building Inspector and Zoning Administrator to approve uninhabited structures under 800 sq. ft. in area - Passed.

No. 12 Gas stations to have convenience stores and remove requirement for service bays - Passed.

### 1998 PROPOSED BUDGET - DIGEST OF CHANGES

#### ADDED MAJOR EXPENSES:

South River Road Traffic Lights - (to establish impact fee for reimbursement) \$100,00	-
South river Road Sidewalks - Macy's to Manchester Line - From Capital Reserve \$33,00	00
Ten-Year Master Plan - \$60,00	
Road Rehabilitation Program \$123,00	
Two Police Officers less 50% Cops Grant \$30,00	
Two Firefighters less savings from part-time positions \$24,00	
Legacy Field Maintenance \$4,00	
Road and Park Maintenance Person \$30,00	00
Conservation Commission for land from Current Use Penalties \$200,00	00
Town Manager Search, relocation, and overlapping salaries \$45,00	00
Legal Fees from increase land use suits \$5,00	00
Historic District Road Signs \$1,00	00
Animal Control \$7,00	00
Fire Hydrants \$7,50	00
Solid Waste Tipping Fees \$27,00	00
Elections (1998 has State elections) \$18,00	00
Continue Cemetery Expansion \$4,00	00

#### **MAJOR DECREASED COSTS:**

Health Insurance Carrier Change	\$100,000
Safety Complex Energy Changes	\$13,000
Fire Apparatus	\$85,000
Pool - final cost of rehabilitation	\$8,000
Library Bond	\$65,000
Emergency Management (expect no grant) and generator program complete	\$19,000

#### **ENTERPRISE FUNDS (Offsetting Revenue and Allocation Increases)**

Police Special Detail for Back River Road Work	\$100,000
Constance Street Sewer	\$200,000
Center Town Park	\$350,000

#### 1998 Town Council Proposed Budget Summary

The 1998 Town Council proposed budget is driven by increased demand for services; the commitment to maintain tax rate stability; and our desire for maximum efficiency and productivity. We have been fortunate over the past few years to see substantial revenue increases or cost decreases offset the costs of infrastructure improvements like the Library, Safety Complex, Transfer Station, land acquisition and park development, and more than \$500,000 in increases for roads.

But, there are only so many efficiencies, and so much revenue available. We may be maximizing those revenues in the near future and if we are to continue to meet increased needs in areas like public safety while adding funds for the road and park programs, we must recommend a small tax increase of twelve cents to \$2.71.

To meet the increased needs from growth, there are some staffing changes. They include 2 Firefighters to be partially offset by decreasing part-timers; two police officers to be phased with a COPS grant; one highway/park maintenance.person; and 5 hours for animal management.

Four changes are shown in the Planning Department and are worthy of mention. There is \$100,000 to start a capital fund for traffic signals on South River Road, which will be the catalyst for a developers' impact fee to pay for the lights. There is \$33,000 from a Capital Reserve for the sidewalks from Macy's to the Manchester line on South River Road. There is \$60,000 to do the ten year master plan. Finally, the Administrative Assistant, formerly in the Town Manager's office, is being moved as the amount of plan review and zoning complaint follow-up now requires two full-time people.

The Conservation Commission shows a \$200,000 increase which is offset by revenues resulting from the amount of current use penalties set aside for that purpose. \$123,000 was increased in the road rehabilitation account bringing the amount dedicated to the road program to \$737,000, and there is \$125,000 to continue the parks development.

The cost of additions to the budget are funded through other cost savings and new revenues. The largest reduction caused by a cost cutting efficiency is \$100,000 by changing the health insurance carrier. We plan to review Workers' Compensation and Insurance billing of ambulance service in 1998 with hopes of similar results.

In the enterprise accounts, payments to Manchester are up \$50,000 which is offset by the user fees because of the growth on South River Road. There is \$200,000 from Sewer retained earnings to extend the line to Constance Street and an interceptor for Technology Drive, both of which will be reimbursed by users. Police Special Detail is up \$100,000 because of the anticipated costs and revenues associated with the reconstruction of the Back River Road intersection. We have moved BCTV to an enterprise account to assure it expends no more than the revenue from the Cable contract, and fundraising efforts. Health insurance has been moved to one account rather than allocated to the individual departments because the new plan expenses are directly attributable to use, not a premium.

We will continue to look for efficiencies and alternatives like the insurance carrier to control our costs. But, we are also dedicated to assuring the Town is maintained as a place we all want to be by providing sufficient funds to meet existing and growing needs like police and fire protection, and continue those requested programs like the road rehabilitation plan and increased parks and conservation land.

#### 1998 PROPOSED BUDGET

### TOWN OF BEDFORD 1998 PROPOSED APPROPRIATIONS

	1997 ORIGINAL BUDGET	1997 EXPENDED YTD (12/31)	1998 MANAGER'S PROPOSAL	1998 COUNCIL APPROVED
General Fund	<u> </u>	115112017	· NO! OOME	ALT HOTES
Town Council	73,079	73,839	96,660	96,660
Town Manager's Office	170,142	177,137	155,830	155,830
Elections and Registration	16,233	6,574	22,287	22,287
Town Clerk/Tax Collector's Off	127,238	142,693	143,961	142,513
Finance and Personnel Dept	321,955	313,080	335,125	335,125
Assessing	54,470	52,042	51,250	51,250
Legal Expense	35,000	51,600	35,000	40,000
Planning Board	6,740	7,557	7,066	7,066
Zoning Board	1,863	2,373	2,325	2,325
Historic District Commission	675	396	1,635	1,635
Planning Department	161,357	98,874	312,625	312,625
Town Hall	10,860	8,598	11,860	11,860
Building Maintenance	163,778	181,488	161,554	161,264
Public Safety Complex	273,930	263,054	266,180	261,180
Cemeteries	44,575	44,364	41,525	41,525
Insurance	135,000	359,149	555,000	555,000
NH Municipal Association	8,040	8,298	6,500	6,500
Southern NH Planning Comm	8,800	8,784	9,044	9,044
Manchester Transit Authority	38,400	47,889	39,000	39,000
Town Publications	10,000	8,935	12,000	12,000
Compensation Adjustments	95,000	3,393	95,000	95,000
Unaflocated Reserve	85,000	82,734	85,000	85,000
Police - Administration	259,318	236, 192	241,647	241,542
Police - Communications	254,658	227,850	247,503	247,388
Police - Patrol	1,005,351	959,203	995,907	982,182
Police - Detectives	193,699	173,987	179,451	174,843
Police - Animal Control	15,288	12,645	17,051	16,992
Fire - Administration	113,278	87,871	100,220	98,338
Fire	853,087	820,182	734,250	724,125
Fire - Hilltop	57,343	40,821	55,925	55,425
Building Inspection	74,721	78,165	78,681	78,681
Emergency Management	21,500	20,369	2,500	2,500
Fire Hydrant Rental	45,000	44,875	52,500	52,500
Public Works - Administration	118,485	59,162	116,355	115,703
Public Works - Road Resurf	614,922	656,461	687,777	737,072
Public Works - Highway	816,644	849,635	819,007	796, 194
Public Works - Winter Maint	326,880	360,280	332,123	332,123
Public Works - Traffic Control	67,500	61,136	67,500	67,500
Public Works - Solid Waste	474,530	494,192	497,226	494,730
Public Works - Landfill	-		· -	-
General Assistance	60,000	36,916	65,000	50,000
Social Service Agencies	8,976	8,261	12,000	12,000
Recreation - Administration	54,614	54,268	50,338	50,694
Recreation - Programs	41,641	40,283	41,633	41,633
Recreation - Pool	76,694	68,172	63,694	62,963
Recreation - Fields	153,860	160,660	165,500	165,500
Recreation - Community Center	-	· -	19,800	· -
Bedford Community Television	46,993	44,818		
Library	658,028	657,149	600,823	598,548
Town Events	11,000	9,330	11,000	11,000
Conservation Commission	2,320	1,564	201,550	201,550
Bedford Regional Ec Dev Corp	1,000	252	1,000	1,000
Interest on Short Term Notes	-	-	-	·-
TOTAL 1998 GENERAL FUND APPROPRIATIONS	8,269,463	8,187,550	8,904,388	8,857,415
Police - Special Details	200,000	233,714	300,000	300,000
Recreation - Day Camp	58,376	58,422	71,026	71,026
Bedford Community Television			45,000	45,000
Bedford Center Park			350,000	350,000
Chubbuck Rd. Landfill Closure	1,500,000	24,356	500,000	500,000
Public Works - Sewer	644,526	579,396	871,435	870,552
TOTAL 1998 MUNICIPAL BUDGET APPROPRIATIONS	10,872,385	9,083,438	11,041,849	10,993,993

## TOWN OF BEDFORD 1998 PROPOSED REVENUES

General Fund	1997 ORIGINAL BUDGET	1997 REVENUES <u>YTD 12/31)</u>	1998 MANAGER'S <u>PROPOSAL</u>	1998 COUNCIL APPROVED
Town Council	300,000	51,272		
Town Manager's Office	79,000	64,165	18,000	18,000
Elections and Registration	100	50	50	50
Town Clerk/Tax Collector's Off	6,026,635	6,227,331	6,819,817	6,779,244
Finance and Personnel Dept	669,100	960,964	690,608	697,808
Planning Board	57,000	57,000	66,000	66,000
Zoning Board	1,500	1,500	5,000	5,000
Historic District Commission	200	` <b>-</b>	500	500
Planning Department	62,500	3,632	88,500	88,500
Town Hall	5,000	2,905	5,000	5,000
Building Maintenance	16,000	4,778	7,500	7,500
Public Safety Complex	65,000	66,406	67,000	67,000
Cemeteries	8,000	<b>9</b> ,000	8,000	8,000
Police Administration	76,000	60,604	72,100	72,100
Fire Administration	107,400	100,177	56,200	56,200
Building Inspection	157,000	209,764	197,000	197,000
Emergency Management	17,000	15,000	-	-
Public Works Administration	348,887	347,440	365,413	365,413
Public Works Landfill	75,000	87,902	73,000	73,000
General Assistance	•	4,492	-	-
Recreation Administration	125,000	125,150	75,000	75,000
Recreation Programs	41,641	40,241	57,600	44,000
Recreation Pool	31,500	30,525	31,500	31,500
Library	-	600	600	600
Conservation Commission	-	•	200,000	200,000
TOTAL 1998 GENERAL FUND REVENUES	8,269,463	8,470,899	8,904,388	8.857.415
Police Special Detail Revenues	200,000	217,846	300,000	300 000
Recreation Oay Camp Revenues	<b>58</b> ,376	64,642	71,026	71.026
Bedford Community Television Revenues	-	<u> </u>	45,000	45,000
Bedford Center Park			350.000	350,000
Chubbuck Rd. Landfill Closure Revenues	1,500.000	2,700	500.000	500 000
Public Works Sewer Revenues	644,526	545,353	871,435	870 552
TOTAL 1998 MUNICIPAL BUDGET REVENUES	10,672,365	9,301,440	11,041,849	10,993,993

#### Town of Bedford 10 Year Landfill Closure Finacial Plan For Years 1999-2008

<u>Year</u>	Bond <u>Payment</u>	Bond Interest	State Grant	Contribution from Cap. Reserve	Amount offset by Decreased Bond Payments	Amount to be Raised by Taxes
1999	194,000		(43,401)	(139,479)	(11,120)	0
2000	194,000	46,007	(43,401)	(125,000)	(22,240)	49,366
2001	194,000	40,895	(43,401)	(125,000)	(33,360)	33,134
2002	194,000	35,783	(43,401)	(78,948)	(44,480)	62,955
2003	194,000	30,671	(43,401)		(55,600)	125,671
2004	194,000	25,560	(43,401)		(66,720)	109,439
2005	194,000	20,448	(43,401)		(77,840)	93,207
2006	194,000	15,336	(43,401)		(89,210)	76,725
2007	194,000	10,224	(43,401)		(100,680)	60,143
2008	194,000	5,112	(43,401)		(112,250)	43,461
					(123,924)	
	1,940,000	230,036	(434,007)	(468,427)	(737,424)	654,101

#### **ASSUMPTIONS:**

Note: The 1997 Town Meeting approved \$1,500,000 for total estimated cost of this project.

<sup>1.</sup> Closure costs of \$1,940,000 will be financed through the State revolving loan fund. The interest rate used for this calculation is 2.635%. 2. A State grant of 20% to be received on the total project costs. 3. Total cost of the closure including engineering, wells, and preliminary shaping will total \$2,026,000. 4. A Capital Reserve saved by the Town will be used in installments to assist in the payment of the loan with the reserve balance continuing to accrue at approximately 4.0%.

<sup>. 5.</sup> Decreased annual payments on safety complex and library bonds

#### BEDFORD ROAD REHABILITATION

The 1998 Council proposed budget includes a twelve cent tax increase, the first Council recommended increase in seven years. This increase is principally to accelerate the road rehabilitation program at a pace and cost which does not leave our children with the burden of recycling huge reconstruction debt.

Many of the Town roads were built in the 50's and 60's well before the development of present road standards. They were built without today's consideration as to quality of drainage and subgrade which are necessities in an area where cold weather, abundant water, and ledge are prevalent. Many were also constructed when there was little reason to anticipate the traffic impact of a Town with today's population

Some residents propose issuing a bond to do all the work, and there is merit to the idea. The cost which needs to be addressed is estimated between \$18 and \$24 million. The annual cost of such a bond would be \$3 to \$5 million. As this would be an obligation rather than a planned approach to the entire problem, it could not be altered if economic conditions warrant tax relief. It also creates another problem, the normal deterioration of twenty years would occur all at once, and again the Town would face the same situation.

The Council's program consists of evaluation, reconstruction, repair, and maintenance. The following will give you an outline of why we believe it to be the best course for Bedford. While changing circumstances make it impossible to be exact about which roads will be done in any given

year, the plan will give you some idea of the rationale behind the choices.

There are 188 miles of roads in Bedford. Their conditions are tracked bi-annually on a computerized system which evaluates the relative status of them in five categories ranging from total reconstruction (5) to nothing required (1). Over time, roads not maintained will degenerate from one to the five category. The goal is to get roads from the three, four, and five categories, into the one and two categories. Roads built to the Town's standards, and thus qualifying for the repair and maintenance categories include 12 inches of bankrun (subbase), covered with 6 inches of crushed gravel (base), and two separate layers of asphalt to a minimum of 3.5 inches. The road should have proper crossgrades so that runoff water drains away from the center into appropriate drainage basins which may be no more than an open swale, but may be a series of culverts and catch basins (closed drainage system) which collect the runoff water. Underdrains are also placed under the subbase to carry naturally flowing water without allowing the water to build up and freeze while under the pavement.

Many roads in Bedford were built without drainage and/or subbase and gravel sections, allowing water to collect under them. When it freezes and expands, the pavement heaves, leaving bumps which eventually resettle and create potholes. Over time, they collect more water, which flows through cracks under the pavement, and the problem snowballs.

There are also a number of roads in Bedford

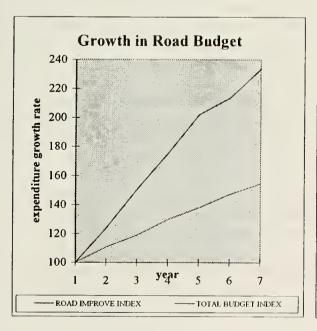
which fall into none of the above categories These are the roads which do not meet today's standards, but have subbase and proper drainage. These can be saved through the application of two to four inches of asphalt every ten to fifteen years. However, the asphalt must be applied before the cracking, freezing, and heaving process begins. Making sure these category three roads do not fall into the repair and reconstruction categories is the first goal. Additionally, to assure they do not get back into disrepair, a maintenance program will be implemented to apply overlay on a regular basis.

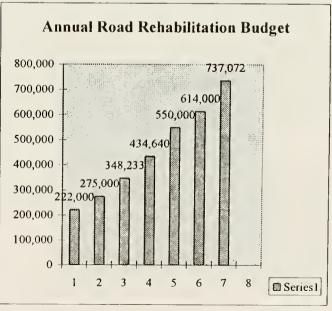
A road project takes at least three years to complete. In the first year, the engineering is done to determine grades and drainage. This engineered plan is used the following spring to bid out the actual work for construction in the second year. A hot wearing course of asphalt is put on the completed road in the third year to give the base and binder course of asphalt a winter to stabilize. Larger arterials need to be done in sections so these projects take longer than three years. The reason for not doing all the arterials at once is basic economics. Wallace Road will cost

an estimated \$900,000, Liberty Hill, \$550,000, and Nashua Road, \$800,000. If all of them were done at once, the taxes on a \$200,000 home would increase by about \$400 if we were to continue the maintenance and smaller reconstruction efforts. By doing them in sections, we can handle the traffic as well as the cost, and end up with as good a product.

It is important to remember that no road program can resolve the problems associated with hundred year winter precipitation, particularly in years like 1996 with repetitive thaw cycles and rain and snow within two inches of the all time record. This plan will take about ten years to fully complete, but with patience, if followed, it should help prevent such deterioration from occurring again.

The charts below show the allocation increases the Town Council has made since 1992 for road reconstruction and the relation of those increases to increases in the total operating budget. The addition of more than half a million dollars annually since the plan's beginning is a good indication of this committment.





# FIRE DEPARTMENT Joseph M. Clow, Fire Chief

1997 was an exciting year with major change as Chief Fabich retired at the end'96. In June I became your new Chief and spent the next seven months observing and learning the department and Town.

Operations: The department added 4 call firefighters, and 4 part-time firefighters ing 1997. The new call members are Ken Flynn, Paul Cote, Mark Mocquin and Joe Bulcock. New part-timers are Mark Herrholz, Shawn Mitchell, Mark Meyers and Shawn Riley. Three of the part-timers have been hired by other departments. There were no changes in equipment but we are ready to contract for a new Rescue-Pumper to be delivered by July, '98. The Airforce by supplied a surplus Mini-pumper for Hilltop.

Training: We certified 4 members at the NH Firefighter Level II certification and 9 firefighters at the NH Level III certification participated in department and 21 sponsored training sessions for about 1260 man hours. Six members attended the annual Fire School in Meadowwood. Goals for 1998 include the certification of department members as Fire Apparatus Driver/Operators, the implementation of a Daytime Training Program and upgrading of the department's Hazardous Materials response level.

Emergency Medical Service: In 1997, 14 members upgraded their EMS certification to meet new national guidelines and acquired a new Physio-Control Life Pak Defibrillator unit. Also, 5 members obtained their EMT-Basic, 5 certified at the Intermediate level and 1 was accepted into the Paramedic program. Goals for 1998

include making the department's Paramedic full-time.

Hazardous Materials & Emergency department Management: The participated in 9 Hazmat incidents or drills and hopes to upgrade the hazmat response capability in 1998. We took part in two Disaster Management drills. One involving a Tabletop exercise at the Manchester Airport and a Mass Casualty exercise in The department has taken Merrimack. steps to secure a portable generator to provide emergency power to a shelter in the event of a disaster emergency allowing at least two shelters. In 1998 we plan to increase the level of training preparation for Fire and Police department staff to provide better disaster control.

Public Education Programs: This year we provided about 50 public contacts to address safety issues ranging from instructing industrial clients in the proper use of fire extinguishers to teaching school children how to "Stop, Drop and Roll". We conducted numerous fire station tours and a Lifeguard Training program at the Pool for contact with nearly 5200 people. We hosted an Open House in conjunction with Fire Prevention week with 800 visitors at the Safety Complex.

Safety & Forest Fire Warden: This was a great year for the Department with only one firefighter injury, a minor burn injury to the hand. The Safety Committee identified and corrected several safety problems before anyone was injured. While we suffered through an very dry summer, actual incidences were low with 466.

Thoughts and Comments: Having been in New England now for seven months, my family and I have come to love the area and

greatly appreciate everything and everybody that has made our transition relatively easy. I just want to add that during 1998 the department will be undertaking an assessment process that looks at everything we do. This process includes a great deal of input from the community, so look for members of your fire department on the street seeking your wants and needs as they relate to emergency services and the job that you want us to do.

#### FIRE WARDEN & STATE RANGER

To aid your Forest Fire Warden, Fire Department and State Forest Ranger, contact your local warden or Fire Department to find out if a permit is required. Violations of RSA 227:L:17, the fire permit law and the other burning laws of the State of NH are misdemeanors punishable by fines of up to \$2,000 and/or a year in jail. Violators are also liabale for all fire suppression costs.

There are 10 Forest Rangers who work for the NH Division of Forests and Lands, Forest Protection Bureau. State Forest Rangers are available to assist communities with forest fire suppressions, prevention and training programs as well as the enforcement of forest fire and timber harvest laws. If you have any questions regarding forest fire or timber harvest laws, please call our office at 271-2217.

There are 2400 Forest Fire Wardens and Deputy Forest Fire Wardens throughout the state. Each town has a Forest Fire Warden and several Deputy Wardens who assist the Forest Rangers with forest fire suppression, prevention and law enforcement. The 1997 fire season was a safe period for wildland firefighters with no

major injuries reported. The drought conditions experienced during the early summer months was a significant factor in the total number of fires reported during the season.

The State of NH operates 15 fire towers, 2 mobile patrols and 3 contract aircraft patrols. This early detection and reports from citizens aid in the quick response from local fire departments. This is a critical factor in controlling the size of wildland fires and keeping the loss of property and suppression costs as low as possible.

#### 1997 FIRE STATISTICS

#### FIRES REPORTED BY COUNTY

Belknap	58	Hillsborough	145
Carroll	96	Sullivan	19
Cheshire	63	Strafford	63
Coos	29	Rockingham	54
Grafton	51	Merrimack	148

TOTAL FIRES 726 TOTAL ACRES 177.17

#### **CAUSES OF FIRES REPORTED**

Smoking	54	Debris burning	261
Campfire	99	Powerline	33
Railroad	3	Equipment Use	23
Lightning	14	Children	60
OHRV	0	Miscellaneous	130
Incendiary	33	Fireworks	16



New Fire Chief, Joe Clow arrived in June, 1997

#### Bedford Police Department Chief David C. Bailey

1997 saw a change in some key personnel in the Police Department. Twenty-one year veteran of the Department, Lt. John Glennon, head of the detective division retired. He was replaced by Sgt. Paul Roy, promoted. Operations Director, Lt. Tom Burke was promoted to Captain and Officers Mike Bothwick & David Davison were promoted to patrol sergeants, filling existing positions. Officer Bill Donahue took over as D.A.R.E. officer. Finally Off. Tom Maille was transferred from patrol to detectives. I salute John Glennon's many years of dedication and hard work. . With us just 5 ½ years, Off. McFadden, left in the fall. He was popular with the youth of Bedford and did a good job and will also be missed. I am confident, however, that the team now in place will perform well.

We all know that Bedford is growing and we strive to keep it as safe as possible for all people to live and work in. We will continue to emphasize training and the adequate equipment for our personnel, whose numbers also must keep pace with the growth. We hope you will continue to support us in these endeavors as you have in the past.

Lastly, as we begin a new era with a new town manager who we all look forward to working with as the new leader of the town team, and although she has a couple of more months with us, I wish to thank Artie Robersen for all the support and guidance she has given the police department during her tenure. She will be missed.

#### 1997 Bedford Police Statistics

Calls for service	8493
Abandoned Vehicles	50
Accidents	768
Investigated	510
Fatal	2
Property Damage	391
Injury	84
Other	285
Alarms Answered	1954
Arrests	
Adult	802
Juvenile	140
MV Summons Issued	1625
Parking Tickets Issued	66
Assaults	26
Assists to Fire Dept.	562
Assist to Other PDs	279
Bomb Threats	5
Assists to Utilities	32
Animal Complaints	290
Burglary	38
Civil	64
Disorderly	191
Dog Complaints	587
Family Offense Calls1	42
Found Property	95
Fraud/Counterfeit	7
Gun Complaints	27
Harassment Incidents	44
Highway Conditions	314
Littering Complaints	36
MV Complaints	60
Phone Call Complaints	104
Lost Property	61
Rescue Call Assists	517
Robberies	I
Service Calls	356
Sex Offenses	3
Suicide	1
Sudden Deaths	6
Suspicious Person/Vehicle	429
Theft Incidents	350
Truants	7
Town Ordinance Violations	7
Vandalism	339

# Bedford Building/Health Departments William E. Hallock, CBO Code/Health Official Wayne A. Richardson, CBO Code/Health Inspector

347 new residential dwelling units were approved for occupancy in 1997 with 733 building permits issued. Permits issued cover a range of projects from garden sheds to multifamily apartments to major office renovations with a major portion devoted to new residential construction with a rebirth of activity in condominium development as well as Bedford's first apartment complex consisting of 204 units.

At the beginning of this year, the Town amended its ordinances to adopt and enforce the current national codes for construction. This is an ongoing process where construction codes are revised in an effort to remain current and adopted every three years. Bedford follows suit and amends their ordinances to keep pace with changes in construction. The Town is also fortunate to have two building code officers who hold Bachelor of Science Degrees and are certified as Building Code Officials by the Council of American Building Officials.

Since 1991, the Town has been self-inspecting and is responsible for public health in all food service establishments, nursing homes, preschools, foster homes, daycare centers, public kitchens and temporary food services. Although the primary function of this office is food handling inspections, we also respond to complaints regarding failed septic systems, housing complaints for rental property and review drawings submitted for all new food service establishments.

			1	OWN Build	OF BE		D				
			١	lew-Fa			ıg				
	1987	1988	1989	1990	1991	1992	1993	1994	1995	1996	1997
Single	125	61	57	53	87	117	142	135	139	160	150
Duplex	0	0	0	0	0	0	0	2	2	5	6
Condos	0	0	0	0	0	0	0	0	0	0	64
Apartments	0	0	0	0	0	0	0	0	0	204	(
TOTAL	125	81	57	53	87	117	142	137	141	369	220
Certificate of Occupancy											
	1987	1988	1989	1990	1991	1992	1993	1994	1995	1998	1997
Single	1987	1988	1989	1990 77	1991	1992	1993	1994	1995	1998	
Single Duptex	1987	1988	1989			104	1993	1994	1995	1998	133
				77	83	104 0					133
Duplex	0	0	0	77 0	83 0	104 0 0	0	0	0	0	1997 133 5 204

#### TAX COLLECTOR'S REPORT

Fiscal Year Ended December 31, 1997 Uncollected Taxes Beginning of Year

	1997	1996	1995
Property Taxes		\$1,294,661.75	
Land Use Change		86,280.00	
Yield Taxes		147.00	\$866.66
Utilities (Sewer)		109,928.22	*******
Revenues Committe	ed This Year		
Property Taxes	\$25,703,654.09		
Land Use Change	\$404,790.00		
Yield Taxes	\$9,940.00		
Utilities	\$426,499.07		
Overpayment			
Property Taxes	\$26,749.70		
Interest Collected			
on deliquent taxes	\$19,684.56	\$67,244.22	
TOTAL	\$26,591,317.42	\$1,558,261.19	\$866.66
Remitted to Treasur	rer During Fiscal Ye	ar	
Property Taxes	\$24,521,802.81	\$1,056,033.28	
Land Use Change	224,190.00	86,280.00	
Yield Taxes	\$9,806.00		
Utilities	294,975.29	102,585.86	
Interest	19,684.56	67,244.22	
Conversion to Lien		241,294.58	866.66
Abatements Made		ŕ	
Property Taxes	\$17,378.82	1,162.92	
Utilities	\$28,561.53	3,513.33	
Deeded	75.56	ŕ	
Uncollected Taxes E	nd of Year		
Land Use Change	180,600.00		
Property Taxes	1,191,146.60		
Yield Taxes	134.00	147.00	
Utilities	102,962.25		
TOTAL	\$26,591,317.42	\$1,558,261.19	\$866.66

#### **TOWN CLERK/TAX COLLECTOR**

Edith P. Schmidtchen

As I write this review of the past year, I cannot help reflecting back on 30 years ago. I worked for the Town Clerk/Tax Collector in her home off her dining room table for 5 years. In 1968 we moved to what is now the Marconi Museum and thus began my career working for the Town of Bedford. Like any profession, it has had its This year has seen ups and downs. unprecedented growth and many changes in the make-up of the Town. The population continues to increase by leaps and bounds and our ability to keep up with the workload is severely strained. We are working with the computer programmers to enhance our abilities to do registrations by mail which will be a wonderful service for the Townspeople.

It is getting increasingly difficult to quote prices over the telephone. Please bring your papers in, and we will advise you of the cost to register. If you are doing any vehicle transactions, please remember to bring your current registrations with you. This will be very helpful and will also save time. If you have any problems and can't come in personally, give us a call at 472-3550.

**DON'T FORGET**; Dog licenses are due to be renewed by June 1, 1998.

Finance Director, Keith Hickey; Town Manager, Artie Robersen; and Police Operations Director, Dave Gladu prepare pancakes and eggs at the Employee Christmas Breakfast

#### **TOWN CLERK'S REPORT**

AUTOMOBILE ACCOUNT DEBITS	
DEBITS	\$2,372,552.00
CREDITS Remitted to Treasurer	
	\$2,372,552.00
	, , , , , , , , , , , , , , , , , , , ,
MISCELLANEOUS ACCOUNTS	
DEBITS	
AUTO TITLES	\$ 7,596.00
UCC FILINGS	7,735.74
CERTIFIED COPIES	4,962.00
MARRIAGE LICENSES	4,005.00
POLE LICENSES	90.00
DREDGE & FILL	276.93
ARTICLES OF AGREEMENT	65.00
DECALS	37,072.50
MISCELLANEOUS	539.03
TOTAL DEBITS:	62,342.20
CREDITS REMITTED TO TREASURER:	62,342.20
DOG LICENSE ACCOUNT	
DEBITS	
1996 LICENSES ISSUED	281.00
1996 LICENSE PENALTIES	8.00
1997 LICENSES ISSUED	13,344,50
1997 LICENSE PENALTIES	400.00
DOG VIOLATIONS	500.00
TOTAL DEBITS:	\$14,533.50
CREDITS REMITTED TO TREASURER	14,533.50
FILING FEES	
DEBITS	
MARCH	4.00
CREDITS REMITTED TO TREASURER	4.00

TOTAL REMITTED TO TREASURER 2,449,431.70

Respectfully Submitted, Edith P. Schmidtchen, Town Clerk/Tax Collector



# ANNUAL REPORT OF REVENUES COLLECTED, EXPENSES PAID, & UNCOLLECTED REVENUES FOR THE PERIOD ENDING 12-31-98

# **Balance of Unexpended Trust Fund Revenues January 1, 1997**

Checking Account Trustee Checking	49.78	
Cumulative Account Revenue Bala	nces	
Library Funds	760.37	
Church Funds	1,238.37	
Speaking Funds	443.38	
Cemetery Funds	2,150 47	
	4,592.59	
Revenues Collected in 1997		
Interest - Speaking Funds	113.82	
Interest - Library Funds	344.84	
Interest - Church Fund	536.31	
Interest - Cemetery Funds	1,127 17	
	2,122.14	
Total Cash and Revenues		6,764.51
Less: Expenses Paid		
Town of Bedford	1,863 54	
McKelvie School Speaking Contest	411.00	
Bedford Ctr. Old Cemetery Assoc.	264 50	
Bedford Library	760.37	
Bedford Presbytarian Church	1,238,37	
Tanglewood Gardens	0.00	
Account Fees - Speaking Cking	8 00	
Total Expenses	4,545 78	
Total Cash and Revenues Less	Expenses	2,218.73

# **Balance of unexpended Trust Fund Revenues December 31, 1997**

Checking Accounts Trustee Checking Total Checking	41 78 41.78	
Cumulative Account Revenue Bal	ances	
Prize Speaking Fund Revenue	146 20	
Library Funds Revenue	344 84	
Church Fund Revenue	<b>53</b> 6.31	
Cemetery Funds Revenue	1,149 60	
	2,176 95	
Ending Balance		2,218.73

## Trust and Capital Reserve Fund Totals as of December 31, 1997

Capital Reserve Funds ( Princi	pal and Revenue)
Route 3	
School Cap. Rsv.	140,558.93
Generator	108,061.34
Landfill	21,370.24
Fire Apparatus	425,461.87
Trf. Station Eq.	128,838.04
Public Works Ea	54,916.30
School Mnt	1,906.45
Conserv Comm	31,129 88
250th Anniversary	263,133.12
Total Capital Res	6.118 67 serves 1,181,494 84
Total Principal	
Total Revenues	984,927.62
Total Principal and Re	196 567 22
rotal Fillicipal and Re	venue 1,181,494 84
Total Trust Funds	
Principal	39,455.00
Revenues	2 176 95
	41,631 95
Grand Total	
Capital Reserve Funds	1,181,494 84
Trust Funds	41 631 95
	1,223,126 79
	Loyd Dollins
	David E. Matta
	Roy Stewart
	Trustees of Trust Fund

### TAX COLLECTOR'S REPORT Summary of Tax Sales/Tax Lien Accounts Fiscal Year Ended December 31, 1997

DEBITS				
Tax sales or Liens from	1996	1995	1994	Prior
Balance of Unredeemed Taxes	\$265,949	\$218,453		\$ 82,921
Liens Executed Fiscal Year		,	,-/>	002,721
Int/Cost/Coll After Lien Exec.	\$ 7,066	\$32,822	\$37,035	\$132,503
		,		<b>4102</b> ,505
Total Debits	\$273,015	\$251,275	\$145,615	\$115,424
	,	,	,	0110,121
CREDITS - Remittance to Tre	asurer Du	ing Fiscal	Year	
Redemptions	\$104,142	\$134,525	\$93,398	\$61,819
Int/Costs After Lien Exec	\$ 7,066	\$32,822	\$37,035	\$32,503
Abatements Unredeemed Taxes		\$ 2,664		<b>452,565</b>
Deeded to Town End of Year	\$ 197	\$191	\$192	\$113
Unredeemed Liens End of Year	\$161,609	\$81,071	\$14.988	\$20,988
	.,	,		V20,700
Total Credits	\$273,015	\$251,275	\$145,615	\$115,424
	,,,,,,		W 10,015	WIIJ, 744

# REPORT OF THE TRUST FUNDS OF THE TOWN OF BEDFORD ON DECEMBER 31, 1997

						M	-10		i		INCOME		
			ā	Balance	New	S	Capital	Balance	Balance	è	A	*******	1
NAME OF TRUST FUND PURPOSE  OF FUND	N C	INVESTED	% RATE	Year	Created	Or (Losses) C	Dividend	Year	Year	Rate	Earned	Expended	Balance
Cemetery		NHPDIP	Var.	20.00	00.0	00.00	00.00	50.00	0.25	VAR.	2.70	0.25	2.70
Cemetery		NHPDIP	Var.	20 00	00'0	00:00	0.00	20.00	0.25	VAR.	2 70		2.70
Cemetery		NHPDIP	Var.	50.00	0.00	0.00	0.00	50.00	0.25	VAR.	2.70	0.25	2.70
Cemetery		AIGGHN	Var.	20.00	00.0	00.0	8 6	00.00	0.25	Z Z Z Z	2.70		2.70
Cemetery		NHPDIP	Var	00 05	800	000	000	50.00	0.25	VAR	2.70		2.70
Sarah L Witherspoon Cemetery		NHPDIP	Var	20 00	000	000	000	50 00	0 25	VAR	2.70		2.70
		NHPDIP	Var.	50.00	00.0	00 0	0.00	20 00	0 25	VAR	2.70		2.70
Cemelery		NHPDIP	Var.	50.00	00:0	00:0	00 0	50.00	0 25	VAR.	2.70		2.70
			Totals	450.00	0.00	00.0	0.00	450.00	2.26		24.27	2.26	24.27
Cemetery		NHPDIP	Var.	100.00	00.00	00.00	000	100.00	11.72	VAR	5.36	11.72	5.36
Cemetery		NHPDIP	Var.	100.00	00'0	00.0	0.00	100.00	11.72	VAR	5.36	•	5.36
Cemetery		NHPDIP	Var.	100.00	00:0	00.00	00.0	100.00	11.72	VAR	5.36	•-	5.36
Cemetery		AIGAHN	Var.	100.00	00'0	0.00	00:00	100.00	11.72	VAR	5.36		5.36
Cemetery		NHPDIP	Var.	100 00	00'0	00.00	00.0	100.00	11 72	VAR	5.36	•	5.36
Cemetery		NHPDIP	Var.	100 00	00'0	000	00 0	100 00	11 72	VAR	5.36	•	5.36
Cemetery		NHPDIP	Var	100 00	0.00	00 0	0.00	100.00	11 72	VAR	5.36	_	5.36
Cemetery		NHPDIP	Var	100.00	000	000	00 0	100 00	11 72	VAR	5.36	•	5.36
Cemetery		NHPDIP	Var	100.00	0.00	00.00	000	100.00	11 72	VAR	5.36		5.36
Cemetery		NHPDIP	Var.	100.00	00:00	000	00 0	100 00	11 72	VAR	5.36		5.36
Cemetery		NHPDIP	Var	100 00	0.00	00 0	000	100 00	11 72	VAR	5.36		5.36
Cemetery		NHPDIP	Var	100 00	00.0	000	000	100 00	11 72	VAR	5.36		5.36
Cemetery		NHPDIP	Var	100 00	00:0	00 0	000	100 00	11 72	VAR:	536		5.36
Cemetery		NHPDIP	Var	100 00	000	00.00	000	100.00	. 11 /2	VAK	5.36		5.36
Cemetery		NHPOIP I I I I	Var.	100.00	000	0.00	000	100.00	27 11	VAR.	ان این بر		5.36
Cemetery		NHPDIP	Var.	100.00	0.00	0.00	00.0	00.001	27.71	. K	0.50		0.50
Cemetery		NHPDIP	Var.	100.00	0.00	9 6	0.00	00.001	27.11	VAK.	5.36		5.36
Cemetery		MHPDIP	Var	100.00	0.00	0.00	00.0	100.00	11.72	AA S	5.35		5.35
Cemetery		diOdHN	Var.	100.000	0.00	000	0.0	00.001	27.11	YAK.	ָהָ נְי		0.50
Cemetery		MHPDIP	Var.	100.00	0.00	0.00	8.0	00.001	27.11	VAR.	5.35		0.30
Cemetery		diQdHN.	Var.	100.00	0.00	0.00	90.0	00.001	27.11	VAR.	5.50		0.0 00.1
Cemetery		ALCAL I	Var.	00.001	0.00	00.0	9.0	100.00	27.11	VAR.	0.00	11.72	0.00
		TOTAL S	var.	00.00	000	0.00	3 6	00.00	11.72		0.00	,	9000
Edward E. Schneider Cemetery		TOTAL TOTAL	Var.	00.00	000	3 6	3 6	00.00	11.72	244	3.30		0.00 ac. n
Cemelery		יום בייון מיניין		00.001	8.0	0.00	3 6	00.00	11.72		20.0		36.7
Cemetery			, vai.	00.00	8 6	8.6	8 6	00.00	11.72	740	1 C	·	. r
Cemetery		aidahin	/ var.	00.00	800	00.0	00.0	1000	11 72	VAR	5.36		5.36
				9000	000	8		00.00	11 72	4	7. 7.	•	5. 28
Cemetery		AICHN	. va.	00.00	8 6	00.0	8 8	100.00	11.72	VAR	38.0		5.36
Cemetery				3 5	8 6	8.0	9 6	00.00	4.1.1				) i
		ALCHA I	var.	00:001	0.00	0.00	000	00 001	11.72	VAK.	5 36		5.36
Charles P Woodbury Cemetery		diOdHN:	Var.	100.00	000	00.00	0.00	100:00	11.72	VAR.	5.36		5.36
Cemetery		MHPOID	Var.	100.00	0.00	0.00	0.00	100 00	11.72	VAR	5 36		5.36
		NHPDIP	Var	100.00	0.00	000	0.00	100.00	11.72	VAR	5 36		5.36
Jennie R. Clapp (&58-59-60) Cemetery		NHPDIP	Var.	400.00	0.00	0.00	0.00	400 00	46.90	VAR	21 44	46.90	21.44
		NHPDIP	Var.	100.00	0.00	000	00 0	100 00	11 72	VAR	5 36		5.36
Mrs. J. G Dunnington Cemetery		NHPDIP	Var.	100.00	00'0	00.0	0.00	100.00	11 72	VAR.	5.36		5.36
Gillis & Helen French Cemetery		NHPDIP	Var.	100.00	000	000	00'0	100 00	11.72	VAR	5 36		5.36
Cemetery		NHPDIP	Var.	100.00	0.00	000	000	100 00	11.72	VAR	5.36	11.72	5.36
Cemetery		NHPDIP	Var.	100.00	0.00	000	00.0	100.00	11.72	VAR	5.36		5.36

# REPORT OF THE TRUST FUNDS OF THE TOWN OF BEDFORD ON DECEMBER 31, 1997 (continued)

	Cameley   NHPDIP   Var   10000 000 000 000 11000   1117   VAR					•	Balance		PRINCIPAL Gains C	Capital	Balance	Balance		INCOME		
Base	18 MeLain         Correctedy         H-PDIP         Var         100 00         0.00         0.00         100 00         117 2           Lesilie         Correctedy         H-PDIP         Var         100 00         0.00         0.00         100 00         117 2           Lesilie         Correctedy         H-PDIP         Var         100 00         0.00         0.00         100 00         117 2           Lesilie         Correctedy         H-PDIP         Var         100 00         0.00         0.00         117 2           Lesilie         Correctedy         H-PDIP         Var         100 00         0.00         0.00         117 2           Lesilie         Correctedy         H-PDIP         Var         100 00         0.00         0.00         117 2           Lesilie         Correctedy         H-PDIP         Var         100 00         0.00         0.00         117 2           Lesilie         Correctedy         H-PDIP         Var         100 00         0.00         0.00         117 2           Lesilie         Correctedy         H-PDIP         Var         100 00         0.00         0.00         117 2           Lesilie         Correctedy         H-PDIP		NAME OF TRUST FUND	PURPOSE OF FUND	HOW		Beginning Year	Funds Created		Gain Dividend	End Year	Beginning Year	% Rate		Amount	Ending Balance
Received         Commentary         HEPOPP         Val.         (1000)         0.00         0.00         1100         1172         VAR         5.98         1172           Echelie         Commentary         HEPOPP         Var.         (1000)         0.00         0.00         1100         1172         VAR         5.98         1172           Elevation         Commentary         HEPOPP         Var.         (1000)         0.00         0.00         1100         1172         VAR         5.98         1172           Elevation         Commentary         HEPOPP         Var.         (1000)         0.00         0.00         1172         VAR         5.98         1172           List Hodgaman         Commentary         HEPOPP         Var.         (1000)         0.00         0.00         1000         1172         VAR         5.98         1172           List Hodgaman         Commentary         HEPOPP         Var.         (1000)         0.00         0.00         0.00         1172         VAR         5.98         1172           List Hodgaman         Commentary         HEPOPP         Var.         (1000)         0.00         0.00         0.00         1171         VAR         5.98 <t< td=""><td>Ke McFedden         Cemerky         NHFDIP         Var         10000         0.00         0.00         100         1172           Lesien         Cemerky         NHFDIP         Var         10000         0.00         0.00         100         1172           Lesien         Cemerky         NHFDIP         Var         10000         0.00         0.00         100         1172           Lebison         Cemerky         NHFDIP         Var         10000         0.00         0.00         100         1172           Lebison         Cemerky         NHFDIP         Var         10000         0.00         0.00         100         1172           Lebison         Cemerky         NHFDIP         Var         10000         0.00         0.00         100         1172           Lebison         Cemerky         NHFDIP         Var         10000         0.00         0.00         100         1172           Lebison         Cemerky         NHFDIP         Var         10000         0.00         0.00         100         1172           Lebison         Cemerky         NHFDIP         Var         10000         0.00         0.00         1172           Lebison         C</td><td>41.</td><td>Albert B. McLain</td><td>Cemetery</td><td>NHPDIP</td><td>Var</td><td>100.00</td><td>00.00</td><td>00.0</td><td>000</td><td>100 00</td><td>11.72</td><td>VAR</td><td>5.36</td><td>11.72</td><td>5.36</td></t<>	Ke McFedden         Cemerky         NHFDIP         Var         10000         0.00         0.00         100         1172           Lesien         Cemerky         NHFDIP         Var         10000         0.00         0.00         100         1172           Lesien         Cemerky         NHFDIP         Var         10000         0.00         0.00         100         1172           Lebison         Cemerky         NHFDIP         Var         10000         0.00         0.00         100         1172           Lebison         Cemerky         NHFDIP         Var         10000         0.00         0.00         100         1172           Lebison         Cemerky         NHFDIP         Var         10000         0.00         0.00         100         1172           Lebison         Cemerky         NHFDIP         Var         10000         0.00         0.00         100         1172           Lebison         Cemerky         NHFDIP         Var         10000         0.00         0.00         100         1172           Lebison         Cemerky         NHFDIP         Var         10000         0.00         0.00         1172           Lebison         C	41.	Albert B. McLain	Cemetery	NHPDIP	Var	100.00	00.00	00.0	000	100 00	11.72	VAR	5.36	11.72	5.36
Connection   March	Reserve         Connectory         NHPDIP         Var         10000         0.00         0.00         0.00         1172           Essilve         Connectory         NHPDIP         Var         10000         0.00         0.00         10000         1172           Helbrook         Connectory         NHPDIP         Var         10000         0.00         0.00         10000         1172           Helbrook         Connectory         NHPDIP         Var         10000         0.00         0.00         10000         1172           In Hodgman         Connectory         NHPDIP         Var         10000         0.00         0.00         10000         1177           In Hodgman         Connectory         NHPDIP         Var         10000         0.00         0.00         1000         1177           In Hodgman         Connectory         NHPDIP         Var         10000         0.00         0.00         1000         1177           In Hodgman         Connectory         NHPDIP         Var         10000         0.00         0.00         1000         1177           In Hodg         Connectory         NHPDIP         Var         10000         0.00         0.00         1177 </td <td></td> <td>Hicks &amp; McFadden</td> <td>Cemetery</td> <td>NHPDIP</td> <td>Var</td> <td>100 00</td> <td>000</td> <td>00:00</td> <td>0.00</td> <td>100.00</td> <td>11 72</td> <td>VAR</td> <td>5 36</td> <td>11.72</td> <td>5.36</td>		Hicks & McFadden	Cemetery	NHPDIP	Var	100 00	000	00:00	0.00	100.00	11 72	VAR	5 36	11.72	5.36
Expension	Labeline		A J. McKelvie	Cemetery	NHPDIP	Var	100.00	00:0	000	00:0	100 00	11 72	VAR	536	11.72	5.36
Publication   Commentary   Hispidia   Var   10000   0.00   0.00   10000   1172   VAR   5.56   VAR	Helbrook		John Lestie	Cemetery	NHPDIP	\ var	100 00	000	000	000	100 00	11 72	VAR	5.36	11.72	5.36
Consider	E Hodgman         Cemelory         NHPDIP         Var         10000         0.00         0.00         10000         1172           Est Callele         Commetry         NHPDIP         Var         10000         0.00         0.00         10000         1172           et Callele         Commetry         NHPDIP         Var         10000         0.00         0.00         10000         1172           et Callele         Commetry         NHPDIP         Var         10000         0.00         0.00         10000         1177           at A Banham         Commetry         NHPDIP         Var         10000         0.00         0.00         10000         1177           at A Banham         Commetry         NHPDIP         Var         10000         0.00         0.00         1000         1177           at A Banham         Commetry         NHPDIP         Var         10000         0.00         0.00         1000         1177           brust & Ashad         Commetry         NHPDIP         Var         10000         0.00         0.00         1177           Sweet         Commetry         NHPDIP         Var         15000         0.00         0.00         1175		Anna Holbrook	Cemetery	NHPDIP	Var	100 00	00 0	000	000	100 00	11 72	VAR	5 36	11 72	5.36
Centrelly (Act Hologona Centrelly (Act Hologon One) 0.00 0.00 0.00 0.00 0.00 0.00 0.00 0.	C. Schäligte         Comeday         NH-PDIP         Var         10000         000         000         1000         1172           st.C. Ellocad         Comeday         NH-PDIP         Var         10000         000         000         10000         1172           st.C. Ellocad         Comeday         NH-PDIP         Var         10000         000         000         10000         1177           st. Bennett (\$57)         Comeday         NH-PDIP         Var         10000         000         000         1000         1177           st. Hodgman         Comeday         NH-PDIP         Var         10000         000         000         1000         1177           st. Hodgman         Comeday         NH-PDIP         Var         10000         000         000         1000         1177           st. Hodgman         Comeday         NH-PDIP         Var         10000         000         000         1000         1177           st. Hodgman         Comeday         NH-PDIP         Var         15000         000         000         1000         1177           st. Long         Comeday         NH-PDIP         Var         15000         000         000         1000         11		Grace B Hodgman	Cemetery	NHPDIP	Var	100.00	00.00	000	00'0	100 00		VAR	5 36	11 72	5.36
Registed         Cornected         Hi-PDIP         Var         10000         0.00         0.00         1177         V/R         5.36         1172           at f. Hedgeman         Cornected         Hi-PDIP         Var         10000         0.00         0.00         1100         1177         V/R         5.36         1172           at f. Hedgeman         Cornected         Hi-PDIP         Var         10000         0.00         0.00         1100         1177         V/R         5.36         1172           at f. Harban         Cornected         Hi-PDIP         Var         10000         0.00         0.00         1100         1177         V/R         5.36         1172           at f. H. Harban         Cornected         Hi-PDIP         Var         10000         0.00         0.00         1177         V/R         1172 <td< td=""><td>  Second Cornetcy   H-PDIP   Var   10000 000 000 000 10000 1177    </td><td></td><td>John C Schaller</td><td>Cemetory</td><td>NHPDIP</td><td>Var</td><td>100 00</td><td>00 0</td><td>000</td><td>00 0</td><td>100 00</td><td></td><td>VAR</td><td>5 36</td><td>11 72</td><td>5.36</td></td<>	Second Cornetcy   H-PDIP   Var   10000 000 000 000 10000 1177		John C Schaller	Cemetory	NHPDIP	Var	100 00	00 0	000	00 0	100 00		VAR	5 36	11 72	5.36
It Hodgman	17.1   17.1		Forrest C Blood	Cemetery	NHPDIP	Var	100 00	00 0	00 0	00.00	100 00		VAR	5 36	11 72	5.36
Intervention of the connector of t	At Sheet         Cemetary         NHPDIP         Var.         100 00         000         000         000         000         000         100 00         117 11           at Januar         Cemetary         NHPDIP         Var.         100 00         000         000         100 00         117 11           at Januar         Cemetary         NHPDIP         Var.         100 00         000         000         100 00         117 11           th Hodgman         Cemetary         NHPDIP         Var.         100 00         000         000         100 00         117 11           th Hodgman         Cemetary         NHPDIP         Var.         100 00         000         000         100 00         117 11           thy Kech         Cemetary         NHPDIP         Var.         150 00         000         000         100 00         117 31           thy Kech         Cemetary         NHPDIP         Var.         150 00         000         000         117 39           thy Kech         Cemetary         NHPDIP         Var.         150 00         000         000         117 39           thy Kech         Cemetary         NHPDIP         Var.         150 00         000         000		Arthur M Hodgman	Cemetery	NHPDIP	Var	100.00	00:00	00'0	00 0	100 00		VAR	5.36	11 72	5.35
Part	Exempt (8.57)         Cometary         HHPDIP         Var         100 00         000         000         000         1171           Fey H Jammor         Cometary         HHPDIP         Var         100 00         000         000         100 00         1171           Fey H Jammor         Cometary         HHPDIP         Var         100 00         000         000         100 00         1171           Fey H Jammor         Cometary         HHPDIP         Var         100 00         000         000         100 00         1171           Hykoch         Cemetary         HHPDIP         Var         150 00         000         000         100 00         1171           Hust & Almore         Cemetary         HHPDIP         Var         150 00         000         000         100         1175           Hust & Almore         Cemetary         HHPDIP         Var         150 00         000         000         1175           Bar & Barr         Cemetary         HHPDIP         Var         150 00         000         000         1175           Al & Siell         Cemetary         HHPDIP         Var         150 00         000         000         1175           Bar & Calligon		Robert A Hanham	Cemetery	NHPDIP	Var.	100.00	00 0	000	0.00	100 00		VAR	5 36	11.72	5.35
The Hedgman         Cemetary         HHPDIP         Var         10000         0.00         0.00         1171         VAR         5.56         1172           In the Hedgman         Cemetary         HHPDIP         Var         10000         0.00         0.00         1171         VAR         5.56         1172           In the Hodgman         Cemetary         HHPDIP         Var         10000         0.00         0.00         1171         VAR         5.56         1172           Hykoch         Cemetary         NHPDIP         Var         10000         0.00         0.00         1171         VAR         5.56         1172           Hykoch         Cemetary         NHPDIP         Var         15000         0.00         0.00         1171         VAR         5.56         1172           Abwell         Camerary         NHPDIP         Var         15000         0.00         0.00         1171         VAR         8.02         17.59           Abwell         Camerary         NHPDIP         Var         15000         0.00         0.00         1171         VAR         8.02         17.59           Abwell         Camerary         NHPDIP         Var         15000         0.00 </td <td>The Program Cemetry HyPDIP Var 10000 000 000 000 100 1171  The Medical Cemetry HyPDIP Var 10000 000 000 000 100 000 1171  Thy Kech Cemetry HyPDIP Var 10000 000 000 000 100 00 1171  Thy Kech Cemetry HyPDIP Var 10000 000 000 000 100 1171  Thy Kech Cemetry HyPDIP Var 15000 000 000 100 1171  Thy Kech Cemetry HyPDIP Var 15000 000 000 150 00 1759  The Sea Bash Cemetry HyPDIP Var 15000 000 000 100 1759  The Sea Bash Cemetry HyPDIP Var 15000 000 000 17500 1759  The Sea Bash Cemetry HyPDIP Var 15000 000 000 000 17500 1759  The Sea Bash Cemetry HyPDIP Var 15000 000 000 000 17500 1759  The Sea Bash Cemetry HyPDIP Var 15000 000 000 000 17500 1759  The Sea Bash Cemetry HyPDIP Var 15000 000 000 000 17500 1759  The Sea Bash Cemetry HyPDIP Var 15000 000 000 000 17500 1759  The Sea Bash Cemetry HyPDIP Var 15000 000 000 000 17500 1759  The Sea Bash Cemetry HyPDIP Var 15000 000 000 000 17500 1759  The Sea Bash Cemetry HyPDIP Var 15000 000 000 000 17500 1759  The Sea Bash Cemetry HyPDIP Var 15000 000 000 000 17500 1759  The Sea Bash Cemetry HyPDIP Var 15000 000 000 000 17500 1759  The Sea Bash Cemetry HyPDIP Var 15000 000 000 000 000 17500 1759  The Sea Bash Cemetry HyPDIP Var 15000 000 000 000 000 17500 1759  The Sea Bash Cemetry HyPDIP Var 15000 000 000 000 000 17500 1759  The Sea Bash Cemetry HyPDIP Var 15000 000 000 000 000 17500 1759  The Howard Cemetry HyPDIP Var 15000 000 000 000 000 17500 1759  The Howard Cemetry HyPDIP Var 15000 000 000 000 000 17500 1759  The Howard Cemetry HyPDIP Var 15000 000 000 000 000 17500 1759  The Howard Cemetry HyPDIP Var 15000 000 000 000 000 17500 1759  The Howard Cemetry HyPDIP Var 15000 000 000 000 000 17500 1759  The Howard Cemetry HyPDIP Var 15000 000 000 000 000 17500 1759  The Howard Cemetry HyPDIP Var 15000 000 000 000 000 17500 1759  The Howard Cemetry HyPDIP Var 15000 000 000 000 000 17500 1759  The Howard Cemetry HyPDIP Var 15000 000 000 000 000 17500 1759  The Howard Cemetry HyPDIP Var 15000 000 000 000 000 17500 17500 17500 17500 17500 17500 17500 17500 17500 17500 17500 17500 1750</td> <td></td> <td>Arthur J Bennett (8 57)</td> <td>Cemetery</td> <td>NHPDIP</td> <td>Var</td> <td>200 00</td> <td>00 0</td> <td>000</td> <td>000</td> <td>200 00</td> <td></td> <td>VAR</td> <td>10 72</td> <td>23 45</td> <td>10.71</td>	The Program Cemetry HyPDIP Var 10000 000 000 000 100 1171  The Medical Cemetry HyPDIP Var 10000 000 000 000 100 000 1171  Thy Kech Cemetry HyPDIP Var 10000 000 000 000 100 00 1171  Thy Kech Cemetry HyPDIP Var 10000 000 000 000 100 1171  Thy Kech Cemetry HyPDIP Var 15000 000 000 100 1171  Thy Kech Cemetry HyPDIP Var 15000 000 000 150 00 1759  The Sea Bash Cemetry HyPDIP Var 15000 000 000 100 1759  The Sea Bash Cemetry HyPDIP Var 15000 000 000 17500 1759  The Sea Bash Cemetry HyPDIP Var 15000 000 000 000 17500 1759  The Sea Bash Cemetry HyPDIP Var 15000 000 000 000 17500 1759  The Sea Bash Cemetry HyPDIP Var 15000 000 000 000 17500 1759  The Sea Bash Cemetry HyPDIP Var 15000 000 000 000 17500 1759  The Sea Bash Cemetry HyPDIP Var 15000 000 000 000 17500 1759  The Sea Bash Cemetry HyPDIP Var 15000 000 000 000 17500 1759  The Sea Bash Cemetry HyPDIP Var 15000 000 000 000 17500 1759  The Sea Bash Cemetry HyPDIP Var 15000 000 000 000 17500 1759  The Sea Bash Cemetry HyPDIP Var 15000 000 000 000 17500 1759  The Sea Bash Cemetry HyPDIP Var 15000 000 000 000 17500 1759  The Sea Bash Cemetry HyPDIP Var 15000 000 000 000 000 17500 1759  The Sea Bash Cemetry HyPDIP Var 15000 000 000 000 000 17500 1759  The Sea Bash Cemetry HyPDIP Var 15000 000 000 000 000 17500 1759  The Sea Bash Cemetry HyPDIP Var 15000 000 000 000 000 17500 1759  The Howard Cemetry HyPDIP Var 15000 000 000 000 000 17500 1759  The Howard Cemetry HyPDIP Var 15000 000 000 000 000 17500 1759  The Howard Cemetry HyPDIP Var 15000 000 000 000 000 17500 1759  The Howard Cemetry HyPDIP Var 15000 000 000 000 000 17500 1759  The Howard Cemetry HyPDIP Var 15000 000 000 000 000 17500 1759  The Howard Cemetry HyPDIP Var 15000 000 000 000 000 17500 1759  The Howard Cemetry HyPDIP Var 15000 000 000 000 000 17500 1759  The Howard Cemetry HyPDIP Var 15000 000 000 000 000 17500 1759  The Howard Cemetry HyPDIP Var 15000 000 000 000 000 17500 1759  The Howard Cemetry HyPDIP Var 15000 000 000 000 000 17500 17500 17500 17500 17500 17500 17500 17500 17500 17500 17500 17500 1750		Arthur J Bennett (8 57)	Cemetery	NHPDIP	Var	200 00	00 0	000	000	200 00		VAR	10 72	23 45	10.71
The Hedgman	The Hedgman		Stantey H Jamroz	Cemetery	LIHPDIP	Var	100.00	00 0	00 0	00 0	100 00		VAP.	5 36	11 72	5.35
Second Connectory   Harbolic   Var   10000	The proof		Clinton P Hodgman	Cemelery	NHPDIP	Var	100 00	00 0	00 0	000	100 00		CAN.	5 36	11 72	5 35
System	Hykoch Cometery   NHPDIP   Var.   10000 000 000 15000 1731   17346		Bessie M. Hood	Cemetery	NHPDIP	Var	100.00	000	00 0	000	100 00		VAR	5 36	11.72	5.35
Sewest	Second Commetery   NHPDIP   Var.   150 00 000 000   150 00   17 59		Dorothy Koch	Cemetery	NHPDIP	Var.	100.00	00 0	0.00	00.0	100.00		VAR	5.36	11.72	5.35
Example   Cernstery   NHPDIP   Var.   150.00   0.00   0.00   1759   VAR.   8.02   VAR.   8.02   1759   VAR.   8.02   VAR.   8.	6 Sweet         Cemetery         NHPDIP         Var.         150.00         0.00         0.00         150.00         17.59           e.f. Cage         Cemetery         NHPDIP         Var.         150.00         0.00         0.00         150.00         17.59           erine E. Bart         Cemetery         NHPDIP         Var.         150.00         0.00         0.00         150.00         17.59           aria E. Bart         Cemetery         NHPDIP         Var.         150.00         0.00         0.00         17.59           ge H. Wiggin         Cemetery         NHPDIP         Var.         150.00         0.00         0.00         17.59           ge H. Wiggin         Cemetery         NHPDIP         Var.         150.00         0.00         0.00         17.59           d.G. Tillson         Cemetery         NHPDIP         Var.         200.00         0.00         0.00         17.59           and A. Paten         Cemetery         NHPDIP         Var.         200.00         0.00         0.00         170.00         17.59           ans C. Burns         Cemetery         NHPDIP         Var.         200.00         0.00         0.00         120.00         170.00         17.59	349-(	0013				00.000	0.00	0.00	0.0	00.0009	703.46		321.53	703.46	321.53
e.f. Cage         Cometety         NHPDIP         Var.         150 00         0.00         150 00         1759         VAR.         8 02         1759           Music & Awood         Cemetety         NHPDIP         Var.         150 00         0.00         150 00         1759         VAR.         8 02         1759           Final E. Barr         Cemetety         NHPDIP         Var.         150 00         0.00         100         1759         VAR.         8 02         1759           get H. Wilgin         Cemetery         NHPDIP         Var.         150 00         0.00         0.00         1759         VAR.         8 02         1759           get H. Wilgin         Cemetery         NHPDIP         Var.         150 00         0.00         0.00         1759         VAR.         8 02         1759           get H. Wilgin         Cemetery         NHPDIP         Var.         150 00         0.00         0.00         1759         VAR.         8 02         1759           d G. Tillson         Cemetery         NHPDIP         Var.         150 00         0.00         1700         1759         VAR.         8 02         1759           d G. Tillson         Cemetery         NHPDIP <th< td=""><td>eL. Gage         Cemelery         NHPDIP         Var.         150 00         0.00         0.00         150 00         175 90           nast E. Barr         Cemelery         NHPDIP         Var.         150 00         0.00         0.00         175 90         175 90           ana E. Barr         Cemelery         NHPDIP         Var.         150 00         0.00         0.00         175 90         175 90           ge H Wiggin         Cemelery         NHPDIP         Var.         150 00         0.00         0.00         175 90         175 90           ge H Wiggin         Cemelery         NHPDIP         Var.         150 00         0.00         0.00         175 90         175 90           ge H Wiggin         Cemelery         NHPDIP         Var.         150 00         0.00         0.00         175 90         175 90           and A. Snell         Cemelery         NHPDIP         Var.         150 00         0.00         0.00         175 90         175 90           and A. Snell         Cemelery         NHPDIP         Var.         200 00         0.00         0.00         170 00         175 90           and C. Tillson         Cemelery         NHPDIP         Var.         200 00         0.00<td><del>-</del>:</td><td>David Sweet</td><td>Cemetery</td><td>NHPDIP</td><td>Var.</td><td>150.00</td><td>00:00</td><td>0.00</td><td>00.00</td><td>150.00</td><td></td><td>VAR.</td><td>8.02</td><td>17.59</td><td>8.02</td></td></th<>	eL. Gage         Cemelery         NHPDIP         Var.         150 00         0.00         0.00         150 00         175 90           nast E. Barr         Cemelery         NHPDIP         Var.         150 00         0.00         0.00         175 90         175 90           ana E. Barr         Cemelery         NHPDIP         Var.         150 00         0.00         0.00         175 90         175 90           ge H Wiggin         Cemelery         NHPDIP         Var.         150 00         0.00         0.00         175 90         175 90           ge H Wiggin         Cemelery         NHPDIP         Var.         150 00         0.00         0.00         175 90         175 90           ge H Wiggin         Cemelery         NHPDIP         Var.         150 00         0.00         0.00         175 90         175 90           and A. Snell         Cemelery         NHPDIP         Var.         150 00         0.00         0.00         175 90         175 90           and A. Snell         Cemelery         NHPDIP         Var.         200 00         0.00         0.00         170 00         175 90           and C. Tillson         Cemelery         NHPDIP         Var.         200 00         0.00 <td><del>-</del>:</td> <td>David Sweet</td> <td>Cemetery</td> <td>NHPDIP</td> <td>Var.</td> <td>150.00</td> <td>00:00</td> <td>0.00</td> <td>00.00</td> <td>150.00</td> <td></td> <td>VAR.</td> <td>8.02</td> <td>17.59</td> <td>8.02</td>	<del>-</del> :	David Sweet	Cemetery	NHPDIP	Var.	150.00	00:00	0.00	00.00	150.00		VAR.	8.02	17.59	8.02
Second Conneiery   NHPDIP   Var.   150 00 000 000 150 00   175 90   NAR.   8 02   175 90   NAR.   100   1	Purst & Atwood         Cemetery         NHPDIP         Var.         150 00         000         000         150 00         17 59           ana E. Barr         Cemetery         NHPDIP         Var.         150 00         000         000         150 00         17 59           erine E. Moore         Cemetery         NHPDIP         Var.         150 00         000         000         150 00         17 59           ah A. Snell         Cemetery         NHPDIP         Var.         150 00         000         000         150 00         17 59           ah A. Snell         Cemetery         NHPDIP         Var.         150 00         0.00         0.00         17 59           ah A. Snell         Cemetery         NHPDIP         Var.         150 00         0.00         0.00         150 00         17 59           and Paten         Cemetery         NHPDIP         Var.         200 00         0.00         0.00         140 69           and C. Danon         Cemetery         NHPDIP         Var.         200 00         0.00         0.00         150 00           and C. Danon         Cemetery         NHPDIP         Var.         200 00         0.00         0.00         0.00         170 00	2	Addie L. Gage	Cemetery	NHPDIP	Var.	150.00	00.00	0.00	00.00	150.00		VAR.	8.02	17.59	8.02
Each Flag         Commetery         NHPDIP         Var.         150 00         0.00         150 00         1759         VAR.         8 02         1759           rine E. Moore         Commetery         NHPDIP         Var.         150 00         0.00         0.00         150 00         1759         VAR.         8 02         1759           ge H Wilgin         Cemetery         NHPDIP         Var.         150 00         0.00         0.00         150 00         1759         VAR.         8 02         1759           a h A Snell         Cemetery         NHPDIP         Var.         150 00         0.00         0.00         1759         VAR.         8 02         1759           d C Tillson         Cemetery         NHPDIP         Var.         150 00         0.00         0.00         1759         VAR.         8 02         1759           d C Tillson         Cemetery         NHPDIP         Var.         200 00         0.00         0.00         1759         VAR.         8 02         1759           d C Tillson         Cemetery         NHPDIP         Var.         200 00         0.00         0.00         1759         VAR.         8 02         1759           d C Tillson         Cemetery </td <td>RE, Barr         Cemetery         NHPDIP         Var.         150 00         000         000         150 00         1759           g et, Wiggin         Cemetery         NHPDIP         Var.         150 00         000         000         150 00         1759           g et, Wiggin         Cemetery         NHPDIP         Var.         150 00         000         000         150 00         1759           g et, Wiggin         Cemetery         NHPDIP         Var.         150 00         000         000         1759         1759           g C, Tillson         Cemetery         NHPDIP         Var.         150 00         000         000         1750         1759           am M, Paten         Cemetery         NHPDIP         Var.         200 00         000         000         200         1750           ans L Burs         Cemetery         NHPDIP         Var.         200 00         000         000         200         2345           Am Hodgman         Cemetery         NHPDIP         Var.         200 00         000         000         200         2345           Am Lorine         Cemetery         NHPDIP         Var.         200 00         000         000         200 00</td> <td>6</td> <td>Parkhurst &amp; Atwood</td> <td>Cemetery</td> <td>NHPDIP</td> <td>Var.</td> <td>150.00</td> <td>0.00</td> <td>00:00</td> <td>00.00</td> <td>150 00</td> <td></td> <td>VAR.</td> <td>8.02</td> <td>17.59</td> <td>8.02</td>	RE, Barr         Cemetery         NHPDIP         Var.         150 00         000         000         150 00         1759           g et, Wiggin         Cemetery         NHPDIP         Var.         150 00         000         000         150 00         1759           g et, Wiggin         Cemetery         NHPDIP         Var.         150 00         000         000         150 00         1759           g et, Wiggin         Cemetery         NHPDIP         Var.         150 00         000         000         1759         1759           g C, Tillson         Cemetery         NHPDIP         Var.         150 00         000         000         1750         1759           am M, Paten         Cemetery         NHPDIP         Var.         200 00         000         000         200         1750           ans L Burs         Cemetery         NHPDIP         Var.         200 00         000         000         200         2345           Am Hodgman         Cemetery         NHPDIP         Var.         200 00         000         000         200         2345           Am Lorine         Cemetery         NHPDIP         Var.         200 00         000         000         200 00	6	Parkhurst & Atwood	Cemetery	NHPDIP	Var.	150.00	0.00	00:00	00.00	150 00		VAR.	8.02	17.59	8.02
erine E. Moore         Cemelory         NHPDIP         Var.         15000         0.00         15000         1759         VAR.         8 02         1759           g sh Wiggin         Cemelory         NHPDIP         Var.         15000         0.00         0.00         15000         1759         VAR.         8 02         1759           d C. Tillson         Cemelory         NHPDIP         Var.         15000         0.00         0.00         1759         VAR.         8 02         1759           d C. Tillson         Cemelory         NHPDIP         Var.         15000         0.00         0.00         1759         VAR.         8 02         1759           and Baten         Cemelory         NHPDIP         Var.         20000         0.00         0.00         1759         VAR.         1072         2345           and L Burns         Cemelory         NHPDIP         Var.         20000         0.00         0.00         2345         VAR.         1072         2345         14           and L Burns         Cemelory         NHPDIP         Var.         20000         0.00         0.00         2345         VAR.         1072         2345         14           and L Burns         Ce	erine E. Moote         Cemetery         NHPDIP         Var.         150.00         0.00         0.00         150.00         17.59           ge H. Wiggin         Cemetery         NHPDIP         Var.         150.00         0.00         0.00         150.00         17.59           de A. Snell         Cemetery         NHPDIP         Var.         150.00         0.00         0.00         17.59           de C. Tillson         Cemetery         NHPDIP         Var.         150.00         0.00         0.00         17.59           and Fund         Cemetery         NHPDIP         Var.         200.00         0.00         0.00         17.00         17.59           hen C. Damon         Cemetery         NHPDIP         Var.         200.00         0.00         0.00         20.00         23.45           hen C. Damon         Cemetery         NHPDIP         Var.         200.00         0.00         0.00         20.00         23.45           hen C. Damon         Cemetery         NHPDIP         Var.         200.00         0.00         0.00         20.00         23.45           hen C. Damon         Cemetery         NHPDIP         Var.         200.00         0.00         0.00         20.00	4	Thomas E. Barr	Cemetery	NHPDIP	Var	150.00	0.00	00:00	00:00	150.00		VAR.	8 02	17.59	8.02
ge H Wiggin         Cemetery         NHPDIP         Var         150 00         000         150 00         150 00         150 00         155 00         1759         VAR         8 02         1759           dG, Tillson         Cemetery         NHPDIP         Var         150 00         000         000         150 00         1759         VAR         8 02         1759           dG, Tillson         Cemetery         NHPDIP         Var         150 00         000         000         120 00         1759         VAR         8 02         1759           and Paten         Cemetery         NHPDIP         Var.         200 00         000         000         200 00         23.45         VAR         8 02         17.59           and Dall         Var.         200 00         000         000         000         23.45         VAR         10.72         23.45         145.50           and Larris         Cemetery         NHPDIP         Var.         200 00         000         000         23.45         VAR         10.72         23.45         145.50           M. Hodgman         Cemetery         NHPDIP         Var.         200 00         000         000         20.00         23.45         VAR	ge H. Wiggin         Cemetery         NHPDIP         Var.         150 00         0.00         0.00         150 00         17 59           ah A. Snell         Cemetery         NHPDIP         Var.         150 00         0.00         0.00         150 00         17 59           Id G. Tillson         Cemetery         NHPDIP         Var.         150 00         0.00         0.00         17 59           and Fund         Cemetery         NHPDIP         Var.         200 00         0.00         0.00         17 59           and Fund         Cemetery         NHPDIP         Var.         200 00         0.00         0.00         200 00         23 45           and L. Burns         Cemetery         NHPDIP         Var.         200 00         0.00         0.00         200 00         23 45           les Beals         Cemetery         NHPDIP         Var.         200 00         0.00         0.00         200 00         23 45           les Beals         Cemetery         NHPDIP         Var.         200 00         0.00         0.00         200 00         23 45           les Beals         Cemetery         NHPDIP         Var.         200 00         0.00         0.00         200 00         23 45<	5	Katherine E. Moore	Cemetery	NHPDIP	Var.	150.00	00:00	0.00	0.00	150 00		VAR	8.02	17.59	8.02
ah A. Sneill         Cemetery         NHPDIP         Var.         150 00         0.00         150 00         1759         VAR.         8 02         1759           Id G. Tillson         Cemetery         NHPDIP         Var.         150 00         0.00         150 00         1759         VAR.         8 02         1759           de Tillson         Cemetery         NHPDIP         Var.         200 00         0.00         100         100 00         2	ah A Snell         Cemetery         NHPDIP         Var.         150 00         0 00         0 00         150 00         175 00           IG C. Tillson         Cemetery         NHPDIP         Var.         150 00         0 00         0 00         150 00         175 00           ara Fund         Cemetery         NHPDIP         Var.         200 00         0 00         0 00         200 00         23 45           hen C. Damon         Cemetery         NHPDIP         Var.         200 00         0 00         0 00         200 00         23 45           hen C. Damon         Cemetery         NHPDIP         Var.         200 00         0 00         0 00         200 00         23 45           hen C. Damon         Cemetery         NHPDIP         Var.         200 00         0 00         0 00         200 00         23 45           hen C. Damon         Cemetery         NHPDIP         Var.         200 00         0 00         200 00         23 45           les Lenz         Cemetery         NHPDIP         Var.         200 00         0 00         200 00         200 00           s. E Hoffses         Cemetery         NHPDIP         Var.         200 00         0 00         200 00         200 00	9	George H. Wiggin	Cemetery	NHPDIP	Var	150.00	00.0	000	0.00	150 00		VAR.	8.02	17.59	8.02
d.G. Tillson         Cemetery         NHPDIP         Var.         150.00         0.00         150.00         17.59         VAR.         802         17.59           and Fund         Cemetery         NHPDIP         Var.         200.00         0.00         0.00         200.00         23.45         VAR.         10.72         23.45           and M. Patten         Cemetery         NHPDIP         Var.         200.00         0.00         0.00         200.00         23.45         VAR.         10.72         23.45           and M. Patten         Cemetery         NHPDIP         Var.         200.00         0.00         0.00         200.00         23.45         VAR.         10.72         23.45           Anst Burns         Cemetery         NHPDIP         Var.         200.00         0.00         0.00         200.00         23.45         VAR.         10.72         23.45           A. Hodgman         Cemetery         NHPDIP         Var.         200.00         0.00         0.00         200.00         23.45         VAR.         10.72         23.45           Les J Tinker         Cemetery         NHPDIP         Var.         200.00         0.00         0.00         200.00         23.45         VAR.	Id G. Tillson         Cemetery         NHPDIP         Var         150.00         0.00         0.00         150.00         17.59           and Fund         Cemetery         NHPDIP         Var.         200.00         0.00         0.00         0.00         23.45           and Fund         Cemetery         NHPDIP         Var.         200.00         0.00         0.00         200         23.45           ana L Burns         Cemetery         NHPDIP         Var.         200.00         0.00         0.00         200         23.45           les Beals         Cemetery         NHPDIP         Var.         200.00         0.00         0.00         200         23.45           M. Hodgman         Cemetery         NHPDIP         Var.         200.00         0.00         0.00         200         23.45           M. Hodgman         Cemetery         NHPDIP         Var.         200.00         0.00         0.00         200         23.45           A. Hodgman         Cemetery         NHPDIP         Var.         200.00         0.00         0.00         200         23.45           Ies Darrand         Cemetery         NHPDIP         Var.         200.00         0.00         0.00         200.	7	Achsah A. Snell	Cemetery	NHPDIP	Var.	150.00	00 0	0.00	0.00	150 00		VAR	8 02	17.59	8.02
1200,00   0.00	and Fund         Cemetery         NHPDIP         Var.         200.00         0.00         0.00         1200.00         23.45           and Fund         Cemetery         NHPDIP         Var.         200.00         0.00         0.00         200.00         23.45           and L Burns         Cemetery         NHPDIP         Var.         200.00         0.00         0.00         200.00         23.45           les Beals         Cemetery         NHPDIP         Var.         200.00         0.00         0.00         200.00         23.45           M. Hodgman         Cemetery         NHPDIP         Var.         200.00         0.00         0.00         200.00         23.45           M. Hodgman         Cemetery         NHPDIP         Var.         200.00         0.00         0.00         200.00         23.45           M. Hodgman         Cemetery         NHPDIP         Var.         200.00         0.00         0.00         200.00         23.45           M. Hodgman         Cemetery         NHPDIP         Var.         200.00         0.00         0.00         200.00         203.00         23.45           Ites D arrand         Cemetery         NHPDIP         Var.         200.00         0.0	ω	Harold G. Tillson	Cemetery	NHPDIP	Var	150.00	00.00	00.00	0.00	150.00		VAR	8.02	17.59	8.02
Shepard Fund         Cemetery         NHPDIP         Var.         200.00         0.00         0.00         23.45         VAR.         10.72         23.45           William M. Patten         Cemetery         NHPDIP         Var.         200.00         0.00         0.00         23.45         VAR.         10.72         23.45           Siephen C. Damon         Cemetery         NHPDIP         Var.         200.00         0.00         0.00         23.45         VAR.         10.72         23.45           Channas L Barras         Cemetery         NHPDIP         Var.         200.00         0.00         200.00         23.45         VAR.         10.72         23.45           Charles Barras         Cemetery         NHPDIP         Var.         200.00         0.00         200.00         23.45         VAR.         10.72         23.45           Dr. G. E. Hoffses         Cemetery         NHPDIP         Var.         200.00         0.00         200.00         23.45         VAR.         10.72         23.45           Charles Lenz         Cemetery         NHPDIP         Var.         200.00         0.00         200.00         23.45         VAR.         10.72         23.45           Charles Lenz         Cemet	Shepard Fund         Cemetery         NHPDIP         Var.         200 00         0.00         0.00         200 00         23.45           William M. Patten         Cemetery         NHPDIP         Var.         200 00         0.00         0.00         200 00         23.45           Stephen C. Damon         Cemetery         NHPDIP         Var.         200 00         0.00         0.00         200 00         23.45           Thomas I. Burns         Cemetery         NHPDIP         Var.         200 00         0.00         0.00         200 00         23.45           Chalfes Basis         Cemetery         NHPDIP         Var.         200 00         0.00         0.00         200 00         23.45           John M. Hodgman         Cemetery         NHPDIP         Var.         200 00         0.00         0.00         200 00         23.45           Charles Lenz         Cemetery         NHPDIP         Var.         200 00         0.00         0.00         200 00         23.45           Charles D Brinard         Cemetery         NHPDIP         Var.         200 00         0.00         0.00         200 00         200 00         200 00         23.45           Charles D Brinard         Cemetery         NHPDI	349	0014				1200.00	0.00	00'0	0.00	1200.00			64.13	140.69	64.13
William M. Pattern         Cemetory         NHPDIP         Var.         200,000         0.00         0.00         23.45         VAR.         10 72         23.45           Stephen C. Damon         Cemetory         NHPDIP         Var.         200,000         0.00         0.00         200.00         23.45         VAR.         10 72         23.45           Thomas L. Burns         Cemetory         NHPDIP         Var.         200,000         0.00         0.00         200.00         23.45         VAR.         10 72         23.45           Charles Deals         Cemetory         NHPDIP         Var.         200,000         0.00         200         0.00         23.45         VAR.         10 72         23.45           Joh R. Holgman         Cemetory         NHPDIP         Var.         200,000         0.00         200         0.00         23.45         VAR.         10 72         23.45           Charles Lenz         Cemetory         NHPDIP         Var.         200,000         0.00         200         0.00         23.45         VAR.         10 72         23.45           Charles Dearrard         Cemetory         NHPDIP         Var.         200,000         0.00         200         0.00         200	William M. Patten         Cemetory         NHPDIP         Var.         200.00         0.00         0.00         200.00         23.45           Stephen C. Damon         Cemetory         NHPDIP         Var.         200.00         0.00         0.00         200.00         23.45           Thomas L Burns         Cemetory         NHPDIP         Var.         200.00         0.00         0.00         200.00         23.45           Charles Beals         Cemetory         NHPDIP         Var.         200.00         0.00         0.00         200.00         23.45           John M. Hodgman         Cemetory         NHPDIP         Var.         200.00         0.00         0.00         200.00         23.45           Di. G. E. Hoffses         Cemetory         NHPDIP         Var.         200.00         0.00         0.00         200.00         23.45           Charles J Lanz         Cemetory         NHPDIP         Var.         200.00         0.00         0.00         200.00         23.45           Charles J Tinker         Cemetory         NHPDIP         Var.         200.00         0.00         0.00         200.00         200.00         200.00         200.00         200.00         200.00         200.00         200.00<	+-	Shepard Fund	Cemetery	NHPDIP	Var.	200.00	00:00	0.00	00.00	200 00		VAR.	10.72	23.45	10.72
mon         Cemetery         NHPDIP         Var.         200.00         0.00         0.00         200.00         23.45         VAR.         1072         23.45           ns         Cemetery         NHPDIP         Var.         200.00         0.00         0.00         200.00         23.45         VAR.         1072         23.45           ns         Cemetery         NHPDIP         Var.         200.00         0.00         0.00         200.00         23.45         VAR.         1072         23.45           ss         Cemetery         NHPDIP         Var.         200.00         0.00         0.00         23.45         VAR.         1072         23.45           ss         Cemetery         NHPDIP         Var.         200.00         0.00         0.00         23.45         VAR.         1072         23.45           rand         Cemetery         NHPDIP         Var.         200.00         0.00         0.00         200.00         23.45         VAR.         1072         23.45           rand         Cemetery         NHPDIP         Var.         200.00         0.00         0.00         200.00         23.45         VAR.         1072         23.45           en	mon         Cemetery         NHPDIP         Var.         200.00         0.00         0.00         200.00         23.45           ns         Cemetery         NHPDIP         Var.         200.00         0.00         0.00         200.00         23.45           ash         Cemetery         NHPDIP         Var.         200.00         0.00         0.00         200.00         23.45           ash         Cemetery         NHPDIP         Var.         200.00         0.00         0.00         200.00         23.45           ash         Cemetery         NHPDIP         Var.         200.00         0.00         0.00         200.00         23.45           ren         Cemetery         NHPDIP         Var.         200.00         0.00         0.00         200.00         23.45           ren         Cemetery         NHPDIP         Var.         200.00         0.00         0.00         200.00         23.45           surd         Cemetery         NHPDIP         Var.         200.00         0.00         0.00         200.00         23.45           surd         Cemetery         NHPDIP         Var.         200.00         0.00         0.00         200.00         200.00         <	. <	William M. Patten	Cemetory	NHPDIP	Var	200.00	000	00.0	0.00	200 00		VAR.	10 72	23.45	10.72
Thomas L Burns         Cemetery         NHPDIP         Var.         200.00         0.00         200.00         23.45         VAR.         10.72         23.45           Charles Beals         Cemetery         NHPDIP         Var.         200.00         0.00         0.00         200.00         23.45         VAR.         10.72         23.45           John M. Hodgman         Cemetery         NHPDIP         Var.         200.00         0.00         0.00         200.00         23.45         VAR.         10.72         23.45           Dir, G. E. Hoffses         Cemetery         NHPDIP         Var.         200.00         0.00         0.00         23.45         VAR.         10.72         23.45           Charles Lenz         Cemetery         NHPDIP         Var.         200.00         0.00         0.00         23.45         VAR.         10.72         23.45           Charles J Tinker         Cemetery         NHPDIP         Var.         200.00         0.00         0.00         23.45         VAR.         10.72         23.45           Samuel H Paten         Cemetery         NHPDIP         Var.         200.00         0.00         0.00         200.00         23.45         VAR.         10.72         23.45	Thomas L Burns         Cemetery         NHPDIP         Var.         200 00         0.00         0.00         200 00         23.45           Charles Beals         Cemetery         NHPDIP         Var.         200.00         0.00         0.00         200 00         23.45           John M. Hodgman         Cemetery         NHPDIP         Var.         200.00         0.00         0.00         200 00         23.45           Di. G. E. Hoffses         Cemetery         NHPDIP         Var.         200.00         0.00         0.00         200 00         23.45           Charles Lenz         Cemetery         NHPDIP         Var.         200.00         0.00         0.00         200 00         23.45           Charles J Tinker         Cemetery         NHPDIP         Var.         200.00         0.00         0.00         200 00         23.45           Samuel H Paten         Cemetery         NHPDIP         Var.         200.00         0.00         0.00         200 00         23.45           Samuel H Paten         Cemetery         NHPDIP         Var.         200.00         0.00         0.00         200 00         200 00         200 00         200 00           Abbie C. Gault         Cemetery         NHPDIP <td>3</td> <td>Stephen C. Damon</td> <td>Cemetery</td> <td>NHPDIP</td> <td>Var.</td> <td>200.00</td> <td>00.00</td> <td>00.0</td> <td>00.0</td> <td>200.00</td> <td></td> <td>VAR.</td> <td>10 72</td> <td>23.45</td> <td>10.72</td>	3	Stephen C. Damon	Cemetery	NHPDIP	Var.	200.00	00.00	00.0	00.0	200.00		VAR.	10 72	23.45	10.72
Charles Beals         Cemetery         NHPDIP         Var.         200.00         0.00         0.00         2345         VAR.         1072         2345           John M. Hodgman         Cemetery         NHPDIP         Var         200.00         0.00         0.00         2345         VAR         1072         2345           Dir, G. E. Hoffses         Cemetery         NHPDIP         Var         200.00         0.00         200         2345         VAR         1072         2345           Charles Lenz         Cemetery         NHPDIP         Var         200.00         0.00         0.00         2345         VAR         1072         2345           Charles Lenz         Cemetery         NHPDIP         Var         200.00         0.00         0.00         2345         VAR         1072         2345           Charles Darrard         Cemetery         NHPDIP         Var         200.00         0.00         0.00         2345         VAR         1072         2345           William Currie         Cemetery         NHPDIP         Var         200.00         0.00         0.00         2345         VAR         1072         2345           Samuel H Patten         Cemetry         NHPDIP	Charles Beals         Cemetery         NHPDIP         Var.         200.00         0.00         0.00         200.00         23 45           John M. Hodgman         Cemetery         NHPDIP         Var.         200.00         0.00         0.00         200.00         23 45           Dr. G. E. Hoffses         Cemetery         NHPDIP         Var.         200.00         0.00         0.00         200.00         23 45           Charles Lenz         Cemetery         NHPDIP         Var.         200.00         0.00         0.00         200.00         23 45           Charles J Trinker         Cemetery         NHPDIP         Var.         200.00         0.00         0.00         200.00         23 45           Jessie P Howard         Cemetery         NHPDIP         Var.         200.00         0.00         0.00         200.00         23 45           Samuel H Patten         Cemetery         NHPDIP         Var.         200.00         0.00         0.00         200.00         23 45           Abbie C. Gault         Cemetery         NHPDIP         Var.         200.00         0.00         0.00         200.00         23 45           Augustus W. Clark         Cemetery         NHPDIP         Var.         200.00	4	Thomas L Burns	Cemetery	NHPDIP	Var.	200.00	000	00.0	000	200 00		VAR	10.72	23,45	10.72
John M. Hodgman         Cemetery         NHPDIP         Var         200,00         0.00         200         2345         VAR         10 72         2345           Di. G. E. Hoffses         Cemetery         NHPDIP         Var         200,00         0.00         0.00         2345         VAR         10 72         2345           Charles Lenz         Cemetery         NHPDIP         Var         200,00         0.00         0.00         2345         VAR         10 72         2345           Charles Lenz         Cemetery         NHPDIP         Var         200,00         0.00         0.00         2345         VAR         10 72         2345           Charles Darrand         Cemetery         NHPDIP         Var         200,00         0.00         0.00         2345         VAR         10 72         2345           William Currie         Cemetery         NHPDIP         Var         200,00         0.00         0.00         2345         VAR         10 72         2345           Samuel H Patten         Cemetery         NHPDIP         Var         200,00         0.00         0.00         2345         VAR         10 72         2345           Samuel H Delvicola         Cemetery         NHPDIP	John M. Hodgman         Cemetery         NHPDIP         Var         200.00         0.00         0.00         200 00         23 45           Dr. G. E. Hoffses         Cemetery         NHPDIP         Var         200.00         0.00         0.00         200 00         23 45           Charles Lenz         Cemetery         NHPDIP         Var         200.00         0.00         0.00         200 00         23 45           Charles D Barnard         Cemetery         NHPDIP         Var         200.00         0.00         0.00         200 00         23 45           Charles J Triker         Cemetery         NHPDIP         Var         200.00         0.00         0.00         200 00         23 45           Jessie P Howard         Cemetery         NHPDIP         Var         200.00         0.00         0.00         200 00         23 45           Samuel H Patten         Cemetery         NHPDIP         Var         200.00         0.00         0.00         200 00         23 45           Abbie C, Gault         Cemetery         NHPDIP         Var         200.00         0.00         0.00         200 00         23 45           Augustus W, Clark         Cemetery         NHPDIP         Var         200.00	5.	Charles Beats	Cemetery	NHPDIP	Var.	200:00	00.00	0.00	0.00	200.00		VAR	10 72	23.45	10.72
Dr. G. E. Hoffses         Cemetry         NHPDIP         Var         200,00         0.00         200         234 Solution         VAR         10 72 Solution         23.45 Solution           Charles Lenz         Cemetry         NHPDIP         Var         200,00         0.00         0.00         234 Solution         10 72 Solution         23.45 Solution<	Dr. G. E. Hoffses         Cemetery         NHPDIP         Var         200 00         0.00         0.00         200 00         23 45           Charles Lenz         Cemetery         NHPDIP         Var         200 00         0.00         0.00         200 00         23 45           Charles D Barnard         Cemetery         NHPDIP         Var         200 00         0.00         0.00         200 00         23 45           Charles J Tinker         Cemetery         NHPDIP         Var         200 00         0.00         0.00         200 00         23 45           Seamuel H Patten         Cemetery         NHPDIP         Var         200 00         0.00         0.00         200 00         23 45           Samuel H Patten         Cemetery         NHPDIP         Var         200 00         0.00         0.00         200 00         23 45           Abbit C, Cault         Cemetery         NHPDIP         Var         200 00         0.00         0.00         200 00         23 45           Augustus W, Clark         Cemetery         NHPDIP         Var         200 00         0.00         0.00         200 00         200 00         200 00         200 00         200 00         200 00         200 00         200 00	9	John M. Hodgman	Cemetery	NHPDIP	Var	200.00	00 0	000	0.00	200 00		VAK	10 /2	23.45	27.01
Charles Lenz         Cemetery         NHPDIP         Var         200,00         0.00         200 to 200 to 200 to 2345         VAR         10 72         23.45           Charles D Barnard         Cemetery         NHPDIP         Var         200,00         0.00         0.00         2345         VAR         10 72         23.45           Charles J Tinker         Cemetery         NHPDIP         Var         200,00         0.00         0.00         2345         VAR         10 72         23.45           Jessie P Howard         Cemetery         NHPDIP         Var         200,00         0.00         0.00         2345         VAR         10 72         23.45           Samuel H Patten         Cemetery         NHPDIP         Var         200,00         0.00         0.00         200 00         23.45         VAR         10 72         23.45           Paul H DeNicola         Cemetery         NHPDIP         Var         200,00         0.00         0.00         200,00         23.45         VAR         10 72         23.45           Minnie Esterbrooks         Cemetery         NHPDIP         Var         200,00         0.00         0.00         200,00         23.45         VAR         10 72         23.45 <tr< td=""><td>Charles Lenz         Cemetery         NHPDIP         Var         200 00         0.00         0.00         200 00         2.345           Charles D Barnard         Cemetery         NHPDIP         Var         200 00         0.00         0.00         200 00         2345           Charles J Tinker         Cemetery         NHPDIP         Var         200 00         0.00         0.00         200 00         2345           JWIlliam Curried         Cemetery         NHPDIP         Var         200 00         0.00         0.00         200 00         2345           Samuel H Patten         Cemetery         NHPDIP         Var         200 00         0.00         0.00         200 00         2345           Paul H DeNicola         Cemetery         NHPDIP         Var         200 00         0.00         0.00         200 00         2345           Abbie C, Gault         Cemetery         NHPDIP         Var         200 00         0.00         0.00         200 00         2345           Augustus W, Clark         Cemetery         NHPDIP         Var         200 00         0.00         0.00         200 00         2345           French &amp; Wiggin         Cemetery         NHPDIP         Var         200 00</td><td>7</td><td>Dr. G. E. Hoffses</td><td>Cemetory</td><td>NHPDIP</td><td>Var</td><td>200.00</td><td>00.0</td><td>000</td><td>0.00</td><td>200 00</td><td></td><td>VAK S</td><td>27 01</td><td>23.40</td><td>10.72</td></tr<>	Charles Lenz         Cemetery         NHPDIP         Var         200 00         0.00         0.00         200 00         2.345           Charles D Barnard         Cemetery         NHPDIP         Var         200 00         0.00         0.00         200 00         2345           Charles J Tinker         Cemetery         NHPDIP         Var         200 00         0.00         0.00         200 00         2345           JWIlliam Curried         Cemetery         NHPDIP         Var         200 00         0.00         0.00         200 00         2345           Samuel H Patten         Cemetery         NHPDIP         Var         200 00         0.00         0.00         200 00         2345           Paul H DeNicola         Cemetery         NHPDIP         Var         200 00         0.00         0.00         200 00         2345           Abbie C, Gault         Cemetery         NHPDIP         Var         200 00         0.00         0.00         200 00         2345           Augustus W, Clark         Cemetery         NHPDIP         Var         200 00         0.00         0.00         200 00         2345           French & Wiggin         Cemetery         NHPDIP         Var         200 00	7	Dr. G. E. Hoffses	Cemetory	NHPDIP	Var	200.00	00.0	000	0.00	200 00		VAK S	27 01	23.40	10.72
nard         Cemetery         NHPDIP         Var         200 00         0 00         200 00         2345         VAR         10 72         2345           er         Cemetery         NHPDIP         Var         200 00         0 00         200 00         2345         VAR         10 72         2345           sid         Cemetery         NHPDIP         Var         200 00         0 00         200 00         2345         VAR         10 72         2345           sid         Cemetery         NHPDIP         Var         200 00         0 00         200 00         2345         VAR         10 72         23.45           siah         Cemetery         NHPDIP         Var         200 00         0 00         200 00         2345         VAR         10 72         23.45           ooks         Cemetery         NHPDIP         Var         200 00         0 00         0 00         200 00         23.45         VAR         10 72         23.45           siah         Cemetery         NHPDIP         Var         200 00         0 00         0 00         200 00         23.45         VAR         10 72         23.45           inn         Cemetery         NHPDIP         Var	nard         Cemetery         NHPDIP         Var         200,000         0.00         0.00         0.00         200 00           er         Cemetery         NHPDIP         Var         200,000         0.00         0.00         200 00         23.45           ird         Cemetery         NHPDIP         Var.         200,000         0.00         0.00         200 00         23.45           en         Cemetery         NHPDIP         Var.         200,000         0.00         0.00         200 00         23.45           ooks         Cemetery         NHPDIP         Var.         200,000         0.00         0.00         200 00         23.45           inn         Cemetery         NHPDIP         Var.         200,000         0.00         0.00         200 00         23.45           jin         Cemetery         NHPDIP         Var.         200,000         0.00         0.00         200 00         23.45           jin         Cemetery         NHPDIP         Var.         200,000         0.00         0.00         200 00         200 00         200 00         200 00           inn         Cemetery         NHPDIP         Var.         200,000         0.00         0.00	œ	Charles Lenz	Cemetery	NHPDIP	Var	200.00	00.0	0.00	0.00	700 00		Z Z Z Z	10 72	CP.C2	10.72
er         Cemetery         NHPDIP         Var         200 00         0 00         0 00         200 00         23.45         VAR         10.72         23.45           Ind         Cemetery         NHPDIP         Var         200,00         0.00         0.00         200.00         23.45         VAR         10.72         23.45           Ind         Cemetery         NHPDIP         Var         200,00         0.00         0.00         200.00         23.45         VAR         10.72         23.45           Sols         Cemetery         NHPDIP         Var         200,00         0.00         200,00         23.45         VAR         10.72         23.45           Sols         Cemetery         NHPDIP         Var         200,00         0.00         0.00         200,00         23.45         VAR         10.72         23.45           Jark         Cemetery         NHPDIP         Var         200,00         0.00         0.00         200,00         23.45         VAR         10.72         23.45           Jark         Cemetery         NHPDIP         Var         200,00         0.00         0.00         200,00         23.45         VAR         10.72         23.45	er         Cemetery         NHPDIP         Var         200 00         0 00         0 00         200 00         200 00           strd         Cemetery         NHPDIP         Var         200,00         0 00         0 00         200 00         23 45           en         Cemetery         NHPDIP         Var         200,00         0 00         0 00         200 00         23 45           sla         Cemetery         NHPDIP         Var         200,00         0 00         0 00         200 00         23 45           sooks         Cemetery         NHPDIP         Var         200,00         0 00         0 00         200 00         23 45           slark         Cemetery         NHPDIP         Var         200,00         0 00         0 00         200 00         23 45           slark         Cemetery         NHPDIP         Var         200,00         0 00         0 00         200 00         23 45           slark         Cemetery         NHPDIP         Var         200,00         0 00         0 00         200 00         23 45           slark         Cemetery         NHPDIP         Var         200,00         0 00         0 00         200 00         200 00         <	60	Charles D Barnard	Cemetery	NHPDIP	Var	200:00	000	000	000	200 00		2 2 2	10 72	CF C2	10.72
Cemetry         NHPDIP         Var.         200,00         0.00         0.00         200,00         2345         VAR         1072         23.45           en         Cemetry         NHPDIP         Var.         200,00         0.00         0.00         200,00         23.45         VAR         1072         23.45           sla         Cemetry         NHPDIP         Var.         200,00         0.00         0.00         200,00         23.45         VAR         1072         23.45           slark         Cemetry         NHPDIP         Var.         200,00         0.00         0.00         200         23.45         VAR         1072         23.45           lark         Cemetry         NHPDIP         Var.         200,00         0.00         0.00         200         23.45         VAR         10.72         23.45           lark         Cemetry         NHPDIP         Var.         200,00         0.00         0.00         200         23.45         VAR         10.72         23.45           inn         Cemetry         NHPDIP         Var.         200,00         0.00         0.00         200,00         23.45         VAR         10.72         23.45           sham	Temetry NHPDIP Var. 200,000 0,000 0,000 0,000 2,000 0,	9	Charles J Tinker	Cemetery	ALCIAL I	. var	200 000	000	000		00 000			10 72	23.45	10.72
Cemetary         NHPDIP         Var         200,00         0.00         0.00         200,00         23.45         VAR         10.72         23.45           Cemetary         NHPDIP         Var         200,00         0.00         0.00         200,00         23.45         VAR         10.72         23.45           Cemetary         NHPDIP         Var         200,00         0.00         0.00         200         23.45         VAR         10.72         23.45           Cemetary         NHPDIP         Var         200,00         0.00         0.00         200         23.45         VAR         10.72         23.45           Cemetary         NHPDIP         Var         200,00         0.00         0.00         200         23.45         VAR         10.72         23.45           Cemetary         NHPDIP         Var         200,00         0.00         0.00         200.00         23.45         VAR         10.72         23.45           Cemetary         NHPDIP         Var         200,00         0.00         0.00         200.00         23.45         VAR         10.72         23.45           Cemetary         NHPDIP         Var         200.00         0.00         0.00	Cemetary         NHPDIP         Var         200,00         0.00         0.00         200,00	=	William Currie	Cemetery	ALCIAL I	Var.	200.00	000	00.0	000	200.00		200	10 72	23.45	10.72
Cemetery NHPDIP Var. 200,000 0.000 0.000 2.0000 2.3.45 VAR. 10.72 23.45 Cemetery NHPDIP Var. 200,000 0.000 0.000 2.00.00 2.3.45 VAR. 10.72 23.45 Cemetery NHPDIP Var. 200,000 0.000 0.000 2.0000 2.3.45 VAR. 10.72 23.45 Cemetery NHPDIP Var. 200,000 0.000 0.00 2.00.00 2.3.45 VAR. 10.72 23.45 Cemetery NHPDIP Var. 200,000 0.00 0.00 2.00.00 2.3.45 VAR. 10.72 23.45 Cemetery NHPDIP Var. 200,000 0.00 0.00 2.00.00 2.3.45 VAR. 10.72 23.45 Cemetery NHPDIP Var. 200,000 0.00 0.00 2.00.00 2.3.45 VAR. 10.72 23.45 VAR. 10.72 23.	Cemetary         NHPDIP         Var.         200,000         0.00         0.00         200,00         200,00           Cemetery         NHPDIP         Var.         200,000         0.00         0.00         200,00         23.45           Cemetery         NHPDIP         Var.         200,000         0.00         0.00         200,00         23.45           Cemetery         NHPDIP         Var.         200,00         0.00         0.00         200,00         23.45	12	Jessie P Howard	Cemetery	MHPDIP	Var	200:00	0.00	000	000	00 000		247	10 72	23.45	10.72
Cemetery NHPDIP Var. 200.00 0.00 0.00 0.00 200.00 2.345 VAR. 10.72 23.45 Cemetery NHPDIP Var. 200.00 0.00 0.00 0.00 200.00 23.45 VAR. 10.72 23.45 Cemetery NHPDIP Var. 200.00 0.00 0.00 0.00 20.00 23.45 VAR. 10.72 23.45 Cemetery NHPDIP Var. 200.00 0.00 0.00 0.00 200.00 23.45 VAR. 10.72 23.45 Cemetery NHPDIP Var. 200.00 0.00 0.00 200.00 23.45 VAR. 10.72 23.45 VAR.	Cemetery         NHPDIP         Var.         200 00         0.00         0.00         200 00         23.45           Cemetery         NHPDIP         Var.         200 00         0.00         0.00         200 00         23.45           Cemetery         NHPDIP         Var.         200,00         0.00         0.00         200 00         23.45           Cemetery         NHPDIP         Var.         200,00         0.00         0.00         200 00         23.45           Cemetery         NHPDIP         Var.         200,00         0.00         0.00         200 00         23.45           Cemetery         NHPDIP         Var.         200,00         0.00         0.00         200 00         23.45           Cemetery         NHPDIP         Var.         200,00         0.00         0.00         200 00         23.45	13	Samuel H Patten	Cemetery	NHPDIP	Var.	200.00	000	0.00	200	200.00			10 72	23.45	10.72
Cemetary         NHPDIP         Var         200 00         0.00         0.00         200 00         23.45         VAR         10 72         25.45           Cemetary         NHPDIP         Var         200.00         0.00         0.00         200 00         23.45         VAR         10 72         23.45           Cemetary         NHPDIP         Var         200.00         0.00         0.00         200 00         23.45         VAR         10 72         23.45           Cemetary         NHPDIP         Var         200.00         0.00         0.00         200.00         23.45         VAR         10 72         23.45           A         Cemetary         NHPDIP         Var         200.00         0.00         0.00         200.00         23.45         VAR         10 72         23.45	Cemetory NHPDIP Var 200 00 0.00 0.00 200 00 23.45  Cemetory NHPDIP Var 200.00 0.00 0.00 0.00 200 00 23.45  Cemetory NHPDIP Var 200.00 0.00 0.00 200.00 23.45	14	Pauf H DeNicola	Cemetery	NHPDIP	Var.	200.00	00.0	00.00	0.00	200.00			27.01	23.43	10.72
Cemetory         NHPDIP         Var         200.00         0.00         0.00         0.00         200.00         23.45         VAR         10 72         23.45           K         Cemetory         NHPDIP         Var         200.00         0.00         0.00         0.00         200.00         23.45         VAR         10 72         23.45           m         Cemetory         NHPDIP         Var         200.00         0.00         0.00         200.00         23.45         VAR         10 72         23.45	K Cemetery NHPDIP Var. 200,000 0.00 0.00 0.00 200 00 23.45 K Cemetery NHPDIP Var. 200,000 0.00 0.00 0.00 200 00 23.45 Cemetery NHPDIP Var. 200,000 0.00 0.00 0.00 200.00 23.45 m Cemetery NHPDIP Var. 200,000 0.00 0.00 0.00 200.00 23.45 Cemetery NHPDIP Var. 200,000 0.00 0.00 200.00 23.45	15.	Minnie Esterbrooks	Cemetory	NHPDIP	Var	200 00	0.00	000	0000	200 00			10 72	23.45	10.72
Augustus W. Clark         Cemetery         NHPDIP         Var.         200.00         0.00         0.00         0.00         200.00         23.45         VAR.         10.72         23.45           French & Wiggin         Cemetery         NHPDIP         Var         200.00         0.00         0.00         0.00         200.00         23.45         VAR.         10.72         23.45           E. M. & R. R. Isham         Cemetery         NHPDIP         Var         200.00         0.00         0.00         200.00         23.45         VAR.         10.72         23.45	Augustus W. Clark         Cemetery         NHPDIP         Var.         200.00         0.00         0.00         200.00         23.45           French & Wiggin         Cemetery         NHPDIP         Var         200.00         0.00         0.00         200.00         23.45           E. M. & R. R. Isham         Cemetery         NHPDIP         Var         200.00         0.00         0.00         200.00         23.45           Richard B Taylor         Cemetery         NHPDIP         Var         200.00         0.00         0.00         200.00         23.45	16.	Abbie C. Gault	Cemetory	NHPDIP	Var	200.00	0.00	0.00	0.00	200 00			10 /2	23.45	10.72
French & Wiggin Cemetery NHPDIP Var 200.00 0.00 0.00 0.00 200.00 23.45 VAR 10.72 23.45 E.M. & R. R. Isham Cemetery NHPDIP Var 200.00 0.00 0.00 0.00 200.00 23.45 VAR 10.72 23.45	French & Wiggin         Cemetery         NHPDIP         Var         200.00         0.00         0.00         200.00         23.45           E. M. & R. R. Isham         Cemetery         NHPDIP         Var         200.00         0.00         0.00         200.00         23.45           Richard B. Taylor         Cemetery         NHPDIP         Var         200.00         0.00         0.00         200.00         23.45	17.	Augustus W. Clark	Cemetery	NHPDIP	Var.	200.00	00.0	00.00	0.00	200 00			10.72	23 45	27.01
E.M. & R. R. Isham Cemetery NHPDIP Var 200 00 0.00 0.00 0.00 200.00 2345 VAR. 10 / 2 25.45	E.M. & R. R. Isham Cemetory NHPDIP Var 200 00 0.00 0.00 0.00 200.00 23.45 Richard B. Taylor Cemetery NHPDIP Var 200.00 0.00 0.00 0.00 200 00 23.45	18.	French & Wiggin	Cemetery	NHPDIP	Var	200.00	0.00	000	0.00	200.00			27.01	25 45	10.72
	Richard B Taylor Cemetery NHPDIP Var 200.00 0.00 0.00 0.00 200.00 23.45	19.	E M. & R R Isham	Cemetery	NHPDIP	Var	200 00	00 0	0.00	000	200.00		VAK	10 /2	23.45	27.01

# REPORT OF THE TRUST FUNDS OF THE TOWN OF BEDFORD ON DECEMBER 31, 1997 (continued)

	Ti Coi Coi					ľ	0 246.65	7 15.08									7 16.08		6 160.80	08.80							2		1 53.69					_	١	6 291.16	53.69	٦	ı	156.66		0 36838.04			9	N 24064.93					118.67
	Amount	Expended				100	539.30	35 17										35.17	351.66	8 80		Ī	_				ľ		123.81						1	99.969	123.81		L	00.00		00 0		5412 29		0.00					0.00
INCOME	Amount	Earned	10 72	10 72	10.72	2.01	246.55	16.08	16.08	00.01	00.00	16.00	15.08	16.08	16.08	16.08	16.08	16.08	160.80	4 02	4.02	6.70	6031	6.70	13.40	26.81	121.97		53 69		28 58	34 29	85 56	114 14	28 58	291.15	53 69	536.31	113.82	134 23	:	8288 87	277467	1906 45	18640 16	7101.77	768.75	2174.11	4858.59	5109.12	118.67
	70	Rate	VAR	VAR	VAP	í		VAR	CAN			Y (4 )	X X X	VAR	VAR.	VAR.	VAR	VAR.		VAR	VAP	VAR	VAR	VAR	VAD	VAR			VAR		VAR	VAR	VAR	VAR	VAR		VAR	VAR	VAR	VAR.		5 54%	5 54%	5 54%	5.54%	5 54%	5.54%	5.54%	5.54%	5.54%	5.54%
	Baginning	Year	23.45	23.45	23.45	25.63	539.30	35 17	35 17	20.00	35 17	35.17	35.17	35.17	35 17	35.17	35.17	35.17	351.66	80	08.8	14.66	131 96	14 66	20.33	58.65	266.86	,	123.81		62 48	74 98	187 06	249.55	62 48	636.56	123.81	1238 37	493 16	22.43		28549 17	4014163	5412 29	44345 80	16963.16	801.49	5409.77	3202.75	00.0	00:00
	Balance	Year	20000	2000	20000	00 007	4600.00	300 00	30000	300 00	300.00	300 00	300 00	300.00	300.00	300.00	300.00	300.00	3000.00	75.00	75.00	125.00	1125.00	125.00	00.031	500.00	2275.00		1000.00	_	533 00	639.60	1595 70	2128.70	533.00	5430.00	1000	1000000	2000 00	2500.00		92000 00	12000 00	00 0	362475 91	116494.00	19800.00	23546.00	100000.00	258024.00	00.0009
	Capital	Dividend	000			20.00	00.0	000			000	000	000	0.00	0.00	0.00	0.00	0.00	0.00	0	000			0000	9 6	000	800		00:00		000	0.00	0.00	0.00	0000	0.00	0	000	00 0	00.0		000	000	000	000	0.00	000	0.0	00.0		
4	S	(losses)	C		800	200	0.00	000		000	000	000	000	0.00	0.00	0.00	0.00	00.00	0.00	0	800	800	00.0	0000	000	00.0	000		0.00		000	000	0.00	000	0.00	0.00	0	800	000	000	1, 1997	000	0000	000	000	00.0	000	00:0	00.0		
	New	Created		00.0			00.0	0		000	0.00	000	0.00	0.00	0.00	00.0	00.00	0.00	0.00	0	00.0	8 6	00:0	0.00	00.0	000	000		0.00		00.00	00 0	00.00	0.00	00.00	0.00	0	000	000	00:00	December 31, 1997	.55000 00	000	-51400.00	90028 91	00.00	9800.00	-20000.00	20000.00	258024.00	6000.00
	Balance	Seginning	20000	200.002	200 000	200.00	4600.00	300.00	00000	300 00	300 00	300 00	300.00	300.00	300.00	300.00	300.00	300.00	3000.00	75.00	75.00	125.00	1125.00	125.00	260.00	500.00	2276.00		1000.00		533 00	639 60	1595 70	2128 70	533.00	6430.00	100000	1000000	2000 00	2500 00		147000 00	12000 00	51400 00	272447.00	116494.00	10000.00	43546.00	80000.00		00'0
7	è	% PATE	No.	, vai.	. val.	Val.		,,,,	Vai	var.	var.	Var.	Var.	Var.	Var.	Var.	Var.	Var.		707		Var.		\ \	Val.	var.			Var.		Var.	Var	Var.	Var.	Var.		/ar	Var	Var	Var.	EDFORD	5 4%	5 4%	5.4%	5.4%	5.4%	5.4%	5.4%	5.4%	5.4%	5.4%
		HOW	NUMBER		diggin.	AIO LEN		gidania		NAPOR	NHPOIP	MHPOIP	NHPOIP	NHPDIP	NHPDIP	NHPDIP	NHPDIP	NHPDIP		מולמדוע		מוטפדוא	al Control	PIOPEN	מים מיוי	MHPDIP	5		NHPDIP		NHPDIP	NHPDIP	NHPDIP	NHPDIP	NHPDIP		dicide	AMPOIP	NHPIN	NHPDIP	TOWN OF B	NHPDIP	NHPDIP	NHPDIP	NHPDIP	NHPDIP	NHPDIP	NHPDIP	NHPDIP	NHPDIP	NHPDIP
	1	PURPOSE	Sign Lo	Cernetery	Cemetery	Cemetery			Cemetrary	Cemetery	Cemetery	Cemetory	Cemetery	Cemetary	Cemetery	Cematery	Cemetery	Cernetery		, acque	Cemetery	Comptent	Cemetery	Cemetery	Cemetery	Cemetery	Celliately		Cemetery		Library	Library	Library	Library	Library		Library	Church	Speaking	Cemetery	RVE FUNDS .	Can Pesy	Cap Resv	Can Resv	Cap. Resv.	Cap, Resv.	Cap. Resv.				
		NAME OF TRUST FUND		Niabel A Wheeler	Ann Delvicola	ner-Richardson	49.0015		Barr Fund	Susan J Clark	Mary J Moore	Lucy B Savage	William A, Hebart	Imegene M. Buswell	7. William W. Wark	8. George H. Gault		10. Lucien F. Nermandin	49-0016	Lodge Control	1. Angeline Campbell				Curis Pecker	6. Darrah-Batchelder 7. Charles B. Stewell	les D. Stowell		Willis B. Kendall	-0349-0012	1 Charles Beaf				5 Edmund & Sarah Hull	49-0010	Hebroy O sillow	Wills B Kendall			CAPITAL RESEF	1 Fire Apparatus	2 Transfer Station Equipment	3 Public Works Fauripment							_
		DATE OF	z			1 Jov. 29, 1982 2	Account # NH-01-0349-0015								Apr. 04, 1938 7				Account # NH-01-0349-0016	0000	reb. 26, 1929				_		Account # NILL 61 6249 0017	SCCOUNT # NINGSON	Nev 30 1944	Account # NH-01-0349-0012	Dec 09, 1924	Oct 31, 1888	Nov 29, 1944		Jun 01, 1970	Account # NH-01-0349-0010	May 30 1044	Hov 30, 1944	Flow 30 1944			Oct 10 1960	Dec 01, 1972	01 1974							

REPORT OF THE COMMON TRUST INVESTMENT OF THE TOWN OF BEDFORD December 31, 1997

Begint   Proceeds Gains   Procedaga Gains   Procedaga Gains   Proceeds Gains   Proceeds Gains   Proceeds Gains   Proceeds G						PRINCIPAL	اِ				INCOME		
Beginning				Balance			Proceeds	Gains	Balance	Balance	Income	Expended	Balance
NHPDIP   Cemetary   Furtheres   Cains   Sales   (Losses)   Year   Year   Year   Year   Year   Year   Year   Year   Year   Investments   NHPDIP   Cemetary   6000.00   0.				Begin		Capital	from	Jo	End	Beginning	During	During	End
NHPDIP         Cemetary         450.00         0.00         0.00         0.00         450.00         2 26         24 27         2 26           NHPDIP         Cemetary         6000.00         0.00         0.00         0.00         1200.00         703.46         321.53         703.46           NHPDIP         Cemetary         1200.00         0.00         0.00         0.00         140.69         64.13         140.69           NHPDIP         Cemetary         4600.00         0.00         0.00         0.00         140.69         64.13         140.69           NHPDIP         Cemetary         4600.00         0.00         0.00         0.00         300         359.60         359.30         246.55         539.30           NHPDIP         Cemetary         2275.00         0.00         0.00         0.00         300         351.66         150.80         351.66         86.86         173.81         140.69	Number of Shares or	Depository	Purpose	Year	Purchases	Gains	Sales	(Fosses)	Year	Year	Year	Year	Year
NHPDIP         Cemetary         450.00         0.00         0.00         0.00         450.00         703.46         22.5         24.27         2.26           NHPDIP         Cemetary         6000.00         0.00         0.00         0.00         1200.00         703.46         321.53         703.46           NHPDIP         Cemetary         1200.00         0.00         0.00         0.00         140.69         64.13         140.69           NHPDIP         Cemetary         4600.00         0.00         0.00         0.00         140.69         64.13         140.69           NHPDIP         Cemetary         4600.00         0.00         0.00         0.00         300.00         351.66         160.80         351.66           NHPDIP         Cemetary         2000.00         0.00         0.00         0.00         300.00         351.66         160.80         351.66         160.80         351.66         160.80         351.66         160.80         351.66         160.80         351.66         160.80         351.66         160.80         351.66         160.80         351.66         160.80         160.80         160.80         160.80         160.80         160.80         160.80         160.80         160.80 <td></td>													
NHPDIP         Cemetary         6000.00         0.00         0.00         0.00         6000.00         703.46         321.53         703.46           NHPDIP         Cemetary         1200.00         0.00         0.00         0.00         1200.00         140.69         64.13         140.69           NHPDIP         Cemetary         4600 00         0.00         0.00         0.00         1200.00         246.55         539.30         246.55         539.30           NHPDIP         Cemetary         4600 00         0.00         0.00         0.00         300.00         359.66         120.97         246.55         539.30           NHPDIP         Cemetary         2000 00         0.00         0.00         0.00         300.00         351.66         120.97         266.86         123.81           NHPDIP         Cemetary         1000 00         0.00         0.00         0.00         1000         257.50         26.86         123.81         56.86         123.81           NHPDIP         Library         1000 00         0.00         0.00         0.00         1000         123.81         53.65         291.15         53.65           NHPDIP         Chirary         1000 00         0.00 <t< td=""><td>Accounts</td><td>NHPDIP</td><td>Cemetary</td><td>450.00</td><td>00.00</td><td>00.00</td><td>000</td><td>000</td><td>450 00</td><td>2 26</td><td>2427</td><td>2 26</td><td>24.27</td></t<>	Accounts	NHPDIP	Cemetary	450.00	00.00	00.00	000	000	450 00	2 26	2427	2 26	24.27
NHPDIP Cemetary 1200.00 0.00 0.00 0.00 1200.00 140.69 64.13 140.69 NHPDIP Cemetary 4600 00 0.00 0.00 0.00 0.00 1200.00 140.69 64.13 140.69 1 140.69 NHPDIP Cemetary 3000 0.00 0.00 0.00 0.00 0.00 3000 0.00 351.66 160.80 351.66 160.80 351.66 160.80 351.66 160.80 351.66 160.80 351.66 160.80 351.66 160.80 351.66 160.80 351.66 160.80 351.66 160.80 351.66 160.80 351.66 160.80 351.66 160.80 351.66 160.80 351.66 160.80 351.66 160.80 351.66 160.80 351.66 160.80 351.66 160.80 150.80 1	56 Accounts	NHPDIP	Cemetary	6000.00	00:00	00:00	00.0	0.00	6000.00	703.46	321.53	703.46	321.53
Cemetary         4600 00         0 00         0 00         0 00         599 30         539 30         539 30           Cemetary         3000 00         0 00         0 00         0 00         0 00         351 66         160 80         351 66           Cemetary         275 00         0 00         0 00         0 00         0 00         275 00         266 86         121 97         266 86           Cemetary         1000 00         0 00         0 00         0 00         1000 00         123 81         53 69         123 81           Library         1000 00         0 00         0 00         0 00         0 00         123 81         53 69         123 81           Church         1000 00         0 00         0 00         0 00         123 81         53 69         123 81           Church         1000 00         0 00         0 00         0 00         123 83         53 53         123 83           Speaking         200 00         0 00         0 00         0 00         2500 00         2500 00         254 33         141 00           Cemetery         2500 00         0 00         0 00         0 00         2500 00         254 33         252 122 14         4537.78         2	3 Accounts	NHPDIP	Cemetary	1200.00	00:00	00.00	0.00	0.00	1200.00		64.13	140.69	64.13
s         NHPDIP         Cemetary         3000 00         0 00         0 00         0 00         3000 00         351 66         160 80         351 66           NHPDIP         Cemetary         2275 00         0 00         0 00         0 00         0 00         2275 00         266 86         121 97         266 86           NHPDIP         Cemetary         1000 00         0 00         0 00         0 00         1000 00         123 81         53 69         123 81           1MPDIP         Library         5430 00         0 00         0 00         0 00         60         123 81         53 69         123 81           1MPDIP         Library         10000 00         0 00         0 00         0 00         1000 00         123 81         53 63         123 81           NHPDIP         Speaking         2000 00         0 00         0 00         0 00         2000 0         22 43         134 23         0 00           NHPDIP         Cemetary         2500 00         0 00         0 00         0 00         22 43         134 23         0 00           NHPDIP         Cemetary         2500 00         0 00         0 00         0 00         22 43         134 23         0 00	3 Accounts	NHPDIP	Cemetary	4600 00	00 0	000	000	0 00	4600 00		246 55	539 30	246.55
NHPDIP         Cemetary         2275 00         0 00         0 00         0 00         0 00         2275 00         266 86         121 97         266 86           NHPDIP         Cemetery         1000 00         0 00         0 00         0 00         1000 00         123 81         53 69         123 81           NHPDIP         Library         1000 00         0 00         0 00         0 00         60         5430 00         636.56         291 15         636.56           LIHPDIP         Library         1000 00         0 00         0 00         0 00         123 81         53 63 113 81           NHPDIP         Speaking         2000 00         0 00         0 00         0 00         123 83 7         53 63 113 81           NHPDIP         Cemetery         2500 00         0 00         0 00         0 00         200 00         22 43 113 82         411 00           NHPDIP         Cemetery         2500 00         0 00         0 00         0 00         22 43 134 38         134 23         0.00           39455.00         0 00         0 00         0 00         3455.00         4592.59         2122.14         4537.78         2	) Accounts	NHPDIP	Cemetary	3000 00	00 0	000	000	00 0	3000 00		160 80	351 66	160 80
NHPDIP         Cemetery         1000 00         0 00         0 00         0 00         5430 00         636.56         291 15         636.56           1HPDIP         Library         1000 00         0 00         0 00         0 00         0 00         123 81         53 69         123 81           1HPDIP         Library         1000 00         0 00         0 00         0 00         123 61         53 63         123 61           1HPDIP         Church         10000 00         0 00         0 00         0 00         123 83         53 63 1         123 83           NHPDIP         Speaking         2000 00         0 00         0 00         0 00         0 00         200 00         22 43         134 23         0.00           NHPDIP         Cemetery         2500 00         0 00         0 00         0 00         0 00         22 43         134 23         0.00           39455.00         0 00         0 00         0 00         0 00         39455.00         4592.59         2122.14         4537.78         2	Accounts	MHPDIP	Cemetary	2275 00	00 0	00.0	00 0	00.0	2275 00		12197	266 86	12197
NHPDIP Library 5430.00 0.00 0.00 0.00 0.00 636.56 29115 636.56 12381 636.56 12381 636.56 12381 636.56 12381 636.56 12381 636.56 12381 636.56 6	Account	NHPDIP	Cemetery	1000 00		0000	00 0	0.00	1000 00	123.81	53 69	123 81	53.69
THPDIP Library 1000 00 0 00 0 00 0 00 0 00 123 81 53 83 123 81 11HPDIP Church 1000000 0 00 0 00 0 00 0 00 123 837 53 83 1138 37 111HPDIP Speaking 2000 00 0 00 0 00 0 00 0 00 2000 00 443 38 113 82 41 100 000 0 00 0 00 0 00 0 00 0 0 0 0	Accounts	NHPDIP	Library	5430.00		00.00	0.00	00 0	5430.00	636.56	291 15	636.56	291.15
LIMPDIP         Church         10000 00         0 00         0 00         0 00         0 00         1238 37         536 31         1238 37           NHPDIP         Speaking         2000 00         0 00         0 00         0 00         0 00         2000 00         443 38         113 82         411 00           NHPDIP         Cemetery         2500.00         0 00         0 00         0 00         0 00         22 43         154 23         0.00           33455.00         0.00         0.00         0.00         33455.00         4592.59         2122.14         4537.78         2	Account	LIMPDIP	Library	1000 00		00 0	000	( i i i i	1000 00	13 23	53 69	123 81	53.69
NHPDIP Speaking 2000 00 0 00 0 00 0 00 2000 00 443.38 113.82 411.00 NHPDIP Cemetery 2500.00 0 00 0 0 0 0 0 0 0 25.43 154.23 0.00 0.00 39455.00 22.43 154.23 0.00 0.00 0.00 39455.00 4552.14 4537.78 2	Account	LIHPDIP	Church	10000 00	00 0	000	00 0	0.00	10000 00	1238 37	536 31	1238 37	536.31
NHPDIP Cemetery 2500.00 0.00 0.00 0.00 2500.00 22.43 134.23 0.00 0.00 39455.00 22.43 134.23 0.00 0.00 0.00 39455.00 4592.59 2122.14 4537.78 2	Account	NHPDIP	Speaking	2000 00	00 0	000	00 0	000	2000 00	443 38	113 82	411 00	146 20
0.00 0.00 0.00 0.00 39455.00 4592.59 2122.14 4537.78	Account	NHPDIP	Cemetery	2500.00	00 0	000	000	0.00	2500 00	22 43	134 23	0.00	156.66
				39455.00	00.0	00.0	00.0	0.00	39455.00	4592.59	2122.14	4537.78	2176.95

REPORT OF THE COMMON TRUST INVESTMENT OF THE TOWN OF BEDFORD December 31, 1997

	Balance	End	Year		24 27	321.53	64.13	246 55	160 80	121.97	53 69	291.15	53 69	536.51	146 20	156.60	2176.95
	Expended Ba	During	Year		2 26	703.46	140.69	539 30	351 66	266 86	123 81	636.56	123 81	1238.37	411.00	00.00	4537.78 2
NCOME	Income E	During	Year		24 27	321.53	64.13	246 55	160 80	121 97	53 69	291 15	53 69	536.31	113 82	134 25	2122.14
	Balance	Beginning	Year		2 26	703.46	140.69	539 30	351 66	266 86	123 81	636 56	123 81	1238 57	443 38	22 43	4592.59
	Balance	End	Year		450.00	6000.00	1200:00	4600 00	3000 00	2275 00	1000 00	5430.00	1000 00	10000.00	2000 00	2500.00	39455.00
	Gains	00	(Losses)		0.00	00.00	00.00	00.0	00.00	00 0	00 0	00.00	00 0	0.00	00 0	0.00	0.00
\L	Proceeds	from	Sales		000	0.00	0.00	00 0	00.00	000	00.00	00.00	000	00 0	000	00.00	00.0
PRINCIPAL		Capital	Gains		0.00	0.00	0.00	000	000	00 0	00.00	0.00	00 0	00 0	0 0	00.00	0.00
Р			Purchases		00:00	00:00	00.00	00 0	00 0	00 0	00 0	00:00	000	00 0	000	00.00	00'0
	Balance	Begin.	Year		450.00	6000.00	1200.00	4600.00	3000.00	2275 00	1000 00	5430.00	1000 00	10000 00	2000 00	2500.00	39455.00
			Purpose		Cemetary	Cemetary	Cemetary	Cemetary	Cemetary	Cemetary	Cemetery	Library	Library	Church	Speaking	Cemetery	
			Depository		NHPDIP	NHPDIP	NHPDIP	NHPDIP	NHPDIP	NHPDIP	LIHPDIP	NHPDIP	11HPDIP	LIHFUIP	NHPDIP	NHPDIP	
			Number of Shares or	Other Investments	9 Accounts	56 Accounts	8 Accounts	23 Accounts	10 Accounts	7 Accounts	1 Account	5 Accounts	1 AC. : *	1 Account	1 Account	1 Account	

David E. Matta, Trustee Report By Trustees of the Trust Funds: Town of Bedford, NH

## **BIRTHS, MARRIAGES, AND DEATHS DURING 1997**

### Births Registered in the Town of Bedford, New Hampshire for the Year Ending December 31, 1997

Birthdate	Where Born	Name of Child	Name of Father	Name of Mother
12-04-96	Nashua,NH	Bryan A Itner	John S Itner	Karen T Angelini
12-09-96	Nashua,NH	Katie N Berger	Paul A Berger	Lisa R Barthle
12-26-96	Manchester,NH	Catherine Moakley	Christopher Moakle	
12-20-70	With the second second	Cautemie Mana		,
01-02-97	Manchester,NH	Alea S Morin	Wency Gentillon	Stacey Morin
01-08-97	Nashua,NH	Scott G Daly	William J Daly	Cynthia Lefevre
01-09-97	Manchester,NH	Sara L Caron	Robert L Caron	Karen T Gagne
01-15-97	Manchester,NH	Kaelin E Cote	Carl L Cote	April M Crandall
01-20-97	Nashua,NH	Hannah M Blake	Matthew C Blake	Patricia A Hagerty
01-21-97	Manchester,NH	Mathew J Phillips	Alfred Phillips	Christine Hyland
01-23-97	Manchester,NH	Kyle J Larson	Glenn Larson Jr	Melanie Biskaduros
02-01-97	Manchester,NH	Matthew W Dyer	Robert J Dyer	Deborah J Wright
02-01-97	Manchester,NH	Nathaniel Walton	Richard Walton	Diane Roque
02-02-97	Manchester,NH	Jacob J Caron	Richard P Caron	Amy Jean Machakos
02-02-97	Manchester,NH	Molly K Morin	Robert R Morin	Cynthia L Chauvette
02-05-97	Manchester,NH	Katherine Greenlee	John Greenlee	Shirley A Parker
02-06-97	Manchester,NH	Bryce S Gibbons	Thomas Gibbons	Kathleen A Stevens
02-07-97	Manchester,NH	Ryan A Bailey	Bruce A Bailey	Deborah S Hinton
02-10-97	Manchester,NH	Timothy Granville	Michael Granville	Wendy Rexford
02-10-97	Manchester,NH	Lauren D Sorel	John J Sorel	Jacqueline M Feudo
02-11-97	Nashua,NH	Alexander Kittler	Robert Kittler	Karla Thomas
02-11-97	Manchester,NH	Brandon Levenstein	Jon Levenstein	Babs Feldman
02-14-97	Manchester,NH	Summer Johnson	Garrick Johnson	Dawn Lippold
02-17-97	Manchester,NH	Joshua P Cote	Richard C Cote	Irene C Cote
02-21-97	Manchester,NH	Kristin Cameron	Christopher Camero	
02-24-97	Manchester,NH	Valerie M Boles	John G Boles	Elaine P Laflleur
02-24-97	Manchester,NH	Colin T Delano	Peter W Delano	Susan Livingstone
03-01-97	Manchester,NH	Agnes S Wong	Ronald K Wong	Lucia Lau
03-02-97	Manchester,NH	Oliveah D Sears	David A Sears	Judith A Fairclough
03-04-97	Manchester,NH	Judy A Slaybe	George J Slaybe	Bassema Awad
03-05-97	Manchester,NH	Kevin T Gambeski	Mark F Gambeski	Paula Labore
03-05-97	Manchester,NH	Dana E Morgan	Richard A Morgan	Elizabeth Osorio
03-08-97	Nashua,NH	Margaret J Field	John D Field	Catherine Macklem
03-10-97	Manchester,NH	Elizabeth Spain	Peter Spain	Mary Ellen Melia
03-17-97	Manchester,NH	Kristiana Boucher	Robert Boucher	Lisl Sanford
03-17-97	Nashua,NH	Matthew Grassett	Kenneth Grassett	Mary Zemotel
03-18-97	Manchester,NH	Chantelle Mankins	Wendell Mankins Jr	
03-19-97	Manchester,NH	Adam S Devine	Stephen G Devine	Jeanne Canty
03-20-97	Manchester,NH	Alexandra Withee	David Withee	Suzanne Harmon
03-26-97	Manchester,NH	Alyson Kruger	Edward Kruger	Ann Hoague
03-27-97	Manchester,NH	Michael Robinson	Stephen Robinson	Brenda Turcotte
04-02-97	Manchester,NH	Jessica Martucci	Robert Martucci	Karen Farnham
04-03-97	Manchester,NH	Michael Fortin	Doanld Fortin	Amy Engelhardt
04-05-97	Manchester,NH	Alexander Hall	Elliot D Hall	Marianne Mathoni

04-09-97 04-11-97 04-17-97 04-17-97 04-18-97 04-19-97 04-24-97 04-25-97	Manchester,NH Manchester,NH Manchester,NH Manchester,NH Manchester,NH Manchester,NH Manchester,NH Manchester,NH Manchester,NH	Christina Neumann Abigail Scheetz Cameron Lavoie Ariel Rabinowitz Juliana Voloshin Dylan McGoldrick Matthew Musgrave Rebecca Shatney Cameron Couture	Peter Neumann Michael Scheetz Jeffrey Lavoie Michael Rabinowitz Larry Voloshin Michael McGoldrick Thomas Musgrave Mark Shatney Michael Couture	Carol J Merwin
04-26-97	Manchester,NH	Lauren Prince	Gregory B Prince	Kristin D Mahoney
				·
05-05-97	Manchester,NH	Jeffrey Street	Michael Street	Laura Kaperick
05-07-97	Manchester,NH	Natalie Hunt	Douglas Hunt	Linda Ott
05-09-97	Manchester,NH	Tyler Sullivan	Robert Sullivan	Sandra Freischlag
05-11-97	Manchester,NH	Colin Jenkins	Nigel Jenkins	Dorothy Cabral
05-08-97	Manchester,NH	Nicholas Blandin	Bruce Blandin	Elizabeth Schoettley
05-08-97	Manchester, NH	Christian Josef	James Josef	Alycen Skora
05-09-97	Nashua,NH	Michaella Fontaine	Alan Fontaine	Laurie Asadoorian
05-10-97	Manchester,NH	Conner Maroni	Michael Maroni	Cherie Coates
05-13-97	Nashua,NH	Brittany Urick	Christopher Urick	Pamela Kirby
05-19-97	Manchester,NH	Kyle Marcoux	Robert Marcoux	Roberta Mistretta
05-22-97	Manchester,NH	Erin Johnson	David Johnson	Karen Chaput
05-23-97	Manchester,NH	Justin Palima	Thomas Palima	Emerita Jamison
05-24-97	Manchester,NH	Hanna M Tack	Lee A Tack	Deborah A Parker
05-27-97	Manchester,NH	Jack S Williams	Michael Williams	Gillian Card
05-30-97	Nashua,NH	Griffin Lamp	James R Lamp	Laurie Brassard
05-30-97	Manchester,NH	Mia E Bonardi	Nicholas Bonardi	Albra Welch
06-09-97	Manchester,NH	Noah P Waters	Larry J Waters	Adrienne White
06-10-97	Manchester,NH	Olivia M Stanas	Bruce D Stanas	Debra Lea Muse
06-10-97	Manchester,NH	Olivia C Blake	Thomas K Blake	Kathy Jo Meckley
06-12-97	Manchester,NH	Morgan Edwards	Haden Edwards	Kathleen McCrohan
06-14-97	Manchester,NH	Yoav Margalit	Eli Margalit	Yael Z Osterweil
06-19-97	Nashua,NH	Benjamin Goto	Koji Goto	Shaleen A Cassily
06-19-97	Manchester,NH	Chace Dearborn	Corey Dearborn	Sara L Cogswell
06-19-97	Manchester,NH	Ryan Harrington	Jeffrey Harrington	Stephanie Bachi
06-20-97	Manchester,NH	Connor Stahl	Keith A Stahl	Suzanne Duncan
06-21-97	Manchester,NH	Hannah Desrosiers	Michael Desrosiers	Bridget Lacoursiere
06-26-97	Manchester,NH	Jacob Compagna	Michael Compagna	Roberta Houle
06-28-97	Manchester,NH	Mackenzie Fraitzl	John M Fraitzl	Dawna M Chauvette
07.03.07	N 1 NTI	D 111,11 1	T) ' TTI'44 1	I 4 F. M. '1'
07-03-97	Nashua,NH	Ryan Wittenberg	Eric Wittenberg	Janet E Mailing
07-05-97	Nashua,NH	Laura P Lanoue	John W Lanoue	Danielle Warner
07-06-97	Manchester,NH	Elias Ashooh	Richard Ashooh	Lori E Johnson
07-07-97	Manchester,NH	Hannah M Buss	Gerard D Buss	Heidi L Gendron
07-08-97	Manchester,NH	Hannah Clarke	James A Clarke	Vickie Rajaniemi
07-15-97	Manchester,NH	Justin R Tombs	Richard K Tombs	Sandra R Couture
07-17-97	Manchester,NH	Sage Johnson	Daniel B Johnson	Lydia Harris
07-17-97	Manchester,NH	Colin J Marr	James D Marr	Lauren M Dow
07-20-97	Manchester,NH	Casey Mullen	Paul Mullen	Lisa M Barrett
07-20-97	Manchester,NH	Reagan Bradlee	Jason A Bradlee	Christy Nicolaisen
07-22-97	Dadford MII	David Dieles	Daniel Dieless	Mary Staphla
07-22-97	Bedford,NH Manchester,NH	David Dickey Cole Johansen	Daniel Dickey Edward Johansen	Mary Stauble Jacqueline Leonard
01-22-31	Manchester, MI	Cole Johansen	Lawara Jonansen	sacquennie Leonalu

07-25-97	Manchester,NH	Samantha Hornsby	Ronald Hornsby	Janet Wartella
07-27-97	Derry,NH	Noah Diggins	Stephen Diggins	Susanne Deyoe
07-29-97	Manchester,NH	Tanner Soterion	Scott Soterion	Kristen Lee Gamans
07-30-97	Manchester,NH	Audrey Schappler	Joseph Schappler	Mary Jo Montanarella
07-30-97	Manchester,NH	Paul E Morin	John S Morin	Jean M Busineau
07-31-97	Manchester,NH	Hayley A Jean	Wayne F Jean	Jennifer A Green
		J	,	
08-02-97	Manchester,NH	Kelsey S Long	William P Long	Linda M Rau
08-02-97	Manchester,NH	Cameron E Jones	David A Jones	Vivian J Westover
08-04-97	Manchester,NH	Davis T Faherty	Paul D Faherty	Mary June Tsai
08-04-97	Manchester,NH	Shannon Benson	John D Benson	Donna Farnsworth
08-07-97	Manchester,NH	Jesse Halverson	Trygve Halverson	Kristin Squires
08-09-97	Manchester,NH	Jacqueline Karneth	Aaron Karneth	Kathleen Jo Shaver
08-09-97	Manchester,NH	Jared E Farr	David P Farr	Norene Deyoung
08-13-97	Manchester,NH	Rebecca Ouellette	Jonathan Ouellette	Loriann Wing
08-16-97	Manchester,NH	Alexa S Gamache	Robert Gamache	Carri Whitehouse
08-19-97	Manchester,NH	Brock Higley	Donald Higley	Amy Beth Pearson
08-20-97	Manchester,NH	Kira D'Amato	Dante D'Amato	Suzanne Albahary
08-22-97	Manchester,NH	John Kiernan	Richard Kiernan	Stephanie Cram
08-26-97	Manchester,NH	Brett Squires	Craig Squires	Stacey Jo Kuvin
09-03-97	Concord,NH	John V Fitzell	Brian J Fitzell	Joann M Walker
09-08-97	Manchester,NH	Samuel Daniels	Frank Daniels Jr	Brenda Ann Bartula
09-09-97	Manchester,NH	Colin Cashin	William Cashin	Kimberly Ann Hansen
09-10-97	Manchester,NH	Maura A Donovan	William Donovan	Anne M Cormican
09-12-97	Manchester,NH	Harry Brown	Robert Brown	Wendy Hunwick
09-12-97	Manchester,NH	Daniel Stitt	David A Stitt	Jennifer Fries
09-15-97	Manchester,NH	Joshua Campbell	Kevin Campbell	Susan Simone
09-18-97	Manchester,NH	Kaylyn Forest	Shane Forest	Jennifer Bellavance
09-18-97	Manchester, NH	Michelle Morrison	John Morrison	Kimberly Campbell
09-18-97	Manchester,NH	Heather Morrison	John Morrison	Kimberly Campbell
09-22-97	Manchester,NH	Jacob Fiato	Michael Fiato	Sharon Guisti
09-23-97	Manchester,NH	Vincent Baribeau	Yvon Baribeau	Celine Desrosiers
09-24-97	Manchester,NH	Anna Schappler	Philip Schappler	Pamela McInnis
09-25-97	Manchester,NH	Samantha Iarrobino	Michael Iarrobino	Joni Spring
	g 11777	I M. Culiu	Devil D. McCuina	Centhia Tharrian
10-09-97	Concord,NH	James McGuire	Paul D McGuire Richard Codair	Cynthia Therrien Lisa D'Ambrosia
10-15-97	Manchester,NH	Rachel Codair	Michael Sampson	Kimberly Lovely
10-17-97	Manchester,NH	Jeffrey Sampson	Aime D Blais	Julie Ferguson
10-19-97	Manchester,NH	Mallory Blais Nathan L Holt	Bradley D Holt	Jody Ann Caroselli
10-22-97	Manchester,NH		Roger L Gosselin	Jennifer Gamache
10-22-97	Manchester,NH	Jenna E Gosselin Matthew Blaisdell	James Blaisdell	Tracy Berndt
10-23-97	Leominster,MA	Hannah Greiner	David Greiner	Leslie McGraw
10-27-97	Manchester,NH	Katharine Kennedy	James Kennedy	Meredith Allen
10-29-97	Manchester,NH	Jarrett Pellerin	Shane Pellerin	Michelle Dubois
10-30-97	Manchester,NH	Isaac Harrington	Brian Harrington	Shawna Bourgoin
10-31-97	Manchester,NH	Isaac Hallington	Dian Hallington	Shawna Dourgom
11-07-97	Manchester,NH	Kayleigh Bohan	Todd Bohan	Tami Kendrigan
11-07-97	Manchester,NH	Bradford Dubisz	Michael Dubisz	Julia Gordon
11-10-97	Manchester,NH	Erika Monteith	Daniel Monteith	Audrey Scherer
11-10-27	171011011011011111111111111111111111111	LIAMA LAUTINIA		J
11-10-97	Manchester,NH	Nathaniel Murphy	Daniel Murphy	Amy Weinstock
11-10-97	Lebanon.NH	Jamie Burroughs	Jack Burroughs	Sandra Gail Park

11-10-97	Manchester,NH	Alyssa Monteith	Daniel Monteith	Audrey Scherer
11-12-97	Manchester,NH	Gardner Gendron Jr	Gardner Gendron	Tracey Anne Irzyk
11-14-97	Manchester,NH	Leo D Heffernan	Patrick Heffernan	Maureen Louney
11-14-97	Manchester,NH	Charlotte Leyden	Paul Leyden	Lauren Miller
11-18-97	Manchester,NH	Jasmine Rivera	Luis G Rivera	Rosa Gonzalez
11-21-97	Manchester,NH	Sarah M Catan	Joseph P Catan	Dena E Huckle
11-22-97	Manchester,NH	Dillon S Rozen	Michael D Rozen	Stacey U Cohen
11-23-97	Manchester,NH	Zachary La Roza	Gregory La Roza	Deborah Ulrich
11-26-97	Concord,NH	William Barnhart	Randolph Barnhart	Anne C Esmond
11-26-97	Manchester,NH	Nora Ann Owens	Jeffrey P Owens	Megann Williams
11-27-97	Boston,MA	Chadwick Feddersen	Frederick Feddersen	Jodi Lynn Herr
11-27-97	Boston,,MA	Sarah Feddersen	Frederick Feddersen	Jodi Lynn Herr
11-27-97	Boston,MA	Tyler Feddersen	Frederick Feddersen	Jodi Lynn Herr
11-30-97	Manchester,NH	Tyler Fournier	Mark Fournier	Nancy Cullerot
12-01-97	Manchester,NH	Timothy Weeks	John Weeks Ⅲ	Gail Williams
12-05-97	Manchester,NH	Justin A Hayes	Floyd Hayes III	Suzanne Renaud
12-05-97	Manchester,NH	Savannah Hayes	Floyd Hayes III	Suzanne Renaud
12-07-97	Manchester,NH	Alexis K Cote	John Sliwerski	Leanne Cote
12-08-97	Manchester,NH	Brendan Phair	Thomas Phair Jr	Patricia A Sullivan
12-09-97	Manchester,NH	Emma G Bzik	John P Bzik	Dianne Turcotte
12-10-97	Manchester,NH	Meghan E Foley	James Foley Jr	Nancy A Taranto
12-12-97	Manchester,NH	Wesley Touba	Vali Touba	Vicki Sue Bassett

### Marriages Registered in the Town of Bedford, New Hampshire for the year 1997

Date	Groom's Name	Residence	Bride's Name	Residence
01-05-97 01-11-97 01-19-97 01-19-97 01-25-97 01-25-97	Nicholas Alati Jeremiah Burrow Louis Mothon II Daniel F Owens Robert Dyer Sr Michael Barre	Bedford,NH Manchester,NH Methuen,MA Bedford,NH Bedford,NH Brattleboro,VT	Michele Simard Amber Hamel Jean M Bushee Kelley A Mooers Deborah Lane Jennifer Jean	Bedford,NH Bedford,NH Wakefield,MA Medford,MA Bedford,NH Brattleboro,VT
04-05-97 04-17-97 04-19-97 04-26-97 04-26-97 04-27-97	Brian McHugh Corey Dearborn Philip Walker John Boland David Chisholm John Sagherian Jr Douglas Rasp	Manchester,NH Manchester,NH Arlington,MA Bolton,MA Bedford,NH Bedford,NH Bedford,NH	Bethany O'Brien Sara L Cogswell Bridget Gallagher Lisa Montgomery Paula Nolet-Perry Kristen Nickerson Theresa Cushing	Bedford,NH Bedford,NH Arlington,MA Bolton,MA Bedford,NH Bedford,NH Bedford,NH
05-01-97 05-02-97 05-03-97 05-03-97 05-04-97 05-18-97 05-10-97 05-17-97 05-17-97 05-31-97 05-31-97	Uno Kim James A Clarke Jeffrey Magdziasz Patrick Brochu David Betz Mark Pearson Dick Plantier Glenn Maxwell Richard Jansson Bryan Edwards Scott Sansoucie	Bedford,NH Bedford,NH Bedford,NH Bedford,NH Bedford,NH Salem,NH Bedford,NH No Attleboro,MA Derry,NH Newmarket,NH Bedford,NH	Young Mi Lee Vickie Rajaniemi Pamela Serras Lisa Ann Gordon Lynn A Scott Laurie Leyland Darlene Linehan Jennifer Damelio Mary Jo Simpson Colleen O'Reilly Angelique Frisch	Bedford,NH Bedford,NH Merrimack,NH Bedford,NH Bedford,NH Bedford,NH Bedford,NH No Attleboro,MA Bedford,NH Bedford,NH

06-07-97	Vincent Laiosa	Medford,MA	Beth Zola	Medford,MA
06-13-97	Robert Dobles	Bedford,NH	Sue-Ellen Irwin	Bedford,NH
06-13-97	Steven Wiggin	Bedford,NH	Nancy Clayton	Bedford,NH
06-20-97	Douglas Perry	Allston,MA	Nicole Kunzig	Allston,MA
06-20-97				
	Christopher Galizio	Brighton,MA	Heidi Webster	Brighton,MA
06-21-97	Christopher Riley	Bedford,NH	Leslie Pratte	Bedford,NH
06-25-97	David Messier	Bedford,NH	Marjorie Lynch	Bedford,NH
06-26-97	Jerry Thompson	Salt Lake City,UT	Kristen Kauffman	Salt Lake City,UT
06-28-97	Chad Hamilton	Windham,NH	Debora Bonyman	Bedford,NH
		,		
07-02-97	William Coyle	Bedford,NH	Suthilak Suwannatat	Rodford MU
07-02-97				
	Francis Lichtenberger	Somerville,MA	Marjorie Lanier	Somerville,MA
07-05-97	Jeffrey Cole	Everett,MA	Tracey Leblanc	Bedford,NH
07-05-97	Kenneth Walker	Bedford,NH	Kelley Erwin	Bedford,NH
07-05-97	Corey Dezainde	Bedford,NH	Roberta Greenwood	Bedford,NH
07-08-97	Emanuel Medeiros	Somerville, MA	Rachel Rockenmache	erSomerville,MA
07-11-97	Robert Nista	Tyngsboro,MA	Sharon Langlois	Tyngsboro, MA
07-12-97	Daniel Mearls Jr	Pelham,NH	Kristina Niebel	Bedford,NH
0, 12 ,,	Damer Wearis VI	i chiani,i vii	Teristina Tyleber	Dealora,1411
07-12-97	Chad Garland	Manchester,NH	Liane Prudhomme	Bedford,NH
07-14-97	David Pilar	Durham,NH	Christine Cheever	Bedford,NH
07-19-97	Gerald Doucet	Bedford,NH	Laurene Perrault	Bedford,NH
07-19-97	Arthur Drewes III			,
07-20-97	Alului Diewes III	Bedford,NH	Simone Harper	Bedford,NH
07-26-97	Michael Grundhoefer	Milwaukee,WI	Elizabeth Dolloff	Milwaukee,WI
07-20-57	Michael Grandiociel	Will waterect, WI	Litzaocui Dolloli	Will waukce, WI
08-02-97	Peter Reilly	Bedford,NH	Jennifer Ann Ott	Hampstead,NH
08-02-97	Douglas Stewart	N Andover,MA	Carlene Hanlon	Bedford,NH
08-02-97	Kyle Southwell	Bolingbrook,IL	Anne-Marie Sonier	
	3			Bolingbrook,IL
08-09-97	Albert Blake Sr	Manchester,NH	Madeleine Dionne	Bedford,NH
08-16-97	Peter Mancini	Woburn,MA	Kristin Reynolds	Woburn,MA
08-16-97	Michael Girard	Brooklin,MA	Barbara Bettencourt	Brookline,MA
08-16-97	Patrick Duffey	Marlton,NJ	Martha Landry	Marlton,NJ
08-17-97	Robert Ponzini	N Andover, MA	Nadine Ziakas	Bedford,NH
08-23-97	Joseph Crisologo	Oak Harbor,OH	Kristina Gwinn	Okemos,MI
08-23-97	Sean Tonneson	Bedford,NH	Amy Gardner	Bedford,NH
08-23-97	Kevin Helmig	Bedford,NH	Amanda Marrocco	Bedfdord,NH
08-30-97	Jean-Paul Peguri	Bedford,NH	Monica Pedreira	Manchester,NH
08-30-97	James Ziolkowski	Stoneham, MA	Deadra Ochs	Stoneham,NH
08-30-37	Thomas Perry	Chino Hills,CA	Jean Marois	Chino Hills,CA
08-31-97	Thomas Perry	Chino Hills,CA	Jean Marois	Chino Hills,CA
09-01-97	Jason Coxall	East Boston,MA	Melissa Douglas	East Boston,MA
09-06-97	Mark Weigler	Bedford,NH	Sheryl Trudeau	Manchester,NH
09-06-97	Colin McHugh	Manchester,NH	Amy S Martin	Bedford,NH
09-06-97	Donald Shattuck	Sturbridge,MA	Kristi Lee Lemire	Sturbridge,MA
09-06-97	Craig Fahey	Bedford,NH	Laura Grady	Manchester,NH
09-07-97	Christopher Melendy	Bedford,NH	Melissa Yentile	Dunbarton,NH
09-07-97	Kaleb Jacob	Bedford,NH	Amy Lee Greene	Bedford,NH
09-14-97	Michael Labossiere	Lancaster,MA	Susan C Mauro	Lancaster,MA
09-20-97	Michael Houlihan	Newbury,MA	Elizabeth Muse	Reading,MA
09-20-97	Matthew Toolin	Bedford,NH	Michelle Bricca	Andover,MA
09-26-97	Gregory Pratt	Bedford,NH	Patricia Milonas	Bedford,NH
09-27-97	Richard House	Bedford,NH	Pamela Carroll	Bedford,NH
07-21-71	raciala House	Dealora,1911	i dificia Califoli	Dealora, IVII

09-27-97 09-28-97 09-30-97 09-27-97	Timothy Crowell John McIntire Jr Matthew Lindi Sean Frazier Jay Hunter	Bedford,NH Bedford,NH Bedford,NH Bedford,NH Bedford,NH	Tracy Klardie Kristin Paddol Margaryta Marchant Christine Villeneuve Jacqueline Tavares	Bedford,NH Bedford,NH Upton,MA Bedford,NH Bedford,NH
10-04-97	Eric O'Donnell	Bedford,NH	Jeanine Tanner	Bedford,NH
10-10-97	Shane Hanley	Bedford,NH	Kathleen Gardner	Bedford,NH
10-11-97	Erik Wallin	Manchester,NH	Jessica Kanlis	Bedford,NH
10-18-97	Regis Andrews	Merrimack,NH	Tami Sue Tart	Hooksett.NH
10-25-97	Jerome O'Neill	Springfield,MA	Holly Alden	Bedford,NH
10-25-97	Charles F Carter	Bedford,NH	Marie Eno	Bedford,NH
10-25-97	Kenneth Karklin	Campbell,CA	Heather Lauer	Campbell,CA
10-26-97	Joseph Boschetto	Watertown,MA	Kathleen Leighty	Bedford,NH
10-26-97	Matthew Pinto	Methuen,MA	Michelle Fowler	Methuen,MA
11-01-97	Michael Cummings	Bedford,NH	Barbara Swiesz	Manchester,NH
11-01-97	Paul Robichaud	Bedford,NH	Kathy Ann Wright	Bedford,NH
11-01-97	Philip Hyman	Andover,MA	Jennifer Pollard	Andover,MA
11-09-97	Marc Lachance	Bedford,NH	Anna Monroe	Reading,MA
11-15-97	Myles Gettings	Bedford,NH	Willhelmina Weidach	ier Bedford,NH
11-15-97	Patrick Coyne	Londonderry,NH	Cynthia Plant	Bedford,NH
11-23-97	Paul Kfoury Jr	Bedford,NH	Jacqueline Leblanc	Bedford,NH
11-28-97	Simuel Beckwith	New Boston,NH	Leslie J Nilson	New Boston, NH
11-29-97	Armando Roberto III	Lowell,MA	Leslie Caulfield	Bedford,NH
12-13-97	Michael Flaherty	Bedford,NH	Tina Lacombe	Bedford,NH
12-20-97	Antony Vilela	Bedford,NH	Nancy Lutters	Bedford,NH
12-26-97	Kevins Hutchins	Hooksett,NH	Tanya Balon	Bedford,NH
12-31-97	Edward Tishkevich, Jr.	Bedford,NH	Amy Gebo	Bedford,NH

### Deaths Registered in the Town of Bedford, New Hampshire for the Year Ending December 31, 1997

Date Pl	ace of Death	Deceased Name	Father's Name	Mother's Maiden Name
01-03-97. 01-06-97 01-07-97 01-09-97 01-09-97 01-10-97 01-13-97	Manchester,NH Bedford,NH Bedford,NH Bedford,NH Bedford,NH Manchester,NH Bedford,NH	Courtland Charlot Blanche Benson Helen Kane Julia Crowley Alice V Hall William Carlson Edna Melville	Unknown Charlot Anthony Brazas John T Hood Basil Verrill Ernest Weed Emile Carlson	Marian Heath Suzanna Miller Mary Borvibeau Emma Golthwaite Minnie Unknown Blanche Gould
01-13-97 01-14-97 01-14-97 01-15-97 01-18-97 01-19-97 01-19-97	Manchester,NH Bedford,NH Bedford,NH Bedford,NH Manchester,NH Bedford,NH Bedford,NH Bedford,NH	Lucy Muller Maurice Taylor Raymond Boisvert Raymond Maguy Eleanor Gleason Eva Therrien Leo Filteau	Samuel Howland Harry Wheeler Wallace Taylor Edward Boisvert Gedion Maguy Jeremiah Gleason Laucrede Dube	Edith Estes Alice Walton Verna Shatneff Alphonsine Nolet Mary Gravell Eleanor Maloney Marie Louise unknown
01-23-97 01-23-97 01-24-97 01-27-97 01-29-97	Manchester,NH Manchester,NH Bedford,NH Bedford,NH Manchester,NH Bedford,NH	Elizabeth Adamcyk Alice Browne Edward Lauble Sr Fred Schmerder Duane Johnson James Pananos	George Filteau Anthony Cofrancesco A Winfield Todd Godfried Lauble Fritz Schmerder William Johnson George Pananos	Eva Belanger Catherine unknown Myrtie Rackliff Barbara Arberquest Lena Roy Hazel George Vasilike Tassoula

01-30-97	Manchester,NH	Edward Fournier	Adelard Fournier	Sadie Therrien
01-31-97	Bedford,NH	Marcelle Simard	Auguste Courchesne	Eugenie Ducasse
02-01-97	Bedford,NH	Joseph Gagne	Louis Gagne	Gladys Goodnow
02-02-97	Bedford,NH	Cecile Bellefeuille	Joseph Laliberte	Marie St Sauveur
02-04-97	Bedford,NH	Rachel Petrowski	Alexander Hould	Alvina Dionne
02-06-97	Bedford,NH	Gramato Bathras		alexis Helen Skaniakos
02-09-97	Bedford,NH	Cecelia Dalton	Frank Ladieu	Anna Poulin
02-12-97	Bedford,NH	Armand Bilodeau	Wilfred Bilodeau	Exilia Bourassa
02-14-97	Bedford,NH	Alpherie Lacerte	Aime Lacerte	Lydia Richer
02-16-97	Manchester,NH	Jerry Coughlin	Jim Coughlin	Jeannette Fay
02-21-97	Bedford,NH	Carroll Grueter	Frank Grueter	Mary Carroll
02-23-97	Bedford,NH	Marjorie Pescatello	Irving Johnson	Anna unknown
02-24-97	Bedford,NH	William Barry Jr	William Barry Sr	Thelma Willard
02-24-97	Bedford,NH	William Schulte	Elmer Schulte	Veda Wolverton
02-28-97	Bedford,NH	Cornell Balagot Sr	Maximino Balagot	Justina Dumo
02-28-97	Bedford,NH	Adolph Bonda	Michael Bonda	Julia Waskievich
			Michael Bolida	Julia Waskievicii
03-06-97	Manchester,NH	Derek Taylor	unknown	unknown
03-06-97	Bedford,NH	Frank Cassavant	Herbert Cassavant	Emma Bennett
03-08-97	Manchester,NH	Thomas Cullity	William Cullity	Elizabeth Cremin
03-08-97	Bedford,NH	Wady Naccach	Ayoub Elhady	Shahla Elias
03-14-97	Manchester,NH	Harold Hersey	Everett Hersey	Margery Turner
03-16-97	Concord,NH	Fern V Moore	William Richmond	Marie Day
03-17-97	Bedford,NH	Lucia Boucher	Edouard Boisvert	Edouardina Duff
03-19-97	Bedford,NH	Florence Wyskill	Joseph Wyskill	Anna Wojcik
03-20-97	Bedford,NH	Helena Thomson	unknown Simpson	unknown Poole
03-21-97	Bedford,NH	John J Cox	John Cox	Lucy Baylis
03-21-97	Bedford,NH	lda Jerzyk	François Vallee	Rose Pouliot
03-27-97	Bedford,NH	Irene Hardy	Rasul Montminy	Delia unknown
03-30-97	Bedford,NH	Elizabeth Belluscio	Annabile Belluscio	Nicoletta Barbetti
03-30-97	Bedford,NH	James Beliveau	Jean Beliveau	Jarlene Cornett
04-01-97	Bedford,NH	Rita Provencher	Joseph St Pierre	Cora Pepin
04-04-97	Bedford,NH	Flora Davis	Frank Rancour	Ida unknown
04-07-97	Bedford,NH	Gretchen Potter	William Potter	Helen Lipsett
04-09-97	Bedford,NH	Levi Nichols	George Nichols	Josephine Bamber
04-15-97	Bedford,NH	Angelina Wrenn	Alphonse Morin	Alexina Siros
04-15-97	Manchester,NH	Marie Babineau	Joseph Morin	Marie Couture
04-20-97	Manchester,NH	Harry Covey	Hiram Covey	Marion Dean
04-24-97	Bedford,NH	Linda Hockman	Hilton Moore	Jacoba Sixma
04-25-97	Bedford,NH	Rita Smith	Urbin Blanchette	Marie Martel
04-25-97	Bedford,NH	Bertha Richard	Edgar Gingras	Alice Page
04-26-97	Manchester,NH	Gladys Laporte	Avery Smith	Clara Chappel
04-26-97	Bedford,NH	Angeline Cote	Godiaus Croteau	Celine Lemay
04-29-97	Bedford,NH	Noella Poirier	Pierre Fortier	Malvina Grimard
04-30-97	Manchester,NH	Anna Bain	Theodore Stevens	Rebecca Cox
05-01-97	Bedford,NH	William Blais	Edgar Blais	Alvina Manseau
05-02-97	Bedford,NH	Lillian Zetes	Henry Barry	Bertha Horsford
05-03-97	Bedford,NH	Peter Zyla Sr	Felix Zyla	Theresa Pilch
05-03-97	Bedford,NH	Armand Allison	Deneri Allison	Malvina Ernest
05-06-97	Bedford,NH	Marie Maddaus	John Leidal	Eva Heffner

05-06-97	Bedford,NH	Delvina Rhinehart	Anthony Ziarko	Anna unknown
05-08-97	Manchester,NH	Henry Latorella	Raphael Lotorella	Camilla Silverio
05-08-97	Manchester,NH	Stephen Brindisi	Daniel Brindisi Sr	Susie Gasperino
05-09-97	Bedford,NH	Simone Lafond	Adelard Lafond	Marie Maurault
05-10-97	Bedford,NH	Leo Gregoire	Armand Gregoire	Josephine Lefebvre
05-11-97	Bedford,NH	Elsie Barkalow	Daniel Prest	Lenora Hackman
05-12-97	Manchester,NH	Donald Aubertin	Ezra O'Barton	Doris Forbes
05-12-97	Bedford,NH	Marguerite Fletcher J	ohn Chapdelaine	Mathilda Tremblay
05-13-97	Bedford,NH	Jeanne Faucher	Thomas McNichol	Anna Cote
05-13-97	Bedford,NH	Lisa Lawson	Donald Lawson	Constance Click
05-13-97			Brian Akerman	Jane Barlow
	Bedford,NH	Jill Bergeron		
05-16-97	Bedford,NH	Roger Miville	Charles Miville	Arthemise Prud'Homme
05-17-97	Bedford,NH	Winona Clarkson	Kenneth Wildes	Mildred unknown
05-18-97	Bedford,NH	Albert Duchesne	Joseph Duchesne	Diana Boivin
05-20-97	Bedford,NH	Doris Camp	unknown Marchand	Camille Labrecque
05-23-97	Manchester,NH	Robert Eaton	Chester Eaton	Marjorie Tinkham
05-23-97	Bedford,NH	Adelard Boucher	Henry Boucher	Marieanne St Denis
05-25-97	Manchester,NH	Alexander Banner	James Harley	Williamina Primrose
05-29-97	Bedford,NH	Arthur Pilotte	Elery Pilotte	Delvina Lavalley
06-09-97	Bedford,NH	Dorothy Dunn	Woodford Jones	Barbara Leavens
06-09-97	Bedford,NH	Kenneth Chandler	Lawton Chandler	Esther Boutwell
06-10-97	Bedford,NH	Andre Roy	Dominique Roy	Anna Beaulieu
06-11-97	Manchester,NH	Richard Jackson	Loomis Jackson	Dollie Clegg
06-11-97	Bedford,NH	Rhea Bergeron	Theophile Dupont	Albina Rivard
		-	Charles Beck	Elizabeth Rhode
06-13-97	Manchester,NH	Helen Paul		
06-13-97	Bedford,NH	Fanny Waldman	Jacob Gravitch	Dora Lifschitz
		T44 3 6 1		-
06-17-97	Bedford,NH	Ella Marino	Daniel Mack	Emma Strozyna
06-20-97	Bedford,NH	Rena Richarad	Charles Morel	Yvonne Benard
06-22-97	Manchester,NH	Jessie Bantis	George Wilson	Sadie Sanford
06-25-97	Bedford,NH	Pauline Jarvis	Louis Mailloux	Eva Hebert
06-27-97	Bedford,NH	Olivine Allard	Stanislas Brunelle	Delina Rivard
06-28-97	Bedford,NH	Pauline Joly	Peter Derocher	Estelle Lochre
00-26-97	Deutotu,N11	raumic Joly	reter Derocher	Estelle Locille
07-01-97	Bedford,NH	Rose Boucher	Anthime Hebert	Amanda Guillemette
07-06-97		Victoria Harty	Anthony Nauceder	Agnes Osika
	Manchester,NH		•	
07-07-97	Bedford,NH	Martha St Laurent	Jean Blouin	Esther Lepage
07-09-97	Bedford,NH	Gertrude Morganstern		
07-11-97	Bedford,NH	Marguerite Meteyer I	Emile Meteyer	Emede Letourneau
07-12-97	Bedford,NH	Sara Hirsch	Harry Goldberg	Augusta Kalmowitz
07-13-97	Bedford,NH	Amalia Sabrowsky	Hermann Kiesel	Anna Hart
07-15-97	Manchester,NH	Marie LeFrancois	Ernest Lemay	Lucinda Duff
	Bedford,NH	Frances Wood	William Bull	
07-17-97				Ollie unknown
07-20-97	Bedford,NH	Elsie Zindt	Max Schwotzer	Lena Stroebel
07-22-97	Bedford,NH	Armand Lacombe	Napoleon Lacombe	Albertine Desfosses
07-22-97	Bedford,NH	Josephine Larison	Fredrick Ertel	Josephine Keller
07-25-97	Bedford,NH	Erwin Wageling	Franz Wageling	Emma Sapurka
07-28-97	Manchester,NH	Wanda Krochmal	Walter Klapsa	Victoria Gaj
07-28-97	Bedford,NH	Marianne Foster	Harry Powers	Ann Fish
07-29-97	Bedford,NH	Enid Welch	James Butterworth	Ruth Filleul
07-30-97	Bedford,NH	Miriam Preston	Benjamin Adams	Josephine Clark
00.05.07	D. 161 NT	Monton Col:	Innal Cal	Danie II.
08-05-97	Bedford,NH	Morton Cole	Isreal Cole	Bessie Hurwitz

00 00 07	Dodford NIII	Management Dillet	T Ronald Pilot Jr	Vivian Levasseur
08-09-97	Bedford,NH	Margaret Pilot		
08-10-97	Bedford,NH	Arthur Brennan	James Brennan	Ella Smith
08-10-97	Bedford,NH	Charles Grace	Edward Grace	Alice Rayworth
08-11-97	Manchester,NH	Edward McCormack	William McCormack	Ethel Jackson
08-12-97	Manchester,NH	Nicholas Kafejelis	Nicholas Kafejelis	Annie Stewart
08-13-97	Bedford,NH	Fleurette Ducharme	Jean Bergeron	Angelina Roux
08-15-97	Bedford,NH	Vernon Hurd	Willis Hurd	Grace Winslow
08-15-97	Bedford,NH	Kenneth Kuhn	Rudolph Kuhn	Mae Fournier
08-22-97	Bedford,NH	Juliette Giroux	Romeo Talbot	Eva Chabot
08-24-97	Bedford,NH	Rita Poirier	Oscar Lavallee	Tharsille Lavallee
			William Noble	
08-24-97	Bedford,NH	Beatrice Clegg		Carrie Bullard
08-26-97	Bedford,NH	Irene Burke	Jesse Houlne	Emma Lavigne
08-28-97	Bedford,NH	William Rocheleau	Ernest Rocheleau	Helen Dutrak
08-29-97	Bedford,NH	Beatrice Francoeur	Simon Cimon	Aldea Lambert
08-31-97	Manchester,NH	Frances Pearson	William Lindh	Paula Olsen
09-02-97	Bedford,NH	Elizabeth Kirrane	Christopher Peatridge	e Mary Cullen
09-10-97	Bedford,NH	James Dunn Sr	unknown	unknown
09-21-97	Bedford,NH	Virginia Mace	Harry Haynes	Florence Porter
09-26-97	Bedford,NH	Arnold Lewis	Arnold Lewis	Frances Murphy
09-26-97	Manchester,NH	Eugene Buco	Cesare Buco	Maria Iannalfo
09-27-97	Manchester,NH	Margaret Rooney	John Kent Jr	Margaret Agnew
09-27-97	Bedford,NH	Emma Graul	Gottfried Matzenauer	
03-21-31	Deutoru, MT	Elillia Grauf	Confided Marzenauer	Elizabeth Dichaic
10-01-97	Bedford,NH	Lionel Levesque	Alfred Levesque	Celia Berard
10-03-97	Bedford,NH	Robert Chabot	Adelard Chabot	Louise White
	Manchester,NH	Arthur Daneault	Alfred Daneault	Amanda Auger
10-06-97	Manchester, NA	Artiful Dalleauft	Amed Daneaun	Amanda Auger
10-09-97	Bedford,NH	Sybella Farwell	Archibald Cameron	Elspeth Fowlie
10-10-97	Manchester,NH	Henry Douville	Joseph Douville	Julia Shiney
10-10-97	Bedford,NH	Leona Letendre	James Duval	Rose Hebert
		Felicia Dionne	Alexander Dachowsk	
10-14-97	Bedford,NH			
10-17-97	Bedford,NH	Pauline Lund	Henry Martin	Rose Roy
10-21-97	Bedford,NH	lsabel Mroczynski	John Henry	Margaret Leahy
10-21-97	Bedford,NH	Lawrence Mc Lin	Patrick McLin	Marion Ruddy
10-26-97	Bedford,NH	Diana Isabelle	Henri Grenier	Hermeline Boulanger
10-28-97	Bedford,NH	Madeliene Bassett	Edwin Gilbert	Ione Hicks
10-29-97	Bedford,NH	Thelma Husson	Walter French	Evelyn Andrews
10-30-97	Bedford,NH	Stefania Piotrowski	Joseph Karp	Zofia Wieszczyk
10-30-97	Bedford,NH	Phyllis Hoitt	Alfred Richardson	Mabel Young
	,	,		
11-03-97	Manchester,NH	Mary Janosz	Michael Zaricki	Rozalia Hipmansic
11-04-97	Bedford,NH	Leon LaPerle	Flavien LaPerle	Laura Paradis
11-04-97	Bedford,NH	Katherine Deragon	John Simpson	Clara Twombley
11-08-97	Manchester,NH	Wilfred Leblanc	Antoine Leblanc	Florida Desjardins
11-09-97	Bedford,NH	Marilyn Hauser	Henry Meyer	Edna Morrow
11-10-97	Bedford,NH	Electa Thresher	Arthur Bell	Olive Wotton
		Edwin Locke	Howard Locke	Louise Ford
11-13-97	Bedford,NH			
11-13-97	Bedford,NH	Edward Breck	Maurice Breck	Mary Joyce
11-15-97	Manchester,NH	Alan Akeson	Chester Akeson	Lillian Hultman
11-21-97	Bedford,NH	Mary Gage	Henry Windle	Mary Keene
11-22-97	Bedford,NH	Goldie Halpin	Samuel Trapsky	lda Szupraner
11-23-97	Bedford,NH	Phillip Richard	Joseph Richard	Adeline Gagnon
11 <b>-</b> 26-97	Bedford,NH	Jenne White	Frank Beadle	Fanny Brown

11-26-97	Bedford,NH	Suzanne Lemay	Philippe Gill	Lumina Daneault
11-27-97	Bedford,NH	Francis Jaczuk Sr	Stanley Jaczuk	lda Buczynski
11-27-97	Manchester,NH	Frank Keane Sr	Michael Keane	Anna McGovern
11-28-97	Bedford,NH	Mildred Jaroma	John Naczas	Eva Kaczyk
11-28-97	Manchester,NH	Marie Virgin	Validore Mercier	Odelie Custeau
11-29-97	Manchester,NH	Kathleen Detato	William Doll	Catherine Fallon
11-30-97	Mancheter,NH	Theresa Allan	John Brock	Margaret Waddell
12-01-97	Bedford,NH	Jeannette Pinard	Narcisse Chaput	Florence Demers
12-01-97	Bedford,NH	Alberta Toolan	Donald Gogan	Mary Richard
12-03-97	Bedford,NH	Ellen Layzell	Carl Johnson	Elin Johnson
12-03-97	Bedford,NH	Alice Nichols	Joseph Guimond	Dorilda Plourde
12-03-97	Bedford,NH	Annette Tilton	Hugh Harney	Mary Fitzsimmons
12-06-97	Bedford,NH	Wallace Koemer	Walter Koerner	Charlotte Goller
12-07-97	Bedford,NH	Rose Houston	Edward Leahy	Gertrude O'Brien
12-10-97	Manchester,NH	Linda Bardorf	Elmer Balboni	Angela Folloni
12-12-97	Bedford,NH	Patricia Pratt	Louis Milonas	Elaine Pinsonneault
12 <b>-</b> 15-97	Bedford,NH	Bernard St Onge	Jean St Onge	Marie Brodeur
12-15-97	Bedford,NH	Mary Geringer	James Conroy	Mary Monahan
12 <b>-</b> 16-97	Bedford,NH	Eunice Fortier	Herbert Baxter	Margaret Faunan
12-17-97	Bedford,NH	Alice Jones	Walter Jones Sr	Euphemia Durgin
12-20-97	Bedford,NH	Mary Labbe	Joseph Richards	Olive Beausoleil
12-21-97	Manchester,NH	Floyd Akins	Hobert Akins	Carrie Doremus
12-21-97	Manchester,NH	Lawrence Rau	Henry Rau	Esther Clark
12-21-97	Nashua,NH	Donald Johnson	Bertil Johnson	Katharine Clark
12-22-97	Bedford,NH	Marie Cutlip	John Whiteneck	Julia Hornbrooke
12-24-97	Bedford,NH	Rita Lanteigne	John Groulx	Fabiola Sney
12-29-97	Bedford,NH	Elinor Urbanek	Frank Poeschel	Anna Schleppher
12-31-97	Bedford,NH	Mary McEvoy	William McKinley	Matilda White
12-31-97	Manchester,NH	Henri Dion	Archie Dion	Alma Forbes



### PLODZIK & SANDERSON

Professional Association/Accountants & Auditors

193 North Main Street · Concord · New Hampshire · 03301-5063 · 603-225-6996 · FAX-224-1380

INDEPENDENT AUDITOR'S REPORT ON THE INTERNAL CONTROL STRUCTURE BASED ON AN AUDIT OF GENERAL-PURPOSE FINANCIAL STATEMENTS PERFORMED IN ACCORDANCE WITH GOVERNMENT AUDITING STANDARDS

To the Members of the Town Council and Town Manager Town of Bedford Bedford, New Hampshire

We have audited the general-purpose financial statements of the Town of Bedford, as of and for the year ended December 31, 1996, and have issued our report thereon, which was qualified as indicated therein, dated May 9, 1997.

We conducted our audit in accordance with generally accepted auditing standards and *Government Auditing Standards*, issued by the Comptroller General of the United States. Those standards require that we plan and perform the audit to obtain reasonable assurance about whether the general-purpose financial statements are free of material misstatement.

The management of the Town of Bedford is responsible for establishing and maintaining an internal control structure. In fulfilling this responsibility, estimates and judgments by management are required to assess the expected benefits and related costs of internal control structure policies and procedures. The objectives of an internal control structure are to provide management with reasonable, but not absolute, assurance that assets are safeguarded against loss from unauthorized use or disposition, and that transactions are executed in accordance with management's authorization and recorded properly to permit the preparation of general-purpose financial statements in accordance with generally accepted accounting principles. Because of inherent limitations in any internal control structure, errors or irregularities may nevertheless occur and not be detected. Also, projection of any evaluation of the structure to future periods is subject to the risk that procedures may become inadequate because of changes in conditions or that the effectiveness of the design and operation of policies and procedures may deteriorate.

In planning and performing our audit of the general-purpose financial statements of the Town of Bedford for the year ended December 31, 1996, we obtained an understanding of the internal control structure. With respect to the internal control structure, we obtained an understanding of the design of relevant policies and procedures and whether they have been placed in operation, and we assessed control risk in order to determine our auditing procedures for the purpose of expressing our opinion on the general-purpose financial statements and not to provide assurance on the internal control structure. Accordingly, we do not express such an opinion.

We noted certain matters involving the internal control structure and its operation that we consider to be reportable conditions under standards established by the American Institute of Certified Public Accountants. Reportable conditions involve matters coming to our attention relating to significant deficiencies in the design or operation of the internal control structure that, in our judgment, could adversely affect the Town's ability to record, process, summarize, and report financial data consistent with the assertions of management in the general-purpose financial statements.

A material weakness is a reportable condition in which the design or operation of one or more of the internal control structure elements does not reduce to a relatively low level the risk that errors or irregularities in amounts that would be material in relation to the general-purpose financial statements being audited may occur and not be detected within a timely period by employees in the normal course of performing their assigned functions.

Town of Bedford

Independent Auditor's Report on the Internal Control Structure Based on an Audit of General-Purpose Financial Statements Performed in Accordance with Government Auditing Standards

Our consideration of the internal control structure would not necessarily disclose all matters in the internal control structure that might be reportable conditions and, accordingly, would not necessarily disclose all reportable conditions that are also considered to be material weaknesses as defined above.

### GENERAL ACCOUNTING RECORDS

The General Fund's general ledger has not been reconciled to supporting documentation for an extended period of time. Many accounts on the December 31, 1996 general fund balance sheet were unchanged from the prior year, indicating that the adjusting journal entries provided by the auditors at December 31, 1995 were not posted. Numerous individual agency and special revenue funds were scattered throughout the balance sheet. In addition, the reconciled bank balances were not in agreement with the general ledger control for the entire year.

The above conditions are considered material weaknesses in the Town's internal control structure; i.e., errors in the Town's accounting records could occur and not be detected in the normal course of operations.

We recommend that the Town Officials adhere strictly to the uniform chart of accounts as prescribed by the New Hampshire Government Finance Officers Association in their manual entitled "Financial Manuals" (The Green Book). Adoption of this chart of accounts would minimize confusion and conform to most of the State of New Hampshire's forms relating to budgets. Payments for debt service should be budgeted in the appropriate category and not to the various departments, since this item is not a departmental expenditure but an expenditure of the general fund as a whole.

The Town Officials should monitor the budget by tracking and recording actual expenditures to approved budgets as well as a continuous update of revenue availability throughout the year.

The importance of comparing the reconciled bank balances with the recorded amounts in the general ledger cannot be stressed enough. The Town's accounting records are basically maintained on a cash basis during the year and reported at year end on the modified accrual basis. We recommend that all cash balances be compared with the Treasurer's records on a monthly basis and adjustments, if any, be corrected at that time.

We noted during the course of our 1997 audit, that the new finance director has attempted to reconcile and reclassify many accounts in the general ledger. We are encouraged with the improvement and feel all the necessary accounting and financial reports and reconciliations will be accomplished in 1997.

This report is intended for the information of management and the Town Manager. However, this report is a matter of public record, and its distribution is not limited.

PLODZIK & SANDERSON Professional Association

James A. Lojka, CPA

May 9, 1997

### TREASURER'S REPORT

8,773,635.16

### TREASURER

Richard Larson, Treasurer Janet Jespersen, Asst. Treas.

 Balance January 1, 1997

 Received of:
 27,128,073.26

 Town Clerk
 2,449,431.70

 Town Office
 2,950,802.63

 Interest on Deposits
 314,217.62

Total Receipts 32,842,525.21

Total Available

Disbursements for:

Town Charges and Other 10,294,588.02 Hillsborough County 2,614,257.00 Bedford School District 19,042,353.00

Total Disbursements 31,951,198.02

Balance December 31, 1997 9,664,962.35

Escrow Account
Treasurer's Report

 ITF Various Depositors

 Balance 1/1/97
 679,104.84

 Receipts
 347,756.54

 Disbursements
 (438,447.80)

 Interest Earned
 32,100.56

 Balance 12-31-97
 620,514.14

Respectfully Submitted, s/ Richard Larson, Treasurer



Thanks to the donated labor of Galen Almeida who built the facility the Swap Shop at the Transfer Station is open Tuesday, Friday, and Saturday during acceptable weather.

### APPOINTED BOARDS/COMMISSIONS

PLANNING BOARD	
Gary A. Howard	1999
John Colton	1998
Paul Drahnak, Chairman	2000
John Jacobson	2000
M. Edward Matta	1999
Artie Robersen	Town Manager
David Danielson	Councilor
Edward Kelly, Public	Works Director
Ray L. Kiestlinger, Alt.	1999
Roger Hawk, Alt.	2000
Michael Burns	1998
Wayne Husband, Alt.	1999
Martha Gaudes, Clerk	

### PARKS AND RECREATION

Scot Pollock, Chairman	1998
Sue Thomas, Alt.	1999
Mary Selvoski	2000
Eileen Scullin	1999
William Robersen	2000
Richard Como	Councilor
Don Foster, Alt.	2000
Kevin Healy	1999

### TRUSTEES OF CEMETERIES

Ralph Wiggin, Jr.	1998
Doris Spurway	2000
Robert Sundeen	1999

### **CONSERVATION COMMISSION**


Thomas Riley	Councilor
Paul Drahnak	Planning Bd.
Dolores O'Rourke	1999
David Hershey	2000
Jon Levenstein, Chairman	1999
Dennis Withee, Alt.	2000
Thomas Ducharme, Alt.	2000

### **BOARD OF ADJUSTMENT**

Sandra J. LaMontagne, Chairman	2000
Richard Como	1998
Eugene Garceau, Alt.	1999
Christopher Bandazian	1999
Albert Gelinas	1999
Arlene Dupuis, Alt.	2000
William Walsh	1998

### HISTORIC DISTRICT COMMISSION

Marilyn Otterson	1999
Maurice Goulet	1999
D. Laurence Gott, Chairman	1998
Jeanene Procopis	Councilor
Paul Drahnak	Planning Bd.
Elizabeth Lessard, alt.	1998
Steven Korkin	1998
Jon Levenstein, Alt.	1999
Ray Minichiello, Alt.	2000



Population, 1990 Census 12,563 Assessed Valuation \$1,318,006,712

### TAX RATE per \$1,000 Assessed Value

Town	\$ 2.59
County	\$ 1.87
School	\$ 14.10

Total \$18.56

### TOWN DIRECTORY

IN AN EMERGENCY ONLY TO REPORT A FIRE SECURE RESCUE OR REACH THE POLICE

DIAL 911

### NON-EMERGENCY CALLS

Fire Department
55 Constitution Drive
Office Hours: 8:00 AM to 4:30PM
472-3219

Police Department 55 Constitution Drive Office Hours 8:00 AM to 5:00 PM Non Emergency Phone: 472-5113

### TOWN OFFICE BUILDING

24 North Amherst Road Monday - Friday, 8:00 AM to 4:30 PM Tuesdays - Open at 7:00 AM 472-5242

> Town Clerk/Tax Collector 472-3550

> > Assessor 472-5242

RECREATION DEPARTMENT
24 North Amherst Road
472-5242

### HIGHWAY DEPARTMENT

24 North Amherst Road 472-3070

Office: Monday - Friday 8:00 AM to 4:30 PM

Garage: Chubbuck Road 7:00 AM - 3:30 PM 472-3070

Landfill Hours
Closed Monday
Wednesday - Saturday 8:30 AM to 5:00 PM
Tuesdays - 7:00 AM to 5:00 PM

### LIBRARY

3 Meetinghouse Road 472-3023 Monday, Wednesday, & Thursday 9:00 AM to 8:00 PM Tuesday - 7:00 AM to 8:00 PM Friday 9:00 AM to 5:00 PM Saturday 10:00 AM to 3:00 PM Sunday 12 to 2:00 PM (courtesy of volunteers)

### **PUBLIC SCHOOLS**

Peter Woodbury School 180 County Road 622-0431

Memorial School 55 Old Bedford Road 627-1776

McKelvie Middle School 108 Liberty Hill Road 472-3951