


ANNUAL REPORTS DUBLIN, NEW HAMPSHIRE 1980

TABLE OF CONTENTS

Abstract of 1980 Town Meeting5	
Budget	
Comparative Statement	į
Detailed Statement of Payments	
Invoice and Taxes87	
REPORTS:	
Auditor	
Board of Adjustment54	į
Budget Committee	j
Civil Defense Director52	
Conservation Commission	
Conval School Board Member61	
Fire Department57	١
Health Offices54	į
Highway Department52	
Librarian	•
Planning Board56	į
Police Department55	
Recreation Committee57	۱
Route 101 By-Pass Sub-Committee)
Site Inspector	
Summer Playground Program51	
Superintendent of Cemetery53	
Tax Collector65	
Town Clerk	
Town Treasurer	j
Trustees of Trust Funds	
Resident Taxpayers	١
Schedule of Town Property64	
Statement of Bonded Debt	j
Summary of Valuation62	
Town Officers	
Town Warrant8	j
Vital Statistics	

Transcript Printing Company Peterborough, New Hampshire



DUBLIN TOWN OFFICERS 1980-1981 OFFICERS ELECTED BY BALLOT AT BIENNIAL ELECTION

Two Year Term Moderator

Moderator	
C. Robertson Trowbridge	Term Expires 1982
Six Year Terms	
Supervisors of Check List	
Andrew J. Rajaniemi	Term Expires 1982
Adele R. Knight	Term Expires 1984
Russell F. Eaves	Term Expires 1986
Officers Elected by Ballot at	
Annual March Election	
Term Commencing on Day of Election	
One Year Terms	
Town Treasurer	Nellie A. Crossley
	Clarence Babneau
Highway Agent Three Year Term	Clarence Dabneau
Town Clerk-Tax Collector	
	Town Evnings 1002
Anita J. Crowell	Term Expires 1982
Selectmen	T 1001
Arnold A. Pinney, Chairman	Term Expires 1981
Ann Walsh	Term Expires 1982
Robert V. Sharkey	Term Expires 1983
Trustees of Trust Funds	
Ralph Perkins, Jr.	Term Expires 1981
Phillip F. McLellan-Resigned 10/80	Term Expires 1982
Mary E. Krogman-Appointed 10/80	Term Expires 1982
Herbert G. Pratt	Term Expires 1983
Water Commissioners	
William Gnade	Term Expires 1981
Brian M. Barden	Term Expires 1982
Mark C. Brening	Term Expires 1983
Library Trustees	
P. Albert Rajaniemi	Term Expires 1981
Nellie A. Crossley	Term Expires 1982
Jill Lawler	Term Expires 1983
Appointed, self-perpetuating, permanent Library	
Andrew Elder Clio Pinney	Michael Worcester
	Michael Worcester
Cemetery Committee	Term Expires 1981
Richard B. Scribner	Term Expires 1982
Glen H. Scribner	Term Expires 1983
P. Albert Rajaniemi	Term Expires 1965
Dublin Member Conval School Board	Manus Erminos 1000
Story Wright	Term Expires 1983
Budget Committee	m Thursings 1001
Edward F. Whitney, Chairman	Term Expires 1981
Lucille A. McDonald, Secretary	Term Expires 1981
Bryan Hastings	Term Expires 1982
Jean Barden	Term Expires 1982
Nancy E. Campbell	Term Expires 1983

Robert W. Krogman-Resigned 11/80	Term Expires 1983									
Anne Biklen-Appointed 11/80	Term Expires 1983									
Robert V. Sharkey, Selectmen's Representative										
Recreation Committee										
William Hotin	Term Expires 1981									
Walter Snitko-Resigned 5/80										
	Term Expires 1999									
	Term Evnires 1001									
	-									
Joseph F. Wakeman	Term Expires 1985									
	-									
Officers Chosen by Voice Vote at Town M	Ieeting									
One Year Terms, commencing on day of Tov										
Memorial Day Committee										
	Daniel J. Walsh									
Town Committees Appointed by Select	men									
Allan J. Fox-Resigned 6/80 Daniel J. Walsh, Chairman-Appointed 6/80 Bryan Hastings F. Skiddy vonStade, Jr. Doris Haddock, Secretary John McKenna Joseph F. Wakeman Ann Walsh, Selectmen's Representative Board of Adjustment Robert O. Blanchette William A. Barker Term Expires 1982 Term Expires 1983 Term Expires 1985 Term Expires 1985 Term Expires 1985 Term Expires 1985 Term Expires 1986 Term Expires 1986 Term Expires 1987 Term Expires 1987 Term Expires 1988 Term Expires 1985 Term Expires 1981 Term Expires 1982 Term Expires 1983										
Robert V. Sharkey, Selectmen's Representative Recreation Committee William Hotin Walter Snitko-Resigned 5/80 Michael C. Sundstrom-Appointed 9/80 Judith Knapp, Chairman Pamela Snitko Five Year Terms Planning Board Allan J. Fox-Resigned 6/80 Daniel J. Walsh, Chairman-Appointed 6/80 Bryan Hastings F. Skiddy vonStade, Jr. Doris Haddock, Secretary Joseph F. Wakeman Ann Walsh, Selectmen's Representative Board of Adjustment Robert O. Blanchette William A. Barker Thomas P. Wright, Chairman Bisie V. Burnham, Secretary Faul F. Biklen Officers Chosen by Voice Vote at Town Meeting One Year Terms, commencing on day of Town Meeting Measurer of Wood and Bark Memorial Day Committee Town Committees Appointed by Selectmen Three Year Terms Conservation Commission Marsha Niemela, Secretary Jay Jacobs Isabel W. Pratt, Chairman William S. McClellan Michael V. Walker Arr Expires 1983 Term Expires 1983										
	Term Expires 1981									
	Term Expires 1983									
Michael V. Walker	Term Expires 1983									
	Term Expires 1983									
William L. Bauhan	Term Expires 1983									
Dublin By-Pass Committee										
Sub-Committee of Planning Board										
Term Indefinite										
	Gordon R. Knight									
	Judson D. Hale									
Representatives & Town Officers Appointed by	y Selectmen									
Term of Office is one year, except as noted, comme	ncing April 1, 1981									
Overseer of the Poor										
	Robert V. Sharkey									
Police Chief (Term Expires 1981)	Robert V. Sharkey Robert N. McLean									

Police Officer, Full-time (Resigned 12/80) Police Officers, Special

School Officer Fire Chief **Deputy Fire Chiefs**

Superintendent of the Cemetery Director of Civil Defense Superintendent of Town Dump Site Inspector Deputy Town Clerk Deputy Tax Collector Administrative Assistant to Selectmen Dublin Director, Monadnock Region Association **Dublin Representative SNHRPC**

Dublin Members-Monadnock & Gap Mountain Advisory Commission, DRED, State of New Hampshire **Ballot Inspectors:** Alice McKenna(D) Lucille McDonald (D)

Town Officers Appointed by State Authorities

Brian M. Barden

Daniel J. Walsh Health Officer Forest Fire Warden **Deputy Forest Fire Wardens** 1st: Michael V. Walker 2nd: Brian McDonald 3rd: Michael M. Worcester

Charles J. Bivona, Jr. Christopher Joseph Glenna S. Eaves Michael M. Worcester 1st: Russell F. Eaves 2nd: Brian McDonald Charles S. B. Pillsbury Brian M. Barden Clarence Babneau Brian M. Barden Alice F. McKenna Christine Sangermano Linda L. Van Wyk Robert W. Krogman **Doris Haddock** F. Skiddy von Stade, Jr. Mary McKee Beekman H. Pool Candace Walker (R) Patricia Walker (R)

Lawrence E. Somero

Albert R. Caisse

Term Expires 3/9/82 Term Expires 12/31/83 Term Expires 12/31/83 4th: Frederick Woodward 5th: Dennis Monaghan 6th: Henry A. Campbell

ABSTRACT OF THE ANNUAL TOWN MEETING TOWN OF DUBLIN **DUBLIN, NEW HAMPSHIRE 03444**

Polls were open 10:00 A.M. to 6:00 P.M., March 11, 1980 at the Town Hall. Results were as follows:

Article 1. Officers Elected: Town Treasurer, 1 year, Nellie Crossley; Selectman, 3 years, Robert V. Sharkey; Highway Agent, 1 year, Clarence Babneau; Trustee of Trust Funds, 3 years, Herbert G. Pratt; Library Trustee, 3 years, Jill Lawler; Water Commissioner, 3 years, Mark C. Brenning; Cemetery Committee, 3 years, P. Albert Rajaniemi; Planning Board, 5 years, Joseph P. Wakeman; Board of Adjustment, 5 years, Paul Biklen; Recreation Committee, 3 years, Pamela Snitko, Two (2) Members Budget Committee, 3 years, Nancy E. Campbell, Robert W. Krogman; Town Moderator, 2 years, C. Robertson Trowbridge, Supervisor of the Checklist, 6 years, Russell Eaves; Contoocook Valley School District Moderator, 1 year, Harvey Chandler; Contoocook Valley School District Board Member, 3 years, E. Story Wright.

Article 2. We voted to adopt the provisions of RSA 72:43b and 43c for expanded exemptions on real estate which provide for a resident 65 years of age up to 75, a \$5,000. exemption; a resident 75 years of age up to 80, a \$10,000. exemption; a resident 80 years of age or older, a \$20,000. exemption, provided that the resident owns the real estate individually or jointly with another or his spouse with whom he has been living for at least 5 years, as man and wife; said resident had a net income of less than \$9,000. and owns assets of any kind, tangible or intangible, less

bona fide encumbrances, not in excess of \$50,000. 266 Yes, 40 No.

Article 3. We voted to adopt the following Proposed amendments to the Dublin Zoning Ordinances:

I. "Add a Neighborhood Commercial District" at Bonds Corner. 213 yes, 103 no. II. "Change the 'Table of Use Regulations' to include Neighborhood Commercial District (and other minor changes)". 179 yes, 99 no.

III. Regulate development on Steep Slopes. 219 yes, 84 no.

IV. a. To clarify the wording on Article III, Paragraph D, referring to mobile homes permitted at present and will still be permitted.

b. Change the wording, numbers and acreage on Article IX, section G, Paragraph 3, Subsection (a) pertaining to Multi-family dwellings. Permitted at present and will continue to be permitted. 235 yes, 60 no.

Article 4. (Unofficial Ballot) Question 1. Do you agree with the By-pass Subcommittee's recommendation that Corridor B3 with slight variation be the

corridor for the eventual Route 101 By-Pass of Dublin? 223 Yes, 107 No.

Question 2. If your answer is no to Question 1. Are you in favor of any By-Pass of Dublin? 64 Yes, 63 No.

Question 3. If your answer is yes to Question 2, which corridor would you choose as

the best? G-26, I-6, B2-2, B1-1, F-3, A-1, C-1, F1-1.

Article 5. (Unofficial Ballot) Question 1. If Harrisville is successful in some way in keeping any Route 101 By-pass from intruding there, do you favor a Route 101 By-pass construction within Dublin borders? 79 Yes, 90 No.

Question 2. If your answer is yes to Question 1, in which one of the following 3

corridors do you want to have the by-pass constructed?

- a. The F Corridor which starts at the Old Harrisville Rd, crosses the Cemetery Cove of Dublin Lake and continues south of Route 101 and Dublin Hill to rejoin Route 101 at Summers Sport Shop or Bond's Corner? 15 Yes.
- b. The Southwestern New Hampshire Regional Planning Commission's Corridor "I" which starts near Old Harrisville Rd., swings north of the cemetery, crosses

Route 101 about 650 feet west of the New Harrisville Rd. intersection and continues south of Route 101 and Dublin Hill to rejoin Route 101 at the junction of Route 101 and East Harrisville Rd. 16 Yes.

c. The "G" Corridor which starts east of Chesham Rd., runs south of Dublin

Lake and the Village and rejoins Route 101 at Bonds Corner? 38 Yes.

Question 3. If your vote to the first question is No, which one of the following do you want? a. Route 101 as it is? 39 Yes. b. Route 101 improved by widening and grading? 42 Yes.

Meeting resumed on March 15, 1980, at the Dublin Consolidated School, 1:00 P.M., C. Robertson Trowbridge, Moderator, presiding, to act on the following

articles:

Article 6. Officers chosen by voice vote: Measurer of Wood and Bark, Clarence Babneau; Memorial Day Committee, Brian Barden, Robert Blanchette, Daniel Walsh.

Article 7. It was voted to accept as printed the reports of agents, auditors and committees.

Article 8. It was voted to accept certain Trust Funds as Follows:

Alticico. It was voicuto accept certain Trust I and as I onows.	
Jesse I & Christy Doyle	\$100.
David Elder	200.
Betsy A. King Lot	200.
The Kingdom	200.
Julien McKee	100.
Edward Rathbun	100.
William M. Summers	100.
Waite Lot	100.

Article 9. It was voted that the selectmen borrow money in anticipation of taxes. Article 10. It was voted that the selectmen may administer and dispose of any

Real Estate acquired by Tax Deed.

Article 11. It was voted to prohibit the dumping and storage of hazardous industrial and nuclear waste products within the Town of Dublin when not preempted by the State or Federal Statute. Penalties for judged violations to be assessed by the Board of Selectmen with due consideration of State Penalty

guidelines for such infractions.

Article 12. It was voted to raise and appropriate the sum of forty-eight thousand dollars (\$48,000.00) for the purchase of a new highway dump truck to replace the 1971 Chevrolet truck. This truck will include a new front plow plus front plow attachments and a new wing plow with wing plow attachments. And to authorize the Selectmen to withdraw from the Heavy Highway Equipment Fund Account of Capital Reserve the sum of twenty thousand dollars (\$20,000.00) and to raise the balance of twenty-eight thousand dollars (\$28,000.00) through the issuance of an eight year note. 105 Yes, 14 No.

Article 13. It was voted to discontinue the so-called Ox-Bow extention road from the point of its junction with Upper Jaffrey Road on the present Albrecht property (formerly Maurice Hale's driveway) to its point of intersection with the old

Learned Road extention.

Article 14. It was voted to raise and appropriate the sum of six thousand nine hundred fifty dollars (\$6,950.00) for the purchase of a new Police Cruiser of which two thousand seven hundred sixty-three dollars (\$2,763.00) will be raised by taxation and the remaining four thousand one hundred eighty-seven dollars (\$4,187.00) be withdrawn from the Cruiser account of Capital Reserve.

Article 15. It was voted to raise and appropriate the sum of twelve thousand four hundred dollars (\$12,400.00) for the salary and benefits for a certified full time Police Officer and to accept reimbursement of up to six thousand two hundred

dollars (\$6,200.00) from the New Hampshire Highway Safety Agency to defray the costs. 87 Yes, 44 No.

Article 16. It was voted to withdraw from the Town's Sidewalk Account the sum of two thousand five hundred dollars (\$2,500.00) to patch and resurface that portion of sidewalk from the Town Library to the top of Dublin Hill.

Article 17. It was voted to raise and appropriate the sum of two thousand two hundred ten dollars (\$2,210.00) for the repair of the Library slate roof including

furnishing and installation of new flashing and drains.

Article 18. It was voted to raise and appropriate the sum of twenty-eight thousand dollars (\$28,000.00) to install a new artesian well, new concrete wall, and a new septic system to accommodate the Town Hall and Library. This project will be subject to a bid process from plans and specifications furnished by the Planning Board and Selectmen.

Article 19. It was voted to raise and appropriate the sum of three hundred dollars

(\$300.00) towards the support of the Grand Monadnock Arts Council.

Article 20. It was voted to raise and appropriate the sum of two thousand five hundred fifty dollars (\$2,550.00) to update the 1976 Real Estate appraisals of Dublin.

Article 21. It was voted that the Town appropriate and authorize the Selectmen to withdraw from the Revenue Sharing Fund established under the provisions of the State and Local Assistance Act of 1972 for the use as set-offs against budgeted appropriations for the following specific purposes and in the amounts indicated.

Library Roof Repair Article 17	\$2,210.00
Appraisal Update Article 20	2,550.00
Town Maintenance offset on expenses	4,507.00
	\$9,267.00

Article 22. It was voted to raise and appropriate the sum of twenty thousand dollars (\$20,000.00) for Capital Reserve to be allocated against the following individual accounts:

Heavy Highway Equipment	\$7,000.00
Police Cruiser	3,000.00
Fire Equipment	5,000.00
Dump Equipment	3,000.00
Cemetery Enlargement	2,000.00
4 41 1 co mm 1 1 1 4 1 1 1	1 1 0 11

Article 23. The hudget was passed as printed and amended as follows:

Al ticle 25. The budget was passed	as printed and anici	ided as iditom	J.
APPROPRIATIONS	-		NOT
LINE	FROM	ТО	RECOM-
			MENDED
10 Police Dept.	28,011	26,539	1,872
16 Insurance	14,130	14,965	·
64 Retirement	6,400	7,400	
76 Police Officer	0	11,000	
80 Arts Council	0	300	
85 Total Appropriations	387,149	398,812	2,342
Raise by Taxes	166,	860 [′]	· ·
REVENUE			
127 Sale of Town Property	500	4,500	
128 State Funds	0	6,200	
132 Proceeds Bonds	56,000	28,000	
Total Revenue	249,752	231,952	
Meeting adjourned 5:05 P.M.			

Respectfully Submitted, Anita J. Crowell Town Clerk

TOWN WARRANT

STATE OF NEW HAMPSHIRE

To the inhabitants of the Town of Dublin qualified to vote in Town Affairs:

You are hereby notified that the Polls will be open at the Town Hall from 10:00 A.M. to 6:00 P.M. on Tuesday, March 10, 1981 to bring in your ballots for the following elected officials, and pursuant to the authority of RSA 39:2-a and the vote of the Town on March 13, 1979, all business other than ballot questions will be recessed until March 14, 1981 at 1:00 P.M. at the Dublin Consolidated School to act upon the following:

ARTICLE I

To bring in your ballots for the following officers:

One Year Terms

Town Treasurer, Highway Agent, Moderator Conval School District, One (1) Trust ee of Trust Funds.

Two Year Terms

One (1) Member of Budget Committee.

Three Year Terms

Selectman, Trustee of Trust Funds, Water Commissioner, Library Trustee, Member of Cemetery Committee, Two (2) Members of Budget Committee, Two (2) Members of Recreation Committee.

Five Year Terms

Member of Planning Board, Member Board of Adjustment.

ARTICLE I-A

Shall we adopt the provisions of RSA654:34-a permitting applications for changes in party affiliation to be made with the town clerk? Yes_____No___(By Petition)

ARTICLE II

To choose all necessary Town Officers.

ARTICLE III

To hear the Reports of Agents, Auditors, Committees, heretofore chosen, and to pass any vote relating thereto.

ARTICLE IV

To see if the Town will vote to accept certain Trust Funds, as follows: \$200.00

W. Russell Peabody Lot

ARTICLE V

To see if the Town will vote to authorize the Selectmen to borrow money in anticipation of taxes and raise and appropriate a sum not to exceed \$15,000.00 to cover the interest on the notes, or take any other action relating thereto.

ARTICLE VI

To see if the Town will vote to authorize the Selectmen to administer and dispose of any Real Estate acquired by tax deed, or take any other action relating thereto.

ARTICLE VII

To see if the Town will vote to authorize the Selectmen to dispose of obsolete law books, maps and other materials no longer necessary to the Town, or take any other action relating thereto.

ARTICLE VIII

To see if the Town will vote to decrease the amount of the tax exemption upon dormitories, dining rooms and kitchens of The Dublin School and The Dublin Christian Academy to \$150,000.00 of value for each institution, or to take any other action relating thereto.

ARTICLE IX

To see if the Town will vote to raise and appropriate the sum of \$646. (six hundred and forty six dollars) to install a railing on the stairway between the Library and the Town Hall. Recommended by the Budget Committee.

ARTICLE X

To see if the Town will vote to authorize the oiling of Windmill Hill Road from Parsons Road to the Upper Jaffrey Road.

ARTICLE XI

To see if the Town will vote to authorize the Selectmen to contract for computer services to produce Town Warrants, tax bills and related paperwork and raise and appropriate the sum of \$1,200. (twelve hundred dollars) for this purpose, or take any other action relating thereto.

Recommended by the Budget Committee.

ARTICLE XII

To see if the Town will vote to authorize the Selectmen to appoint a committee to study the problem of disposing of Dublin's waste, in view of the fact that the estimated life of the present landfill is two to three years, said committee to report and make recommendations at the next Town Meeting. (Petition)

ARTICLE XIII

To see if the Town will vote to raise and appropriate the sum of \$3,512.68 (three thousand five hundred twelve dollars and sixty-eight cents) to support the services of the Monadnock Community Visiting Nurse Association, Inc. This local request for financial support is based on a \$2.74 per capita formula, or take any other action relating thereto.

Not Recommended by the Budget Committee.

ARTICLE XIV

To see if the Town will vote to raise and appropriate the sum of \$648.50 (six hundred forty eight dollars and fifty cents) to support the services of the Monadnock Family Health Services. This local request for financial support is based on a \$0.50 per capita formula.

Recommended by the Budget Committee.

ARTICLE XV

To see if the Town will vote to authorize the repair of the sidewalk from the Library to the top of Dublin Hill and authorize the Selectmen to withdraw from the Sidewalk Savings Account up to \$3,000. for this purpose, or take any other action relating thereto.

Recommended by the Budget Committee.

ARTICLE XVI

To see if the Town will vote to authorize the Selectmen to withdraw the remaining \$6,000. from the Sidewalk Savings Account and place it in a Capital Reserve Sidewalk Account, or take any other action thereto.

ARTICLE XVII

To see if the Town will vote to raise and appropriate the sum of \$300. (three hundred dollars) to support the Grand Monadnock Arts Council or take any other action relating thereto.

Not recommended by the Budget Committee.

ARTICLE XVIII

To see if the Town will vote to raise and appropriate the sum of \$8,105. (eight thousand one hundred and five dollars) to renovate the existing fire hydrant system, or take any other action relating thereto.

Recommended by the Budget Committee.

ARTICLE XIX

To see if the Town will vote to require that the ratio of de-icing salt to sand, as placed upon all roads under jurisdiction of the Road Agent, be as close to one-to-twenty as is possible, in order to protect wells and trees. Nothing in this ordinance shall be construed to prevent said Road Agent, in times of emergency or where an extreme public hazard exists, from using a higher percentage of salt. (Petition)

ARTICLE XX

To see if the Town will vote to raise and appropriate the sum of \$1,250. (one thousand two hundred and fifty dollars) for a new radio for the 8M3 fire truck, update the radio in the 8M5 fire truck and update the portable radio for the Fire Department. Recommended by the Budget Committee.

ARTICLE XXI

To see if the Town will vote to raise and appropriate the sum of \$3,000. (three thousand dollars) for a new York rake for the Highway Department, or take any other action relating thereto.

Recommended by the Budget Committee.

ARTICLE XXII

To see if the Town will vote to raise and appropriate the sum of \$500. (five hundred dollars) to hire a consultant to aid the Town Hall Planning Committee in preparing plans for the renovation and remodeling of the Town Hall. Also, to see if the Town will accept a matching grant of \$500. (five hundred dollars) from the State Historic Preservation Program for the same purpose, or take any other action relating thereto Recommended by the Budget Committee.

ARTICLE XXIII

To see if the Town will vote to raise and appropriate the sum of \$500. (five hundred dollars) to be used in payment of a consultant's fee for final plans for the expansion of the Dublin cemetery.

Recommended by the Budget Committee.

ARTICLE XXIV

To see if the Town will vote to raise and appropriate the sum of \$4,332. (four thousand three hundred and thirty two dollars) to insulate the heated area of the Town Hall, or take any other action relating thereto.

Recommended by the Budget Committee.

ARTICLE XXV

To see if the Town will vote to raise and appropriate the sum of \$1,300. (one thou-

sand three hundred dollars) to insulate the ceiling area of the Fire Station, or take any other action relating thereto.

Recommended by the Budget Committee.

ARTICLE XXVI

To see if the Town will vote to accept the State of New Hampshire Law Enforcement pay scale for the Dublin Police Department to start on January 1, 1982, or take any other action relating thereto.

ARTICLE XXVII

To see if the Town will vote to appropriate and authorize the withdrawal from the Federal Revenue Sharing Fund for use as setoffs against budgeted appropriation for the following specific purposes and in amounts indicated herewith, or take any other action hereon:

APPROPRIATION	ARTICLE	AMOUNT
Computer Services	11	\$ 1,200.
Consultant Services-Town Hall	22	500.
Consultant Services-Cemetery	23	500.
Insulation of Town Hall	24	4,332.
Insulation of Fire Station	25	1,300.
Town Maintenance		7,523.
	TOTAL	\$15,355.

ARTICLE XXVIII

To see if the Town will vote to withdraw from the Recreation Account in the Capital Reserve the sum of \$2,161.80 plus any interest accrued from December 31, 1980 to the date of withdrawal, to be used as setoff against budgeted appropriation for the Recreation Summer Program.

Recommended by the Budget Committee.

ARTICLE XXIX

To see if the Town will vote to raise and appropriate the sum of \$5,000. (five thousand dollars) for Capital Reserve for the purpose of renovating the Town Hall Building, or take any other action relating thereto.

Not recommended by the Budget Committee.

ARTICLE XXX

To see if the Town will vote to raise and appropriate the sum of \$20,000. (twenty thousand dollars) for Capital Reserve, to be allocated against individual Capital Reserve accounts, as follows:

CAPITAL RESERVE ACCOUNT	A	MOUNT
Heavy Highway Equipment		\$ 7,000.
Fire Equipment		5,000.
Police Cruiser		3,000.
Dump Equipment		3,000.
Cemetery Enlargement		2,000.
	TOTAL	\$20,000.

ARTICLE XXXI

To see if the Town will vote to petition the Representatives and Senators who represent the Town in the General Court, the concurrent resolution to amend the State Constitution to limit the annual increase in spending by the State or any city, town or other governmental unit of the State to five percent. (Petition)

ARTICLE XXXII

To see if the Town will vote to accept the Budget submitted by the Budget Committee and to see what sum the Town will vote to raise and appropriate in relation thereto.

Given under our hands and seals this 16th day of February 1981.

Arnold A. Pinney Ann Walsh Robert V. Sharkey Selectmen of Dublin

BUDGET OF THE TOWN OF DUBLIN, N.H.

Approp-	Select-	Budget Committee					
riations	men's	Recom-	Not				
		mended	Recom-				
1980			mended				
(1980-81)	(1981-82)	(1981-82)					
10.880	14.225	14.225	250				
2,000	,	,					
1.928	970	970					
1,020	0.0						
4 850	6 300	6 300					
3,100	0,000	0,000					
500	500	500					
300	300	300					
50	50	50					
90	อบ	50					
	44 000	44 000					
37,539	41,980	41,980					
		40.40-					
9,710	10,195	10,195					
		•					
375	375	375					
2,430	2,600	2,600					
25	25	25					
12,900	9,817	9,817					
2,607	3,513		3,513				
419	649	649					
1,000	1,000	1,000					
,							
•							
1,200	0,000	2,203					
4.570	4.950	4.950					
7,001	0,020	0,020					
	1 330	1 330					
	1,000	1,000					
	1980 (1980-81) 10,880 9,698 1,928 4,850 3,100 500 50 37,539 9,710 1,000 3,880 14,965 125 1,375 375 2,430 25 12,900 2,607	riations men's Budget 1980 1981 (1980-81) (1981-82) 10,880 14,225 9,698 12,860 1,928 970 4,850 6,300 3,100 3,500 500 500 50 50 37,539 41,980 9,710 10,195 1,000 1,000 3,880 2,980 14,965 24,530 125 125 1,375 1,025 375 375 2,430 2,600 25 25 12,900 9,817 2,607 3,513 419 649 1,000 1,000 101,926 108,017 7,200 8,000 4,570 4,950	riations Budget mended 1980 1981 1981 (1980-81) (1981-82) (1981-82) 10,880 14,225 14,225 9,698 12,860 12,860 1,928 970 970 4,850 6,300 6,300 3,100 3,500 3,500 500 500 500 500 500 500 50 50 50 37,539 41,980 41,980 9,710 10,195 10,195 1,000 1,000 1,000 3,880 2,980 2,980 14,965 24,530 24,530 125 125 125 1,375 1,025 3,75 2,430 2,600 2,600 25 25 25 12,900 9,817 9,817 2,607 3,513 419 649 649 1,000 1,000 1,000 101,926 108,017 108,017 7,200 8,000 8,000 4,570 4,950 4,950 7,504 8,820 8,820				

Librarios				
Libraries: Library	10.550	10 212	10 212	
Library	10,550	12,313	12,313	
Public Welfare:				
Town poor	250	250	250	
Old age assis-	200	200	250	
tance & Juve-				
nile Care	250	8,902	8,902	
	200	0,002	0,002	
Patriotic Purposes:				
Memorial Day - Old home day	485	505	505	
, , , , , , , , , , , , , , , , , , , ,				
Recreation:				
Parks & Playground, Inc.				
band concerts	650	1,000	1,000	
Recreation Com.	850	750	750	
Recreation ComSum.Prog.	3,915	4,381	4,381	
Public Services Enterprises:				
Cemeteries	4,850	4,415	4,415	
Unclassified:				
Damages and Legal expenses	600	900	900	
Adv. & Reg. Assoc.	1,185	1,188	1,188	
Employees' retirement				
and Social Security	7,400	8,850	8,850	
Grand Mon. Council	300			300
Fire Station Insulation		1,300	1,300	
Debt Service:				
Principal-long term				
notes & bonds	12,621	13,812	13,812	
Interest-long term	· ·	,	ĺ	
notes & bonds	2,640	3,610	3,610	
Interest on temporary loans	4,000	15,000	15,000	
Capital Outlant Total for 1000	07 710		ŕ	
Capital Outlay: Total for 1980 Installation of railing	87,710	646	646	
Computer Services				
Fire Hydrant Renovation		1,200 8,105	1,200 8,105	
Radio & Update Fire Dept.				
York Rake		1,250 3,000	1,250 3,000	
Town Hall Consultant		500	500	
Cemetery Consultant		500	500	
		000	000	
Payment to Capital Reserve				
Fund	20,000	20,000	20,000	
Town Hall Insulation		4,332	4,332	
Capital Reserve -				
Town Hall Renov.	0.500	5,000	0.000	5,000
Sidewalk Resurfacing	2,500	3,000	3,000	
Total Appropriations	401,312	394,045	385,532	9,063

Less: Amount of Estimated Revenues, Exclusive of Taxes (Line 137) Amount of Taxes to be Raised (Exclusive of School and County Taxes)

196,896.00 188,636.00

SOURCES OF REVENUE Estimated Actual Estimated Revenues Revenues Revenues 1980 1980 1981 (1980-81) (1980-81) (1981-82 From Local Taxes: **Resident Taxes** 6.600 6,570.00 6,600 National Bank Stock Taxes 25.25 25 15 **Yield Taxes** 7,000 3,753.57 3,500 2,500 3,500 **Interest on Delinquent Taxes** 3.568.91 Resident Tax Penalties 50 105.00 75 **Inventory Penalties** 200 200.00 200 From State: Meals and Rooms Tax 7,000 7,932.42 8,000 Interest and Dividends Tax 68,000 68,292.08 70,000 Savings Bank Tax 3,300 3,600 3,775.12 **Highway Subsidy** 19,550 20,480,48 20,492 **National Forest Reserve** 50 43.32 45 Reimb.a/c State-Federal Forest Land 150.00 Reim.a/c Road Toll Refund 700 642.17 500 Reim.a/c Business Profits Tax 3,500 3,700 3,795.00 N.H. Highway Safety 6,200 1,804.55 4,000 Reimb.a/c Juvenile Care 1,100 600.00 Highway Subsidy-Spec. (carry over) 1,330 From Local Sources, Except Taxes Motor Vehicle Permits Fees 32,000 37,182.00 35,000 Dog Licenses 700 1,081.45 900 Business Licensed, Permits and Filing Fees 200 200 193.00 Rent of Town Property 2,750 1,000 2,250.00 Interest Received on Deposits 4,289.00 2,000 Income From Trust Funds 4,000 2,530.00 6,102 **Income From Departments** 3,420 1,093.75 2,760 Sale of Town Property 4.500 4.634.00 Sidewalk resurfacing - savings a/c 2,500.00 3,000 2,500 **Receipts Other Than Current Revenue:** Proceeds of Bonds and Long Term Notes 28,000 23,991.00 Withdrawal From Capital Reserve 24,200 24,187.00 2,162 Revenue Sharing Fund 9,267 9,267.00 15,355 **Total Revenues and Credits** 234,452 234,936.07 196,896

COMPARATIVE STATEMENT OF APPROPRIATIONS AND EXPENDITURES Fiscal Year Ending December 31, 1980

	Over-	draft		\$2,285.76						140.00							1,826.44								3.50			9	213.63		
Unex-	pended	Balance			\$247.27	146.84	11.74		80.04		181.00	24.38		504.01	253.65	2.00		1,706.20	175.00	20.00	218.03			150.95		285.65		12,947.86		389.83	18.72
	Expendi-	tures		\$13,165.76	9,584.12	1,781.16	4,838.26		7,319.96	3,240.00	319.00	25.62		26,190.19	9,510.80	995.00	16,791.44	2,173.80	425.00	105.00	156.97	3,485.55		5,305.05	28.50	12,614.35		96,539.23	7,413.63	4,180.17	981.28
Total	Amount	Avail.		\$10,880.00	9,831.39	1,928.00	4,850.00		7,400.00	3,100.00	200.00	20.00		26,694.20	9,764.45	1,000.00	14,965.00	3,880.00	00.009	125.00	375.00	3,485.55		5,456.00	25.00	12,900.00		109,487.09	7,200.00	4,570.00	1,000.00
Receipts &	Approp-Reimburse-	ments			\$133.39									155.20	54.45							2,110.55						57.09			
	Approp-R	riation		\$10,880.00	9,698.00	1,928.00	4,850.00		7,400.00	3,100.00	200.00	20.00		26,539.00	9,710.00	1,000.00	14,965.00	3,880.00	00.009	125.00	375.00	1,375.00		5,456.00	25.00	12,900.00		109,430.00	7,200.00	4,570.00	1,000.00
		Title of Appropriation	GENERAL GOVERNMENT	Town Officers' Salaries	Town Officers' Expenses	Election & Registration Expense	Town Hall & Other Bldgs.	Employees' Retirement & Social Security &	Unemployment Compensation	Reappraisal of Property	Property Maps & Annual Revision	Municipal Budget Committee	PROTECTION OF PERSONS & PROPERTY	Police Department	Fire Department	Care of Trees	Insurance	Planning & Zoning	Damages & Legal Expenses	Civil Defense	Board of Adjustment	Conservation Commission	HEALTH DEPARTMENT	Health Related Expenses	Vital Statistics	Town Dump & Solid Waste	HIGHWAYS	Town Maintenance-Summer & Winter	Street Lights	General Expense Highway Department	Town Road Aid

						;	93.44	4,321.19									2,200.00	\$11,083.96		\$11,083.96
	250.00 250.00	55.00	266.54	363.72		2,383.14				3,511.34	17.35	4,009.00	725.00	0000	289.33	00 000 6	2,300.00	\$31,729.34		\$31,729.34
11,653.88		430.00	5,655.71	4,486.28	2,000	10,237.86	2,733.44	8,321.19	20,000.00	7,488.66	6,932.65	43,991.00	1,825.00	300.00	28,000.00	2,210.00	2,200.00	\$4,771.81 \$406,083.81 \$385,438.43	57,550.00 465,626.50	\$908,614.93
11,653.88	250.00	485.00	5,922.25	4,850.00	200016	12,621.00	2,640.00	4,000.00	20,000.02	11,000.00	6,950.00	48,000.00	2,550.00	300.00	28,000.00	2,210.00	7,300.00	\$406,083.81	57,550.00 465,626.50	\$929,260.31
1,103.88			1,157.25															\$4,771.81	2,119.92	\$6,891.73
10,550.00	250.00	485.00	4,765.00	4,850.00	200414	12,621.00	2,640.00	4,000.00	40,000.00	11,000.00	6,950.00	48,000.00	2,550.00	300.00	28,000.00	2,210.00	2,500.00	\$401,312.00	57,550.00 463,506.58	\$922,368.58
LIBRARIES PITRI IC WEI FABE	Town Poor Old Age Assistance	FAIRIOILE FORFOSES Memorial Day Parks & Playgrounds	RECREATION PUBLIC ENTERPRISES	Cemetery Regional Associations	DEBT SERVICE	Principal-Long Term Notes	Interest-Long Term Notes	Interest-Temporary Loans	CAPITAL OUTLAY	Salary, Full-time Police Officer	Police Cruiser	Highway Truck	Appraisal Update	Monadnock Arts Council	Septic, Well & Wall	Library Rool	Sidewan repair Equipment for 1979 Fire Truck	Totals (Exclusive of County & School) MISCELL ANFOUS	County Tax Assessment Contoocook Valley School District	TOTALS

REPORT OF THE BUDGET COMMITTEE

The 1980 Budget Committee met fourteen times during the 1980-1981 budget preparation year — March 1980-March 1981, the first meeting on April 23 being an organizational meeting at which both Chairman Edward Whitney and Secretary Lucille McDonald attempted to persuade other members to take their places, but to no avail. So, Whitney and McDonald were elected Chairman and Secretary, respectively, for another year.

Quarterly meetings were held to review financial reports of the various departments, meticulously prepared by Selectmen's Admin. Ass't. Linda L. Van Wyck. These reviews are held in accordance with the Municipal Budget Law which requires that "The budget committee shall meet periodically to review the statement of all expenditures submitted to them by the selectmen..."

Meetings with department heads to examine 1981 budget requests began on November 24th, and were held approximately once a week from that date on. To save time, subcommittees were appointed to review in detail the budgets of some departments such as the Highway, Fire and Cemetery. The required Public Hearing on the Budget will be held during the week of February 9-13.

At this writing, all departments' line item budget requests have been gone over once, and the second review process is about to start. In the second review, with the final results of the previous year at hand, a closer look is given to each line item, questionable figures are gone over with the department head involved, and necessary adjustments are made. Every effort is made to keep increases at a reasonable level. But again this year, as expected, budgets are up, largely due as in the past to the increased cost of oil, supplies, and salaries, and the resulting increase in the cost of insurance.

One item showing a substantial increase this year is the cost of interest paid on temporary loans — the money borrowed to run the Town in anticipation of property tax payments which are not received until the end of the year. The increase this year is due to the fact that in past years the Town had a substantial surplus which acted as a reserve, or cushion, from which the Town could pay its bills, thus delaying the taking out of a loan, and reducing the amount of money which had to be borrowed.

However, in the past two years, in an effort to keep property taxes from rising too steeply in one year, the State applied part of this surplus when setting the property tax rate. The surplus is therefore largely used up, and this means that the "cushion" is gone. A greater amount of money must be borrowed, and it must be borrowed earlier in the year than previously, resulting in greater interest payments.

The Selectmen are planning to attack this problem by putting the Property Tax listing, and tax computations, on a computer, as many towns in the region have done. This will allow, if the Town so votes, issuance of tax bills twice a year — roughly one-half the total bill each time — instead of once as at present. Payments received against the first bill will reduce the amount of money which has to be borrowed, which in turn will reduce the interest which has to be paid.

The Committee is especially indebted this year to Linda Van Wyck, who has provided excellent financial reports of each department's expenditures, and to our Secretary, Lucy McDonald, who besides preparing the meeting minutes, has been of invaluable help because of her knowledge of the budget process, and her

background as a Selectman. We also appreciate the interest and involvement of the Selectmen's Representative, who has taken the time to attend our meetings and answer our questions on budget-related town affairs.

We were sorry that Bob Krogman had to resign at the November 12, 1980 meeting, due to pressure of business, but were grateful that Anne Biklen, a former member, agreed to take his place. Edward Whitney's and Lucy McDonald's terms expire this year. If they do not run again, we hope that their places will be taken by those who will get as much enjoyment from the Budget Committee's work, and find it as interesting, as they did.

Respectfully submitted,
Edward F. Whitney, Chairman
Jean B. Barden
Anne C. Biklen
Nancy E. Campbell
Bryan Hastings
Lucille McDonald
Robert V. Sharkey,
Selectmen's Representative

STATEMENT OF BONDED DEBT

As of December 31, 1980, showing Annual Maturities of Outstanding Long Term Notes Town of Dublin

Grand Total Outstanding Principal of Long Term Notes -\$70,346.50

					Total	Yearly	Maturities			\$13,811.50	9,310.50	9,310.50	9,310.50	9,310.50	9,315.50	6,977.50	3,000.00	\$70,346.50
	\$23,991	5/27/80	Cheshire National	Bank	Keene	7 Percent	Mack Truck II	Highway Dept.		\$ 2,991	3,000	3,000	3,000	3,000	3,000	3,000	3,000	\$23,991
	\$31,820	7/26/79	Cheshire National							\$ 3,977.50	3,977.50	3,977.50	3,977.50	3,977.50	3,977.50	3,977.50		\$27,842.50
	\$22,565	3/16/77	Cheshire National	Bank	Keene	4.75 Percent	Mack Truck I	Highway Dept.		\$4,510								\$4,510
	\$35,000	4/18/72	First National	Bank of	Peterborough	3.5 Percent	Town Barn			\$ 2,333	2,333	2,333	2,333	2,333	2,338			\$14,003
Original Amount	of Note	Date of Note	Bank			Rate	Covering)	Maturities	1981	1982	1983	1984	1985	1986	1987	1988	Totals

DETAILED STATEMENT OF PAYMENTS

			Budget
	Budget	Expended	Request
ACCOUNT	1980	1980	1981
Town Officer's Salaries			
Selectmen's Salaries	\$1,800.00	\$1,800.00	\$1,800.00
Town Clerk's Salary	500.00	500.00	500.00
Town Clerk's Fees	1,500.00	1,473.00	1,500.00
Tax Collector's Salary	900.00	900.00	900.00
Tax Collector's Fees	500.00	500.50	500.00
Treasurer's Salary	700.00	700.00	800.00
Administrative Assistant's Salary			
(1981 reflects increase to 28hrs./week)	4,680.00	5,877.50	8,000.00
Site Inspector	225.00	225.00	225.00
State License Fees			
Dog License Fees	75.00	70.50	
Yield Tax Fees	0.00	1,119.26	
TOTAL APPROPRIATION	\$10,880.00	\$13,165.76	\$14,225.00
Town Officers' Expenses			
Dues Expenses	\$360.00	\$363.00	\$380.00
Auditor	2,500.00	2,590.00	2,980.00
Printing	3,100.00	2,000.00	_,000.00
Town Report	,	3,138.75	3,770.00
Other Miscellaneous		135.18	150.00
Postage	750.00	709.59	950.00
Telephone	300.00	318.47*	360.00
Registry of Deeds & Equity Publishing	150.00	82.96	150.00
Addressograph Supplies	43.00	85.34*	0.00
Dog Tags	55.00	38.50	100.00
Town Clerk's Convention	250.00	272.61	250.00
Town Clerk's Course Tuition	250.00	250.00	300.00
Tax Collector's Convention	250.00	144.18	200.00
Town Clerk's Mileage & Meeting Expenses	0.00	0.00	50.00
Office Supplies	400.00		
Property Tax Bills & Warrants		200.25	100.00
Checks & Financial Books		295.57	525.00
Town's Copy Machine Supplies		268.79	325.00
Miscellaneous Supplies & Copying		292.22	260.00
Binding Town Reports	0.00	0.00	50.00
Office Machine Repair	150.00	197.85	300.00
N.H. State Appraisals	240.00	0.00	240.00
Miscellaneous	100.00	200.86	200.00
New Equipment	800.00	0.00	800.00
Selectmen's Conference & Meeting Expense	0.00	0.00	200.00
Dog License Fees	0.00	0.00	100.00

Yield Tax Fees	0.00	0.00	120.00
Total Town Officer's Expense *Credit Reimbursements	\$9,698.00	\$9,584.12 133.39	
TOTAL APPROPRIATION	\$9,698.00	\$9,450.73	\$12,860.00
Election & Registration			
Salaries	\$1,516.00	\$1,562.16	\$625.00
Printing	412.00	219.00	294.00
Miscellaneous	0.00	0.00	51.00
TOTAL APPROPRIATION	\$1,928.00	\$1,781.16	\$970.00
Town Hall & Other Buildings			
Salary — Custodian	1,200.00	861.20	1,200.00
Electricity	425.00	343.09	600.00
Heating Oil	2,500.00	2,087.63	2,800.00
Church Clock/Yankee Water	125.00	125.00	100.00
Miscellaneous Supplies	600.00		
Post Office Maintenance		498.66	600.00
Town Hall Maintenance		520.37	600.00
Supplies		402.31	300.00
Equipment	0.00	0.00	100.00
TOTAL APPROPRIATION	\$4,850.00	\$4,838.26	\$6,300.00
Reappraisal of Property	3,100.00	3,240.00	3,500.00
TOTAL APPROPRIATION	\$3,100.00	\$3,240.00	\$3,500.00
Property Map Revision	500.00	319.00	500.00
TOTAL APPROPRIATION	\$500.00	\$319.00	\$500.00
Municipal Budget Committee	50.00	25.62	50.00
TOTAL APPROPRIATION	\$50.00	\$25.62	\$50.00
Police Department			
Salary — Chief	15,000.00	15,000.00	16,000.00
Salary — Full-time Officer			12,000.00
Salaries — Special Officers	3,744.00	2,398.03	4,680.00
Salary — School Crossing Guard	1,620.00	1,638.00	1,800.00
Salary — Matron	100.00	48.00	50.00
Cruiser Gasoline (1980 reflects 11mo. only)	3,300.00	3,442.43	4,000.00
Cruiser Repairs	350.00	428.27	900.00
Radar & Radio Repairs	350.00	509.03	500.00
Telephone	675.00	844.66*	700.00
Supplies	400.00	727.67	500.00
Convention	200.00	200.00	250.00

Uniform Allowance	800.00	954.10	600.00
Total Police Department	\$26,539.00	\$26,190.19	\$41,980.00
*Credit Reimbursements	Ψ20,000.00	155.20	Ψ11,500.00
TOTAL APPROPRIATION	\$26,539.00	\$26,034.99	\$41,980.00
Fine Department			
Fire Department Base Pay	570.00	625 00	650.00
Payroll		635.00	650.00
Forest Fire Payroll	2,800.00 250.00	2,780.00 0.00	2,800.00 250.00
Forest Fire Training & Expenses	75.00	102.90*	75.00
Fire Training & Miscel. Office Supplies	505.00	72.25	505.00
Telephone	365.00	193.30	250.00
Electricity	700.00	645.89	700.00
Heating Oil	1,400.00	1,482.03	2,000.00
Repair & Maintenance of Building	350.00	1,102.00	2,000.00
Air Horn Nitrogen	000.00	646.44	420.00
Other Maintenance		314.24	350.00
Mutual Aid	45.00	29.00	45.00
Gasoline	800.00	412.03	800.00
Repair & Maintenance/Trucks & Equip.	500.00	877.63	500.00
Radio Repair	400.00	307.92	400.00
Miscellaneous Equipment Repairs	450.00	890.17	450.00
Fire Holes & Hydrant Maintenance	500.00	113.00	0.00
• • • • • • • • • • • • • • • • • • •			
Total Fire Department	\$9,710.00	\$9,510.80	\$10,195.00
*Credit Reimbursements		51.45	. ,
TOTAL APPROPRIATION	\$9,710.00	\$9,456.35	\$10,195.00
Care of Trees	1,000.00	995.00	1,000.00
TOTAL APPROPRIATION	\$1,000.00	\$995.00	\$1,000.00
	. ,		
Planning & Zoning			
Special Studies	800.00	116.67	400.00
Printing	500.00	422.30	200.00
Postage	300.00	330.48	400.00
Newspaper Notifications	300.00	233.00	300.00
Legal Expenses	1,000.00	168.00	800.00
Secretary Expenses	480.00	103.35	480.00
Consultant	500.00	800.00	400.00
TOTAL APPROPRIATION	\$3,880.00	\$2,173.80	\$2,980.00
TOTALATTION	φ5,000.00	\$2,175.00	φ 2 ,300.00
Insurance			
Policies	13,665.00	15,550.00	19,240.00
Blue Cross/Blue Shield	1,300.00	1,241.44	4,340.00
Unemployment Compensation	0.00	719.65	950.00
MOMAL ADDRODDIA			
TOTAL APPROPRIATION	\$14,965.00	\$17,511.09	\$24,530.00

Miscellaneous			
Civil Defense	125.00	105.00	125.00
Monadnock Visiting Nurse Assoc.	2,607.00	2,607.00	3,513.00
Monadnock Family Health Services	419.00	419.00	649.00
Street Lighting	7,200.00	7,413.63	8,000.00
Vital Statistics	25.00	28.50	25.00
Monadnock Region Association	237.00	237.00	150.00
SWNH Regional Planning	948.00	948.00	1,038.00
Damages & Legal Fees	600.00	425.00	900.00
Employees' Social Security	5,000.00	4,692,45	6,246.00
Police Retirement Fund	2,400.00	,	,
ronce nementrand	2,400.00	1,907.86	2,604.00
TOTAL APPROPRIATION	\$19,561.00	\$18,783.44	\$23,250.00
Conservation Commission			
Dues & Subscriptions	70.00	118.95	120.00
Tree Planting	50.00	16.11	50.00
Secretary Expense	100.00	86.76	100.00
"Dublin Dirt" Newsletter	350.00	239.31	250.00
Camp Union	190.00	170.00	190.00
Roadside Clean-up	75.00	68.35	75.00
Meeting Notices	50.00	0.00	0.00
Maps & Photos	100.00	21.00	100.00
6th Grade Ocean Park	75.00	75.00	0.00
Legal Fees	200.00	0.00	0.00
Land Acquisition	100.00	0.00	0.00
Miscellaneous	15.00	0.00	15.00
House Inventory	0.00	1,898.24*	0.00
Bird Book	0.00	200.00*	0.00
Open Space	0.00	12.21*	0.00
Historic Document Storage	0.00	0.00	75.00
Recycling Committee	0.00	0.00	50.00
Total Conservation Commission	\$1,275.00	\$2,906.03	1,025.00
*Credit Reimbursements	\$1,275.00	2,110.55	1,025.00
Credit Relinbursements		2,110.55	
Deposit 1980 Balance into Savings Account		579.52	
TOTAL APPROPRIATION	\$1,375.00	\$1,375.00	\$1,025.00
Board of Adjustment			
Legal Notices	100.00	84.00	100.00
Legal Fees	175.00	0.00	175.00
Postage	100.00	72.97	100.00
1 ostage			
TOTAL APPROPRIATION	\$375.00	\$156.97	\$375.00
Health, Hospital & Ambulance			
Salary — Health Officer	100.00	0.00	100.00
Peterborough Ambulance	2,276.00	2,276.00	2,450.00
Postage & Miscellaneous	54.00	3.05	50.00
TOTAL APPROPRIATION	\$0.420.00	¢9 970 05	¢2 c00 00
IOIALAFFROFRIATION	\$2,430.00	\$2,279.05	\$2,600.00

Sanitary Landfill	4 000 00	4 000 00	4 000 00
Salary — Attendant	4,680.00	4,680.00	4,992.00
Wages for Covering Dump	2,400.00	2,483.42	2,640.00
Gasoline & Diesel Fuel	1,000.00	1,000.00	1,000.00
Foaming Tires	3,500.00	3,500.00	0.00
Equipment Expense	750.00	627.87	750.00
Miscellaneous	400.00	154.56	200.00
Electricity	0.00	0.00	50.00
Gas — propane	0.00	0.00	35.00
Telephone	170.00	168.50	200.00
TOTAL APPROPRIATION	\$12,900.00	\$12,614.35	\$9,817.00
Town Road Aid	1,000.00	981.28	1,000.00
TOTAL APPROPRIATION	\$1,000.00	\$981.28	\$1,000.00
Town Maintenance			
Road Agent's Salary	13,042.00	13,216.30	14,248.00
Permanent Full-time Labor	21,442.00	21,075.05*	22,568.00
Over-time Salary	· ·		1,725.00
Part-time Labor	7,890.00	594.52	7,976.00
Rental of Road Agent's Truck	1,500.00	1,879.00	1,700.00
Rental of Truck for Snow Plowing	1,000.00	188.00	1,000.00
Road Work	5,000.00	3,192.90	5,000.00
Gasoline & Diesel Fuel	8,302.00	8,804.61	11,000.00
Repairs	9,200.00	5,189.39	9,000.00
Misc. Tools, Tires, Chains & Welding	4,000.00	2,809.29	3,000.00
Road Supplies (Includes Salt)	18,300.00	20,711.17	18,300.00
Oiling Projects	12,250.00	12,375.00	12,500.00
Special High Subsidy (Includes Salary)	7,504.00	4,016.77**	
Carry-over of 1980 Funds	,,,,,,,,,,,,,,,,,,,,,,,,,,,,,,,,,,,,,,,	-,	1,330.00
Total Highway Department	\$109,430.00	\$94,052.00	\$118,167.00
*Credit Reimbursements	-		
Gasoline from Landfill Account		1,000.00	
Workman's Compensation Refund		57.09	
**Balance to be held over for 1981 Budget		3,487.23	
TOTAL APPROPRIATION	\$109,430.00	\$96,482.14	\$118,167.00
General Expense — Highway			
Heating Oil	3,000.00	2,388.61	3,500.00
Electricity	650.00	643.44	750.00
Telephone	210.00	224.91	250.00
Bookkeeper	360.00	360.00	0.00
Miscellaneous	350.00	563.21	150.00
Maintenance & Repairs	0.00	0.00	300.00
TOTAL APPROPRIATION	\$4,570.00	\$4,180.17	\$4,950.00

Library			
Books	1,400.00	1,850.36	1,700.00
Books from cash in fines			300.00
Heating Oil	1,600.00	2,499.69	1,800.00
Electricity	500.00	506.69	550.00
Salary — Librarian	3,320.00	3,342.50	3,900.00
Mileage Allowance	135.00	157.45	225.00
Supplies	350.00	263.81	300.00
Cleaning Services	700.00	723.73	720.00
Salary — Library Asst. & Substitute	1,775.00	1,841.40	1,988.00
Telephone	170.00	170.00	180.00
Miscellaneous	100.00	5.50	50.00
Building Repairs	400.00	135.99	500.00
Book Binding	100.00	156.76	100.00
Total Library	\$10,550.00	\$11,653.88	\$12,313.00
Credit Reimbursements		1,103.88	
TOTAL APPROPRIATION	\$10,550.00	\$10,550.00	\$12,313.00
Welfare			
Town Poor — General Relief	250.00	0.00	250.00
Juvenile Care — Paid from Trust Funds		1,195.27	782.00
Juvenile Care — Paid from Gen. Fund			
Surplus		6,407.50*	
Juvenile Care — Paid from Town			
Appropriation			4,800.00
Old Age Assistance — General Relief	250.00	0.00	0.00
Nursing Home Care — Paid from Trust			
Funds		2,609.97	2,820.00
Fuel Oil Emergency — Paid from Sp. Sav.			
Acct.		300.00	500.00
m-4-1 W-16	\$500.00	¢10 519 74	¢0 152 00
Total Welfare	\$500.00	\$10,512.74 600.00	\$9,152.00
*Credit Reimbursement		600.00	
TOTAL APPROPRIATION	\$500.00	\$9,912.74	\$9,152.00
Memorial Day	000.00	150.00	200.00
Band	200.00 60.00	150.00 71.15	75.00
Flags	90.00	102.50	100.00
Flowers		27.00	50.00
Bus	60.00 75.00	79.35	80.00
Refreshments	75.00	19.55	
TOTAL APPROPRIATION	\$485.00	\$430.00	\$505.00
Parks & Playgrounds			
Mow Ball Field	650.00	595.00	700.00
Miscellaneous	0.00	22.92	50.00
Mow Oval, Library & Historical Society	0.00	0.00	200.00

Trash Pick-up at Boat Landing	0.00	0.00	50.00
TOTAL APPROPRIATION	\$650.00	\$617.92	\$1,000.00
Recreation Committee — Miscellaneous			
Halloween Party	200.00	145.96	200.00
Little League	300.00	378.19	300.00
Committee Expense, Miscellaneous	250.00	59.31	200.00
Special Events	50.00	0.00	50.00
TOTAL APPROPRIATION	\$800.00	\$583.46	\$750.00
Summer Playground Program			
Salary — Director	875.00	875.00	875.00
Salary — 2 Assistants	1,155.00	1,349.75	1,339.00
Salary — 1 Apprentice	245.00		612.00
Field Trips	350.00	692.15	175.00
Special Events	500.00	615.21	565.00
Insurance	175.00	122.40	175.00
Movies	325.00	261.00	325.00
Trash Collection	35.00	0.00	35.00
Crafts & Sports	175.00	541.82	200.00
Director's Expense	80.00	124.67	80.00
Baseball Tickets	0.00	257.25*	
Total Playground Program	\$3,915.00	\$5,072.25	\$4,381.00
*Credit Reimbursements	40,020.00	40,012.20	, -,
Baseball Tickets		257.25	
Gifts		900.00	
TOTAL APPROPRIATION	\$3,915.00	\$3,915.00	\$4,381.00
Cemetery			
Grave Openings	510.00	380.00	540.00
Supplies — Fill, Seed	500.00	381.05	200.00
Electricity	75.00	0.00	75.00
Fall Clean-up	400.00	400.00	400.00
Equipment	465.00	825.46	350.00
General Maintenance	700.00	888.25	250.00
Repairs to Equipment	0.00	0.00	300.00
Contract Services	0.00	0.00	350.00
Salary — Superintendent	400.00	400.00	400.00
Payroll	1,800.00	1,211.52	1,550.00
TOTAL APPROPRIATION	\$4,850.00	\$4,486.28	\$4,415.00
Debt Service			
Principal — Long Term Notes & Bonds	12,621.00	10 227 06	12 019 00
Interest — Long Term Notes & Bonds	2,640.00	10,237.86 2,733.44	13,812.00 3,610.00
Interest — Temporary Loans	4,000.00	2,733.44 8,321.19	15,000.00
			_
TOTAL APPROPRIATION	\$19,261.00	\$21,292.49	\$32,422.00

Payments to Capital Reserve			
Heavy Highway Equipment	7,000.00	7,000.00	7,000.00
Police Cruiser	3,000.00	3,000.00	3,000.00
Fire Equipment	5,000.00	5,000.00	5,000.00
Dump Equipment	3,000.00	3,000.00	3,000.00
Cemetery Enlargement	2,000.00	2,000.00	2,000.00
			_,
TOTAL APPROPRIATION	\$20,000.00	\$20,000.00	\$20,000.00
Conital Outland Womant Antialog			
Capital Outlay — Warrant Articles	11 000 00	7 400 00	
Salary, Full-time Police Officer	11,000.00	7,488.66	
Police Cruiser	6,950.00	6,932.65	
Highway Truck (with trade of Chevy Truck)	48,000.00	43,991.00	
Appraisal Update	2,550.00	1,825.00	
Arts Council	300.00	300.00	300.00
Septic, Well & Wall for Library/Town Hall	28,000.00	27,710.67	
To be carried over to 1981 Budget year		289.33	
Library Roof	2,210.00	2,210.00	
Equipment for new Fire Truck/1979		2,200.00	
Sidewalk Repair	2,500.00	0.00	3,000.00
Railing for Library/Town Hall Stairs			646.00
Computer Services			1,200.00
Hydrants Reconstruction			8,105.00
Fire Department Radios			1,250.00
York Rake — Highway Department			3,000.00
Consultant for Town Hall Renovations			500.00
Consultant for Cemetery Enlargement			500.00
Insulation — Town Hall			4,332.00
Insulation — Fire Station			1,300.00
Town Hall Capital Reserve Fund			5,000.00
GRAND TOTAL TOWN BUDGET			
APPROPRIATION	\$401.312.00	\$390,579.36	\$394,345,00
	¥101,012.00	4000,010.00	, , , , , , , , , , , , , , , , , , , ,
School District Payments	465,626.50	463,506.58	
Paid from Trust Funds	,	2,119.92	
TOTAL SCHOOL APPROPRIATION	\$465,626.50	\$465,626.50	
TOTAL COUNTY APPROPRIATION	57,550.00	57,550.00	
GRAND TOTAL ALL APPROPRIATIONS	\$924,488.50	\$913,755.69	

TREASURER'S REPORT January 1, 1980-December 31, 1980

January 1, 1980-December	er 31, 1980	
Receipts:		
Town Clerk:		
Motor Vehicle Permits	\$37,182.00	
Dog licenses	1,081.45	
Filing Fees	3.00	
	0.00	
		\$38,266.25
Tax Collector:		400,200.20
1976 Property Tax	1,425.50	
1979 Property Tax	79,857.54	
1980 Property Tax	526,067.03	
1980 Yield Tax	3,753.57	
Inventory Penalties	200.00	
1980 National Bank Stock Tax	17.50	
Tax Sales Redeemed	12,547.30	
Interest & Costs	5,077.07	
1978 Resident Tax	40.00	
1979 Resident Tax	880.00	
1980 Resident Tax		
Resident Penalties	6,570.00	
Overpayment	120.00	
Overpayment	10.00	
		202 525 54
Trustees of Trust Funds:		636,565.51
The state of the s	4 ***** ***	
Sprague School Fund	1,772.90	
Appleton School Fund:	347.02	
Cemetery — Perpetual Care	2,084.53	
Worthy Poor:	3,805.24	
From Capital Reserve:		
New Police Cruiser	4,187.00	
New Mack Truck	20,000.00	
Ct 4 Any		32,196.69
State of New Hampshire:		
Road Toll Refunds	642.17	
Highway Subsidies:	20,480.48	
Business Profits Tax	22,193.70	
State & Fed. Forest Land Reimb.	43.32	
Forest Fire Reimb.	51.45	
Interest & Dividends Tax	68,292.08	
1980 Bank Tax	3,775.12	
Rooms & Meals Tax	7,932.42	
1/2 Reimb. — Full Time Police Officer	1,804.55	
		125,215.29
Police Dept.:		, , , , , , , , , , , , , , , , , , , ,
Pistol Permits	72.00	
Phone Reimb.	151.20	
		223.20

Planning Board: Sub-Div. Fees & Hearing Costs		392.15
Sub-Div. Fees & Hearing Costs		332.13
Board of Adjustment:		
Hearing Costs		25.50
Cemetery Dept:		
Sale of Lots, etc.	580.00	
Perpetual Care (Pd. to T. of Trust Fds.)	200.00	
		700.00
Library Dept.:		780.00
Fines, gifts, etc.	465.34	
From Library Trust Funds	638.54	
		1,103.88
Conservation Commission:		
Savings Acct. — Town Reimb.		2,110.55
Selectmen:	17.50	
Sale of Town Reports	17.50 75.00	
Building Permits at 3.00 ea. Current Use Filing Fees	18.00	
Miscellaneous	6.00	
Miscerianeous	0.00	
		116.50
U. S. Treasurer:		
Rent, Post Office	2,050.00	
Reimb. of Federal Lands	150.00	
		2,200.00
First National Bank:		2,200.00
Short Term Notes (Anticipation taxes)		290,000.00
Interest Received:		200,000.00
General Fund Savings Acct.	1,208.08	
Sidewalk Acct.	2,436.36	
Repurchase Agreements	645.07	
		4 000 54
Charles Nathaud Daule		4,289.51
Cheshire National Bank: Long Term Note (Mack Truck)	22 001 00	
Bank Stock Tax	23,991.00 7.75	
Dalik Stock Tax	1.10	
		23,998.75
Paid to Town From:		
Revenue Sharing Sav. Acct.	9,267.00	
Timber Tax Sav. Acct.	2,022.50	
Rte. #101 Sav. Acct.	143.39	
Energy Emergency Sav. Acct.	300.00	
		11,732.89
		11,702.09

Recreation Dept.:		
Dublin Community Foundation	900.00	
Red Sox Tickets sold	257.25	
		1,157.25
Refunds:		
Multigraphics	42.67	
Hill's Welding	7.30	
J. A. Keating	279.00	
N. E. Telephone (Fire phones)	362.25	
Peerless Insurance	57.09	
		748.31
Miscellaneous:		
N. E. Telephone — Pay phone Reimb.	87.73	
Phone Reimb.	3.99	
Cine Lit Productions — Rent T. Prop.	200.00	
Road Agent — Rent T. Equipment	30.00	•
Checklist sold	6.00	
Somero — Sale of old police cruiser	610.00	
Sanitary Land Fill	61.00	
Wm. White, Junk License	25.00	
Juvenile Care Reimb. Stale date checks voided	600.00 275.12	
State date checks voided		
		1,898.84
Receipts before transfers		1,173,021.27
Transfers from Gen. Fund Sav. Acct.		80,000.00
Repurchase Agreements Matured		106,000.00
		1,359,021.27
Balance in Checking Acct. 1/1/80		137,029.09
Balance in Checking Acct. 1/1/81		1,496,050.36
Less Selectmen's orders paid		1,415,708.93
Balance in Checking Acct. 1/1/81		80,341.43
General Fund Savings Acct. #55151, balance 1/1/81		138.36
Conservation Commission Savings Acct. #45687, balance		5,006.28
Timber Tax Security Savings Acct. #56954		2,914.21
Energy Emergency Savings Acct. #62536		744.75 127.23
Rte. #101 Research Special Sav. Acct. #59341 Revenue Sharing Acct. #49295		9,843.29
Sidewalk Acct. #0041069		9,000.00
Diacwain fiect. #0011003		2,000.00

REPORT OF THE TOWN CLERK YEAR ENDING DECEMBER 31, 1980

Receipts:
Auto Permits
Dog Licenses
Filing Fees

\$37,182.00 1,081.45 3.00

\$38,266.45

Credits:

Paid to Treasurer

\$38,266.45

TOWN OF DUBLIN TRUST FUNDS DUBLIN COMMON TRUST FUND Principal and Income 1980

				Income	
	#		12/31/80	1980	
Bank Accounts:	"				
First National checking		\$	109.63		
First National savings	080 066 5	•	3,516.90	\$246.75	
Peterborough Cooperative	Certificate		4,000.00	300.00	
Peterborough Savings	27961		518.52	29.15	
Securities	Shares		Cost	1980 Income	
Am. Tel & Tel Common	126	\$		\$630.00	
Am. Tel & Tel Pfd.	7	Ť	353.78	35.00	
Burlington Northern	500		6,594.94	522.50	
Foster Wheeler	400		4,969.73	148.00	(bought)
Freeport Minerals	300		6,548.05	225.00	(sold)
Minnesota Mining & Mfg.	100		4,702.31		(sold)
Pacific Lumber	100		4,392.02	240.00	
Pioneer Fund	355.935		3,743.38	323.33	
Texas Instruments	100		5,730.34	200.00	
Union Pacific	200		8,090.58	140.00	(bought)
Bonds and Debentures					
American Airlines 4.25%		\$	8,532.50	\$425.00	
Am. Tel & Tel 7.125%			4,258.18	356.26	
Am. Tel & Tel 8.75%			200.00	231.38	
Bendix 6.625%			9,715.08	662.50	
Boston Gas Company 9.75%			10,203.54	975.00	
Conoco 7.5%			9,120.42	750.00	
Iowa Power & Light Co. 9%			10,242.50	900.00	
Kraftco 8.375%			10,664.71	837.50	
Mo. Pac. RR 4.25%			8,542.50	425.00	(bought)
Phillips Petroleum 7.625%			9,653.97	762.50	
Summary					
Number of shares outstanding			5,970.28		
Income on Common Fund		\$	9,564.87		
Per share income			1.60	4	
Income distributed		\$	9,576.33		
Income carry over 1979			14.81		
Income carry over 1980			3.35		
Bank balances 12/31/80		\$	8,145.05		
Stocks at market			91,717.48		
Bonds and debentures at cost			81,133.40		
Total Common Trust 12/31/80		\$1	180,995.93		

INDIVIDUAL TRUSTS IN THE COMMON FUND

Name	Principal	Income
Sprague		
Public School	\$10,074.31	\$2,122.19
Community Church	5,000.00	1,053.23
Ministerial land	763.20	160.13
Appleton Public School	2,000.00	415.39
Gleason Worthy Poor	2,500.00	532.90
Mason Worthy Poor	10,000.00	891.15
Moor Worthy Poor	23,228.81	1,798.32
Thomas, unrestricted	200.00	19.92
Brenning, Fire Co. for children	844.90	87.37
Cemetery Fund:		
Prior to 1980	20,800.00	
Phyllis Peabody	200.00	
	\$21,000.00	\$2,495.73

ACCUMULATED INCOME OF CERTAIN FUNDS 1980

	Peterborough	Total	Income	Expended	Total
Fund	Savings Bank	1/1/80	1980	1980	12/31/80
Gleason	14091	\$6,534.17	\$1,168.28	\$ 690.28	\$7,012.49
Thomas	34737	306.52	37.40	19.92	324.00
Moore	43046	8,694.96	2,644.25	2,012.60	9,326.61
Mason	44291	7,856.77	1,639.89	1,082.44	8,414.22

CAPITAL RESERVE

		Deposits (With-		
	Balance	drawals)	Interest	Balance
Name	1/1/80	1980	1980	12/31/80
Heavy Highway Equipment	\$20,361.50	(\$20,000.00)		
P.S.B. 36620		7,000.00	\$503.19	\$ 7,864.69
Recreation	2,044.30		117.50	2,161.80
P.S.B. 37773				
Bridge Construction	290.01		16.65	306.66
P.S.B. 36619				
Fire Equipment	7,545.55	5,000.00	408.47	12,954.02
P.S.B. 50399				
Police Cruiser	4,175.77	(4,187.00)		
P.S.B. 53969		3,000.00	102.86	3,091.63
Cemetery Enlargement		2,000.00		2,000.00
P.S.B. 63230				
Dump Equipment		3,000.00		3,000.00
P.S.B. 63231				



To the Board of Selectmen of the Town of Dublin

We have examined the financial statements (as indexed in the table of contents) of the Town of Dublin for the year ended December 31, 1980. Our examination was made in accordance with generally accepted auditing standards and, accordingly, included such tests of the accounting records and such other auditing procedures as we considered necessary in the circumstances.

The Town of Dublin has not maintained a record of its general fixed assets and, accordingly, a statement of general fixed assets as required by generally accepted accounting principles is not included in the financial report.

In our opinion, except for the effects of the omission of a statement of general fixed assets, the aforementioned financial statements present fairly the financial position of the Town of Dublin as of December 31, 1980, and the results of the financial transactions for the year then ended, in conformity with generally accepted accounting principles applicable to government entities applied on a basis consistent with that of the preceding year.

Snick, Batchelder & Rugg

COMBINED BALANCE SHEET - ALL FUND TYPES

DECEMBER 31, 1980

	Governmental	Fund Types
		Special
ASSETS	<u>General</u>	Revenue
CASH:		
Checking	\$ 79,810	\$ 548
Savings	15,016	9,844
	94,826	10,392
INVESTMENTS, at cost (Market \$157,912)		_=
TAXES RECEIVABLE:		
Property	18,862	_
Resident	3,130	-
Yield	1,344	-
Tax liens unredeemed	26,822	
	50,158	
OTHER ASSETS: Deposits held in escrow	2,914	
Due from other funds	8,708	
bue from other runds	11,622	
AMOUNT TO BE PROVIDED FOR RETIREMENT OF		
GENERAL LONG-TERM DEBT		
Total assets	\$ <u>156,606</u>	\$ 10,392
LIABILITIES AND FUND EQUITY		
DUE TO CONVAL SCHOOL DISTRICT	\$ -	\$ -
DUE TO OTHER FUNDS	115,095	_
PRINCIPAL OF DEPOSITS HELD IN ESCROW	2,914	-
LONG TERM DERT (N. T. //		
LONG-TERM DEBT (Note 4) Total liabilities	118,009	
Total Habilities	110,000	
FUND EQUITY:		
Reserved	-	-
Unreserved -		
Designated for subsequent years expenditures	3,776	-
Undesignated	34,821	10,392
	38,597	10,392
Total liabilities and fund equity	\$156,606	\$ 10,392

The accompanying notes to financial statements

Fiduciary	Fund Type	Account Group	
		General	Totals
_		Long-term	(Memorandum
Trust	Agency	Debt	Only)
\$ 3,592	\$ -	\$ -	\$ 83,950
73,778	· -		98,638
77,370			182,588
126,750			126,750
_	78,124	_	96,986
-		-	3,130
-	-	-	1,344
			26,822
	78,124	-	128,282
			2,914
_	115,095	_	123,803
	115,095		126,717
	113,033		120,717
		70,347	70,347
\$204,120	\$193,219	\$_70,347	\$634,684
'	' 	·	' elelelelelele
\$ -	\$184,511	\$ -	\$184,511
4	Ÿ104,311	y -	7107,511
-	8,708	-	123,803
-	-	-	2,914
		70.277	70 247
	193,219	$\frac{70,347}{70,347}$	$\frac{70,347}{381,575}$
	173,117	70,547	301,373
172,741	-	-	172,741
31,379	-	-	35,155
31,379			45,213
31,379			80,368
\$204,120	\$193,219	\$ 70,347	\$634,684
		-	

are an integral part of these statements.

COMBINED STATEMENT OF REVENUES, EXPENDITURES AND

CHANGES IN FUND BALANCES

BUDGET AND ACTUAL-GENERAL AND SPECIAL REVENUE FUND TYPES

FOR THE YEAR ENDED DECEMBER 31, 1980

		General Fund	l
			Variance
			Favorable
	Budget	Actual Actual	(Unfavorable)
REVENUES:			
Property taxes	\$121,368	\$121,208	\$ (160)
Other taxes and interest	16,165	30,494	14,329
Licenses and permits	32,900	38,456	5,556
Intergovernmental revenues	111,282	106,967	(4,315)
Miscellaneous revenues	15,530	25,629	10,099
Total revenues	297,245	322,754	25,509
EXPENDITURES:			
General government	33,556	27,082	6,474
Public safety	68,969	67,324	1,645
Health	18,381	16,948	1,433
Highway and bridges	124,700	106,627	18,073
Library	10,550	11,484	(934)
Public welfare	500	10,513	(10,013)
Patriotic purposes	485	430	55
Recreation	5,415	6,274	(859)
Public service	4,850	4,686	164
Capital outlay	85,160	80,844	4,316
Debt service -			
Principal retirement	12,621	10,238	2,383
Interest	6,640	11,055	(4,415)
Unclassified	9,485	36,006	(26,521)
Total expenditures	381,312	389,511	(8,199)
EXCESS OF REVENUES OVER (UNDER) EXPENDITURES	(84,067)	(66,757)	17,310
OTHER FINANCING SOURCES (USES):			
Proceeds from debt financing	28,000	23,991	(4,009)
Operating transfers in	33,454	33,454	(4,00))
Operating transfers out	(20,000)	(20,000)	_
Total other financing sources (uses)	41,454	37,445	(4,009)
		37,443	_(4,00)
EXCESS OF REVENUES AND OTHER SOURCES OVER			
(UNDER) EXPENDITURES AND OTHER USES	<u>(42,613</u>)	(29,312)	13,301
FUND BALANCES-JANUARY 1 (as previously reported)		80,228	-
PRIOR PERIOD ADJUSTMENTS	(12,319)	(12,319)	
FUND BALANCES-JANUARY 1 (restated)	67,909	67,909	
FUND BALANCES-DECEMBER 31	\$ 25,296	\$ 38,597	\$ <u>13,301</u>

The accompanying notes to financial statements

Specia	1 Revenue 1			Totals	
		Variance			Variance
		Favorable			Favorable
Budget	Actual	(Unfavorable)	Budget	Actual	(<u>Unfavorable</u>)
s -	\$ -	\$ -	\$121,368	\$121,208	\$ (160)
Ť _	· _	_	16,165	30,494	14,329
_	_	_	32,900	38,456	5,556
9,267	9,284	17	120,549	116,251	(4,298)
_	795	795	15,530	26,424	10,894
9,267	10,079	812	306,512	332,833	26,321
					
			33,556	27,082	6,474
-	-	-	68,969	67,324	1,645
_	_	-	18,381	16,948	1,433
			124,700	106,627	18,073
_			10,550	11,484	(934)
		_	500	10,513	(10,013)
_		_	485	430	55
_	_	_	5,415	6,274	(859)
_	_	_	4,850	4,686	164
_	_	_	85,160	80,844	4,316
-	-	-	12,621	10,238	2,383
-	-	-	6,640	11,055	(4,415)
			9,485	36,006	(26,521)
			381,312	389,511	(8,199)
9,267	10,079	812	(74,800)	(56,678)	18,122
<u> </u>	10,075		<u> </u>	XX E. Z. E. Z.	0.1
	_	_	28,000	23,991	(4,009)
	_	_	33,454	33,454	-
(9,267)	(9,267)	_	(29,267)	(29, 267)	_
(9,267)	(9,267)		32,187	28,178	(4,009)
(),201	_(),,				-
	812	812	(42,613)	(28,500)	14,113
			89,808	89,808	
9,580	9,580	-		(12,319)	
0.500	0 500		$\frac{(12,319)}{77,489}$	77,489	<u></u>
9,580	9,580		77,489		
\$ 9,580	\$ 10,392	\$ 812	\$ 34,876	\$ 48,989	\$ <u>14,113</u>

are an integral part of these statements.

COMBINED STATEMENT OF REVENUES, EXPENDITURES AND

CHANGES IN FUND BALANCES

ALL GOVERNMENTAL AND FIDUCIARY FUND TYPES

FOR THE YEAR ENDED DECEMBER 31, 1980

	Governmenta Type		Fiduciary Fund Type	Totals
	-71	Special	Expendable	(Memorandum
	General	Revenue	Trust	Only)
REVENUES:	ocheru1	Revende		
Property taxes	\$121,208	\$ -	\$ -	\$121,208
Other taxes and interest	30,494	· _	· -	30,494
Licenses	38,456	_	_	38,456
Intergovernmental revenues	106,967	9,284	_	116,251
Miscellaneous revenues	25,629	795	1,149	27,573
Total revenues	322,754	10,079	1,149	333,982
Total revenues	322,734	10,075		333, 302
EXPENDITURES:				
General government	27,082	_	_	27,082
Public safety	67,324	_	_	67,324
Health	16,948	_	_	16,948
Highway and bridges	106,627	_	_	106,627
Library	11,484	_	_	11,484
Public welfare	10,513	_	_	10,513
Patriotic purposes	430	_	_	430
Recreation	6,274	_	_	6,274
Public service	4,686	_	_	4,686
Capital outlay	80,844	_	_	80,844
Debt service -	00,044			00,011
Principal retirement	10,238	_	_	10,238
Interest	11,055	_	_	11,055
Unclassified	36,006	_	_	36,006
Total expenditures	389,511			389,511
Total expenditures	307,311			307,311
EXCESS OF REVENUES OVER (UNDER)				
EXPENDITURES	(66,757)	10,079	1,149	(55,529)
	(00,737)	10,079	1,147	(33,327)
OTHER FINANCING SOURCES (USES):				
Proceeds from debt financing	23,991	-	-	23,991
Operating transfers in	33,454	-	20,000	53,454
Operating transfers out	(20,000)	(9,267)	(24,187)	(53,454)
Total other financing				
sources (uses)	37,445	(9,267)	(4,187)	23,991
EXCESS OF REVENUES AND OTHER SOURCES	,			
OVER (UNDER) EXPENDITURES AND	,			
OTHER USES	(29,312)	812	(3,038)	(31,538)
FUND BALANCES-JANUARY 1 (as	(23,312)	012	(3,030)	(31,330)
previously reported)	80,228	9,580	34,417	124,225
PRIOR PERIOD ADJUSTMENTS	(12,319)	9,500	J4,41/	(12,319)
FUND BALANCES-JANUARY 1 (restated)	67,909	9,580	34,417	111,906
TOND DALAMOLD-JAMUAKI I (Testated)				
FUND BALANCES-December 31	\$ 38,597	\$ <u>10,392</u>	\$ 31,379	\$ <u>80,368</u>
The accompanying notes	to financia	lstatement	s are an	

The accompanying notes to financial statements are an integral part of these statements.

COMBINED STATEMENT OF REVENUES, EXPENSES AND

CHANGES IN FUND BALANCE

NON-EXPENDABLE TRUST FUNDS

FOR THE YEAR ENDED DECEMBER 31, 1980

REVENUE:		
Investment income	\$ 11,506	
Gain on sales of securities	24,853	
Capital gains distributions	212	
Cemetery perpetual care	200	
Total revenues		\$ 36,771
EXPENSES:		
Town of Dublin -		
Cemetery perpetual care	3,136	
Worthy poor	3,805	
Sprague School fund	2,124	
Appleton School fund	416	
	9,481	
Dublin Community Church	1,214	
Dublin Fire Company (Brenning)	87	
Other	15	
Total expenses		10,797
EXCESS OF REVENUES OVER EXPENSES		25,974
FUND BALANCE - JANUARY 1		146,767
FUND BALANCE - DECEMBER 31		\$ <u>172,741</u>

The accompanying notes to financial statements are an integral part of these statements.

STATEMENT OF CHANGES IN ASSETS AND LIABILITIES

PROPERTY TAX FUND

FOR THE YEAR ENDED DECEMBER 31, 1980

ASSETS	Balance January 1	Additions	Deductions	Balance December 31
Taxes receivable Due from State of New Hampshire	\$ 68,377	\$502,019	\$492,272	\$ 78,124
business profits tax	- 126,321	22,194 4,913	22,194 16,139	- 115,095
Due from general fund	120, 321	4,913	10,135	113,093
	\$ <u>194,698</u>	\$ <u>529,126</u>	\$ <u>530,605</u>	\$ <u>193,219</u>
LIABILITIES				
Due to ConVal School District	\$185,150	\$462,868	\$463,507	\$184,511
Due to Cheshire County Due to general fund	9,548	57,550 8,708	57,550 9,548	8,708
	\$ <u>194,698</u>	\$ <u>529,126</u>	\$ <u>530,605</u>	\$ <u>193,219</u>

The accompanying notes to financial statements are an integral part of these statements.

NOTES TO FINANCIAL STATEMENTS

DECEMBER 31, 1980

1. Summary of significant accounting policies:

The accounting policies of the Town of Dublin conform to generally accepted accounting principles for local governmental units except as indicated hereinafter. The following is a summary of significant accounting policies.

Basis of accounting

The accrual basis is used for all fiduciary funds. Governmental funds utilize the modified accrual basis whereby revenues are recorded when measurable and available. Expenditures are recorded when the liability is incurred (accrual basis).

General fixed assets

Fixed assets acquired or constructed for general government services are recorded as expenditures in the fund making the expenditure. Funds used to acquire general fixed assets and/or debt service payments on borrowings in connection therewith are accounted for as expenditures in the year payments are made. This is contrary to generally accepted accounting principles which require that general fixed assets be capitalized and accounted for in a separate fixed asset group of accounts.

Investments

Investments are stated at cost.

Continuing appropriations

Appropriations for certain projects and specific items not fully expended at year-end are carried forward as continuing appropriations to the next year in which they supplement the appropriations of that year. At year end, continuing appropriations are reported as a component of fund balance and are detailed as follows:

Miscellaneous town road projects \$3,487
Septic system 289
\$3,776

Taxes collected for others

The town collects taxes for ConVal Regional School District and Cheshire County which are remitted to them as required by law. These funds are accounted for as agency funds.

Interfund transactions

During the course of normal operations, the town has numerous transactions between funds including expenditures and transfers of resources to provide services and service debt. The accompanying governmental and fiduciary funds financial statements reflect such transactions as transfers.

NOTES TO FINANCIAL STATEMENTS

DECEMBER 31, 1980

1. Summary of significant accounting policies (continued):

Property taxes

Annually, the town establishes an amount for abatements, discounts and refunds of property and resident tax revenues known as overlay. All abatements, discounts and refunds are charged to overlay. Overlay is included under the classification of General Government in the financial statements.

As prescribed by law, the tax collector sells at tax sale all uncollected property taxes in the following year after taxes are due, where applicable. The public react tax sale has a priority tax lien on these properties and accrues interest at 11% per annum. Delinquent taxpayers must redeem property from tax sale purchasers.

Property is sold to the party who will accept a lien for the least undivided interest in the property for payment of taxes and related costs due. If property is not redeemed within the three year redemption period, the property is tax-deeded to the lien holder.

frement system

The town provides for pension benefits to substantially all fulltime employees through a contributory system under New Hampshire law. The law prescribes the formula for computing pension benefits and presently does not permit advance funding of pension liabilities. Pension benefits are paid from town funding and employee contributions based on date of entry. Pension expense for the year ended June 30, 1980, the latest year-end of the New Hampshire retirement system, was \$1,908. There is no unfunded past service liability and the value of vested benefits has not been determined. The date of the last actuarial report on the New Hampshire retirement system is June 30, 1979.

2. Purpose of funds and account groups:

The town reports its activities in numerous individual funds to comply with the limitations and restrictions placed on both the resources made available to the town and the services provided. Individual funds and account groups summarized in the accompanying financial statements are classified as follows:

A. Governmental funds

These funds are intended to provide recurring general services. They are controlled by a budget approved by the voters.

General funds - used to account for all revenues and expenditures which are not accounted for in other funds or account groups.

NOTES TO FINANCIAL STATEMENTS

DECEMBER 31, 1980

2. Purpose of funds and account groups (continued):

<u>Special revenue funds</u> - used to account for specific restricted federal revenue sharing revenues and expenditures for various purposes. Receipts and expenditures are governed by the provisions of the federal revenue sharing regulations.

B. Fiduciary funds

<u>Trust and agency funds</u> - these funds are used to account for assets held by town in a fiduciary capacity for various purposes including cemetery operations, and taxes collected for other governmental units. Receipts and expenditures of each fund are governed by statutes or local law.

3. Budget:

The town budget represents departmental appropriations as authorized by annual or special town meetings. The selectmen may transfer funds between operating categories as they deem necessary.

4. Long-term debt:

Long-term debt, all payable to banks, representing unsecured general obligations of the town at December 31, 1980 and 1979, consisted of the following:

Due Date	Interest Rate	Annual Principal Payment	1980	<u>1979</u>	Purpose
12/ 3/81 12/30/81	5½% 4 3/4%	\$ - 4,510	\$ - 4,510	\$ 3,395 9,020	Charcoal Road Bridge Highway truck
4/18/87	3½%	2,333	14,003	16,336	Tool barn
7/26/87	51/2%	3,978	27,842	27,842	Fire truck
5/27/88	7%	2,995	23,991		Highway truck
		\$ <u>13,816</u>	\$ <u>70,346</u>	\$ <u>56,593</u>	

5. Non-expendable trust funds:

The principal amount of all non-expendable funds are restricted either by law or specific terms of individual bequests, in that only income earned thereon may be expended. Principal and income balances at December 31, 1980 are as follows:

	Principal	Interest	lotal
Common funds	\$130,025	\$ 706	\$130,731
Library building fund	.10,720	5,600	16,320
Accumulated income fund	-	25,690	25,690
	\$140,745	\$31,996	\$172,741

NOTES TO FINANCIAL STATEMENTS

DECEMBER 31, 1980

Expendable trust funds:

Expendable trust funds (capital reserve funds) at December 31, 1980 are detailed as follows:

Heavy highway equipment	\$ 7,865
Recreation	2,162
Bridge construction	306
Fire equipment	12,954
Police cruiser	3,092
Cemetery equipment	2,000
Dump equipment	3,000
	\$31,379

7. Prior period adjustments:

The general fund balance as of January 1, 1980 has been reduced by \$12,319 from the \$82,428 previously reported as follows:

Removal of federal revenue sharing funds in	
checking and savings accounts to be reported	
as a special revenue fund	\$ 9,580
Reclassification of timber tax security	
fund as amount held in escrow	2,739
	\$12,319

In addition, the restated general fund balance of \$70,109 has been allocated between \$2,200 appropriated in 1979, but designated for expenditure in 1980, and \$67,909 of undesignated funds. The undesignated funds include \$16,169 of savings account balances previously reported as restricted fund balance.

The prior balance sheet has also been restated to reflect the policy of reporting taxes collected from school and county and payments to the school and county in a property tax agency fund.

DUBLIN PUBLIC LIBRARY

A most significant improvement in library history has been the special 1980 project enabling the library to share with the town hall its own water source, proper sewage, a new retaining wall, and a stairway to the lower level of town land.

A new slate roof has been installed on the building, rotten boards replaced with new and tarred on the slanting south side. The copper drains were removed and stored within the building, as being too expensive to repair or replace. New drains were attached.

The library trustees met eight times during the year plus many informal visits and telephone conversations. They give generously of their time, and their role is an important one in writing a well defined library policy, working on the annual budget, in understanding the needs of the community in library services.

The librarian meets with the trustees. In addition to her regular duties she has the opportunity to visit nearby libraries as a delegate to the four yearly district meetings, monthly neighborhood cooperative meetings, and the annual New Hampshire Library Council Conference. She attends workshops. It is in this way that she attempts to expand her knowledge in library services and the requirements necessary for our library to belong to the Statewide Library Development Program. Her book policy has to meet with the approval of the trustees.

Any personnel working in a public library, without a professional library degree, must have completed, or be enrolled in Public Library Technique courses one year from their appointment and complete the program (eight courses) in six years.

In March a successful "Meet the Candidates" meeting was held. In May a talk on "Antiques", with Andrew Elder the speaker, and Nancy Campbell's exhibit of antiques. In June Beech Hill staff presented the film "Chalk Talk" followed by a talk on alcoholism. Betsy Elder exhibited some of her handmade puppets in December.

Films for children, in cooperation with Dee Fontaine and the Playground, were held in July and August, as well as the annual library party. Preschoolers have been in Wednesdays to see their own schedule of films.

The Boy Scouts have two shelves for their reading materials in the Gowing room, as well as use of the projector for films of their choosing. Each week the Exercise group meets, and Extension and the Ben Franklin Stamp Club meet monthly.

We have been "weeding" the collection and doing a complete shelf list, which is a library's inventory.

Statistics

Circulation:	
Adult Fiction	3092
Non Fiction	2485
Juvenile	1437
Films shown	24
Registration:	
Adults	342
Juveniles	183
SWL cards	27
Books purchased and by gift:	
Fiction	80

Non Fiction	135
Juvenile	65
"Pep" paperbacks for youth	114
Magazines	33
Books discarded	283

Proposed legislation will be introduced in 1981 for libraries. We hope it merits your support. If passed, "it will strengthen library resources with interlibrary loan programs, WATS information line to Concord, central computerized data banks, and special collections. It will broaden public usage of libraries with special efforts

to serve the young, the elderly and handicapped."

We thank the following friends of the library for their special gifts of money, pictures, books and magazines: Mr. and Mrs. E. Allison, Hildreth Allison, William Bauham, Mrs. James Cuddihee, Miss Jennie Elder, Mrs. Jane Hawkins, Mrs. C. Doyle, Mrs. F. H. Moore, Mrs. J. McKee, Mrs. Mark Peterson, Beekman Pool, Lawrence Rathbun, Samuel Spiker, Robert Sweet, Mr. and Mrs. R. Trowbridge, Mr. and Mrs. F. Von Stade, C. Yeomans, Albert Wolfe, Dublin Conservation, Yankee and Mountain Messenger. And to all those unknown patrons who have dropped such good paperbacks into our bookdrop!

Dorothy Worcester, librarian

REPORT OF the DUBLIN ROUTE 101 BY-PASS SUBCOMMITTEE

In the long drawn-out struggle for a Dublin Route 101 bypass, the year 1979 ended with an Informational Hearing on December 12, called by the Selectmen to bring townspeople up to date on the status of the bypass, among other subjects. This was closely followed by the State's Informational Hearing #5 on December 18, both meetings being held at the Dublin Consolidated School. Edward Whitney, Sub-Committee Chairman, spoke at both meetings and announced that the Subcommittee would recommend Corridor B3 with slight variations as the corridor which would do the least harm to the fewest number of people.

A letter, containing the above recommendation, dated January 30, 1980 was sent by the Sub-Committee to all Dublin residents. In it the Sub-Committee gave its reasons for its final choice and listed three questions which would appear on a ballot at the March Town Meeting. These questions were designed to give voters a chance to vote for or against Corridor B3, for or against any bypass, or to suggest another of the corridors if they were in favor of a bypass, but not in favor of B3.

Meanwhile the Dublin Planning Board had arranged a Panel Discussion for February 14th, to be moderated by Governor's Councilor Judd Gregg, to discuss the bypass problem, with the aim of helping "the Dublin voters (to) understand the full ramifications when they vote this March".

The original members of the Panel were: Commissioner John Clements, Dept. of Public Works and Highways; Thelma Babbitt, Monadnock Sierra Club; Daniel Burnham, Grand Monadnock Farm, representing a group of Dublin residents; Meade Cadot, Harris Center for Conservation Education; John Colony 3rd., Harrisville Bypass Committee; John Hansel, No East West Highway Committee; Catherine Larson, Southwest New Hampshire Planning Commission; and Edward Whitney, Dublin Route 101 Bypass Sub-Committee.

To many, this panel, with the exception of Commissioner Clements who was not in a position to express an opinion at this stage in the planning process, and Whitney, was over-weighted in favor of opposition to the B3 Corridor or any bypass. Accordingly, a petition was circulated which accumulated 193 names, asking that Mr. Beekman Pool of Dublin, who had shown considerable interest, be added to the panel. This was done, and a full auditorium heard the positions of the various speakers, followed by a question and answer period. Opposition to Corridor B3 was strong, as expected, from Babbitt, Burnham, Colony and Hansel.

Article 4 on the Warrant for the Town Meeting of March 11, 1980 contained the three questions which the Sub-Committee's letter of January 30, 1980 had outlined. These questions, and the Town's vote, were as follows:

- 1. Do you agree with the By-Pass Sub-committee's recommendation that Corridor B3 with slight variations be the corridor selected as the corridor for the eventual Route 101 By-pass of Dublin?

 Yes 223 No 107
- 2. If your answer is "No" to Question 1, are you in favor of any by-pass of Dublin? Yes 64 No 63
- 3. If your answer is "Yes" to Question 2, which corridor would you choose as the best?

A 1 B2 2 F1 1 B 1 C 1 G 26 B1 1 F 3 I 6

Three hundred sixty-two ballots were given out. Thirty-two were returned undecipherable.

The voting, after deducting the 32 undecipherable ballots, showed 2 to 1 support for the B3 recommendation — 223 to 107, or 68% in favor. On Question 2 and 3, forty-

two voted for a scattering of various corridors other than B3, and sixty-three were opposed to any corridor. So, in all, 265 (223 + 42) were in favor of some bypass and 63 were opposed — or 81% in favor. And of those in favor of a bypass 84% supported the Subcommittee's recommendation for Corridor B3. The results of this vote were sent to Commissioner Clements and other interested State officials.

On April 21, 1980 the Department of Public Works and Highways held a "Scoping Meeting" in Concord. This is a meeting required by a 1979 law to bring the issues involved in a "Major" project such as this (75% Federal, 25% State funds) before all Federal and State departments which will have a part in the approval or disapproval of the Highway Department's Environmental Impact Statement (EIS). Fourteen or more departments were represented and twenty or more speakers from Dublin, Harrisville and Monadnock Region groups gave testimony. Mr. Whitney, Mr. Pool and Mrs. Spencer, among others, upheld the Subcommittee's choice of Corridor B3. Summaries of their remarks were forwarded later to the Federal and State officials involved.

The N.H. Department of Public Works and Highways held its 6th Informational Hearing on August 14, 1980 at the Peterborough Armory. As a result of vigorous efforts by a private Dublin group, Dublin citizens turned out in force. Representatives of the Subcommittee, the private group named DARE (Dublin and the Regional Emergency), and other Dublin residents spoke in favor of B3 in a meeting which lasted until after midnight. The Harrisville Committee maintained that B3 would have "catastrophic visual impact" on Historic Harrisville, and they produced a composite photograph taken from a Harrisville factory roof of the hillside where a road within Corridor B3 might go to illustrate their point. The State Highway Department did not agree that the photograph represented an accurate illustration of what such a road would look like from the center of Historic Harrisville.

At the Hearing the State advised they would concentrate their efforts on writing the necessary Environmental Impact Statement, for which their scheduled preliminary release date would be December 1, 1980, with a Corridor Hearing to follow in February or March of 1981. This schedule has recently been set back. At present writing the EIS is expected in February and the Corridor Hearing in April or May 1981.

As the year drew to a close, the Subcommittee was advised that Historic Harrisville was planning to apply for extension of its boundaries, east and south to the Dublin Town line. This would put the Harrisville portion of Corridor B3 within the Historic Harrisville District, and would make more difficult, or even impossible, further consideration of B3 as the Dublin bypass corridor.

After careful consideration of the reasons for this extension, given in Harrisville's application, it appears to the Chairman of the Subcommittee that there is not proper justification for such an extension, and that it is, in fact, another attempt on the part of the opposition to Corridor B3 to block consideration of that corridor. Accordingly, he will speak in opposition to this extension at a Hearing to be held by the N.H. Historic Preservation Office in Concord, on January 15, 1981.

Respectfully submitted,
Edward F. Whitney, Chairman
Robert B. Allen (moved from Town:
(Resigned April 1980)
David B. Ashton
Paul F. Biklen
Judson B. Hale
Gordon B. Knight

DUBLIN SUMMER PLAYGROUND PROGRAM

This report ends the fifth year of the Dublin Playground. It seems that this summer the program has been successful, for many reasons.

The first reason would be the support that comes from individuals of the community. This includes parents of children directly involved with the program but also people who have no children involved.

In the past years John Summers has given free tennis lessons on Mrs. E. C. MacVeagh's court. The Dublin Oil Company has picked up the Playground trash. The Scribners have allowed the children to use their back field.

Dorothy Worcester has given up countless hours for movies, library parties, and one summer her library mobile visited us. School custodians have most graciously worked around us to get the school ready for the next session.

There have been many others involved such as the judges for the dog shows or cake decorating contests, and even people who showed us a specific craft such as Mrs. Elder and her puppets.

Financial support has been another reason for its success. In past years the town has alloted about 80% of the needed money which meets the minimum budget. But there have been many private donations.

The first year there was one donation from the Dublin Community Church plus private individuals because they felt the program had a good future. This year as in the past, the Dublin Community Foundation gave a substantial gift.

There have been many private donations this year. The Town of Dublin contributed \$3,915.00, the Community Foundation gave \$900.00, and a private contribution of \$100.00 was made, bringing the Playground budget to a total of \$4.915.00.

A third reason for the program doing so well this year was the fact that all the people working on the Playground had worked the summer before. Laura LaFortune and Penny McDonald returned for their third year and Bill Gnade for his second.

Eighty children between the ages of 5 and 15 registered from Dublin. More participated, however, because all ages were allowed at the movies, the Little Red Wagons, the trip to the Friendly Farm, Canobie Lake Park, and the Red Sox game. The final average after totaling up all the weeks was 40 per week.

New programs added this year were the doll contest, roller skating in Keene, backwards day, one additional Walt Disney movie, and sending Tom Lewis to the YoYolympics State Finals.

The Playground would like to give special recognition to Nancy Campbell, Dublin Foundation, Dublin Oil Company, Richard Dunning, Mr. and Mrs. Hugh Eaton III, Stephen Fontaine, Bill Gnade, Al LaFortune, Laura LaFortune, and Jill Lawler:

Also, Sergeant William Lee, Ruth Levins, Brian and Lucy McDonald, Penny McDonald, Franklin and M. E. Moore, Mountain Messenger, Mr. and Mrs. Alfred Pellerin. The Peterborough Transcript;

And, Nancy and Fred Rieseler, Mr. and Mrs. Glen Scribner, Pam Snitko, General and Mrs. I. D. White, Dorothy Worcester, Yankee Bulletin Board.

REPORT OF DIRECTOR OF CIVIL DEFENSE

This has been another quiet year for the Civil Defense department. Last year all of our radiological instruments were sent to the Civil Defense Agency in Concord to be recalibrated. They have now been returned.

This past summer Mike Walker (assistant director of Civil Defense), Bob Sharkey (Selectman), Robert McLean (Chief of Police) and I attended a two day seminar entitled Basic Emergency Management Planning. The department is updating this plan.

Each year we have to update our program procedure papers. They have been approved by the Civil Defense Agency-Region I.

This year's budget was used to purchase a four channel scanner with emergency frequencies.

We hope 1981 will be another quiet year.

Respectfully submitted, Brian Barden

REPORT OF SITE INSPECTOR

This has been an average year for additions, alterations and garages but there has been a decline in new home construction.

The new Thermo and Lighting Code and new steep slope ordinance now require more time per building permit.

I would like to remind everyone that a building permit is required for construction over \$1,000 in value.

The permits issued in 1980 are as follows:

6 new homes	\$656,000
4 new garages	26,000
1 tennis court	10,000
1 new barn	14,600
15 additions or alterations	183,600
2 solar additions	23,500

Respectfully submitted, Brian Barden

HIGHWAY DEPARTMENT REPORT

The highway department did all of the usual jobs throughout the year such as grading roads, ditching, patching, cleaning culverts, and pulling beaver dams. Although we didn't have many storms, we did do a little plowing, sanding and salting.

"Tar Special" was done on the Korpi, Page, Craig, and Windmill Hill roads. All of the tar roads have now been sealed over the past four years.

TRA was completed on a section of the Lower Valley Road. This section of road was widened and culverts placed.

The much-needed Mack arrived in mid-summer and so far has worked out well. As always, the residents of Dublin have been very supportive. I would like to thank all of you for the support you have given the highway department during the past year.

Respectfully submitted, Clarence Babneau, Highway Agent

1980 CEMETERY ANNUAL REPORT

The Dublin Cemetery has finally completed in 1980 improvements that were greatly needed.

All tombstones have been repaired.

Every tree worked on.

Lawn mowers new and working.

Seven new gates installed.

The two old hearses have been put in the Town Hall basement for safekeeping. Now we can concentrate on better overall upkeep.

See you Memorial Day, Charles S.B. Pillsbury Superintendent Dublin Cemetery

REPORT OF THE DUBLIN FIRE DEPT. 1980

The past year has been an extremely busy year for the fire dept. We have had a 15% increase in emergency calls during the year. This causes additional time in training to be spent as well as additional equipment maintenance. A total of 60 emergency calls using up 696 man hours. Chimney fires and wood stove related problems top the list of calls. This is no reflection on Dublin residents alone as departments across the country have also felt the increases. It is to the homeowners' advantage to contact the Fire Chief before the installation or operation of wood burning equipment.

The new fire truck is now completely ready for service. There were a few "bugs" to be worked out but this has been taken care of. The Dublin Fire Company purchased two pairs of rechargeable hand lights, winter gloves, and additional 4-inch hose to better equip the department.

The newest request on the department is for emergency medical help. This is the first aid required for an injured or seriously ill person before transportation to the hospital by ambulance. The Peterborough ambulance crew does an excellent job for us. However, there is a serious time lag while they are driving to Dublin. It is these precious minutes that sometimes control the seriousness of the particular injury. It is up to persons in town to administer the initial treatment. State law requires that a person must hold a valid Advanced First Aid Certificate before offering help to injured or sick. The fire department does not have the available manpower to perform this duty alone. The fire department did however sponsor a first aid course with Hillsboro County Red Cross at our fire station. This was open to all Dublin residents. Seven persons have now completed their advanced first aid course. It is hoped that another course held during 1981 will attract more people and perhaps a group of these trained people may finally be organized.

The job of a volunteer fireman is many times more difficult and time consuming than it was 10 years ago. There have been many new materials added to the average home or business recently and many of these present new problems in fire safety. The many dedicated and capable men of your fire department have trained continuously on the latest equipment available and are capable of offering you fire protection on the same level as many city departments. I would like especially to thank those men for their continued support and respect.

Respectfully submitted, Michael Worcester, Chief

REPORT OF THE BOARD OF ADJUSTMENT

According to State Law, the Board of Adjustment "may, in appropriate cases and subject to appropriate conditions and safeguards, make special exceptions to the terms of the ordinance in harmony with its general purpose and intent and in accordance with general or specific rules therein contained." (RSA 31:66) "Ordinance" in preceding sentence refers to the Zoning Ordinance adopted by the Town.

In 1980, the Board of Adjustment acted on the following:

Approved a petition for James and Linda Bensinger for a variance of lot size of less than two acres and granted a special exception to operate a retail gift and antique shop in the Village District.

Approved a petition for Allan Van Hoogen and David Whitfield for a variance of lot size of less than two acres and granted a special exception to operate an alumi-

num and glass fabrication project.

Approved Zygmunt Kisluk, owner of Kisluk's Countryside Gardens, petition for a special exception for retail sales.

Approved a petition for Reuben Korpi for a special exception to operate a pit for fill and gravel subject to action of the Planning Board to issue a permit.

Approved a petition for William Pickford for a special exception to operate a pit for fill and gravel subject to action of the Planning Board to issue a permit.

Approved the petition for Thomas L. Havill for a variance of lot size on a non-conforming lot of one acre and for an addition to existing building subject to a set-back of not less than 20 feet from the southern property line provided that a building permit be issued for the addition built in 1977.

Respectfully submitted, Thomas P. Wright, Chairman Members of the Board Elsie N. Burnham, Secretary William A. Barker Paul F. Biklen Robert O. Blanchette Thomas P. Wright, Chairman

HEALTH OFFICER

The activities of the Health Officer have included the usual assistance to home owners concerning septic systems and health requirements for home industries. This year also included two dog bite cases and one complaint of inadequate temporary toilet facilities.

The most satisfying work this year was acting as coordinator of the building activities concerning the septic system, drainage, well and wall for the Town Hall and the Library. In addition to the planned construction it was determined early on that the oil tank in the library would have to be replaced, so a new 1,000 gallon tank was buried outside the library removing a potential fire hazard and giving additional storage for the library. Should the bottom floor of the Town Hall be renovated, I recommend the fuel storage tank be buried outside of the furnace room there. Electrical, telephone, and water lines have been rerouted and their locations mapped to assist future repairs. The public service poles and power lines behind the Town Hall and Library will be removed and a new pole installed to connect to underground conduits already installed.

A bonus received by the Town was the fill from New England Telephone Company work being done on Main Street to help level out a future parking area. Through the efforts of Chick Babenau the Town also received many yards of clean sand from the contractor removing the bypass of Howe Resevoir Bridge. This fill will settle this winter and be an excellent low cost base for a parking area. Special thanks to the Highway Department for their assistance and cheerful cooperation.

A handrail for the new steps is still required and the area between the new wall

and Main Street parking must be sealed in the spring.

I believe the Town has completed a significant link in controlling surface water in the Town center, provided a safe water supply and a dependable sewerage system for the Town buildings. All work was completed in an excellent way by Norman Davis. His advice and suggestions throughout the planning and construction saved the Town time and money and contributed to the fine looking area.

Daniel J. Walsh Health Officer

DUBLIN POLICE DEPARTMENT REPORT

Chief: Robert McLeanTel: 563-8411Officer: Albert Caisse563-8354Officer: Charles Bivona563-8132Officer: Christopher Joseph525-3329Officer: Glenna EavesSchool Crossing Guard

EMERGENCY NUMBER 352-1100

This was the first year with an additional fulltime Police Officer, partly funded by the New Hampshire State Highway Safety Agency. A new officer was hired May 9, 1980 and spent a good deal of time with Highway Safety Projects. The number of traffic violations were up dramatically: 336 persons were summoned and prosecuted and 24 persons driving while under the influence were arrested. There were 48 auto accidents and 18 persons injured requiring examination or treatment at our local hospitals. Unfortunately, we had one fatal: a motorcyclist who lost control at cemetery corner.

The Department is making a great effort to keep drunk drivers off our roads. We feel that there would have been more serious accidents had not the drunk driver been apprehended. Our Police Department has been recognized as doing an outstanding job on Highway Safety and your Chief has been appointed to a seven member New Hampshire Chiefs of Police Association Highway Safety Committee.

Armed Robberies, Rape, Burglaries, Vandalism, and other serious offenses have plagued Dublin and the surrounding area this past year. I would like to thank all Agencies for their co-operation in helping solve some of these cases. Rural crime has increased 14% over the past year and I am taking this opportunity to say that all town people should be aware of this and take precautions with their homes and belongings. This means locking your doors and motor vehicles every night. The support given the Police Department at last Town Meeting was certainly appreciated. Hopefully, we have lived up to it this past year.

Respectfully submitted, Robert N. McLean, Chief

PLANNING BOARD ANNUAL REPORT

The first changes to the Dublin Zoning Ordinances and Land Use Regulations resulting from the Dublin Comprehensive Plan were implemented at the 1980 Town Meeting. The Neighborhood Commercial District at Bond's Corner was designated along with initiation of the Steep Slopes Regulations. Use of Mobile Homes and light industry operations were modified. The subdivision regulations were amended to allow conditional subdivision of land on a class VI road (discontinued, subject to gates and bars) until such time as land is to be used for buildings or development. When building permits are requested the owners will be responsible to construct roads to town standards that provide proper frontage for the land use. A newly revised "Regulations Affecting the Use of Land in the Town of Dublin, N.H." was published in 1980.

The majority of the efforts of the Board are devoted to requests for subdivisions. In addition to those listed below the Board has assisted several potential subdividers and provided assistance with boundary adjustments to facilitate development and better land use.

Alexander Albrecht	2 lots	approved
Peter Brockette	2 lots	re-approved
Gordon VanCampen	5 lots	disapproved
Robert Allen	3 lots	approved
Ralph Rohena	2 lots	withdrawn
B.J. Woodward	2 lots	approved
Norman Lynch	2 lots	approved
Patricia Walker	4 lots	approved
Weldwood Trust	7 lots	approved
Louisa Spencer	2 lots	approved
Carl Niemela	4 lots	approved
John K. Long	3 lots	approved
Louisa Spencer/G. Clark Jr.	2 lots	approved
John Niemela	8 lots	withdrawn
	7 1 17 7	1 11 / 0 1 1

A continuing concern of the Board is the placement and alignment of driveways on to town roads to provide safe entrances and exits as well as prevent erosion or flooding of these roadways. The Board is using the State Highway Department Policies and Procedures as a guidance.

The Board wishes to publicly thank Allan Fox for his untiring efforts for the betterment of the town as a member of the Planning Board and also as Selectman over the past years.

Allan has been a member of the Board since 1971 and has been the Chairman for over five of those years. He was the guiding force behind the community effort to design, initiate and carry through the Dublin Comprehensive Plan to acceptance by the Board in 1979. Allan worked hard to prepare planning guides for the growth of the community. During 1977 and 1978 these guides limited subdivision until the Comprehensive Plan was completed and accepted by the Board.

Through the Southwestern Regional Planning Commission Dublin and Marlborough sponsored a new Circuit Rider Program providing planning and administrative assistance to both towns on a part-time basis.

Dan Walsh was appointed to the Board to fill a temporary absence of a Board member and was elected Chairman when Allan Fox resigned from the Board effective June 1, 1980.

The Planning Board meets the first and third Thursdays of each month at 7:30 P.M. in the Dublin Town Hall. All meetings are open and everyone is welcome. An observer from the Conservation Commission usually attends.

Respectfully submitted,
Daniel J. Walsh, Chairman
Doris Haddock, Secretary
Brian Hastings
John McKenna
Skiddy von Stade
Joseph Wakeman
Ann Walsh, representing Selectmen

RECREATION COMMITTEE ANNUAL REPORT

1980 was a year of transition for the Recreation Committee. Both Judy LaFortune, a member of the original committee, and John Pierce chose not to stand for re-election; Walter Snitko, a committee member of many years, as well as Pee Wee coach for four years, resigned due to a job change. Thus, it became a time for old members and new members to get to know and work with each other.

Many thanks to the Rev. Carl Nannini and Mike Sundstrom who coached Little League and Pee Wee baseball respectively. Too often we take for granted the time that the coaches (and their families) put into the making of an enjoyable program for the children during the baseball season.

We are fortunate to have a very successful summer program in Dublin. This is due to the talent and dedication of Dee Fontaine and her aides and assistant (Penny MacDonald, Bill Gnade and Laura LaFortune). Through her efforts the children in town have seven weeks of fun, learning and recreation. It is well run and well attended.

In September the Committee sponsored a Bike-a-Thon for Cystic Fibrosis. Three children, David Sundstrom, Carol Bernier and Todd Rajaniemi, received special T-shirts for receiving large pledges. Many thanks to all who helped and rode their bikes. We hope to make this a yearly event, a good way to both see the foliage and help a worthy cause.

The Annual Halloween Party was again great fun. There was a movie, doughnuts and cider and the Parade of Costumes. Everyone received a prize from the Witches Cauldron, courtesy of the Woodmen of America. Special thanks to Al and Hattie LaFortune and Wendy and Dick Dunning for use of the school and all their help.

We are all looking forward to the coming year and are sure it will be just as successful as the one just completed.

Judith Knapp, Chairman William Hotin Pamela Snitko Edith Sundstrom Michael Sundstrom

REPORT OF THE CONSERVATION COMMISSION

The Commission has held twenty one meetings during 1980 on the 2nd and 4th Tuesday monthly, with the exception of holidays.

During the winter, Commission members attended a meeting to learn about the Soil & Water Conservation Act enacted by Congress in 1977. Public response to policy objectives proposed by the USDA was requested. Commission members filled out the questionnaires and expressed their opinions.

The Commission felt that a constructive plan should be initiated in order to prolong the life of Dublin's Landfill. Increased use of the facility is filling up the area sooner than anticipated. The Commission has met with the Selectmen and Health Officer to discuss the possibility of establishing a recycling program in Dublin. After meeting with Mr. Lawn, a Peterborough Selectman, and Elizabeth Bedard, representing the Governor's Council on Energy, a sub committee was appointed to make a study of the problem and to make recommendations. Members of the committee are John Elder, Julien McKee, Derek Van Wyk, and Isabel Pratt.

The State Highway department asked the Commission to identify on a large map historic sites, trails, and wetlands within the proposed Route 101 corridors. We also supplied information on the environmental impact of the proposed corridors, as requested by the State. Two Commission members attended a Scoping Meeting held in Concord.

Plans for use of the Town's Conservation land were reviewed in April with Tom Chrisenton, of the Soil Conservation Service, and John Ferguson, County forester. Boy Scouts took a field trip on the land with Mr. Ferguson, to learn about selective timber cutting and wood lot management. An access road from Route 101 onto the Town land was built by state contractors last fall, after completion of the Howe Reservoir Bridge.

On May 27, our Conservation Commission and other commissions sponsored a special meeting in Peterborough concerning the conservation of rural open space and agricultural land. Douglas Horne, from the National Trust for Historic Preservation, Jan McClure, from the Society for the Protection of N.H. Forests, and Linda Wilson, from the State Preservation office, were principal speakers.

A project to place 150 Dublin houses in nomination to the National Register of Historic Places under a Multiple Resources listing, is nearly completed. We employed Lucy Shonk, who has done hours of research at the Registry of Deeds and other sources. Bill Bauhan is to be commended for the countless hours he has voluntarily given to compile and edit material. We appreciate help given by Nancy Perkins and Allan Hollander. Funds for this project were raised from individual donations and a \$375.00 grant from the federal government.

On June 25, 1980, the Dublin Town Hall was entered in the National Register of Historic Places. We are grateful to Lucy Shonk, who prepared the forms submitted to historic preservation officials in 1978.

During the spring and summer, the Commission tried to locate possible sources of gravel for the Town. Letters were written to several landowners, requesting permission to have test borings done on their property. On site investigations and evaluations were done by Jerry Rosenberg, soil scientist with the USDA Soil Conservation Service in Keene. So far, no large sources of gravel have been located for the town.

Two meetings of the sub committee on Open Space were held to discuss with land owners protective covenants they may wish to consider in order to protect property high on the slopes of Mt. Monadnock.

The Commission continued a roadside tree planting project to replace trees lost from salt damage or disease. On April 26, Commission Members, assisted by three Boy Scouts, planted 7 young trees.

The annual roadside clean-up, sponsored by the Commission, was held on May 3rd. With help of volunteers young and older, and 10 pick-up trucks, most of the town's roadsides were covered. The Naylors cooked a picnic lunch for workers and prizes were awarded to winners of the poster contest at the Elementary School.

Tuition costs were underwritten by the Commission to send Tina Fortin and Tracey Bean to the Youth Conservation Camp at Interlocken Camp, Hillsborough, in June. The five day program stressed conservation principles and natural resource management. The girls gained a great deal and shared their experiences with us on their return. \$75.00 was also contributed toward the 5th and 6th grade trip to Ocean Park.

The Commission has reviewed three applications to the Water Resources Board for permits to dredge and fill. We have also reviewed requests for building per-

mits.

One issue of "Dublin Dirt" was published in February, 1980.

We have attended meetings of the Planning Board, Board of Adjustment, special meetings of the S. W. Regional Planning Commission, and a hearing of the State Highway Dept. In November the Commission participated in a panel presentation on "How to implement Master Plans", a program co-sponsored by the New England Environmental Network and the S. W. Regional Planning Commission.

At the Annual Meeting of the Cheshire County Conservation District, on March 27, the Commission accepted for the Town of Dublin an award certificate "for significant progress in the field of conservation and for outstanding achievement

in wetland conservation."

A book entitled "The Wild Flowers of Dublin, N.H." by Elliott and Kathleen Allison, was published in early July. This carefully prepared book is a valuable gift to the Town. We are grateful to the Allisons for giving partial proceeds from the sale of the book to the Commission.

We wish to thank members of the Planning Board and Board of Selectmen for

their help on numerous occasions during the year.

We will miss Marsha Niemela, who is retiring from the Commission this year. We wish to thank her for all she has contributed during 8 years of service!

> Respectfully submitted. Isabel W. Pratt, chairman William L. Bauhan Marsha Niemela Jay Jacobs Michael Walker William McClellan Mary McKee

FINANCIAL STATEMENT — 1980

	Budget 1980 Ex	pended 1980	
Dues and Subscriptions	50.00	118.95	
Secretarial Expenses	100.00	86.76	
Newsletter — Dublin Dirt	350.00	239.31	
Conservation Camp	190.00	170.00	
Tree Planting	50.00	16.11	
Clean-up Day	75.00	68.35	
Meeting Notices	50.00	_	
Maps & Photos	100.00	21.00	
5th & 6th Grades, Ocean Park	75.00	75.00	
Legal Fees	200.00	_	
Land Acquisition	100.00	_	
Miscellaneous	15.00	_	
National Register Project	_	1,898.34	
Open Space Committee	_	12.21	
Bird Book	_	200.00	
	1,375.00	2,906.03	
Reimbursements from Savings			
Account		2,110.55	
Balance deposited into Savings			
Account		579.52	
Incomereceived			
Donations to National Register Project			1,860.00
Bird Book Account			-,
Contribution 100.00			
Sale of books 293.98			393.98
			2,253.98

CONVAL SCHOOL BOARD REPORT

My first year as Dublin School Board representative has been an interesting and instructive one. I am most appreciative of all the help given to me by fellow Board members and by the Administrative Staff.

The year started with John Carr very ably filling in as Superintendant while still fulfilling his role as Assistant Superintendant. This was an enormous task and John should be congratulated for doing an excellent job. Bob Reidy, our new Superintendant, came in May. He has proved more than capable and has been very successful in his dealings with school personnel and with the Board. We are lucky to have such a fine replacement for Bill Page.

Salary negotiations with the teachers were concluded in December with an 11% increase for next year including salary and fringe benefits. This settlement seems fair to all parties as there was only a 5.7% increase in '78-'79 and a 6% increase last

year. These increases did not begin to keep up with inflation.

The energy computer has been installed at the Middle School and is being programmed to conserve energy there and at the High School. The computer has pointed out many malfunctions in the mechanical systems at both schools which are being remedied. As soon as these technical problems are solved, the computer can be properly programmed and should be fully functional. The computer was installed as part of a federal energy grant which was channeled to us through the state. Recently, daily trends seem to be indicating a decrease in usage at both schools.

Dublin Consolidated School has had storm windows installed throughout the building with the exception of the stage and gym areas. The entire roof was redone with added insulation which will hopefully eliminate problems caused by a buildup of snow and ice. The storm windows and the roof insulation should reflect in reduced fuel consumption. The staff has reduced the kilowatt hours used this year by an average of 48% over last year for which they are to be commended. A new oil tank was installed in 1980 and the school is scheduled for exterior painting in 1981.

Conval School District has changed its accounting system for the 1981-1982 budget to Handbook II. This system is a much more precise method of accounting than the old one. The Supervisory Unit, which includes Conval and Jaffrey-Rindge, has purchased an NCR computer which will be installed this spring. Our accounting system is one of the things which will be programmed into the computer. The use of Handbook II plus computerization will make our accounting very efficient.

We are still working on a fully integrated curriculum for the District and the School Board has authorized three early releasedays in March so that the staff can work together toward this goal. Extensive writing of curriculum will take place this summer. The Health Program, which is uniform throughout the District, is now implemented in some aspect in all of the elementary schools. It will be fully implemented in grades 2-7 by the end of the 1981-82 school year and in Readiness-7 by the end of 1982-83.

Our District, as all school districts in New Hampshire, is facing a possible cut in state aid for state and federally mandated programs for the handicapped. Should

these cuts materialize, it will put a severe financial strain on us all.

The budget which will be presented on March 5 at the District Meeting represents an increase of 9.7%. We have done our best to hold down costs. The budget philosophy has been "no new programs this year". With inflation at over 13%, I feel that the staff has done an excellent job in preparing their budgets.

SUMMARY OF VALUATION

Land — Improved and Unimproved Buildings Public Utilities	11,025,190.00* 27,653,680.00 834,420.00
Total Valuations Before Exemptions *Reflects "Current Use" Valuations (6,855.91 acres valued at \$421,290.)	39,513,290.00
Less Exemptions: 95,000.00 Elderly (11) 95,000.00 Solar (2) 12,080.00 Educational Institution Exemptions 853,930.00	
Total Exemptions	961,010.00
Net Valuation on Which Tax Rate is Computed	38,552,280.00
Total Amount to be Raised by Property Taxes	
Total Town Appropriations Total School Appropriations County Tax Assessment	401,312.00 462,868.00 57,550.00
Total Appropriations and Assessment Plus Adjustments War Service Tax Credits (106) 5,300.00 Overlay 7,302.00	921,730.00
Total Adjustments	12,602.00
	934,332.00
Less Credits Income Received & Estimated Income Reimb. for Stock-in-Trade Tax Loss 283,736.00 22,194.00	
Total Credits	305,930.00
Amount To Be Raised by Property Taxes	628,402.00
Determination of Tax Rate	
Gross Property Taxes 628,402.00 Less War Service Tax Credits 5,300.00	
Net Property Taxes Committed 1980 Resident Taxes (660 at \$10.00)	623,102.00 6,600.00
Total Taxes Committed	629,702.00

Amount to be raised=628,402.00=\$1.63 per \$100.00 Net Total Valuation=385,523.00=Valuation in 100's

This is to certify that information in the above Summary was taken from Official Records and is complete to the best of our knowledge and belief.

Arnold A. Pinney, Chairman Ann Walsh Robert V. Sharkey SELECTMEN OF DUBLIN

We, Selectmen of Dublin, N.H., do solemnly swear that in making this invoice for the purpose of assessing the foregoing taxes, we had all taxable property appraised at its full and true value and as we would appraise the same in payment of a just debt from a solvent debtor.

> Arnold A. Pinney, Chairman Ann Walsh Robert V. Sharkey SELECTMEN OF DUBLIN

SELECTMEN'S REPORT ON 1980 PROPERTY VALUATION UPDATE

At Town Meeting, March 11, 1980, the Town voted to update the 1975 real estate appraisals bringing every piece of property up to 100% current market value. Periodically the State of N.H. requires every town to bring all property values into line with other surrounding towns in order to equalize County Tax and School Tax assessments.

The update was done by Whitney Associates, professional appraisers from Peterborough. Every Dublin property record card was carefully reviewed and in many cases on-site visits were made.

ALL property assessments were raised equally by the factor of 1.45 of the 1975 assessment. All new buildings, sub-divisions or other property changes were assessed through the on-site inspection process. All errors that were found to exist on the property record cards were corrected and the final "proof" was done by each property owners review of the 1980 tax bills.

The 1.45 figure was determined through careful research by Whitney Associates, using such factors as inflation and the increases in the real estate market in the Monadnock Region during the past 5 years. The 1.45 factor brought the 1975 assessments up to 100% current market value.

For Example:

	100%		100%
	Assessment	(5 years of inflation	Assessment
	1975	& increased value)	1980
Buildings	35,000.	X 1.45=	50,750.
Land	5,000.	X 1.45=	7,250.
TOTAL	40,000. ii	n 1975 increased in 1980 to	58.000.

The 1980 Property Tax Bills were up because of INCREASED EXPENSES.

	1979	1980	Increased Dollars
TOWN	\$279,284.	\$401,312.	\$122,028.
SCHOOL	384,536.	*462,868.	78,332.
COUNTY	60,870.	57,550.	(3,320.)
TOTAL	\$724,690.	\$921,730.	\$197,040.

^{*1980} Dublin's Cost per child is \$2,540 — there are 182.6 students enrolled.

NOTES OF INTEREST

Again in 1980, as in 1979, \$50,000 was taken from Dublin's Accumulated Surplus Funds and applied toward the Tax Rate thus lowering the rate about \$0.10 per \$100. Elderly Exemptions totaled \$95,000.

Solar Exemptions totaled \$12,080.

Veteran Exemptions numbered 93 for a tax credit of \$5,300.

SCHEDULE OF TOWN PROPERTY As of December 31, 1980

Description	Value
Town Hall, Lands and Buildings	79,030
Furniture and Equipment	5,400
Libraries, Lands and Buildings	223,570
Furniture and Equipment	10,000
Police Department, Equipment	12,000
Fire Department, Lands and Buildings	58,830
Equipment	125,000
Highway Department, Lands and Buildings	114,740
Equipment	101,000
Materials and Supplies	2,000
Parks, Commons and Playgrounds	126,440
All Lands acquired through Tax Collector's deeds	
Map 4 Lot 34 Goldmine Road 24A 16,020	
Map 5 Lot 17A Marlboro Road 9A 10,880	
Map 7 Lot 65 Bond's Corner .18A 1,870	28,770
Woman's Club Land and Building	37,480
Flowage Rights (5-56A)	1,230
Conservation Lands (5-49, 5-43)	56,170
Total	981,660

SUMMARY OF WARRANTS Property, Resident and Yield Taxes Levy of 1980

-DR.-

Taxes Committed to Collector:			
Property Taxes	623,187.05		
Resident Taxes	7,930.00		
National Bank Stock Taxes	17.50		
Total Warrants		\$631,134.55	(
Yield Taxes		4,258.97	
Added Taxes:			
Property Taxes	39.94		
Resident Taxes	550.00		
		589.94	
Interest Collected on Delinquent			
Property Taxes		18.24	
Penalties Collected on Resident Taxes		30.00	
Tunes			
TOTAL DEBITS			\$636,031.70
	—CR.—		
Remittances to Treasurer:			
Property Taxes	\$526,067.03		
Resident Taxes	6,570.00		
National Bank Stock Taxes	17.50		
Yield Taxes	3,753.57		
Interest Collected	18.24		
Penalties on Resident Taxes	30.00		
		536,456.34	
Abatements Made During Year:			
Property Taxes	390.23		
Resident Taxes	240.00		
		630.23	
Uncollected Taxes—Dec. 31, 1980:			
(As Per Collector's List)			
Property Taxes	96,769.73		
Resident Taxes	1,670.00		
Yield Taxes	505.40		
		98,945.13	
TOTAL CREDITS			\$636,031.70

SUMMARY OF WARRANTS PROPERTY, RESIDENT AND YIELD TAXES **LEVY OF 1979**

-DR.

	-DIL.		
Uncollected Taxes — As of			
January 1, 1980:			
Property Taxes	79,866.46		
Resident Taxes	1,620.00		
Yield Taxes	725.34		
Inventory Penalties	240.00		
	20000		
		82,451.80	
Added Taxes:		02,101.00	
Resident Taxes	80.00	80.00	
Interest Collected on Delinquent	-	00.00	
Property Taxes		3,073.68	
Penalties Collected on Resident		-,	
Taxes		88.00	
TOTAL DEBITS			\$85,693.48
<u> </u>	CR.—		
Remittances to Treasurer During			
Fiscal Year Ended December 31.			
1980:			
Property Taxes	79,836.56		
Resident Taxes	900.00		
Interest Collected During Year	3,073.68		
Penalties on Resident Taxes	88.00		
Inventory Penalties	200.00		
inventory renatites	200.00		
		84,098.24	
Uncollected Taxes — December 31,		04,030.24	
1980:			
(As Per Collector's List)			
Property Taxes	59.90		
Resident Taxes	800.00		
Inventory Penalties	10.00		
Yield Tax	725.34		
11014 141	120.04		
		1,595.24	
TOTAL CREDITS		1,050.24	605 600 40
TOTALICITEDITO			\$85,693.48

SUMMARY OF WARRANTS PROPERTY, RESIDENT AND YIELD TAXES LEVY OF 1978 AND PRIOR YEARS

-DR.

Uncollected Taxes - As of

January 1, 1980: Property Taxes Resident Taxes

\$31.35 540.00

\$571.35

Penalties Collected on Resident Taxes TOTAL DEBITS			4.00	\$575.35
	—CR.—			
Remittances to Treasurer During Fiscal Year Ended December 31 1980:	,			
Resident Taxes	\$	\$40.00		
Penalties on Resident Taxes		4.00		
			44.00	
Abatements Made During Year:		20.00	22.22	
Resident Taxes		20.00	20.00	
Uncollected Taxes — December 31	,			
1980: (As Per Collector's List)		01.05		
Property Taxes Resident Taxes	,	31.35 180.00		
Resident Taxes	•	100.00		511.35
TOTAL CREDITS				\$575.35
1011120112				φοιο.σο
SUMMARY O	F TAX SALI	ES ACCOUN'	TS	
FISCAL YEAR I		CEMBER 31,	1980	
	—DR.—			
(a) Dolongs of Hungdoomed				
(a) Balance of Unredeemed Taxes — Jan. 1, 1980		\$11,412.13	\$5,315.60	¢1 254 00
(b) Taxes Sold to Town During		ф11,412.13	ф 0,310.00	\$1,354.98
Current Fiscal Year	\$21,286.44			
Interest Collected After Sale	8.03	66.16	677.94	339.03
TOTAL DEBITS	\$21,294.47	\$11,478.29	\$5,993.54	\$1,694.01
	,,,	722,210120	70,000.01	72,002.02
	—CR.—			
Remittances to Treasurer During Year:				
Redemptions	\$5,348.04	\$861.36	\$5,179.00	\$1,158.90
Interest & Costs After Sale	8.03	66.16	677.94	339.03
** 1 100 5				

15,938.40

\$21,294.47

10,550.77

\$11,478.29

136.60

\$5,993.54

196.08

\$1,694.01

NOTE: TOTAL DEBITS AND TOTAL CREDITS should agree.

Unredeemed Taxes — December

31, 1980

TOTAL CREDITS

⁽a) "Balance on Unredeemed Taxes — January 1, 1980:" Should include balances of Unredeemed Taxes, as of beginning of fiscal year — January 1, 1980 from Tax Sales of Previous Years.

⁽b) "Taxes Sold to Town During Current Fiscal Year:" Tax Sales held during fiscal year ending December 31, 1980, should include total amount of taxes, interest and costs to date of sale.

UNCOLLECTED PROPERTY TAXES AS OF DECEMBER 31, 1980 1980 LEVY

A11 1 4 A1 T T	4 000 45
Albrecht, Alexander J. Jr.	1,329.47
Anable, Anthony Jr.	675.64
Bardis, Marion H.	366.59
Bauhan, William L. & Elizabeth	1,757.34
Beaulieu, Thomas & Margaret	544.91
Bedell, Kathrynne N.	255.42
Bernier, Raymond	733.50
Bickford, David & Gisela	981.48
Blanchette, Arthur & Edna	675.04
Brockett, Peter C. & Rutheva	1,196.91
Brown, Gary & Jean	664.71
Brown, Robinson & Rowena	484.27
Burnham, Curtis & Elaine	504.00
Burnham, Paul & Edith	972.34
Cabot, T. Handasyd	940.67
Cabot, T. Handasyd & Thea Brush	
	130.07
Cabot, Thea Brush	1,110.68
Carroll, John J. & Roger K.	482.32
Carroll, Robert F. & Caryl A.	398.21
Coache, Philip & Ethel	346.76
Cota, Gary & Karen	53.14
Coutu, Albert & Aline	831.30
Coutu, Albert & Aline	2,335.30
Curran, Maurice J. III	1,319.68
Dailey, Ralph & Ruth	965.61
Darobsum, Inc.	11.41
Dennis, Edward & Suzan	673.52
Dublin Christian Academy	985.01
Dublin Christian Academy	4,596.76
Dublin Christian Academy	1,691.45
Dublin Hill Inc.	3,345.09
Duddy, Roy A.	1,157.46
Dunning, Dennis W.	307.95
Elder, John	857.75
Encounter Foundation	5,228.72
Engstrom, Denman & Theresa	714.96
Fitzgerald, Kathleen	30.64
Gagnon, Wilfred & Joyclyn	145.62
Geddes, Paul	125.35
Getzman, Donald M.	128.50
Gleason, John R.	47.27
Gleason, Martin J.	1,024.78
Grant, Benton	563.49
Greene, R. Alan & Christy Haddeck, James C. & Flingboth	547.68
Haddock, James C. & Elizabeth	950.67
Hagstrom, Rosemary	920.14
Hale, Jesse & Judith	1,657.87
Hampers, Dr. Constantine L.	3,005.65

77 4'		
Hastings, Theresa & William B. Jr.		2,304.98
Hastings, Theresa & William B. Jr.		93.56
Hayes, Harvey C. Jr.		122.90
Hessel, Susan M.		142.30
Hewitt, Peter & Luan		900.47
Hill, Daniel & Patricia		1,002.45
Hotin, William & Leona		1,172.66
Inferrera, John & Emily		600.00
Jamgochian, Albert & Barbara		1,056.08
Jenkins, David & Sandra		846.30
Johnson, Loren & Dianne		729.91
Jones, James & Patricia		170.17
Kenney, Nancy & Kukish, Eileen		273.68
Kenney, Margaret Estate		3.10
Kilson, Martin & Marion		609.17
Kipka, Rovena		890.96
LaFortune, Thomas & Judy		1,515.42
Lang, Zoe & Mitchell Harlan		688.13
Lewis, Dann & Mary		1,161.70
Marlowe, Mary A.		191.69
Martell, Garrison & Cynthia		10.00
Mattson, Kevin		260.47
McCarthy, Charles & Edna		442.71
Meehan, James & Lois		993.00
Mika, Richard L.		1,097.81
Miller, William J.		71.39
Mitchell, Harlan & Shirley		253.14
Moore, James C. & Griffin, Daniel		2,688.85
Nannini, Carl & Bonnie		551.43
State of N.H. Fish & Game		44.99
Niemela, Sanford & Elizabeth	1	1,068.95
Papoutsy, Christos		590.88
Peterborough Sportsmans Club		361.86
Pickford, Charles		470.42
Pickford, William		843.04
Pinney, Allan & Beth		685.80
Rajaniemi, Theodore & Joan		352.08
Renner, John		65.04
Richards, Beverly	1	1,859.55
Ridabock, Peter & Virginia		236.35
Robinson, James C.	1	1,292.43
Smith, Stephen		146.54
Summers, David, Charles & Frank		820.22
Summers, Jack, Inc.		691.12
Summers, Wilhelmina & John	1	,103.18
Sundstrom, Michael & Edith		978.82
Sweet, Robert W. & Joy		985.99
Ticknor, Marcia S.		632.44
Tutten, Denis S.		555.83
Vanni, Peter M.		737.29
Walker, Marion Estate	1	,844.18
Walker, Patricia C.		,805.55
	•	,,,,,,,,,,,,,,,,,,,,,,,,,,,,,,,,,,,,,,,

Willard, Richard C. & Brenda	939.70
Woodward, Frederick & Betty	647.64
Worcester, Dolores	1,263.09
Yankee, Inc.	2,634.73
Young, Jane	2,912.64
Young, Jane	581.75
	96,769.73

UNCOLLECTED RESIDENT TAXES AS OF DECEMBER 31, 1980 1980 LEVY

Affleck, Kenneth C. Affleck, Margery A. Anable, Darlene Anderson, Kathy Anderson, Larry Avery, Andrew C. Baltzer, Helen L. Bauhan, Elizabeth Bauhan, Sarah F. Bauhan, William L. Beique, Debra Beique, Phillip G. Bernier, Mary Bernier, Robert J. Bicknell, Joy Blanchette, Arthur Blanchette, Edna Blanchette, Paul Bodwell, Betty Lou Bodwell, John Bollerud, Raymond E. Bond, Susan W. Bottemly, Jane Brooks, Anthony Burnham, Edith Burnham, Paul Carter, David W. Caswell, Scott Copp, Leonard Cornog, Mary Cornog, Michael Coutu, Albert Coutu, Aline Coutu, Elizabeth Dewitt, Thomas Dinerstein, Ellen Dowling, Leslie Dukelow, Ethel Edick, Joanne Engstrom, Denman Engstrom, Theresa Field, Brenda Fitzpatrick, Ellen Fox, Kenneth French, Susan Gibbons, Terese Hale, Jordene

Hale, Judith Hamilton, Mark Hartwell, Bettina Harvey, Thomas D. Hastings, Mark W. Hastings, Theresa Hastings, William B. Jr. Hennigan, Michael P. Hogan, Jane Hogan, William Holden, Avery Holden, Scott W. Hollenbeck, Carol Hotin, David Hotin, Leona Hotin, William R. Inferrera, Emily Jalbert, Carrie James, Alexander James, Alexander Jr. James, Fredericka James, Robertson James, Rosemary Jenkins, David Jenkins, Sandra Johnson, Dianne M. Johnson, Loren Joyner, Hollis R. Kennedy, Kevin Kipka, Rovena Klempner, Ellen B. Knight, Daniel Korpi, Ralph Kukish, Peter Jr. LaFortune, Alfred LaFortune, Hattie Lagace, Colombe Lagace, Jerome J. Langston, Mrs. Bernard Lavoie, Lionel Lawrence, Cathy Lawrence, Theodore LeBlanc, Michelle Kindel, Eileen M. Mahnke, Susan Mansel, E. Jerome Marlowe, David P.

Memmert, Carola A. Memmert, David P. Miller, Kathie Miller, William J. Mitchell, Charles Moody, Donna M. Moody, Kerry B. Moody, Melvin Morgan, Sally Anne Murphy, James Naylor, Bonnie O'Hare, Pat O'Neill, Gerald Jr. O'Neill, Gina H. Ozenich, Michael Pederson, Robert Pierce, Anne A. Pierce, Nathaniel Peterson, Wendell L. Phillips, William G. Pickford, Mary J. Pinney, Allan G. Pinney, Beth J. Pontoppidan, Michaela Pratt, Deborah Rathbun, Roderick E. Rathbun, Mrs. Roderick Raymond, Victor Reger, Richard L. Richardson, Miriam J. Richardson, Stephen A. Robinson, Christine Robinson, James C. Rossi, Sharon

Sciore, Paul J. Seaver, Mary Seaver, Thomas Sewall, John O. Sewall, Nancy Shed, Nathaniel Shonk, Peter Jr. Siftar, Sue Sinclair, Ramsey E. Spitzfaden, Gregory Staller, Tina Steinback, Gary Steinback, Rebella Stratton, Ruth Street, Eunice H. Summers, Jack Thompson, Charles Ticknor, Marcia Valentine, Dale VanCluys, Hendrick A. Viktor, Guenter Vonstade, Susan Vonstade, William Waldron, Robin Walsh, John Walsh, Martha Ward, Margaret Weston, Robert V. Willard, Brenda J. Willard, Richard C. Wilk, Gerald W. Wilk, Ila T. Wold, Christine L. Zack, Michael

TOWN OF DUBLIN DUBLIN, NEW HAMPSHIRE 03444 ORIGINAL TAX COLLECTOR'S WARRANT — PROPERTY TAX THE STATE OF NEW HAMPSHIRE

CHESHIRE COUNTY SS

To Anita J. Crowell, Collector of Taxes for the Town of Dublin in said County.

In the name of said State you are hereby directed to collect the taxes in the list herewith committed to you, amounting in all to the sum of Six hundred and twenty-three thousand-one hundred and eighty seven dollars and five cents (\$623,187.05) with interest at nine percent from the Fifteenth day of December next on all sums not paid on or before that day.

And we further order you to pay the same, when collected, to the Treasurer of

said Town on or before the last Monday in every month.

The list on the following pages is a correct list of the assessment of the County, Town, Highway and School taxes for the year 1980, upon the ratable estates in said Town of Dublin, and of all taxes assessed on the real estate in said Town of Dublin, or persons and corporations not resident therein, as made by us, the Selectmen of said Town of Dublin.

Given under our hands and seal, at Dublin, New Hampshire, this Ninth day of November in the year 1980.

Arnold A. Pinney, Chairman Ann Walsh Robert V. Sharkey SELECTMEN

The Selectmen of Dublin, New Hampshire give notice that they have delivered to Anita J. Crowell, Collector of Taxes, a correct list of the taxes, together with a Warrant in due from of law for collecting the same.

Arnold A. Pinney, Chairman Ann Walsh Robert V. Sharkey SELECTMEN

November 9, 1980

TOWN OF DUBLIN DUBLIN, NEW HAMPSHIRE 03444 ORIGINAL WARRANT — RESIDENT TAX LEVY THE STATE OF NEW HAMPSHIRE

CHESHIRE COUNTYSS

To Anita J. Crowell, Collector of Taxes for the Town of Dublin in said County:

In the name of said State you are hereby directed to collect on or before December first, next following, from the several persons named in the list herewith committed to you, the Resident Taxes in said list set against their names respectively, amounting in all to the total sum of Seven thousand, nine hundred and thirty dollars and no cents (\$7,930.00) and on or before the tenth day of the month following that in which collected, or oftener, pay the same over to the Treasurer as the same are collected.

And you are further directed to add to and collect with all Resident Taxes not paid in full on or before December first, next, a penalty of one dollar (\$1.00) as incident thereto.

Attached is a correct list of all the Resident Taxes assessed by us on this first day of April, 1980 against the persons named.

Given under our hands and seal at Dublin, New Hampshire, this Second day of June in the year 1980.

Arnold A. Pinney, Chairman Ann Walsh Robert V. Sharkey SELECTMEN

Selectmen: Please abate the following 1980 Levy Resident Taxes, most of which addresses unknown.

addresses unknown.	
*Shaun Kelly Jr.	Houston, Texas
*Kenneth Johansson	Florida
*Virginia Johansson	Florida
*Eve Anderson	Peterborough
*William Driver	Alstead
*Jeannette Driver	Alstead
*Barbara di Marneffe	Cambridge, Mass.
*Abe Walsh	under age
Amelia J. Young	North Carolina
*Sue A. Snyder	Moved
*Diana G. Haring	Moved
*David M. Bain	Moved
*Shari S. Bain	Moved
*Mark McClellan	Duplicate S/B McLean
*Abated July 7, 1980	\$140

Please issue me an abatement for the following	ng 1980 resident taxes:
*Charles H. Anderson III	Moved
*Mary G. Doyle	Over 65
*Martin Dwyer	Paid in Nelson
*Jean H. Bunn	Widow of a Veteran
*Leslie R. Bailey	Moved

*Kimball Prince

*Marion C. Olsen

*Jane Mellor

*Abated August 25, 1980

Mass. Resident Over 65 Moved, Left No Address

\$80

TOWN OF DUBLIN DUBLIN, NEW HAMPSHIRE 03444 SUPPLEMENTAL WARRANT — RESIDENT TAX LEVY THE STATE OF NEW HAMPSHIRE

CHESHIRE COUNTY......SS

To Anita J. Crowell, Collector of Taxes for the town of Dublin in said County:

In the name of said State you are hereby directed to collect on or before December first, next following, from the several persons named in the list herewith committed to you, the Resident Taxes in said list set against their names respectively, amounting in all to the total sum of One hundred and seventy dollars (\$170.00) and on or before the tenth day of the month following that in which collected, or oftener, pay the same over to the Treasurer as the same are collected.

And you are further directed to add to and collect with all Resident Taxes not paid in full on or before December first, next, a penalty of one dollar (\$1.00) as incident thereto.

The following is a correct list of all Supplemental Resident Taxes assessed by us on this First day of September in the year 1980, against the persons named.

Allen, Carole M.
Allen, Melvyn R.
Bennett, Anthony
Benoit, Norman G.
Brooks, Roland
Donovan, Richard
Gesiger, Stephen
Hicks, R. Graig
Kindl, Eileen

Latti, Richard J. Niemela, Elizabeth O'Grady, Mary V. Parish, Daniel S. Slavens, Irene Somero, Lawrence Somero, Marybeth Stark, Susan

Given under our hands and seal at Dublin, New Hampshire, this First day of September in the year 1980.

Arnold A. Pinney Ann Walsh Robert V. Sharkey Selectmen of Dublin

TOWN OF DUBLIN DUBLIN, NEW HAMPSHIRE 03444 SUPPLEMENTAL WARRANT RESIDENT TAX LEVY THE STATE OF NEW HAMPSHIRE

CHESHIRE COUNTY SS

To Anita J. Crowell, Collector of Taxes for the Town of Dublin in said County:

In the name of said State you are hereby directed to collect on or before December first, next following, from the several persons named in the list herewith committed to you, the Resident Taxes in said list set against their names respectively, amounting in all to the total sum of Two-hundred and seventy dollars and no cents (\$270.00) and on or before the tenth day of the month following that in which collected, or oftener, pay the same over to the Treasurer as the same are collected.

And you are further directed to add to and collect with all Resident Taxes not paid in full on or before December first, next, a penalty of one dollar (\$1.00) as incident thereto.

The following is a correct list of all Supplemental Resident Taxes assessed by us on this third day of November in the year 1980, against the persons named.

Auchincloss, Nina A.
Beaudoin, George
Becker, Margaret
Becker, Stephen
Cameron, Hanna
Caudle, James R.
Del Guidice, Anthony E.
Fellows, Bob
Forsyth, Jean
Fulton, Sherida
James, Rosemary II
Johnson, F. Coit
Johnson, Holly H.

Kelly, Christopher LaPlante, Eve Lucy, Mrs. Peter MacDonald, Patricia Miller, John D. Miller, Lorraine Moran, Peter T. Moran, Susan H. Nagle, Joseph Shonk, Peter M. Stover, Monica L. Taylor, Darlene Tutten, Denis S.

Webber, Carrie

Given under our hands and seal at Dublin, New Hampshire, this third day of November in the year 1980.

Arnold Pinney Ann Walsh Robert V. Sharkey SELECTMEN

RESIDENT TAXPAYERS

Aaltonen, Priscilla A. Abram, Flora H. Abram, Victoria Adams, Coronetta F. Affleck, Kenneth Cobb Affleck, Margery A. Albrecht, Alexander J. Jr. Albrecht, Karen Allen, Janice K. Allen, Laura Allen, Robert Allgood, John Anable, Anthony, Jr. Anable, Darlene M. Anable, Nathaniel Anable, Perry B. Anctil, Isabelle M. Anderson, Calvin Anderson, Charles H. III Anderson, Eve M. Anderson, Kathy E. Anderson, Larry E. Ashton, David B. Avalone, Charlotte Avery, Andrew C. Avery, Frona S. Avery, Stephen G. Babneau, Barbara H. Babneau, Clarence Babneau, Clarence E. Babneau, Doris C. Babneau, Joseph Bailey, Arnold B. Bailey, Christine Bailey, Leslie R. Bain, David M. Bain, Shari S. Baltzer, Helen L. Barden, Brian M. Barden, Jean B. Barker, Susan K. Barker, William A. Bartelt, Bonnie A. Bartlett, Francis E. Bartlett, Gail Bauhan, Elizabeth Bauhan, Patrick Bauhan, Sarah F. Bauhan, William L. Bean, Delcie

Bean, Marilyn

Beaton, John Beaton, Robin Beaulieu, Margaret Beaulieu, Thomas Begley, Robert Begley, Maureen Beigue, Debra Beique, Phillip G. Belair, Arthur J. Belloli, Gerald G. Benes, Bohus Benes, Jane Bennett, Lucille I. Bennett, Stanley Bennett, Walter A. Berger, Franz Berger, Joan Bernier, Bertha Bernier, Judith M. Bernier, Mary Bernier, Raymond Bernier, Raymond J. Bernier, Robert J. Bickford, David R. Bickford, Gisela R. Bicknell, Joy Biklen, Anne C. Biklen, Paul F. Bivona, Charles J. Jr. Bivona, Linda C. Black, Marjorie Blackford, Marjorie J. Blackwell, Linda C. Blackwell, Thomas L. Blake, Mary O. Blanchette, Arthur Blanchette, Edna Blanchette, Janet Blanchette, Paul R. Blanchette, Robert Bliem, Dennis Bodwell, Betty Lou Bodwell, John Bollerud, Raymond E. Bond, Susan W. Bonnar, Joan W. Bonnefond, George C. Bonnefond, Joy Boozer, William Boozer, Christina Bottomley, Jane

Boutwell, Charlotte Boutwell, Jeffrie Boutwell, John H. Boutwell, Marcia J. Brame, J. Yancey Brening, June C. Brening, Mark Brooks, Anthony G. Brooks, Esther M. Brooks, Peter C. Brown, Donald Brown, Gary Brown, Janice Brown, Jean Brown, Lloyd Brown, Matthew Bullock, Jean M. Bullock, John A. Jr. Bunk, Doris Bunk, Ralph Bunn, Jean Bunn, Norman Burnham, Curtis Burnham, Daniel Burnham, Edith Burnham, Elaine Burnham, Elsie Burnham, Howard Burnham, Moira M. Burnham, Paul A. Burt, Charles L. Burt, Phyllis S. Burt, Sarah Buss, Kathyrn A. Callum, Thomas E. Campbell, Henry A. Campbell, Nancy E. Carll. Barbara Carroll, Caryl Ann Carroll, Robert F. Jr. Carter, David Westcoat Carter, Marijke Carter, Miriam Caswell, Scott Cayford, James Cayford, Nancy Chamberlain, Herbert R. Chamberlain, Marcia J. Chamberlain, Shirley A. Christian, Chervl A. Christian, Gerald F.

Clark, Mary L. Clark. Timothy R. Cloud, Laurence P. Clukay, Harold A. Clukay, Isabelle F. Clukay, Kenneth Clukay, Linda J. Clukay, Rosamond K. Cochrane, Douglas G. Jr. Cochrane, Eleanor B. Copp, Leonard Cornog, Mary W. Cornog, Michael L. Coutu, Albert A. Coutu, Aline R. Coutu, Elizabeth Crafts, Judith Crafts, William Cross, Margaret B. Crossley, Edmund Crossley, Nellie A. Crowell, Anita Crowell, Richard F. Cuddihee, Elsa L. Cuddihee, James E. Cuddihee, John Cuddihee, Michael A. Cuddihee, Valeta Jean Currier, Dorothy Damick, Susan J. Damick, Theodore Davis, Norman R. DeLiguori, Karen I. DeLiguori, Lyman G.L. DeLill, Florence DeLill, Joseph O. Delnero, Eileen Delnero, Kenneth Delnero, Richard Demarneffe, Barbara R. DeWitt, Thomas Dickinson, Cynthia Diffenderfer, Donovan Diffenderfer, Reva Dinerstein, Ellen M. Dionne, Adjutor Dionne, Rita E. Dowling, Leslie Doyle, David J. Dovle, Mary G. Doyle, Mary N.

Driver, Jeannette M. Driver, William B. Duddy, Margaret Duddy, Roy A. Dukelow, Ethel M. Dunning, Dennis Dupree, Philip Dwyer, Martin Eaves, Glenna S. Eaves, James R. Eaves, Russell Edelkind, Harvey A. Edelkind, Judy C. Edick, Joanne Edick, Michael Edick, Patricia A. Ehmann, Evan D. Elder, Andrew Elder, Barry L. Elder, Bruce Andrew Elder, David Elder, Elizabeth Elder, Elizabeth L. Elder, Elvira R. Elder, John R. Elder, Lynn Elder, Sara D. Elder, Vera Engstrom, Denman B. Engstrom, Theresa M. Fairclough, Deborah Farwell, John E. Field, Brenda Field, David Field, Don Field, Laurie R. Fitzpatrick, Ellen Fletcher, Georgia Fletcher, Ralph Andrew Jr. Fletcher, Robert Fontaine, Persis D. Fontaine, Stephen Fortin, Rebecca Fox. Allan J. Fox, Bruce A. Fox, Kenneth Fox, Mary A. Fox, Sylvia French, Ruth B. French, Susan

Gauthier, Pauline C.

Gauthier, Raymond H. Germain, Edward P. Germain, Sara W. Giaimo, Fred J. Giaimo, Deborah D. Gibbons, Terese Giblin, John T. Gilman, Doris E. Gleason, Martin J. Gnade, Joan B. Gnade, Patricia Gnade, William H. Gnade, William Jr. Godfrey, Vincent D. Goodyear, Abigail Graff, Kathryn A. Graves, Jon T. Graves. Ruth B. Greenhalgh, Thomas Greenhalgh, Zalga Haddock, Elizabeth C. Haddock, James C. Hale, Daniel L. Hale, Jordene D. Hale, Judith D. Hale, Judson Hale, Judson Jr. Hale, Sally Hamilton, Mark Hammond, Richard Hammond, Ruth Hampers, Dr. Constantine L. Hampers, Lavonne J. Hannaford, Paul Hanson, Marjorie H. Hanson, Wayne C. Haring, Diana G. Harris, Douglas W. Harris, Emily M. Harris, Paul A. Hartwell, Bettina Hartwell, John M. Harty, Mavis Harty, Thomas Harvey, Thomas D. Hastings, Margot L. Hastings, Mark W. Hastings, Theresa Hastings, William B. Jr. Havill, Anne C. Havill, Thomas L.

Hayes, Gordon Hayes, Ingeborg C. Henderson, Farvl F. Hennigan, Michael P. Hermanson, Annmarie Hermanson, Wayne S. Hicks, D. Scott Hicks, Scott B. Hicks, Nancy Hill, Daniel Hill, Patricia Hill, Paul W. Hogan, Jane G. Hogan, William Holden, Avery Holden, Scott W. Holdsworth, Frederick G. Jr. Holdsworth, Frederick G. III Holdsworth, Louise E. Hollander, Allen Hollenbeck, Carol Honkala, Pauline M. Hopkins, Jane Hopkins, Thomas Hopkins, Wayne Horn, Francis L. Horn, Lorraine B. Hotin, David Franklin Hotin, Leona M. Hotin, William R. Hunt, Wayne J. Hurd, Fedelma Hutchinson, Ann E. Hutchinson, T. Gordon Hyman, Katherine Illsley, Sandra Inferrera, Emily R. Inferrera, John A. Jacobs, Diana L. Jacobs, Jay C. Jacobson, Gretchen D. Jacobson, William D. Jalbert, Carrie E. James, Alexander R. James, Alexander R. Jr. James, Frederika James, Henry James, Michael James, Robertson James, Rosemary Jamgochian, Albert K.

Jamgochian, Barbara Jenkins, David M. Jenkins, Sandra F. Johansson, Kenneth N. Johansson, Virginia Johnson, Dianne M. Johnson, Loren S. Joyner, Hollis R. Kahn, Robert Kardt, Kendall Kauppi, Jane Kauppi, Tauno Kelleher, Edward Kelly, Christine S. Kelly, Edmond C. Kelly, Louise Shonk Kelly, Shaun Jr. Kennedy, John Kennedy, Kevin Kennedy, Ruth Kiernan, Leo E. Kindl, Eileen M. King, Elizabeth Kinzil, Mary Kipka, Rovena S. Kisluk, Julie Kisluk, Zygmunt Klempner, Ellen B. Knapp, Judith A. Knapp, Steven F. Knight, Adele R. Knight, Bernadette Knight, Daniel A. Knight, Gordon Knight, Henry Knight, Robert A. Korpi, Ralph Korpi, Reuben F. Korpi, Sara Ann Kraichnan, Carol G. Kraichnan, Robert H. Krogman, Robert W. Kukish, Peter A. Jr. Kukish, Robert M. Kukish, Suzan E. LaFlamme, Lawrence M. LaFlamme, Linda LaFortune, Alfred LaFortune, Hattie LaFortune, Judith LaFortune, Thomas

Lagace, Colombe Lagace, Jerome J. Landriani, Evelyn Landriani, Noel Landriani, Noel H. Lane, Barbara Langston, Mrs. Bernard Lapinsky, Albert Lapinsky, Eleanor Latchis, Eugnia K. Latti, Marian L. Latti, Richard E. Lavoie, Lionel Lawler, Gerald Lawler, Jill Lawrence, Cathy Lawrence, Theodore L. LeBlanc, Michelle Leboeof, Bruce Lee, William S. Leonard, Brian H. Lesall, Stanley Lesall, Marvuine Lewandowski, Ida Lewandowski, Joseph M. Lewandowski, Joseph Jr. Lewis, Mary Link, Emily P. Link, William R. Lister, Judith Luebkeman, Jeffry Luebkeman, Karen Lund, Joan Lund, Kendall G. Luopa, Carl Lyman, Francis W. Lynch, Norman P. Mahnke, Susan M. Mansel, E. Jerome Marlow, David D. Marriner, Cynthia D. Marriner, Mary E. Marriner, Melinda Marriner, Thomas E. Marston, Frederick F. Marston, Virginia H. Martinez, Doreen Martinez, Manuel McClellan, Mark McClellan, William S. II McDonald, Brian A.

McDonald, Lucille McKee, Julien D. McKee, Mary McKeen, Anni McKenna, Alice F. McKenna, Francis E. McKenna, John J. McKenna, Patricia L. McKenzie, Pauline M. McLean, Alene R. McLean, Ernest L., Jr. McLean, June P. McLean, Mark McLean, Robert M. McLean, Robert N. McLellan, Hope A. McLellan, Philip F. McManus, John F. McQuillen, Daniel McQuillen, Priscilla J. McQuillen, Robert Meehan, James Meehan, Lois Mellor, Jane S. Memmert, Carola A. Memmert, David P. Meryman, Richard Miller, Joanna Miller, Kathie Miller, Laura Miller, Linda B. Miller, Nancy D. Miller, Paul A. Miller, Ralph J. Miller, Samuel E. Miller, Thomas G. Miller, William J. Mitchell, Charles Monaghan, Dennis G. Monaghan, Sharron L. Moncada, Mrs. Dora Moncada, Luis A. Moody, Angelina M. Moody, Barbara B. Moody, Charles C. Jr. Moody, Donna M. Moody, Kerry B. Moody, Leon M. Moody, Melvin E. Moran, Christopher Morgan, Sally Anne

Morris, David W. Murphy, James Murray, Roger W. Murray, Sharon J. Murray, Timothy F. Murray, Yvonne E. Nannini, Carl M. Nannini, Bonnie L. Naylor, Barbara H. Naylor, Bonnie Naylor, Bradley Naylor, Randy T. Naylor, Sandra L. Naylor, Thomas C. Jr. Nielsen, Cynthia Nielsen, Elden Nielsen, Kent Nielsen, Marjorie Niemela, Carl S. Niemela, John R. Jr. Niemela, Marsha M.W. Niemela, Sanfrid O'Hare, Pat Oja, Linda B. Oja, Willard W. Olsen, Marion C. Olson, Frans Olson, Mary Denise O'Neill, Gerald J. O'Neill, Gina K. Ozenich, Michael Parker, Lois M. Parker, Ronald H. Peabody, Phyllis R. Peabody, William R. Pederson, Robert Peirce, Anne A. Peirce, Nathaniel W. Pellerin, Cecille R. Pellerin, Nancy A. Perkins, Nancy F. Perkins, Ralph Jr. Peterson, Carol S. Peterson, Mark B. Peterson, Wendell L. Phillips, William G. Pickford, Anna Pickford, Hubert Pickford, Kathleen A. Pickford, Mary J. Pierce, John B. Jr.

Pierce, Robin B. Pillsbury, Charles S. B. Pinney, Allen G. Pinney, Arnold A. Pinney, Beth J. Pinney, Madelene R. Plimpton, Chester A. Plimpton, Rachael Plummer, Levere J. Plummer, Marguerite R. Pontoppidan, Michaela Pool, Elizabeth S. Pratt, Bette T. Pratt, Deborah M. Pratt, Elsie R. Pratt, Herbert G. Pratt, Isabel W. Pratt, John D. Pratt, Nancy E. Pratt, Richard T. Prince, Kimball Prince, Jeanne L. Raisanen, Martha Rajaniemi, Donald Rajaniemi, Gail S. Rajaniemi, Joanne Rajaniemi, John A. Rajaniemi, Mary G. Rajaniemi, Paul A. Raleigh, Edythe A. Raleigh, John J. Rathbun, Roderick E. Rathbun, Mrs. Roderick E. Raymond, Lowell Raymond, Martha M. Raymond, Victor Raymond, William B. Reger, Richard L. Reiss, Ann F. Reiss, John L. Reiss, Lois F. Reuss, David Richards, Beverly B. Richards, Deborah G. Richards, Rev. James V. Richardson, Miriam J. Richardson, Stephen A. Rieseler, Frederick H. Rieseler, Nancy A. Riley, Daniel Robinson, Christine

Robinson, James C. Rohena, Julia E. Rohena, Rafael G. Rossi, Melvin D. Rossi, Sharon L. Ruotsala, John Sajko, Barbara B. Sajko, Peter Sandford, Frank W. Sandford, Glenda J. Sandford, June A. Sandford, Tad D. Sangermano, Christine Sangermano, Joseph Jr. Sargent, E. Faye Sargent, James E. Sciore, Paul J. Scribner, Elnora N. Scribner, Richard Seaver, Jodi A. Seaver, Mary Seaver, Robert E. Jr. Seaver, Thomas Segal, Kenneth B. Seneschal, Dawn E. Seneschal, Gary Settele, Christine L. Sewall, John O. Sewall, Nancy M. Sewall, Patricia L. Sharkey, Eve P. Sharkey, Robert V. Shed, Nathaniel R. Shonk, Diana Shonk, Lucy Shonk, Peter M. Jr. Siftar, Sue Silitch, Clarissa M. Silvestri, Carol Ann Silvestri, Francis R. Silvius, Ruth Simard, Dorothy Simard, Gina A. Simard, Raymond A. Sinclair, Ramsey E. Sirois, John A. Sirois, Lucia A. Sirois, Timothy J. Sloan, Harry E. Smith, Junnie


Smith, Martin

Smith, Penelope Smith, Robert Snitko, Pamela Snitko, Walter J. Snyder, Sue A. Spitzfaden, Gregory Spaulding, Donald T. Stafford, Thomas Staller, Tina Staples, Cleston V. Staples, Katherine C. Steinback, Gary Steinback, Rebella Stephenson, David R. Stephenson, Melissa K. Stith, John Stith, Cathy Stone, Charlotte P. Stone, David O. Stone, Marcia Stone, Sara L. Stratton, Lloyd W. Stratton, Ruth A. Street, Eunice H. Sullivan, James B. Summers, Jack Sundstrom, Edith C. Sundstrom, Michael C. Sundstrom, Norman Sundstrom, Norman E. Jr. Sundstrom, Sarah Sundstrom, Shirley Swanson, Joyce M. Sweet, Joy Ann Sweet, Robert Switzer, Margaret Switzer, Paul Tarr, Jo Ann Thompson, Charles P. Ticknor, Marcia Tielinen, Charles H. Trowbridge, C.R. Trowbridge, James R. Trowbridge, Lorna S. Uhlig, Thomas J. Uhlig, Jeannette M. Valentine, Dale VanCampen, Gordon VanCampen, Nancy Van Cluijs, Hendrik A. Vanni, Peter

VanWyk, John D. VanWyk, Linda L. Viktor, Guenter Von Stade, Francis S. Von Stade, Susan Von Stade, Susan R. Von Stade, William F. Wakeman, Elinor M. Wakeman, Joseph F. Waldron, John Waldron, Robin A. Walker, Candace Walker, David Walker, James M. Walker, Michael V. Walker, Patricia C. Walsh, Abe Walsh, Ann Walsh, Daniel J. Walsh, John Walsh, Martha Walsh, Michael D. Ward, Margaret E. Waring, George W. Jr. Warner, Sabrina G. Warner, Theodore Warren, Sally A. Webber, Carol L. Webber, Carl P. Webber, Lewis G. Wenigmann, Bruce Wenigmann, Carl B. Wenigmann, Carl M. Wenigmann, David B. Wenigmann, Jean B. Wenigmann, Sarah Weston, Robert V. Weston, Tim Wheeler, Robert B.

White, Frank E.

White, Joseph A. White, Lillian White, Patricia H. White, William M. Whitelaw, Gloria M. Whitelaw, John B. Whitney, David Whitney, Deborah J. Whitney, Edward F. Whitney, James Warre Whitney, Millicent B. Whitney, Norma Wickline, Charles R. Willard, Brenda J. Willard, Richard C. Wilk, Gerald W. Wilk, Ila T. Wold, Christine L. Wold, Eunice C. Wood, Hamilton B. III Woodward, Betty Ann Woodward, David Peter Woodward, Frederick D. Woodward, Frederick P. Woodward, Linda K. Woodward, Taimi Worcester, Delores M. Worcester, Jeanne Worcester, Michael M. Wray, Beth Wright, Elizabeth Story Wright, Georgia B. Wright, Thomas Wright, T. Spencer York, Nancy Young, Amelia J. Young, Jane S. Young, John D. Zack, Michael



INVOICE AND TAXES

INVOICE AND PROPERTY TAXES

NAME	DESCRIPTION	VALU-		AMOUNT
		ATION	VALUE	OF
				TAXES
Abram, John W. & Flora H.	House	56,320		
	2.9A Old Troy Rd. 1-8B	6,310	62,630	1,020.87
Ackermann, Anna &				
Burnett, Blanche	House	33,030		
	Studio	10,350		
	.84A Main St. 16-13	10,670	54,050	555.02
Albrecht, Alexander J., Jr. X	House & Garage	49,690		
	6.2A Upper Jaffrey Rd. 3.13C	13,340		
	41A Upper Jaffrey Rd. 3-13D	21,600	84,630	1,329.47
Aletter, Werner W. &				
Anne Marie B.	Camp	8,130		
	2A Burpee Rd. 2-10	4,350		
	54A* Burpee Rd. 2-10	3,790	16,270	265.20
Allen, Robt. B. & Janice X	1.75A* Hancock Rd. 8-47	20		
	6A Hancock Rd. 8-49	11,170	11,190	132,40
Allis, Prof. W.P.	House & Barn	105,630		
	97A Page Rd. 3-30	44,080		
	95A Page Rd. 3-31	49,980	199,690	3,254.95
Allison, Elliot S. & Kathleen E. X	House	5,390		
	.80A New Harrisville Rd. 16-32	9,030	14,420	185.05
Amory, Joan Latchis	1/4 Int. House & Barn	23,080		
	¼ Int. 1.3A Meryman Rd. 14-14	3,680	26,760	436.19
Amory, Joan Latchis	¼ Int. House	13,700		
	¼ Int. 1.5A Meryman Rd. 14-13	5,440		
	1/4 Int11A Marlboro Rd. 14-8,9	620	19,760	322.09
Anable, Anthony Jr.	House & Shed	34,130		
	3.05A Lake Rd. 10-21	7,320	41,450	675.64
Anable, Emily B.	House & Carport	36,980		
,	2A Main St. 17-1B	12,330	49,310	803.75
Anctil, Albert F. & Isabel	House & Garage	66,020		
	3.98A Boulder Dr. 21-30	21,600	87,620	1,428.21
Anderson, Calvin J.	House & Barn	11,980		
	2A Marlboro Rd. 5-36	6,530	18,510	301.71
Andrews, Leigh F. & Eugenie E.	3/16 Int. 220A* off Burpee Rd. 2-16	1,480	1,480	24.12
Ashton, David B. X	House & Garage	32,730		=00 =0
	15A Valley Rd. 4-52	17,180	49,910	763.53
Auchincloss, Justine E.	House-Barn-Shed-Camp	194,130	007.400	0.700.00
A Olaskas O. & Faras O.	55A Old Troy Rd. 2-2	32,990	227,120	3,702.06
Avery, Stephen G. & Frona S.	House & Barn	51,580	60 160	980.61
A Charles C & France S	.55A Main St. 16-2	8,580 59,020	60,160	960.01
Avery, Stephen G. & Frona S.	House, Restaurant, Barn & Shed 5.2A Marlboro Rd. 5-53	16,100	75 120	1,224.46
Babneau, Clarence & Doris	House, Garage & Sheds	31,260	73,120	1,224.40
babileau, Clarence & Dons	17A Bonds Corner Rd. 7-73	13,440		
	.23A Bonds Corner Rd. 7-73A, 7-74	800		
	.09A Bonds Corner Rd. 7-72A	990	46,490	757.79
Babneau, Jos. & Barbara	House	24,620	.5,400	, 51., 5
Dabiload, 000. a Dalbala	.6A Bonds Corner Rd. 8-29	4,470	29,090	474.17
Bailey, Arnold B. & Leslie	House	42,720	20,000	
, ,	6.2A High Ridge Rd. 4-53G	16,100	58,820	958.77
Bakewell, Thomas W. & Polly O.	5.05A Windmill Hill Rd. 3-68A	15,000	15,000	244.50
		,	, , , ,	

NAME	DESCRIPTION	VALU- ATION		AMOUNT OF TAXES
Ballou, Ellen B.	House & Shed	81,370		IAVES
Ballou, Ellell B.	4A Old Marlboro Rd. 5-69			
	45A* Old Mariboro Rd. 5-69	8,270		
	2.76A* Old Mariboro Rd. 5-68	4,950		
		300	00.000	4 500 00
Davidso Daiso M. V	12.1A* Old Marlboro Rd. 5-70	1,330	96,220	1,568.39
Barden, Brian M. X	House & Garage	34,130	44 000	040 77
B 8: M-2 U	1.5A Upper Jaffrey Rd. 7-3	6,960	41,090	619.77
Bardis, Marion H.	House & Shed	15,530		
	1.5A Bond's Corner Rd. 7-63	6,960	22,490	366.59
Barker, William A. & Susan K.	House & Garage	59,910		
	1.2A Lake Rd. 10-20	17,400		
	Bath House	520		
	.02A Lake Rd. 10-15	870		1,282.81
Barry, William & Elizabeth	.25A Valley Rd. 4-50	440	440	7.17
Bartlett, Francis E. & Gail L.	House	30,440		
	2.5A Lower Jaffrey Rd. 8-6	6,890	37,330	608.48
Bastedo, Philip & Helen	House	216,890		
	9A Snow Hill Rd. 6-21	14,650	231,540	3,774.10
Bauhan, Wm. L. & Elizabeth F. X	House, Apt-Barn & Shed	102,960		
	3.1A Old County Rd. 7-16A	7,170		
	10A* Old County Rd. 7-16A	750	110 880	1,757.34
Bean, Delcie	House, Barn & Shed	69,480	,	.,
20211, 201010	23A Pierce Road 7-9	24,070	93 550	1,524.87
Beaulieu, Thomas & Margaret	House	26,900	50,550	1,524.07
beautieu, momas a margaret	2A Chesham Rd. 5-8	6,530		
	Mobile Home	1,500	34,930	569.36
Beauregard, Chas. & Sons	Camp & Shed		34,930	509.50
beautegatu, Chas. & Sons	4A off Marlboro Rd. 5-33	7,080		
		7,250		
	Barn & Shed	940	40.050	004.00
B 101 544	.08A off Marlboro Rd. 5-34	780	16,050	261.62
Beauregard, Chas., Estate	3A Howe Reservoir 5-30	10,440		
Description 1 01	35A* Howe Reservoir 5-30	2,630	13,070	213.04
Beauregard, Wm. J. & Lorraine	Camp	8,320		
	.24A Stone Pond 20-11	10,220	18,540	312.20
Bedell, Kathrynne N.	20.79A Hancock Rd. 8-35	15,670	15,670	255.42
Beech Hill Hospital Inc.	Main Building	234,580		
	Johnson Hall	155,240		
	Halfway House	22,300		
	Hospital	306,660		
	Sewerage System			
	79.3A New Harrisville Rd. 6-40	191,780	910,560	14,842.13
Beech Hill Hospital Inc.	House	18,710		
	8A Hancock Rd. 8-32	11,600		
	Staff House & Barn	69,430		
	11.75A Hancock Rd. 8-33	15,490	115,230	1,878.25
Beispiel, Philip S. & Irma	1/2 Int. 74A Marlboro Rd. 5-39	17,650		
	1/2 Int. 25.8A Marlboro Rd. 5-41	4,650	22,300	363.49
Bemis, Casper C., Estate	25A Monument Rd. 7-26	19,000	19,000	309.70
Bemis, Eleanor B. &				
Norman D. Jr.	64A* Marlboro Rd. 5-2	2,560	2,560	41.73
Bendzinski, Joseph W.	Camp	10,180		
	.37A Stone Pond 20-33	6,640	16,820	274.17
Bensinger, James R. & Linda L.	House, Barn, Store & Shed	65,450		
	1.18A Main St. 17-8	11,730	77,180	1,270.61

NAME	DESCRIPTION	VALU- ATION	NET VALUE	AMOUNT OF TAXES
Berger, Franz	House & Pool	83,810		
	8.1A Peterboro Rd. 18-8	19,790	103,600	1,688.68
Bernier, Raymond	House	16,940		
	House Foundation	4,350		
Bertrand, Allan J. & X	53A Peterboro Rd. 8-12	23,710	45,000	733.50
Bertrand, Allan J. & X Douglas, Harris	House	71,330		
Douglas, Harris	.39A Main St. 16-14	7,190	78,520	1,229.88
Betz, Joseph A.	Mobile Home	730	70,020	1,220.00
,	8A Peterboro Rd. 4-24	9,350	10,080	164.30
Bickford, David R. & Gisela R.	House, Shed & Garage	53,360		
	1.6A Church St. 16-8	6,240	59,600	981.48
Biklen, Paul F. & Anne C. X	House, Office, Garage & Shed	77,080		
	2A Parsons Rd. 3-72	8,120		
	12.5A* Parsons Rd. 3-72	940		
Dilder Cleeker C & Develor D	½ int. 127A* Dooe Rd. 4-43	2,520	88,660	
Biklen, Stephen C. & Douglas P. Birch, David L. & Louisa L.	½ int. 127A* Dooe Rd. 4-43 Camp	2,520 6,210	2,520	41.08
Birch, David L. & Louisa L.	2A Old Marlboro Rd. 1-11	5,660		
	103A* Old Marlboro Rd. 1-11	11,330		
	65A* Old Marlboro Rd. 1-16A	7,150	30,350	494.71
Bivona, Charles J. Jr. & Linda C.	House	81,660	,	
	6.3A Learned Rd. 2-5A	10,320	91,980	1,499.27
Black, Arlene & Marjorie	House & Shed	15,520		
	1.03A Bond's Corner Rd. 7-67	5,830	21,350	266.51
Black, Roger & Marjorie	6A Bond's Corner Rd. 7-68	6,240	6,240	101.71
Black, Marjorie	Shed	910		
Disable and Maniania I & David N	.58A Bond's Corner Rd. 7-64	4,410	5,320	86.72
Blackford, Marjorie J. & David N.	House, Garage & Shed 2.26A Monument Rd. 19-6	15,270 9,540	24,810	404.40
Blackwell, Thomas L. & Linda	House & Barn	36,470	24,010	404.40
,	4.1A Hancock Rd. 8-36	9,450	45,920	748.50
Blagden, Martha Allen	House & Gar., 2 Barns, Shed	178,730	,	
	4A Marlboro Rd. 6-59A	30,160		
	32A* Marlboro Rd. 6-59A	2,820		
	1/2 Int. Boat House 13-1	1,030		
	½ Int40A Lakeshore 13-1	3,430	216,170	3,523.57
Blagden, Martha Allen	Bath House 13-2	90		
	.13A Lakeshore 13-2 ½ int. House & Barn 6-59	5,370 30,200		
	½ int. 7.8A Marlboro Rd. 6-59	9,430	45,090	734.97
Blanchette, Arthur & Edna	House	28,420	10,000	101.01
	2.07A Monument Rd. 19-1	12,380	40,800	675.04
Blanchette, Robert O. & Janet L. X	House	55,420		
	5A Lower Jaffrey Rd. 8-3D	8,700		
	2.8A Lower Jaffrey Rd. 8-3C	3,770	67,890	1,056.61
Bodwell, Betty Lou	Haves 9 Chad	00.000		
& Chalke, Ralph Norman	House & Shed 4A Valley Rd. 4-70	28,680		
	18A Valley Rd. 4-70A	6,530 3,090	38,300	624.29
Bolgen, Christian & Marianne	21A Lower Jaffrey Rd. 3-49	21,030	21,030	342.79
Boozer, William J. & Christine M.	House & Garage	74,440	,	
	2.33A Boulder Dr. 21-34	13,920	88,360	1,440.27

NAME	DESCRIPTION		VALU- ATION	NET VALUE	
					TAXES
Boutwell, Jeffrie & Charlotte X	Mobile Home		14,750		
	4.5A Goldmine Rd. 4-35		8,340	23,090	326.37
Boutwell, John & Marcia X	Mobile Home		9,860		
	1.38A Lower Jaffrey Rd. 8-3A		6,080	15,940	209.82
Bowden, Sylvia T.	.5A New Harrisville Rd. 16-29		5,410	5,410	88.18
Brame, J. Yancey	House & Barn Apartment		65,320	00.000	4 045 05
Durant land	8.2A Marlborough Rd. 5-50		15,370		1,315.25
Brassard, Irene	2A Peterboro Rd. 4-23		1,740	1,740	28.36
Brening, Mark C. & une C.	House & Barn		36,380	40.700	004.00
Britton Frances	.58A Church St. 16-5		4,410	40,790	664.88
Britton, Frances	House — Garage		113,290 11,020	104 210	2 026 25
Britton, Robert A. & Jane	2.2A Frothingham Rd. 15-21 Camp		6,020	124,310	2,026.25
Britton, Robert A. & Jane	.67A Stone Pond 20-47		8,920		
	.24A Stone Pond 20-22		2,130	17,070	278.24
Brockett, Peter C. & Rutheva B.	House & Sheds		61,680	17,070	2/0.24
Blockett, Feter C. & Huttleva B.	3.8A Peterboro Rd. 7-56		11,750	73 430	1,196.91
Brooks, Peter C. X	House & Barns		136,000	. 70,400	1,130.31
Blooks, Felei C. X	11A Old Marlboro Rd. 6-9		11,750		
	Bathhouse		3,070		
	.04A Lakeshore 10-7		2,320	153.140	2,446,18
Brown, Christopher N.	½ Int. House & Camp		18,470	100,110	2, 1.0, 10
Brown, Christophici IV.	1/2 Int. 25A Upper Jaffrey Rd. 6-	-26	11,240	29,710	484.27
Brown, Donald & Janice L. X	House & Garage		31,160	20,1.0	
	3.1A E. Harrisville Rd. 7-45		8,770	39,930	600.86
Brown, Gary & Jean M.	House & Shed		32,250		
	8.5A Lower Jaffrey Rd. 3-55		8,530	40,780	664.71
Brown, Robinson O. & Rowena R.	1/2 Int. House & Camp		18,470		
	1/2 Int. 25A Upper Jaffrey Rd. 6-	-26	11,240	29,710	484.27
Buck, Richard A. X	House		90,620		
	10.3A Old Harrisville Rd. 14-15		23,130		
	.10A Lake Shore 14-6		2,320	116,070	1,841.94
Bullard, Dexter M. & Louisa A.	House		80,490		
	9.6A Main St. 17-23		17,840	98,330	1,618.81
Bullock, John A. Jr. & Jean M.	House		60,900		
	3.3A Bond's Corner Rd. 8-33B		7,470	68,370	
Bunk, Ralph X	Mobile Home 7-73		7,760	7,760	76.49
Burnham, Curtis & Elaine	House — Incomplete		18,300		
	12A Windmill Hill Rd. 3-61B		12,620	30,920	504.00
Burnham, Elsie N.	House & Garage		43,240		
	11A Windmill Hill Rd. 3-52		11,750	FF F70	005.70
Donaham Elala N	8A Lower Jaffrey Rd. 4-11		580	55,570	905.79
Burnham, Elsie N.	Mobile Home 1,07A Windmill Hill Rd. 3-57		3,000		
			5,860		
	House 22.3A Lower Jaffrey Rd. 3-53		22,940 17,390	49,190	801.80
Burnham, Mary	House & Sheds		30,550	43,130	001.00
Sammann, mary	.67A Main Street 17-10		9,510	40,060	652.98
Burnham, Moira MacVeagh	House, Garage, Barn & Shed		157,400	40,000	002.00
- I Mond Maor ough	2A off Marlboro Rd. 5-55		6,530		
	37A* off Mariboro Rd. 5-55		3,560		
	30A* off Mariboro Rd. 5-54A		5,340		
	1.5A Marlboro Rd. 5-50B		120	172.950	2,819.09

NAME	DESCRIPTION	VALU- ATION	NET VALUE	AMOUNT OF TAXES
Burnham, Moira MacVeagh	Bunker Silo 5-51	13,150		
Barrinam, morra maov sagn	Cottage 5-51	39,360		
	Cow Barn 5-51	50,970		
	Silo 5-51	2,940		
	Calf Barn 5-51	22,970		
	Maintenance Shed 5-51	9,860	139.250	2,269.76
Burnham, Moira MacVeagh	8A Off Marlboro Rd. 5-51	9,860	,	_,
Donniam, mona mao roag.	72A* Off Marlboro Rd. 5-51	9,240		
	118A* Off Marlboro Rd. 6-66	4,720	23,820	388.27
Burnham, Paul & Edith X	House & Shed	20,450		
	55A Lower Jaffrey Rd. 3-54	30,840		
	10.7A Windmill Hill 3-61D	11,430	62,720	972.34
Burt, Charles L. & Phyllis S.	Store, Apt. & Garage	30,810		
,	.25A Main St. 16-36	5,800	36,610	596.74
Bushway, Francis E. & Helen	Shed	100		
	.53A Stone Pond 20-41	2,350	2,450	39.94
Buss, Kathryn A.	House	19,890		
	7A Goldmine Rd. 4-33	11,750	31,640	515.73
Cabot, T. Handasyd	1/2 Int. Caretaker's House	6,320		
	1/2 Int. 151A Snow Hill 6-18	45,990		
	1/2 Int. 6A Snow Hill 6-17	5,220		
	1/4 Int01 A Lake Shore 10-16	180	57,710	940.67
Cabot, T. Handasyd &				
Thea Brush	1.8A E. Harrisville Rd. 7-39A	5,220		
	1.6A E. Harrisville Rd. 7-40	2,760	7,980	130.07
Cabot, Thea Brush	House, Barn, & Shed	42,950		
	44A E. Harrisville Rd. 7-39	13,340		
	158A* E. Harrisville Rd. 7-39	11,850	68,140	1,110.68
Cameron, Richard & Jessie	4A Wight Pond 5-29	6,530	6,530	106.44
Cambre, Phyllis	.75A Monument Rd. 7-24	3,780	3,780	71.61
Campbell, Henry A. & Nancy E.	X House & Garage Incomplete	46,710		000.04
	1.8A Snow Hill Rd. 6-24A	9,280	55,990	862.64
Cardwell, Wm. A. & Edith	.5A Marlboro Rd. 5-26	1,450	1,450	23.64
Carleton, Peter F.	House & Sheds	125,760		
	Garage	11,770 58,940		
	106A Old Marlboro Rd. 6-5 Bathhouse	2,570		
	.03A Lakeshore 15-6	4,060	203 100	3,310.53
Carll, Lawrence T. & Barbara B.	House	49,240	200,100	0,010.00
Carii, Lawrence T. & Barbara B.	59A Hancock Rd. 8-32A	36,830	86.070	1,402.94
Carr, Myrtle	House, Barn, Shed & Cabin	27,490	00,070	,,,,,,,,,,,,,,,,,,,,,,,,,,,,,,,,,,,,,,,
oan, wyrtie	2A Peterboro Rd. 8-25	8,120	35,610	498.94
Carr, Rosamond W.	2A Old Marlboro Rd. 1-13	4,570	4,570	74.49
Carroll, John J. & Roger K.	House	21,790	, and the second	
	3.75A Peterboro Rd. 8-19	7,800	29,590	482.32
Carroll, Robert F. & Caryl A.	House & Shed	20,310		
	.5A Marlboro Rd. 5-42	4,120	24,430	398.21
Carter, Fred D.				
& Marijke Deboer	House	51,910		
	2.7A Charcoal Rd. 5-56B	8,050	59,960	977.34
Catlin, Loring	House & Garage	108,900		
	10A Lake Rd. 13-7A	32,840	141,740	2,310.36

NAME	DESCRIPTION	VALU- ATION	NET VALUE	AMOUNT OF TAXES
Cayford, James P. & Nancy G.	House & Garage	33,480		
	2.67A Boulder Dr. 21-38	15,500		
	3.39A Boulder Dr. 21-40	16,020	65,000	1,059.50
Chamberlain, Herbert R. & Shirley	House	20,420		
•	1.38A Bond's Corner Rd. 8-28A	6,080	26,500	431.95
Chapin, Lilian A.	House & Garage	69,590		
	15A Old Troy Rd. 6-2	10,880	80,470	1,311.66
Christian, Gerald F. & Cheryl A.	House & Barn	34,660		
	2A Upper Valley Rd. 4-78C	4,570	39,230	639.45
Christopherson, Dale	Camp	9,990		
	.39A Stone Pond 20-32	6,740	16,730	272.70
Ciochetto, Dante Peter				
& Ball, Joseph H.	10A off Upper Valley Rd. 4-78D	9,430	9,430	153.71
Clark, Grenville Jr.				
& Louisa C.Spencer	House & Sheds	152,760		
	House	39,610	•	
	Caretaker's House	24,420		
	93A Lake Rd. 6-12	62,790		
0. 1. 0	205A* Lake Rd. 6-12	19,520	299,100	4,875.33
Clark, Grenville Jr.	Davis Etra Marila	05.000		
& Louisa C. Spencer	House — Five Maples	25,260		
	36.5A Old Marlboro Rd. 9-1	40,490		
	5.3A Lakeshore 9-2	35,740		
	.75A Lakeshore 9-3 7.8A Old Marlboro Rd. 6-10A	9,470 7,250	110 010	1,926.82
Clark, Mary Brush Estate	7.8A Old Malibolo Nd. 6-10A	7,250	110,210	1,920.02
c/o Hill & Barlow	House, Studio & Shed	30,700		
C/OTHIT & BAITOW	Cottage	13,890		
	3.2A Pierce Rd. 7-11	11,600	56,190	915.90
Clark, Mary Brush Estate	0.271710.00110.1717	11,000	00,100	0.0.00
c/o Hill & Barlow	18.5A Off Monument Rd. 7-20	10,340		
	Bathhouse	1,700		
	.27A Lake Rd. 10-2	7,540		
	.03A Lake Shore 15-4	4,060		
	Bathhouse 15-4	4,120	27,760	452.49
Clark, Ruth E.	1/2 int. 5A* Monument Rd. 7-27	30		
	1/2 int. 4A Cobb Meadow Rd. 7-32	1,740	1,770	28.85
Clark, Timothy R. & Mary L.	House	64,220		
	8.4A Upper Jaffrey Rd. 3-10B	17,400		
	Solar Exemption	-4,080	81,620	1,263.91
Close, Elmer H.	Camp	2,180		
	2A Upper Jaffrey Rd. 3-3A	7,540		
Close E Harry	22A* Upper Jaffrey Rd. 3-3A	1,650	11,370	185.33
Close, E. Harry & Bourne, Luette C.	7/30 Int. House & Shed	29,290		
a Bourne, Lucite C.	7/30 Int. House & Sned 7/30 Int. 5A Upper Jaffrey Rd. 2-4	29,290		
	7/30 Int. 239A* Upper	2,170		
	Jaffrey Rd. 2-4	2,810	34,270	558.60
Close, E. Harry	outoy ild. = 4	_,010	04,270	000.00
& Bourne, Luette C.	7/30 Int. House & Shed 3-4	5,440		
	7/30 Int. 2A Upper Jaffrey Rd. 3-4	1,890		
	7/30 Int. 8A* Upper Jaffrey 3-3	140		
	7/30 Int. 24A* Upper Jaffrey 3-4	420	7,890	128.61

Clukay, Harold & Isabel X	NAME	DESCRIPTION	VALU- ATION	NET VALUE	AMOUNT OF TAXES
A.2A Hancock Rd. 8-50A 8.120 52.270 802.00	Cluber Harold & Jappal V	House & Garage	44 150		
Coche, Phillip & Ethel	Clukay, Harold & Isabel A			52 270	802.00
S.04A Windmill Hill Rd. 3-68B 9,660 20,660 346,76	Coache Philip & Ethel			32,210	002.00
Cochrane, Douglas G. Jr. X & Eleanor House 3.15A Boulder Dr. 21-9 15,050 5	Coache, I himp & Lines			20,660	346.76
& Eleanor House 82,650 97,700 1,452.51 Colbert, Edward M. & Dorothy T. 1,508 97,700 1,452.51 Conley, Helen B. X House 30,070 30,070 .8A Gowing Lane 7-59 3,230 33,300 492.79 Contocook Valley School District Dublin Consolidated School 0 - - - Cook, Charles T. & Aline S. 4 Main St. 16-45 0 - - - - Cook, Charles T. & Aline S. 4 Main St. 16-45 0 - - - - Cook, Charles T. & Aline S. 64A* Old Troy Rd. 1-5 21,970 31,240 509.21 Corla, Gary M. & Karen A. 1.64 Stone Pond 20-36 3,260 3,260 53.14 Cota, Gary M. & Karen A. 1.68 Stone Pond 20-36 3,260 3,260 53.14 Cotutu, Albert A. & Aline B. 1.68 Tone Pond 20-36 3,260 3,260 51,000 831.30 Cotutu, Albert A. & Aline B. 1.84 Goldmine Rd. 4-40 10 1,270 36.31 14,270 2,335.30 <	Cochrane Douglas G. Jr. X	0.04/1 VIII.a. 11 11 11 11 11 11 11 11 11 11 11 11 11	0,000	20,000	040.70
Second color Seco	_	House	82,650		
Colbert, Edward M. & Dorothy T. 5.8 A Old Marlboro Rd. 5-71A 13,730 71,880 1,183.36 1,000	G. 2.104.110.1			97,700	1.452.51
S.8A Old Marlboro Rd. 5-71A	Colbert, Edward M. & Dorothy T.			,	,,,,,,,,,,,,,,,,,,,,,,,,,,,,,,,,,,,,,,,
Conley, Helen B. X	,	5.8A Old Marlboro Rd. 5-71A		71,880	1,183.36
Contoocook Valley School District Cook, Charles T. & Aline S.	Conley, Helen B. X	House			
Contoocook Valley School District Cook, Charles T. & Aline S.		.8A Gowing Lane 7-59	3,230	33,300	492.79
Cook, Charles T. & Aline S. House, Shed & Garage (1.3 of 10 Harrisville Rd. 6-48 (1.470 of 1.470 o	Contoocook Valley School District		0		
1.3A off Old Harrisville Rd. 6-48		2A Main St. 16-45	0	_	
Cooley, Arthur P. & Nancy M. Shore, Ferdinand J. & Paulina B. Cormack, Robert H. 122 Main St. 7-18 59,620 24A Parsons Rd. 7-4 16,460 76,080 1,240.10 24A Parsons Rd. 7-4 16,460 76,080 1,240.10 39,700 8.54A Goldmine Rd. 4-40 11,270 34* Goldmine Rd. 4-40 30 51,000 831.30 51,000 831.30 Stable & Arena 126,700 2.8A Goldmine Rd. 4-38A 30 13A* of Goldmine Rd. 4-38A 30 13A* of Goldmine Rd. 4-37 590 143,270 2,335.30 2,85A Boulder Dr. 21-8 14,830 70,510 1,149.31 7,25A Lake Rd. 10-23A 17,230 80,730 1,315.90 15,4A Lake Rd. 10-23A 17,230 80,730 1,315.90 15,4A Lake Rd. 10-24 36,000 15,4A Lake Rd. 10-24 36,000 15,4A Lake Shore 10-10 1,310 2,75A Lake Shore 10-10 1,310 3,45A Goldmine Rd. 4-78E 2,980 2,2980 2,711.67 3,45 Goldmine Rd. 4-78E 2,980 2,2980 374.57 3,45 Goldmine Rd. 4-78E 2,980 2,791.67 3,45 Goldmine Rd. 4-78E 2,980 2,980 3,74.57 3,45 Goldmine Rd. 4-78E 2,980 2,980 3,45 Goldmine Rd. 4-78E 3,45	Cook, Charles T. & Aline S.	House, Shed & Garage	23,770		
Shore, Ferdinand J. & Paulina B. 64A* Old Troy Rd. 1-5 21,970 21,970 368.11 Cormack, Robert H. 122 Main St. 7-18 59,620 24A Parsons Rd. 7-4 16,460 76,080 1,240.10 Cota, Gary M. & Karen A. 16A Stone Pond 20-36 3,260 3,260 53.14 Coutu, Albert A. & Aline B. House, 2 Sheds & Pool 39,700 8.54A Goldmine Rd. 4-40 30 51,000 831.30 Stable & Arena 126,700 2.8A Goldmine Rd. 4-38A 30 143,270 2,335.30 Coutu, Albert A. & Aline B. 2.8A Goldmine Rd. 4-38A 30 143,270 2,335.30 Crafts, William M. & Judith W. House 2.85A Boulder Dr. 21-8 14,830 70,510 1,149.31 Crocker, Augustus T. & Julie S. House 39,790 4.9A Lake Rd. 10-23A 17,230 80,730 1,315.90 Crocker, Lyneham, Trustees Kendall F. Mills, Esq. House 103,600 22,400 .75A Lake Shore 10-12 2,75A Lake Shore 10-11 14,200 .75A Lake Shore 10-11 14,200 .75A Lake Shore 10-11 14,200 .75A Lake Shore 10-10 1,310 4.5A Off Lake Rd. 10-22 10,700 166,360 2,711.67 Cross, Henry B., Jr. 45A Valley Rd. 4-78E 22,980 22,980 22,980 374.57 Crossley, Edmund & Nellie A. X House & Barn 4.2A Main St. 17-12 17,840 36,500 594.95 Croteau, Mertie Camp & Sheds 3,740 1,204 39,540 594.56 Crowell, Richard F. & Anita House, Garage & Shed 37,740 1,204 30,500 459.66 Crowell, Richard F. & Anita House, Garage & Shed 37,740 1,204 30,500 459.66 Cuddihee, James & Elsa X House, Garage & Shed 37,740 1,204 30,500 459.66 Cuddihee, James & Elsa X House, Garage & Shed 37,740 1,204 30,500 459.66 Cuddihee, James & Elsa X House, Garage & Shed 37,740 1,204 30,500 459.66 Cuddihee, James & Elsa X House, Garage & Shed 37,740 1,204 30,500 459.66 Cuddihee, James & Elsa X House, Garage & Shed 37,740 37.21 37.22		1.3A off Old Harrisville Rd. 6-48	7,470	31,240	509.21
Cormack, Robert H. 122 Main St. 7-18 59,620 Cota, Gary M. & Karen A. 16,480 76,080 1,240.10 Cota, Gary M. & Karen A. 1,16A Stone Pond 20-36 3,260 3,260 53.14 Coutu, Albert A. & Aline B. House, 2 Sheds & Pool 39,700 85.14 Stable & Arena 126,700 30 51,000 831.30 Coutu, Albert A. & Aline B. Stable & Arena 126,700 2.86 Goldmine Rd. 4-38A 15,950 30 51,000 831.30 Crofts, William M. & Judith W. House 55,680 2.85A Boulder Dr. 21-8 14,830 70,510 1,149.31 Crocker, Augustus T. & Julie S. House 39,790 4.9A Lake Rd. 10-30 22,400 22,400 22,400 22,400 22,400 39,790 4.9A Lake Rd. 10-23A 17,230 80,730 1,315.90 20 15,44 Lake Rd. 10-23A 17,230 80,730 1,315.90 20 1,310 22,400 2,2400 2,2400 2,2400 2,2400 2,2400 2,2400 2,2400 2,2400 2,2400 2,2400 <td< td=""><td>Cooley, Arthur P. & Nancy M.</td><td></td><td></td><td></td><td></td></td<>	Cooley, Arthur P. & Nancy M.				
Cota, Gary M. & Karen A. 16A Stone Pond 20-36 3,260 3,260 53.14	Shore, Ferdinand J. & Paulina B.	64A* Old Troy Rd. 1-5	21,970	21,970	368.11
Cota, Gary M. & Karen A. .16A Stone Pond 20-36 3,260 3,260 53.14 Coutu, Albert A. & Aline B. House, 2 Sheds & Pool 39,700 39,700 831.30 Coutu, Albert A. & Aline B. Stable & Arena 126,700 20,700 831.30 Coutu, Albert A. & Aline B. Stable & Arena 126,700 2,854 Goldmine Rd. 4-38A 30 3A* Goldmine Rd. 4-38A 30 13A* off Goldmine Rd. 4-37 590 143,270 2,335.30 Crafts, William M. & Judith W. House 55,680 2,85A Boulder Dr. 21-8 14,830 70,510 1,149.31 Crocker, Augustus T. & Julie S. House 39,790 4,9A Lake Rd. 10-30 22,400 2,024 Do. 2,75A Lake Rd. 10-23 80,730 1,315.90 Crocker, Lyneham, Trustees Kendall F. Mills, Esq. House 103,600 15.4A Lake Rd. 10-24 36,000 2,75A Lake Rd. 10-24 36,000 2,75A Lake Shore 10-11 14,200 7.5A Lake Shore 10-11 14,200 7.5A Lake Shore 10-11 14,200 7.5A Lake Rd. 10-22 10,700 166,360 2,711.67 2,75A Lake Rd. 10-22 10,700	Cormack, Robert H.	122 Main St. 7-18	59,620		
Coutu, Albert A. & Aline B.		24A Parsons Rd. 7-4	16,460		1,240.10
S.54A Goldmine Rd. 4-40 11,270 30 51,000 831.30	Cota, Gary M. & Karen A.	.16A Stone Pond 20-36	3,260	3,260	53.14
Coutu, Albert A. & Aline B. Stable & Arena 126,700 151,000 831.30 2.8A Goldmine Rd. 4-38A 15,950 3A* Goldmine Rd. 4-38A 30 13A* off Goldmine Rd. 4-38A 30 143,270 2,335.30 Crafts, William M. & Judith W. House 55,680 2.85A Boulder Dr. 21-8 14,830 70,510 1,149.31 Crocker, Augustus T. & Julie S. House 39,790 2.25A Lake Rd. 10-30 22,400 2.75A Lake Rd. 10-23A 17,230 80,730 1,315.90 Crocker, Lyneham, Trustees Kendall F. Mills, Esq. House 103,600 15.4A Lake Rd. 10-23A 17,230 80,730 1,315.90 Crocker, Lyneham, Trustees Kendall F. Mills, Esq. House 103,600 15.4A Lake Rd. 10-24 36,000 15.4A Lake Rd. 10-24 36,000 15.4A Lake Shore 10-11 14,200 15.4A Lake Shore 10-10 1,310 15.4D 15	Coutu, Albert A. & Aline B.	House, 2 Sheds & Pool	39,700		
Coutu, Albert A. & Aline B. Stable & Arena 2.8A Goldmine Rd. 4-38A 30 3A* Goldmine Rd. 4-38A 30 13A* off Goldmine Rd. 4-38A 55,680 143,270 2,335.30 Crafts, William M. & Judith W. House 55,680 2.85A Boulder Dr. 21-8 14,830 70,510 1,149.31 14,830 70,510 1,149.31 Crocker, Augustus T. & Julie S. House 39,790 4.9A Lake Rd. 10-30 22,400 22,400 20.2A Lake Shore 10-12 1,310 20.75A Lake Rd. 10-23A 17,230 80,730 1,315.90 202A Lake Shore 10-12 1,310 20.75A Lake Rd. 10-23A 17,230 80,730 1,315.90 Crocker, Lyneham, Trustees House 103,600 15.4A Lake Rd. 10-24 36,000 75A Lake Shore 10-11 14,200 Shed 550 0.05A Lake Shore 10-11 14,200 Shed 550 0.05A Lake Shore 10-10 1,310 4.5A Off Lake Rd. 10-22 10,700 166,360 2,711.67 Cross, Henry B., Jr. 45A Valley Rd. 4-78E 22,980 22,980 374.57 Cross, Margaret House & Barn 4.2A Main St. 17-12 17,840 36,500 594.95 Crossley, Edmund & Nellie A. X House, Barn & Sheds 20,920 2A Parsons Rd. 3-74 6,380 139A* Parsons Rd. 3-74 6,380 11,020 63A Stone Pond 20-10 17,180 28,200 459.66 Crowell, Richard F. & Anita House, Garage & Shed 37,740 1.2A Hancock Rd. 8-31 5,950 43,690 712.15 Cuddihee, James & Elsa X House, Garage & Shed 37,740 1.2A Hancock Rd. 8-31 5,950 43,690 712.15			11,270		
2.8A Goldmine Rd. 4-38A 15,950 3A* Goldmine Rd. 4-38A 30 13A* off Goldmine Rd. 4-38A 30 13A* off Goldmine Rd. 4-37 590 143,270 2,335.30 2.85A Boulder Dr. 21-8 14,830 70,510 1,149.31 70,510 1,149.31 70,510 1,149.31 70,510 1,149.31 70,510 1,149.31 70,510 1,149.31 70,510 1,149.31 70,510 1,149.31 70,510 1,149.31 70,510 1,149.31 70,510 1,149.31 70,510 1,149.31 70,510 1,149.31 70,510 1,149.31 70,510 1,310 70,510 1,310 70,510 1,310 70,510 1,310 70,510 1,315.90 70,510 1,315.90 70,510 1,310 70,5				51,000	831.30
SA* Goldmine Rd. 4-38A 30 13A* off Goldmine Rd. 4-37 590 143,270 2,335.30 13A* off Goldmine Rd. 4-37 590 143,270 2,335.30 143,270 2,335.30 143,270 2,335.30 143,270 2,335.30 143,270 2,335.30 143,270 2,335.30 143,270 2,335.30 143,270 2,335.30 143,270 2,335.30 143,270 2,335.30 143,270 2,335.30 143,270 1,49.31 148,30	Coutu, Albert A. & Aline B.				
Crafts, William M. & Judith W. House 55,680					
Crafts, William M. & Judith W. 2.85A Boulder Dr. 21-8 2.85A Boulder Dr. 21-8 39,790 4.9A Lake Rd. 10-30 0.2A Lake Shore 10-12 2.75A Lake Rd. 10-23A 2.75A Lake Rd. 10-23A 2.75A Lake Rd. 10-23A 2.75A Lake Rd. 10-24 7.75A Lake Shore 10-11 14,200 15.4A Lake Rd. 10-24 7.5A Lake Shore 10-11 14,200 15.4A Lake Rd. 10-24 1.75A Lake Shore 10-11 14,200 15.4A Lake Rd. 10-22 10,700 166,360 2,711.67 2.75A Lake Shore 10-10 1,310 4.5A Off Lake Rd. 10-22 10,700 166,360 2,711.67 2.75A Lake Shore 10-10 2.75A Lake Shore 10-10 3.75A Lake Shore 10-10 4.5A Off Lake Rd. 10-22 10,700 166,360 2,711.67 2.75A Lake Shore 10-10 2.75A Lake Shore 10-10 3.75A Lake Shore 10-10 4.5A Off Lake Rd. 10-22 10,700 166,360 2,711.67 2.980 2.980 2.980 374.57 2.980 2.980 2.980 374.57 2.980 2.980 2.980 374.57 2.980 2.980 2.980 2.980 374.57 2.98					
Crocker, Augustus T. & Julie S. House 39,790 4.9A Lake Rd. 10-30 22,400 .02A Lake Shore 10-12 1,310 2.75A Lake Rd. 10-23A 17,230 80,730 1,315.90 Crocker, Lyneham, Trustees Kendall F. Mills, Esq. House 103,600 15.4A Lake Rd. 10-24 36,000 .75A Lake Shore 10-11 14,200 Shed 550 .05A Lake Shore 10-10 1,310 4.5A Off Lake Rd. 10-22 10,700 166,360 2,711.67 Cross, Henry B., Jr. 45A Valley Rd. 4-78E 22,980 22,980 374.57 Cross, Margaret House & Barn 18,660 4.2A Main St. 17-12 17,840 36,500 594.95 Crossley, Edmund & Nellie A. X House, Barn & Sheds 20,920 2A Parsons Rd. 3-74 6,380 139A* Parsons Rd. 3-74 6,380 Croteau, Mertie Camp & Shed 11,020 .63A Stone Pond 20-10 17,180 28,200 459.66 Crowell, Richard F. & Anita House, Garage & Shed 37,740 1.2A Hancock Rd. 8-31 5,950 43,690 712.15 Cuddihee, James & Elsa X House, Garage & Barn 53,930				143,270	2,335.30
Crocker, Augustus T. & Julie S. House	Crafts, William M. & Judith W.				
4.9A Lake Rd. 10-30 .02A Lake Shore 10-12 2.75A Lake Rd. 10-23A Crocker, Lyneham, Trustees Kendall F. Mills, Esq. House 103,600 .75A Lake Rd. 10-24 .75A Lake Rd. 10-24 .75A Lake Shore 10-11 Shed .75A Lake Shore 10-10 1,310 4.5A Off Lake Rd. 10-22 10,700 166,360 2,711.67 Cross, Henry B., Jr. 45A Valley Rd. 4-78E 22,980 22,980 374.57 Cross, Margaret House & Barn House & Barn 18,660 4.2A Main St. 17-12 17,840 36,500 594.95 Crossley, Edmund & Nellie A. X House, Barn & Sheds 20,920 2A Parsons Rd. 3-74 139A* Parsons Rd. 3-74 139A* Parsons Rd. 3-74 11,020 Crowell, Richard F. & Anita House, Garage & Shed 1,2A Hancock Rd. 8-31 1,5950 43,690 712.15 Cuddihee, James & Elsa X House, Garage & Barn 53,930				70,510	1,149.31
.02A Lake Shore 10-12	Crocker, Augustus T. & Julie S.				
Crocker, Lyneham, Trustees House 103,600 15.4A Lake Rd. 10-24 36,000 15.4A Lake Rd. 10-24 36,000 15.4A Lake Shore 10-11 14,200 14,200 15.4A Lake Shore 10-10 1,310 1					
Crocker, Lyneham, Trustees Kendall F. Mills, Esq. House 103,600 15.4A Lake Rd. 10-24 36,000 .75A Lake Shore 10-11 14,200 Shed 550 .05A Lake Shore 10-10 1,310 4.5A Off Lake Rd. 10-22 10,700 166,360 2,711.67 Cross, Henry B., Jr. 45A Valley Rd. 4-78E 22,980 22,980 374.57 Cross, Margaret House & Barn 18,660 4.2A Main St. 17-12 17,840 36,500 594.95 Crossley, Edmund & Nellie A. X House, Barn & Sheds 20,920 2920 24 22,980 2920 2920 24 28,200 594.50				00.700	4 045 00
Kendall F. Mills, Esq. House 103,600 15.4A Lake Rd. 10-24 36,000 .75A Lake Shore 10-11 14,200 Shed 550 .05A Lake Shore 10-10 1,310 4.5A Off Lake Rd. 10-22 10,700 166,360 2,711.67 Cross, Henry B., Jr. 45A Valley Rd. 4-78E 22,980 22,980 374.57 Cross, Margaret House & Barn 18,660 4.2A Main St. 17-12 17,840 36,500 594.95 Crossley, Edmund & Nellie A. X House, Barn & Sheds 20,920 2920 24 24 24 25 25 26 25 26 27 27 27 26 26 26 26 26 26 26 26 26 26 26 26 26 26 26 26 26	0	2.75A Lake Hd. 10-23A	17,230	80,730	1,315.90
15.4A Lake Rd. 10-24 36,000 .75A Lake Shore 10-11 14,200 Shed 550 .05A Lake Shore 10-10 1,310 4.5A Off Lake Rd. 10-22 10,700 166,360 2,711.67 Cross, Henry B., Jr. 45A Valley Rd. 4-78E 22,980 22,980 374.57 Cross, Margaret House & Barn 18,660 4.2A Main St. 17-12 17,840 36,500 594.95 Crossley, Edmund & Nellie A. X House, Barn & Sheds 20,920 2A Parsons Rd. 3-74 6,380 139A* Parsons Rd. 3-74 6,380 139A* Parsons Rd. 3-74 12,240 39,540 594.50 Croteau, Mertie Camp & Shed 11,020 .63A Stone Pond 20-10 17,180 28,200 459.66 Crowell, Richard F. & Anita House, Garage & Shed 37,740 1.2A Hancock Rd. 8-31 5,950 43,690 712.15 Cuddihee, James & Elsa X House, Garage & Barn 53,930		11	400.000		
.75A Lake Shore 10-11 14,200 Shed 550 .05A Lake Shore 10-10 1,310 4.5A Off Lake Rd. 10-22 10,700 166,360 2,711.67 Cross, Henry B., Jr. 45A Valley Rd. 4-78E 22,980 22,980 374.57 Cross, Margaret House & Barn 18,660 4.2A Main St. 17-12 17,840 36,500 594.95 Crossley, Edmund & Nellie A. X House, Barn & Sheds 20,920 2A Parsons Rd. 3-74 6,380 139A* Parsons Rd. 3-74 6,380 Croteau, Mertie Camp & Shed 11,020 63A Stone Pond 20-10 17,180 28,200 459.66 Crowell, Richard F. & Anita House, Garage & Shed 37,740 1.2A Hancock Rd. 8-31 5,950 43,690 712.15 Cuddihee, James & Elsa X House, Garage & Barn 53,930	Kendali F. Milis, Esq.				
Shed 1,310			•		
.05A Lake Shore 10-10 1,310 4.5A Off Lake Rd. 10-22 10,700 166,360 2,711.67 Cross, Henry B., Jr. 45A Valley Rd. 4-78E 22,980 22,980 374.57 Cross, Margaret House & Barn 18,660 4.2A Main St. 17-12 17,840 36,500 594.95 Crossley, Edmund & Nellie A. X House, Barn & Sheds 20,920 2A Parsons Rd. 3-74 6,380 139A* Parsons Rd. 3-74 12,240 39,540 594.50 Croteau, Mertie Camp & Shed 11,020 63A Stone Pond 20-10 17,180 28,200 459.66 Crowell, Richard F. & Anita House, Garage & Shed 37,740 1.2A Hancock Rd. 8-31 5,950 43,690 712.15 Cuddihee, James & Elsa X House, Garage & Barn 53,930					
Cross, Henry B., Jr. 4.5A Off Lake Rd. 10-22 10,700 166,360 2,711.67 Cross, Henry B., Jr. 45A Valley Rd. 4-78E 22,980 22,980 374.57 Cross, Margaret House & Barn 18,660 36,500 594.95 Crossley, Edmund & Nellie A. X House, Barn & Sheds 20,920 22 2A Parsons Rd. 3-74 6,380 39,540 594.50 Croteau, Mertie Camp & Shed 11,020 .63A Stone Pond 20-10 17,180 28,200 459.66 Crowell, Richard F. & Anita House, Garage & Shed 37,740 37,740 37,690 712.15 Cuddihee, James & Elsa X House, Garage & Barn 53,930 43,690 712.15					
Cross, Henry B., Jr. 45A Valley Rd. 4-78E 22,980 22,980 374.57 Cross, Margaret House & Barn 18,660 36,500 594.95 Crossley, Edmund & Nellie A. X House, Barn & Sheds 20,920 2A Parsons Rd. 3-74 6,380 139A* Parsons Rd. 3-74 12,240 39,540 594.50 Croteau, Mertie Camp & Shed 11,020 11,020 28,200 459.66 Crowell, Richard F. & Anita House, Garage & Shed 37,740 37,740 1,2A Hancock Rd. 8-31 5,950 43,690 712.15 Cuddihee, James & Elsa X House, Garage & Barn 53,930 53,930 53,930				166 360	2 711 67
Cross, Margaret House & Barn 4.2A Main St. 17-12 17,840 36,500 594.95 Crossley, Edmund & Nellie A. Zharsons Rd. 3-74 2A Parsons Rd. 3-74 6,380 139A* Parsons Rd. 3-74 12,240 39,540 594.50 20,920 20 20 20 20 20 20 20 20 20 20 20 20 2	Cross Henry B Jr		· ·		
4.2A Main St. 17-12 17,840 36,500 594.95 Crossley, Edmund & Nellie A. X House, Barn & Sheds 20,920 2A Parsons Rd. 3-74 6,380 139A* Parsons Rd. 3-74 12,240 39,540 594.50 Croteau, Mertie Camp & Shed 11,020 .63A Stone Pond 20-10 17,180 28,200 459.66 Crowell, Richard F. & Anita House, Garage & Shed 37,740 1.2A Hancock Rd. 8-31 5,950 43,690 712.15 Cuddihee, James & Elsa X House, Garage & Barn 53,930				,	0
Crossley, Edmund & Nellie A. X House, Barn & Sheds 20,920 2A Parsons Rd. 3-74 6,380 139A* Parsons Rd. 3-74 12,240 39,540 594.50 Croteau, Mertie Camp & Shed 11,020 63A Stone Pond 20-10 17,180 28,200 459.66 Crowell, Richard F. & Anita 12A Hancock Rd. 8-31 5,950 43,690 712.15 Cuddihee, James & Elsa X House, Garage & Barn 53,930	oroso, margarot			36,500	594.95
2A Parsons Rd. 3-74 6,380 139A* Parsons Rd. 3-74 12,240 39,540 594.50 Croteau, Mertie Camp & Shed 11,020 .63A Stone Pond 20-10 17,180 28,200 459.66 Crowell, Richard F. & Anita House, Garage & Shed 37,740 1.2A Hancock Rd. 8-31 5,950 43,690 712.15 Cuddihee, James & Elsa X House, Garage & Barn 53,930	Crosslev, Edmund & Nellie A. X			,	
139A* Parsons Rd. 3-74 12,240 39,540 594.50	,,				
Croteau, Mertie Camp & Shed 11,020 .63A Stone Pond 20-10 17,180 28,200 459.66 Crowell, Richard F. & Anita House, Garage & Shed 37,740 1.2A Hancock Rd. 8-31 5,950 43,690 712.15 Cuddihee, James & Elsa X House, Garage & Barn 53,930				39,540	594.50
.63A Stone Pond 20-10 17,180 28,200 459.66 Crowell, Richard F. & Anita House, Garage & Shed 37,740 1.2A Hancock Rd. 8-31 5,950 43,690 712.15 Cuddihee, James & Elsa X House, Garage & Barn 53,930	Croteau, Mertie	Camp & Shed	11,020		
1.2A Hancock Rd. 8-31 5,950 43,690 712.15 Cuddihee, James & Elsa X House, Garage & Barn 53,930		.63A Stone Pond 20-10	17,180	28,200	459.66
1.2A Hancock Rd. 8-31 5,950 43,690 712.15 Cuddihee, James & Elsa X House, Garage & Barn 53,930	Crowell, Richard F. & Anita	House, Garage & Shed	37,740		
				43,690	712.15
1.16A Main St. 16-43 11,720 65,650 1,020.10	Cuddihee, James & Elsa X				
		1.16A Main St. 16-43	11,720	65,650	1,020.10

NAME	DESCRIPTION	VALU- ATION	NET VALUE	AMOUNT OF TAXES
Cuddihee, Richard W.				
& Margaret M.	House — Incomplete	69,510		
	3.12A Boulder Dr. 21-13	11,320		
	House — Incomplete	13,380		
	2.97A Boulder Dr. 21-41	15,720	109,930	1,791.86
Curran, Arthur R.	House & Garage	50,610		
	2.06A Main St. 16-40	12,110	62,720	1,022.34
Curran, Maurice J. III	House & Garage	59,710		
	22A Windmill Hill Rd. 3-67	20,450	80,160	1,319.68
Cybatina Fund				
S.C. Brown	117A* Old Troy Rd. 1-3	4,680	4,680	76.28
Czuy, Ted J. & Jeanne S.	Camp & Shed	5,470		
	.54A Stone Pond 20-7	15,880	21,350	348.01
Dailey, Ralph E. & Ruth H.	House	43,670		
	13.3A Upper Jaffrey Rd. 3-9	15,570	59,240	965.61
Daniels, Clarence W. Jr.,				
& Jane G.	8A* Monument Rd. 7-26A	80		
	25A Off Monument Rd. 7-30	7,660	7,740	126.16
Dark Pond, Inc.	139A* Marlboro Rd. 6-61	10,430	10,430	170.01
Darobsum, Inc.	Flowage Rights 1-3	700	700	11.41
Davis, Norman R.	House, Garage & Shed	84,010		
	Shop	27,120		
	11A Bonds Cor. Rd. 8-33A	13,340		
	250A Hancock Rd.	127,460	251,930	4,106.46
Davis, Norman	2.36A Boulder Dr. 21-1	5,340		
	15.1A Boulder Dr. 21-48	9,640	14,980	244.17
DeLill, J. Oliver & Florence X	Mobile Home	3,660		
	Garage	5,160		
B	4.2A Lower Jaffrey Rd. 8-3B	8,120	16,940	226.12
Delnero, Richard A. & Eileen R.	House Barn & Shed	26,160		
	Cottage	9,630		
	4A Monument Rd. 7-23	13,590		
	65A* Monument Rd. 7-23	2,080	E4 E00	040.40
Danie Edward I Is 8 Const.	12A* Cobb Meadow Rd. 7-31	100	51,560	840.43
Dennis, Edward J. Jr. & Suzan J.	House Incomplete	23,920	44 220	673.52
Dowitt Thomas E. I.	18.1A Upper Jaffrey Rd. 3-14A	17,400	41,320	6/3.52
Dewitt, Thomas E. J. & Ward, Dr. Marget E.	House	50,660		
a Ward, Dr. Marget E.	5A Windmill Hill Rd. 3-61A	10,300	60,960	993.65
Diffenderfer, Donovan E.	SA Willallilli Hill Rd. 3-61A	10,300	00,900	993.03
& Reva S.	House & Shed	96,380		
a rieva 5.	30.2A Page Rd. 3-29	19,690	116 070	1,891.94
Dionne, Adjutor & Rita	House, Garage, Shed	28,570	110,070	1,051.54
Dioline, Adjutor & Mita	2.5A Goldmine Rd. 4-41	6,890	35,460	578.00
Dodge, Elizabeth G.	Camp & Shed	8,990	00,400	070.00
bouge, Elizabeth G.	.43A Stone Pond	14,360	23,350	380.61
Doyle, Christy X	House, Barn & Sheds	44,570	20,000	000.01
.,,	2A Dooe Rd. 4-47	5,660		
	28A* Dooe Rd. 4-47	2,100		
	2A Dooe Rd. 4-48	4,640		
	28A* Dooe Rd. 4-48	2,100	59,070	912.84
Doyle, Mary G.	½ Int. 5A* Monument Rd. 7-27	30	,	
	1/2 Int. 4A Cobb Meadow Rd. 7-32	1,740	1,770	28.85

NAME	DESCRIPTION	VALU-		AMOUNT
		ATION	VALUE	OF TAXES
Doyle, Robert & Mary X	House	31,840		
	1.16A Main St. 17-20	17,520	49,360	754.57
Dublin Christian Academy	Classroom Barn	0		
	Faculty House #1	27,800		
	66A Page Road 3-28	32,630		
	Main House, Dorm., Classroom 20A Page Road 3-27	0		
	Men's Dorm 3-28	Ō	60,430	985.01
Dublin Christian Academy	74A Page Road 3-27	57,570	00, 100	000.01
Bubini Cinicilan Academy	3 Mobile Homes	10,070		
	Women's Dormitory	0		
	Faculty House #2	0		
	4 Family Apt. House	89,360		
	20.4A Windmill Hill Rd. 3-60	24,330		
	Faculty House #3	49,180		
	Faculty House #4	51,500	282 010	4,596.76
Dublin Christian Asadamy	13.5A Windmill Hill Rd. 3-59		202,010	4,590.76
Dublin Christian Academy		23,3900		
	Faculty House #5	42,560	100 770	1 001 45
	Faculty House #6	37,820	103,770	1,691.45
Dublin Community Church	Parsonage, Barn & Sheds	0		
	3A Main St. 16-38	0		
	Church & Sheds	0		
	.4A Main St. 16-37	0	_	_
Dublin Hills, Inc.	Guest House	190,810		
	15A New Harrisville Rd. 16-25	14,410	205,220	3,345.09
Dublin Lake Club				
c/o David E. Howe, Pres.	Clubhouse, Sheds & Tennis Courts Bathhouses, Tool House, Boat	52,170		
	House	2,550		
	16.5A Marlboro Rd. 15-3	94,080		
	Golf Club House & Garage	37,420		
	114A Golf Course 5-63	185,890	372,110	6,065.39
Dublin Lake Club				
c/o David E. Howe, Pres.	5.5A Old Troy Rd. Parking			
	Lot 6-3	3,260		
	.6A Lake Frontage 14-1	2,800		
	.25A Lake Frontage 14-3	1,810		
	.5A Lake Frontage 14-4	2,580	10,450	170.34
Dublin Lake Club	.or canor romago tr	2,000		
c/o David E. Howe, Pres.	.25A Lake Frontage 10-18	2,730		
0,0 24114 2: 110110; 1100.	.09A Lake Frontage 11-1	3,810	6,540	106.60
Dublin Oil Co.	Fuel Oil Pumps & Tanks	8,700	8,700	141.81
Dublin School, Inc.	Science Bldg. & Main Office	0	0,100	
Dabini Genooi, me.	.11A Off Harrisville Rd. 6-44	0		
	Studio	0		
	.6A Off Harrisville Rd. 16-23	0		
	1A New Harrisville Rd. 16-26	0		
	23A Lower Athletic Field 6-41	0		
	Little House	0		_
Dublin School Inc	.33A Harrisville Rd. 16-30	0		
Dublin School, Inc.		20,660		
	1.9A Main St. V Lot 16-17			
	Bungalow & Garage 16-20 3.2A Main St. 16-20	26,000 24,800		
	Corner House	0		
	1.1A Harrisville Rd. 16-24	0	71 460	1 164 90
	Hill House & Sheds	U	71,460	1,164.80
	96			

NAME	DESCRIPTION	VALU- ATION	NET VALUE	AMOUNT OF TAXES
Dublin School, Inc.	20A Upper Athletic Fld. 6-45 Sleepy Hollow & Wing 7A Harrisville Rd. 6-43 Main House & Kitchen School House Arts Building New Dormitory	0 0 0 0 0		,,,,,,
Dublin School, Inc.	Ski Hut 176A Lower Ski Tow 6-39 Gate House 6-45 Upper Ski Tow Shed 27A Upper Ski Tow 6-38 .03A Lake Shore 15-7 Pump House	0 0 14,300 0 0	14,300	233.09
Dublin School, Inc. Dublin, Town of	Maintenance Shed	0	-	233.09
Selectmen's Office	.58A Church St. 16-9 6A Burpee Rd. 2-11 12.5A Church St. 6-35 79A Bonds Corner Rd. 7-70 Garage	0 0 0		_
Dublin, Town of	darago			
Selectmen's Office	6.75A Marlborough Rd. 5-49 .06A Lake Shore 12-9 1.99A Old Common Rd. 15-15 Garage	0 0 0		
Dublin, Town of	7.56A Cemetery 15-16	0		_
Selectmen's Office	Town Hall & Lot 16-10 Library & Lot 16-11 Fire Station & Lot 16-34 .18A Bonds Corner Rd. 7-65	0 0 0		
Datella Tarras of	17A Flowage Marlboro Rd. 5-56A	0	_	_
Dublin, Town of Selectmen's Office	9A Marlboro Rd. 5-17A Club House .63A Main St. 17-21 24A Goldmine Rd. 4-34	0 0 0		
Dublin, Town of	41A Howe Reservoir 5-43	0	_	_
Selectmen's Office	House & Shed — Historical Soc23A Main St. 16-46	0 0	_	_
Dublin Women's Club	Club House & Sheds .38A Lake Frontage 15-12	5,130 17,980	23,110	376.69
Duddy, Roy A.	House 2.4A Upper Jaffrey Rd. 3-14D	48,870 12,300		
Dunning, Dennis W. X	2.4A Upper Jaffrey Rd. 3-14C House	9,840 16,810		1,157.46
Dupree, Philip C. X	.5A E. Harrisville Rd. 7-43	5,150	21,960	307.95
& Annabelle	House, Barn & Shed 62A Old Peterboro Rd. 8-15	30,250 38,740		
	16A Route 101 4-16 23A Peterboro Rd. 4-18	6,580 21,170	96,740	1,526.86

NAME	DESCRIPTION	VALU- ATION	NET VALUE	AMOUNT OF TAXES
Eaton, Frederick & Justine	House, Barns, ¼ Shed Cottage	128,640 42,010		
	46A Old Harrisville Rd. 6-55 3.7A Old Harrisville Rd. 6-56	35,310 5,370	211 220	3,479.13
Eaton, Justine A.	5.7A Old Mainisville Hd. 0-30	5,370	211,330	3,479.13
c/o Frederick Eaton	Bath House	230		
	.18A Marlboro Rd. 14-17	7,020		
	15.2A off Old Harrisville 6-59C 8.5A off Old Harrisville 6-59E	8,820 2,900	18,970	309.21
Eaton, Luette	23/30 Int. House & Shed	96,220	10,970	309.21
	23/30 Int. 5A Upper Jaffrey Rd. 2-4 23/30 Int. 239A* Upper	7,110		
	Jaffrey Rd. 2-4	9,250		
	23/30 Int. House & Shed 3-4	17,890		
Eaton, Luette	23/30 Int. 2A Upper Jaffrey Rd. 3-4 23/30 Int. 24A* Upper	6,230	136,700	2,228.21
	Jaffrey Rd. 3-4	1,380	4.040	00.00
Eaton, Luette S.	23/30 Int. 8A* Upper Jaffrey Rd. 3-3	460	1,840	29.99
& Von Stade, Susan R.	Bathhouse	4,380		
	.06 Lake Shore 10-14	2,900	7,280	118.66
Eaves, Alton C. & Jean A.	5/8 Int. 220A* Off Burpee Rd. 2-16	4,940	4,940	80.52
Eaves, Howard B. & Jean L.	3/16 Int. 220A* Off Burpee Rd. 2-16	1,480	1,480	24.12
Eaves, Russell & Glenna	House & Garage 1.25A Main St. 17-6	37,570 11,790		
	4A Main St. 17-7	7,980		
	Beach Cottage	12,510	75 050	1 222 10
Edelkind, Harvey A. & Jody C.	.06A Lake Shore 15-11 House — Incomplete	5,800 31,780	75,650	1,233.10
Edentifia, Flarvey A. a body o.	124.7A Page Rd. 3-24	76,970	108.750	1,772.63
Ehmann, Evan D.	House	59,500	,	
	8.9A Dooe Rd. 4-45A-I	10,220	69,720	1,136.44
Elder, Andrew & Lynn X	House, Barn & Shed	38,930		
Fider Berid V	5.7A Main St. 16-39	20,850	59,780	924.41
Elder, David X	House 1.75A Upper Jaffrey Rd. 7-2	27,450 7,540	34,990	520.34
Elder, John X	House	43,180	04,550	320.04
	2.25A Main St. 17-3	12,510	55,690	857.75
Eldredge, Edward R.	20.42A Bond's Corner Rd. 7-61A	10,500	10,500	171.15
Ellison, Milton & Phyllis	Camp	7,020		
Emmanual Church	.51A Stone Pond 20-14	10,440	17,460	284.60
Emmanuel Church c/o Edward F. Whitney	Church & Rectory	0		
C/O Edward 1 . Williamy	2.2A New Harrisville Rd. 16-22	0	_	_
Encounter Foundation, Inc.	Marathon House, Sheds,			
	Cottage & Lodge	316,620		
	76A Pierce Rd. 7-15	58,870	200 100	0.000.70
Engstrom, Denman B. X	1.22A Pierce Rd. 18-4	6,640	382,130	6,228.72
& Theresa M.	House & Barn	34,970		
	1.5A Main St. 17-22	11,960	46,930	714.96
Exel, Richard & Leecia M.	House & Shed	15,360		
	154A Stone Pond 20-2	11,750	27,110	441.89

NAME	DESCRIPTION	VALU-	NET	AMOUNT
		ATION	VALUE	OF
				TAXES
Fairbanks, Leon F.	2A Gerry Rd. 7-54A	3,390		
	12.6A* Gerry Rd. 7-54A	950	4,340	70.74
Fairfield, Romeo & Beatrice	House & Garage	50,050	00.010	4 000 04
	7.5A Upper Jaffrey Rd. 6-29	13,560	63,610	1,036.84
Fales, George L. Jr.	House	10,440		
& Elizabeth R.	6.3A Burpee Rd. 2-8	9,210	19,650	320.30
Fallow, Elise H.	House	68,210	13,030	520.50
ranow, Ensert.	2A Pompilia Rd. 6-19	13,780		
	½ Int01A Lakeshore 10-16	370	82.360	1,342.47
Farwell, Diane T.	House	24,030	/	,
7 4. 7 6.1, 2 14.15	2A Chesham Rd. 5-5	7,540	31,570	514.59
Faulkner, Lois A.	12.5AA Off Goldmine Rd. 4-36	1,780		
	4.2A High Ridge Rd. 4-53H	14,650	16,430	267.81
Faxon, Henry Hardwick, Jr.	19A Windmill Hill Rd. 3-65	16,890	16,890	275.31
Ferranti, Charles F. & Dorothy	1A Stone Pond 5-73	730	730	11.90
Field, David A. & Brenda A. X	Cottage	11,150		
	1.3A Marlboro Rd. 5-54	6,020	17,170	229.87
Fitzgerald, Kathleen	46.8A* Off Lower Jaffrey Rd. 4-2	1,880	1,880	30.64
Fletcher, Georgia	House & Garage	43,410		
	6A Lake Rd. 11-8	23,200	66,610	1,085.74
Florre, Ronald A. & Carol A.	3.3A Page Rd. 3-24A	14,000	14,000	228.20
Foley, Forrest & Dorothy Fontaine, Stephen M. X	4A Stone Pond 20-19	4,770	4,770	77.75
& Persis D.	House & Garage	31,710		
a relate b.	10A Lower Jaffrey Rd. 8-8	14,070	45,780	696.21
Foote, George B.	13A* Old Mariboro Rd. 6-8	980		
	.02A Lakeshore 10-6	870	1,850	30.16
Fox, Allan J. X				
& Mary A.	House, Barn, Gift Shop	88,060		
	7A Marlboro Rd. 6-60	21,600	109,660	1,737.46
Frame, Robert C. & Virginia F. X	.21A Stone Pond 20-37	1,510		
	.25A Stone Pond 20-38	1,640		
	Camp	7,260		
	.45A Off Stone Pond 20-29	2,910	13,320	217.12
Frame, Robert C. & Virginia F.	.36A Stone Pond 20-27	1,960		
	.44A Stone Pond 20-28	2,160		
	.30A Stone Pond 20-39 .30A Stone Pond 20-40	1,800 1,800	7,720	125.84
Eronah Buth B	House	22,140	1,120	123.04
French, Ruth B.	2.02A Main St. 17-C	12,340	34,480	562.02
Gagnon, Wilfred Jr., & Joyclyn	1.22A Stone Pond 20-46	8,320	8,320	145.62
Garland, Ursula	8A E. Harrisville Rd. 7-46A	15,080	15,080	245.80
Gauthier, Raymond X			,	
& Pauline	House & Garage	44,080		
	.9A E. Harrisville Rd. 7-44B	6,890	50,970	780.81
Gebauer, Leopold & Marie	3.8A Marlboro Rd. 5-53A	10,670	10,670	173.92
Geddes, Paul	17A Marlboro Rd. 5-13	7,690	7,690	125.35
Geisel, Robert C. & Jean C.	11.1A E. Harrisville Rd. 7-46C	15,810	15,810	257.70
Germain, Edward B. & Sara W.	House	43,780		
	2A Burpee Rd. 2-14 37A Burpee Rd. 2-13	5,080 19,720	68,580	1,129.03
Getzman, Donald M.	6.3A Upper Valley Rd. 4-78G	7,270	7,270	128.50
Getzillali, Dollalu W.	0.0A Opper valley No. 4-70d	1,210	1,210	.20.00

NAME	DESCRIPTION	VALU- ATION	NET VALUE	AMOUNT OF TAXES
Giaimo, Fred J. & Deborah D.	House, Garage & Shed	47,620		
	9.3A Hancock Rd. 8-38A	14,500	62,120	1,012.56
Giblin, John T.	House & 2 Garages	34,970		
,	4A Upper Jaffrey Rd. 3-16	7,980		
	8.4A* Upper Jaffrey Rd. 3-10C	940		
	8.7A* Upper Jaffrey Rd. 3-10D	960	44,850	681.06
Gilman, Doris X	House	32,430		
	1.3A Church St. 16-6	6,020		
	.5A Howe Reservoir 5-32	1,450	39,900	600.37
Gleason, John R.	1.5A Blackberry Lane 6-57	2,900	2,900	47.27
Gleason, Martin J.	House	57,870		
	1.5A Dooe Rd. Ext. 4-61	5,000	62,870	1,024.78
Glenn, William	House, Gar. Ballrm. & Pool	175,440		
	23A Old Troy Rd. 2-3	24,650		
	602A* Old Troy Rd. 2-3	20,240		
	.04A Lakeshore 10-5	1,160		
	.17A Charcoal Rd. 5-62A	910		
	Shed	70	222,400	3,625.12
Glidden, Helen	House & Garage	13,080		
	8.75A Monument Rd. 7-22	13,020	26,100	262.43
Gnade, William H. & Joan B.	House	43,850		
	4A Monument Rd. 19-2	9,430		
	1.46A Off Monument Rd. 19-4A	4,410	00 750	1 000 00
0	6A Monument Rd. 19-7	9,060	66,750	1,088.03
Grant, Benton	House & Barn	13,920	24 570	563.49
Onest been A	10.1A Marlboro Rd. 6-59D	20,650 94,350	34,570	563.49
Grant, Irene A.	House 3A Mariboro Rd. 6-59B	8,700		
	.50A Blackberry Lane 6-63A	1,450		
	½ Int. Boat House 13-1	1,030		
	½ Int4A Lakeshore 13-1	3,430		
	80.4A Marlboro Rd. 6-59B	18,430	127 390	2,076.46
Grant, Irene A.	½ Int. House & Barn	30,200	127,000	2,070.40
orant, nonç A.	½ Int. 7.8A Marlboro Rd. 6-59	9,430	39,630	645.97
Greene, R. Alan & Christy L.	Cottage	18,600	00,000	0.0.01
arcono, m. man a cimoty L.	8.2A Peterboro Rd. 7-56A	15,000	33,600	547.68
Greene, Thayer A.	1/3 Int05A Marlboro Rd. 14-5	870	,	-
	1/3 Int. Bathhouse 14-5	220	1,090	27.77
Greenhalgh, Thomas	House, Pool & Garage	152,970		
9 .	12A Windmill Hill Rd. 3-71	15,660	168,630	2,748.67
Gugnoni, Marcella R.	3.4A Boulder Dr. 21-29	16,020	16,020	271.13
Haddock, James A. & Doris R.	House	55,450		
	4A Cobb Meadow Rd. 7-35	9,420		
	24A* Cobb Meadow Rd. 7-35	1,150		
	.13A Cobb Meadow Rd. 7-34	150	66,170	1,078.57
Haddock, James C. & Elizabeth C.		48,140		
	4A Cobb Meadow Rd. 7-35A	9,570	57,710	950.67
Hagstrom, Rosemary F.	House	49,550	-0 :	000 1
	5.7A Lower Jaffrey Rd. 3-53A	6,900	56,450	920.14
Hale, Jesse R. & Judith D.	House, Garage, Shed & Patio	76,330	101 710	4 057 07
11-1- 1	6A Valley Rd. 4-53	25,380	101,710	1,657.87
Hale, Jessie & Samuel	House, Barn & Sheds	260,120	220 440	5 222 17
	5.2A Lake Rd. 10-13	60,320	320,440	5,223.17

NAME	DESCRIPTION	VALU-	NET.	AMOUNT
		ATION	VALUE	OF
				TAXES
Hale, Judson & Sarah A.	House & Garage	72,590		
Tiare, Gadon a Galan A.	26.45A Valley Rd. 4-57	20,880	93,470	1,523.56
Hale, Maurice W. & Kayla	41A Upper Jaffrey Rd. 3-13	29,870	29,870	486.88
Hale, Tacie Belle	House	70,460	,	
Thate, Table Botto	2.26A Lake Rd. 15-2	15,410	85.870	1,399.68
Hall, Ephraim W. & Muriel T.	2A Main St. 17-2	2,200	,	,,,,,,,,,,,,,,,,,,,,,,,,,,,,,,,,,,,,,,,
Tian, Epinami Tri a manti	32A* Main St. 17-2	1,280	3,480	56.72
Hamalain, Matti & Doris X	House, Barn & Shed	41,300	-,	
, , , , , , , , , , , , , , , , , , , ,	4A Pierce Rd. 7-13	7,980		
	5.7A Windmill Hill Rd. 3-64A	6,740	56,020	863.13
Hammond, Richard & Ruth X	House & Barn	57,830		
,,,,,,,,,,,,,,,,,,,,,,,,,,,,,,,,,,,,,,,	4A Upper Jaffrey Rd. 7-1	9,570	67,400	1,048.62
Hampers, Dr. Constantine L.	House	409,390		
	13.3A Lake Rd. 6-15A	53,650		
	41,25A Lake Rd. 6-15	14,430		
	40.1A Off Lake Rd. 6-15B	14,250	491,720	8,015.04
Hannaford, Paul X	House, Garage & Sheds	5,500		-, -
	6A Hancock Rd. 8-43	8,760	14,260	182.44
Hanson, Wayne C. & Marjorie H.	House	42,560		
, , , , , , , , , , , , , , , , , , , ,	2.2A Goldmine Rd. 4-38	7,540	50,100	816.63
Harris, John W.	House, Garage & Sheds	99,280	- ,	
	House, Garage & Barn	24,720		
	2A Page Rd. 3-26	8,700		
	108A* Page Rd. 3-26	6,360	139,060	2,266.68
Harris, John W.	Garage Shed	1,390		
	2A Page Rd. 3-25	2,610		
	32A* Page Rd. 3-25	2,240	6,240	101.71
Harty, Thomas D. & Mavis J. X	House	26,460		
	3.5A Chesham Rd. 5-7	7,610	34,070	505.34
Hastings, Theresa A.				
& William B. Jr.	House, Garage & Shed	104,880		
	2A Marlboro Rd. 5-38	11,600		
	House	20,450		
	1A Marlboro Rd. 5-37	4,480	141,410	2,304.98
Hastings, Theresa A.				
& William B., Jr.	Shed	390		
	2.2A Marlboro Rd. 5-35	5,350	5,740	93.56
Hastings, T. Mitchell & Margot L.	House & Garage	75,880		
	2A Page Rd. 3-32B	11,600	87,480	1,425.92
Havill, Thomas L. & Anne R.	House	20,780		
	1A Chesham Rd. 5-4	5,800	26,580	433.25
Hawkins, Jane & Millicent	House & Sheds	23,870		
	.75A Frothingham Rd. 15-22	8,830		
	Shed	460		
	1.2A Frothingham Rd. 15-18	9,140	42,300	689.49
Hawkins, Jane & Millicent	Bath House	150		
	.13A Lake Shore 15-13	5,370	5,520	89.98
Hayes, Gordon B.	House & Barn	52,770		
	25A Peterboro Rd. 8-7	24,070		
1120 1	19A* Peterboro Rd. 8-7	190	77,030	1,255.59
Hayes, Harvey C. Jr.	8.2A Hancock Rd. 8-27A	7,540	7,540	122.90
Henderson, Barclay G.S. & Minako		18,270	18,270	307.80
Henderson, Faryl F.	House	74,270		
	2A Windmill Hill Rd. 7-3B	8,120	82,390	1,342.96

NAME	DESCRIPTION	VALU-	NFT	AMOUNT
NAME	DESCRIPTION	ATION	VALUE	OF
				TAXES
Henderson, Frances & Edith	House, Garage & Studio	59,000		
	House	30,460		
	14.6A Old Marlboro Rd. 6-10	17,210	106,670	
Herman, Mark N. & Ronnie S.	5.5A Dooe Rd. 4-44	6,020	6,020	98.13
Hessel, Susan M.	2.1A Boulder Dr. 21-2	8,730	8,730	142.30
Hewitt, Peter M. & Luan	House 3.2A Lake Rd. 10-19	38,530 16,100	54,630	900.47
Hicks, Scott & Nancy X	House	61,360	54,050	500.47
HICKS, SCOTT & Namely	6.3A off Valley Rd. 4-53B	20,520		
	4.2A off Valley Rd. 4-53A	14,650	96,530	1,523.44
Hill, Daniel N. & Patricia L.	House, Garage & Shop	51,660		
,	5.1A E. Harrisville Rd. 7-46D	9,840	61,500	1,002.45
Hipple, Glen H. & Susan J.	House & Pool	34,380		
	House	12,180		
	2A Hancock Rd. 8-26	11,600		
	.13A Peterboro Rd. 8-23	150	58,310	950.45
Hoeppner, Arlene	2.48A Boulder Dr. 21-5	12,020	12,020	195.93
Holdsworth, Frederick & Louise	House	81,060 9,160	90,220	1,470.59
Hollingsworth, Pierce	3.6A Windmill Hill Rd. 3-60A 159.5A Peterborough Rd. 8-16	30,280	30,280	493.56
Honkala, Pauline	House	31,860	30,200	400.00
Horikala, Faulille	10.4A E. Harrisville Rd. 7-46B	17,110	48,970	798.21
Honkala, Edwin D. & Cynthia S.	7.3A Upper Jaffrey Rd. 3-10A	14,500	14,500	236.35
Hopkins, Timothy & Clyde	House & Garage	63,080	,	
	2.02A Page & Craig Rds. 3-32A	11,600	74,680	1,217.28
Hopkins, Wayne H. & Jane B.	House, Barn & Garage	57,640		
	48.8A Hancock Rd. 8-50	36,500	94,140	1,534.48
Horn, Francis L. & Lorraine B.	House Incomplete, Garage	29,550		
	15A Valley Rd. 4-81	12,540	42,090	686.07
Horner, Joseph	House	12,270		
	4A Gerry Rd. 7-55	7,260	20,530	334.64
Hatin Milliam D. 9 Loone M	Mobile Home House, Barn & Apts.	1,000 60,090	20,530	334.04
Hotin, William R. & Leona M.	.92A Old County Rd. 17-26	11,140	71,230	1,172.66
Hughes, John T. Jr. & Jean S.	House	45,630	71,200	1,172.00
riagnes, com r. cr. a coan o.	10A Old Marlboro Rd. 1-14	10,150	55,780	909.21
Hunt, Wayne J.	House	13,670		
,,	6.75A Marlboro Rd. 5-28	9,980	23,650	385.50
Hussey, Forrest A. & Ruth C.	Camp	1,200		
	19A Marlboro Rd. 5-27	24,220	25,420	414.35
Hutchinson, Ann E. X	House	60,570		
	5A Old Marlboro Rd. 1-9	7,870	00 470	4 000 00
	3A* Old Marlboro Rd. 1-9	30	68,470	1,066.06
Hyman, Bernice	House, Garage, Shop & Shed	37,640		
	6A Church St. 6-30 2A Church St. 6-31	12,620 4,640		
	.13A Church St. 6-32	480	55,380	902.69
Inferrera, John A. & Emily R.	House and Garage	30.650	00,000	002.00
monora, com A. a Emily H.	1.5A Goldmine Rd. 4-32	6,160	36,810	600.00
Ivanov-Rinov, Muriel	House	41,330		
	1A Old Common Rd.15-19	11,600	52,930	862.76
Jacobs, Ann F.	3.6A Stone Pond 5-71C	16,390		
	6A Old Marlboro Rd. 5-71B	13,530	29,920	487.70

NAME	DESCRIPTION	VALU- ATION	NET VALUE	AMOUNT OF TAXES
Jacobson, William D. X				
& Gretchen D.	House	80,240		
	2.5A Upper Jaffrey Rd. 3-13B	14,760	95,000	1,498.50
James, Alexander R.	House, Garage, & Shed	81,180		
	4.2A Lake Rd. 10-29	16,820		
	Shed	160	00.470	4 004 00
1	.05A Lake Shore 10-1	1,310	99,470	1,621.36
James, Michael	Studio	53,800		
	4.5A Old County Rd. 7-16	8,340		
	House 7.4A Pierce Rd. 7-16B	41,790	440 400	1 000 44
Jamasahian Albert K. Jr	7.4A Pierce Rd. 7-16B	14,500	110,430	1,930.41
Jamgochian, Albert K., Jr. & Barbara	House, Garage & Sheds	37,470		
& Baibaia	.5A Off Upper Jaffrey Rd. 3-12	4,120		
	2.4A Upper Jaffrey Rd. 3-14	11,600		
	2.4A Upper Jaffrey Rd. 3-14B	11,600	64 790	1,056.08
Jenkins, David M. & Sandra F.	House	43,220	01,700	1,000.00
Jenkins, Bavia in. a Ganara i	2.7A Dooe Rd. 4-45A-II	8,700	. 51,920	846.30
Johanson, Sven	Cottage	2,120	. 01,020	0,0.00
	2A Rear Korpi Rd. 3-41	13,920		
	38A* Rear Korpi Rd. 3-41	2,850		
	1.3A Lower Jaffrey Rd. 4-7	4,250	23,140	377.18
Johanson, Sven	House	21,430	·	
·	2A Lower Jaffrey Rd. 3-48	8,120		
	14A* Lower Jaffrey Rd. 3-48	1,050	30,600	498.78
Johansson, Kenneth & Elma	House & Garage	22,270		
	.75A Craig Rd. 3-35	5,050	27,320	445.32
Johnson, Charles & Clara	House	10,190		
	1A Page Rd. 3-22	4,350		
	83A* Page Rd. 3-22	3,170	17,710	288.67
Johnson, F. Coit & Holley E.H.	House & Garage	120,220		
	Barn & Shed	10,060		
	2A Lake Rd. 6-14	28,000		
	34A* Lake Rd. 6-14	340	158,620	2,585.51
Johnson, Loren S. & Dianne M.	House	34,790		
	2.7A Boulder Dr. 21-10	9,990	44,780	729.91
Johnson, Roy & Barbara	Camp	21,490		
	1.4A Frost Pond 3-43	11,890	33,380	544.09
Joki, Ronald W. & Barbara R.	Camp	3,390	44 400	404.00
Inlieu Flores O. S. Inne O.	½ Int5A Stone Pond 20-1	7,730	11,120	181.26
Jolley, Elmer O. & Jean O.	House, Shed & Bath House .36A Lake Rd. 11-2	37,240	54,640	900.65
Jones, James W. & Patricia	9.5A Dooe Rd. 4-46	17,400 10,440	10,440	890.63 170.17
Jost, Willard H. & Carol Ann	4.09A Boulder Dr. 21-43	19,790	19,790	322.58
Kauppi, Tauno & Jane S.	House & Studio	38,890	15,750	322.30
Rauppi, raulio & valle 5.	2A Goldmine Rd. 4-6	6,730		
	79A* Goldmine Rd. 4-6	5,930	51,550	840.27
Kelly, Edmond C. X	, or dolumne na. 4-0	3,330	31,330	040.27
& Christine S.	House & Sheds	63,670		
	5.3A Valley Rd. 4-54A	10,510		
	6.2A High Ridge Rd. 4-54	16,100	90,280	1,421.56
Kelly, Louise Shonk	House & Garage	78,840	,	
	House & Garage	35,710		
	10A Snow Hill 15-1	22,620		
	Studio	17,360		
	1.6A Upper Jaffrey Rd. 16-16	9,140	163,670	2,667.82
	103			

NAME	DESCRIPTION	VALU- ATION	NET VALUE	AMOUNT OF
Kelly, Louise Shonk	Bath House	5,920		TAXES
	.06A Lake Shore 15-10	5,800	11,720	191.04
Kennelly, Ellen Lee B.	House, Garage & Sheds	79,820		
	3A Old Common Rd. 15-20	21,030		
	House Incomplete	76,760		
	39.4A Charcoal Rd. 5-61	29,070		
	18.6A* Charcoal Rd. 5-61	1,400	208,080	3,391.70
Kenney, Nancy D.				
& Kukish, Eileen A. Kenney, Thomas	28.5A Goldmine Rd. 4-39	16,790	16,790	273.68
c/o Phillip Hunt	.25A Peterborough Rd. 4-27	190	190	3.10
Kilson, Martin & Marion	House	53,230	100	0.10
THIOSIT, MARKING MARION	11A Windmill HIII Rd. 7-6	11,750	64.980	1,059.17
King, Elizabeth A.	House, Barn & Shed	66,930	0.,000	.,000
mig, Enzadotti in	Shop, Greenhouse & Pool	14,940		
	26.5A Peterboro Rd. 7-47	29,180		
	1.1A Peterboro Rd. 7-48	5,440	116,490	1,898.79
Kingdom, Inc. The	Main Building	0,440	110,400	1,000.70
Tringdom, mo. The	Sanctuary	ő		
	Dining Hall — Dormitory	Ö		
	Men's Dormitory	Ō		
	Carpenter Shop	Ö		
Kingdom, Inc. The	½ Tax-Ex Cottage 5-64	6,110		
ranguem, mer me	Womens Dormitory	0		
	Parsonage	Ö		
	Mobile Home	7,810	13,920	226.90
Kingdom, Inc. The	Shed	420	.0,020	
ranguom, me. me	133A Old Marlboro Rd. 1-8	38,350		
	143.8A Old Marlboro Rd. 5-64	84,450	123 220	2,008.49
Kinyon, Charles M.	3/10 Int. House & Barn	11,440	.20,220	2,000.10
, , , , , , , , , , , , , , , , , , ,	3/10 Int. 8.5A Off Lake Rd. 6-13	5,110	16,550	269.77
Kinyon; Charles W.	2/10 Int. House & Barn	7,620	10,000	
,,	2/10 Int. 8.5A Lake Rd. 6-13	3,410	11,030	179.79
Kinyon, Dorothy L.	½ Int. House & Barn	19,060	,	
, , . ,	½ Int. 8.5A Lake Rd. 6-13	8,520	27,580	449.55
Kipka, Rovena S.	House & Garage	48,210	,	
	1.9A Pierce Rd. 18-3	6,450	54,660	890.96
Kisluk, Zygmunt & Julie E.	House	36,320	,	
, 10	2 Greenhouses & Shop	43,630		
	11.2A Peterboro Rd. 7-46	17,530	97,480	1,588.92
Knight, Frank & Elaine F.	Camp	6,740		
3	.52A Stone Pond 20-3	11,310		
	1.2A Stone Pond 20-48	8,310	26,370	429.67
Knight, Gordon R. & Adele R.	House, Shop, Garage & Shed	41,960	·	
	60.3A Old Peterboro Rd. 8-14	38,740		
	2A Peterboro Rd. 4-19	3,450	84,150	1,371.65
Knight, Robert & Bernadette X	House, Garage & Shed	42,370		
	8A Windmill Hill Rd. 3-66	10,880	53,250	817.98
Knight, Henry L.	Mobile Home	4,420		
	1.2A Old Peterboro Rd. 8-14A	6,000	10,420	169.85
Korpi, Robert R.	39.64A Goldmine Rd. 4-31	23,720		
	2.82A Goldmine Rd. 4-31A	14,500		
	3.29A Goldmine Rd. 4-31B	15,000		
	3.88A Goldmine Rd. 4-31C	15,500		
	2.59A Goldmine Rd. 4-31D	14,500	83,220	1,356.49
	104			

NAME	DESCRIPTION	VALU-	NET	AMOUNT
NAME	DESCRIPTION	ATION	VALUE	OF
		,,,,,	.,	TAXES
Korpi, Robert R.	Camp Buildings	19,980		
Kolpi, Robell II.	14A Lower Jaffrey Rd. 3-46	12,900		
	105A Lower Jaffrey Rd. 4-1	42,410	75.290	1,227.23
Korpi, Sarah & F. Reuben	House & Garage	22,790	10,200	1,227.20
Korpi, Garan a 1 . Housen	7A Lower Jaffrey Rd. 4-4	11,750	34,540	563.00
Koskela, Otto A. & Pearl R.T.	House, Barn & Sheds	35,510	,-	
monora, one management	2A Valley Rd. 4-75	6,090		
	84A* Valley 4-75	11,580		
	1A* Valley Rd. 4-77	80	53,260	868.14
Kraichnan, Robert H. & Carol G.	House, Barn, Shed & Office	67,020		
	24.7A Learned Rd. 2-5	20,420		
	219A* Learned Rd. 2-5	9,930		
	Office Building 2.5	15,630		
	29A* Off Burpee Rd. 2-6A	2,180	115,180	1,877.43
Krogman, Robert & Mary X	Offices	69,630		
	Parking Lot	4,150		
	Warehouses	109,980		
	2.6A Peterboro Rd. 17-25	24,360	208,120	3,342.36
Krogman, Robert & Mary	House, Garage & Shed	92,020		
	2A New Harrisville Rd. 6-42	7,980	100,000	1,630.00
Kukish, Robert M. & Peter A. Jr.	House & Garage	55,170		
	3.05A Marlboro Rd. 5-47	8,850		
	12A* Marlboro Rd. 5-48	120	64,140	1,045.48
Kukish, Robert M. & Susan	House — Incomplete	53,360		
	6.57A Marlboro Rd. 5-47A	10,080	63,440	1,034.07
Kulick, Anne C. & Albert S.	House & Garage	31,780		
	1.1A Peterboro Rd. 8-21	5,870	37,650	613.70
Labarre, Leonard & Vona	Camp	11,540		
	.48A Stone Pond 20-24	4,000		
Action and action	.24A Stone Pond 20-23	2,130	17,670	288.02
Labrie, Muriel & Eleanor C.	.35A Stone Pond 20-30	1,930	1,930	31.46
LaFlamme, Lawrence S. & Linda X		25,260		
	2.53A Windmill Hill Rd. 3-69A	9,370	34,630	514.47
LaFortune, Thomas & Judy	House	72,690	00.050	4 545 40
	9.5A Main St. 7-19	19,360	92,050	1,515.42
Lais, Leonor	6A Marlboro Rd. 5-52	10,880	10,880	177.34
Lamb, Aimee	House & Barn	33,130		
	1A Main St. 17-14	11,600		
	Bath House .04A Lake Shore 15-8	2,830 4,640	52,200	850.86
LaMantagua Banald W	.04A Lake Shore 15-6	4,040	52,200	650.66
LaMontague, Ronald W. & Cathy S.	House, Shed & Barn	45,730		
a Cally 3.	7.38A Hancock Rd. 8-46	13,620	59,350	967.41
Lamoureux, Leo & Norma	Camp	8,990	55,550	307.41
Lamouroux, Loo a Norma	.48A Stone Pond 20-4	10,440	19,430	316.71
Landriani, Noel 2X		. 5, 115	,0,400	3,0.7
& Evelyn W.	House	51,390		
	8A High Ridge Rd. 4-53D	27,260	78.650	1,182.00
Landriani, Ugo	House	79,200	,	,
· ·	4.9A High Ridge Rd. 4-53E	19,500	98,700	1,608.81
Lane, Barbara E.	House & Barn	60,470		
	37A Old Marlboro Rd. 1-19	25,590		
	6.5A Old Marlboro Rd. 1-20	4,710	90,770	1,479.55

NAME	DESCRIPTION	VALU- ATION	NET VALUE	AMOUNT
		ATION	VALUE	TAXES
Lang, Lydia	Camp	9,760		
. .	5A Upper Jaffrey Rd. 3-10	13,050	22,810	371.80
Lang, Zoe & Mitchell,				
Harlan, Jr.	150A Old Troy Rd. 1-2	56,290	56,290	917.53
Lanman, Thomas H., Jr. & Mary	House	28,870		
& Ivial y	.7A Valley Rd. 4-65	4,870	33,740	549.96
Lapinsky, Albert & Eleanor X	House & Garage	27,520	55,740	343.30
220,,	1A Lower Jaffrey Rd. 8-2	5,800		
	2.13A Lower Jaffrey Rd. 8-1	3,080	36,400	543.32
Latchis, Eugenia K. X	½ Int. House & Barn	46,160		
	1/2 Int. 1.3A Meryman Rd. 14-14	7,360	53,520	822.38
Latchis, Eugenia K.	½ Int. House	27,400		
	1/2 Int. 1.5A Meryman Rd. 14-13	10,880		
	½ Int11A Marlboro Rd. 14-8, 9	1,240	39,520	644.18
Latti, Richard & Marian X	House & Barn	24,750		
	4.5A Valley Rd. 4-59	11,170		
	11.5A Valley Rd. 4-56	12,330	48,250	736.48
Law, Howard G. & Sally B.	3.51A Boulder Dr. 21-28	16,110	16,110	272.59
Lee, Henry & Joan	House & Cottages	39,250		
	.97A Lake Rd. 11-3 Stable & Shed	28,420		
	6A Upper Jaffrey Rd. 7-3A	2,470 10,300	90.440	1,311.17
Lehmann, Nancy M.	House, Barns & Shed	54,190	60,440	1,311.17
Lemmann, Nancy W.	2A Main St. 6-36	12,250		
	11.5A* Main St. 6-36	1,040	67 480	1,099.92
Paul W. Lehman Trust	Boat House	5,020	01,400	1,000.02
1 441 111 201111411 17401	.1A Lakeshore 15-9	9,280		
	81A* New HarrisvIIIe Rd. 6-37	6,070		
	2.5A New Harrisville Rd. 6-37A	8,050		
	Shed	120	28,540	465.20
Lewandowski, Joseph & Ida	House, Garage & Shed	33,160		
	.5A Valley Rd. 4-74	3,090	36,250	590.88
Lewis, Dann H. & M. Mary	House & Shed	58,930		
	2.01A Main St. 17-1A	12,340	71,270	1,161.70
Leyden, Peter M.				
& O'Grady, Mary V.	House & Garage	20,490		
Lindon Name D. O. Educ M.	.41A E. Harrisville Rd. 18-7 House	6,500	26,990	439.94
Lindeman, Warren B. & Edna M.	2A Mossey Rd. 4-78F	52,000		
	2A Off Valley Rd. 4-76B	6,090 4,570	62 660	1,021.36
Lindgren, Phyllis C.	House	12,140	02,000	1,021.00
Lindgren, r nyms o.	2A Marlboro Rd. 5-45	6,530	18,670	222.82
Lindhe, Richard & Betty	.33A Hancock Rd. 8-51	2,480	2,480	40.42
Link, Emily Putnam	House, Barn & Cottage	144,890	_,	
•	5.2A Old Marlboro Rd. 5-71	11,020	155,910	2,541.33
Loftis, John C. Jr.				
& Nevins, Anne	House, Studio, Garage & Shed	47,790		
	2.98A Pierce Rd. 7-14	8,830	56,620	922.91
Long, John K. & Maye L.	32A Chesham Rd. 5-9	9,500	9,500	154.85
Lorden Lumber Co.	65A* Old Troy Rd. 1-4	2,600	2,600	42.38
Luebkeman, Jeffrey W.	House — Incomplete	37,900	47.000	700 77
	2.67A Boulder Dr. 21-25	10,000	47,900	780.77

NAME	DESCRIPTION	VALU-	NET AM	
		ATION	VALUE T	OF AXES
Lund, Joan K.	House & Shed	32,840		
	.66A Main St. 17-24	9,510	42,350	700.31
Lynch, Norman P.	House, Barn & Garage	172,900		
	51A Windmill Hill Rd. 7-8	37,990		
	Caretaker's House	18,200	229,090 3,	734.17
MacGrath, C. Richard & Nancy	House, Barn & Shed	117,280		
	6A Lake Rd. 10-26 Bath House	36,980 11,600		
	.21A Lake Shore 10-8	6,670	172,530 2,8	R12 24
Mackey, W. J. & Catherine E.	Camp	6,250	172,550 2,6	012.24
Wackey, W. J. & Catherine L.	1/2 Int5A Stone Pond 20-1	7,730	13,980	227.87
MacVeagh, Charles P.	House, Barn & Garage	29,460	10,000	221.01
Maoveagn, enameer.	3.1A Old County Rd. 18-9	8,770	38,230	633.15
MacVeagh, Louise Thoron	Bath House	200	00,200	000.10
	.03 Lake Shore 14-12	1,520	1,720	28.04
Marchand, Rene	House	11,240	.,	
	.35A Stone Pond 20-43	2,570	13,810	225.10
Marlowe, Mary A.	Log Cabin & Shed	5,280		
	2.54A E. Harrisville Rd. 7-38	6,480	11,760	191.69
Marriner, Thomas E. & Cynthia D.	House & Barn	82,230		
	8A Old County Rd. 18-10	27,700		
	2.09A Old County Rd. 18-2	4,420	114,350 1,8	863.91
Marstaller, August F. X	Harris Object	47.000		
& McKenzie, Pauline	House, Shed	17,980	20 100	114 62
Maratan Fraderick E. Ir	21.5A Burpee Rd. 2-6	12,120	30,100	114.63
Marston, Frederick F., Jr. c/o Wm. N. Prigge, Attorney	14.2A Pierce Rd. 7-12	11,530	11,530	187.94
Martell, Garrison F. & Cynthia	.49A Stone Pond 20-21	3,050	3,050	59.72
Martinez, Manuel & Doreen	House & Garage	78,600	3,030	33.12
Wartinez, Wander & Doreen	3.73A Boulder Dr. 21-14	11,770	90,370 1,4	473 03
Marvin, Camilla	House & Garage	68,010	00,010 1,	
	10A Off Main St. 16-44	12,470	80,480 1,3	311.82
Mattson, Kevin	Log Cabin	7,860	,	
	4.8A Dooe Rd. 4-45	8,120	15,980	260.47
McCarthy, Charles J. & Edna M.	House	21,530		
	.94A Korpi Rd. 3-40	5,630	27,160	442.71
McClellan, Henry & Mary	House	21,290		
	18A Burpee Rd. 2-15	12,250	33,540	546.70
McDonald, Brian & Lucille	House & Sheds	36,740		
	1.17A Main St. 16-42	11,730	48,470	790.06
McKee, Mary X	House, Garage & Sheds	70,650		
	10A Old Marlboro Rd. 6-7	11,020	81,670 1,3	281.22
McKeen, C.E. X	House & Garage	63,900		
	1.5A Lake Rd. 11-9	21,750	85,650 1,3	346.10
McKenna, Alice X	House, Garage & Shed	53,460	70.450 4	104.05
McKenne Frances F & Betrie's A	21A Upper Jaffrey Rd. 6-28	22,690	76,150 1,°	191.25
McKenna, Frances E. & Patricia A.	House 14A Old Marlboro Rd. 1-12	87,450 10,500	97,950 1,5	506 50
McKenna, Frank & Alma	House, Garage & Sheds	33,470	97,900 1,0	330.33
mortelina, Frank & Alma	1.19A Windmill Hill Rd. 7-7	6,240	39,710	565.77
McKenna, John J. & Alice F.	9A Old Marlboro Rd. 5-67	10,730	00,710	
2.10.11.0, 00.11.0.0	.44A Stone Pond 5-71D	3,600	14,330	233.58
McLean, Ernest Jr. & Arlene X	House & Garage	41,270		
	13A Lower Jaffrey Rd. 4-5	15,230	56,500 8	370.95

NAME	DESCRIPTION	VALU- ATION	NET VALUE	AMOUNT OF TAXES
McLean, Lillian D/14X	Mobile Home 4-5 House	3,020	3,020	-
McLean, Robert N. & June M. X	1.27A Bonds Cor. Rd. 7-62	26,270 6,420	32,690	482.85
McLellan, Philip F. & Hope A.	House & Barn	80,680	02,000	,02.00
	7.75A Main St. 16-15	22,010	102,690	1,673.85
McQuillen, Robert X	House, Barn & Shed	59,120		
	10A Peterboro Rd. 8-24	14,070	73,190	1,143.00
Meath, James & Mary	½ Int06A Lake Frontage 14-2	1,450		
	½ Int. Bath House	210	1,660	27.06
Meehan, James F. & Lois A.	Rest., Garage, Cottage, Shed	43,950	00.000	000.00
Maximon Darothon	10.2A Marlboro Rd. 5-1	16,970	60,920	993.00
Meryman, Dorothea	House, Studio & Shed 3.25A Meryman Rd. 6-58	91,800 8,880		
	20' Lake Shore 14-7	150	100,830	1,643.53
Mika, Richard L.	House	25,380	100,000	1,040.00
Willia, Filoriai d E.	4.5A Lake Rd. 13-7	30,810		
	Boat House	2,020		
	.4A Lake Shore 13-4	9,140	67.350	1,097.81
Miller, Paul A. & Nancy D.	House, Garage & Shed	30,450	,	
,	10.5A E. Harrisville Rd. 7-41	14,860	45,310	738.55
Miller, Thomas G. & Linda	House & Garage	34,350		
	.98A Main St. 17-4	11,480	45,830	747.03
Miller, William J.	Mobile Home 3-9	4,380	4,380	71.39
Miner, Doris	.45A Stone Pond 20-5	10,930	10,930	188.16
Mischke, Mary Ann	1.8A Valley Rd. 4-80	3,130	3,130	51.02
Mitchell, Harlan R. & Shirley	.76A Stone Pond 20-42	3,380		
	Camp	12,150	15,530	253.14
Monaghan, Dennis G. X				
& Sharron	House	45,590		
	2A Dooe Rd. 4-67B	7,540	53,130	816.02
Moody, Charles Jr. & Angelina	House & Barn	136,740		
	25A Upper Jaffrey Rd. 3-7	23,350	400.000	0.744.07
	1.9A Upper Jaffrey Rd. 3-8	8,270	168,360	2,744.27
Moore, Audrey Ann	15.9A Off Upper Jaffrey Rd. 3-11	11,530	11,530	187.94
Moore, F.H. & Toye, M.E.	House & Garage	117,960		
	4A Old Harrisville Rd. 6-49 House	9,430 32,900		
	3A Old Harrisville Rd. 6-49A	8,700	168,990	2,754.54
Moore, Mrs. Herbert L.	3A Old Harrisville Hd. 0-43A	0,700	100,000	2,104.04
c/o Marilyn Johannesen	3A Monument Rd. 7-25	7,400		
a, a mainy naona macan	2A Off Monument Rd. 7-29	800	8,200	133.66
Moore, James C.			-,	
& Griffin, Daniel T.	47A Boulder Dr. Map 21-Lots 3, 6,			
	7, 15 thru 24, 26, 27, 35, 39	180,130	180,130	2,936.12
Moore, James C.				
& Conway, Richard W.	House & Buildings	68,850		
	16A Marlboro Rd. 6-67	18,710	87,560	1,427.23
Morgan, Christopher P.	House	43,200	40.400	704.50
Manage Ernant	6.8A Boulder Dr. 21-47	4,930	48,130	784.52
Mossey, Ernest	House, Garage & Shed 20A Upper Valley Rd. 4-78	32,670 20,590		
	2.7A Valley Rd. 4-79	630	53,890	878.41
Murray, Roger W. & Yvonne E.	House	34,610	33,030	070.41
	2.8A E. Harrisville Rd. 7-44	7,110	41,720	680.04
	108	.,	,,0	
	108			

NAME	DESCRIPTION	VALU- ATION	NET VALUE	AMOUNT OF TAXES
Nannini, Carl M. & Bonnie L.	House 2.2A Peterboro Rd. 7-47B	24,840 8,990	33,830	551.43
Nashua Valley Council, Inc.			33,630	551.45
Boy Scouts of America	40A Upper Jaffrey Rd. 3-15	0		
	79A Upper Jaffrey Rd. 3-17	0		
	Ranger Dwelling .68A Page Rd. 3-18	0		_
Nashua Valley Council, Inc.	.00A rage nu. 3-10	U	_	_
Boy Scouts of America	4.5A Page Rd. 3-19	0		
	Health Lodge	0		
	98A Page Rd. 3-20	0		
	Dining Hall	0	_	_
Naylor, Rosanna	House & Garage	21,900		
	7A Peterboro Rd. 8-18	11,750	33,650	558.50
New England Forestry	124 Old Troy Dd. 1 74	10.440		
Foundation	13A Old Troy Rd. 1-7A 87A* Old Troy Rd. 1-7A	10,440 3,480	13,920	226.90
N.E. Telephone & Telegraph Co.	87A Old 110y Rd. 1-7A	3,400	13,920	220.90
A.W. Eklund, Dist. Staff Manager	Telephone Bldg.	21,910		
, , , , , , , , , , , , , , , , , , , ,	.9A Monument Rd. 17-19	22,040		
	.23A Peterboro Rd. 4-17	2,000	45,950	748.99
New England Woodenware Corp. State of N.H. Fish	62.5A* Off Marlboro Rd. 5-23	4,690	4,690	76.45
& Game Department New Hampshire, State of	7A Peterboro Rd. 8-10	2,760	2,760	44.99
State Tax Commission	7A Marlboro Rd. 5-20	0		
State Tax Sommission	75A Marlboro Rd. 5-21	Ö		
	1A Marlboro Rd. 5-44	0		
	.11A Lower Jaffrey Rd. 4-10A	0	_	_
Newbold, Thomas	House	39,500		
	6.75A Charcoal Rd. 5-62	12,150	51,650	841.90
Nielsen, Cynthia	House	51,390		
	3A Windmill Hill Rd. 3-61E	15,000	66,390	1,082.16
Nielsen, Elden A.	Harris Carago & Charl	20.020		
& Marjorie E.	House, Garage & Shed 1.3A Monument Rd. 19-5	30,030		
	Cottage	7,470 18,180		
	.6A Monument Rd. 19-5A	5,580	61,260	998.54
Niemela, Carl S. & Marsha W.	House	32,130	01,200	330.34
Triomola, Jan J. a marona T.	.33A Frost Pond 3-42A	6,610		
	25A Page & Craig 3-32	16,100		
	24A* Craig Rd. 3-33	960	55,800	909.54
Niemela, Carl S. & Marsha W.	House	16,950		
	2A Burpee Rd. 2-7	8,120		
	15A Windmill Hill Rd. 7-8A	16,530	41,600	678.08
Niemela, John R. Jr. & Jo Ann	Cottage & Cabins	33,630		
	1A Frost Pond 3-42	11,600	45,230	737.25
Niemela, Lempi	House, Garage & Barn	32,000		
	5A Korpi Rd. 3-39	11,600	54.000	004.50
Niomala Lampi	55A* Korpi Rd. 3-39	10,480	54,080	881.50
Niemela, Lempi	.5A Craig Rd. 3-36	1,450 580		
	.5A Craig Rd. 3-37	9,540	11,570	188.59
	20.82A Korpi Rd. 3-38	9,540	11,570	100.59

NAME	DESCRIPTION	VALU-		AMOUNT
		ATION	VALUE	OF TAXES
Niemela, Sanford E. & Elizabeth A.	House	52,740		
	3.13A Korpi Rd. 3-38A	12,840	65,580	1,068.95
Nitzburg, Stanley & Patricia T.	23A Old Peterboro Rd. 4-21A	13,780	13,780	224.61
Norstad, Lauris				
c/o Mary King, Owens				
Corning Fiberglass	House, Barn & Shed	145,910		
	Cottage	26,100		
	65A Old Harrisville Rd. 6-50	44,440		
	.04A Lakeshore 14-11	1,740		
	Bath House	440	218,630	3,563.67
Oja, Willard W. & Linda B. X	House & Garage	39,790		
	1.5A Goldmine Rd. 4-39A	6,160	45,950	698.99
Olsen, Clarence W. & Marian C.	House	37,540		
	2A Windmill Hill Rd. 3-58	6,530	44,070	718.34
Olson, Frans O. & Mary Denise	House & Barn	91,160	00.700	4 000 04
515 1 B 510 A W	2A Craig Rd. 3-34	7,540	98,700	1,608.81
O'Rourke, Daniel & Ann X	House, Barn & Shed	34,500	40 400	704.00
Out - Deville - D	3.75A Main St. 16-41	13,600	48,100	734.03
Otis, Pauline P.	Hausa & Chad	25 260		
c/o P.W. Trumbull	House & Shed 2A Pompilia Rd. 6-20	35,260 13,780	49,040	799.35
Our Lady of the Snows	ZA Pollipilia No. 6-20	13,760	49,040	199.00
c/o Pastor	Church	0		
C/01 astor	1.25A Church St. 6-33	Ö		
	.13A Church St. 6-34	0	_	_
Overstrom, Barbara	1.5A Burpee Rd. 2-9	4,900	4,900	79.87
Papoutsy, Christos	100A Dooe Road Ext. 4-63	36,250	36,250	590.88
Parish, Joan	House	27,810	,	
	46A Cobbs Meadow Rd. 7-36	33,130	60,940	993.32
Parsons, Harold & Hilda C.	Shop	17,810		
•	1.5A Peterboro Rd. 8-9	17,400	35,210	373.92
Pasquarelli, Louie	.52A Mariboro Rd. 6-65	3,130	3,130	51.02
Peabody, Phyllis	House, Garage, Shed & Pool	102,380		
	5.1A Parsons Road 3-73A	10,370	112,750	1,837.83
Peard, Norman J. & Edith A.	Camp	8,580		
	.25A Off Stone Pond 20-35	5,440	14,020	228.53
Pellerin, Alfred	House, Apts., Barn & Garage	52,770		
	Office & Shed	4,100		
	1.75A Main St. 16-1	23,750		
	3.75A Monument Rd. 17-18	5,630	86,250	1,405.88
Perkins, Ralph, Jr. & Nancy X	House, Garage & Shed	137,520		
	2A Upper Jaffrey Rd. 3-5	7,250	152 620	2 454 01
Bata da casa da Carata da Clark	135A* Upper Jaffrey Rd. 3-5	8,850	153,620	2,454.01
Peterborough Sportsmen's Club	Clubhouse & Shed	12,150		
c/o Raymond Simard	3A Peterborough Rd. 4-22	8,700		
	18A* Peterborough Rd. 4-22	1,350	22,200	361.86
Peterson, Carol	Mobile Home	3,010	22,200	001.00
, otoroon, ouror	1.5A Main St. 17-5	11,960	14,970	244.01
Peterson, Hilda H.	House & Garage	19,100	,	
	2.4A Monument Rd. 19-3	8,270	27,370	446.13
Peterson, Mark B. & Carol S.	House & Barn	52,530		
	1.5A Main St. 17-5A	11,960	64,490	1,051.19

NAME	DESCRIPTION	VALU- ATION	NET VALUE	AMOUNT OF
Petrone, Augusta Henderson	House 75A Windmill Hill Rd. 3-1	194,680 46,330		TAXES
	Garage 29A Upper Jaffrey Rd. 3-2	1,810 16,020	258 840	4,219.09
Phillips, Howard B. X	23A Opper variety nu. 3-2	10,020	230,040	4,219.09
& Katherine L.	House 3.2A Frothingham Rd. 15-17	77,580 11,750	89,330	1,406.08
Pickford, Charles	House	12,760	09,330	1,400.00
Distract Hubert 9 Ages V	30A Off Valley Rd. 4-62	16,100	28,860	470.42
Pickford, Hubert & Anna X	House, Garage & Shop 2A Old Peterboro Rd. 4-25	45,310 9,430	54,740	842.26
Pickford, William	House	20,650	• .,	
	21A Valley Rd. 4-72	15,080		
	Garage 15A Valley Rd. 4-73	4,650 6,210		
	.85A Valley Rd. 4-69-71	4,270		
Pierce, John B. Jr. & Robin B.	3A Valley Rd. 4-76 House	860	51,720	843.04
Fierce, John B. Jr. & Robin B.	7.3A Hancock Rd. 8-38	52,160 11,600	63.760	1,039.29
Pierce, Florence M.	House & Garage	42,300	,	,,,,,,,,,,,,,,,,,,,,,,,,,,,,,,,,,,,,,,,
	1A Goldmine Rd. 4-29	5,800		
Diagon Alles O Dath I	1A Goldmine Rd. 4-28	1,960	50,060	652.98
Pinney, Allan & Beth J.	House — Incomplete 2.9A Bonds Corner Rd. 7-71A	32,610	44 400	COE 00
Pinney, Arnold A. & Madelene R.	House	8,850 27,670	41,460	685.80
,,,, ,	3.4A Bonds Corner Rd. 7-69	6,740	34,410	560.88
Pinney, Joseph A.	House, Barn & Shed	34,450	· ·	
	11.4A Bonds Corner Rd. 7-71	12,980	47,430	691.61
Plimpton, Warren	House, Barn & Shed 4.25A Hancock Rd. 8-45	14,590		
	7A Hancock Rd. 8-44	6,970 10,150	31,710	435.37
Plummer, Levere X		,	0.,	100.01
& Marguerite	House & Garage	47,170		
	2.5A Off Burpee Rd. 2-6B	5,440	52,610	807.54
Poisson, Joseph & Anna	House & Shed .55A Stone Pond 20-8	9,160	05 000	444.74
Pool, Elizabeth	House & Garage	16,100 163,790	25,260	411.74
. 551, 2.124561.	20.7A Snow Hill Rd. 6-16	20,690		
	.07A Lake Shore 15-5	5,000		
	Bath House	360	189,840	3,094.39
Pratt, Herbert G. & Isabel W.	House, Barn & Sheds	35,820		
	2.25A Off Lake Rd. 12-3A House & Garage	15,410 111,600		
	7.75A Lake Rd. 12-2	19,400	182,230	2,970.35
Pratt, Herbert G. & Isabel W.	House & Sheds	42,720	,	_,,,,,,,,
	3.7A Moran Lane 12-1	16,460		
Death John & Elete W	1.75A Lake Rd. 12-3	12,690	71,870	1,171.48
Pratt, John & Elsie X	House 22A Valley Rd. 4-55	38,140	EE 000	070.04
Pratt, Richard T. & Bette X	House & Garage	18,850 51,910	56,990	878.94
	5A Off Valley Rd. 4-78A	7,180	59,090	913.17
Preston, Kendall & Sarah	House	29,680		
	30A Windmill Hill Rd. 7-5	26,830		
	1.2A Windmill Hill Rd. 3-70	5,220	71 000	1 174 04
	2.64A Parsons Rd. 3-69 111	9,600	71,330	1,174.31

NAME	DESCRIPTION	VALU- ATION	NET VALUE	AMOUNT OF TAXES
Prichard, James C. & Laurel Prince, Donough & Jeanne L. X	2.50A Boulder Dr. 21-32 House & Garage 2A Old Marlboro Rd. 1-17 25A* Old Marlboro Rd. 1-17	10,880 185,240 17,400 6,870	10,880	177.34
Provost, Armand F.	-Solar Exemption House, Barn & Shed 8.5A Chesham Rd. 5-6	-8,000 14,240 11,240	209,510 25,480	3,234.61
Public Service Co. of N.H.	Transmission System Distribution System 46A Old Marlboro Rd. 1-10	49,290 776,980 4,320	23,400	333.02
Down rolls Trustees	.44A Chesham Rd. 5-10	3,830	834,420	13,601.05
Pumpelly Trustees c/o Mr. P.W. Trumbull	.01A Lake Shore 10-17	730	730	11.90
David F. Putnam 1956 Trust	1.5A Marlboro Rd. 5-16	2,180		
	12A Marlboro Rd. 5-15	6,960		
	643A* Marlboro Rd. 5-15	25,720		
	23A Old Marlboro Rd. 5-65	13,340	50.400	050.00
David F. Putnam 1956 Trust	257A* Old Marlboro Rd. 5-65 3.4A Stone Pond 20-20	10,280 3,600	58,480	953.22
David F. Futham 1930 Trust	.31A Stone Pond 20-25	2,440		
	.36A Stone Pond 20-26	2,610		
	3A Marlboro Rd. 5-19	6,530	15,180	247.43
David F. Putnam 1956 Trust	House	6,800		
	.5A Off Marlboro Rd. 5-24	4,120		
	8A Marlboro Rd. 5-25	10,220	21,140	344.58
Raisanen, Ernest & Martha X	House & Garage	27,450		
Rajaniemi, Donald L. X	1.8A Korpi Rd. 3-44	6,380	33,830	501.43
& Joanne E.	House & Garage	20,810		
	.75A Old Peterboro Rd. 4-20	5,050	25,860	371.52
Rajaniemi, Lauri	House	24,200		
	13A Lower Jaffrey Rd. 8-4	18,270		
	20A Lower Jaffrey Rd. 8-3	6,960	40.000	000.70
Rajaniemi, James A. & Marie	25A* Lower Jaffrey Rd. 8-3	250	49,680	809.78
c/o Rajaniemi, Andrew	House & Garage	17,390		
o, o najamom, Anarow	2.5A Hancock Rd. 8-28	6,890	24,280	395.76
Rajaniemi, Paul & Mary X	House & Garage	26,700	,	
	10A Lower Jaffrey Rd. 4-13	15,010		
	9A* Lower Jaffrey Rd. 4-13	90	41,800	631.34
Rajaniemi, Theodore E. & Joan	House Foundation & Garage	14,940		
	2.1A Lower Jaffrey Rd. 8-4A	6,660	21,600	352.08
Raleigh, John J. & Edythe A. X	House & Sheds	25,910	00.040	400.00
Dathbun Lawrance	.94A Monument Rd. 19-4 2.3A Charcoal Rd. 5-56	7,030 1,250	32,940	486.92
Rathbun, Lawrence	29A* Charcoal Rd. 5-56	1,160	2,410	39.28
Raymond, Martha M.	House	57,330	2,410	00.20
maymona, marma m.	5.1A Learned Rd. 3-6A	8,340	65,670	1,081.12
Raymond, Estate of Molly S.				
c/oJ. Woods	House & Shed	37,510		
	House	30,060		
	15.9A Learned Rd. 3-6	14,430	82,000	1,336.60
Re, Charles	4.5A Peterboro Rd. 4-26	6,890	7.010	104.00
	.16A Peterboro Rd. 4-60	120	7,010	124.26
	110			

NAME	DESCRIPTION	VALU- ATION	NET VALUE	AMOUNT OF
Reilly, Edward T. & Ann-Marie	5.7A High Ridge Rd. 4-53F	15,730		TAXES
	2A Bond's Corner Rd. 7-33	6,670	22,400	365.12
Reiss, John L. & Lois F.	House & Sheds	104,400		
	33A Lake Rd. 6-11	27,840		
	Boat/Bath House	3,920		
	.10A Lake Rd. 12-8	5,220	141,380	
Renner, John	5.5A Off Parsons Rd. 3-23	3,990	3,990	65.04
Rice, Thomas & Yvonne	Camp	12,060		
	.55A Stone Pond 20-12	16,100		
	.25A Stone Pond 20-16	2,040		
	.86A Stone Pond 20-18	4,000		
	.5A Off Stone Pond 20-17	5,790	39,990	651.84
Richards, Beverly B. X	House, Barn, Pool & Garage	106,130		
	10.8A Old Peterboro Rd. 4-21	11,020	117,150	1,859.55
Richards, Tudor & Barbara Ridabock, Peter P.	15A* Off Old County Rd. 7-17	600	600	9.78
& Virginia Hale	8.7A Upper Jaffrey Rd. 3-10E	14,500	14,500	236.35
Rieseler, Frederick & Nancy A.	House	72,380		
	2.19A Boulder Dr. 21-42	15,150	87,530	1,426.74
Robinson, James C.	House — Incomplete	24,400		
	Garage	28,570		
	20A E. Harrisville Rd. 7-47A	25,590		
	Railroad Car	730	79,290	1,292.43 #
Rockne Association, Inc.	Lodge, Shed, Rec. Hall &			
	Bath House	0		
	4A Off Marlboro Rd. 5-31	0	_	_
Rohena, Rafael G. & Julia E.	House	28,010		
	22A E. Harrisville Rd. 7-42	18,850	46,860	773.82
Rowe, Florence	House, Barn & Sheds	55,060		
	4.3A Lake Rd. 10-25	30,670		
	House & Barn	37,110		
	1.2A Lake Rd. 10-27	17,400		
	Bath House & Shed	640		
	.02A Lake Shore 10-9	1,740	142,620	2,324.71
Ruegg, Thomas A. & Jean K.	Camp	5,600		
	.38A Stone Pond 20-45	3,380	8,980	156.37
Saari, Annie	House & Sheds	20,560		
	5A Monument Rd. 17-16	10,150	30,710	500.57
Saari, Jacob & Eeva	1A Korpi Rd. 3-44A	4,350	4,350	70.91
Lorna S. Trowbridge, Trustee	House	27,900		
	.35A New Harrisville Rd. 16-21	6,840		
	9A Pierce Rd. 7-13A	10,880		
	House & Barn	42,490		
	61A New Harrisville Rd. 16-31	10,220	98,330	1,602.78
Lorna S. Trowbridge, Trustee	House & Garage	164,300		
	16A Old Harrisville Rd. 6-53	21,970		
	56A Old Harrisville Rd. 6-52	30,310	216,580	3,530.25
Sangermano, Joseph Jr.				
& Christine E.	House & Garage	55,140		
	3.5A Lower Jaffrey Rd. 3-56	9,060	64,200	1,046.46
Sargent, James E. & E. Faye X	House & Garage	40,430		
	2.7A Spring Rd. 8-42	7,080	47,510	724.41
Saturley, Lester W.	House	46,600		
	1.5A Hancock Rd. 8-39	6,160		
	14A* Hancock Rd. 8-40	560	53,320	869.12
	113			

NAME	DESCRIPTION	VALU- ATION	NET VALUE	AMOUNT OF TAXES
Scribner, Helen	House, Shed, Shop, Cottage	44,460		TAXLO
Scribiler, rielen	16A Main St. 17-11	19,650	64 110	1,044.99
Scribner, Richard & Elnora X	House	53,430	04,110	1,044.00
	3.25A Hancock Rd. 8-48	7,440	60,870	942.18
Seaver, Charles H. Sr.				
& Winifred M.	17A Marlboro Rd. 5-17	13,850		
	14A Off Marlboro Rd. 5-18	8,190	22,040	359.25
Sedlewicz, Eugene				
& Jacqueline W.	6A Valley Rd. 4-82	3,090	3,090	50.37
Sewall, Patricia X	House, Cottage, Barn, Shed,	000 400		
	Garage & Camp 4A Old Common Rd. 6-46	269,120		
	26A* Old Common Rd. 6-46	15,800 980	205 000	4 610 17
Sharkey, Robert V. & Eve P.	House & Garage	53,240	200,900	4,610.17
Sharkey, Hobert V. & Evel .	8.4A Main St. 17-9	20,880	7/ 120	1,208.16
Shed, Helen B.	House & Garage	37,950	14,120	1,200.10
Sired, Freien B.	6.75A Snow Hill Rd. 6-27	13,170	51,120	833.26
Shonk, Peter M.	House & Shed	71,190	01,120	000.20
Shorik, Feter III.	6A Old Troy Rd. 6-1	6,020	77,210	1,258.52
Silverthorne, Eugenia Latchis		-,	,	,
c/o Eugenia K. Latchis	1/4 Int. House & Barn	23,080		
	1/4 Int. 1.3A Meryman Rd. 14-14	3,680		
	1/4 Int. House	13,700		
	¼ Int. 1.5A Meryman Rd. 14-13	5,440		
	1/4 Int11A Mariboro Rd. 14-8-9	620	46,520	758.28
Simard, Raymond A. & Dorothy A.	House, Barn & Shed	49,400		
	3A Bonds Corner Rd. 8-30	7,250	56,650	923.40
Simmons, Mary B.	House	57,680		
	5A Parsons Rd. 3-75	12,760	70.000	1 104 62
Circum Diabord D	38A* Parsons Rd. 3-75 48A* Parsons Rd. 3-76	2,850 3,600	3,600	1,194.63 58.68
Simmons, Richard D. Simonds, Everett & Alice	.37A Stone Pond 20-44	1,990	1,990	32.44
Sirois, John & Lucia	House, Barn & Shed	48,690	1,990	32.44
· Contraction of the contraction	46A Goldmine Rd. 4-9	11,750		
	5A Goldmine Rd. 4-42	6,820	67.260	1,096.34
Smith, Robert & Junnie	House	39,150	,	.,
	2.07A Monument Rd. 19-1A	9,450	48,600	792.18
Smith, Stephen	13A Charcoal Rd. 5-46	8,990	8,990	146.54
Snitko, Walter & Pamela C.	House	15,200		
	1.2A Peterborough Rd. 7-52	7,400	22,600	368.38
Society for Protection of				
N.H. Forests	372A Old Troy Rd. 1-6	0		
	585A Monadnock Mt. 2-17	0		
	238A Off Old Troy Rd. 2-1A	0		
	97A* Old Chesham Rd. 6-63 4A* Marlboro Rd. 6-64	3,880 160		
	178A* Mariboro Rd. 6-68	7,120	11,160	181.91
Sovick, James S. & Barbara	House — Incomplete	33,670	, 100	
Something of a Darbara	2.38A Boulder Dr. 21-11	8,610		
	3.17A Boulder Dr. 21-12	2,310	44,590	726.82
Spaulding, Donald T.	House	63,350		
	70A Old Marlboro Rd. 1-16B	43,650		
	21.5A Dooe Rd. 4-49	23,910	130,910	2,133.83

NAME	DESCRIPTION	VALU-	NET	AMOUNT
		ATION	VALUE	OF
				TAXES
Spencer, Louisa	81A Pierce Rd. 7-11A	47,990	47,990	792.24
Spiker, Samuel R. X	House & Garage	133,880		
	50.9A Parsons Rd. 3-73	34,890	168,770	2,700.95
Springmill Enterprises	2.2A Peterboro Rd. 7-57	7,030		
5 p/g =	17A Peterboro Rd. 7-58	22,040	29,070	473.84
Staples, Cleston V. X	11711 01010010 11017 00	,		
& Katherine C.	House	48,460		
& Katherine C.				
	6.75A Monument Rd. 17-17	11,430		
	Store	34,290		
	3A Peterboro Rd. 8-22	18,490		
	Mobile Home	14,300	126,970	2,019.61
Steinert, Lucy P.C.	House	117,320		
	18A Old Harrisville Rd. 6-51	16,600		
	.10A Lake Shore 14-10	6,960		
	Bath House	450	1/1 330	2,303.68
Otana David O & Charlette D	House & Barn	40,220	141,000	2,000.00
Stone, David O. & Charlotte P.			47 470	770 70
	3A Dooe Rd. 4-67A	7,250	47,470	773.76
Stowell, Samuel	House & Garage	46,360	•	
	2A Old Troy Rd. 1-1	5,660		
	327.5A* Old Troy Rd. 1-1	12,950	64,970	1,059.01
Summers, David B.,				
Charles L. & Frank H.				
c/o John Summers	77A Peterboro Rd. 7-50	50,320	50,320	820.22
Jack Summers, Inc.	Sports Shop	9,110	55,525	
Jack Summers, mc.	2A Peterboro Rd. 7-51A	20,300		
		· · · · · · · · · · · · · · · · · · ·	40,400	601 10
	47A Off Hancock Rd. 8-34	12,990	42,400	691.12
Summers, Wilhelmina & John	House, Barn & Sheds	28,960		
	48A Peterboro Rd. 7-51	38,720	67,680	
Summers, William M. & Faith B.	20A Gerry Rd. 7-54	15,300	15,300	249.39
Sundstrom, Frederick L.	5A Marlboro Rd. 5-14	5,800	5,800	94.54
Sundstrom, Michael C. & Edith C.	House	37,240		
·	Garage	6,120		
	2A Chesham Rd. 5-3	8,120		
	21A* Chesham Rd. 5-3	8,090		
	12A* Marlboro Rd. 5-12	480	60,050	978.82
0 11 N F V	12A Waliboro Rd. 5-12	400	00,030	910.02
Sundstrom, Norman E. X				
& Shirley I.				
Sundstrom, Norman E. Jr.				
& Sarah M.	Mobile Home	1,380		-
	Hse. Trailer-Vilgr. II 5-11	3,070	4,450	22.54
Sundstrom, Norman E. & Shirley I.				
Sundstrom, Norman E. Jr.				
& Sarah M.	House	32,390		
a caran m.	House & Barns	14,450		
	14.5A Chesham Rd. 5-11	22,330		
		5,060	7/ 220	1,209.95
0	126.5A* Chesham Rd. 5-11		14,230	1,209.93
Supry, Maurice M. & Chesterine A.		6,840		
	.28A Stone Pond 20-13	11,530		
	.07A Stone Pond 20-15	620	18,990	309.54
Swanson, Maynard W.				
& Miriam H.	House & Sheds	20,080		
	2A Burpee Rd. 2-12	5,660		
	43A* Burpee Rd. 2-12	1,930	27,670	451.02
	Daipoo iia. = 12	.,550	,	

NAME	DESCRIPTION	VALU- ATION	NET VALUE	AMOUNT OF
				TAXES
Sweet, Robert W., Jr. & Joy A.	House	54,690		
Swift Water Girl Scout	2.2A Old Troy Rd. 1-8A	5,800	60,490	985.99
Council, Inc.	132A Marlboro Rd. 5-22	0	_	_
Switzer, Paul E. & Margaret C. X	House	82,840		
	2A Lake Rd. 6-11A	13,700		
Tanlin Baniamin H 2V	10A* Lake Rd. 6-11A	750	97,290	1,535.83
Taplin, Benjamin H. 2X	House, Garage, Sheds & Pool	125,690	457.040	
Tastula, Waino O. & Lillie C.	43.3A Windmill Hill Rd. 3-64 House, Garage & Barn	31,320	157,010	2,459.26
rastura, wamo o. & cline o.	4A Korpi Rd. 3-45	28,480		
	2A Lower Jaffrey Rd. 4-3	7,980 4,640	41 100	660.00
Taylor, Robert & Charlotte	2A Off Bonds Corner Rd. 7-66	5,080	41,100 5,080	669.93
Thayer, Sherman R.	1/3 Int05A Marlboro Rd. 14-5	870	0,000	82.80
mayor, onorman it.	1/3 Int. Bathhouse	220	1,090	17.77
Thayer, Virginia S.	1/3 Int05A Marlboro Rd. 14-5	870	1,030	17.77
,,	1/3 Int. Bathhouse	220	1,090	27.77
Thomashow, Mitch & Cindy	House & Garage	42,560	1,030	21.11
,,,,,,,	5A Windmill Hill Rd. 3-61C	10,300	52,860	861.62
Thomas Realty Corp.	2.16A Boulder Drive 21-36	15,120	02,000	001.02
, '	2.03A Boulder Dr. 21-37	15,040		
	2.63A Boulder Dr. 21-44	15,470		
	2.25A Boulder Dr. 21-45	15,200		
	2.93A Boulder Dr. 21-46	15,690	76,520	1,247.28
Thoron, Grenville C. & Gray	House, Barns & Sheds	119,390		
	5.3A Snow Hill Rd 11-6	13,990	133,380	2,174.09
Thibodeau, Roger & Wendy Jo Thorndike Pond	11A E. Harrisville Rd. 7-44A	6,670	6,670	108.72
Conservation Assn., Inc.				
% Mrs. Roger L. Whitcomb	Dam & Flowage Rights on 3-21	7,250	7,250	118.18
Thrasher, Norman	Camp	1,420		
Ticknes Besieves II & M	.25A Marlboro Rd. 5-40	2,900	4,320	70.42
Ticknor, Benjamin H. & Marcia S.	House & Sheds	29,620		
	.4A New Harrisville Rd. 16-27	6,400		
Tielinen, Charles & Sylvia	.54A Off New Harrisville Rd. 16-28	2,780	38,800	632.44
Treillien, Charles & Syrvia	House & Garage 5A Lower Jaffrey Rd. 3-51	23,630		
	.41A Windmill Hill Rd. 3-50	10,300 1,190		
	.65A Lower Jaffrey Rd. 4-10	40	35,160	573.11
Toffler, Arnold & Elena	½ Int. 74A Marlboro Rd. 5-39	17,650	55,100	373.11
2.0.00	½ Int. 25.8A Marlboro Rd. 5-41	4,650	22,300	363.49
Trowbridge, C. Robertson		4,000	22,000	000.40
& Lorna S.	House, Cottage, Barn,			
	Garage & Sheds	166,850		
	20A Old Marlboro Rd. 6-6	15,230	182,080	2,967.90
Trowbridge, Lorna S.	Boathouse	4,180		
	.03A Lakeshore 10-4	2,030	6,210	101.22
Tutten, Denis S.	House — Incomplete	18,430		
	2.92A Boulder Dr. 21-31	15,670	34,100	555.83
Tuttle, Margaret X	House	31,190		
	.55A Old Common Rd. 16-19	8,580		
	4.4A Off Marlboro Rd. 5-50A	7,980	47,750	728.33
Uhlig, Thomas J. & Jeanette	House	57,540		
	2A Page & Craig Rds. 3-32C	11,600	69,140	1,126.98

NAME	DESCRIPTION	VALU- ATION	NET VALUE	AMOUNT OF
Ulam, Adam B. & Mary H.B.	House, Shed & Barn	31,580		TAXES
	7.8A Cobb Meadow Rd. 7-37	12,330	43,910	715.73
U.S. Government				
Army Engineers Flood				
Control Dam	227A Hancock Rd. 8-41	0	_	-
Van Campen, Gordon E. X				
& Alice N.B.	House, Garage & Shed	123,730		
	46A Old Harrisville Rd. 6-47	34,870	405 400	
Vanni Datas M. V	11.7A Old Harrisville Rd. 14-16	26,880	185,480	2,973.32
Vanni, Peter M. X	House & Garage 4A Bonds Corner Rd. 8-30A	38,730 9,570	49.200	727 20
Van Wyk, John Derek & Linda L.	House	44,250	48,300	737.29
vali Wyk, John Derek & Linda L.	4.2A Charcoal Rd. 5-64A	8,120	52,370	803.63
Verduin, Vincent B. & Lois Ann	2.97A Boulder Dr. 21-33	15,720	15,720	256.24
Von Stade, F.S. Jr.	Shed	320	10,720	200.24
101101000, 1.0.01.	4.1A Lake Rd. 12-4	13,120		
	Bathhouse	160	•	
	.11A Lake Shore 12-7	4,790	18,390	299.76
Von Stade, F. S., Jr.		.,	,	
& Susan R.	House, Garage & Shed	149,180		
	6.8A Lake Rd. 12-5	23,780		
	.10A Lake Shore 12-6	1,740	174,700	2,847.61
Von Stade, Susan R.	House & Barn	44,270		
	1.26A Lake Rd. 11-4	29,190	73,460	1,197.40
WA-KLO, Inc.				
c/o Ethel Kloberg	Buildings & Garage	159,410		
	57A Page Rd. 3-21	45,170	204,580	3,334.65
Waldron, John F. & Robin A.	House	27,220		
14/-II- B : I I 0 0 I I	2.16A Goldmine Rd. 4-30	6,640	33,860	551.92
Walker, David H. & Candace L.	House & Garage	63,680		
	Cabin	3,870		
	Log Cabin Garage	8,890		
	43A Hancock Rd. 8-27	11,920 32,770	121 130	1,974.42
Walker, Marion Estate	House, Garage & Apt.	26,100	121,100	1,314.42
Trainer, Warren Estate	4.2A Valley Rd. 4-68	8,120		
	House & Shed	28,100		
	.25A Valley Rd. 4-72A	2,900		
	House & Garage	42,120		
	.25A Valley Rd. 4.68A	5,800	113,140	1,844.18
Walker, Patricia C.	House & Barn	27,830		
	17A Valley Rd. 4-67	17,760		
	.75A Dooe & Valley Rds. 4-66	3,780		
	House & Apts.	46,170		
	13A Valley Rd. 4-51	15,230	110,770	1,805.55
Walsh, Daniel & Ann X	House & Garage	50,710		
Word James C. S. James Fan D.	7.5A Snow Hill Rd. 6-23	10,510	61,220	947.89
Ward, James S. & Jennifer R.	House	17,530	20, 200	402.72
Waring, George W., Jr., M.D.	5.6A Old County Rd. 18-1 House	12,760	30,290	493.73
Training, deolige W., Jr., W.D.	4A Stone Pond 5-72	62,420 21,610		
	18A* Stone Pond 5-72	1,810	85,840	1,399.19
Warren, Dr. Kenneth & Ann T.	House & Shed	32,700	05,040	1,000.10
The state of the s	13A Charcoal Rd. 5-60	15,360		
	2.44 Charcoal Rd. 5-59	3,360	51,420	838.15
	117	0,000	J., 120	000.10

Waterman, Charles R.	NAME	DESCRIPTION	VALU- ATION	NET VALUE	AMOUNT OF TAXES
Section Sect	Waterman, Charles R.				
Weis, Robert P. & Mary D.	& Harriet C.	· · · · · · · · · · · · · · · · · · ·			
## 4.5A Peterboro Rd. 8-17				19,620	319.81
Sear	Weis, Robert P. & Mary D.				
J.W. Bryant & H.G. Nichols, Jr. Trustees, The Weldwood Trust co. House & Shed House Ho					4 047 07
8 H.G. Nichols, Jr. Trustees, The Weldwood Trust (7o Fiduciary Trust Co. House Shed House 22,940 J.W. Bryant 8 H.G. Nichols, Jr. Trustees, The Weldwood Trust Co. 199A * Old Troy Rd. 2-1 8,390 119,680 1,950.78 J.W. Bryant 8 H.G. Nichols, Jr. Trustees, The Weldwood Trust Co. 6A Old Troy Rd. 1-7 6,820 Pagh * Old Troy Rd. 1-7 6,820 Pagh * Old Troy Rd. 1-7 9,94 * Old Troy Rd. 1-17 9,94 * Old Troy Rd. 1-17 9,94 * Old Troy Rd. 1-17 1,100 Wenigmann, C. Mitchell House, Barns & Sheds AD Paterboro Rd. 8-17A 8,340 Za Lower Jaffrey Rd. 1-8 11,700 Jah Peterboro Rd. 8-17A 8,340 Za Lower Jaffrey Rd. 4-18 40 House Hous		68A Peterboro Rd. 4-15	24,870	117,630	1,917.37
Trustees, The Weldwood Trust c/o Fiduciary Trust Co. House & Shed House 3A Old Troy Rd. 2-1 199A* Old Troy Rd. 1-7 99A* Old Troy Rd. 1-7 940* Old					
C/o Fiduciary Trust Co. House & Shed House 22,940 3A Old Troy Rd. 2-1 5,280 199A* Old Troy Rd. 2-1 8,390 119,680 1,950.78 J.W. Bryant & H.G. Nichols, Jr. Trustees, The Weldwood Trust C/o Fiduciary Trust Co. Wenigmann, C. Mitchell House, Barns & Sheds 6A Old Troy Rd. 1-7 6,820 99A* Old Troy Rd. 1-7 6,820 99A* Old Troy Rd. 1-7 3,900 37,200 606.36 Wenigmann, C. Mitchell House, Barn Apt. Shed. Shop 1,13A Old Common Rd. 16-18 11,700 34A Peterbor Rd. 8-17A 8,340 2A Lower Jaffrey Rd. 4-8 870 4A Off Route #101 8-11 290 10A Peterboro Rd. 8-20 2,760 116,560 1,899.93 Wenigmann, C. Mitchell 42 Lower Jaffrey Rd. 3-47 9,500 Wenigmann, C. Mitchell 42 Lower Jaffrey Rd. 4-12 730 10,520 171.48 White, Isaac Davis & Julia C. X 4 Lower Jaffrey Rd. 4-12 730 10,520 171.48 White, Joseph & Patricia House, Garage & Shop 104,460 4A Lake Rd. 13-8 19,870 24A Lake Frontage 13-3 7,110 Bathhouse 70 131,510 2,093.61 White, Patricia House 65,810 White, Patricia House 5,864 23,620 White, Patricia House 5,864 23,620 11A Bonds Corner Rd. 7-72 16,100 White, William & Lillian L. House & Sheds 23,620 11A Bonds Corner Rd. 7-72 16,100 Mobile Home 6,340 46,660 750.78 Whitey, David K. & Norma House & Sheds 62,940 Whitney, David K. & Norma 1,98 Lower Jaffrey Rd. 8-5 12,310 41,430 675.31 Whitney, Priscilla House & Garage & Shed 62,940 Whitney, Fiscilla House & Garage & Shed 62,940 1,75A Main St. 17-13 12,150 75,090 1,223.97 Whitney, Priscilla House & Garage & Shed 62,940 1,75A Main St. 17-13 12,150 75,090 1,223.97 Whitney, Priscilla House & Garage & Shed 62,940 1,75A Main St. 17-13 15,560 253.63 Willard, Ralph E. & Gladys B. House Pond 20-34 House 25,610					
House 3A Old Troy Rd. 2-1 5,280 199A* Old Troy Rd. 2-1 8,390 119,680 1,950.78		House & Shed	83.070		
3A Old Troy Rd. 2-1 5.280 1,950.78	c/of iductary frust 60.				
199A* Old Troy Rd. 2-1 8,390 119,680 1,950.78					
J.W. Bryant & H.G. Nichols, Jr. Trustees, The Weldwood Trust c/o Fiduciary Trust Co.			8,390	119,680	1,950.78
Trustees, The Weldwood Trust c/o Fiduciary Trust Co. 6A Old Troy Rd. 1-7 99A* Old Troy Rd. 1-7 3,900 37,200 606.36 Wenigmann, C. Mitchell House, Barn Apt. Shed, Shop 1,13A Old Common Rd. 16-18 34A Peterboro Rd. 8-17A 2A Lower Jaffrey Rd. 4-8 4A Off Route #101 8-11 290 10A Peterboro Rd. 8-20 2,760 116,560 1,899.93 Wenigmann, C. Mitchell 42A Lower Jaffrey Rd. 3-47 4A Off Route #101 8-11 290 10A Lower Jaffrey Rd. 4-14 290 10A Lower Jaffrey Rd. 4-12 730 10,520 171.48 White, Isaac Davis & Julia C. X House, Garage & Shop 104,460 4A Lake Rd. 13-8 24A Lake Frontage 13-3 3,7,110 8athhouse 70 30.4A Boulder Dr. 21-4 White, Patricia House 65.610 3.04A Boulder Dr. 21-4 White, William & Lillian L. House & Sheds 23,620 11A Bonds Corner Rd. 7-72 16,100 Mobile Home 6,340 46,060 750.78 Whitney, David K. & Norma House & Garage 26.3A Windmill Hill 3-61 House & Garage 26.3A Windmill Hill 3-61 1,75A Main St. 17-13 Whitney, Priscilla House 28A Stone Pond 20-34 Willard, Ralph E. & Gladys B.	J.W. Bryant	· ·			
C/o Fiduciary Trust Co. House, Barns & Sheds 6A 80 6A Old Troy Rd. 1-7 6.820 994 * Old Troy Rd. 1-7 3.900 37,200 606.36 Wenigmann, C. Mitchell	& H.G. Nichols, Jr.				
Menigmann, C. Mitchell					
Wenigmann, C. Mitchell House, Barn Apt. Shed, Shop 92.600 37,200 606.36 Wenigmann, C. Mitchell House, Barn Apt. Shed, Shop 92.600 11,1700 34A Peterboro Rd. 8-17A 8,340 34A Peterboro Rd. 8-17A 8,340 24 Lower Jaffrey Rd. 4-8 870 16,560 1,899.93 Wenigmann, C. Mitchell 42A Lower Jaffrey Rd. 3-47 9,500 4A Off Lower Jaffrey Rd. 4-14 290 10,520 171.48 White, Isaac Davis & Julia C. X House, Garage & Shop 4A Lake Rd. 13-8 19,870 10,520 171.48 White, Isaac Davis & Julia C. X House, Garage & Shop 4A Lake Rd. 13-8 19,870 10,520 171.48 White, Joseph & Patricia House 65,610 80,570 131,510 2,093.61 White, Patricia House 65,610 80,570 1,313.29 White, William & Lillian L. House & Sheds 23,620 11,530 187.94 White, William & Lillian L. House & Sheds 23,620 11,530 187.94 Whitefield, David B. Normal House & Garage 65,700 65,700 65,340 46,060 750.78 Whitney, Edward & Millicent	c/o Fiduciary Trust Co.				
Menigmann, C. Mitchell				07.000	000 00
1.13A Old Common Rd. 16-18	0.1435-111			37,200	606.36
34A Peterboro Rd. 8-17A 8,340 2A Lower Jaffrey Rd. 4-8 870 4A Off Route #101 8-11 290 10.0 Peterboro Rd. 8-20 2,760 116,560 1,899.93 10.0 Peterboro Rd. 8-20	Wenigmann, G. Mitchell				
Venigmann, C. Mitchell					
Wenigmann, C. Mitchell					
Menigmann, C. Mitchell					
Wenigmann, C. Mitchell 42A Lower Jaffrey Rd. 3-47 9,500 4A Off Lower Jaffrey Rd. 4-14 290 10A Lower Jaffrey Rd. 4-12 730 10,520 171.48 White, Isaac Davis & Julia C. X House, Garage & Shop 104,460 4A Lake Rd. 13-8 19,870 131,510 2,093.61 White, Joseph & Patricia House 65,610 3,04A Boulder Dr. 21-4 14,960 80,570 1,313.29 White, Patricia 6.5A Snow Hill Rd. 6-22 11,530 11,530 187.94 White, William & Lillian L. House & Sheds 23,620 11A Bonds Corner Rd. 7-72 16,100 6,340 46,060 750.78 Whitefield, David B. Shop 29,120 & Van Hoogen, Allen E. Shop 29,120 Whitney, David K. & Norma House & Garage 65,700 26.3A Windmill Hill 3-61 17,570 83,270 1,357.30 Whitney, Edward & Millicent House, Garage & Shed 62,940 1.75A Main St. 17-13 12,150 75,090 1,223.97 Whitney, Priscilla House 46,630 7,250 68A* Windmill Hill Rd. 3-62 </td <td></td> <td></td> <td></td> <td>116,560</td> <td>1,899.93</td>				116,560	1,899.93
## A Off Lower Jaffrey Rd. 4-14 ## 10A Lower Jaffrey Rd. 4-12 ## 10A Lower Jaffrey Rd. 4-13 ## 10A Lower Jaffrey Rd. 4-14 ## 1	Wenigmann, C. Mitchell				,
White, Isaac Davis & Julia C. X House, Garage & Shop 4A Lake Rd. 13-8 19,870 .24A Lake Frontage 13-3 7,110 Bathhouse 70 131,510 2,093.61 White, Joseph & Patricia House 65,610 3.04A Boulder Dr. 21-4 14,960 80,570 1,313.29 White, Patricia 6.5A Snow Hill Rd. 6-22 11,530 11,530 187.94 White, William & Lillian L. House & Sheds 23,620 11A Bonds Corner Rd. 7-72 16,100 Mobile Home 6,340 46,060 750.78 Whitefield, David B. Shop 29,120 1.98 Lower Jaffrey Rd. 8-5 12,310 41,430 675.31 Whitney, David K. & Norma 100 House & Garage 65,700 26.3A Windmill Hill 3-61 17,570 83,270 1,357.30 Whitney, Edward & Millicent 100 House & Garage & Shed 1.75A Main St. 17-13 12,150 75,090 1,223.97 Whitney, Priscilla 100 House 110 House 12A Windmill Hill Rd. 3-62 15,440 73,440 1,197.07 Wilcox, Clayton C. 12A Windmill Hill Rd. 3-63 15,440 73,440 1,197.07 Wilcox, Clayton C. 238 Stone Pond 20-34 Willard, Ralph E. & Gladys B. House 25,610			290		
## A Lake Rd. 13-8 ## 19,870 ## 124A Lake Frontage 13-3 ## Bathhouse ## 70 ## 131,510 ## 2,093.61 ## White, Joseph & Patricia ## House ## 3.04A Boulder Dr. 21-4 ## 14,960 ## 80,570 ## 1,313.29 ## White, Patricia ## 6.5A Snow Hill Rd. 6-22 ## 11,530 ## 11		10A Lower Jaffrey Rd. 4-12	730	10,520	171.48
Carp	White, Isaac Davis & Julia C. X				
Bathhouse 70 131,510 2,093.61 White, Joseph & Patricia House 65,610 3.04A Boulder Dr. 21-4 14,960 80,570 1,313.29 White, Patricia 6.5A Snow Hill Rd. 6-22 11,530 11,530 187.94 White, William & Lillian L. House & Sheds 23,620 White, William & Lillian L. House & Sheds 23,620 Mobile Home 6,340 46,060 750.78 Whitefield, David B. Shop 29,120 & Van Hoogen, Allen E. Shop 29,120 1.98 Lower Jaffrey Rd. 8-5 12,310 41,430 675.31 Whitney, David K. & Norma House & Garage 65,700 41,430 675.31 Whitney, Edward & Millicent House, Garage & Shed 62,940 17,570 83,270 1,357.30 Whitney, Priscilla House 36,630 46,630 7,250 75,090 1,223.97 Whitney, Priscilla House 46,630 7,250 41,20 73,440 1,197.07 Wilcox, Clayton C. Camp 8,820 15,400 73,440 1,197.07					
White, Joseph & Patricia House 65,610 3.04A Boulder Dr. 21-4 14,960 80,570 1,313.29 White, Patricia 6.5A Snow Hill Rd. 6-22 11,530 11,530 187.94 White, William & Lillian L. House & Sheds 23,620 11,530 187.94 White, William & Lillian L. House & Sheds 23,620 16,100 6,340 46,060 750.78 Whitefield, David B. Shop 29,120 29,120 29,120 29,120 20,120 <td></td> <td></td> <td></td> <td>104 510</td> <td>0.000.04</td>				104 510	0.000.04
Mount Moun	Militar Francis & Datainia			131,510	2,093.61
White, Patricia 6.5A Snow Hill Rd. 6-22 11,530 11,530 187.94 White, William & Lillian L. House & Sheds 23,620 11A Bonds Corner Rd. 7-72 16,100 Mobile Home 23,620 46,060 750.78 Whitefield, David B. Shop 29,120 1.98 Lower Jaffrey Rd. 8-5 12,310 41,430 675.31 Whitney, David K. & Norma House & Garage 26.3A Windmill Hill 3-61 17,570 83,270 1,357.30 65,700 26.3A Windmill Hill 3-61 17,570 83,270 1,357.30 Whitney, Edward & Millicent House, Garage & Shed 1.75A Main St. 17-13 12,150 75,090 1,223.97 62,940 1.75A Main St. 17-13 12,150 75,090 1,223.97 Whitney, Priscilla House 46,630 2A Windmill Hill Rd. 3-62 68A* Windmill Hill Rd. 3-62 4,120 18A Windmill Hill Rd. 3-63 15,440 73,440 1,197.07 Wilcox, Clayton C. Camp 38A Stone Pond 20-34 6,740 15,560 253.63 Willard, Ralph E. & Gladys B. House 25,610	white, Joseph & Patricia			80 570	1 313 20
White, William & Lillian L. House & Sheds 11A Bonds Corner Rd. 7-72 16,100 Mobile Home 23,620 16,100 Mobile Home Whitefield, David B. 8 Van Hoogen, Allen E. Shop 29,120 1.98 Lower Jaffrey Rd. 8-5 12,310 41,430 675.31 Whitney, David K. & Norma House & Garage 26.3A Windmill Hill 3-61 17,570 83,270 1,357.30 65,700 26.3A Windmill Hill 3-61 17,570 83,270 1,357.30 Whitney, Edward & Millicent House, Garage & Shed 1.75A Main St. 17-13 12,150 75,090 1,223.97 62,940 1.75A Main St. 17-13 12,150 75,090 1,223.97 Whitney, Priscilla House 2A Windmill Hill Rd. 3-62 68A* Windmill Hill Rd. 3-62 4,120 18A Windmill Hill Rd. 3-62 4,120 18A Windmill Hill Rd. 3-63 15,440 73,440 1,197.07 Wilcox, Clayton C. Camp 38A Stone Pond 20-34 6,740 15,560 253.63 Willard, Ralph E. & Gladys B. House 25,610	White Patricia				
11A Bonds Corner Rd. 7-72	·			11,000	107.07
Whitefield, David B. Mobile Home 6,340 46,060 750.78 Whitefield, David B. Shop 29,120 29,120 29,120 29,120 29,120 20,120 </td <td>Times, Times & Eman E.</td> <td></td> <td></td> <td></td> <td></td>	Times, Times & Eman E.				
& Van Hoogen, Allen E. Shop 29,120 1.98 Lower Jaffrey Rd. 8-5 12,310 41,430 675.31 Whitney, David K. & Norma House & Garage 65,700 83,270 1,357.30 Whitney, Edward & Millicent House, Garage & Shed 62,940 62,940 75,090 1,223.97 Whitney, Priscilla House 46,630 46,630 46,630 7,250 68A* Windmill Hill Rd. 3-62 7,250 68A* Windmill Hill Rd. 3-62 4,120 73,440 1,197.07 Wilcox, Clayton C. Camp 8,820 38A Stone Pond 20-34 6,740 15,560 253.63 Willard, Ralph E. & Gladys B. House 25,610				46,060	750.78
1.98 Lower Jaffrey Rd. 8-5 12,310 41,430 675.31 Whitney, David K. & Norma House & Garage 65,700 26.3A Windmill Hill 3-61 17,570 83,270 1,357.30 Whitney, Edward & Millicent House, Garage & Shed 62,940 1.75A Main St. 17-13 12,150 75,090 1,223.97 Whitney, Priscilla House 46,630 2A Windmill Hill Rd. 3-62 7,250 68A* Windmill Hill Rd. 3-62 4,120 18A Windmill Hill Rd. 3-63 15,440 73,440 1,197.07 Wilcox, Clayton C. Camp 8,820 .38A Stone Pond 20-34 6,740 15,560 253.63 Willard, Ralph E. & Gladys B. House 25,610 10.556 1.556	Whitefield, David B.				
Whitney, David K. & Norma House & Garage 26.3A Windmill Hill 3-61 17,570 83,270 1,357.30 Whitney, Edward & Millicent Whitney, Priscilla House, Garage & Shed 1.75A Main St. 17-13 12,150 75,090 1,223.97 Whitney, Priscilla House 46,630 7,250 46,630 2A Windmill Hill Rd. 3-62 68A* Windmill Hill Rd. 3-62 4,120 7,250 18A Windmill Hill Rd. 3-63 15,440 73,440 1,197.07 Wilcox, Clayton C. Camp 8,820 8,820 .38A Stone Pond 20-34 6,740 15,560 253.63 Willard, Ralph E. & Gladys B. House 25,610	& Van Hoogen, Allen E.	·			
26.3A Windmill Hill 3-61 17,570 83,270 1,357.30				41,430	675.31
Whitney, Edward & Millicent House, Garage & Shed 62,940 1.75A Main St. 17-13 12,150 75,090 1,223.97 Whitney, Priscilla House 46,630 2A Windmill Hill Rd. 3-62 7,250 68A* Windmill Hill Rd. 3-62 4,120 18A Windmill Hill Rd. 3-63 15,440 73,440 1,197.07 Wilcox, Clayton C. Camp 8,820 .38A Stone Pond 20-34 6,740 15,560 253.63 Willard, Ralph E. & Gladys B. House 25,610	Whitney, David K. & Norma				
1.75A Main St. 17-13 12,150 75,090 1,223.97				83,270	1,357.30
Whitney, Priscilla House 46,630 2A Windmill Hill Rd. 3-62 7,250 68A* Windmill Hill Rd. 3-62 4,120 18A Windmill Hill Rd. 3-63 15,440 73,440 1,197.07 Wilcox, Clayton C. Camp 8,820 .38A Stone Pond 20-34 6,740 15,560 253.63 Willard, Ralph E. & Gladys B. House 25,610	Whitney, Edward & Millicent			75 000	1 222 07
2A Windmill Hill Rd. 3-62 7,250 68A* Windmill Hill Rd. 3-62 4,120 18A Windmill Hill Rd. 3-63 15,440 73,440 1,197.07 7,250 1,197.07 7,250	Whitney Briggilla			75,090	1,223.97
68A* Windmill Hill Rd. 3-62 4,120 18A Windmill Hill Rd. 3-63 15,440 73,440 1,197.07 Wilcox, Clayton C. Camp 8,820 .38A Stone Pond 20-34 6,740 15,560 253.63 Willard, Ralph E. & Gladys B. House 25,610	Williney, Priscilla				
18A Windmill Hill Rd. 3-63 15,440 73,440 1,197.07 Wilcox, Clayton C. Camp 8,820 .38A Stone Pond 20-34 6,740 15,560 253.63 Willard, Ralph E. & Gladys B. House 25,610					
Wilcox, Clayton C. Camp 8,820 .38A Stone Pond 20-34 6,740 15,560 253.63 Willard, Ralph E. & Gladys B. House 25,610				73,440	1,197.07
.38A Stone Pond 20-34 6,740 15,560 253.63 Willard, Ralph E. & Gladys B. House 25,610	Wilcox, Clayton C.				
				15,560	253.63
4A Peterboro Rd. 7-49 11,600 37,210 616.52	Willard, Ralph E. & Gladys B.	House			
		4A Peterboro Rd. 7-49	11,600	37,210	616.52

NAME	DESCRIPTION	VALU-		AMOUNT
		ATION	VALUE	OF
				TAXES
Willard, Richard C.				
& Brenda H.	House	46,050		
	4A Peterboro Rd. 7-49A	11,600	57,650	939.70
Williams, Leonard & Impi	House, Garage & Shed	21,880		
	Cottage	5,760		
	2.36A Bonds Corner Rd. 7-61	8,960	36,600	606.58
Williams, Phyllis G.	House, Cottage, Barns & Shed	169,300		
	14A Gerry Rd. 7-53	19,430		
	136A* Gerry Rd. 7-53	20,240	208,970	3,406.21
Wills, M. Simson	House	58,460	00.040	
W 11 5 : 0	9A High Ridge Rd. 4-53C	22,480	80,940	1,319.32
Wold, Eunice C.	House	30,160	05.040	570.00
Malfa Albart D & Dantring C	.75A Lake Rd. 10-23	5,050	35,210	573.92
Wolfe, Albert B. & Beatrice E.	House & Barn	152,880	101 500	0.050.70
Mandhury D. Mann	29A Old Harrisville Rd. 6-54	28,640 35,640	181,520	2,958.78
Woodbury, B. Mason	House 2A Burpee Rd. 2-7A	8,120	43,760	713.29
Woodward, Barclay J. & Patricia	Mobile Home	3,000	43,760	713.29
Woodward, Barciay J. & Patricia	House	21,950		
	House — Incomplete	9,570		
	5A Dooe Rd. 4-64	11,600	46,120	751.76
Woodward, Frank	19.5A Off Charcoal Rd. 5-58	6,760	6,760	110.19
Woodward, Frank & Angelina	House & Garage	30,860	0,700	110.15
Woodward, Frank & Angerma	1.6A Old County Rd. 18-5	7,690		
	8A Peterboro Rd. 18-6	8,990	47,540	774.90
Woodward, Frederick X	571 7 5151 B 575 11d. 15 5	0,000	.,,	,,
& Betty	House, Barn, Garage & Shed	35,260		
,	1.4A Old County Rd. 18-5A	7,540	42,800	647.64
Woodward, Taimi	House, Garage & Shed	19,760		
	1.75A Bonds Corner Rd. 7-60	6,410	26,170	426.57
Woollett, Charles M.	25A Off Peterboro Rd. 8-13	12,110	12,110	197.39
Worcester, Dolores M.	House, Garage, Barn,			
	Apt. & Shed	66,250		
	4.5A Marlboro Rd. 6-62	11,240	77,490	1,263.09
Worcester, Dorothy	House, Garage & Shed	38,900		
	1.3A Church St. 16-7	6,020		
	Camp	2,480		
	9A Upper Jaffrey Rd. 6-25	14,790	62,190	1,013.70
Worcester, Dorothy	Garage & Storage Bldg.	63,960		
	Red Barn	1,570		
	1.6A Main St. 16-3	23,640	89,170	1,453.47
Worcester, Jeanne D.	House & Garage	44,080		
	1.9A Snow Hill Rd. 6-24	9,280	53,360	869.77
Wright, Thomas	House, Garages, Shed & Stable	116,270		
	4.6A Lake Rd. 13-6	17,110	404.000	0.407.70
Fatala aftitulash	.1A Lake Frontage 13-5	1,450	134,830	2,197.73
Estate of Wykeham-				
Fiennes, Pauline	1/ Int Countainer's Haves	0.000		
c/o Metcalf & Danforth, Inc.	1/2 Int. Caretaker's House 1/2 Int. 151A Snow Hill Rd. 6-18	6,320 45,990		
	½ Int. 151A Snow Hill Rd. 6-18	5,220		
	1/4 Int01A Lake Shore 10-16	180	57,710	940.67
	74 IIIL. UTA LAKE SHOTE 10-10	100	57,710	340.07

NAME	DESCRIPTION	VALU-	NET	AMOUNT
		ATION	VALUE	OF
				TAXES
Yankee, Inc.	Yankee Mail Room	24,190		
	.11A Main St. 16-4	7,660		
	Offices, Parking & Garage	78,260		
	Post Office Building	46,910		
	1.2A Main St. 16-35	27,840	184,860	3,013.22
Yankee, Inc.	139A Old Marlboro Rd. 1-16,18	52,420		
	50A Monument Rd. 7-75	30,090		
	Garage	6,740		
	21.8A Main St. 17-15A	27,030	116,280	1,895.36
Yankee, Inc.	3.8A Off Main St. 17-12A	2,760		
	.6A New Harrisville Rd. 16-33	6,960		
	Office Building	41,770		
	.49A Main St. 16-12	16,240		
	Townsend House & Barn	70,010		
	1.96A Main St. 17-15	23,900	161,640	2,634.73
Yeomans, Clinton B.	House, Barn & Shed	70,800		
	4.1A Lake Rd. 10-28	16,750		
	.02A Lake Frontage 10-3	870	88,420	1,441.25
Young, Jane S.	1/2 Int06A Lake Frontage 14-2	1,450		
	½ Int. Bathhouse	210		
	House, Barns & Sheds	142,270		
	7.5A Lake Rd. 11-7	32,990	176,920	2,912.64
Young, Jane S.	2.21A Lake Frontage 11-5	29,880		
	Bathhouse	5,810	35,690	581.75
Young, Mark T. & Rebecca	.63A Old Common Rd. 15-14	6,020	6,020	98.13
Owners Unknown	6A Off Marlboro Rd. 5-39A	0	_	_
	2A Off Monument Rd. 7-28	0	_	_

^{*} Current Land Use X Military Exemption

* CURRENT USE LAND

U.S. Government Land 227A

X Military Exemption

1980 CURRENT USE AND OTHER EXEMPTIONS

* CURRENT USE LAND: In 1980 there were 72 land owners with 6,865.91 acres in current use. The full assessment of this land is \$3,693,340. and the current use assessment is \$1,123,410. The difference due to the current use assessment is \$2,569,930. which represents in equivalent 1980 tax dollars												
EXPANDED ELDERLY exemption: totaled \$95,000. tax exempt valuation which represents in equivalent 1980 tax dollars												
SOLAR exemption: totaled \$12,080. tax exempt valuation which represents in equivalent 1980 tax dollars(\$196.90)												
MILITARY exemption: totaled 93 for a tax credit of												
Туре	Description	Valuation	Net Value	Equivalent 1980 Tax Dollars								
Town Property	Land 207.28A Buildings	275,150. 451,110.	726,260.	(\$11,838.04)								
Public School	Land 2A Buildings	46,400. 239,370.	285,770.	(\$4,658.05)								
Private Schools	Land 279.09A Dining/Kit. Dormitories All Other Buildings	476,940. 797,520. 498,330.	1,772,790.	(\$28,896.48)								
Religious Organization												
& Churches	Land 6.85A Buildings	82,440. 1,369,540.	1,451,980.	(\$23,667.27)								
Charitable Organizations	Land 358.18A Buildings	205,100. 134,530.	339,630.	(\$5,535.97)								
Societies	Land 1,195A	555,950.	555,950.	(\$9,061.99)								
State Gov. Agencies	Land 97.66A	67,310.	67,310.	(\$1,097.15)								

48,430.

48,430. (\$789.41)



VITAL STATISTICS



MARRIAGES RECORDED IN THE TOWN OF DUBLIN YEAR ENDING DECEMBER 31, 1980


		Place of	
Date	Name	Marriage	Residence
3-23	Jonathan S. Aldrich	Dublin	
3-23	Susan M. Rickerd	Dublin	Springvale, Me.
5-17	Michael T. Edick	Dublin	Springvale, Me.
9-17	Joanne Woodward	Dublin	Peterborough Dublin
F 01		Dinder	
5-31	Howard P. Burnham	Rindge	Dublin
F 01	Martha S. Brummer	Dublin	Jaffrey Davids Co
5-31	John H. Bell	Dublin	Berkeley, Ca.
. =	Christina L. Germond	D 11:	Barrington, RI
6-7	Victor P. Murray	Dublin	Ipswich, Mass.
	Ethel M. Dukelow	D 11	Dublin
6-21	Robert L. Edick	Dublin	Jaffrey
	Mary J. Pickford		Dublin
7-4	Frank E. White	Dublin	Dublin
	Barbara J. White		Jaffrey
7-10	Walter Whetstone	Walpole	Dublin
	Terry S. Tole		Dublin
7-12	Stephen W. Throssel	Peterborough	Kent, Ohio
	Cornelia L. Pratt		Dublin
8-2	John M. Hartwell	Dublin	Dublin
	Patricia A. Edick		Dublin
8-16	Robert J. Bernier, Jr.	Dublin	Dublin
	Elizabeth A. King		Dublin
8-16	Phillip D. Little	Peterborough	Fort Worth, Tx.
	Deborah J. Bailey		Dublin
8-17	Richard S. Townsend	Dublin	Rindge
	Mary A. Mischke		Rindge
8-23	Glenn W. Johnson III	Dublin	Morristown, N.J.
	Carol B. Yeomans		Dublin
8-31	Donald T. Spaulding	Moultonboro	Dublin
	Elizabeth H. Teevan		Rockport, Mass.
9-13	Lucius R. Merritt	Dublin	Dublin
	Barbara E. Lane		Dublin
9-13	Richard J. Latti	Dublin	Dublin
	Sharon J. MacDonald		N. Swanzey
11-7	Peter B. Darrah	Marlborough	Dublin
	Rowena E. Bottomley		Marlborough
11-28	William H. Mann	Dublin	Islington, Ont. Canada
	Patricia L. Sewall		Dublin
12-31	John A. Rajaniemi	Dublin	Dublin
	Shirley M. Williams		Keene
	Circo J Mil. III Milatino		

BIRTHS RECORDED IN THE TOWN OF DUBLIN YEAR ENDING DECEMBER 31, 1980

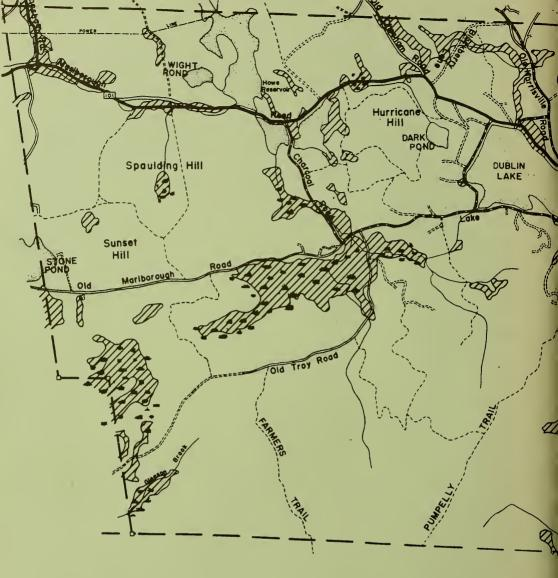
Mother's Maiden Name	Beth J. MacIver Diana Lake	Mary C. Lowry	Emilia Ianniello Wendy I. Brosch	Edyth A. Couture	Ann M. Morreale	Caryl A. Ayotte	Carol A. DeLaur	Elaine L. Lortie	Mary E. Querfurth	Karen E. Bowma	Rebecca W. MacPhersor	Ruth S. Bradstreet	Gail L. Chandler	Robin L. Forrest	Julia E. Crilley	Lois M. Dukelow	Margaret J. Ball	Lois A. Clark
Father's Name	Allan G. Pinney Jay C. Jacobs	Timothy R. Clark	Francis S. Talbot Martin C. Dayer III	John J. Raleigh	Wayne S. Hermanson	Robert F. Carroll, Jr.	Francis R. Silvestri	Curtis L. Burnham	Thomas H. Seaver	Jeffry W. Luebkeman	Gary T. Steinbach	Jon T. Graves	Francis E. Bartlett	John A. Beaton	Rafael G. Rohena	Ronald H. Parker	Stephen G. Bicker	James F. Meehan
Baby's Name	Molly Ola Pinney Hannah Margaret Jacobs	Daniel Coman Clark	Tashin Tahnam Talbot Jeffrey Martin Rrasmus Duver	Patrick Gilrain Raleigh	Erika Ann Hermanson	Corey Robert Carroll	Lisetta Jane Silvestri	Emily Claire Burnham	Sarah Seaver	Erin Kathleen Luebkeman	Nathan Bennett Steinbach	Jon Bradstreet Graves	Andrew Christopher Bartlett	Rachel Joy Beaton	Richard Carroll Rohena	Jeffrey Ronald Parker	Stephen Joel Bicker	Eileen Margaret Meehan
Place	Keene Peterborough	Peterborough	Dublin Peterborough	Peterborough	Keene	Peterborough	Peterborough	Peterborough	Peterborough	Peterborough	Dublin	Peterborough	Peterborough	Keene	Peterborough	Peterborough	Keene	Peterborough
Date	1-2	2-11	2-16 3-8	5-23	8-9	6-19	7-25	7-26	8-1	6-8	9-11	9-30	10-13	10-20	10-26	11-5	12-22	12-22

DEATHS AND BURIALS RECORDED AT DUBLIN, N.H. FOR THE YEAR ENDING DECEMBER 31, 1980

Age	81	99	80	9	97	74	84	69	35	74	22	25	24	80
Place of Burial		Temple	Dublin	Dublin	Durham, Maine	Dublin	Jaffrey	Keene	Jaffrey	Dublin	Dublin			Dublin
Name	Ruth Hattie Sweet	Madelyn Laura Quinn	John L. Marlowe	Mary Haskins	Lester Steele McKenzie	Harriet H. Gillespie	Mary Riley Giblin	Perley J. Boyea, Sr.	Maria E. Koskela	Charles T. Gillespie	Nancy MacGrath	William Russell Peabody	Anthony Anable, Jr.	Charles E. McKeen
Place of Death	Peterborough	Dublin	Peterborough	Keene	Manchester	Peterborough	Peterborough	Dublin	Westmoreland	Peterborough	New York, Queens	Peterborough	Peterborough	Keene
Date	1-19	1-23	3-6	3-8	3-8	2-5	5-29	6-4	8-9	7-19	8-21	8-24	9-28	12-13







Selectmen Dublin, N. H. 03444

> MinarxX Library University of New Hampshire Durham, N. H. 03824

Bulk Rate U.,S. Postage Paid Dublin, N. H. 03444

Permit No. 8