NHamp 352.07 D32 1978

ANNUAL REPORTS DEERING New Hampshire 1978



The election of Town Officers will be held Tuesday, March 13, 1979, from 12:00 p.m. (Noon) to 6:00 p.m. (Article 1), and the business meeting of the Town from Article 2 forward will begin at 7:30 p.m., both at the Town Hall in Deering (by authority of vote of the Town at the 1976 Annual Meeting). While non-resident taxpayers are not authorized to vote, they will be welcome at the business session of the Town Meeting on Tuesday, March 13 at 7:30 p.m.


The Board of Selectmen

Howard E. Whitney

This year's Town Report is dedicated to Howard E. Whitney who has been serving the community for over 50 years with diligence and devotion. Howard, who will be 79 years young on March 8th, has held the following offices -- Supervisor of the Checklist, Town Auditor, Road Agent - 10 years, Tax Collector - 20 years, Town Moderator - 20 years, Representative - two terms and Ballot Clerk.

Besides his active service to the Town, Howard also found time to participate in other activities as being Master and Lecturer of the Wolf Hill Grange, Treasurer of Deering Fish & Game Club, Treasurer and Chairman of the Deering Old Home Day Association and Committee, Treasurer Deering Improvement Assn., Auditor for Deering Community Federal Credit Union and Moderator of Deering Community Church.

Howard now resides on Route 149 with his lovely wife Marguerite.

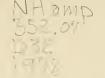


ANNUAL REPORTS

DEERING

New Hampshire

1978



SCHEDULE OF TOWN OFFICERS AND COMMITTEE MEETINGS

The Town Offices and Committee Functions are held at the Deering Town Hall.

Deering Town Hall Telephone Number - 464-3248

Board of Selectmen - 2nd & 4th Mondays - 7:00 p.m. to 9:00 p.m.

Town Clerk - Wednesdays - 9:00 a.m. to 1:00 p.m.

1st Saturday of each month - 9:00 a.m. to 12:00 p.m.

Tax Collector - 1st Saturday of each month - 9:00 a.m. to 12:00 p.m.

Planning Board - 2nd Wednesday of each month at 7:30 p.m.

Conservation Commission - 3rd Monday of each month at 7:30 p.m.

EMERGENCY NUMBERS - TOWN OF DEERING

Hillsboro Fire Department
and Hillsboro Rescue Squad

Weare Fire Department
and Weare Rescue Squad

Deering Police

Animal Control Officer

464-3466

ALPHABETICAL LISTING

Appraisals of Real Property	56
Auditors' Certificate	45
Bicentennial Committee Financial Report	41
Bicentennial Committee & Historian Report	48
Budget	9
Central New Hampshire Regional Association Report	46
Comparative Statement	12
Conservation Commission Report	45
Detailed Statement of Payments	27
Financial Report - Balance Sheet, Receipts & Payments	17
Fire Department Report	47
Forest Fire Warden's Report	49
Health Officer's Report	47
Highway Department Report	31
Highway Safety Committee Report	35
Library Report	39
Minutes of the 1978 Town Meeting	51
Planning Board Report	50
Police Department Report	41
Revenue Sharing Report	25
Schematic Diagram of Town Government	55
Selectmen's Report	3
Special Town Hall Account	25
Statement of Appropriations & Taxes Assessed & Tax Rate	14
Summary Inventory of Valuation	14
Tax Collector's Report	21
Town Clerk's Report	25
Town Officers List	2
Town Property Schedule	21
Treasurer's Report	26
Trustees of Trust Funds Report	36
Vital Statistics	42
Warrant	4

TOWN OFFICERS

(Dates Show When Term Expires)

Moderator - George Wolf (1980)

Selectmen - Whitney S. Yeaple, Chairman (1979) - Roland F. Cote (1980) - Thomas G. Allen (1981)

Town Treasurer - Clara T. Rich (1979)

Town Clerk - Eleanor Fitzpatrick (1979)

Tax Collector - Eleanor Fitzpatrick (1979)

Overseer of the Poor - Board of Selectmen

Highway Agent - Gordon W. Rich Jr. (1979)

Supervisors of the Check List - Gladys Snow, Chairman (1984) - Evelyn Marotta (1980) - Hazel McAlister (1982)

Ballot Clerks - Barbara Clark, Alice Kulbacki, Ruth Wolf, Howard Whitney

Auditors - Marjorie Heath (1979) - Marjorie Campbell (1979)

Library Trustees - Joan Burke (1979) - Peggy Nugent (1980) -Virginia Bittenbender (1981)

Trustees of the Trust Funds - Joan Hemenway, Chairwoman (1979) Katina Greene (1979) - Edna Yeaple (1980)

Police Chief - Willard A. Campbell (1979)

Fire Chief - Jerry Cilley (1979)

Forest Fire Warden - William J. Dumais (1979)

Surveyor of Wood & Lumber - Board of Selectmen

Health Officer - Dr. James M. Carew (1979)

Planning Board - Robert P. Nugent, Chairman (1983) - Beverly Yeaple, Secretary (1983) - John Snow (1979) - Ronald Elliott (1980) - John P. Ramsay (1981) - David Feather (1982) -Thomas G. Allen, ex-officio (1979); Alternates: Jay Taft (1979) Winthrop Bartlett (1980)

Conservation Commission - Frank Perreault, Chairman (1980) - Marguerite Dutton (1979) - Louise Crossman (1979) - William S. Kulbacki (1979) - Ellen Wawrzynski (1980) - Neale Bacon (1981) - Mary Pierce (1981)

Town Historian - Marjorie Heath

Director of Civil Defense - Michael Margulies

Animal Control Officer - Theodore Garfield (1979)

Representatives to the Central N.H. Regional Planning Commission - Marguerite Dutton - Robert P. Nugent

Deering Highway Safety Committee - Willard A. Campbell, Chairman (1979) - Gordon W. Rich Jr. (1979) - Gordon Rich Sr. (1981) - Rollande Cote (1981) - Doris E. Beane (1980) - John Snow (1980)

SELECTMEN'S REPORT

We are pleased to point out that 1978 has been, in our opinion, a good year for the Town of Deering. The tax rate for the last three years has been stable and this year it was a little lower than previously. However, due to many factors this fortunate situation cannot continue. The new building program of the Hillsboro-Deering Cooperative School, increased material costs of the highway department, higher fuel oil and utility costs, increased insurance costs -- all mitigate against this eventuality.

During the year there was more work done to renovate the town hall. Much of the old wiring has been replaced and additional furniture and equipment have been purchased. The front stairway as well as the Town Clerk and Tax Collector's office has been refurbished. Currently the old Selectmen's office on the ground floor is being converted into a serviceable kitchenette.

We believe that the Highway Department has done an excellent job in keeping the roads open under the very adverse weather conditions of this and last year. We anticipate that the Town will be obliged to provide hospitalization insurance for the employees of the Highway Department. Then too, sub-divisions may require more road maintenance. At this point we should like to commend Gordon (Skip) Rich for oustanding service to the Town in his capacity as Road Agent during the past six years.

We would like to emphasize that the law requires that Property Inventory Forms be filed by April 15th. Delinquents will be subject to a penalty and will forfeit any right of appeal. The Inventory Form is enclosed with each Annual Town Report. New applicants for Open Space however, must request the appropriate form from the office of the Selectmen.

The ordinance concerning abandoned vehicles as well as the ordinance prohibiting overnight parking on Town roads from November 1st to April 1st are still in effect.

We urge each property owner who has had his property surveyed to submit a copy of his map to the Selectmen. This will enable us to keep the Town Tax Map current.

It is our hope that the Town will continue to grow, but in an orderly, planned manner, so that Deering will retain its rural quality.

Respectfully,

WHITNEY S. YEAPLE THOMAS G. ALLEN ROLAND F. COTE

Town of Deering

State of New Hampshire

TOWN WARRANT

To the inhabitants of the Town of Deering in the County of Hillsborough, in said State, qualified to vote in Town Affairs, GREETINGS:

You are hereby notified to meet at the Town Hall in said Deering on Tuesday, the 13th day of March next, at 12:00 P.M. (Noon) to act upon the following subjects:

Article 1. To choose all necessary Town Officers for the ensuing year. Polls will open at 12:00 P.M. (Noon) and will remain open until 6:00 P.M. (The polls may be continued to be open following the above hour by vote of the Meeting, but may not be closed before the hour of 6:00 P.M. - RSA 39:2).

Article 2. To see if the Town will vote to adopt the Floodplain Building and Development Regulations as proposed by the Planning Board? (Ballot Question).

Additionally, pursuant to RSA 39:2a and the vote of the Town at the March 8, 1976 Annual Meeting, you are hereby notified that Article 3 through 28 will be taken up at 7:30 P.M.

(All Articles hereinafter are submitted by the Selectmen unless otherwise noted.)

Article 3. To see if the Town will vote to accept the reports of the Town Officers, Agents, Committees, and Auditors for the year 1978.

Article 4. To see if the Town will vote to raise and appropriate the following sums of money: Town Officers Salaries \$9800.; Town Officers Expenses \$9500.; Election and Registration \$500.; Town Buildings and the purchase of office equipment \$5500.; Social Security Payments \$3500.; Insurance \$7800.; Damages and Legal Expenses \$1000.; Dog Expenses \$400.; Dumps and Trash Removal \$8250.; Vital Statistics \$25.; Street Lighting \$1600.; Library \$35.; Town Poor \$1000.; Old Age Assistance \$1000.; Aid to Permanently and Totally Disabled \$1000.; Cemetery Care \$1000.; and to raise and appropriate such sums of money as may be necessary to defray Town charges for the year 1979 or to take any other action relating thereto.

Article 5. To see if the Town will vote to authorize the Selectmen to borrow money in anticipation of taxes.

Article 6. To see if the Town will vote to authorize the Selectmen to auction property taken by Tax Collector's Deeds, in accordance with the provisions of RSA 80:42.

Article 7. To see if the Town will vote to continue membership in the Central New Hampshire Regional Planning Commission and raise and appropriate the sum of \$540. for the Town's share of the operating costs of said Commission, or to take any other action relating thereto.

Article 8. To see if the Town will vote to raise and appropriate the sum of \$400. for the current operating expenses of the Planning Board and the sum of \$250. for the current operating expenses of the Conservation Commission, or to take any other action relating thereto.

Article 9. To see if the Town will vote to raise and appropriate the sum of \$500. for continuing and making corrections to the Town Tax Map, which is required by RSA 31:95a, or to take any other action relating thereto.

Article 10. To see if the Town will vote to raise and appropriate the sum of \$9500. for the Police Department, the sum of \$4000. for the Fire Department, and the sum of \$200. for Civil Defense, or to take any other action relating thereto.

Article 11. To see if the Town will vote to raise and appropriate the sum of \$200. for the support of the Hillsboro Rescue Squad and the sum of \$100. for the Weare Rescue Squad, or to take any other action relating thereto.

Article 12. To see if the Town will vote to raise and appropriate the sum of \$200. as the Town's share of the Hillsboro District Nursing Association, or to take any other action relating thereto.

Article 13. To see if the Town will vote to raise and appropriate the sum of \$3500. to continue the renovations of the Town Hall, or to take any other action relating thereto.

Article 14. To see if the Town will vote to raise and appropriate the following sums of money for Highway purposes: (1) \$47,500. for Road Maintenance; (2) \$16,000. for the General Expenses of the Highway Department; (3) \$9000. for Road Sealing; and to raise by State Grant, Highway Subsidy, and appropriate the sum of \$13,353.90 to be used for the maintenance of Town Highways under the provisions of RSA 241:14 as amended; and to further raise by State Grant, Highway Subsidy, and appropriate the sum of \$8,658.10 to be used for the maintenance of Town Highways under the provisions of RSA 214:15 as amended, or to take any other action relating thereto.

Article 15. To see if the Town will vote to raise and appropriate the sum of \$1240.02 to secure Town Road Aid (State Share \$8266.78) or to take any other action relating thereto.

Article 16. To see if the Town will vote to raise and appropriate the sum of \$30,000. for the construction of a new Town Garage, or to take any other action relating thereto.

Article 16a. To see if the Town will vote to raise and appropriate the sum of \$30,000. for the construction of a new Town Garage, and to raise such sum by the issuance of bonds or notes under and in compliance with the provisions of Chapter 33, as amended, New Hamsphire Revised Statutes Annotated (Municipal Finance Act), and to authorize the Selectmen to determine the date and place of payment of such bonds or notes and to determine the rate of interest thereon, and to take such steps as may be necessary to negotiate such bonds or notes as shall be to the best interests of the Town, or to take any other action relating thereto.

Article 17. To see if the Town will vote to raise and appropriate the sum of \$2000. as the Town's share of a Communication Dispatch Center to be located in the Town of Hillsboro, to serve the Town's Police and Fire departments, or to take any other action relating thereto.

Article 18. To see if the Town will vote to raise and appropriate the sum of \$5000. for a Highway Equipment Capital Reserve Fund and authorize the withdrawal of this sum for this purpose from the Revenue Sharing Fund established under the provisions of the State and Local Assistance Act of 1972, or to take any other action relating thereto.

Article 19. To see if the Town will vote to raise and appropriate the sum of \$5000. for a Fire Truck Capital Reserve Fund and authorize the withdrawal of this sum for this purpose from the Revenue Sharing Fund established under the provisions of the State and Local Assistance Act of 1972, or to take any other action relating thereto.

Article 20. To see if the Town will vote to appropriate and authorize withdrawal from the Revenue Sharing Fund established under the provisions of the State and Local Assistance Act of 1972 for use as setoffs against budget appropriations in the amount indicated; and, further to authorize the Selectmen to make pro-rata reductions in the amounts if estimated entitlements are reduced, or to take any other action relating thereto.

Appropriation Road Maintenance Estimated Amount \$ 3,300.

Article 21. To see if the Town will vote to appropriate and authorize withdrawal from the Revenue Sharing Fund established under the provisions of the State and Local Assistance Act of 1972

for use as setoffs against budget appropriations in the amount indicated; and further to authorize the Selectmen to make pro-rata increases in the amounts if estimated entitlements are increased or pro-rata reductions in the amounts if the estimated entitlements are reduced, or to take any other action relating thereto.

Appropriation
Town Hall Renovations
Road Maintenance

Estimated Amount
\$ 3,500.

9,800.

\$13,300.

Article 22. To see if the Town will vote to rescind the adoption of the building permit ordinance adopted under Article 30 at the March 12, 1968 Annual Town Meeting, and as subsequently amended, and in place thereof, adopt the following new Building Permit Ordinance in accordance with the Provisions of N.H. RSA 31:39 and N.H. RSA 156

Town of Deering Building Permit Ordinance

Section 1. The Board of Selectmen shall be the Building Inspector for the Town of Deering.

Section 2. No person, firm or corporation shall erect, construct, enlarge, alter, improve, move or demolish any building or structure within the Town of Deering without first obtaining a separate building permit for each building or structure from the Board of Selectmen.

Section 3. Any person, firm or corporation violating the provisions of this ordinance shall be subject to a fine of \$10.00 and each day's neglect to obtain such a permit shall constitute a separate offense.

Section 4. Appeals shall be as provided in N.H. RSA 156:4a, b and c.

or to take any other action relating thereto.

Article 23. To see if the Town will vote to authorize the Selectmen to apply for and accept grants of Federal or State Aid, or both, relative to disasters, civic improvement, highway safety, and the detection, deterrence and apprehension of crime or criminals, any or all, as may be available, and to do all things necessary to carry out this Article, or to take any other action relating thereto.

Article 24. To see if the Town will vote to authorize the Board of Selectmen to accept or purchase on behalf of the Town any Federal or State surplus fire or highway equipment, or to take any other action relating thereto.

Article 25. To see if the Town will vote to authorize the Selectmen to trade, sell or otherwise dispose of any surplus Town property, or to take any other action relating thereto.

Article 26. To see if the Town will vote to authorize the Selectmen to grant a franchise to erect, install and maintain in, under, or over streets, highways, and other public ways of the Town, wires, cable, and other equipment related to the delivery of enhancement of television signals and other electrical impulses in accordance with New Hampshire Law RSA 53-C:1 (Supp. 1974)., or to take any other action relating thereto.

Article 27. To see what photograph or picture the Town will vote to place on the cover of the next annual Town Report, or to take ony other action relating thereto.

Article 28. To transact any other business that may legally be brought before this meeting.
Given under our hands and seals, the Sixth day of February, 1979.

WHITNEY S. YEAPLE THOMAS G. ALLEN ROLAND F. COTE SELECTMEN OF DEERING

A True Copy, Attest:

WHITNEY S. YEAPLE
THOMAS G. ALLEN
ROLAND F. COTE
SELECTMEN OF DEERING

DEERING TOWN BUDGET

APPROPRIATIONS AND ESTIMATES OF REVENUE FOR

THE ENSUING YEAR JAN. 1, 1979 TO DEC. 31, 1979

PURPOSE OF	Appro.	ACTUAL Expend.	Appro. Ensuing
APPROPRIATION	Previous	Previous	YEAR
	YEAR	YEAR	1979
General Government:			
Town officers' salaries	\$ 9,500.00		
Town officers' expenses	8,500.00	8,500.00	^,500.00
Election & Reg. expenses	800.00	713.60	500.00
Town Hall & other Town Bldgs.	5,000.00	4,991.50	5,500.00
Protection of Persons & Prop.:			
Police Department	9,500.00	9,171.09	9,500.00
Fire Dept., inc. forest fires	4,000.00	4,000.00	4,000.00
Planning & Zoning	300.00	729.07	400.00
Damages by dogs	400.00	388.00	400.00
Insurance	5,000.00	5,216.00	7,800.00
Civil Defense	200.00		200.00
Conservation Commission	250.00	251.07	250.00
Health Dept.: Hospital - Amb.	300.00	300.00	300.00
Vital Statistics	25.00	25.00	25.00
Town Dump & Garbage Removal	8,250.00	8,072.00	8,250.00
Cont. Val. Mental Health	350.00	350.00	200.00
Hillsboro Dist. Nurse Assoc.			200.00
Highways & Bridges			
Town Road Aid	1,123.17	1,833.17	1,240.02
Town Maintenance	38,000.00	41,041.49	47,500.00
Street Lighting	1,500.00	1,213.77	1,600.00
Gen. exp. Highway Dept.	15,000.00	15,273.15	16,000.00
Road Sealing	9,000.00	9,000.00	9,000.00
Highway Subsidy	13,800.25	13,800.25	13,353.90
Add. Highway Subsidy	7,904.87	7,905.65	8,658.10
Duncan Fund	13,363.75	4,870.45	12,444.96
Library	35.00	35.00	35.00
Public Welfare:			
Town Poor	1,200.00	234.00	1,000.00
Old Age Assistance	1,000.00	463.77	1,000.00
Aid to perm. & totally disabled	1,000.00	531.93	1,000.00
Public Service Enterprises:			
Cemeteries	500.00	500.00	1,000.00
Unclassified:			

Damages & Legal expenses Advertising & Regional Assoc. Emp. Retirement & Soc. Sec.	1,000.00 497.00 3,300.00	1,181.76 497.00 2,779.67	1,000.00 540.00 3,500.00
Capital Outlay: Tax Map Town Hall Renovations Police Cruiser Town Garage Communication Dispatch Center	2,500.00 3,500.00 9,100.00	1,636.86 3,500.00 9,074.25	500.00 3,500.00 30,000.00 2,000.00
Pay. to Capital Reserve Funds: Fire Truck \$5000., High. Equip.	\$5000.		10,000.00
Sub-Total County Taxes School Taxes	\$175,699.04 22,500.00 223,000.00	\$167,687.00 25,903.71 224,107.72	\$221,496.98 27,000.00 271,000.00
TOTAL Appropriations	\$421,199.04	\$417,698.43	\$519,496.98

			Est.
	Est.	ACTUAL	REVENUE
SOURCES OF	REVENUE	REVENUE	Ensuing
REVENUE	Previous	Previous	Year
	YEAR	YEAR	1979
From Local Taxes:			
Resident Taxes	\$ 5,510.00		
Yield Taxes	11,050.00	10,766.60	4,000.00
Interest on Delinquent Taxes	1,600.00	1,982.99	1,800.00
Resident Tax Penalties	55.00	76.00	50.00
Inventory Penalties		1,531.25	200.00
Land Use Change Tax	10,007.00	10,966.80	
From State:			
Meals & Rooms Tax	5,295.00	5,294.50	5,295.00
Interest & Dividends Tax	9,811.00	9,811.26	9,800.00
Savings Bank Tax	433.00	432.74	433.00
Highway Subsidy	21,705.00	21,468.13	22,012.00
Town Road Aid	,	1,349.00	8,266.78
Class V High. Maint.	13,363.75	13,325.10	12,444.96
Reimb a/c State-Fed. Forest Land		151.20	145.00
Reimb. a/c Forest Fires	15.00	1.88	
Reimb. a/c Crime Comm	- 440.00		
Police Cruiser	3,640.00		
Equipment	710.00		
Reimb. a/c Business Profits Tax	663.00	661.68	663.00

From Local Sources, Ex. Taxes								
Motor Vehicle Permit Fees	18,000.00	21,117.80	20,000.00					
Dog Licenses	790.00	908.00	850.00					
Buis. Licenses, Permits & Filing Fe-	es 300.00	284.00	250.00					
Rent of Town Prop.	190.00	190.00	100.00					
Interest Received on Deposits	4,000.00	1,875.60	1,800.00					
Income from Trust Funds	196.00	196.73	197.00					
Income from Departments	316.00	531.57	300.00					
Insurance Rebate	196.00	196.00						
Refunds		94.21						
Receipts other than Current Revenue:								
Revenue Sharing Fund	15,500.00	15,500.00	13,300.00					
Anti Recession Fund	162.00	162.00						
TOTAL Revenues & Credits	\$123,658.75	\$129,671.81	\$107,506.74					

COMPARATIVE STATEMENT OF APPROPRIATIONS AND EXPENDITURES

FISCAL YEAR ENDED DECEMBER 31, 1978

OVER	\$ 107.50	40 50	33		20.00		00			00	3,041.49	273.15		23	237.77	55	00	
UNEX-	€4	86.4	520.33	1.8		12.0	200.00			178.00				286.23		8,454.65	639.00	
Expendi- Tures	\$ 9,607.50 8,500.00	713.60	2,779.67	4,000.00	5,216.00	388.00		729.07	25.00	8,072.00	41,041.49	15,273.15	0,000.00	1,213.77	21,705.90	4,870.45	1,833.17	35.00
TOTAL AMT. AVAILABLE	\$ 9,500.00 8,500.00	800.00	3,300.00	4,001.88	5,196.00	400.00	200.00	729.07	25.00	8,250.00	38,000.00	15,000.00	6,000.00	1,500.00	21,468.13	13,325.10	2,472.17	35.00
RECEIPTS & REIMBURS.	₩	190.00	260.00	1.88	196.00			429.07							*21,468.13	13,325.10	1,349.00	
APPROPRI- ATIONS	\$ 9,500.00	800.00	3,300.00	4,000.00	5,000.00	400.00	200.00	300.00	25.00	8,250.00	38,000.00	15,000.00	6,000.00	1,500.00	21,468.13		1,123.17	35.00
TITLE OF APPROPRIATION	Town Officers' Salaries Town Officers' Expenses	Election and Registration Town Buildings and Maintenance	Social Security Police Department	Fire Department	Insurance Demograph of I and Evapores	Damages and Legal Expenses Dog Expenses	Civil Defense	Planning Board	Vital Statistics	Dump Operations	Town Maintenance	General Expenses, Highway Dept.	Road Sealing	Street Lights	Highway Subsidy	Duncan Fund (Class V)	Town Road Aid	Library

											3,861.67	
966.00	536.23	468.07		1.43		863.14			20.50	25.75	\$ 14,547.02 \$	3.861.67
234.00	463.77	531.93	500.00	251.07	497.00	1,636.86	350.00	300.00	3,500.00	9,074.25	\$167,687.00	
1,200.00	1,000.00	1,000.00	500.00	252.50	497.00	2,500.00	350.00	300.00	3,520.50	9,100.00	\$178,372.35	
				2.50					20.50		\$ 16,274.05	
1,200.00	1,000.00	1,000.00	500.00	250.00	497.00	2,500.00	350.00	300.00	3,500.00	9,100.00	\$162,098.30	
Public Relief	Old Age Assistance	A. P. T. D.	Cemeteries	Conservation Commission	Regional Planning Commission	Tax Map	Contoocook Valley Mental Health	Rescue Squads	Town Hall Renovations	Police Cruiser	TOTALS	

NET UNEXPENDED BALANCE

\$ 10,685.35

SUMMARY INVENTORY OF VALUATION

TAX YEAR 1978

		Valuation
Land - Improved and Unimproved		\$ 5,788,435
Buildings		5,427,700
Public Utility - Electric		397,600
House Trailers, Mobile Homes & Travel T	railers	,
Asessed as Personal Property	(89)	490,580
1 ,	` ′	
TOTAL Valuation before Exemptions	Allowed	\$12,104,315
Elderly Exemptions (20)		100,000
NET Valuation on which Tax Rate i	s Computed	\$12,004,315
Utilities: Public Service Co. of N.H.	^	397,600
Number of Inventories Distributed in 19	78 718	
Number of Inventories Returned in 1978	541	
Number of Individuals Applying for Elder	ly Exemption	1978 20
Number of Individuals Granted Elderly	Exemption 197	8 20
Number of Property Owners granted Cur-	rent	
Use Exemption in 1978 and Total Acres		
	OWNERS	Acres
Farm Land	2	405
Wetland		229.5
Forest Land	74	7934.8
Wild Land	15	1244.34
TOTAL Assessed Value of Land Under		
no	rmal assess.	C.U. assess.
Current Use	3,150,738	684,300
annaurio ani		

CERTIFICATE

This is to certify that the information contained in this report was taken from official records and is correct to the best of our knowledge and belief.

September 25, 1978

THOMAS G. ALLEN WHITNEY S. YEAPLE ROLAND F. COTE SELECTMEN OF DEERING

STATEMENT OF APPROPRIATIONS AND TAXES ASSESSED

FOR THE TAX YEAR 1978

Appropriations

General Government:
Town officers' salaries \$ 9,500.00
Town officers' expenses \$ 8,500.00
Election and Registration expenses \$ 800.00

Town Hall and other Buildings expenses	5,000.00
Protection of Persons and Property:	
Police department	9,500.00
Fire department, inc. forest fires	4,000.00
Planning and Zoning	300.00
Damages by dogs	400.00
Insurance	5,000.00
Civil Defense	200.00
Conservation Commission	250.00
Health: Ambulance	300.00
Vital Statistics	25.00
Town Dump and Garbage Removal	8,250.00
Contoocook Valley Mental Health	350.00
Highways and Bridges: Town Road Aid	1,123.00
Town Maintenance	38,000.00
Street Lighting	1,500.00
General expenses of highway department	15,000.00
Road Sealing	9,000.00
Highway Subsidy	·
Additional Highway Subsidy	13,800
Libraries:	7,905.00 35.00
Public Welfare: Town poor	
	1,200.00
Old age assistance	1,000.00
Aid to permanently and totally disabled	1,000.00
Public Service Enterprises: Cemeteries	500.00
Unclassified: Damages and legal expenses	1,000.00
Advertising and regional assoc Central N.H. Regional	497.00
Employees' retirement and Social Security	3,300.00
Tax Map - Art. 9	2,500.00
Town Hall renovations - Art. 11	3,500.00
Police Cruiser - Art. 14	9,100.00
TOTAL APPROPRIATIONS	\$162,335.00
SOURCES OF REVENUE	
Resident Taxes	5,510.00
Yield Taxes	11,050.00
Interest on Delinquent Taxes	1,600.00
Resident Tax Penalties	55.00
Land Use Change Tax	10,007.00
From State: Meals and Rooms Tax	5,295.00
Interest and Dividends Tax	9,811.00
Savings Bank Tax	433.00
Highway Subsidy & Add'l Subsidy	21,705.00
Reimb. a/c State-Federal Forest Land - Vincent Forest	151.00
Reimb. a/c Fighting Forest Fires	15.00
Reimb. a/c Crime Comm Police Cruiser	3,640.00
Reimb. a/c Crime Comm Equipment	710.00
From Local Sources Except Taxes:	/10.00
Dog Licenses	790.00
Business Licenses, Permits and Filing Fees	300.00
The state of the s	300.00

Rent of Town Property Interest Received on Deposits Income from Trust Funds Income from Departments Motor Vehicle Permit Fees Insurance Rebate Receipts other than Current Revenue: Revenue Sharing Funds Anti-Recession Fund			190.00 4,000.00 196.00 316.00 18,000.00 196.00 15,500.00 162.00
TOTAL REVENUES AND CRE Total Town Appropriations Total Revenues and Credits	DITS		\$109,632.00 \$162,335.00 109,632.00
Net Town Appropriations Net School Appropriations County Tax Assessments	52,703.00 226,378.00 25,830.00		
Total of Town, School and County DEDUCT Total Business Profits Tax Re ADD War Service Credits ADD Overlay	304,911.00 663.00 4,350.00 8,316.00		
Property Taxes To Be Raised Less War Service Credits			\$316,914.00 4,350.00
TOTAL TAX COMMITTMENT			\$312,564.00
TAX RATES	1977	1978	
Town School District County	.53 1.99 .18	.55 1.88 .21	
Average Rate	2.70	2.64	

CERTIFICATE

This is to certify that the information contained in this report was taken from official records and is correct to the best of our knowledge and belief.

September 25, 1978

ROLAND F. COTE THOMAS G. ALLEN WHITNEY S. YEAPLE

SELECTMEN OF DEERING

FINANCIAL REPORT OF THE TOWN OF DEERING

Fiscal Year Ended December 31, 1978

ASSETS

Cash: In hands of treasurer In hands of officials - tax collector	\$121,177.47 10.00	
TOTAL		\$121,187.47
Unredeemed Taxes: Levy of 1977	2,773.25	
Levy of 1976	939.42	
Levy of 1975	92.73	
Previous Years	346.27	
TOTAL		4,151.67
Uncollected Taxes: Levy of 1978,		
Including Resident Taxes	40,236.42	
Levy of 1977	110.50	
Levy of 1976	385.81	
Previous Years	613.51	
TOTAL		41,346.24
GRAND TOTAL		\$166,685.38
Current Surplus, December 31, 1977	\$5,011.37	
Current Surplus, December 31, 1978	16,869.55	
Increase of Surplus	11,858.18	
LIABILITIES		
Accounts Owed by the Town:		
Unexpended Revenue Sharing Funds	\$ 322.95	
Due to State: 2% Bond & Debt	0	
Retirement Taxes	2,210.08	
(Uncollected \$235.82) (Collected - not	,-	
remitted to State reas. \$1,974.26)		
Yield Tax Deposits (Escrow)	3,000.00	
School District Tax Payable	135,828.15	
Other Liabilities - Unexpended Class V	,,,,,,,,,,,,,,,,,,,,,,,,,,,,,,,,,,,,,,,	
Highway Funds	8,454.65	
TOTAL LIABILITIES		\$149,815.83
Current Surplus		16,869.55
Carpan Carpan		
GRAND TOTAL		\$166,685.38

RECEIPTS

Current Revenue: From Local Taxes: (Collected and remitted to Treasurer) Prop. Taxes 1978	\$287,164.35	
Resident Taxes 1978 Yield Taxes 1978	5,020.00 10,766.60	
Total Current Year's Taxes Collected and Remitted		\$302,950.95
Property Taxes and Yield Taxes		
Previous Years		112,261.03
Resident Taxes Previous Years		560.00 1,982.99
Interest received on Delinquent Taxes Penalties: Resident Taxes		76.00
Tax Sales redeemed		5,629.05
Tax baies redecined		3,027.03
From State:		
For Highways and Bridges:		
For Town Road Aid		1,349.00
For Class V Highway Maintenance		13,325.10
Highway Subsidy		21,468.13
Interest and dividends tax		9,811.26
Savings Bank Tax		432.74
Reimbursement a-c State and Federal		151.20
forest lands		151.20
Fighting forest fires		1.88
Meals and Rooms Tax Reimb. a-c Business Profits Tax		5,294.50 661.68
Remo. a-c Business 110ms 1ax		001.00
From Local Sources, Except Taxes:		
Dog Licenses		908.00
Business licenses, permits and filing fees		284.00
Rent of town property		190.00
Interest received on deposits		1,875.60
Income from trust funds		196.73
Income from departments		531.57
Motor Vehicle permits 1978		21,117.80
TOTAL Current Revenue Receipts		\$501,059.21
Receipts Other than Current Revenue:		
Insurance adjustments	196.00	
Refunds	94.21	
Yield Tax Security Deposits	4,022.00	
Grants from U.S.A Revenue Sharing	12,866.00	
Interest on Revenue Sharing Funds	220.18	
Law Enforcement Assistance Act	5,216.77	
Old Checks issued and not returned	143.90	

TOTAL Receipts other than

Current Revenue		22,759.06
TOTAL Receipts from All Sources Cash on hand January 1, 1978		\$523,818.27 31,052.86
GRAND TOTAL		\$554,871.13
PAYMENTS		
Current Maintenance Expenses:		
Conoral Correspond		
General Government: Town officers' salaries	\$ 9,607.50	
Town officers' expenses	8,500.00	
Election and registration expenses	713.60	
Expenses Town Hall and Other	, 25100	
town buildings	4,991.50	
Protection of Persons & Property:	0.171.00	
Police department Fire dept., including forest fires	9,171.09 4,000.00	
Planning and Zoning	729.07	
Planning and Zoning Damage by dogs	388.00	
Insurance	5,216.00	
Conservation Commission	251.07	
Health: Health dept., incl. hospitals & amb.	650.00	
Vital statistics	25.00	
Town dumps and garbage removal	8,072.00	
Highways and Bridges: Sealing	9,000.00	
Town Road Aid	1,833.17	
Town Maintenance (summer \$14,050.60)		
(winter \$26,990.89)	41,041.49	
Street lighting	1,213.77	
General expenses of Highway Department Libraries	15,273.15 35.00	
Public Welfare: Old Age Assistance	463.77	
Town poor	234.00	
Aid to Permanently and Totally Disabled	531.93	
Public Service Enterprises: Cemeteries	500.00	
Unclassified: Damages and legal expenses	1,181.76	
Advertising and Regional Assoc.	497.00	
Taxes bought by town	6,090.12	
Discounts, Abatements and refunds	8,999.27	
Employees' Retirement and Soc. Sec.	2,779.67	
TOTAL Current Maintenance Expenses		\$141,988.93

TOTAL Current Maintenance Expenses

Capital Outlay: Highways & Bridges State Aid construction 26,576.35

Lands and buildings 3,500.00

New Equipment 9,074.25

Tax Maps	1,636.86	
TOTAL Outlay Payments		40,787.46
Payments to Other Govt. Divisions:		
Payments to State a-c Bond & Debt Retirement Taxes	905.84	
Taxes paid to County	25,903.71	
Payments to School District (1977 Tax	,,	
\$133,557.72) (1978 Tax \$90,550.00)	224,107.72	
TOTAL Payments to Other Govern-		
mental Divisions		250,917.27
TOTAL Payments for All Purposes		\$433,693.66
Cash on hand December 31, 1978		121,177.47
GRAND TOTAL		\$554,871.13

CERTIFICATE

This is to certify that the information contained in this report was taken from official records and is complete to the best of our knowledge and belief.

January 22, 1979

WHITNEY S. YEAPLE ROLAND F. COTE THOMAS G. ALLEN SELECTMEN OF DEERING

CLARA T. RICH TREASURER

SCHEDULE OF TOWN PROPERTY

AS OF DECEMBER 31, 1978

Description	Value
Town Hall, Lands and Buildings	\$ 41,500
Furniture and Equipment	8,500
Libraries, Lands and Buildings	2,500
Furniture and Equipment	50
Police Department, Equipment	12,700
Fire Department, Lands and Buildings	15,510
Equipment	4,300
Highway Department, Lands and Buildings	1,000
Equipment	70,000
Materials and Supplies	200
Parks, Commons and Playgrounds	8,100
All Lands and Buildings acquired through	
Tax Collector's Deeds	2,175
TOTAL	\$166,535

TAX COLLECTOR'S REPORT

SUMMARY OF WARRANTS PROPERTY, RESIDENT AND YIELD TAXES

Levy of 1978

DEBIT

Taxes Committed to Collector: Property Taxes \$314,17	72 .32
Resident Taxes 5,39	00.00
Total Warrants	\$319,562.32
Yield Taxes	13,459.80
Added Taxes:	
Property Taxes 93	34.94
	00.00
	1,134.94
Land Use Change Taxes	10,966.80
Overpayments During Year: Property Taxes	98.70
Interest Collected on Delinquent Prop. Taxes	335.67
Penalties Collected on Resident Taxes	20.00
TOTAL DEBITS	\$345,578.23

CREDIT

Remittances to Treasurer:	
Property Taxes \$277,417.55	
Resident Taxes 5,020.00	
Yield Taxes 10,766.60	
Land Use Change Taxes 9,746.80	
Interest Collected 335.67	
Penalties on Resident Taxes 20.00	
	#202 20 <i>6 6</i> 2
At M. I. Danier Voss	\$303,306.62
Abatements Made During Year: Property Taxes 1,365.19	
Property Taxes 1,365.19 Resident Taxes 110.00	
Land Use Change Taxes 560.00	
Land Use Change Taxes 560.00	
	2,035.19
Uncollected Taxes - December 31, 1978:	2,033.17
(As Per Collector's List)	
Property Taxes 36,423.22	
Property Taxes 36,423.22 Resident Taxes 460.00	
Yield Taxes 2,693.20	
Land Use Change Taxes 660.00	
Daily Ose Change Taxes	
	40,236.42
TOTAL CREDITS	\$345,578.23
Levy of 1977	
DEBIT	
Uncollected Taxes - As of Jan. 1, 1978:	
Property Taxes \$108,964.22	
Resident Taxes 770.00	
Yield Taxes 3,389.50	
Tield Taxes	
	\$113,123.72
Added Taxes: Resident Taxes	20.00
Interest Collected on Delinquent Prop. Taxes	1,647.32
Penalties Collected on Resident Taxes	50.00
TOTAL DEBITS	\$114,841.04
CREDIT	
CKEDII	
Remittances to Treasurer During Fiscal Year	
Remittances to Treasurer During Fiscal Year Ended December 31, 1978:	
Remittances to Treasurer During Fiscal Year Ended December 31, 1978: Property Taxes \$108,694.28	
Remittances to Treasurer During Fiscal Year Ended December 31, 1978: Property Taxes \$108,694.28 Resident Taxes 500.00	
Remittances to Treasurer During Fiscal Year Ended December 31, 1978: Property Taxes \$108,694.28 Resident Taxes 500.00 Yield Taxes 3,389.50	
Remittances to Treasurer During Fiscal Year Ended December 31, 1978: Property Taxes \$108,694.28 Resident Taxes 500.00 Yield Taxes 3,389.50 Interest Collected During Year 1,647.32	
Remittances to Treasurer During Fiscal Year Ended December 31, 1978: Property Taxes \$108,694.28 Resident Taxes 500.00 Yield Taxes 3,389.50 Interest Collected During Year 1,647.32	

Abatements Made During Year:		
Property Taxes Resident Taxes	229.44 220.00	
II II I Tayes December 21, 1079.		449.44
Uncollected Taxes - December 31, 1978: (As Per Collector's List) Property Taxes Resident Taxes	40.50 70.00	
		110.50
TOTAL CREDITS		\$114,841.04
Levy of 1976		
DEBIT		
Uncollected Taxes - As of Jan. 1, 1978: Property Taxes Resident Taxes	\$ 443.62 240.00	
Penalties Collected on Resident Taxes		\$ 683.62
TOTAL DEBITS		\$ 686.62
CREDIT		
Remittances to Treasurer During Fiscal Year Ended December 31, 1978:		
Property Taxes Resident Taxes Penalties on Resident Taxes	77.25 30.00 3.00	
Abarana Mal Dadar Vara		110.25
Abatements Made During Year: Property Taxes Resident Taxes	10.56 180.00	
Uncollected Taxes - December 31, 1978:		190.56
(As Per Collector's List)	255 01	
Property Taxes Resident Taxes	355.81 30.00	
		385.81
TOTAL CREDITS		\$ 686.62

Levy of Previous Years

DEBIT

Uncollected Taxes - As of Jan. 1 Property Taxes Resident Taxes	, 1978 :	\$	713.51 30.00	
Penalties Collected on Resident	Taxes			743.51 3.00
TOTAL DEBITS			\$	746.51
CR	REDIT			
Remittances to Treasurer During Ended December 31, 1978:		Year		
Property Taxes Resident Taxes			100.00 30.00	
Penalties on Resident Taxes			3.00	
				133.00
Uncollected Taxes - December 3 (As Per Collector's List)	1, 1978:			
Property Taxes				631.51
TOTAL CREDITS			\$	746.51
SUMMARY OF TA	X SALE	S ACCC	UNTS	
FISCAL YEAR END.	ED DEC DEBIT	CEMBER	31, 1978	
	DEBIT		31, 1978 count of I	Levies of:
Ι	DEBIT			
Balance of Unredeemed Taxes January 1, 1978	DEBIT Tax Sal 1977	es on Acc	count of I	Levies of: Previous YEARS
Balance of Unredeemed Taxes	DEBIT Tax Sal 1977	es on Acc	count of I 1975	Levies of: Previous YEARS
Balance of Unredeemed Taxes January 1, 1978 Taxes Sold to Town During Current Fiscal Year Interest Collected after sale	DEBIT Tax Sal 1977 6.090.12 136.40	es on Acc	20unt of I 1975 \$1,516.82	Levies of: Previous YEARS
Balance of Unredeemed Taxes January 1, 1978 Taxes Sold to Town During Current Fiscal Year Interest Collected after sale Redemption Costs	DEBIT Tax Sal 1977 6.090.12 136.40 37.50	es on Acc 1976 \$1,264.30 55.99	1975 \$1,516.82 303.02 15.30	Levies of: Previous Years \$ 361.27
Balance of Unredeemed Taxes January 1, 1978 Taxes Sold to Town During Current Fiscal Year Interest Collected after sale Redemption Costs TOTAL DEBITS	DEBIT Tax Sal 1977 6.090.12 136.40 37.50 \$6,264.02	es on Acc 1976 \$1,264.30 55.99	20unt of I 1975 \$1,516.82	Levies of: Previous Years \$ 361.27
Balance of Unredeemed Taxes January 1, 1978 Taxes Sold to Town During Current Fiscal Year Interest Collected after sale Redemption Costs TOTAL DEBITS	DEBIT Tax Sal 1977 6.090.12 136.40 37.50 66,264.02 REDIT	es on Acc 1976 \$1,264.30 55.99	1975 \$1,516.82 303.02 15.30	Levies of: Previous Years \$ 361.27
Balance of Unredeemed Taxes January 1, 1978 Taxes Sold to Town During Current Fiscal Year Interest Collected after sale Redemption Costs TOTAL DEBITS CH Remittances to Treasurer During Year: Redemptions Interest & Costs after sale	DEBIT Tax Sal 1977 6.090.12 136.40 37.50 66,264.02 REDIT g §3,316.87	es on Acc 1976 \$1,264.30 55.99 \$1,320.29	1975 \$1,516.82 303.02 15.30 \$1,835.14	Levies of: Previous YEARS \$ 361.27
Balance of Unredeemed Taxes January 1, 1978 Taxes Sold to Town During Current Fiscal Year Interest Collected after sale Redemption Costs TOTAL DEBITS CH Remittances to Treasurer During Year: Redemptions	DEBIT Tax Sal 1977 6.090.12 136.40 37.50 66,264.02 REDIT g §3,316.87	es on Acc 1976 \$1,264.30 55.99 \$1,320.29 \$ 324.88 55.99	1975 \$1,516.82 303.02 15.30 \$1,835.14	Levies of: Previous YEARS \$ 361.27

TOWN CLERK'S REPORT

Auto Permits for 1978 Dog Licenses	\$ 21,117.80 998.50
TOTAL Paid to Town Treasurer: Auto Permits Dog Licenses	\$ 22,116.30 \$ 21,117.80 908.00
TOTAL	\$ 22,025.80

Respectfully submitted,
ELEANOR B. FITZPATRICK
Deering Town Clerk

SPECIAL TOWN HALL ACCOUNT

Balance January 1, 1978	\$1,087.78
Interest	55.62
Balance December 31, 1978	\$1,143.40

REVENUE SHARING ACCOUNT

AND ANTI-RECESSION FUNDS

	Rev. Shar.	Anti-Rec.
Balance January 1, 1978	\$ 2,736.77	\$162.00
Revenue:		
Entitlement Payments	12,866.00	
Interest	220.18	
TOTALS	\$15,822.95	\$162.00
Less Expenditures:		
Roads	5,892.52	
Police Cruiser	4,567.48	
Town Hall Renovations	3,500.00	
Tax Map	1,540.00	
Town Officers Expenses		162.00
TOTALS	\$15,500.00	\$162.00
Balance on Hand December 31, 1978	\$ 322.95	

TOWN TREASURER'S REPORT

Balance January 1, 1978 (Includes Revenue	
Sharing \$2,736.77)	\$ 31,052.86
Auto Permits	21,117.80
Dog Licenses	908.00
Taxes	423,460.02
Pistol Permits	42.00
Building Permits	135.00
Junk Yard Licenses	50.00
Trailer Park Licenses	50.00
Timber Yield Deposits	4,022.00
Police Grant	710.00
Police Income	50.00
	7.00
Filing Fees	50.00
Hearings State and Federal Lands	151.20
	1.88
State Share Forest Fire	13,325.10
Class V Highways	9,811.26
Interest and Dividends Tax	432.74
Savings Bank Tax	5,294.50
Rooms and Meals Tax	661.68
Business Profits Tax	
Planning Board Income	429.07
Rebate County Tax (1977)	73.71
Reimbursement TRA	1,349.00
Revenue Sharing	13,086.18
Carpet Refund	20.50
Federal Grant on Police Cruiser	4,506.77
Conservation Commission Income	2.50
Rental of Hall	190.00
Highway Subsidy	13,800.25
Additional Highway Subsidy	7,667.88
Insurance refund	196.00
Trustees of Trust Funds (School)	196.73
Interest on Deposits	1,875.60
Checks not returned - 1977	143.90
TOTAL Income	\$554,871.13
Selectmen's Orders Paid	\$433,693.66
belocements of dets I and	
Balance December 31, 1978	\$121,177.47
Balance in Savings Account \$ 43,175.	.62
Balance in Checking Account 77,678	.90
Balance in Revenue Sharing Account 322	
Balance on Hand December 31, 1978	\$121,177.47

Respectfully submitted,

CLARA T. RICH
Town Treasurer

DETAILED STATEMENT OF PAYMENTS

TOWN OFFICERS' SALARIES

(Appropriation \$9	,500.)
--------------------	--------

` 11 1 " ' '		
Marjorie Heath, Auditor	\$	183.00
Dorothy Wood, Auditor		96.00
Marjorie Campbell, Auditor		84.00
Joan M. Hemenway, Trustee		75.00
Eleanor Fitzpatrick, Tax Collector and Clerk		2,750.00
Clara T. Rich, Treasurer and Clerk		2,200.00
Roland F. Cote, Selectman		1,000.00
Thomas G. Allen, Selectman		1,000.00
Whitney S. Yeaple, Selectman		1,000.00
Fees		1,219.50
	-	
	\$	9,607.50

TOWN OFFICERS' EXPENSES

(Appropriation \$8,500.)

Pherus Press - Town Reports	\$ 1,935.85
Pherus Press - printing and supplies	518.85
N.H. Town Clerks Assn dues	10.00
N.H. Tax Collectors Assn dues	12.00
N.H. Municipal Assn dues	200.00
N.H. Assn. of Assessing Officials - dues	20.00
N.H. Local Welfare Assn dues	10.00
N.H. Tax Collectors Assn books	17.00
Hillsborough County Registry of Deeds	210.64
Messenger - ads	78.76
Postmaster of Hillsborough - postage	756.76
Treasurer, State of N.H.	35.90
Central N.H. Regional Planning Comm maps	15.00
Webers News - supplies	37.04
W. C. Sterling Insurance Agency - bonds	243.00
Allan Kendalls - typewriter and repairs	381.50
Wheeler & Clark - supplies	54.11
Homestead Press - supplies	55.25
Valley Hardware	9.25
Brown & Saltmarsh	74.14
Jones Office Equipment	95.55
Branham Publishing Co books	15.90
Easement	1.00
Eleanor Fitzpatrick, secretary	2,890.14
Eleanor Fitzpatrick, expenses	164.03
Clara Rich, clerical	3 25. 50
Clara Rich, expenses	80.81
Marjorie Heath, expenses	2.35
Roland Cote, expenses	249.67
	A 0 500 00

DAMAGES AND LEGAL EXPENSES

DAMAGES AND LEGAL EXPENSI	£S	
(Appropriation \$1,000.)		
Hatfield & Henderson, Atty.	\$	1,181.76
· · · · ·	· ·	2,202.70
DOG EXPENSES		
(Appropriation \$400.)		
Treasurer, State of N.H.	\$	38.00
David Maine, damages		150.00
Theodore Garfield		200.00
		200.00
	\$	388.00
ELECTION AND REGISTRATION	1	
(Appropriation \$800.)		
Hazel McAlister, Supervisor	\$	103.14
Evelyn Marotta, Supervisor		118.12
Gladys Snow, Supervisor		102.34
Barbara Clark, ballot clerk		60.00
Alice Kulbacki, ballot clerk		60.00
Ruth Wolf, ballot clerk		60.00
Howard Whitney, ballot clerk		60.00
Eleanor Fitzpatrick, clerk		48.75
Clara Rich, clerk		26.25
George Wolf, Moderator		75.00
	\$	713.60
TOWN HALL AND OTHER PHILLIP	**	713.60
TOWN HALL AND OTHER BUILDI	NGS	713.60
Appropriation	NGS \$5,000.	713.60
	NGS	713.60
Appropriation	NGS \$5,000. 190.	713.60
Appropriation Reimbursement	\$5,000. 190. \$5,190.	,
Appropriation Reimbursement Continental Telephone Co., town hall and barn	NGS \$5,000. 190.	359.24
Appropriation Reimbursement Continental Telephone Co., town hall and barn Continental Telephone Co., fire house	\$5,000. 190. \$5,190.	359.24 131.92
Appropriation Reimbursement Continental Telephone Co., town hall and barn Continental Telephone Co., fire house Public Service Company of N.H., town hall and barn	\$5,000. 190. \$5,190.	359.24 131.92 1,015.19
Appropriation Reimbursement Continental Telephone Co., town hall and barn Continental Telephone Co., fire house Public Service Company of N.H., town hall and barn Public Service Company of N.H., fire house	\$5,000. 190. \$5,190.	359.24 131.92 1,015.19 295.14
Appropriation Reimbursement Continental Telephone Co., town hall and barn Continental Telephone Co., fire house Public Service Company of N.H., town hall and barn Public Service Company of N.H., fire house J. B. Vaillancourt, oil	\$5,000. 190. \$5,190.	359.24 131.92 1,015.19 295.14 887.25
Appropriation Reimbursement Continental Telephone Co., town hall and barn Continental Telephone Co., fire house Public Service Company of N.H., town hall and barn Public Service Company of N.H., fire house J. B. Vaillancourt, oil Rymes Heating Oils Inc., oil	\$5,000. 190. \$5,190.	359.24 131.92 1,015.19 295.14 887.25 345.87
Appropriation Reimbursement Continental Telephone Co., town hall and barn Continental Telephone Co., fire house Public Service Company of N.H., town hall and barn Public Service Company of N.H., fire house J. B. Vaillancourt, oil Rymes Heating Oils Inc., oil Valley Home Center	\$5,000. 190. \$5,190.	359.24 131.92 1,015.19 295.14 887.25 345.87 224.72
Appropriation Reimbursement Continental Telephone Co., town hall and barn Continental Telephone Co., fire house Public Service Company of N.H., town hall and barn Public Service Company of N.H., fire house J. B. Vaillancourt, oil Rymes Heating Oils Inc., oil	\$5,000. 190. \$5,190.	359.24 131.92 1,015.19 295.14 887.25 345.87
Appropriation Reimbursement Continental Telephone Co., town hall and barn Continental Telephone Co., fire house Public Service Company of N.H., town hall and barn Public Service Company of N.H., fire house J. B. Vaillancourt, oil Rymes Heating Oils Inc., oil Valley Home Center Merrimack Farmers Exchange	\$5,000. 190. \$5,190.	359.24 131.92 1,015.19 295.14 887.25 345.87 224.72 20.16
Appropriation Reimbursement Continental Telephone Co., town hall and barn Continental Telephone Co., fire house Public Service Company of N.H., town hall and barn Public Service Company of N.H., fire house J. B. Vaillancourt, oil Rymes Heating Oils Inc., oil Valley Home Center Merrimack Farmers Exchange Gordon B. Rich, labor and materials	\$5,000. 190. \$5,190.	359.24 131.92 1,015.19 295.14 887.25 345.87 224.72 20.16 383.60
Appropriation Reimbursement Continental Telephone Co., town hall and barn Continental Telephone Co., fire house Public Service Company of N.H., town hall and barn Public Service Company of N.H., fire house J. B. Vaillancourt, oil Rymes Heating Oils Inc., oil Valley Home Center Merrimack Farmers Exchange Gordon B. Rich, labor and materials Clara Rich Office Machines of N.H., furniture Stuarts & Shaws	\$5,000. 190. \$5,190.	359.24 131.92 1,015.19 295.14 887.25 345.87 224.72 20.16 383.60 42.00
Appropriation Reimbursement Continental Telephone Co., town hall and barn Continental Telephone Co., fire house Public Service Company of N.H., town hall and barn Public Service Company of N.H., fire house J. B. Vaillancourt, oil Rymes Heating Oils Inc., oil Valley Home Center Merrimack Farmers Exchange Gordon B. Rich, labor and materials Clara Rich Office Machines of N.H., furniture Stuarts & Shaws Louis Nikias, mowing	\$5,000. 190. \$5,190.	359.24 131.92 1,015.19 295.14 887.25 345.87 224.72 20.16 383.60 42.00 961.45
Appropriation Reimbursement Continental Telephone Co., town hall and barn Continental Telephone Co., fire house Public Service Company of N.H., town hall and barn Public Service Company of N.H., fire house J. B. Vaillancourt, oil Rymes Heating Oils Inc., oil Valley Home Center Merrimack Farmers Exchange Gordon B. Rich, labor and materials Clara Rich Office Machines of N.H., furniture Stuarts & Shaws Louis Nikias, mowing Donald Ager, mowing	\$5,000. 190. \$5,190.	359.24 131.92 1,015.19 295.14 887.25 345.87 224.72 20.16 383.60 42.00 961.45 150.00 22.50 29.00
Appropriation Reimbursement Continental Telephone Co., town hall and barn Continental Telephone Co., fire house Public Service Company of N.H., town hall and barn Public Service Company of N.H., fire house J. B. Vaillancourt, oil Rymes Heating Oils Inc., oil Valley Home Center Merrimack Farmers Exchange Gordon B. Rich, labor and materials Clara Rich Office Machines of N.H., furniture Stuarts & Shaws Louis Nikias, mowing Donald Ager, mowing W. E. Aubuchon, mower	\$5,000. 190. \$5,190.	359.24 131.92 1,015.19 295.14 887.25 345.87 224.72 20.16 383.60 42.00 961.45 150.00 22.50 29.00 107.46
Appropriation Reimbursement Continental Telephone Co., town hall and barn Continental Telephone Co., fire house Public Service Company of N.H., town hall and barn Public Service Company of N.H., fire house J. B. Vaillancourt, oil Rymes Heating Oils Inc., oil Valley Home Center Merrimack Farmers Exchange Gordon B. Rich, labor and materials Clara Rich Office Machines of N.H., furniture Stuarts & Shaws Louis Nikias, mowing Donald Ager, mowing	\$5,000. 190. \$5,190.	359.24 131.92 1,015.19 295.14 887.25 345.87 224.72 20.16 383.60 42.00 961.45 150.00 22.50 29.00
Appropriation Reimbursement Continental Telephone Co., town hall and barn Continental Telephone Co., fire house Public Service Company of N.H., town hall and barn Public Service Company of N.H., fire house J. B. Vaillancourt, oil Rymes Heating Oils Inc., oil Valley Home Center Merrimack Farmers Exchange Gordon B. Rich, labor and materials Clara Rich Office Machines of N.H., furniture Stuarts & Shaws Louis Nikias, mowing Donald Ager, mowing W. E. Aubuchon, mower	\$5,000. 190. \$5,190.	359.24 131.92 1,015.19 295.14 887.25 345.87 224.72 20.16 383.60 42.00 961.45 150.00 22.50 29.00 107.46

INSURANCE

INSURANCE		
Appropriation Reimbursement	\$5,000. 196.	
	\$5,196.	
W. C. Sterling Insurance Agency, fire and liability Workmens Compensation Auto	\$	1,234.00 2,594.00 1,388.00
	\$	5,216.00
POLICE DEPARTMENT		
Appropriation	\$9,500.	
Reimbursement	760.	
	\$10,260.	
State of N.H., radar check and repairs	\$	41.75
Continental Telephone Co., answering service		1,115.64
Municipal Police Inst.		16.34
Century Auto Supply		11.00 65.00
Phelps Photo, camera Andy's Exxon		411.09
W. S. Sterling Insurance Agency		440.00
Valley Tire Center		260.00
Currier Ford Sales		46.15
Richard A. Sherburne Inc.		262.87
Andrew Anderson, lights		150.00 45.00
David MacGregor David MacGregor, expenses		4.40
Willard C. Campbell		325.50
Willard C. Campbell, expenses		257.60
Robert Dalbec		354.00
Robert Dalbec, expenses		4.00
Willard A. Campbell, Chief		4,288.00
Willard A. Campbell, expenses	_	1,072.75
	\$	9,171.09
FIRE DEPARTMENT		
Appropriation	\$4,000.00	
Reimbursement	1.88	
	\$4,001.88	
Communications Systems Center	\$	2,042.89
Town of Hillsboro		785.49
James Dumais, plowing		150.00
Valley Hardware		78.55 1 5.10
Wymans Chevrolet Hillsboro Lumber		34.49
Timbouto Damooi		7 10 17

Sanel Auto Parts Inc.		28.18
Speedway Stations Inc.		41.58
Henniker Crushed Stone Inc.		82.77
Yeaton & Maine		210.00
Richard Osgood		35.00
Treasurer, State of N.H.		20.00
Rymes Heating		112.79
William Dumais		72.66
Deering Fire Dept., labor		290.50
	\$	4,000.00
DUMP OPERATIONS		
(Appropriation \$8,250.)		
Town of Hillsboro	\$	8,000.00
C & M Disposal Service		72.0 0
	\$	8,072.00
CONSERVATION COMMISSION		
Appropriation	\$250.00	
Reimbursement	2.50	
	\$252.50	
N.H. Assn. of Conservation Commissions, dues	\$	25.00
	Ψ	75.00
Society for Protection of N.H. Forests, camp		
Marguerite Dutton, cleanup day expenses		42.37
Marguerite Dutton, expenses		27.70
Messenger		13.50
Pherus Press		37 . 50
Friday Letter		30.00
	_	251.05
	\$	251.07
PLANNING BOARD		
Appropriation	\$300.00	
Reimbursement	429.07	
remoursement		
	\$729.07	
Messenger, ads	\$	152.26
Oscar Young, overpayment	ਜ	8.00
Central N.H. Regional Planning Comm., meetings		25.00
		222.74
Hatfield & Henderson, legal		
R. L. Rogers, printing		86.00
Beverly Yeaple, expenses		235.07
	\$	729.07
TAX MAP		
(Appropriation \$2,500.)		
Donald Mellen	\$	481.00
Russell A. Moline, expenses, supplies and labor		1,110.00

\$ 1,636.86

\$ 9,074.25

TOWN HALL RENOVATIONS

Appropriation Reimbursement	\$3,500.00 20.50	
	\$3,520.50	
Edward Weeden Assoc., drapes Capitol Plumbing Evans Radio Valley Hardware	\$	105.00 33.47 211.37 201.10
Capitol & Evans Montgomery Ward, stove and refrigerator Clara Rich, labor Gordon Rich, labor and materials	_	428.60 1,121.20 38.50 1,360.76
	\$	3,500.00
POLICE CRUISER		
(Appropriation \$9,100.)		
Whelan Engineering Co. Inc. Currier Ford, cruiser Motorola Inc., radio equipment Kenneth Reed, lettering Communications Systems Center Richard A. Shelburne Inc. Century Auto	\$	488.30 7,089.00 1,138.00 50.00 6.50 145.84 156.61

HIGHWAY DEPARTMENT REPORT

JANUARY

Rental of Equipment	\$ 5,841.00
L. Nikias	973.00
C. Russell	743.75
John Stone	433.00
Erwin Holdner	608.00
James Wilson	37.50
Liquid Carbonic	51.87
Yeaton & Maine	2.80
New Hampshire Explosives	743 .2 9
Metra Chem.	918.32
Sanel Auto	88.02
Century Auto	79.29
North Star Steel	25.02

D. D. Cl. 1.	207.25
B. B. Chain	287.25
J.T.N. Distributing	224.18
Curtis Noll	13.55
Hillsboro Laundry	15.68
Jordan Milton	2.58
J. B. Vaillancourt	251.05
Raymond Daniels	40.00
	\$ 11,379.15
	\$ 11,5/9.13
FEBRUARY	
Rental of Equipment	3,134.00
Louis Nikias	675.50
Clarence Russell	570.50
John Stone	258.00
David Page	91.00
Gordon W. Rich	140.00
Manchester Mack	16.41
B. B. Chain	479.20
Liquid Carbonic	18.00
Wilsons Wagon Shop	59.50
New Hampshire Explosives	8 5. 73
Century Auto	6.38
Granite State Minerals	622.72
Metra Chemical	784.45
Jordan Milton	.72
J. B. Vaillancourt	270.41
Panbro Sales	333.30
	7,545.82
MARCH	
Rental of Equipment	2,029.00
Clarence Russell	483.00
Louis Nikias	556.50
David Page	146.25
John Stone	120.00
Erwin Holdner	562.00
New Hampshire Explosives	85.73
Jordan Milton	5.81
Liquid Carbonic	9.00
Chadwick BaRoss	74.46
Child William Distriction	
	4,071.75
ADDII	
APRIL	£70.00
Rental of Equipment	578.00
Louis Nikias	140.00
Howard Williams	130.00
David Page	130.00
Clarence Russell	140.00
Metra Chem.	729.45
United Co-op	285.00

Liquid Carbonic		21.88
Yeaton & Maine		10.65
Communications Systems		33.09
Lane Construction		73.50
		2,271.57
	MAY	· ·
Lane Construction		106.50
Century Auto		53.03
W. E. Aubuchon		7.41
Liquid Carbonic		9.00
United Co-op		16.80
		192.74
	JUNE	1/2./1
Rental of Equipment	, 01.2	1,764.00
Vernon Meattey		639.00
Louis Nikias		570.00
Clarence Russell		560.00
Donald Ager		520.00
Howard Williams		520.00
T. Vance Chamberlin		132.00
J. C. Wilson		65.00
Century Auto		41.34
Jordan Milton		29.69
Raymond Daniels		172.55
Beede Waste		675.00
R. C. Hazelton		390.00
Liquid Carbonic		9.00
		6,087.58
	JULY	0,007.00
Rental of Equipment	,	3,075.60
Louis Nikias		600.00
Howard Williams		520.00
Clarence Russell		560.00
Donald Ager		520.00
Penn Culvert		1,189.37
Century Auto		15.89
W. E. Aubuchon		100.45
C. Newhall		126.00
Liquid Carbonic		9.00
J. B. Vaillancourt		250.46
		\$6,966.77
	AUGUST	40,700177
Rental of Equipment	100001	251.00
Louis Nikias		150.00
Clarence Russell		140.00
Howard Williams		260.00
Donald Ager		260.00
-6 -		200.00

James Wilson Crains Power Equipment Thomas Johnson		52.50 21.95 141.12
Gordon W. Rich		50.00
Liquid Carbonic		9.00
Curtis Knall		431.49
R. C. Hazelton		116.40
	CEDTEMBED	1,883.46
Louis Nikias	SEPTEMBER	400.00
Howard Williams		600.00 520.00
Clarence Russell		560.00
Rental of Equipment		280.00
Raymond Daniels		910.00
New England Oxygen		9.00
State of New Hampshire		125.00
Jordan Milton		37.13
Metra Chemical		320.19 71.59
Century Auto		/1.39
		3,432.91
	OCTOBER	
Rental of Equipment		77.00
W. Foote		384.00
Hillsboro Lumber Co.		3.90
J. B. Vaillancourt		250.61
Metra Chem.		785.91
N. E. Oxygen		9.00
	_	1,510.42
	NOVEMBER	1,510.12
Rental of Equipment	1 C V ENTERE	1,128.00
Louis Nikias		570.00
Clarence Russell		420.00
Howard Williams		390.00
Robert Mills		112.00
Lane Construction		100.50
N. E. Oxygen		9.00
United Co-op		5.80
Century Auto		32.02
Chadwick Ba-Ross		15.30
		2,782.62
	DECEMBER	2,702.02
Rental of Fanisment	DECEMBER	4 062 41
Rental of Equipment Louis Nikias		4,062.41 1,097.98
Clarence Russell		1,097.98
Robert Miller		490.00
Erwin Holdner		
Vernon Mealtey		476.00 210.00
v criton ivicancey		210.00

Metra Chem.		290.20
Century Auto		132.22
Yeaton & Maine		10.65
N. E. Oxygen		35.30
Jordan Milton		326.40
W. E. Aubuchon		2.58
Wilson's Wagon Shop		90.00
B. B. Chain		408.50
J. T. N. Distributing		143.00
J. B. Vaillancourt		274.61
		0.100.05
		8,189.85
		\$13,325.10
	GAS TAX	
Rental of Equipment		\$ 2,409.00
Louis Nikias		950.00
Clarence Russell		560.00
Howard Williams		520.00
R. C. Hazelton Co.		102.50
Raymond Daniels		328.95
		\$ 4,870.45
	SEALING	η ι, στοιτο
		\$ 9,000.00
Rental of Equipment		2,136.76
Clarence Russell		280.00
Howard Williams		260.00
Raymond Daniels		744.00
Lake Asphalt		5,389.24
Louis Nikias		190.00
		\$ 9,000.00
		\$ 9,000.00

DEERING HIGHWAY SAFETY COMM. REPORT

The formation of the Deering Highway Safety Committee is a requirement that must be met in order to obtain funding from the N.H. Highway Safety Agency. The Deering Highway Safety Committee made it possible to obtain 50% funding on the new police cruiser.

During the year the Committee met quarterly. At the meetings subjects relative to highway safety were discussed. The installation of the street light at the junction of Rte. 149 and Old County Road was recommended by the Committee as brought forth by a resident.

If you should have any recommendations pertaining to highway safety the Committee would like to hear from you.

For the Committee, WILLARD A. CAMPBELL CHAIRMAN

REPORT OF THE TRUST FUNDS OF THE TOWN

Date of Creation	Name of Trust Fund	Purpose 1	How Invested
12-31-78 1967 1974	Total Common Trust Funds Deering Cemetery Account Deering Celebration Account	Cemetery Care Town Celebratio	
6- 8-78	Totals New Donors: Beaudet Fund Ernest F. & Clara Foote Fund Eva W. Rickard	300 300 700	

REPORT OF COMMON TRUST FUND INVESTMENTS

No. Units	
or Shares	How Invested
894.100	Vance, Sanders Investors Fund Inc.
610.821	Vance, Sanders Investors Fund Inc.
427.968	Eaton & Howard Balanced Fund
	Principal Savings Accounts - Amoskeag Savings Bank
	1 8

TOTALS

OF DEERING ON DECEMBER 31, 1978

	Income							
Balance Begin. Year	New Funds Created	Capital Gain Divds.	Balance End Year	Balance Begin. Year	Percent	Amount of Income	Expd. During Year	Balance End Year
38,336.78	1,300.00	540.48	40,177.26	422.97 569.69		1,869.56 619.92	1,752.61 949.19	539.92 240.42
500.00			500.00	37.85		29.40		67.25
38,836.78	1,300.00	540.48	40,677.26	1,030.51		2,518.88	2,701.80	847.59

OF THE TOWN OF DEERING ON DECEMBER 31, 1978

Principal				Income					
Balance Begin. Year	New Funds	Capital Gains	Balance End Year	Balance Begin.	Income During Year	Expd. During Year	Balance End Year		
7,802.33		288.61	8,090.94	1	294.78	294.78			
6,119.53		197.17	6,316.70		201.38	201.38			
5,285.69		54.70	5,340.39		197.80	197.80			
19,129.23	1,300.0	0	20,429.23	422.97	1,175.60	1,058.65	539.92		
38,336.78	1,300.0	0 540.48	40,177.26	422.97	1,869.56	1,752.61	539.92		

TRUSTEES OF TRUST FUNDS REPORT

Fiscal Year Ended December 31, 1978

Balance of Income in Banks as of December 31, 1977	\$	1,030.51
RECEIPTS:		
Income 1978 (Common Trust Fund) Principal Account No. 1-146 \$ 1,147.92 Income Account No. 294190 27.68 Dividends - Vance Sanders Inv. Fund Inc. Vance Sanders Inv. Fund Inc. 201.38 Eaton & Howard Balanced Fund 197.80		
Income 1978 (Non-Common Trust) Cemetery Account No. 326702 34.92 Town Appropriation 500.00 Sale of Cemetery Lots 85.00		1,869.56
Deering Celebration Account No. 361700 29.40		
		649.32
GRAND TOTAL	\$	3,549.39
EXPENDITURES:		
Common Trust Fund School Fund Bank of New Hampshire, box rental Pine Ridge Florist, Ellis Fund H. A. Holt & Sons, Locke Fund Contractual Labor, cemetery care 1,497.78		
Non-Common Trust - Trustees Expenses Sears, Roebuck & Co. United Farmers Contractual Labor 100.00 109.00 109.00 730.90	1	1,752.61 949.19
	\$	2,701.80
Balance of Income in Banks as of Dec. 31, 1978 - Account No. 294190 537.72 Account No. 326702 240.42 Account No. 361700 67.25		,

Chec	king	Account
Office.	21112	riccount

2.20

847.59

GRAND TOTAL

3,549.39

This is to certify that the information contained in this report is complete and correct to the best of our knowledge and belief.

EDNA S. YEAPLE KATINA GREENE JOAN M. HEMENWAY

Library Financial Report REPORT OF LIBRARY TREASURER FOR 1978

Balance on Hand December 31, 1977		\$ 263.69
RECEIPTS:		
Selectmen Bank Interest Book Sale	\$ 35.00 14.42 43.50	
Opening Balance plus Receipts No Expenses		356.61
Balance on Hand December 31, 1978		\$ 356.61
Analysis of Balance		
Bank of New Hampshire #24065 Cash on Hand		\$ 351.92 4.69
		\$ 356.61

Respectfully submitted,

JOAN C. BURKE

Library Treasurer

POLICE REPORT

Total	19	24	6	35	19	158	17	19	10931	16	145	15
Dec.	4	2	0	4	-	111	4	7	619	_	7	-
Nov.	4		0	4	-	11	-	7	1124	1	1	_
Oct.		4	2	7	33	12	3	7	748	3	∞	-
		3										
Aug.	0	0	0	4	-	13	_	3	1013	-	22	-
July	_	3	3	_	3	21	-	7	1024	7	41	(
		2										
		ı ro										
Apr.	C		0	-	C 1	7	0	-	799	-	14	, (
Mar.	2	7	0	4	-	· 00	2	0	644	-	2	۰ -
Feb.	,_	· C	0	4	0	000	0	2	829	0	· 1/~	
Jan.	~	, "	, 	2		21	· -	· C	731	2	- ۱	

Accidents
Assist other Towns
Assist Rescue Squad
Assist Motorist
Break & Theft
Complaints
Deliver Messages
Vandalism
Patrol (miles)
Arrests
Summons
Court

POLICE DEPARTMENT REPORT

1978 was an important year for the Deering Police Department. The first official police cruiser was purchased. The new cruiser is a Ford Bronco 4 wheel drive. It is outfitted with the latest equipment. The Cruiser was put into service in July and already has proven its worth.

The police number 464-3600, instituted last year and paid for out of the police budget, has worked out well.

Your response to the request to notify the police department when your home is to be vacant was good. Please continue to advise the police department.

Respectfully submitted,

WILLARD A. CAMPBELL
Chief of Police

NATIONAL BICENTENNIAL COMMITTEE

FINANCIAL REPORT FOR THE YEAR 1978

Balance on hand Jan. 1, 1978		\$ 3,436.46
RECEIPTS Books sold Shipping fees Interest	\$3,223.50 88.00 108.13	
Trivets and maps	7.25	
TOTAL Receipts		3,426.88
TOTAL ASSETS		\$ 6,863.34
EXPENDITURES Phoenix Publishing Postage Mailers Insurance Refunds Service charges	\$3,962.96 57.68 16.75 45.00 17.50 1.05	
TOTAL Expenses		\$ 4,100.94
Balance at end of year		\$ 2,762.40

MARJORIE A. HEATH

TREASURER

Marriages Registered in the Town of Deering for the Year 1978

Place of Birth	Brazil Germany	Mass. Mass. New Hampshire	, , , ,	New Hampshire Mass.	Mic New Ham	. , ,	New		Wash., D.C.
Birth Date of Each	May 17-53 Oct. 14-48	Nov. 26-51 May 1-57 Sept 14-46	June 21-51 Jan. 1-41	April 4-47 June 13-58	July 24-56 March 14-12	July 13-18 Oct. 10-37	Oct. 9-57 May 15-55	Dec. 22-48	June 24-52
Residence at Time of Marriage	Deering Deering	Deering Metheun, Mass. Hillsborg	Deering Deering	Merrimack Winchester. Mass.	Malden, Mass. Deerinσ	Hopkinton Deering	Deering Deering	Deering	Deering
Name of Groom and Bride	Divaldo Maciel Zdzisława Bryl	Charles Jewell Gale Fowler Peningld Surgener	Mary Ann Goodspeed Edward Schoffeld	Scott Henderson	Mala Conrad Gordon Davison	Pricilla Davison Wenneth Weinher	Holly Bartlett Bruce McAdams	Joyce Coppolo	M. Bryan Lavin
Place of Marriage	Deering	Hillsboro	Hillsboro	Deering	Deering	Hooksett	Deering	Hillsboro	Deering
Date of Marriage	March 18	April 3	June 8	July 1	August 19	September 23	September 30	October 7	October 7

I hereby certify that the above return is correct, according to the best of my knowledge and belief.

CLARA T. RICH, Town Clerk

Births Registered in the Town of Deering for the Year 1978

Name of Mother Judith Gobeil Laura Kowalski Judith Ryley Connie Ring Linda Dalphond Barbara Melvin Janice Connor Harriett Wood Susan Radzik Gail Winters Sandra Maxwell Carolyn Platt Nicki Ann Finger Tammy Ann Waters Robin Whitcomb Angela Messier
Name of Father Dennis Ferren Jr. David N. Maine Alfred Kelley Douglas Craighead George Johnson Robert Miller Terry L. Edwards Bruce Antis Daniel Deuse Michael Auclair David Warren Reginald Lyons Richard Tautkus Clarence A. Gee Keith King Thomas Pack
Se sah FAMARAR FE E E E E E E E E E E E E E E E E E E
Name of Child Sex Jennifer Dawn F Suzanne Jacqueline F Patrick Scott M John Mattison M Kara Eden M Kara Eden F Chellis Colby M Bruce Michael M Daniel Deuse M Steven Michael M David Lee M Alyson Ardelle F Michael Joseph Jereniah M Clarence Andrew Jr. M Jason Paul F Sarah Lynn F
Place of Birth Concord
Date March 16 June 11 June 18 June 19 June 29 July 8 July 9 July 9 Oct. 16 Nov. 1 Nov. 1

I hereby certify that the above return is correct, according to the best of my knowledge and belief.

CLARA T. RICH, Town Clerk

Deaths Registered in the Town of Deering for the Year 1978

Sex	M	12	M	M	Ţ	Ţ	M	M	ĮŢ,	Ţ
Place of Birth	St. Paul Minn.	New Hampshire	Deering, N. H.	Hillsboro, N.H.	Florida	Hanover	Hammard, P.Q.	Greece	Hillsboro, N. H.	Lowell, Mass.
Age	63	65	81	75	83	1 hr.	93	69	75	49
Name of Deceased					Lyda M. Colby					
Place of Death	Hartford, Ct.	Hillsboro	Concord	Concord	Concord	Hanover	Manchester	Manchester	Concord	Deering
Date	Feb. 21	March 4	April 11	Inne 1	June 11	Aug. 21	Sept. 5	Sept. 9	Oct. 10	Oct. 30

CLARA T. RICH, Town Clerk I hereby certify that the above return is correct, according to the best of my knowledge and belief.

CERTIFICATE OF AUDIT

This certifies that we have examined the reports and accounts of the Selectmen, Tax Collector, Town Clerk, Town Treasurer, Trustees of the Trust Funds and Library Treasurer for the year 1978 and find them correct.

We have also verified the financial report of the Deering National Bicentennial Committee.

MARJORIE A. HEATH
MARJORIE E. CAMPBELL
AUDITORS

CONSERVATION COMMISSION REPORT

The Deering Conservation Commission recognizes with great appreciation the many years of effort given by Lotte Jacobi and Tom Copadis who retired in the spring of 1978.

Ms. Jacobi was the last charter member to serve on the Commission, filling that capacity since the inception of the commission. Mr. Copadis has worked diligently for several years as secretary/treasurer. Both have been notably instrumental in the designation of a number of Deering roads as scenic according to statutory provisions.

Neale Bacon and Jean Feather were the new appointees to the Commission.

Townspeople voted at Town Meeting to designate Bartlett Hill Road and Pleasant Pond Road as Scenic under the provisions of RSA 253:17 & 18.

In early May trash was collected from Deering roads by over 50 participants in our Annual Clean-Up Day. The morning's work was followed by a softball game and lunch served at the Deering Community Church Hall.

A Public Hearing was held in late May to review proposed alterations to Glen Road, previously designated a Scenic Road. The Commission members voted unanimously to approve the necessary tree removal and trimming for the installation of the power lines, which was done under the direction of a Selectman/Planning Board member and Conservation Commission member.

Under the sponsorship of the Commission, Rebecca Ramsay attended a week of Conservation Camp at Interlocken in Hillsboro Upper Village. Enthusiastically reporting on the week's events, she described her experience as a rewarding one.

The annual meeting of the New Hampshire Association of Conservation Commissions in Concord was attended by Neale Bacon,

Marguerite Dutton and William Kulbacki in the fall of 1978.

Members of the Conservation Commission have been attending the Planning Board meetings in order to act as a liason between the two groups.

Recently, Jean Feather resigned from the Commission and Polly Pierce is welcomed as her replacement.

Respectfully submitted,
FRANK J. PERREAULT II
CHAIRMAN

N.H. REGIONAL PLANNING COMMISSION

The Central New Hampshire Regional Planning Commission has existed since 1970 and during this period has continued its involvement in studies of both a regional as well as a local nature. As an advisory body, the Commission is often invited to participate in local planning projects. As a part of its technical assistance program the Commission has been pleased to be able to assist the Planning Board with RSA interpretation and the provision of data maps.

The Commission again sponsored a series of legal seminars and was pleased to see the Town of Deering represented.

The Commission is currently preparing reports or model ordinances in the areas of wetland protection, building codes, farmland preservation and septic tank installation. The Commission trusts that these will benefit all concerned.

The Commission hopes to be able to continue to serve the needs of its member communities in future years and appreciates the past support of its activities by the Town of Deering.

Respectfully Submitted,

Robert P. Nugent Marguerite Dutton Representatives

HEALTH OFFICER'S REPORT

The Health Officer is happy to report that there were no serious problems to be dealt with by the Board of Health this past year.

Despite the lack of rain the Deering Lake water remained reasonably clear and fresh. It is during seasons like this that every precaution must be taken by those using the lake to avoid any form of water pollution.

The Health Officer first became acquainted with the Deering Lake as a young boy, fishing winter and summer, skating, swimming and boating. It has been interesting watching the lake shore grow from just a few cottages near the dam to the present numerous fine cottages all around the lake. The orderly growth especially with respect to pollution control is a credit to the lake people and the Town of Deering.

It is good to see the lake being used more during the winter for not only ice fishing but for skimobiling and especially by property owners. Where problems for suitable trails and safe parking exist, perhaps reasonable solutions can be found through the office of the Board of Selectmen.

Persons planning to build in Deering are reminded to check first with the New Hampshire Water Supply and Pollution Control Commission and also obtain a Building Permit from the Selectmen's Office.

The Health Officer again asks that any Deering resident or non-resident who has a question or problem relating to the health and well being of the community, which is everyone's business, please feel free to contact him.

May 1979 be a healthy and happy new year for all.

Respectfully submitted,
Dr. JAMES M. CAREW
Health Officer

DEERING VOLUNTEER FIRE DEPARTMENT

The Deering Volunteer Fire Department has been working closely with the Hillsboro Fire Department this past year responding to a number of fires in Deering and also backing up Hillsboro on their fires.

There were no major fires in Deering this past year and hopefully there won't be any this coming year.

The Department has purchased some new communication equipment this year which will be of great value to us. With this new

equipment we will be alerted in case of fire and will be able to communicate with other departments responding to the fires.

If anyone is interested in joining the Volunteer Fire Department they can drop by the fire house on Old County Road on the second Tuesday of any month and complete an application.

Members of the Deering Volunteer Fire Department are: Jerry Cilley, Chief; Allen Edwards, Assistant Chief; Kenneth Fales, Captain; Michael Barrett, Lt.; Gary Gerbert; David Merrill; David MacGregor; Kevin Spalding; Kevin Johnson; Gary Spalding; George Hanneman.

Respectfully submitted,
JERRY F. CILLEY, Chief

BICENTENNIAL COMMITTEE AND HISTORIAN'S REPORT

On 1978 Town Meeting Day WELCOME HOME TO DEER-ING, NEW HAMPSHIRE (Deering's two century history) was distributed to those who had reserved copies and to others purchasing them at the time. Copies were on sale at the Church Fair in August too.

315 books have been sold and a dozen complimentary copies have been distributed to the author, members of the editorial committee, Phelps Studio for the use of their photos, and to the Monadnock Committee on the Bicentennial, a condition of their grant.

We have over 400 copies still for sale. They may be obtained at the Town Treasurer's office when she is at the Town Hall and at Mrs. Heath's home as well as by mail, addressing your request to Mrs. Heath. Extra maps and trivets are for sale.

As Historian several old Town Reports were sent to the University of New Hampshire Library, and information about Deering's cemeteries was sent to the Old Graveyard Association. Information was also given by phone.

If anyone has copies of the following Town Reports that they would be willing to part with the Historian could complete her collection beginning with 1899. Those needed are 1901, 1910, 1912, 1916, 1917 and 1919.

MARJORIE A. HEATH, Historian Sec. of Deering National Bicentennial Committee

REPORT OF THE FOREST FIRE WARDEN AND DISTRICT CHIEF

For more than 80 years, a cooperative effort between the State of New Hampshire and local forest fire authorities has created a forest fire prevention and suppression program that is recognized as superior throughout the United States.

Since the first forest fire laws were written in 1895, the state and local community governments have worked together to prevent and combat forest fires.

Today, 249 forest fire wardens and more than 1,800 deputy wardens are appointed every three years by the State Forester to work with the members of the State Forest Fire staff in this effort. State funds are used to pay one-half the cost of forest fire suppression costs incurred by local forest fire organizations, within pay rates established by the Governor and Council. State funds matched by local funds are used to purchase hand tools to suppress forest fires, to train local forest fire crews and in forest fire prevention work.

All outside burning, when the ground is not covered with snow. is permitted only after obtaining a written fire permit from your local Forest Fire Warden. Penalty for burning without a permit when one is required is a misdemeanor punishable by a fine up to \$1,000 or a jail term of up to one year or both.

REMEMBER, ONLY YOU CAN PREVENT FOREST FIRES!

1978 Forest Fire Statistics

	No. of Fires	No. of AcresBurned
State	1,433	460
District	173	198½
Town	0	0
RICHARD S. CHASE		WILLIAM DUMAIS
DISTRICT FIRE CHIEF		Forest Fire Warden

PLANNING BOARD REPORT

1978 was another busy year for the Planning Board. Twelve subdivisions were considered. Ten were approved as presented, one was partly approved and partly disapproved, and one was approved in 1979. These 12 subdivisions created 28 additional lots.

We were pleased to have good participation by the Townspeople at our hearings as well as at our regular meetings. We welcome visitors at our meetings held the second Wednesday of each month (except August) at 7:30 P.M. in the Town Hall.

Our public hearings have convinced us that the people of Deering do not want rapid development. We have found that our existing regulations are inadequate to prevent some undesirable growth. Recent New Hampshire Supreme Court rulings indicate a willingness to help Towns control growth only if they have complied with State regulations and lawful local regulations. With that in mind we have spent many hours revising our regulations so that we can prevent subdivisions which would cause the Town unreasonable expense. We have also shifted more of the expenses to the subdivider instead of the Town. We are not opposed to the inevitable growth but we want to control it so that the new families can be absorbed without materially increasing our taxes.

Our next project is to complete a Town Plan which will be an additional aid in preventing development in unsuitable areas.

We want to thank all those who attended our hearings and meetings. Your opinions are always welcome. We are your Planning Board and represent you to the best of our ability.

> ROBERT P. NUGENT Chairman

MINUTES OF THE TOWN MEETING

MARCH 14, 1978

A legal meeting of the inhabitants of the Town of Deering qualified to vote in Town Affairs was called to order at 12: P.M. (Noon) March 14, 1978.

Article 1. To choose all necessary Town Officers for the ensuing year. Total ballots cast 119.

Selectman for three years - Thomas G. Allen - 103.

Town Clerk - Eleanor B. Fitzpatrick - 100.

Town Treasurer - Clara T. Rich - 113.

Auditors - Marjorie A. Campbell - 93, Marjorie A. Heath - 105.

Tax Collector - Eleanor B. Fitzpatrick - 106.

Library Trustee, 3 years - Virginia I. Bittenbender - 103.

Trustee of Trust Funds, write in vote - 17 Gladys Snow.

Supervisor of Check Lists, 6 years - Rocco Marotta - 95.

Moderator for Two Years - George F. Wolf - 105.

Article 2. It was voted to accept the reports of the Town Officers, Agents, Committees, and Auditors for the year 1977.

Article 3. It was voted to raise and appropriate the following sums of money; Town Officers Salaries \$9,500.; Town Officers Expenses \$8,500.; Election and Registration \$800.; Town Buildings and the purchase of Office Equipment \$5,000.; Social Security Payments \$3,300.; Insurance \$5,000.; Damages and Legal Expenses \$1,000.; Dog Expense \$400.; Dumps and Trash Removal \$8,250.; Vital Statistics \$25.; Street Lighting \$1,500.; Library \$35.; Town Poor \$1,200.; Old Age Assistance \$1,000.; Aid To Permanently and Totally Disabled \$1,000.; Cemetery Care \$500.

Article 4. It was voted to authorize the Selectmen to borrow money in anticipation of taxes.

Article 5. It was voted to authorize the Selectmen to auction property taken by Tax Collector's Deeds.

Article 6. It was voted to continue membership in the Central New Hampshire Regional Planning Commission and raise and appropriate the sum of \$497. for the Town's share of the operating costs of the Commission.

Article 7. Negative vote on the Monadnock Region membership.

Article 8. It was voted to raise and appropriate the sum of \$300. for the current operating expenses of the Planning Board and the sum of \$250. for the current operating expenses of the Conservation Commission.

Article 9. It was voted to raise and appropriate the sum of \$2,500. for continuing and making corrections to the Tax Map.

Article 10. It was voted to raise and appropriate the sum of \$9,500. for the Police Department and the sum of \$4,000. for the Fire Department, and the sum of \$200. for Civil Defense.

Article 11. It was voted to raise and appropriate the sum of \$3,500. for continuing renovations of the Town Hall.

Article 12. It was voted to raise and appropriate the following sums for Highway purposes, (1) \$38,000. for Road Maintenance; (2) \$15,000. for the General Expenses of the Highway; (3) \$9,000. for Road Sealing; and to raise by State Grant, Highway Subsidy, and appropriate the sum of \$13,800.25 to be used for the maintenance of Town Highways under the provisions of RSA: 241:14 as amended; and to further raise by State Grant, Highway Subsidy, and appropriate the sum of \$7,904.87 to be used for the maintenance of Town Highways under the provisions of RSA 241:14.

Article 13. It was voted to raise and appropriate the sum of \$1,123.17 to secure Town Road Aid.

Article 14. It was voted 72 yes - 24 no to raise and appropriate the sum of \$9,100. for a fully equipped police cruiser and authorize the withdrawal of \$5,460. for this purpose from the Revenue Sharing Fund established under the provisions of the State and Local Assistance Act of 1972 with the balance to be raised by Federal Grant.

Article 14a. It was voted to appropriate and authorize with-drawal from the Revenue Sharing Fund established under the provisions of the State and Local Assistance Act of 1972 for use as setoffs against budget appropriations in the amount indicated and, further to authorize the Selectmen to make pro-rata increases in the amount if estimated entitlements are increased or pro-rata reductions in the amounts if estimated entitlements are reduced.

Appropriation Estimated Amount Town Hall Renovations \$3,500. Road Maintenance 5,000. Tax Map 1,540.

Article 15. It was voted to raise and appropriate the sum of \$200. for the support of the Hillsboro Rescue Squad and the sum of \$100. for the Weare Rescue Squad.

Article 16. It was voted to appropriate and authorize withdrawal from the Anti-recession Fiscal Assistance Program established under the provisions of the Public Works Employment Act of 1976 for use as setoffs against budget appropriation in the amount indicated, and further to authorize the Selectmen to make pro-rata increases in the amount if estimated entitlements are increased or pro-rata reductions in the amount if estimated entitlements are reduced.

Appropriation Estimated Amount Town Officers Expenses \$162.

Article 17. It was voted to raise and appropriate the sum of \$350. as a contribution to the Contoocook Valley Mental Health Center.

Article 18. It was voted to authorize the Selectmen to apply for and accept grants of Federal or State Aid, or both, relative to disasters, civic improvements, highway safety and the detection, deterrence and apprehension of crime or criminals any or all, as may be available.

Article 19. It was voted to authorize the Board of Selectmen to accept or purchase on behalf of the Town any Federal or State surplus fire or highway equipment.

Article 20. It was voted to authorize the Selectmen to trade, sell or otherwise dispose of any surplus Town Property.

Article 21. It was voted to designate Bartlett Hill Road from Route 149 to the Francestown Town Line as scenic under the provisions of RSA 253:17 and 18 for the purposes of protecting and enhancing the scenic beauty of Deering.

Article 21a. It was voted to designate Pleasant Pond Road from Route 149 to the Francestown Line as scenic under the provisions of RSA 253:17 and 18 for the purposes of protecting and enhancing the scenic beauty of Deering.

Article 22. It was voted to confirm the status of the following roads as Class VI highways (not maintained by the Town).

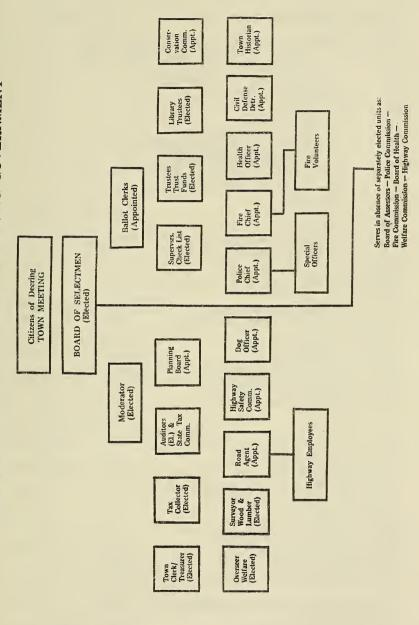
- a. Bartlett Hill Road from Poor Farm Road to Weare (.45 mile).
- b. Codman Hill Road, entire length (.80 mile).
- c. Driscoll Road from Tubbs Road to Range Road (.61 mile).
- d. Falls Road, Hunters house to Second N.H. Turnpike (1.19 miles).
- c. Gregg Hill Road, from Rush's house to Tubbs Hill Road (.39 mile).
- f. Hedgehog Mountain Road from McQuirk's house to Chamberlin's house (2.02 miles).
- g. Homestead Road from the Homestead east to Bartlett Hill Road (1.79 miles).
- h. Mine Road, entire length (.72 mile).
- i. Old Bennington Road, entire length (.40 mile).
- j. Old Clement Road, entire length (.71 mile).
- k. Old Francestown Road from McConnell's house southeast across Bartlett Hill Road and continuing to end (2.02 miles).
- l. Old Route 149 from East Deering Road to Route 149 (.54 mile) and across 149 to Weare Line (.13 mile).

- m. Tubbs Hill Road from Tolles house to Driscoll Road (1.59 miles).
- n. Wolf Hill Road from Long House Building to Fisher Road (.97 mile).
- Article 23. It was voted to accept the gift of a small triangular piece of land located at the intersection of Tubbs Hill Road and Driscoll Road from Land Systems Inc.
- Article 24. It was voted to authorize the transfer of the School House Lot, so-called, bordered by land now or formerly of Purdy Laferriere located on the Second N.H. Turnpike, to said Purdy Laferriere upon such terms and conditions as the Selectmen see fit.
- Article 25. It was voted to change the custom of putting pictures of people who have departed on the cover of the Town Report and instead honor the living. It was voted to so honor Howard E. Whitney next year.

Article 26. It was voted to thank Edwin Dutton and his committee for the fine job done on the Town History. Clara T. Rich and Marguerite Dutton were given a vote of thanks for their many years of service to the Town. It was voted to keep the polls open Town Meeting until the start of the meeting in the evening in order to give every one a chance to vote. It was moved that this Town Meeting instruct our Representatives to seek and actively support an effective Beverage Container Deposit Law at the next and, if necessary, ensuing legislative Sessions. It was voted to adjourne without date.

CLARA T. RICH
Deering Town Clerk

SCHEMATIC DIAGRAM OF TOWN OF DEERING GOVERNMENT



APPRAISAL LIST FOR TOWN OF DEERING As of April 1, 1977

NOT CORRECTED FOR SUBSEQUENT ABATEMENTS

Abbreviations Used To Describe Real Property
() Full Market value. Figure below shows
"Open Space" assessment value.

LO Land Only (No buildings)

LB Land and Buildings

LT Land and Trailer

TO Trailer Only

TB Trailer and Building

NS North Side (of Named Road)

ES East Side (of Named Road)

SS South Side (of Named Road)

WS West Side (of Named Road)

NR. Near

NR. Near			
	LAND	Blds.	TOTAL.
Abbate, Raymond V. P.			
Lot 1-001, LB Bartlett Hill Rd. 116 a.	25,880	9,000	34,880
Lot 1-803, LO ES Pleasant Pond Rd., 60 a.	15,210		15,210
Abbott, Francis W. & Elizabeth			
Lot 6-873, LO Blueberry Hill Rd., 6.6 a.	5,966		5,966
Abbott, Larry M. & Nancy G.			
Lot 10-005, LB ES Dudley Pond Rd., 1.1 a.	2,480	400	2,880
Lot 10-142, LB ES Dudley Pond Rd.	2,660	8,800	11,460
Abernethy, Bradford S. & Mary			
Lot 5-002, LB ES Reservoir, 2.9 a.	19,000	11,500	30,500
Abernethy, Robert G.	(35,250)		,
Lot 2/5-003, LB SS Reservoir, 28.5 a.	19,705	9,000	28,705
Acevedo, Edward & Jo-Ann			
Lot 2-004, LB Sky Farm Rd. & Old			
Cty Rd. 7.4 a.	10,750	12,100	22,850
Adams, Lester J.	•	,	·
Lot 5-801, LB ES Old Cty. Triangle 2 a.	3,750	2,150	5,900
Adams, Perley B. & Roberta E.	•	•	,
Lot 8-006, LB WS Old County Rd.	1,800	2,200	4,000
Alcock, Dorothy E.	•	·	•
Lot 3-007, LO ES Sky Farm Rd. 6.9 a.	8,400		8,400
Aldhizer, Mary M.	•		·
Lot 8-008, LO Dickey Hill Rd.	1,500		1,500
Allen, Elwood B. Jr. & Marilyn M.	,		,
Lot 12-009, LB ES River, 15 a.	5,250	3,600	8,850
Allen, Thomas G. & Carmen T.	(26,810)	•	ĺ
Lot 11/8-010, LB SS Dickey Hill Rd. 50 a.	20,870	23,000	43,870
, , , , , , , , , , , , , , , , , , , ,	(36,760)	,	•
Lot 11/8-011, LO NS Dickey Hill Rd. 71 a.	2,485		2,485
Althiede, Alan R.	,		,
Lot 6-013, LB Falls Rd. 15 a.	3,750	500	4,250
,	,		, ,

	Land	BLDS.	TOTAL
Alves, John J. Jr. & Anna			
Lot 9-014, LB WS 2nd N.H. Tnpke.	2,730	17,139	19,869
Anderson, Heirs of Anthony	0.000		0.000
Lot 4-015, LO E. Deering, 24 a.	3,000		3,000
Anderson, Philip	5 750	0.570	15 220
Lot 5-016, LB ES Deering Reservoir	5,750	9,570	15,320
Angers, Raymond E. & Sarah E.	E 250		5 250
Lot 7-018, LO E. Deering, 30 a.	5,250		5,250
Antis, Bruce	2,250	4,900	7,150
Lot 11-019, LB off Rte. 149 Lot 11-412, LO ES Rte. 149, 10.3 a.	10,850	1,500	10,850
Arnold, Frances P.	10,050		10,050
Lot 1-020, LO ES Pleasant Pond Rd. 60 a.	10,500		10,500
Arnold John P. & Stuart Clark Trustees	10,500		10,500
Lot 1-063, LO NR Pleasant Pond, 8.9 a.	3,000		3,000
Ashford, Maria	•,•••		-,
Lot 12-265, LB Manselville Rd. 7 a.	6,875	5,200	12,075
Ashforth, Henry Jr.	-,	,	
Lot 2-023, LB SS Reservoir, 12.5 a.	20,750	8,400	29,150
Ashforth, Henry Jr. & Eleanor Harvey	•		
Lot 2-024, LO SS Reservoir, 211/2 a.	18,200		18,200
Lot 2-768, LO Reservoir Rd. 51 a.	29,970		29,970
Auclair, Michael A. & Gail M.			
Lot 11-605, LB Off WS Rte. 149	2,500	13,680	16,180
Aucoin, Herve & Madeline			
Lot 10-355, LO SS Dudley Pond Rd. 16.27 a	. 11,680		11,680
Austin, Edward A. & Jacqueline			
Lot 4-533, LB ES Rte. 149, 23 a.	6,925	•	10,050
Bacon, Richard M. & Neale J.	(3,675)		=00
Lot 10-026, LO ES Old Henniker Rd. 20 a.	700	1 / / 70	700
Lot 10-027, LB WS Old Henniker Rd. 20 a.	11,100	16,650	27,750
Badolati, Daisy	4.000		4.000
Lot 5-028, LO ES Reservoir	4,000		4,000
Baer, Margaret D.			
Lot 11-029, LO Jct. Rte. 149 & Old	5,900		5,900
Cty Rd. 2 a.	(18,275)		3,900
Baghdoyan, Vazken Lot 11/10-030, LB NS North Rd. 48 a.	3,600	500	4,100
Lot 11/10-031, LO SS North Rd. 85 a.	(23,625)	300	1,100
Lot 11/10-031, LO 33 1401th Rd. 03 a.	2,975		2,975
Baker, Henrietta	2,0.0		-,-
Lot 8-032, LO Dickey Hill Rd.	1,500		1,500
Baldwin, Birgit S.	_,		,
Lot 5-033, LB ES Reservoir, 8 a.	13,950	8,000	21,950
Ball, John K. & Jean A.			
Lot 11-267, LB WS Rte. 149, 3.5 a.	4,450	16,800	21,250
Barker, Gerald B. & Helen A.			
Lot 11-034, LB NS Clement Hill Rd.	4,230	5,000	9,230
Barkhouse, Ellen G.			
Lot 5-035, LB WS Reservoir	4,750	10,800	15,550

	LAND	Blds.	TOTAL
Barrett, Douglas Lot T-481, TO Johnson City		3,500	3,500
Barrett, George & Margaret		3,300	3,300
Lot T-040, TB Johnson City		7,440	7,440
Barrett, Michael			
Lot T-457, TO Longwoods Park		3,850	3,850
Bartlett, Jeanne T.	10 1 10	20.000	20.140
Lot 7-038, LB ES Dudley Brook Rd. 5 a.	10,140	29,000	39,140
Batchelder, Sidney & Helen Lot 2-039, LB ES Reservoir Rd.	3,200	6,100	9,300
Bauman, Grace	.7,200	0,100	7,500
Lot T-891, TO Longwoods Park		10,000	10,000
Beane, Peter H. & Doris E.			
Lot 8-245, LB Old Cty Rd. 2 a.	3,600	30,960	34,560
Beard, Peter C. & Lou Ellen	2 4 50	40.077	
Lot 12-124, LB off WS Longwoods Rd. 3 a.	3,150	18,975	22,125
Beaudet, Ernest P. & Pearl R. Lot 11-041, LB WS Rtc. 149	2,975	12 300	15 365
Beaupre, Wilbur & Clara	2,973	12,390	15,365
Lot T-042, TB Johnson City		3,560	3,560
Beaven, Carol Michel		-,	-,
Lot 5-043, LB ES Reservoir	17,700	8,500	26,200
Beidman, Deborah			
Lot 936, LB Tubbs Hill Rd. 50 a.	18,950	14,000	32,950
Benkoe, Cornelius & Audrey	4.050	0.000	10.050
Lot 5-044, LB WS Reservoir	4,250	8,000	12,250
Bennett, Nancy R. Lot 6-045, LB NS Donovan Rd. 14 a.	8,850	42,400	51,250
Bennett, Nancy R. & Robert C.	0,070	72,700	31,230
Lot 6-538, LO Donovan Rd. 3.9 a.	2,085		2,085
Bennett, Stephen C. & Marjorie	(5,250)		,
Lot 4-046, LO off ES E. Deering Rd. 35 a.	2,100		2,100
Bennett, William W. & Erica M.			
Lot 12-047, LB Union St. 2 a.	5,550	7,500	13,050
Bergren, Cheryl	0.120	2 000	12.010
Lot 3/6-866, LO WS 2nd N.H. Tnpke. 8.63 a. Bernard, Louise C. & Robert	9,130	2,880	12,010
Lot 12-049, LB ES Fish & Game Rd., 12 a.	5,300	2,250	7,550
Bernasconi, Edwin & Gloria	0,000	2,200	1,000
Lot 5-050, LB WS Reservoir	3,125	4,680	7,805
Bertrand, Richard & Jean	·		·
Lot 5-051, LB WS Reservoir	7,125	4,600	11,725
Bertrand, Richard Jr. & Maureen P.			
Lot 5-238, LB WS Reservoir	5,610	3,585	9,195
Betts, Alfred Jr. & Maureen C.	2 000		2 000
Lot 3-928, LO WS 2nd N.H. Tnpke. Bhiladvala, Pallonji & Barbara	3,900		3,900
Lot 5-052, LB WS Deering Lake, 2 a.	10,200	7,500	17,700
Bickford, Myra	10,200	.,500	2.,.00
Lot 12-053, LB WS Manselville Rd., 2 a.	5,050	8,025	13,075

	LAND	BLDS.	TOTAL
Bidwell, John C. & Janet E.	F 200		7.200
Lot 925, LO WS Glen Rd. 9.3 a.	5,200		5,200
Bigwood, Aino E. Lot 7-054, LB WS Dudley Brook 4 a.	6.800	13,200	20.000
Bigwood, Ray	0,000	13,200	20,000
Lot 10-055, LO ES N. Deering Rd., 5 a.	3,000		3,000
Bilodeau, Florent R.	,		Í
Lot 5-056, LB ES Deering Lake	5,300	5,600	10,900
Bilodeau, Joyce E.			
Lot 5-297, LB WS Old Cty. Rd. 3 a.	5,800	1,600	7,400
Bishop, Alfred E. & May C.	(740	<i>(</i> 270	12.010
Lot 5-107, LB Deering Lake	6,740	6,270	13,010
Bissonnette, Theodore Lot 4-059, LTB ES E. Deering Rd.	2,650	4,100	6,750
Bittenbender, Virginia I.	(21,850)	1,100	0,750
Lot 5-060, LB WS Reservoir Rd. 19.5 a.	4,572	24,896	29,468
Black, James E. & Nancy & Richard & Judith 1	Black		
Lot 2/5-629, LO WS Reservoir 6 a.	9,050		9,050
Blanchette, Ernest H. & Jeannette			
Bliss, John G. Jr. & Geneva M.			
Lot 5-067, LB Driftwood Isle	5,100	5,950	
Lot 5-065, LB NS Reservoir	4,100	3,740	7,840
Bliss, Katharine S. Lot 8-068, LB Dickey Hill Rd.	3,470	7,350	10,820
Bliss, L. Denton & Carol	3,470	7,330	10,020
Lot 8-066, LO Dickey Hill Rd.	1,500		1,500
Bohuski, Vincent T. & Lorraine	-,		-,
Lot 6-897, LO Blueberry Hill Rd., 8.7 a.	4,884		4,884
Bolles, David & Alejandra			
Lot 4-070, LB ES E. Deering Rd. 23 a.	11,490	21,300	32,790
Bono, Gary L. & Barbara Power			
Lot 2-899, LB Old Cty. Rd. 4 a.	5,200	11,880	17,080
Borsick, Arthur & Helen	4.200	2 150	6 250
Lot 5-073, LB ES Deering Lake Lot 5-859, LB ES Deering Lake	4,000	2,150 250	6,350 4,250
Bose, Larry D. & Karen G.	4,000	200	τ,ωου
Lot 920, LO ES Driscoll Rd.	3,500		3,500
Boston & Maine R.R. Corp.	, ,		- ,
Lot 9-075, LO SS Longwoods Rd.	1,500		1,500
Boucher, Michael & Linda			
Lot T-824, TO Longwoods Park		4,875	4,875
Boudrot, Leo F. & Ethel	F 0F0	4.000	0.050
Lot 5-079, LB WS Deering Reservoir Boule, Gilbert E. & Mary M.	5,050	4,300	9,350
Lot 3-846, LB WS 2nd N.H. Tnpke. 20.91 a	0.610	16,200	25,810
Boulerisse, Raymond J. Jr.	. ,,010	10,200	20,010
Lot T-212, TO Longwoods Park		3,500	3,500
Brissette, Neal & Jeannette		, ,	. ,
Lot 6-081, LB WS 2nd N.H. Tnpke. 1 a.	2,830	10,000	12,830
•			

Procedlery Fugers & Daylone	LAND	BLDS.	TOTAL
Broadley, Eugene & Darlene Lot 6-082, LB WS 2nd N.H. Tnpke. Broomfield, Victor & Karen	5,610	13,450	19,060
Lot 7-083, LO E. Deering Rd. 3 a. Brown, James I. & Muriel J.	5,625		5,625
Lot 4-250, LB Cross Rd. 5 a. Brown, Robert	5,200 (12,500)	20,664	25,864
Lot 4-085, LO off E. Deering Rd. 55.5 a. Brown, Robert C. & Sally	3,330 (28,635)		3,330
Lot 10-086, LO WS Dudley Pond, 135 a. Browne, Adrian & Muriel	4,725		4,725
Lot 4-087, LO WS E. Deering Rd. 53 a. Lot 4-088, LB ES E. Deering Rd., 7 a.	27,100 6,500		27,100 6,650
Brozek, Josef Tomas Lot 10-090, LB WS Dudley Pond Rd. 15 a.	8,240	2,425	10,665
Bruder, Charles IV & Paula S. Lot 2-091, LB WS Old County Rd., 3.3 a.	4,950	6,995	11,945
Lot 2-425, LO SS Homestead Rd. 46 a.	(20,800) 4,165		4.165
Bryl, Zdzislawa Jessie Lot 11-844, LB WS Rte. 149	4,730	19,170	23,900
Brzozowski, John & Madeline Lot 5-094, 095, 096, LO WS Deering Lak	e 6,000		6,000
Lot 5-097, LB WS Deering Lake Lot 5-099, LO WS Deering Lake	10,950 1,680	5,475	16,425 1,680
Lot 5-100, LO WS Deering Lake Buker, Clayton A. & Annie R.	3,600		3,600
Lot 11-471, LO WS Rte. 149 Bumford, Walter B. Sr.	1,500		1,500
Lot 6-104, LB WS 2nd N.H. Tnpke. Burdette, George & Gertraut	2,780	4,000	·
Lot 6-248, LO ES Codman Hill Rd., 4.65 a. Burke, Thomas F. & Joan C.		17.730	2,895
Lot 1/4-105, LB WS Old Francest'n Rd. 25 a Lot 1/4-849, LO Old Francest'n Rd. 59.1 a. Burnham, Raymond		17,720	29,010 12,635
Lot T-828, TO Longwoods Park Burns, Richard M. & Elizabeth	(8,575)	5,250	5,250
Lot 7-747, LO E. Deering Rd. 10 a. Burns, Stephen K.	600		600
Lot 4/7-868, LB SS E. Deering Rd. 34.3 a. Burpee, Herbert H. & Yvette	22,620	33,580	56,200
Lot 8-544, LB Old Cty. Rd. 1 a. Lot 4/7-868, LB SS E. Deering Rd. 34.3 a.	4,400 22,620	6,120 33,580	10,520 56,200
Burwick, Jack & Helen Lot 5-106, LB Deering Reservoir	4,340	4,000	8,340
Bussler, David, Stockton, Clark Jr., Doyle, Stev Lot 4-108, LO off Cross Rd., 124 a.	vart 17,000		17,000
Butler, Sally Jr. Lot T-888, TO Longwoods Park		6,800	6,800

	LAND	BLDS.	TOTAL
Buttrick, Ervin W. & Madeleine F.			
Lot 5-109, LB WS Deering Reservoir	6,050	3,600	9,650
Cafaro, Joseph J. & Mary E.	7 500		7 500
Lot 2-782, LO off Old County Rd., 16 a.	7,500		7,500
Cake, Charles S. & Carroll R.	0.250	32,048	41,298
Lot 4-089, LB ES E. Deering Rd. 9.2 a.	9,250	32,040	41,290
Calderwood, Margaret B. Lot 5-111, LB ES Deering Reservoir, 2.25	0.050	15,500	25,450
Campbell, Willard A. & Diane	a. 5,550	10,000	20,100
Lot 8-819, LB Rte. 149 1.55 a.	4,560	20,160	24,720
Campbell, Willard & Marjorie	1,500	20,100	- 1,7 - 0
Lot 8-114, LB WS Rte. 149 1 a.	3,850	27,350	31,200
Canney, Sieger	,,	,	,
Lot 2-814, LO Old Cty. Rd. 12.8 a.	6,320		6,320
Cardinal, Norman H. & Simone R.			
Lot 3-663, LO WS Codman Hall Rd. 19.2 a	. 7,260		7,260
Carew, Anne T.			
Lot 5-118, LO Fisher Rd. 6.27 a.	10,300		10,300
Carew, James M. & Anne R.			
Lot 5-115, LB Rte. 149 2.79 a.		22,850	29,900
	(20,800)		
Lot 8-116, LO ES Rte. 149 33 a.	1,155		1,155
	(8,320)		205
Lot 5/8-117, LO NS Rte. 149 11 a.	385		385
Carew, Joseph E.	2 150		2.150
Lot 5-119, LO Gregg Hill Rd. 1.63 a.	3,150		3,150
Carew, Paul F.	< 000		6,000
Lot 5-120, LO WS Rte. 149 2.9 a.	6,000 (9,200)		0,000
Carew, Richard P. Lot 8-769, LO Fisher Rd. & Rte. 149, 10.3 a			360
Carew, Thomas W.	(10,260)		900
Lot 5/8-770, LO Fisher Rd. & Rte 149, 10.4			364
Carlton, Jack H.	u. 001		001
Lot 3-860, LO WS 2nd N.H. Tnpke. 8.32 a.	5,430		5,430
Carpenter, DeBernie & Jacqueline	,,,,,		,,
Lot 8-784, LB Old Cty. Rd. 2 a.	3,600	27,900	31,500
Carpenter, Lena			
Lot T-121, TO Johnson City		2,950	2,950
Carson, Jack & Jill	(13,650)		
Lot 4-727, LO WS E. Deering Rd. 17 a.	5,020		5,020
Cartelli, Phyllis & Lucy Royer			
Lot 5-122, LB Driftwood Isle	3,700	4,500	8,200
Carter, Robert & Delores			
Lot 5-123, LB WS Reservoir	4,900	3,800	8,700
Carter, Robert L. & Lillian	4.400		1 400
Lot 5-499, LO ES Reservoir	4,400		4,400
Casper, Edward B. & Helen M.	5 390	2,900	8,280
Lot 4-617, LTB WS Cross Rd. 19 a. Cavagnaro, Dennis E. & Diane	5,380	2,900	0,200
Lot 7-382, LO WS Glen Rd. 5 a.	4,050		4,050
100 7-302, 110 VVO CHEH IXU. 3 a.	1,000		1,000

	LAND	BLDS.	TOTAL
Cavagnaro, Edward J. & Josephine	2.100		7.100
Lot 7-913, LO Glen Rd. 4.2 a. Cereola, Ronald J. & Karin A.	3,100		3,100
Lot 2-151, LB WS Old Cty. Rd. 1.5 a.	3,750	15,120	18,870
Chamberlain, Eugene & Helen	(48,350)	13,120	10,070
Lot 7-125, LB WS E. Deering Rd. 170 a.	12,890	15,000	27,890
Chamberlin, T. Vance			
Lot 9-422, LB SS Hedgehog Mt. Rd. 3 a.	5,230	18,400	23,630
Chappell, Cecil & Mary			
Lot 10-126, LB WS N. Deering Rd. 57 a.	21,300	23,180	44,480
Chevy Hill Trust Lot 6/9-670, LO off ES Old Cty. Rd. 25 a.	(4,000)		075
Christian Herald Children's Home	875 (103,750)		87 <i>5</i>
Lot 8-127, LB WS Wolf Hill 305 a.		139 625	170,000
Lot 8-128, LB ES Wolf Hill 55 a.		49,550	
Christensen, John C. & Lisa Ann	11,110	17,550	70,075
Lot 9-232, LB WS 2nd N.H. Tnpke. 2 a.	6,750	25,000	31,750
Cilley, Jerry & Gertrude C.	,	,	
LTB, Lot 11-129, ES Rte. 149 6 a.	3,950	12,150	16,100
Cimeno, Richard T. & Rita G.	(11,150)		
Lot 11-358, LB NS Clement Hill Rd. 10.6 a.	1,570	4,620	6,190
Lot 906, LO off Clement Hill Rd. 2 a.	800		800
Clark, Gordon & Barbara			
Lot 9-132, LB WS Hedgehog Mt. Rd.	4,050	6,300	10,350
Clark, Grover C. & Jessie M.	0.660	C 200	15.070
Lot 9-806, LB ES Longwoods Rd. 10 a. Lot 9-133, LO WS Longwoods Rd. 35 a.	9,660	6,200	15,860
Clark, John R. & Linda Brown	7,475		7,475
Lot 2-610, LB ES Old Cty. Rd.	3,860	6,900	10,760
Clark, Laurie M.	3,000	0,700	10,700
Lot 6-513, LO Blueberry Hill 4.4 a.	2,560		2,560
Clark, Russell B. & Gertrude L.	-,		-,
Lot 9-134, LB ES Longwoods Rd.	3,250	6,275	9,525
Clark, Sheldon H. & Elizabeth C.			
Lot 4-135, LO ES E. Deering Rd., 2.5 a.	4,000		4,000
Clark, Theodore			
Lot B-136, BO Sky Farm Rd.		300	300
Clough, Ethel		2.000	2.000
Lot T-825, TO Longwoods Park		3,000	3,000
Cobbett, Edith M. & Edward Cobbett Lot 3-474, LB WS 2nd N.H. Tnpke. 5 a.	3,075	3,950	7,025
Lot 3-716, LO WS 2nd N.H. Tipke. 3 a.	3,100	3,930	3,100
Lot 3-192, LO WS 2nd N.H. Tnpke. 10.8 a.	7,900		7,900
Colburn, Howard & Ida	7,700		7,700
Lot T-208, TO Longwoods Park		2,400	2,400
Colburn, Kenneth		,	,
Lot T-856, TO Longwoods Park		5,000	5,000
Collette, Charles E.			
Lot 1/4-857, LO Rte. 149 & Bartlett			
Hill Rd. 7.5 a.	15,200		15,200

	LAND	BLDS.	TOTAL
Collins, Clifford R. & Christine			
Lot 6-877, LB Blueberry Hill 6.9 a. Condelli, Joseph & Josephine	5,160	22,700	27,860
Lot 12/9-141, LO ES Longwoods Rd. 9 a. Conroy, Bernard & Kathleen	2,875		2,875
Lot 4-851, LO ES E. Deering Rd. 63 a.	20,475		20,475
Lot 4-865, LO WS E. Deering Rd. 11 a.	10,400		10,400
Coppolo, Joyce M. Lot T-830, TO Longwoods Park	·	4,200	
Cordova, Victoria & Maxine Roberts		1,200	1,200
Lot T-458, TO Johnson City		2,730	2,730
Corliss, John F. & Vee B.		-,	-,
Lot 12-144, LBT Longwoods Rd. 4 a.	6,175	3,150	9,325
Cormier, Edward E. & Marie E.	,	,	,
Lot 7/4-146, LB SS Corl Rd. 11.2 a.	6,350	5,450	11,800
Corrado, John A. & Phyllis	,	,	,
Lot 7-102, LB North Rd. 5 a.	3,100	2,625	5,725
Corwin, William T. & Jill A.		,	
Lot T-831, TO Longwoods Park		3,000	3,000
Cote, Ernest H. & Pauline L.			
Lot 930, LO WS Tubbs Hill Rd. 5 a.	5,200		5,200
Cote, Roland F. & Rollande			
Lot 11-148, LB Clement Hill Rd. 3 a.	5,550	8,950	14,500
Lot 11-138, LO ES Rte. 149	690		690
Craighead, Douglas W. & Connie			
Lot 8-152, LB WS Old Cty. Lane 5.1 a.	8,720	19,785	28,505
Crane Katherine	(4,900)		
Lot 9-149, LO WS Londwoods Rd. 48.8 a.	1,838		1,838
Crane, Richard			
Lot 6-773, LO 2nd N.H. Tnpke. 7 a.	8,890		8,890
Craven, Virginia W.			
Lot 5-150, LB WS Reservoir Rd. 6 a.	12,780		47,830
Crofoot, Jack	(12,580)		
Lot 8-153, LB ES Old Cty. Rd. 21 a.	5,820	52,320	58,140
Crosby, Joseph & Dorothy			
Lot 6-421, LBT Bennington-Depot Rd.	1,750	2,200	3,950
Crossman, Stanley & Louise	(21,730)	12 (20	17 (00
Lot 6-154, LB ES 2nd N.H. Tnpke. 55 a.	4,060	13,630	17,690
Crowley, R. Paul Jr. & Janet	(18,280)	10.000	01.055
Lot 11-156, LB ES Rte. 149, 25 a.	8,455	12,900	21,355
Cuchetti, Louis C.	7.450	11 200	10 750
Lot 7-157, LB Peter Wood Hill Rd. 7 a. Cullinane, Mary Jane	7,450	11,300	18,750
Lot 8-158, LO Dickey Hill Rd.	1 500		1 500
	1,500		1,500
Currier, Doreen M. Lot 2-777, LO Old Cty. Rd. & Res. Dr. 10	16 000		16,900
Curtis, Kathleen	a. 10,700		10,900
Lot T-833, TO Longwoods Park		4,900	4,900
Cushing, Willard		1,700	1,700
Lot 5-160, LO ES Old Cty. Rd. 2 a.	4,080		4,080
Dot 7 Too, Do Do Old Oly, Rd. 2 a.	1,000		1,000

	LAND	BLDS.	TOTAL
Cutter, Gary & Barbara Lot T-835, TO Longwoods Park		9,000	9,000
Dagliere, Nicholas		,,,,,,,,	,,,,,,,,,,,,,,,,,,,,,,,,,,,,,,,,,,,,,,,
Lot 6-840, LO Blueberry Hill 2.8 a. Dalbec, Robert M. & Joyce	2,690		2,690
Lot T-826, TO Longwoods Park Dalphond, Andrea		5,250	5,250
Lot 6-728, LB WS 2nd N.H. Tnpke.	2,840	6,300	9,140
Daniels, Raymond & Kathleen Lot 11-139, LB WS Rte. 149 75.9 a.	16,425	1,620	18,045
Daniels, Stanley & Edith Lot 12-161, LO off Rte. 149, 24.5 a.	5,175		5,175
D'Auria, Francis X. & Margaret Lot 8-767, LO ES Old Cty. Rd. 2 a.	2,025		2,025
Davis, Marilyn	-,		_,
Lot 655, LT ES Manselville Rd.	2,250	1,100	3,350
Davis, Richard M. & Gloria J. Lot 5-162, LB WS Deering Reservoir	0.100	5,440	14 540
Davison, Louis Eestate	9,100 (5,130)	5,440	14,540
Lot 10-164, LO WS Old Henniker Rd. 16 Lot 10-166, LO ES Cross Rd. to Hen. 97 a.	a. 1,410		1,410
Lot 10-100, LO E3 Closs Rd. to 11ch. 97 a.	(22,110) 5,820		5,820
Davison, Robert	-,		,,,,,,
Lot 6-084, LT ES 2nd N.H. Tnpke. 1 a.	3,000	3,730	6,7 30
Davison, Shirley L. & Lucy F.	(18,750)	2.000	0 770
Lot 10-165, LB WS Old Henniker Rd. 80 a. Dawson, John & Penelope	6,750	2,000	8,750
Lot 11-167, LO ES Old Clement Hill Rd. 5.5	(2,960)		192
Lot 11-168, LB NS Clement Hill Rd., 193 a.	(79.550)		1/2
	12,900	27,450	40,350
Lot 11/8-169, LO SS Clement Hill	,	,	
Rd. 168.5 a.	(65,885)		
	5,897		5,897
Dawson, Jonathan T.	(18,950)		2.045
Lot 10/11-170, LO NS North Rd., 87 a.	3,045		3,045
Lot 11-171, LO NS Clement Hill Rd. 35 a.	(8,340)		1 225
Deane, Helen T.	1,225		1,225
Lot 11-172, LB WS Rte. 149	2,000	4,400	6,400
DeCarolis, Robert & Helen	2,000	1,100	0,.00
Lot 5-174, LB ES Deering Reservoir	6,350	6,240	12,590
Deering Conference Center			
Lot 5/2-766, LO SS Wolf Hill Rd. 227 a.	152,490		152,490
Lot 4-794, LO ES Cross Rd. 12 a.	9,660		9,660
Lot 5-796, LO ES Old Cty. Rd. 70 a.	23,475		23,475
Deering Fish & Game Club	(20,800)	2.750	6.004
Lot 9/12-179, LB WS Longwoods Rd., 99 a. Deering Lake Snowmobile Assn.	4,244	2,750	6,994
Lot 5-098, LB ES Fisher Rd., 1 a.	2,000	1,500	3,500

	LAND	Blds.	TOTAL
DeFusco, Anthony & Rose Marie			
Lot 7-542, LO WS E. Deering Rd. 7 a. Dejmal, Joseph & Blanche	7,440		7,440
Lot 8-774, LB ES Old Cty. Rd. 2.65 a.	3,040	24,040	27,080
DeJesus, Henry & Ora Lot 8-688, LO Tubbs Hill Rd. 52.3 a.	11,960		11,960
Demetrio, James P. & Charleen Lot 7-576, LO E. Deering, 10 a.	4,500		4,500
Derbyshire, James	4,000	2,100	6,100
Lot 5-181, LT NS Reservoir DeSorcy, Edmond & Viola	4,000	2,100	0,100
Lot T-155, TO Johnson City Deuse, Daniel M. & Susan		3,120	3,120
Lot 12-414, LB Union St.	2,440	5,670	8,110
DeVallet Trust			
Lot 1-183, LB WS Bartlett Hill Rd. 52 a.	21,300	6,000	27,300
Lot 1-184, LO ES Bartlett Hill Rd. 6 a.	5,700		5,700
Dickerman, Priscilla B.	2.000	0.220	11 220
Lot 6-439, LT ES 2nd N.H. Tnpke.	3,000	8,330	11,330
DiErrico, James J. & Vincent	2 600		2 600
Lot 3/6-246, LO ES Codman Hill Rd., 3.96 a			2,688 2,844
Lot 3/6-247, LO ES Codman Hill Rd., 4.48 a	. 2,844		4,077
Ditner, Joseph M. Jr. Lot 5-187, LB WS Deering Reservoir	3,500	5,450	8,950
Dlugos, Daniel & Margaret			
Lot 5-188, LB WS Reservoir	6,575	16,100	22,675
Dlugos, Robert S. & Florence Lot 5-240, LO WS Reservoir	6,075		6,075
Donovan, Andrew E.			
Lot 10-189, LB off ES Dudley Pond Rd. 35 a		2,800	9,550
Donovan, Heirs of Beatrice	(55,450)		
Lot 6/3-190, LO Donovan Rd. 337 a. Donovan, Daniel	11,795		11,795
Lot 6-539, LO Donovan Rd. 27 a.	5,550		5,550
Donovan, Jeremiah Jr. & Margaret	(5,670)		- ,
Lot 6-541, LB Donovan Rd. 22.8 a.	2,050	28,655	30,705
Dozois, Norris C. & Juliette	-,	,	, .
Lot 5-194, LB Hart Farm Rd., 1 a.	2,100	3,050	5,150
Lot 2-057, LB NS Skye Farm Rd., 4.75 a.	7,900		
Drew, Calvin C. & Eleanor R.			
Lot 5-521, LB WS Reservoir Rd. 8 a.	5,940	15,000	20,940
Drew, Larry W.	4.000		4.000
Lot 10-143, LO ES Dudley Pond Rd. 5 a. Driftwood Isle Assn.	4,980		4,980
Lot 5-074, LO NS Reservoir	2,500		2,500
Driscoll, Robert E.	(11,700)		
Lot 2-198, LB ES Reservoir, 30 a.	7,190	31,780	38,970
Lot 2-140, LB ES Reservoir Rd.	2,150	15,465	17,615
Drost, Margaret W.			
Lot 6-200, LB ES 2nd N.H. Tnpke. 3 a.	5,000	6,570	11,570

	LAND	Blds.	TOTAL
Ducharme, Arthur G. & Susan Lot 5-131, LO WS Deering Lake Duefield, William G.	4,000		4,000
Lot 11-201, LB Rte. 149 .5 a. Dumais, Donald W. & Melodie P.	1,500	500	2,000
Lot 12-203, LB WS River Rd. Dumais, James G. & Beverly	3,460	13,970	17,430
Lot 12-204, LB ES River Rd. Dumais, William J. & Louise	2,750	10,100	12,850
Lot 12-205, LO WS River Rd. Lot 12-206, LB ES River Rd.	1,000	14,810	1,000 19,400
Dumas, Gerard & Pauline	(51,245)	11,010	17,100
Lot 1-207, LO ES Bartlett Hill Rd. 222 a. Lot 10-209, LO SS North Rd. 18 a.	13,320 (8,220)		13,320
Dunn, Robert I.	1,080		1,080
Lot 2-211, LB ES Reservoir Rd. Dunos, Catherine	2,000	5,050	7,050
Lot T-892, TO Longwoods Park Dupree, Armand P. & Mary L.		10,000	10,000
Lot 3-940, LO 2nd N.H. Tnpke. Dupere, John P.	3,000		3,000
Lot 3-941, LO 2nd N.H. Tnpke. Duren, S. Edward Jr. & Patricia	3,000		3,000
Lot 10-202, LT Old Henniker Rd. 3 a. Dutton, Edwin C. & Jane E.	5,980	1,000	6,980
Lot 8-817, LB ES Rte. 149 4.7 a.	10,320	30,120	40,440
Dutton, Walter B. & Marguerite Lot 8/11-214, LB ES Rte. 149 132.3 a.	(39,745) 12,157	10,550	22,707
Lot 8-215, LO WS Rte. 149, 19.5 a.	(17,500) 1,451		1,451
Eastman, Floyd E. Jr. & Lois J. Lot 6-896, LB Blueberry Hill Rd., 1.4 a.	4,120	16,440	20,560
Ebeling, Karl H. & Signa Lot 2-394, LO off WS Old Cty. Rd. 14.9 a.	11,060		11,060
Edes, William M. & Beverly Lot 6-894, LB Blueberry Hill 2.7 a. Edwards, Allen C. & Patricia	3,940	16,590	20,530
Lor 11-217, LB Manselville Rd. 2 a. Edwards, Florence M.	5,750	12,670	18.420
Lot 11-218, LB WS Rte. 149 2 a. Lot 11-219, LO WS Rte. 149	4,100 1,500	15,300	18,400 1,500
Edwards, George Jr. & Maxine Lot 12-640, LB Union St.		9,250	
Edwards, Terrance & Janice Lot T-783, TO Longwoods Park	2,110	8,047	
Elbthal Realty Trust Lot 10-220, LO off Old Henniker Rd. 2 a.	3,000	0,017	3,000
Eldridge, Roy G. & Irene		00.010	
Lot 8-221, LB Dickey Hill Rd., 4 a.	3,950	20,610	24,560

	Land	BLDS.	TOTAL
Ellinwood, Christie S. Jr. & Albertine Lot 11-064, LB NS Clement Hill Rd.	2,750	8,900	11,650
Elliott, K. Jane Lot 8-222, LO Dickey Hill Rd., .5 a.	1,500		1,500
Elliott, Ronald M. & Aino Lot 7-223, LB WS Dudley Brook Rd.	3,820	27,520	31,340
Elliott, Ronald, Custodian Lot 7-224, LO WS Dudley Brook Rd.	6,780		6,780
Emery, Claton & Valerie Lot T-226, TB Land of Bumford		6,780	6,780
Emery, Randy Lot T-858, TO Land of Bumford		2,750	2,750
Erb, John D. Lot 4-227, LO SS Farrell Rd. 5 a.	6,400		6,400
Evarts, Richard R. & Pauline Lot 7/10-228, LB WS Dudley Pond Rd. 25 a. Lot 7/10-229, LO ES Dudley Pond Rd. 50 a.	13,980	3,520	17,500 19,730
Everton, John S. & Margaret Lot 5-230, LB ES Deering Reservoir 1.85 a.			
Faber, Paul W. & C. Beverly	4,750		
Facemire, Boyd & Leona Lot 5-231, LB SS Fisher Rd.	3,450		12,540
Fair, James & Faye Lot 5-233, LO WS Reservoir, 1 a.	3,525		3,525
Lot 5-234, LO WS Reservoir Lot 5-235, LO WS Reservoir, 1 a.	3,560 4,290		3,560 4,290
Lot 5-241, LB WS Reservoir 1 a. Lot 5-242, LO WS Reservoir	7,575 5,060	23,200	
Lot 5-244, LO WS Reservoir 5.13 a. Fajardo, Salvadore E.	5,590		5,590
Lot T-907, TO Longwoods Park	(30,910)		6,550
Lot 5-252, LB NS Farrell Rd. 50 a. Lot 4/5-253, LO SS Farrell Hill Rd., 60.5 a.	5,299	18,200	23,499
Lot 5-254, LO ES Rte. 149, 3 a.	2,133 (3,000)		2,133
Farrell, Raymond L. & Jeanne	105		105
Lot 5-664, LB Farrell Hill Rd. 2.5 a. Fay, Richard	5,400	12,920	18,320
Lot 5-255, LO Driftwood Isle Feather, Edith M.	2,430		2,430
Lot 6-257, LB ES 2nd N.H. Tnpke. Feather, Jean	9,810	9,875	19,685
Lot 6/9-256, LB WS 2nd N.H. Tnpke. 5 a. Feitzinger, Richard A. & Joyce	8,650	13,350	22,000
Lot 4-805, LO Rte. 149 33 a. Ferguson, Edward J. & Geraldine	34,960		34,960
Lot 4-373, LB WS Rte. 149 & SS Farrell			

	LAND	BLDS.	TOTAL
Rd. 1.09 a.	4,360	11,100	15,460
Lot 3-012, LO WS 2nd N.H. Tnpke. 11.73		,	6,550
Ferren, Dennis J. Jr.	•		,
Lot 8-862, LB Bowen School Rd. 4.6 a.	4,150	15,840	19,990
Fischer, Carl H. & Susan			
Lot 5-701, LB ES Reservoir	3,400	2,000	5,400
Fischer, Edwin & Agnes			
Lot 5-258, LO ES Deering Lake	1,000		1,000
Lot 5-259, LB WS Deering Lake	3,125	5,250	8,375
Fish, Robert B. & Beatrice			
Lot 5-260, LB ES Hart Farm Rd., 1.5 a.	2,950	6,000	8,950
Fisher, Orvis Estate	(33,870)		
Lot 5-261, LB SS Fisher Rd., 69 a.	5,105	9,850	14,955
Lot 5-262, LO ES Reservoir	1,250		1,250
Fitzpatrick, Leo J. & Eleanor			
Lot 8-263, LB WS Old Cty. Rd. 17 a.	6,275	8,800	15,075
Fitzpatrick, William J. & Diane			
Lot 4-540, LO Pleasant Pond Rd. 16.9 a.	11,000		11,000
Fontinha, Anthony J. & Ernestine			
Lot 937, LO WS Glen Rd. 5 a.	4,000		4,000
Fontinha, George S. & Helen M.	4.700		4.700
Lot 938, LO WS Glen Rd. 5 a.	4,700		4,700
Ford, Jane	C 7700	2.000	0.700
Lot 5-268, LB ES Reservoir	6,700	3,000	9,700
Franseen, Elmer, & Elizabeth	19 975	6 250	20.125
Lot 5-269, LB ES Reservoir, 10 a. Frederick, Herbert A. & Gertrude	13,875	6,250	20,125
Lot 4-270, LB NS Rte. 149, 35 a.	(18,140)	10.550	26 110
French, Robert L. V.	6,560	19,550	26,110
Lot 2/5-271, LO ES Old County Rd., 23 a.	(12,640) 644		644
Lot 3/5/2-272, LO WS Old Cty. Rd. 223 a.			077
Lot 3/3/2-2/2, LO W3 Old Cty. Rd. 223 a.	6,244		6,244
Fritzsching, Michael & Peggy Ann	0,277		0,277
Lot 7-185, LO off E. Deering Rd. 3.5 a.	3,000		3,000
Frye, David B. & Cheryl B.	(7,950)		3,000
Lot 3-163, LO ES Codman Hill Rd. 43 a.	2,580		2,580
Fuhs, Francis P.	2,500		2,500
Lot 8/5-273, LO ES Old Cty. Rd. 56 a.	17,750		17,750
Fulger, Mary	1,,,,,		17,7700
Lot T-810, TO Longwoods Park		6,040	6,040
Gager, Eleanor & Franklyn Welton		0,	-,
Lot 3-274, LB ES Codman Hill Rd., 25 a.	6,000	14,250	20,250
Gagnon, Raymond & Norma	,	,	,
Lot 11-275, LB NS Clement Hill Rd. 2.5 a.	4,080	9,200	13,280
Gagnon, Roger V. & Mary R.			
Lot 12-584, LO Fish & Game Rd.	2,250		2,250
Gahringer, Robert E.			
Lot 2-804, LO Reservoir Rd.	1,500		1,500
Gaides, Charles A. & Lynn B.			
Lot 8-779, LB Old Cty. Rd.	3,600	21,910	25,510
· ·			

Lang (07 LO Old Car. Dd 227 c	LAND	Blds.	TOTAL
Lot 8-687, LO Old Cty. Rd. 2.37 a. Gardner, Richard C. & Edward Hinkle	2,140		2,140
Lot 5-276, LO WS Reservoir	9,990		9,990
Garland, Robert C. Lot 10-069, LB Dudley Pond Rd. 8.3 a.	5,820	14,470	20,290
Garrison, Lois L. Lot 10-915, LO Dudley Pond	1,500		1,500
Gath, Frederick & Louise			
Lot 5-278, LB ES Reservoir Gavlik, Carl S. & Alice	3,800	5,400	9,200
Lot 5-279, LB NS Deering Lake	3,650	5,600	9,250
Geaumont, Donald & Kerry Lot 11-448, LB NS Clement Hill Rd. 2.5 a.	4,250	8,450	12,700
Gee, Clarence Lot T-912, TO Longwoods Park		3,200	3,200
Gerbert, Duane D. & Dorothy			
Lot 11-280, LB SS Clement Hill Rd. 2.5 a. Gianni, Marie J.	4,560	10,650	15,210
Lot 8-281, LO ES Rte. 149, 3.4 a.	4,700		4,700
Gilman, Lewis Jr. & Susan S. Lot 2-776, LB off ES Old Cty. Rd. 14 a.	13,750	29,480	43,230
Gilmore, Thomas R. Lot 6-875, LB Blueberry Hill Rd. 2 a.	4,520	17,040	21,560
Goode, Elizabeth	,		
Lot 2-282, LB ES Old Cty. Rd. 35 a. Goodman, Melvin	8,100	400	8,500
Lot 5-283, LB WS Reservoir Goodnow, Bradley Sr. & Maureen	6,000	7,000	13,000
Lot 4-173, LB Cross Rd. 4.4 a.	4,150	23,720	27,870
Goodwin, Lillian P. Lot 5-284, LB WS Reservoir	7,175	6,950	14,125
Gould, Mary A.			
Lot 10-914, LO Dudley Pond Gove, Francis X. & Marie R.	1,500		1,500
Lot 4/7-285, LB SS Corl Rd. 10.7 a.	7,950	4,550	12,500
Lot 7-286,LO ES E. Deering Rd. 33.5 a.	(17,900) 1,172		1,172
Gove, Harold T. & Margaret Lot 4/7-287, LB SS Corl Rd. 8.2 a.	6,220	3,630	9,850
Gove, John C. & Helene			
Lot 7-289, LB NS Corl Rd. Gove, Peter B. & Cora L.	2,750	3,150	5,900
Lot 7-290, LO NS Corl Rd. Gove, Robert E. & Shirley	1,500		1,500
Lot 7-291, LO NS Corl Rd	1,500		1,500
Gove, Thomas P. & Constance Lot 7-292, LO NS Corl Rd.	1,500		1,500
Lot 4/7-362, LO SS Corl Rd. 16.8 a.	(9,500) 588		588
	700		700

	LAND	Blds.	TOTAL
Green, Martin, Trustee for Constance &			
Suzanne Green			
Lot 2-296, LO Reservoir Rd. & Old			
Cty. Rd. 16 a.	14,580		14,580
Green, Maurice			
Lot 2-295, LB NS Reservoir Rd. 20 a.	13,710	34,650	48,360
Greene, Carroll E. & Florence	(7,850)		
Lot 5-298, LO ES Reservoir Rd., 10 a.	280		280
Lot 9-299, LTB Holton Crossing 32 a.	(16,650)		- 0
T MARK MOTAL O ! DI	5,207	2,650	7,857
Lot T-145, TO Holton Crossing Rd.		1,500	1,500
Greene, Carroll J.	2 100	4.100	C 100
Lot 9-303, LT ES 2nd N.H. Tnpke.	2,390		6,490
Lot 9-732, LB 2nd N.H. Tnpke. 3 a.	2,650	1,035	3,685
Greene, Elizabeth	1.250	17.460	21 710
Lot 9-304, LB WS 2nd N.H. Tnpke. 3 a.	4,250	17,460	21,710
Greene, James H. & Katina	2 (25	0.175	10.000
Lot 9-679, LB WS Hedgehog Mt. Rd.	2,625	8,175	10,800
Greene, Mary M.	6.600	750	7.250
Lot 5-300, LB NS Reservoir 1.02 a.	6,600	750	7,350
Lot 9-301, LO NS Holton Crossing Rd.	225	4.600	225
Lot 9-467, LT SS Holton Crossing Rd. 3 a.	3,100	4,600	7,700
Greene, Thomas & Patricia	5 500	7 240	12 940
Lot 9-307, LTB ES 2nd N.H. Tnpke. 3 a.	5,500 210	7,340	12,840 210
Lot 9-781, LO 2nd N.H. Tnpke.	210		210
Lot 8-306, LB ES Old Cty. Rd. at Bowen School Rd. 4.5 a.	7,110	1 070	9,080
Greenleaf, Robert K. & Esther	7,110	1,970	7,000
Lot 6/9/8-308, LO WS Old Cty. Rd. 210 a.	25,600		25,600
Gregg, Philip E. & Cynthia	23,000		25,000
Lot 11-309, LB NS Clement Hill Rd. 2 a.	3,540	10,850	14,390
Lot 11-838, LO Off Clement Hill Rd., 4.5 a.	1,800	10,000	1,800
Griffen, Robert C.	1,000		1,000
Lot 12-310, LB River Rd.	2,025	5,150	7,175
Griffith, William W. & Anne M.	2,023	3,130	,,,,,
Lot 7-311, LB Off E. Deering Rd., 12 a.	6,650	6,500	13,150
Griffiths, John J. & Leona	0,000	3,500	10,100
Lot 2-312, LB ES Reservoir Rd. 95 a.	33,920	16,180	50,100
Grimes, Harold & Joan	,.	,	,
Lot 8-845, LB SW of Rte. 149 4.9 a.	4,150	25,968	30,118
Grover, Bruce C.	-,	,-	,
Lot 8/11-588, LO ES Rte. 149 1 a.	3,800		3,800
Grund, Donald & Margarette	• /- · ·		,
Lot 11-313, LB WS Rte. 149 7.5 a.	7,000	19,500	26,500
Grund, John B. & Virginia	,	,	,
Lot 11-314, LO WS Rte. 149 7 a.	5,860		5,860
Guimond, Ralph A. & Isabelle D.	,		
Lot 5-315, LB NS Reservoir, .98 a.	10,750	10,175	20,925
Gunther, Paul W. & Kathleen			
Lot 935, LO WS Driscoll Rd. 5 a.	3,500		3,500
· · · · · · · · · · · · · · · · · · ·			

	Land	BLDS.	TOTAL
Guzley, Nicholas & Helen K.			
Lot 2-788, LO SS Reservoir Rd. 39 a.	20,880		20,880
Hackett, David E. & Ronald J.			
Lot 5-677, LB ES Old Cty. Rd.	4,070	2,700	6,770
Halas, Paul C. & Lorraine A.			22.750
Lot 7-675, LB E. Deering Rd. 8.08 a.	10,394	23,156	33,550
Hall, Robert C.	0.400		0.400
Lot 12-317, LO Off WS Manselville Rd., 6 a.	2,400		2,400
Hammer, Marvin E. & Dorothy A.	10.010	10.000	21 (20
Lot 9-318, LB WS 2nd N.H. Tnpke. 14 a.	10,830	10,800	21,630
Hammond, Carl & Marceline	C 450	4 500	10.050
Lot 5-319, LB Driftwood Isle	6,450	4,500	10,950
Lot 5-237, LO WS Reservoir	5,490		5,490
Hammond, Gary R.	6 200		£ 200
Lot 5-236, LO WS Reservoir	6,300		6,300
Hannaman, Alice E. Lot 7-320, LB NS Peter Wood Hill 80 a.	22,790	6,230	20.020
Hanneman, Edward G. & Marjorie	22,790	0,230	29,020
	9,725	7,220	16,945
Lot 7-321, LB SS E. Deering Rd., 41 a.	0,120	1,220	10,040
Hardy, Charles Estate Lot T-829, TO Longwoods Park		6,000	6,000
Hare, Herbert & Margaret		0,000	0,000
Lot 7-322, LB NS E. Deering Rd. 7 a.	4,900	12,485	17,385
Harvard, Anne K.	1,200	12,100	17,505
Lot 5-800, LB Sanctuary Island, 7 a.	30,000	2,200	32,200
Harrington, Michael & Mary	60,000	2,200	02,200
Lot T-323, TO Johnson City		6,375	6,375
Harvey, Henry D.	(24,530)	0,575	0,372
Lot 2-324, LB NS Reservoir Rd. 23 a.	20,515	9,675	30,190
Lot 2-325, LB WS Deering Reservoir 22 a.		,,0,,	20,170
Lot 1 313, 115 W Beering Reservoir 12 ii.	21,775	500	22,275
Lot 2-326, LB SS Campbell Rd. 258 a.	(35,650)		, -,-
2012 710, 22 00 00	13,790	69,800	83,590
Hatfield, Charles A. S.	(31,440)	0,,000	,-,-
	4,608		4,608
Lot 7-329, LO SS E. Deering Rd., 2 a.	4,450		4,450
Lot 7-330, LB NS E. Deering Rd. 20 a.	(12,855)		,
	6,489	26,150	32,639
Hauschildt, Paul & Louise	,	,	
Lot 8-332, LO ES Old Cty. Rd. 18 a.	7,100		7,100
Lot 8-333, LO ES Old County Rd.	1,425		1,425
Lot 8-334, LB ES Old Cty. Lane 1.5 a.	3,250	720	3,970
Lot 5-335, LB ES Deering Reservoir	5,700	13,310	19,010
Lot 5-336, LB Driftwood Isle	5,540	5,500	11,040
Hawkins, Richard A. & Pauline M.			
Lot 5-658, LB WS Deering Lake	9,250	6,270	15,520
Nathaniel Hawthorne College			
Lot 6-765, LB WS 2nd N.H. Tnpke.	4,250	8,150	12,400
Heath, Elroy & Marjorie	(30,700)		
Lot 8-338, LB ES Longhouse Rd. & WS			

Rte. 149 25 a.	LAND 6,055	Blds. 10,080	Total 16,135
Lot 8-339, LB WS Wolf Hill Rd. &	(20.160)		
Rte. 149 35 a.	(20,160) 2,855	350	3,205
Lot 8-340, LO ES Rte. 149 40 a.	(18,900)		
Hebert, Roger N. & Lynn E.	1,400 (16,775)		1,400
Lot 4-452, LB WS E. Deering Rd. 39.9 a.	8,096	5,600	13,696
Heespelink, Jan & Ruth	10.050	0.040	00.000
Lot 2-341, LB ES Reservoir Rd., 98 a. Hemenway, Norman & Joan	16,850	6,840	23,6 90
Lot 9-342, LTB 2nd N.H. Tnpke. 1 a.	3,000	8,050	11,050
Hemenway, Rodney & Jacqueline		0 1 10	
Lot 9-807, LTB 2nd N.H. Tnpke. 1 a. Henderson, Kenneth S. & Shirley M.	3,700	8,160	11,860
Lot 5-574, LB Driftwood Isle	4,650	3,800	8,450
Hennemuth, Richard C. & Ardys			
Lot 5-343, LB WS Old Cty. Rd.	8,860	3,840	12,700
Herrick, Jeannette Lot T-397, TO Longwoods Park		6,300	6,300
Hillsborough Investment Plans Inc.		-,	
Lot 12/9-431, LO ES Longwoods Rd. 73 a.	18,595		18,595
Hodge, Charles H. & Mathee Lot 9/6-348, LB ES 2nd N.H. Tnpke. 64 a.	15,520	27,780	43,300
Hoeflein, Hans H. & Ernestine M.	15,520	27,700	15,500
Lot 8-350, LO SS Rte. 149, 30 a.	5,250		5,250
Hogg, Charles R. & Mae S.	1.500		1,500
Lot 10-352, LO W Shore Dudley Pand Holdner, Erwin & Evelyn	1,500		1,500
Lot T-793, TO Longwoods Park		3,000	3,000
Lot 12/9-346, LB WS Longwoods Rd.	56,690	6,950	63,640
Lot 12-353, LB WS Longwoods Rd. 1.6 a.	3,300	7,320	10,620
Holmberg, Dale F. & Joan Lot 11-344, LB WS Manselville Rd., 10 a.	10,800	5,250	16,050
Honemann, Daniel & Dorothy		•	
Lot 8-354, LO Dickey Hill Rd.	1,500		1,500
Horning, Frank G. & Jean Lot 4-620, LB Rte. 149 a.	6,675	6,900	13,575
Hough, William F.	0,072	0,, 00	20,000
Lot 3-359, LB WS Sky Farm Rd. 70 a.	16,930	8,700	25,630
Howe, Jill O.	11,550	9,450	21,000
Lot 8-361, LB WS Old Cty. Lane 7 a. Hunter, Beatrice	(23,780)	7,130	21,000
Lot 6/3/5-369, LB SS Falls Rd., & WS			
Old County Rd., 120 a.	7,880	4,500	12,380
Lot 6/5-370, LB NS Falls Rd. 104 a.	(23,325) 6,570	11,250	17,820
Hunter, William L. & Mollie V.	-,		,-
Lot 5-479, LB WS Deering Lake	3,650	5,950	9,600
Lot 5-480, LO WS Deering Lake	1,500		1,500

	LAND	BLDS.	TOTAL
Huntley, Ruth A.			
Lot 11-371, LB WS Rte. 149	2,950	9,750	12,700
Incao, Robert P. & Denise M.			
Lot 7-734, LB SS E. Deering Rd. 11 a.	8,875	13,300	22,175
Ives, Charles W.			
Lot 3-374, LB SS Falls Road, 1 a.	1,000	750	1,750
Jackson, Teddy R. & Frances H.	4.4.50	22.420	
Lot 11/8-813, LB Rte. 149 1 a.	4,150	23,130	27,280
Janelle, Maurice & Pauline	4.050	F 050	0.000
Lot 5-375, LB ES Reservoir	4,250	5,050	9,300
Jarvis, Charles & Ruth	0.470	2 (25	12.005
Lot 10-376, LB NS North Rd. 8 a.	8,470	3,625	12,095
Lot 10-455, LB SS North Rd. 50 a.	13,590	600	14,190
Jewell, Charles F. & Dorothy	12 700	0.250	21.020
Lot 10-377, LB ES North Rd. 25 a. Lot 10-378, LO WS North Rd. 15 a.	12,780	8,250	21,030
	6,950		6,950
Johnson, Allan R. & Marilyn Lot 5-380, LB SS Fisher Rd. 1.4 a.	3,750	7 000	11.650
Johnson, Donald	3,/30	7,900	11,650
Lot T-210, TO Johnson City		1 200	1 800
Johnson, Donald J. & Jean E.		1,800	1,800
Lot 10-243, LO off Clement Hill Rd. 80.4 a.	8,040		8,040
Lot 10/7-381, LB Old Clement Rd. 52.4 a.	12,900	4,200	17,100
Johnson, Ernest & Henrietta	12,700	7,200	17,100
Lot 9-383, LTB Holton Crossing Rd.	2,950	6,040	8,990
Johnson, Robert B. Sr. & Beatrice	2,750	0,010	0,770
Lot 4-384, LB SS Camp Rd. 2 a.	4,050	10,380	14,430
Lot 4-385, LO SS Camp Rd. 54 a.	(21,515)	10,500	11,150
200 1 707, 20 00 Oamp Rai 7 1 ai	6,717		6,717
Johnson, Robert B. Jr.	0,717		0,717
Lot B-093, BO SS Camp Rd.		15,000	15,000
Lot B-698, BO WS Rte. 149		,	2,400
Jones, Charles & Shirley		-,	-,
Lot 3-523, LO WS 2nd N.H. Tnpke. 6.42 a.	5,100		5,100
Jones, Thomas & Deborah	, .		,
Lot 11-780, LB Rte. 149	4,870	23,820	28,690
Lot 11-363, LB WS Manselville Rd.	4,270		11,120
Jordan, Harry Jr.	ŕ	,	•
Lot 10-387, LO NS North Rd. 40.4 a.	9,120		9,120
Kacmarcik, William & Frances			
Lot 11-428, LB ES Rte. 149 1.62 a.	6,200	21,380	27,580
Kapteina, John T. & Lillian			
Lot 7/10-388, LB E. Deering Rd. 30 a.	11,400	23,690	35,090
Kelley, Alfred E. & Judith M.			
Lot 2-017, LB SS Sky Farm Rd. 6 a.	6,290	1,800	8,090
Kelley, Nancy H.			
Lot 11-390, LBT off Rte. 149 18 a.	6,100	11,500	17,600
Kemp, Mildred			
Lot 8-391, LO ES Old Cty. Lane 3.5 a.	3,100		3,100

	LAND	Blds.	TOTAL
Kendall, Robert C. & Clara M.	4.000	0.040	10.040
Lot 5-392, LB WS Reservoir	4,000	6,040	10,040
Kerouac, Armand Jr. & Jeannette	1175	4.450	0 695
Lot 5-176, LB ES Driftwood Isle	4,175	4,450	8,625
Kiblin, Ada C. Estate Lot 6-395, LB ES 2nd N.H. Tnpke. 48 a.	15,300	11,450	26,750
Lot 6/9-396, LO WS 2nd N.H. Tipke, 46 a.	5,250	11,700	5,25 0
Kiblin, Edward G.	0,200		0,200
Lot 6-398, LO WS 2nd N.H. Tnpke. 20 a.	5,290		5,290
Lot 6/3-399, LO SS Benn. Rd. & WS	3,270		3,270
Codman Hill 80 a.	15,400		15,400
Lot 6-400, BO ES 2nd N.H. Turnpike	13,100	500	500
Kiblin, Howard		000	000
Lot 2-401, LO NS Old Cty. Rd. 20 a.	3,500		3,500
Kiblin, Rodney	. ,		, ,
Lot 6-402, LO ES 2nd N.H. Tnpke. 15 a.	8,390		8,390
Lot 6-403, LO ES 2nd N.H. Tnpke. 24 a.	5,200		5,200
Kimball, Estate of Flora B.	•		ĺ
Lot 11-404, LB ES Dickey Hill Rd. 6 a.	8,590	4,750	13,340
Lot 11-618, LB WS Dickey Hill Rd. 84 a.	19,550	2,150	21,700
Kimball, James C.			
Lot 9/12/11-405, LO off Rte 149, 25 a.	3,900		3,900
King, Anna M.			
Lot 3-407, LO ES 2nd N.H. Tnpke. 458 a.	52,470		52,470
Lot 3-408, LO WS 2nd N.H. Tnpke., 7 a.	2,000		2,000
King, Bruce			
Lot T-852, TO Longwoods Park		6,900	6,900
King, David & Anne			
Lot T-853, TO Longwoods Park		9,000	9,000
Kirshneur, Maxine	a #00		2 #00
Lot 4-409, LO ES E. Deering Rd. 1.5 a.	3,500		3,500
Klein, Michael P.	0.000		0.000
Lot 11-410, LO off Rte. 149, 6 a.	3,900		3,900
Koson, Jacob H. & Patricia	E 400		5 400
Lot 3-661, LO Codman Hill Rd., 13 a.	5,400		5,400
Kristiansen, Harold & Olga Lot 3-939, LB WS 2nd N.H. Tnpke. 4.01 a.	3,480	15,980	19,460
Lot 3-413, LB WS 2nd N.H. Tnpke. 4.01 a.	3,500	9,135	12,635
Kulbacki, Frederick & Alice	3,300	9,133	12,033
Lot 9-415, LB SS Hedgehog Mt. Rd. 15 a.	5,790	19,875	25,665
Kulbacki, William S. & Alice N.	3,770	17,073	23,003
Lot 12-302, LO SS Manselville Rd. 6 a.	1,500		1,500
Lot 12-416, LB WS River Rd.	3,450	11,830	15,280
Labbe, Romeo J. & Giselle M.	2,100	-1,000	,
Lot 5-180, LB ES Reservoir	5,300	6,010	11,310
Lachut, Phyllis	(12,600)	-,	,-
Lot 4/1-417, LB SS Rte. 149 12 a.	4,100	19,250	23,350
Lachut, Stanley E. & Priscilla			
Lot 5-418, LO Driftwood Isle	2,200		2,200
Lot 5-419, LO Driftwood Isle	2,150		2,150
,	·		

	LAND	BLDS.	TOTAL
LaFerriere, Purdy Lot 6-420, LO ES 2nd N.H. Tnpke. 30.34 a.	20,560		20,560
Laliberte, Denis & Pauline	20,500		20,300
Lot 4-918, LB E. Deering Rd. 6 a. Lambert, George & Thelma	9,587	20,455	30,042
Lot T-811, TO Longwoods Park		6,500	6,500
Land Systems Inc.	(46,180)		
Lot 7-195, LO ES Glen Rd. 111.7 a.	3,910		3,910
Lot 4/7-196, LO SS Old Center	(61,300)		E 222
Range Rd. 149.5 a.	5,233		5,233
Lot 4/7-197, LO ES Driscoll Rd. 31.1 a.	(13,940) 1,088		1,088
Lot 7-672, LO SS Tubbs Hill Rd. 18.1 a.	(8,740)		1,000
Lot 7-072, EO 55 1 dobs 11m Rd. 18.1 a.	633		633
Lot 6-874, LO SS Benn. Depot Rd. 3.2 a. Landon, William J.	3,040		3,040
Lot 9/12-423, LO off Longwoods Rd., 8 a.	2,000		2,000
Lane, Albert F.	,		,
Lot 12-426, LTB, ES River Rd.	2,280	8,130	10,410
Lane, Dennis			
Lot 4-092, LB ES E. Deering Rd.	2,700	16,400	19,100
Langlois, Frank A. & Helen			
Lot 8-429, LO Old Cty. Rd. & Bowen			
School Rd. 3.09 a.	4,090		4,090
Lot 8-430, LB ES Old Cty. Rd. 4.5 a.		16,750	
Lot 5-427, LB Driftwood Isle	4,900	11,760	16,6 60
Lanman, Thomas H. & Mary E.			
Lot 2-785, LO SS Reservoir Rd. 23 a.	13,770		13,770
LaSalle, Dennis H. & Lynne			0 (77
Lot 11-406, LB WS Rte. 149 1 a.	3,250	6,425	9,675
Lauber, Burtis & Jane	2 500		3.500
Lot 926, LO WS Driscoll Rd. 5 a.	3,500		3,500
Laughlin, William & Doris Lot 11/432, LB WS Bridge St.	2,700	17,290	10.000
Lavoie, Jeffrey J.	2,700	17,290	19,990
Lot T-501, TO Johnson City		3,000	3,000
Layton, Robert X. & Ruth E.		3,000	2,000
Lot T-823, TO Longwoods Park		5,600	5,600
Ledoux, Donald J. & Claire		3,000	3,000
Lot 5-316, LB WS Reservoir	5,250	6,850	12,100
Ledoux Edward J. Jr. & Rachel	,	-,	- ,
Lot 5-080, LO ES Reservoir	4,000		4,000
Lentz, Walter J.	,		•
Lot 3,433, LO WS 2nd N.H. Tnpke. 14.5 a.	7,450		7,450
Letendre, Robert R.			
Lot 7-327, LO ES E. Deering Rd.	2,700		2,700
Levin, Laurence & Sylvia	(21,130)		
Lot 7-434, LO WS Glen Rd. & NS			
Tubbs Rd. 140 a.	8,400		8,400

	LAND	BLDS.	TOTAL
Ligouri, Ferdinand & Ebba			
Lot 5-436, LO Driftwood Isle	3,300		3,300
Lot 5-437, LB WS Deering Reservoir	8,575	6,300	14,875
Lincoln, LeRoy R. & Marilyn B.	(14,390)		
Lot 931, LB Driscoll Rd. 29.1 a.	5,630	33,400	3 9, 030
Lindquist, Joseph & Esther			
Lot 5-440, LO ES Old Ctv. Rd.	1,830		1,830
Lot 5-441, LB Off WS Old County Rd., 25	a. 3,900	7,045	10,945
Lindsay, James M. & Marcia	2 200		2 #00
Lot 9-442, LO NS Hedgehog Mt. Rd. 10 a.	3,500		3,500
Little, Herbert E. & Deborah S.	10 475	= 000	17 275
Lot 5-443, LB WS Deering Lake, 1 a.	10,475	5,800	16,275
Lorden, Francis J.	(8,950)		1 112
Lot 8/9-445, LO WS Old County Rd., 42.6			1,113
Lorden Lumber Co.	(15,000)		2,324
Lot 1-446, LO ES Pleasant Pond Rd., 83 a. Lot 9-447, LO SS Hedgehog Mt. Rd. 105 a.	2,324 (12,000)		4,347
Lot 9-447, LO 33 Hedgellog Mt. Rd. 103 a.	2,940		2,940
Lucas, Frederick & Margaret	2,710		2,710
Lot 5-449, LB WS Old Cty. Rd. 42 a.	11,200	4,280	15,480
Lucas, Frederick Jr. & Joan	11,200	1,200	15,100
Lot 5-450, LO WS Old Cty. Rd. 40 a.	8,590		8,590
Luciani, Robert T.	-,-,-		-,-,-
Lot 919, LB Reservoir Rd. 5 a.	5,400	150	5,550
Lunden, William	,		Í
		2,000	2,000
Lot T-889, TO Longwoods Park Lynch, Albert		2,000	2,000
Lot T-889, TO Longwoods Park	6,900	2,000	2,000 6,900
Lot T-889, TO Longwoods Park Lynch, Albert	6,900	2,000	
Lot T-889, TO Longwoods Park Lynch, Albert Lot 1-821, LO NS Homestead Rd. 36 a. Lyne, Mary C. Lot 8-453, LO Dickey Hill Rd.	6,900 1,500	2,000	
Lot T-889, TO Longwoods Park Lynch, Albert Lot 1-821, LO NS Homestead Rd. 36 a. Lyne, Mary C. Lot 8-453, LO Dickey Hill Rd. Lyons, Reginald			6,900 1,500
Lot T-889, TO Longwoods Park Lynch, Albert Lot 1-821, LO NS Homestead Rd. 36 a. Lyne, Mary C. Lot 8-453, LO Dickey Hill Rd. Lyons, Reginald Lot T-191, TO Johnson City	1,500	2,000 4,950	6,900
Lot T-889, TO Longwoods Park Lynch, Albert Lot 1-821, LO NS Homestead Rd. 36 a. Lyne, Mary C. Lot 8-453, LO Dickey Hill Rd. Lyons, Reginald Lot T-191, TO Johnson City McAlister, Nellie P.	1,500 (21,625)	4,950	6,900 1,500 4,950
Lot T-889, TO Longwoods Park Lynch, Albert Lot 1-821, LO NS Homestead Rd. 36 a. Lyne, Mary C. Lot 8-453, LO Dickey Hill Rd. Lyons, Reginald Lot T-191, TO Johnson City McAlister, Nellie P. Lot 9-503, LB WS 2nd N.H. Tnpke. 53 a.	1,500 (21,625) 6,300		6,900 1,500
Lot T-889, TO Longwoods Park Lynch, Albert Lot 1-821, LO NS Homestead Rd. 36 a. Lyne, Mary C. Lot 8-453, LO Dickey Hill Rd. Lyons, Reginald Lot T-191, TO Johnson City McAlister, Nellie P.	1,500 (21,625) 6,300 (8,800)	4,950	6,900 1,500 4,950 22,800
Lot T-889, TO Longwoods Park Lynch, Albert Lot 1-821, LO NS Homestead Rd. 36 a. Lyne, Mary C. Lot 8-453, LO Dickey Hill Rd. Lyons, Reginald Lot T-191, TO Johnson City McAlister, Nellie P. Lot 9-503, LB WS 2nd N.H. Tnpke. 53 a. Lot 6-504, LO WS 2nd N.H. Tnpke 73 a.	1,500 (21,625) 6,300 (8,800) 3,185	4,950	6,900 1,500 4,950
Lot T-889, TO Longwoods Park Lynch, Albert Lot 1-821, LO NS Homestead Rd. 36 a. Lyne, Mary C. Lot 8-453, LO Dickey Hill Rd. Lyons, Reginald Lot T-191, TO Johnson City McAlister, Nellie P. Lot 9-503, LB WS 2nd N.H. Tnpke. 53 a.	1,500 (21,625) 6,300 (8,800) 3,185 (88,950)	4,950 16,500	6,900 1,500 4,950 22,800 3,185
Lot T-889, TO Longwoods Park Lynch, Albert Lot 1-821, LO NS Homestead Rd. 36 a. Lyne, Mary C. Lot 8-453, LO Dickey Hill Rd. Lyons, Reginald Lot T-191, TO Johnson City McAlister, Nellie P. Lot 9-503, LB WS 2nd N.H. Tnpke. 53 a. Lot 6-504, LO WS 2nd N.H. Tnpke 73 a. Lot 6/9-619, LB ES 2nd N.H. Tnpke. 567 a.	1,500 (21,625) 6,300 (8,800) 3,185	4,950 16,500	6,900 1,500 4,950 22,800
Lot T-889, TO Longwoods Park Lynch, Albert Lot 1-821, LO NS Homestead Rd. 36 a. Lyne, Mary C. Lot 8-453, LO Dickey Hill Rd. Lyons, Reginald Lot T-191, TO Johnson City McAlister, Nellie P. Lot 9-503, LB WS 2nd N.H. Tnpke. 53 a. Lot 6-504, LO WS 2nd N.H. Tnpke 73 a. Lot 6/9-619, LB ES 2nd N.H. Tnpke. 567 a. McAlister, Everett & Muriel	1,500 (21,625) 6,300 (8,800) 3,185 (88,950) 16,316	4,950 16,500 1,250	6,900 1,500 4,950 22,800 3,185 17,566
Lot T-889, TO Longwoods Park Lynch, Albert Lot 1-821, LO NS Homestead Rd. 36 a. Lyne, Mary C. Lot 8-453, LO Dickey Hill Rd. Lyons, Reginald Lot T-191, TO Johnson City McAlister, Nellie P. Lot 9-503, LB WS 2nd N.H. Tnpke. 53 a. Lot 6-504, LO WS 2nd N.H. Tnpke 73 a. Lot 6/9-619, LB ES 2nd N.H. Tnpke. 567 a. McAlister, Everett & Muriel Lot 6-505, LB ES 2nd N.H. Tnpke. 3 a.	1,500 (21,625) 6,300 (8,800) 3,185 (88,950) 16,316 4,800	4,950 16,500	6,900 1,500 4,950 22,800 3,185 17,566 14,700
Lot T-889, TO Longwoods Park Lynch, Albert Lot 1-821, LO NS Homestead Rd. 36 a. Lyne, Mary C. Lot 8-453, LO Dickey Hill Rd. Lyons, Reginald Lot T-191, TO Johnson City McAlister, Nellie P. Lot 9-503, LB WS 2nd N.H. Tnpke. 53 a. Lot 6-504, LO WS 2nd N.H. Tnpke 73 a. Lot 6/9-619, LB ES 2nd N.H. Tnpke. 567 a. McAlister, Everett & Muriel Lot 6-505, LB ES 2nd N.H. Tnpke. 3 a. Lot 6-506, LO off 2nd N.H. Tpike, 42 a.	1,500 (21,625) 6,300 (8,800) 3,185 (88,950) 16,316 4,800 6,700	4,950 16,500 1,250	6,900 1,500 4,950 22,800 3,185 17,566
Lot T-889, TO Longwoods Park Lynch, Albert Lot 1-821, LO NS Homestead Rd. 36 a. Lyne, Mary C. Lot 8-453, LO Dickey Hill Rd. Lyons, Reginald Lot T-191, TO Johnson City McAlister, Nellie P. Lot 9-503, LB WS 2nd N.H. Tnpke. 53 a. Lot 6-504, LO WS 2nd N.H. Tnpke 73 a. Lot 6/9-619, LB ES 2nd N.H. Tnpke. 567 a. McAlister, Everett & Muriel Lot 6-505, LB ES 2nd N.H. Tnpke. 3 a. Lot 6-506, LO off 2nd N.H. Tpike, 42 a. McAlister, Robert & Hazel	1,500 (21,625) 6,300 (8,800) 3,185 (88,950) 16,316 4,800 6,700 (3,800)	4,950 16,500 1,250	6,900 1,500 4,950 22,800 3,185 17,566 14,700 6,700
Lot T-889, TO Longwoods Park Lynch, Albert Lot 1-821, LO NS Homestead Rd. 36 a. Lyne, Mary C. Lot 8-453, LO Dickey Hill Rd. Lyons, Reginald Lot T-191, TO Johnson City McAlister, Nellie P. Lot 9-503, LB WS 2nd N.H. Tnpke. 53 a. Lot 6-504, LO WS 2nd N.H. Tnpke 73 a. Lot 6/9-619, LB ES 2nd N.H. Tnpke. 567 a. McAlister, Everett & Muriel Lot 6-505, LB ES 2nd N.H. Tnpke. 3 a. Lot 6-506, LO off 2nd N.H. Tpike, 42 a. McAlister, Robert & Hazel Lot 6-507, LO WS 2nd N.H. Tnpke. 25 a.	1,500 (21,625) 6,300 (8,800) 3,185 (88,950) 16,316 4,800 6,700 (3,800) 250	4,950 16,500 1,250	6,900 1,500 4,950 22,800 3,185 17,566 14,700
Lot T-889, TO Longwoods Park Lynch, Albert Lot 1-821, LO NS Homestead Rd. 36 a. Lyne, Mary C. Lot 8-453, LO Dickey Hill Rd. Lyons, Reginald Lot T-191, TO Johnson City McAlister, Nellie P. Lot 9-503, LB WS 2nd N.H. Tnpke. 53 a. Lot 6-504, LO WS 2nd N.H. Tnpke 73 a. Lot 6/9-619, LB ES 2nd N.H. Tnpke. 567 a. McAlister, Everett & Muriel Lot 6-505, LB ES 2nd N.H. Tnpke. 3 a. Lot 6-506, LO off 2nd N.H. Tpike, 42 a. McAlister, Robert & Hazel	1,500 (21,625) 6,300 (8,800) 3,185 (88,950) 16,316 4,800 6,700 (3,800) 250 (4,600)	4,950 16,500 1,250	6,900 1,500 4,950 22,800 3,185 17,566 14,700 6,700
Lot T-889, TO Longwoods Park Lynch, Albert Lot 1-821, LO NS Homestead Rd. 36 a. Lyne, Mary C. Lot 8-453, LO Dickey Hill Rd. Lyons, Reginald Lot T-191, TO Johnson City McAlister, Nellie P. Lot 9-503, LB WS 2nd N.H. Tnpke. 53 a. Lot 6-504, LO WS 2nd N.H. Tnpke 73 a. Lot 6/9-619, LB ES 2nd N.H. Tnpke. 567 a. McAlister, Everett & Muriel Lot 6-505, LB ES 2nd N.H. Tnpke. 3 a. Lot 6-506, LO off 2nd N.H. Tpike, 42 a. McAlister, Robert & Hazel Lot 6-507, LO WS 2nd N.H. Tnpke. 25 a. Lot 6-508, LO ES 2nd N.H. Tnpke. 18 a.	1,500 (21,625) 6,300 (8,800) 3,185 (88,950) 16,316 4,800 6,700 (3,800) 250 (4,600) 180	4,950 16,500 1,250 9,900	6,900 1,500 4,950 22,800 3,185 17,566 14,700 6,700 250 180
Lot T-889, TO Longwoods Park Lynch, Albert Lot 1-821, LO NS Homestead Rd. 36 a. Lyne, Mary C. Lot 8-453, LO Dickey Hill Rd. Lyons, Reginald Lot T-191, TO Johnson City McAlister, Nellie P. Lot 9-503, LB WS 2nd N.H. Tnpke. 53 a. Lot 6-504, LO WS 2nd N.H. Tnpke 73 a. Lot 6/9-619, LB ES 2nd N.H. Tnpke. 567 a. McAlister, Everett & Muriel Lot 6-505, LB ES 2nd N.H. Tnpke. 3 a. Lot 6-506, LO off 2nd N.H. Tpke. 42 a. McAlister, Robert & Hazel Lot 6-507, LO WS 2nd N.H. Tnpke. 25 a. Lot 6-508, LO ES 2nd N.H. Tnpke. 18 a. Lot 6-510, LB NS Benn. Depot Rd. 19 a.	1,500 (21,625) 6,300 (8,800) 3,185 (88,950) 16,316 4,800 6,700 (3,800) 250 (4,600)	4,950 16,500 1,250	6,900 1,500 4,950 22,800 3,185 17,566 14,700 6,700
Lot T-889, TO Longwoods Park Lynch, Albert Lot 1-821, LO NS Homestead Rd. 36 a. Lyne, Mary C. Lot 8-453, LO Dickey Hill Rd. Lyons, Reginald Lot T-191, TO Johnson City McAlister, Nellie P. Lot 9-503, LB WS 2nd N.H. Tnpke. 53 a. Lot 6-504, LO WS 2nd N.H. Tnpke 73 a. Lot 6/9-619, LB ES 2nd N.H. Tnpke. 567 a. McAlister, Everett & Muriel Lot 6-505, LB ES 2nd N.H. Tnpke. 3 a. Lot 6-506, LO off 2nd N.H. Tpke. 42 a. McAlister, Robert & Hazel Lot 6-507, LO WS 2nd N.H. Tnpke. 25 a. Lot 6-508, LO ES 2nd N.H. Tnpke. 18 a. Lot 6-510, LB NS Benn. Depot Rd. 19 a. McCarthy, Charles F.	1,500 (21,625) 6,300 (8,800) 3,185 (88,950) 16,316 4,800 6,700 (3,800) 250 (4,600) 180 8,700	4,950 16,500 1,250 9,900	6,900 1,500 4,950 22,800 3,185 17,566 14,700 6,700 250 180 14,150
Lot T-889, TO Longwoods Park Lynch, Albert Lot 1-821, LO NS Homestead Rd. 36 a. Lyne, Mary C. Lot 8-453, LO Dickey Hill Rd. Lyons, Reginald Lot T-191, TO Johnson City McAlister, Nellie P. Lot 9-503, LB WS 2nd N.H. Tnpke. 53 a. Lot 6-504, LO WS 2nd N.H. Tnpke 73 a. Lot 6/9-619, LB ES 2nd N.H. Tnpke. 567 a. McAlister, Everett & Muriel Lot 6-505, LB ES 2nd N.H. Tnpke. 3 a. Lot 6-506, LO off 2nd N.H. Tpike, 42 a. McAlister, Robert & Hazel Lot 6-507, LO WS 2nd N.H. Tnpke. 25 a. Lot 6-508, LO ES 2nd N.H. Tnpke. 18 a. Lot 6-510, LB NS Benn. Depot Rd. 19 a. McCarthy, Charles F. Lot 5-511, LO WS Reservoir	1,500 (21,625) 6,300 (8,800) 3,185 (88,950) 16,316 4,800 6,700 (3,800) 250 (4,600) 180	4,950 16,500 1,250 9,900	6,900 1,500 4,950 22,800 3,185 17,566 14,700 6,700 250 180
Lot T-889, TO Longwoods Park Lynch, Albert Lot 1-821, LO NS Homestead Rd. 36 a. Lyne, Mary C. Lot 8-453, LO Dickey Hill Rd. Lyons, Reginald Lot T-191, TO Johnson City McAlister, Nellie P. Lot 9-503, LB WS 2nd N.H. Tnpke. 53 a. Lot 6-504, LO WS 2nd N.H. Tnpke 73 a. Lot 6/9-619, LB ES 2nd N.H. Tnpke. 567 a. McAlister, Everett & Muriel Lot 6-505, LB ES 2nd N.H. Tnpke. 3 a. Lot 6-506, LO off 2nd N.H. Tpke. 42 a. McAlister, Robert & Hazel Lot 6-507, LO WS 2nd N.H. Tnpke. 25 a. Lot 6-508, LO ES 2nd N.H. Tnpke. 18 a. Lot 6-510, LB NS Benn. Depot Rd. 19 a. McCarthy, Charles F.	1,500 (21,625) 6,300 (8,800) 3,185 (88,950) 16,316 4,800 6,700 (3,800) 250 (4,600) 180 8,700	4,950 16,500 1,250 9,900	6,900 1,500 4,950 22,800 3,185 17,566 14,700 6,700 250 180 14,150

	LAND	BLDS.	TOTAL
McClintock, Maude			
Lot 11-514, LB SS Clement Hill Rd.	3,170	7,300	10,470
McComish, Bertha			
Lot 10-917, LO Dudley Pond	1,500		1,500
McConnell, Margaret J.	(6,420)		
Lot 4-515, LO Int. Francestown,			
Pleasant Pond Rds. 5 a.	175		175
Lot 4/1-516, LO WS Pleasant	(
Pond Rd. 12.3 a.	(12,850)		
I A TIME IN TO OUR TO	430		430
Lot 1-517, LB ES Old Francestown	(23,400)	11 000	1 (207
Rd. 52.2 a.	4,407	11,800	16,207
McCormack, Edith M.	F F00	7 000	10 100
Lot 5-518, LB ES Reservoir	5,500	7,680	
Lot 5-519, LO ES Reservoir	4,500		4,500
Lot 5-520, LO ES Reservoir	4,500		4,500
McEachern, George & Anna	2.285		2 277
Lot 5-522, LO ES Hart Farm Rd.	3,375		3,375
McNally, Charles Est.	2.255		2 277
Lot 11-524, LO Off WS Manselville Rd., 27	4		3,375
McQuirk, Daryl	(44,725)		(01/
Lot 9-525, LO WS Hedgehog Mt. Rd. 247			6,916
Lot 9/8-526, LB NS Hedgehog Mt. Rd. &	(34,525)	10.260	24.070
WS Old Cty. Rd. 91 a.	5,718	19,260	24,978
McWalters, Robert T. & Patricia	10.000	42 700	(2.500
Lot 2-509, LB Old Cty. Rd. 27 a.	19,800	42,700	62,500
Macfarlane, Alexander T.	6.400	11 720	10 120
Lot 4-372, LB ES E. Deering Rd. 2 a.	6,400	11,720	18,120
MacLaren, George C. Est. Lot 5-502, LB WS Reservoir, 5 a.	11 200	6 200	17 400
Madden, Martin G. & Donna C.	11,200	6,200	17,400
Lot 4-704, LO WS Cross Rd. 5 a.	2.050		2,950
Maddox, Warren A. & Bertha	2,950		2,750
Lot 5-454, LB WS Reservoir	3,700	6,400	10,100
Mahony, Paul F. & Regina C.	3,100	0,400	10,100
Lot 2-787, LO Old Cty. Rd. 8.5 a.	10,780		10,780
Maillette, Bernard F.	10,700		10,700
Lot 5-456, LO Island on Lake	1,000		1,000
Maine, David Nelson & Laura M.	1,000		1,000
Lot 11-739, LB WS Rte. 149 1.38 a.	6,500	22,000	28,500
Malek, William & Marianne E.	0,500	22,000	20,500
Lot 9-487, LB WS Holton Crossing Rd. 10.8	a. 7.320	3,200	10,520
Lot 11-613, LB ES Rte. 149	4,410	6,500	10,910
Marcello, Robert & Virginia	1,110	0,500	10,,10
Lot 10-461, LB ES Dudley Pond Rd. 95 a.	22,350	42,440	64,790
Lot 10-462, LO ES Dudley Pond Rd. 4.2 a.		,	3,450
Marcincin, Mary M.	,		,
Lot 3-463, LB ES Codman Hill Rd., 25 a.	4,250	4,464	8,714
Margonis, Michael & Marie	,	,	
Lot 9-464, LB SS Hedgehog Mt. Rd. 99 a.	13,875	500	14,375
,	•		

	LAND	BLDS.	TOTAL
Lot 9-465, LO NS Hedgehog Mt. Rd. 30 a.	5,250		5,250
Margulies, Max D.	(55,730)	04 =04	
Lot 5-466, LB WS Reservoir Rd., 53 a.	6,035	31,734	37,769
Margulies, Michael & Elizabeth			
Lot 8-468, LB ES Old Cty. Rd. 3 a.	5,850	12,690	18,540
Marotta, Rocco & Evelyn	(25,880)		
Lot 5-469, LB WS Reservoir Rd., 21.7 a.	4,345	12,000	16,345
Lot 5-470, LO ES Reservoir Rd., 4.1 a.	(5,950)		
	390		390
Martin, Francis T. Jr.			
Lot 10-472, LO ES North Rd. 10 a.	4,275		4,275
Martin, Mary Katherine			
Lot 8-473, LO Dickey Hill Rd.	1,500		1,500
Medlyn, Alfred H. & Barbara			
Lot 5-475, LB WS Deering Lake	5,250	5,900	11,150
Medlyn, William A. & Pearl			
Lot 5-476, LB WS Deering Lake	5,180	7,300	12,480
Lot 5-477, LO WS Deering Lake	1,600		1,600
Melton, Edward M. & Ruth			
Lot 2-478, LB ES Reservoir	8,000	13,000	21,000
Melvin, Barbara H.			
Lot 6-839, LB Blueberry Hill Rd., 2.2 a.	3,900	16,560	20,460
Memos, Nicholas D. & Phyllis			
Lot 5-037, LB WS Deering Reservoir	9,100	10,800	19,900
Merrifield, Robert & Sandra		.	
Lot T-854, TO Longwoods Park		5,580	5,580
Merrill, Charles & Bernyce		•	
Lot 11-482, LTB off Rte. 149	2,000	2,190	4,190
Merrill, Willis R. Jr. & Jean			
Lot 11-277, LO SS Clement Hill Rd. 4 a.	3,900		3,900
Lot 11-483, LB SS Clement Hill Rd.	6,770	18,100	24,870
Merrow, William E.			
Lot 6-484, LB WS 2nd N.H. Tnpke.	4,290	8,580	12,870
Michelson, Sonia			
Lot 2-424, LO NS Reservoir Rd. 83 a.	39,220		39,220
Michie, Stuart Jr. & Alan	(27,480)		
Lot 7-485, LO NS E. Deering Rd. 49 a.	2,358		2,358
Lot 7-486, LO SS E. Deering Rd. 30 a.	16,733		16,733
Miklic, Joseph F. & Mary			
Lot 11-451, LB NS Clement Hill Rd.	3,950	9,360	13,310
Miller, Leo E. Jr. & Mabel W.	(3,650)		
Lot 11-636, LO WS Rte. 149 &			
Old Cty. Rd. 4 a.	170		170
Lot 11-488, LB ES Rte. 149 39 a.	(18,350)		
	10,860	38,250	49,110
Lot 11-489, LO WS Rte. 149 2 a.	(2,000)		
	200		200
Lot 11-490, LO WS Rte. 149 7 a.	(4,635)		
	505		505

	LAND	BLDS.	TOTAL
Miller, Robert J. & Mary			
Lot 10-356, LO NS North Rd. 11 a.	3,520		3,520
Misiaszek, Gilbert N. & Linda	(5,890)		
Lot 10-682, LB ES Dudley Pond Rd. 26 a.	4,690	7,200	11,890
Moline, Russell A. & Frances A.			
Lot 4-365, LB WS Glen Rd. 4 a.	8,490	17,350	25,840
Lot 4-366, LO ES Glen Rd. 4 a.	4,500		4,500
Lot 4-367, LB WS E. Deering Rd. 2.5 a.	5,625	800	6,425
Lot 4-368, LO ES E. Deering Rd.	3,900		3,900
Moody, Michael & Cynthia			
Lot 932, LO SS Driscoll Rd. 4 a.	4,400		4,400
Mooney, Olive Estate			·
Lot 8-491, LTB ES Dickey Hill Rd. 2 a.	6,290	6,550	12,840
Moore, Ronald T. & Dorothy	(23,800)	,	,
Lot 8-147, LO ES Dickey Hill Rd. 64.2 a.	2,247		2,247
Morgan, Frank R. & Rita	-,		-,
Lot 12-494, LB Union St., 18 a.	14,000	6,850	20,850
Morgan, Marie	11,000	0,000	20,000
Lot 7-492, LO Clement Hill Rd. 75 a.	11,910		11,910
Lot 7-493, LB Clement Hill Rd. 9.7 a.	4,475	4,420	8,895
Morse, Arnold	1,173	1,120	0,075
Lot 10-495, LO ES Old Henniker Rd.	100		100
Lot 10,496, LO WS Old Henniker Rd. 95 a.			100
Lot 10,470, LO WO Old Hellinker Rd. 93 a.			2 225
Morse, Forrest A.	3,325		3,325
and the state of t	1 500		1.500
Lot 10-916, LO Dudley Pond	1,500		1,500
Morse, Phillip H. & Natalie	17,700		17.700
Lot 2-789, LO Old Cty. Rd. 28 a.	16,600		16,600
Morse, Ruth E.	30.700	2.420	24.120
Lot 10-497, LB WS Old Henniker Rd. 128 a.	20,700	3,420	24,120
Morton, John & Pauline	7.000	4 M 000	22 200
Lot 11-498, LB SS Clement Hill Rd.		17,800	23,700
Lot 11-684, LO SS Clement Hill Rd.	4,500		4,500
Lot 929, LB Rte. 149 1.25 a.	3,550	13,980	17,530
Morton, Scott M. & Carla L.			
Lot T-910, TO Longwoods Park		6,375	6,375
Moss, Helen & Bernice Worthley			
Lot 4-625, LO Driscoll Rd. 10 a.	6,750		6,750
Muckle, John J. & June A.			
Lot 6-895, LO Blueberry Hill Rd., 11.7 a.	6,080		6,080
Murdough, Clarence A. & Viola			
Lot 2-836, LO NS Campbell Rd. 2.09 a.	1,900		1,900
Murdough, Herschel & Dorothy			
Lot 12/11-500, LB ES Manselville Rd.	3,800	9,770	13,570
Murphy, Arthur & Barbara			
Lot T-360, TO Longwoods Park		3,850	3,850
Nagy, Marjorie			
Lot T-550, TO Longwoods Park		4,200	4,200
Nazer, George E. & Alida		,	ĺ
Lot 11-589, LB NS Clement Hill Rd.	4,450	17,950	22,400
	,	,	,

	Land	BLDS.	TOTAL
Neer, Harold E. & Marion V. Lot 8-583, LB Rte. 149 1.27 a.	3,750	40,816	14 566
Nelson, Jean	3,730	40,010	11,500
Lot 5-527, LO ES Deering Lake	7,6 80		7,680
Neville-Bright, Betsey Lot 5-624, LB WS Reservoir Rd., 5.1 a.	6,690	27,700	34,390
N.E. Christian Evang. Mission	0,070	27,700	31,370
Lot 12-528, LO E & WS Longwoods Rd. 44 a	. 16,880		16,880
N.E. Forestry Foundation Lot 5/6-251, LO off WS Old Cty. Rd. 150 a.	(24,000) 5,250		5,250
Newhall, Gladys	3,230		3,230
Lot 2-530, LO ES Sky Farm Rd. 110 a.	18,970		18,970
Nichols, Burton L.	2 125	5 500	7.725
Lot 5-532, LB WS Deering Lake Nichols, Thomas R. & Susan	2,125	5,500	7,625
Lot 8-411, LO WS Old Cty. Rd.	3,360		3,360
Nichols, William & Alice Estate			
Lot 5-534, LB WS Deering Lake	2,500	5,400	7,900
Nichols, William Est. & Walter Randlett Lot 5-535, LO WS Reservoir	2,200		2,200
Nickerson, Lester & Mildred	2,200		2,200
Lot 9-531, LBT behind Johnson City, 1 a.	3,250	6,075	9,325
Nortu, Svein & Deborah E.	1.005	24.020	21.015
Lot 6-870, LB Blueberry Hill Rd., 2.2 a. Nugent, Peggy	4,095	26,920	31,015
Lot 5-543, LB WS Rte. 149 & Res. Rd. 2 a.	5,235	28,200	33,435
Olmsted, Harriet	(9,050)		
Lot 8-546, LB Old Cty. Lane & Rd. 9 a.	4,345	49,430	53,775
Lot 8-547, LO ES Old Cty. Lane 16 a.	(7,840) 560		560
Olmsted, J. Warren	(8,570)		200
Lot 8-548, LO WS Old Cty. Rd., 33 a.	1,155		1,155
Olson, Robert E. & Agnes	2.050	((00	0.650
Lot 5-175, LB Driftwood Isle Oltmans, John G. Jr. & Grace	3,050 (31,100)	6,600	9,650
Lot 4-549, LB NS Rte. 149 135 a.	8,805	15,540	24,345
Owen, Russell K. & Helen M.	(10,290)		
Lot 4-101, LB Cross Rd., 13 a.	4,035	17,192	21,227
Pack, Thomas L. & Angela M. Lot 8-444, LB WS Dickey Hill Rd. 41 a.	17,630	6,975	24,605
Paine, Robert T. & Joann S.	17,050	0,773	21,003
Lot 5-553, LB WS Deering Lake	10,300	4,000	14,300
Parker, Kenneth & Melvena	0.240	24.560	22.000
Lot 12-554, LB ES Manselville Rd. 7 a. Parker, Maurice A. Jr.	9,240	24,560	33,800
Lot 9-555, LO WS 2nd N.H. T'pike, 6 a.	2,250		2,250
Parkhurst, Walter Trustee for Lisa Ann			
Lot 5-036, LT Hart Farm Rd9 a.	2,730	1,500	4,230
Patch, Hervey & Stephen Schacht Lot 3-861, LO WS 2nd N.H. Tnpke. 6.77 a.	3,750		3,750
Lot 3-001, LO VV 5 2110 TV.11. Tripke. 0.7/ a.	3,730		3,730

	LAND	BLDS.	TOTAL
Patenaude, Marjorie & Merle	(9,000)		
Lot 10-557, LO off Cross Rd. to Henn. 50 a.	1,750		1,750
Paton, William G. & Dorothy E. Paton			
Lot 8-790, LB ES Old Cty. Rd. 3,38 a.	3,000	18,720	21,720
Pavlicek, Arthur & Thelma	4.000		4.000
Lot 9/12-558, LO WS Manselville Rd., 33 a.			4,800
Paynter, Raymond & Elizabeth	(16,750)		
Lot 10-559, LB NS North Rd., 64 a.	3,920	1,520	5,440
Paynter, Elizabeth	(5,075)		
Lot 911, LO NS North Rd. 30.6 a.	755		755
Pedrick, Thomas W. & Shirley	2.020	0 (100	
Lot 4-552, LB WS Cross Rd. 5.5 a.	3,930	26,430	30,360
Pelley, Leslie & Velma	4.0==	0.000	
Lot 5-560, LB WS Reservoir	4,875	6,900	11,775
Perham, Lester R. & Mary			4 = 10 =
Lot 5-562, LB WS Reservoir	10,050	5,375	15,425
Perkins, Joseph K. & Helen B.		= 400	
Lot 5-216, LB WS Deering Lake	5,750	7,480	13,230
Perreault, Frank & Priscilla			
Lot 7-676, LO Glen Rd. 7 a.	6,000		6, 000
Petit, Kenneth A. & Clara			
Lot 5-563, LO WS Reservoir	6,230		6,230
Petrecky, Samuel			
Lot 7-564, LO Clement Hill Rd. 75 a.	15,000		15,000
Petty, A. Ray III	44 450		00 700
Lot 5/2-565, LB ES Reservoir	11,450	11,130	22,580
Petty, A. Ray & Jean O.			10.000
Lot 5/2-566, LO WS Reservoir Rd., 20.5 a.	12,200		12,200
Lot 5-567, LB ES Reservoir, 2.5 a.	12,400	11,475	23,875
Philbrick, Clayton Sr.			
Lot 4/1/2-568, LO WS Pleasant Pond			
Rd. 50 a.	13,360		13,360
Phinney, Theldon & Edith			
Lot 3/2-569, LB ES Sky Farm Rd. 85a.	23,770	14,700	38,470
Lot 3/2-570, LO WS Sky Farm Rd. 15 a.	7,620		7,620
Pierce, Kenneth A. & Mary L.			
Lot 2-021, LB WS Old Cty. Rd. Ext. 3 a.	3,930	28,600	32,530
Lot 2-062, LO on Francestown Line 10.7 a.	(3,100)		
	342		342
Lot 2-705, LO WS Old Cty. Rd. 45 a.	(19,500)		
	1,830		1,830
Lot 2-791, LO WS Old Cty. Rd. 4 a.	(4,800)		
	200		200
Pierce, Pauline			
Lot 12-571, LO NS Manselville Rd.	1,500		1,500
Pierce, Robert H.			
Lot 5-572, LO ES Hart Farm Rd. 2.5 a.	3,450		3,450
Pilley, Robert & Mary M.			
Lot 2-909, LO Old Cty. Rd. 22 a.	12,140		12,140

	LAND	BLDS.	TOTAL
Platt, C. David & Doris Lot 6-575, LO NS Bennington Rd. 26 a.	(7,735) 2,340		2,340
Poland, Charles	2,570		2,570
Lot T-820, TO Longwoods Park		4,500	4,500
Poland, Mrs. Ernest		1 000	1.000
Lot T-832, TO Longwoods Park Poland, Mark & Georgette		1,000	1,000
Lot T-822, TO Longwoods Park		3,500	3,500
Poling, Daniel K.		,	,
Lot 8/5-577, LO NS Fisher Rd. 54.4 a.	18,970		18,970
Lot 5-578, LO SS Fisher Rd. 45 a.	24,720		24,720
Lot 8/5-579, LB NS Fisher Rd. 70 a.	26,810	18,525	45,335
Lot 8/5-580- LB WS Wolf Hill Rd. 70 a.	19,000	300	19,300
Pomeroy, George R. & Rosemary H.			
Lot 3-816, LO off 2nd N.H. Tnpke. 2.75 a.	1,500		1,500
Poole, Philip A. & Janice			
Lot 4-847, LO Rte. 149 & Old			
Francestown Rd. 11.9 a.	5,350		5,350
Pow, Bruce S.		4.6000	00.447
Lot 4-386, LB WS E. Deering Rd., 2 a.	4,217	16,200	20,417
Powers, Leo M. & Ann			0.050
Lot 10-337, LB Off ES Dudley Pond Rd.	2,750	5,500	8,250
Pragoff, Harry & Cora R.	(14,250)	20 770	20.407
Lot 4-582, LB ES E. Deering Rd. 18 a.	7,727	20,770	28,497
Priesing, John W. & Anne T. Foster	14950	0 600	22 040
Lot 5/2-585, LB SS Reservoir, 7.5 a.	14,350	8,690	23,040
Prinz, Peter J. Estate Lot 4-586, LB ES E. Deering Rd., 71 a.	33,700	19,150	52,850
Public Service Company of N.H.			ĺ
Lot 587, Utility			397,600
Putnam, Madeline J.			
Lot 8/9-573, LO NS Hedgehog Mt. Rd., 4.3	a. 2,148		2,148
Putnam, Percy			
Lot 11-590, LT Rte. 149	2,000	2,800	4,800
Putnam, Roscoe & Flossie			
Lot 9-591, LB WS 2nd N.H. Tnpke. 3 a.	3,800	2,400	6,200
Putnam, Wendell		2.000	2.000
Lot T-345, TO Johnson City		3,900	3,900
Putnam, William A. & Joan	2.270	000	2.070
Lot 5-802, LB ES Old Cty. Rd. 1.5 a.	2,250	800	3,050
Quinn, Jerry W. & Elizabeth	5.070		5.070
Lot 6-898, LO Blueberry Hill Rd., 11.1 a.	5,979		5,979
Ramsay, John P. & Villa T.	(47,815)	41 205	69 401
Lot 11-103, LB ES Rte. 149, 147.28 a.	27,186	41,305	68,491
Randlett, Walter A. Lot 5-594, LB WS Reservoir	5,000	8,420	13,420
Rau, Evelyn	,,,,,,,	0,720	15,720
Lot 4-595, LB ES Rte. 149	16,210	7,300	23,510
Reece, Thomas B. & Frances K.	10,210	7,500	20,010
Lot 8-536, LO Bowen School Rd. 2.9 a.	2,300		2,300
Lot 5 550, LO Dowell Delibor Ru. 2.7 a.	,500		_,,,,,,

	LAND	BLDS.	TOTAL
Reed, Kenneth			
Lot 6-596, LB WS 2nd N.H. Tnpke.	3,150	3,600	6,750
Reichman, Sydney	13 200		12 200
Lot 1/4-843, LO off Rte. 149 54.1 a.	12,300		12,300
Reiss, Johanna Lot 5-598, LB WS Old Cty. Rd. 18.3 a.	15,920	15 585	31,505
Ricci, Cheryl Snow & George Anestis	13,720	13,303	31,303
Lot 9-266, LO ES Longwoods Rd. 150 a.	24,840		24,840
Rice, George N. & Dorothy	21,010		2 1,0 10
Lot 12-599, LB Fish & Game Rd. 10 a.	3,250	3,170	6,420
Rice, Robert A. & Joanne M.	,	,	-,-
Lot 12-561, LB WS Manselville Rd. 7 a.	6,750	13,790	20,540
Rich, Gordon B. & Clara T.	·	,	·
Lot 7-601, LO NS E. Deering Rd.	200		200
Lot 7-600, LB SS E. Deering Rd. 15 a.	(13,350)		
	4,505	13,600	18,105
Rich, Gordon W.			
Lot 4-438, LB ES E. Deering Rd. 6 a.	5,400	10,530	15,930
Riley, Barbara			
Lot 11-602, LB WS Rte. 149	4,100	21,100	25,200
Roantree, James E. Jr. & Joan F.			
Lot 5-726, LB WS Reservoir Rd. 2 a.	3,550	24,818	28,368
Robertson, Everett B. & Nellie	7.070	6050	11.000
Lot 9-603, LB ES 2nd N.H. Tnpke. 2 a.	5,050	6,850	11,900
Robichaud, Albert J. & Marjorie	2 000	7 (00	10 400
Lot 9-604, LTB WS 2nd N.H. Tnpke.	3,000	7,600	10,600
Rosen, Harry B.	2,500	9,320	11,820
Lot 1-657, LB WS Pleasant Pond Rd. Rowehl, Edwin F. & Virginia	(8,380)	9,320	11,020
Lot 2-700, LO Off Old County Rd., 14.7 a.	412		412
Roy, Louis P. & Isabelle R.	712		112
Lot 5-606, LB WS Deering Lake	8,450	7,200	15,650
Rush, Thomas	(65,680)	1,200	10,000
Lot 4/8/5-076, LO NS Rte. 149 &	(03,000)		
ES Gregg Hill, 214 a.	7,940		7,940
Lot 4/5-078, LO SS Rte. 149 &	(12,995)		.,
NS Farrell Rd., 19.21 a.	672		672
Lot 7/8/4-288, LO SS Tubbs Hill	(51,225)		
Rd. 221 a.	7,748		7,748
Lot 5-364, LO NS Rte. 149 2.63 a.	(7,735)		
	92		92
Lot 5/8-607, LB WS Gregg Hill 104 a.	(45,650)		
	7,820	33,030	40,850
Lot 8-608, LO ES Gregg Rd. 23.7 a.	(10,980)		
	830		830
Lot 5-609, LO ES Gregg Hill Rd. 1.62 a.	(3,200)		
I	557		557
Lot 5-710, LO Oid Center Rangeway, 27 a.	(5,400)		045
	945		945

Russell, Robert & Andrea Stasse Lot 2-112, LB Sky Farm Rd. 15 a. 12,710 300 13,010 Ryan, William T. & Elizabeth Lot 5-611, LB NS Reservoir 3,150 7,680 10,830 Ryley, James Lot T-903, TO Longwoods Park 2,200 2,200 Safford, Robert R. & Cecille G. Lot 11-612, LB ES Old Cty. Rd. 1.57 a. 4,350 28,210 32,560 Salisbury, Mark Lot T-905, TO Longwoods Park 5,200 5,200 Sattler, Eugena Lot 6-807, LB Blueberry Hill Rd., 1.6 a. 5,507 25,990 31,497 Lot 6-900, LO Blueberry Hill, 1.4 a. 2,800 2,800 Schirmer, Max & Margarer (20,200) Lot 2-786, LB SS Reservoir Rd. 21 a. 6,025 17,550 23,575 Schmitt, Richard G. Lot 5-615, LB Hart Farm Rd. 61 a. 17,665 4,450 22,115 Schoeneman, Daniel & Dianne Lot 7-616, TB Fish & Game Rd. Schoffield, Edward E. & Donna G. Lot 3-529, LO WS Codman Hill Rd., 20.8 a. 1,500 21,780 31,440 Segrell, Edward J. & Alberta A. Lot 7-621, LO ES Dudley Brook Rd. Lot 5-623, LB WS Dudley Brook Rd. 1,500 23,770 Seitz, Theodore & Marion Lot 6-249, LO ES Codman Hill Rd., 4.9 a. 2,970 2,970 Seldon, Horace Lot 4/1-708, LB SS Rte. 149 60 a. 1,500 1,500 24,990 Shedlow, Samuel & Anna (25,500) Lot 7/8-626, LO NS Tubbs Rd., 240 a. 8,400 Sheris, Edward Lot 5-627, LO Island in Reservoir 1,500 1,500 Sheris, Edward Lot 5-628, LB ES Reservoir, 3.5 a. 17,850 8,250 26,100 Sheris, Edward Lot 5-628, LB ES Reservoir, 3.5 a. 17,850 3,500 1,500 Lot 924, LO WS Driscoll Rd. 10 a. 350 350 1,500 1,	D	LAND	Blds.	TOTAL
Ryan, William T. & Elizabeth Lot 5-611, LB NS Reservoir Ryley, James Lot T-903, TO Longwoods Park Safford, Robert R. & Cecille G. Lot 11-612, LB ES Old Cty. Rd. 1.57 a. 4,350 28,210 32,560 Salisbury, Mark Lot T-905, TO Longwoods Park Salisbury, Mark Lot T-905, TO Longwoods Park Satler, Eugena Lot 6-867, LB Blueberry Hill Rd., 1.6 a. 5,507 25,990 31,497 Lot 6-900, LO Blueberry Hill, 1.4 a. 2,800 Cohirmer, Max & Margaret (20,200) Lot 2-786, LB SS Reservoir Rd. 21 a. 6,025 17,550 23,575 Schmitt, Richard G. Lot 5-615, LB Hart Farm Rd. 61 a. 17,665 4,450 22,115 Schoeneman, Daniel & Dianne Lot T-616, TB Fish & Game Rd. 13,805 13,805 Schoffield, Edward E. & Donna G. Lot 3-529, LO WS Codman Hill Rd., 20.8 a. 7,740 7,740 23,770 Seldon, Horace Lot T-621, LO ES Dudley Brook Rd. 1,500 1,500 23,770 Seldon, Horace Lot 5-623, LB WS Reservoir Rd. 1 a. 5,250 5,650 10,900 Shedlow, Samuel & Anna (25,500) Lot 7/8-262, LD WS Reservoir Rd. 1 a. 5,250 5,650 10,900 Shedlow, Samuel & Anna (25,500) Lot 7/8-262, LD NS Tubbs Rd., 240 a. 8,400 Sheris, Edward Lot 5-627, LO Island in Reservoir 1,500 1,500 Shers, Edward Lot 5-627, LO Island in Reservoir 1,500 1,500 Sherman, David B. & Jane (5,500) Lot 923, LO Driscoll Rd. 10 a. 350 350 Lot 924, LO WS Driscoll Rd. 5 a. 17,850 350 350 Lot 924, LO WS Driscoll Rd. 5 a. 17,850 34,182 17,450 51,632 Sherwood, Ann G. Lot 5-630, LB ES Reservoir Rd. 59.15 a. 34,182 17,450 51,632 Sherwood, Hugh Lot 5-631, LO WS Deering Lake, 9.3 a. 21,700 39,600 Lot 5/2-631, LO WS Deering Lake, 9.3 a. 21,700 39,600 Lot 5-633, LO ES Wolf Hill Rd. 4.5 a. 13,700 25,900 39,600 Lot 5-633, LO ES Wolf Hill Rd. 4.5 a. 13,700 25,900 39,600 Lot 5-633, LO ES Wolf Hill Rd. 4.5 a. 13,700 25,900 39,600 Lot 5-633, LO ES Wolf Hill Rd. 4.5 a. 13,700 25,900 39,600 Lot 5-633, LO ES Wolf Hill Rd. 4.5 a. 13,700 25,900	Russell, Robert & Andrea Stasse Lot 2-112, LB Sky Farm Rd. 15 a.	12,710	300	13,010
Lot 5-611, LB NS Reservoir Ryley, James Lot T-903, TO Longwoods Park Safford, Robert R. & Cecille G. Lot 11-612, LB ES Old Cty. Rd. 1.57 a. 4,350 28,210 32,560 Salisbury, Mark Lot T-905, TO Longwoods Park 5,200 5,200 Sattler, Eugena Lot 6-867, LB Blueberry Hill Rd., 1.6 a. 5,507 25,990 31,497 Lot 6-900, LO Blueberry Hill, 1.4 a. 2,800 2,800 2,800 Schirmer, Max & Margaret (20,200) Lot 2-786, LB SS Reservoir Rd. 21 a. 6,025 17,550 23,575 Schmitt, Richard G. Lot 5-615, LB Hart Farm Rd. 61 a. 17,665 4,450 22,115 Schoeneman, Daniel & Dianne Lot T-616, TB Fish & Game Rd. Schofield, Edward E. & Donna G. Lot 3-357, LB WS Codman Hill Rd., 24.7 a. 9,660 21,780 31,440 Segrell, Edward J. & Alberta A. Lot 7-621, LO ES Dudley Brook Rd. 1,500 1,500 Lot 7-622, LB WS Dudley Brook Rd. 2,970 23,770 23,770 Seitz, Theodore & Marion Lot 6-249, LO ES Codman Hill Rd., 4.9 a. 2,970 2,970 Senese, Julius & Lillian Y. Senese Lot 4/1-708, LB SS Reservoir Rd. 1 a. 5,250 5,650 10,900 Senese, Julius & Lillian Y. Senese Lot 4/1-708, LB SS Reservoir Rd. 1 a. 5,250 5,650 10,900 Shedlow, Samuel & Anna (25,500) Lot 7-628, LB ES Reservoir, 3.5 a. 17,850 8,250 26,100 Sheris, Edward Lot 5-627, LO Island in Reservoir 1,500 1,500 Sheris, Edward Lot 5-628, LB ES Reservoir, 3.5 a. 17,850 8,250 26,100 Sheris, Edward Lot 5-628, LB ES Reservoir, 3.5 a. 17,850 3,500 Lot 923, LO Driscoll Rd. 10 a. 350 1,500 Sherwood, Ann G. Lot 5-630, LB ES Reservoir Rd. 59.15 a. 34,182 17,450 51,632 Sherwood, Hugh Lot 5-632, LB WS Wolf Hill Rd., 25 a. 13,700 25,900 39,600 Lot 5-631, LO WS Deering Lake, 9.3 a. 21,700 50,600 4,000 4,		,		,
Lot T-903, TO Longwoods Park Safford, Robert R. & Cecille G.	Lot 5-611, LB NS Reservoir	3,150	7,680	10,830
Safford, Robert R. & Cecille G. Lot 11-612, LB ES Old Cty. Rd. 1.57 a. 4,350 28,210 32,560 Salisbury, Mark Lot T-905, TO Longwoods Park Lot 6-867, LB Blueberry Hill Rd., 1.6 a. Lot 6-900, LO Blueberry Hill, 1.4 a. 2,800 2,800 Schirmer, Max & Margaret (20,200) Lot 2-786, LB SS Reservoir Rd. 21 a. 6,025 17,550 23,575 Schmitt, Richard G. Lot 5-615, LB Hart Farm Rd. 61 a. 17,665 4,450 22,115 Schoeneman, Daniel & Dianne Lot T-616, TB Fish & Game Rd. Schofield, Edward E. & Donna G. Lot 3-529, LO WS Codman Hill Rd., 20.8 a. 7,740 7,740 Lot 3-357, LB WS Codman Hill Rd., 20.8 a. 7,740 7,740 Lot 3-357, LB WS Codman Hill Rd., 20.8 a. 7,740 7,740 Lot 7-622, LO ES Dudley Brook Rd. 1,500 1,500 Seitz, Theodore & Marion Lot 6-249, LO ES Codman Hill Rd., 4.9 a. 2,970 Seitz, Theodore & Marion Lot 6-249, LO ES Codman Hill Rd., 4.9 a. 2,970 Seldon, Horace Lot 5-623, LB WS Reservoir Rd. 1 a. 5,250 5,650 10,900 Senese, Julius & Lillian Y. Senese Lot 4/1-708, LB SS Rte. 149 60 a. 14,990 10,000 24,990 Shedlow, Samuel & Anna (25,500) Lot 7/8-626, LO NS Tubbs Rd., 240 a. 8,400 Sheris, Edward Lot 5-627, LO Island in Reservoir Sherk, F. Allen & Margaret B. Lot 5-628, LB ES Reservoir, 3.5 a. 17,850 8,250 26,100 Sherk, F. Allen & Margaret B. Lot 5-628, LB ES Reservoir Rd. 5 a. (3,500) Lot 923, LO Driscoll Rd. 10 a. 350 350 Lot 924, LO WS Driscoll Rd. 5 a. (3,500) Lot 5-630, LB ES Reservoir Rd. 59.15 a. 34,182 17,450 51,632 Sherwood, Ann G. Lot 5-631, LO WS Deering Lake, 9.3 a. 34,182 17,450 51,632 Sherwood, Hugh Lot 5-633, LO ES Wolf Hill Rd., 25 a. 13,700 25,900 39,600 Lot 5-633, LO ES Wolf Hill Rd., 25 a. 13,700 55,900 39,600 Lot 5-633, LO ES Wolf Hill Rd., 25 a. 13,700 55,900 39,600 Lot 5-633, LO ES Wolf Hill Rd., 4 a. 4.000			2 200	2 200
Lot 11-612, LB ES Old Cty. Rd. 1.57 a. 4,350 28,210 32,560 Salisbury, Mark Lot T-905, TO Longwoods Park 5,200 5,200 Sattler, Eugena Lot 6-867, LB Blueberry Hill Rd., 1.6 a. 2,800 2,800 2,800 Chirmer, Max & Margaret (20,200) Lot 2-786, LB SS Reservoir Rd. 21 a. 6,025 17,550 23,575 Schmitt, Richard G. Lot 5-615, LB Hart Farm Rd. 61 a. 17,665 4,450 22,115 Schoeneman, Daniel & Dianne Lot T-616, TB Fish & Game Rd. 13,805 13,805 Schofield, Edward E. & Donna G. Lot 3-529, LO WS Codman Hill Rd., 20.8 a. Lot 3-529, LO WS Codman Hill Rd., 20.8 a. Lot 7-621, LO ES Dudley Brook Rd. Lot 3-529, LO WS Codman Hill Rd., 24.7 a. 9,660 21,780 31,440 Segrell, Edward J. & Alberta A. Lot 7-621, LO ES Dudley Brook Rd. L,500 Lot 7-622, LB WS Dudley Brook Rd. 2,500 18,700 23,770 Seitz, Theodore & Marion Lot 6-249, LO ES Codman Hill Rd., 4.9 a. 2,970 2,970 Seldon, Horace Lot 5-623, LB WS Reservoir Rd. 1 a. 5,250 5,650 10,900 Shedlow, Samuel & Anna (25,500) Lot 7/8-626, LO NS Tubbs Rd., 240 a. 8,400 Sheris, Edward Lot 5-628, LB ES Reservoir, 3.5 a. 17,850 8,250 26,100 Sherman, David B. & Jane (5,500) Lot 924, LO WS Driscoll Rd. 10 a. 350 350 Lot 924, LO WS Driscoll Rd. 5 a. 17,850 350 17,500 Sherwood, Ann G. Lot 5-630, LB ES Reservoir Rd. 59.15 a. 34,182 17,450 51,632 Sherwood, Hugh Lot 5-630, LB ES Reservoir Rd. 59.15 a. 34,182 17,450 51,632 Sherwood, Hugh Lot 5-632, LB WS Wolf Hill Rd., 25 a. 13,700 25,900 39,600 Lot 5-633, LO ES Wolf Hill Rd., 25 a. 13,700 25,900 39,600 Lot 5-633, LO ES Wolf Hill Rd., 25 a. 13,700 25,900 39,600 Lot 5-633, LO ES Wolf Hill Rd., 4 a. 4,000 4,000 4,000 Lot 5-633, LO ES Wolf Hill Rd., 4 a. 4,000 4,000 4,000 Lot 5-633, LO ES Wolf Hill Rd., 4 a. 4,000 4,000 4,000 Lot 5-633, LO ES Wolf Hill Rd., 4 a. 4,000 4,000 4,000 Lot 5-633, LO ES Wolf Hill Rd., 4 a. 4,000 4,000 4,000 Lot 5-633, LO			2,200	2,200
Salisbury, Mark Lot T-905, TO Longwoods Park Sattler, Eugena Lot 6-867, LB Blueberry Hill Rd., 1.6 a. Lot 6-900, LO Blueberry Hill, 1.4 a. Lot 2-786, LB SS Reservoir Rd. 21 a. Schmitt, Richard G. Lot 5-615, LB Hart Farm Rd. 61 a. Schoeneman, Daniel & Dianne Lot T-616, TB Fish & Game Rd. Schofield, Edward E. & Donna G. Lot 3-529, LO WS Codman Hill Rd., 20.8 a. Lot 3-529, LO WS Codman Hill Rd. 24.7 a. Segrell, Edward J. & Alberta A. Lot 7-621, LO ES Dudley Brook Rd. Lot 7-622, LB WS Dudley Brook Rd. Lot 7-622, LB WS Dudley Brook Rd. Lot 6-249, LO ES Codman Hill Rd., 4.9 a. Seldon, Horace Lot 5-623, LB WS Reservoir Rd. 1 a. Schoenes, Julius & Lillian Y. Senese Lot 4/1-708, LB SS Rte. 149 60 a. Schers, Edward Lot 5-627, LO Island in Reservoir Sherk, F. Allen & Margaret B. Lot 5-628, LB ES Reservoir, 3.5 a. Sherman, David B. & Jane Lot 924, LO WS Driscoll Rd. 10 a. Lot 924, LO WS Dresring Lake, 9.3 a. Sherwood, Hugh Lot 5/62-631, LO WS Deering Lake, 9.3 a. Lot 5-633, LO ES Wolf Hill Rd., 25 a. Lot 5-633, LO ES Wolf Hill Rd., 25 a. Lot 5-633, LO ES Wolf Hill Rd., 42 a. Lot 5-633, LO ES Wolf Hill Rd., 42 a. Lot 5-633, LO ES Wolf Hill Rd., 42 a. Lot 5-633, LO ES Wolf Hill Rd., 25 a. Lot 5-633, LO ES Wolf Hill Rd., 25 a. Lot 5-633, LO ES Wolf Hill Rd., 42 a. Lot 5-633, LO ES Wolf Hill Rd., 42 a. Lot 5-633, LO ES Wolf Hill Rd., 42 a. Lot 5-633, LO ES Wolf Hill Rd., 42 a. Lot 5-633, LO ES Wolf Hill Rd., 42 a. Lot 5-633, LO ES Wolf Hill Rd., 42 a. Lot 5-633, LO ES Wolf Hill Rd., 42 a. Lot 5-633, LO ES Wolf Hill Rd., 42 a. Lot 5-633, LO ES Wolf Hill Rd., 42 a. Lot 5-633, LO ES Wolf Hill Rd., 42 a. Lot 5-633, LO ES Wolf Hill Rd., 42 a. Lot 5-633, LO ES Wolf Hill Rd., 42 a. Lot 5-633, LO ES Wolf Hill Rd., 42 a. Lot 5-633, LO ES Wolf Hill Rd., 42 a. Lot 5-634, LB WS Wolf Hill Rd., 42 a. Lot 5-634, LB WS Wolf Hill Rd., 42 a. Lot 5-634, LB WS Wolf Hill Rd., 42 a. Lot 5-635, LB WS Wolf Hill Rd., 42 a. Lot 5-633, LO ES Wolf Hill Rd., 42 a. Lot 5-634, LD WS Wolf Hill Rd., 42 a. Lot 5-634, LD WS Wolf Hill Rd., 42 a. Lot 5-634, LD WS		4 350	28 210	32 560
Lot T-905, TO Longwoods Park 5,200 5,200 Sattler, Eugena Lot 6-867, LB Blueberry Hill Rd., 1.6 a. 2,800 2,800 Cot 6-900, LO Blueberry Hill, 1.4 a. 2,800 2,800 Cot 2-786, LB SS Reservoir Rd. 21 a. 6,025 17,550 23,575 Cot 2-786, LB SS Reservoir Rd. 21 a. 6,025 17,550 23,575 Cot 2-786, LB Hart Farm Rd. 61 a. 17,665 4,450 22,115 Cot 5-615, LB Hart Farm Rd. 61 a. 17,665 4,450 22,115 Cot 5-615, LB Hart Farm Rd. 61 a. 17,665 4,450 22,115 Cot 7-616, TB Fish & Game Rd. 13,805 13,805 Cothofield, Edward E. & Donna G. Lot 3-529, LO WS Codman Hill Rd., 20.8 a. 7,740 7,740 Cot 3-357, LB WS Codman Hill Rd. 24.7 a. 9,660 21,780 31,440 Cot 7-621, LO ES Dudley Brook Rd. 1,500 1,500 Lot 7-621, LO ES Dudley Brook Rd. 1,500 1,500 23,770 Cot 6-249, LO ES Codman Hill Rd., 4.9 a. 2,970 2,970 Cot 6-249, LO ES Codman Hill Rd., 4.9 a. 2,970 2,970 Cot 6-249, LO ES Codman Hill Rd., 4.9 a. 2,970 2,970 Cot 6-249, LO ES Codman Hill Rd., 4.9 a. 2,970 2,970 Cot 6-249, LO ES Codman Hill Rd., 4.9 a. 2,970 2,970 Cot 6-249, LO ES Codman Hill Rd., 4.9 a. 2,970 2,970 Cot 6-249, LO ES Codman Hill Rd., 4.9 a. 2,970 2,970 Cot 6-249, LO ES Codman Hill Rd., 4.9 a. 2,970 2,970 Cot 6-249, LO NS Tubbs Rd., 240 a. 3,400 3,400 24,990 Cot 7/8-626, LO NS Tubbs Rd., 240 a. 3,400 3,400 24,990 Cot 7/8-626, LO NS Tubbs Rd., 240 a. 3,500 3,500 1,500 Cot 7/8-626, LO Rs Tubbs Rd., 240 a. 3,500 3,500 1,500 Cot 9-24, LO WS Driscoll Rd. 10 a. 3,500 3,500 1,500 1,500 Cot 9-24, LO WS Driscoll Rd. 10 a. 3,500 3,500 1,500 1,500 Cot 9-24, LO WS Driscoll Rd. 5 a. 3,4182 17,450 51,632 Cot 5-630, LB ES Reservoir Rd. 59.15 a. 3,4182 17,450 51,632 Cot 5-630, LB ES Reservoir Rd. 59.15 a. 3,4182 17,450 51,632 Cot 5-632, LB WS Wolf Hill Rd., 25 a. 13,700 25,900 39,600 4,000 4,000 4,000 4,000 4,000 4,000 4,000 4,000 4,000 4,000 4,000 4,00		т,ээо	20,210	32,300
Sattler, Eugena Lot 6-867, LB Blueberry Hill Rd., 1.6 a. Lot 6-900, LO Blueberry Hill, 1.4 a. Sehirmer, Max & Margaret Lot 2-786, LB SS Reservoir Rd. 21 a. Schormer, Max & Margaret Lot 5-615, LB Hart Farm Rd. 61 a. Schoeneman, Daniel & Dianne Lot T-616, TB Fish & Game Rd. Schofield, Edward E. & Donna G. Lot 3-529, LO WS Codman Hill Rd., 20.8 a. Lot 3-529, LO WS Codman Hill Rd. 24.7 a. Segrell, Edward J. & Alberta A. Lot 7-621, LO ES Dudley Brook Rd. Lot 7-622, LB WS Dudley Brook Rd. Lot 7-622, LB WS Dudley Brook Rd. Lot 6-249, LO ES Codman Hill Rd., 4.9 a. Seldon, Horace Lot 5-623, LB WS Reservoir Rd. 1 a. Schoenese, Julius & Lillian Y. Senese Lot 4/1-708, LB SS Rte. 149 60 a. Shedlow, Samuel & Anna Lot 7-8-26, LO NS Tubbs Rd., 240 a. Sheris, Edward Lot 5-627, LO Island in Reservoir Sherk, F. Allen & Margaret B. Lot 5-628, LB ES Reservoir, 3.5 a. Sherman, David B. & Jane Lot 923, LO Driscoll Rd. 10 a. Lot 5-630, LB ES Reservoir Rd. 59.15 a. Sherwood, Ann G. Lot 5-631, LO WS Deering Lake, 9.3 a. Sherwood, Hugh Lot 5-632, LB BWS Wolf Hill Rd., 25 a. Lot 5-633, LO ES Wolf Hill Rd., 25 a. Lot 5-633, LO ES Wolf Hill Rd., 25 a. Lot 5-633, LO ES Wolf Hill Rd., 25 a. Lot 5-633, LO ES Wolf Hill Rd., 25 a. Lot 5-633, LO ES Wolf Hill Rd., 25 a. Lot 5-633, LO ES Wolf Hill Rd., 25 a. Lot 5-633, LO ES Wolf Hill Rd., 25 a. Lot 5-633, LO ES Wolf Hill Rd., 25 a. Lot 5-633, LO ES Wolf Hill Rd., 25 a. Lot 5-633, LO ES Wolf Hill Rd., 25 a. Lot 5-633, LO ES Wolf Hill Rd., 25 a. Lot 5-633, LO ES Wolf Hill Rd., 25 a. Lot 5-633, LO ES Wolf Hill Rd., 25 a. Lot 5-633, LO ES Wolf Hill Rd., 25 a. Lot 5-633, LO ES Wolf Hill Rd., 25 a. Lot 5-633, LO ES Wolf Hill Rd., 25 a. Lot 5-633, LO ES Wolf Hill Rd., 25 a. Lot 5-634, LD ES Wolf Hill Rd., 25 a. Lot 5-635, LD ES Wolf Hill Rd., 25 a. Lot 5-635, LD ES Wolf Hill Rd., 25 a. Lot 5-635, LD ES Wolf Hill Rd., 25 a. Lot 5-6360, LD ES Wolf Hill Rd., 25 a. Lot 5-637, LO ES Wolf Hill Rd., 25 a. Lot 5-630, LD ES Wolf Hill Rd., 25 a. Lot 5-630, LD ES Wolf Hill Rd., 25 a. Lot 5-630, LD ES Wolf Hill Rd.,			5 200	5 200
Lot 6-867, LB Blueberry Hill Rd., 1.6 a. Lot 6-900, LO Blueberry Hill, 1.4 a. Schirmer, Max & Margaret Lot 2-786, LB SS Reservoir Rd. 21 a. Schmitt, Richard G. Lot 5-615, LB Hart Farm Rd. 61 a. Lot 5-615, LB Hart Farm Rd. 61 a. Schoeneman, Daniel & Dianne Lot T-616, TB Fish & Game Rd. Schofield, Edward E. & Donna G. Lot 3-529, LO WS Codman Hill Rd., 20.8 a. Lot 3-529, LO WS Codman Hill Rd. 24.7 a. Segrell, Edward J. & Alberta A. Lot 7-621, LO ES Dudley Brook Rd. Lot 7-621, LO ES Dudley Brook Rd. Lot 6-249, LO ES Codman Hill Rd., 4.9 a. Seldon, Horace Lot 5-623, LB WS Reservoir Rd. 1 a. Senese, Julius & Lillian Y. Senese Lot 4/1-708, LB SS Rte. 149 60 a. Shedlow, Samuel & Anna Lot 7-626, LO NS Tubbs Rd., 240 a. Sheris, Edward Lot 5-627, LO Island in Reservoir Sherk, F. Allen & Margaret B. Lot 5-628, LB ES Reservoir, 3.5 a. Lot 923, LO Driscoll Rd. 10 a. Lot 5-630, LB ES Reservoir Rd. 59.15 a. Sherwood, Ann G. Lot 5-631, LO WS Deering Lake, 9.3 a. Shelan, Gerald & Judith Lot 5-632, LB WS Wolf Hill Rd., 25 a. Lot 5-631, LO ES Wolf Hill Rd., 25 a. Lot 5-633, LO ES Wolf Hill Rd., 25 a. Lot 5-634, LD ES Rd. Hill Rd., 25 a. Lot 5-635, LD ES Rd. Hill Rd., 25 a. Lot 5-636, LD ES Rd. Hill Rd., 25 a. Lot 5-637, LO ES Wolf Hill Rd., 25 a. Lot 5-639, LD ES Rd. Hill Rd., 25 a. Lo			3,200	3,200
Lot 6-900, LO Blueberry Hill, 1.4 a. 2,800 Cschirmer, Max & Margaret (20,200)		5,507	25,990	31.497
Schirmer, Max & Margaret Lot 2-786, LB SS Reservoir Rd. 21 a. Schmitt, Richard G. Lot 5-615, LB Hart Farm Rd. 61 a. Schoeneman, Daniel & Dianne Lot T-616, TB Fish & Game Rd. Schofield, Edward E. & Donna G. Lot 3-529, LO WS Codman Hill Rd., 20.8 a. Lot 3-529, LO WS Codman Hill Rd. 24.7 a. Segrell, Edward J. & Alberta A. Lot 7-621, LO ES Dudley Brook Rd. Lot 7-622, LB WS Dudley Brook Rd. Lot 6-249, LO ES Codman Hill Rd., 4.9 a. Seldon, Horace Lot 5-623, LB WS Reservoir Rd. 1 a. Scheris, Edward Lot 4/1-708, LB SS Rte. 149 60 a. Sheris, Edward Lot 5-626, LO NS Tubbs Rd., 240 a. Sheris, Edward Lot 5-627, LO Island in Reservoir Sherk, F. Allen & Margaret B. Lot 5-628, LB ES Reservoir, 3.5 a. Sherman, David B. & Jane Lot 924, LO WS Driscoll Rd. 10 a. Lot 5-630, LB ES Reservoir Rd. 59.15 a. Sherwood, Ann G. Lot 5-631, LO WS Deering Lake, 9.3 a. Shela, 4,000 Lot 5-632, LB WS Wolf Hill Rd., 25 a. Lot 5-633, LO ES Wolf Hill Rd., 25 a. Lot 5-633, LO ES Wolf Hill Rd., 4 a. School 17,550 23,575 23,575 24,450 22,115 24,450 22,115 24,450 22,115 24,450 22,115 24,450 22,115 24,450 22,115 24,450 22,115 24,450 22,115 24,450 22,115 24,450 21,780 21,180 21,780 21,180 21,180 21,180 21,180 21,180 21,180 2		•	,	
Lot 2-786, LB SS Reservoir Rd. 21 a.				-,
Schmitt, Richard G. Lot 5-615, LB Hart Farm Rd. 61 a. 17,665 4,450 22,115 Schoeneman, Daniel & Dianne Lot T-616, TB Fish & Game Rd. Schofield, Edward E. & Donna G. Lot 3-529, LO WS Codman Hill Rd., 20.8 a. 7,740 7,740 Lot 3-357, LB WS Codman Hill Rd. 24.7 a. 9,660 21,780 31,440 Segrell, Edward J. & Alberta A. Lot 7-621, LO ES Dudley Brook Rd. 1,500 1,500 Lot 7-622, LB WS Dudley Brook Rd. 2.5 a. 5,070 18,700 23,770 Seitz, Theodore & Marion Lot 6-249, LO ES Codman Hill Rd., 4.9 a. 2,970 2,970 Seldon, Horace Lot 5-623, LB WS Reservoir Rd. 1 a. 5,250 5,650 10,900 Senese, Julius & Lillian Y. Senese Lot 4/1-708, LB SS Rte. 149 60 a. 14,990 10,000 24,990 Shedlow, Samuel & Anna (25,500) Lot 7/8-626, LO NS Tubbs Rd., 240 a. 8,400 8,400 Sheris, Edward Lot 5-627, LO Island in Reservoir 1,500 1,500 Sherk, F. Allen & Margaret B. Lot 5-628, LB ES Reservoir, 3.5 a. 17,850 8,250 26,100 Sherman, David B. & Jane (5,500) Lot 923, LO Driscoll Rd. 10 a. 350 350 Lot 924, LO WS Driscoll Rd. 5 a. (3,500) Lot 924, LO WS Driscoll Rd. 5 a. (3,500) Lot 5-630, LB ES Reservoir Rd. 59.15 a. 34,182 17,450 51,632 Sherwood, Ann G. Lot 5-631, LO WS Deering Lake, 9.3 a. Shklar, Gerald & Judith Lot 5-632, LB WS Wolf Hill Rd., 25 a. 13,700 25,900 39,600 Lot 5-633, LO ES Wolf Hill Rd., 25 a. 13,700 25,900 39,600 Lot 5-633, LO ES Wolf Hill Rd., 25 a. 13,700 25,900 39,600				23,575
Schoeneman, Daniel & Dianne Lot T-616, TB Fish & Game Rd. 13,805 13,805 Schoffield, Edward E. & Donna G. Lot 3-529, LO WS Codman Hill Rd., 20.8 a. 7,740 7,740 Lot 3-357, LB WS Codman Hill Rd. 24.7 a. 9,660 21,780 31,440 Segrell, Edward J. & Alberta A. Lot 7-621, LO ES Dudley Brook Rd. 1,500 1,500 Lot 7-622, LB WS Dudley Brook Rd. 2,507 18,700 23,770 Seitz, Theodore & Marion Lot 6-249, LO ES Codman Hill Rd., 4.9 a. 2,970 2,970 Seldon, Horace Lot 5-623, LB WS Reservoir Rd. 1 a. 5,250 5,650 10,900 Senese, Julius & Lillian Y. Senese Lot 4/1-708, LB SS Rte. 149 60 a. 14,990 10,000 24,990 Shedlow, Samuel & Anna (25,500) Lot 7/8-626, LO NS Tubbs Rd., 240 a. 8,400 8,400 Sheris, Edward Lot 5-627, LO Island in Reservoir 1,500 1,500 Sherk, F. Allen & Margaret B. Lot 5-628, LB ES Reservoir, 3.5 a. 17,850 8,250 26,100 Sherman, David B. & Jane (5,500) Lot 923, LO Driscoll Rd. 10 a. 350 350 350 Lot 924, LO WS Driscoll Rd. 5 a. (3,500) 175 175 Sherwood, Ann G. Lot 5-630, LB ES Reservoir Rd. 59.15 a. 34,182 17,450 51,632 Sherwood, Hugh Lot 5/2-631, LO WS Deering Lake, 9.3 a. 21,700 25,900 39,600 Lot 5-633, LO ES Wolf Hill Rd., 25 a. 13,700 25,900 39,600 Lot 5-633, LO ES Wolf Hill Rd., 25 a. 13,700 25,900 39,600 Lot 5-633, LO ES Wolf Hill Rd., 25 a. 13,700 25,900 39,600 Lot 5-633, LO ES Wolf Hill Rd., 25 a. 13,700 25,900 39,600 Lot 5-633, LO ES Wolf Hill Rd., 25 a. 13,700 25,900 39,600 Lot 5-633, LO ES Wolf Hill Rd., 25 a. 13,700 25,900 39,600 Lot 5-633, LO ES Wolf Hill Rd., 25 a. 13,700 25,900 39,600 Lot 5-633, LO ES Wolf Hill Rd., 25 a. 13,700 25,900 39,600 Lot 5-633, LO ES Wolf Hill Rd., 25 a. 13,700 25,900 39,600 Lot 5-633, LO ES Wolf Hill Rd., 25 a. 13,700 25,900 39,600 Lot 5-633, LO ES Wolf Hill Rd., 25 a. 13,700 25,900 25,900 25,900 25,900 25,900 25,900 25,900 25,900 25,900 25,900 25,				
Lot T-616, TB Fish & Game Rd. Schofield, Edward E. & Donna G. Lot 3-529, LO WS Codman Hill Rd., 20.8 a. Lot 3-357, LB WS Codman Hill Rd. 24.7 a. Segrell, Edward J. & Alberta A. Lot 7-621, LO ES Dudley Brook Rd. Lot 7-622, LB WS Dudley Brook Rd. 2.5 a. Seitz, Theodore & Marion Lot 6-249, LO ES Codman Hill Rd., 4.9 a. Seldon, Horace Lot 5-623, LB WS Reservoir Rd. 1 a. Senese, Julius & Lillian Y. Senese Lot 4/1-708, LB SS Rte. 149 60 a. Sheris, Edward Lot 5-626, LO NS Tubbs Rd., 240 a. Sheris, Edward Lot 5-627, LO Island in Reservoir Sherk, F. Allen & Margaret B. Lot 5-628, LB ES Reservoir, 3.5 a. Lot 923, LO Driscoll Rd. 10 a. Lot 923, LO Driscoll Rd. 10 a. Lot 5-630, LB ES Reservoir Rd. 59.15 a. Sherwood, Ann G. Lot 5-630, LB ES Reservoir Rd. 59.15 a. Sherwood, Hugh Lot 5/2-631, LO WS Deering Lake, 9.3 a. Shklar, Gerald & Judith Lot 5-632, LB WS Wolf Hill Rd., 25 a. Lot 5-633, LO ES Wolf Hill Rd., 25 a. Lot 5-633, LO ES Wolf Hill Rd., 25 a. Lot 5-633, LO ES Wolf Hill Rd., 25 a. Lot 5-633, LO ES Wolf Hill Rd., 26 a. Lot 5-633, LO ES Wolf Hill Rd., 26 a. Lot 5-633, LO ES Wolf Hill Rd., 26 a. Lot 5-633, LO ES Wolf Hill Rd., 26 a. Lot 5-633, LO ES Wolf Hill Rd., 26 a. Lot 5-633, LO ES Wolf Hill Rd., 26 a. Lot 5-633, LO ES Wolf Hill Rd., 26 a. Lot 5-633, LO ES Wolf Hill Rd., 27 a. Lot 5-630, LB ES Reservoir Rd. 59.15 a.		17,665	4,450	22,115
Schofield, Edward E. & Donna G. Lot 3-529, LO WS Codman Hill Rd., 20.8 a. Lot 3-357, LB WS Codman Hill Rd. 24.7 a. Segrell, Edward J. & Alberta A. Lot 7-621, LO ES Dudley Brook Rd. Lot 7-622, LB WS Dudley Brook Rd. Lot 7-622, LB WS Dudley Brook Rd. 2.5 a. Seitz, Theodore & Marion Lot 6-249, LO ES Codman Hill Rd., 4.9 a. Seldon, Horace Lot 5-623, LB WS Reservoir Rd. 1 a. Senese, Julius & Lillian Y. Senese Lot 4/1-708, LB SS Rte. 149 60 a. Lot 7/8-626, LO NS Tubbs Rd., 240 a. Sheris, Edward Lot 5-627, LO Island in Reservoir Sherk, F. Allen & Margaret B. Lot 5-628, LB ES Reservoir, 3.5 a. Lot 923, LO Driscoll Rd. 10 a. Lot 923, LO Driscoll Rd. 10 a. Lot 5-630, LB ES Reservoir Rd. 59.15 a. Sherwood, Ann G. Lot 5-630, LB ES Reservoir Rd. 59.15 a. Sherwood, Hugh Lot 5/2-631, LO WS Deering Lake, 9.3 a. Shklar, Gerald & Judith Lot 5-632, LB WS Wolf Hill Rd., 25 a. Lot 5-633, LO ES Wolf Hill Rd. 4 a. 7,740 7,40 7,	Schoeneman, Daniel & Dianne			
Lot 3-529, LO WS Codman Hill Rd., 20.8 a. 7,740 Lot 3-357, LB WS Codman Hill Rd. 24.7 a. 9,660 21,780 31,440 Segrell, Edward J. & Alberta A. Lot 7-621, LO ES Dudley Brook Rd. 1,500 1,500 Lot 7-622, LB WS Dudley Brook Rd. 2.5 a. 5,070 18,700 23,770 Seitz, Theodore & Marion Lot 6-249, LO ES Codman Hill Rd., 4.9 a. 2,970 2,970 Seldon, Horace Lot 5-623, LB WS Reservoir Rd. 1 a. 5,250 5,650 10,900 Senese, Julius & Lillian Y. Senese Lot 4/1-708, LB SS Rte. 149 60 a. 14,990 10,000 24,990 Shedlow, Samuel & Anna (25,500) Lot 7/8-626, LO NS Tubbs Rd., 240 a. 8,400 Sheris, Edward Lot 5-627, LO Island in Reservoir 1,500 1,500 Sherk, F. Allen & Margaret B. Lot 5-628, LB ES Reservoir, 3.5 a. 17,850 8,250 26,100 Sherman, David B. & Jane (5,500) Lot 923, LO Driscoll Rd. 10 a. 350 350 Lot 924, LO WS Driscoll Rd. 5 a. (3,500) Lot 5-630, LB ES Reservoir Rd. 59.15 a. 34,182 17,450 51,632 Sherwood, Ann G. Lot 5/2-631, LO WS Deering Lake, 9.3 a. 21,700 25,900 39,600 Lot 5-632, LB WS Wolf Hill Rd., 25 a. 13,700 25,900 39,600 Lot 5-633, LO ES Wolf Hill Rd., 25 a. 13,700 25,900 39,600 Lot 5-633, LO ES Wolf Hill Rd., 4 a. 4,000 4,000	Lot T-616, TB Fish & Game Rd.		13,805	13,805
Lot 3-357, LB WS Codman Hill Rd. 24.7 a. 9,660 21,780 31,440 Segrell, Edward J. & Alberta A. Lot 7-621, LO ES Dudley Brook Rd. 1,500 1,500 Lot 7-622, LB WS Dudley Brook Rd. 2.5 a. 5,070 18,700 23,770 Seitz, Theodore & Marion Lot 6-249, LO ES Codman Hill Rd., 4.9 a. 2,970 2,970 Seldon, Horace Lot 5-623, LB WS Reservoir Rd. 1 a. 5,250 5,650 10,900 Senses, Julius & Lillian Y. Senese Lot 4/1-708, LB SS Rte. 149 60 a. 14,990 10,000 24,990 Shedlow, Samuel & Anna (25,500) Lot 7/8-626, LO NS Tubbs Rd., 240 a. 8,400 8,400 Sheris, Edward Lot 5-627, LO Island in Reservoir 1,500 1,500 Sherk, F. Allen & Margaret B. Lot 5-628, LB ES Reservoir, 3.5 a. 17,850 8,250 26,100 Sherman, David B. & Jane (5,500) Lot 923, LO Driscoll Rd. 10 a. 350 350 Lot 924, LO WS Driscoll Rd. 5 a. (3,500) Lot 5-630, LB ES Reservoir Rd. 59.15 a. 34,182 17,450 51,632 Sherwood, Hugh Lot 5/2-631, LO WS Deering Lake, 9.3 a. 21,700 25,900 39,600 Lot 5-633, LO ES Wolf Hill Rd., 25 a. 13,700 25,900 39,600 Lot 5-633, LO ES Wolf Hill Rd., 25 a. 13,700 25,900 39,600 Lot 5-633, LO ES Wolf Hill Rd., 4 a. 4,000				
Segrell, Edward J. & Alberta A. Lot 7-621, LO ES Dudley Brook Rd. 1,500 1,500 Lot 7-622, LB WS Dudley Brook Rd. 2.5 a. 5,070 18,700 23,770 Seitz, Theodore & Marion Lot 6-249, LO ES Codman Hill Rd., 4.9 a. 2,970 2,970 Seldon, Horace Lot 5-623, LB WS Reservoir Rd. 1 a. 5,250 5,650 10,900 Senese, Julius & Lillian Y. Senese Lot 4/1-708, LB SS Rte. 149 60 a. 14,990 10,000 24,990 Shedlow, Samuel & Anna (25,500) Lot 7/8-626, LO NS Tubbs Rd., 240 a. 8,400 8,400 Sheris, Edward Lot 5-627, LO Island in Reservoir 1,500 1,500 Sheris, F. Allen & Margaret B. Lot 5-628, LB ES Reservoir, 3.5 a. 17,850 8,250 26,100 Sherman, David B. & Jane (5,500) Lot 923, LO Driscoll Rd. 10 a. 350 350 350 Lot 924, LO WS Driscoll Rd. 5 a. (3,500) 175 175 Sherwood, Ann G. Lot 5-630, LB ES Reservoir Rd. 59.15 a. 34,182 17,450 51,632 Sherwood, Hugh Lot 5/2-631, LO WS Deering Lake, 9.3 a. 21,700 21,700 Shklar, Gerald & Judith Lot 5-632, LB WS Wolf Hill Rd., 25 a. 13,700 25,900 39,600 Lot 5-633, LO ES Wolf Hill Rd., 25 a. 13,700 25,900 39,600 Lot 5-633, LO ES Wolf Hill Rd., 25 a. 13,700 25,900 39,600 Lot 5-633, LO ES Wolf Hill Rd., 25 a. 4,000 4,00	Lot 3-529, LO WS Codman Hill Rd., 20.8 a.	7,740		7,740
Lot 7-621, LO ES Dudley Brook Rd. Lot 7-622, LB WS Dudley Brook Rd. 2.5 a. Seitz, Theodore & Marion Lot 6-249, LO ES Codman Hill Rd., 4.9 a. Lot 5-623, LB WS Reservoir Rd. 1 a. Senese, Julius & Lillian Y. Senese Lot 4/1-708, LB SS Rte. 149 60 a. Lot 7/8-626, LO NS Tubbs Rd., 240 a. Sheris, Edward Lot 5-627, LO Island in Reservoir Sherk, F. Allen & Margaret B. Lot 5-628, LB ES Reservoir, 3.5 a. Lot 923, LO Driscoll Rd. 10 a. Lot 923, LO Driscoll Rd. 5 a. Lot 5-630, LB ES Reservoir Rd. 59.15 a. Sherwood, Ann G. Lot 5/2-631, LO WS Deering Lake, 9.3 a. Lot 5-632, LB WS Wolf Hill Rd., 25 a. Lot 5-633, LO ES Wolf Hill Rd. 4 a. Lot 5-639, LO ES Wolf Hill Rd. 4 a. Lot 5-639, LO ES Wolf Hill Rd. 4 a. Lot 5-639, LO ES Wolf Hill Rd. 4 a. Lot 5-639, LO ES Wolf Hill Rd. 4 a. Lot 5-639, LO ES Wolf Hill Rd. 4 a. Lot 5-639, LO ES Wolf Hill Rd. 4 a. Lot 5-639, LO ES Wolf Hill Rd. 4 a. Lot 5-639, LO ES Wolf Hill Rd. 4 a. Lot 5-630, LO ES Wolf Hill Rd. 4 a. Lot 5-631, LO ES Wolf Hill Rd. 4 a. Lot 5-632, LO ES Wolf Hill Rd. 4 a. Lot 5-632, LO ES Wolf Hill Rd. 4 a. Lot 5-632, LO ES Wolf Hill Rd. 4 a. Lot 5-632, LO ES Wolf Hill Rd. 4 a. Lot 5-632, LO ES Wolf Hill Rd. 4 a. Lot 5-632, LO ES Wolf Hill Rd. 4 a. Lot 5-632, LO ES Wolf Hill Rd. 4 a. Lot 5-632, LO ES Wolf Hill Rd. 4 a. Lot 5-632, LO ES Wolf Hill Rd. 4 a. Lot 5-632, LO ES Wolf Hill Rd. 4 a. Lot 5-632, LO ES Wolf Hill Rd. 4 a. Lot 5-632, LO ES Wolf Hill Rd. 4 a. Lot 5-632, LO ES Wolf Hill Rd. 4 a.	Lot 3-357, LB WS Codman Hill Rd. 24.7 a.	9,660	21,780	31,440
Lot 7-622, LB WS Dudley Brook Rd. 2.5 a. 5,070 18,700 23,770 Seitz, Theodore & Marion Lot 6-249, LO ES Codman Hill Rd., 4.9 a. 2,970 2,970 Seldon, Horace Lot 5-623, LB WS Reservoir Rd. 1 a. 5,250 5,650 10,900 Senese, Julius & Lillian Y. Senese Lot 4/1-708, LB SS Rte. 149 60 a. 14,990 10,000 24,990 Shedlow, Samuel & Anna (25,500) Lot 7/8-626, LO NS Tubbs Rd., 240 a. 8,400 8,400 Sheris, Edward Lot 5-627, LO Island in Reservoir 1,500 1,500 Sherk, F. Allen & Margaret B. Lot 5-628, LB ES Reservoir, 3.5 a. 17,850 8,250 26,100 Sherman, David B. & Jane (5,500) Lot 923, LO Driscoll Rd. 10 a. 350 350 Lot 924, LO WS Driscoll Rd. 5 a. (3,500) Lot 5-630, LB ES Reservoir Rd. 59.15 a. 34,182 17,450 51,632 Sherwood, Hugh Lot 5/2-631, LO WS Deering Lake, 9.3 a. 21,700 21,700 Shklar, Gerald & Judith Lot 5-632, LB WS Wolf Hill Rd., 25 a. 13,700 25,900 39,600 Lot 5-633, LO ES Wolf Hill Rd. 4 a. 4,000 4,000				
Seitz, Theodore & Marion Lot 6-249, LO ES Codman Hill Rd., 4.9 a. 2,970 Seldon, Horace Lot 5-623, LB WS Reservoir Rd. 1 a. 5,250 5,650 10,900 Senese, Julius & Lillian Y. Senese Lot 4/1-708, LB SS Rte. 149 60 a. 14,990 10,000 24,990 Shedlow, Samuel & Anna (25,500) Lot 7/8-626, LO NS Tubbs Rd., 240 a. 8,400 8,400 Sheris, Edward Lot 5-627, LO Island in Reservoir 1,500 1,500 Sherk, F. Allen & Margaret B. Lot 5-628, LB ES Reservoir, 3.5 a. 17,850 8,250 26,100 Sherman, David B. & Jane (5,500) Lot 923, LO Driscoll Rd. 10 a. 350 350 Lot 924, LO WS Driscoll Rd. 5 a. (3,500) 175 Sherwood, Ann G. Lot 5-630, LB ES Reservoir Rd. 59.15 a. 34,182 17,450 51,632 Sherwood, Hugh Lot 5/2-631, LO WS Deering Lake, 9.3 a. 21,700 21,700 Shklar, Gerald & Judith Lot 5-632, LB WS Wolf Hill Rd., 25 a. 13,700 25,900 39,600 Lot 5-633, LO ES Wolf Hill Rd. 4 a. 4,000 4,000				
Lot 6-249, LO ES Codman Hill Rd., 4.9 a. 2,970 Seldon, Horace Lot 5-623, LB WS Reservoir Rd. 1 a. 5,250 5,650 10,900 Senese, Julius & Lillian Y. Senese Lot 4/1-708, LB SS Rte. 149 60 a. 14,990 10,000 24,990 Shedlow, Samuel & Anna (25,500) Lot 7/8-626, LO NS Tubbs Rd., 240 a. 8,400 8,400 Sheris, Edward Lot 5-627, LO Island in Reservoir 1,500 1,500 Sherk, F. Allen & Margaret B. Lot 5-628, LB ES Reservoir, 3.5 a. 17,850 8,250 26,100 Sherman, David B. & Jane (5,500) Lot 923, LO Driscoll Rd. 10 a. 350 350 Lot 924, LO WS Driscoll Rd. 5 a. (3,500) 175 Sherwood, Ann G. Lot 5-630, LB ES Reservoir Rd. 59.15 a. 34,182 17,450 51,632 Sherwood, Hugh Lot 5/2-631, LO WS Deering Lake, 9.3 a. 21,700 21,700 Shklar, Gerald & Judith Lot 5-632, LB WS Wolf Hill Rd., 25 a. 13,700 25,900 39,600 Lot 5-633, LO ES Wolf Hill Rd. 4 a. 4,000 4,000		5,070	18,700	23,770
Seldon, Horace Lot 5-623, LB WS Reservoir Rd. 1 a. 5,250 5,650 10,900 Senese, Julius & Lillian Y. Senese Lot 4/1-708, LB SS Rte. 149 60 a. 14,990 10,000 24,990 Shedlow, Samuel & Anna (25,500) Lot 7/8-626, LO NS Tubbs Rd., 240 a. 8,400 8,400 Sheris, Edward Lot 5-627, LO Island in Reservoir 1,500 1,500 Sherk, F. Allen & Margaret B. Lot 5-628, LB ES Reservoir, 3.5 a. 17,850 8,250 26,100 Sherman, David B. & Jane (5,500) Lot 923, LO Driscoll Rd. 10 a. 350 350 Lot 924, LO WS Driscoll Rd. 5 a. (3,500) 175 175 Sherwood, Ann G. Lot 5-630, LB ES Reservoir Rd. 59.15 a. 34,182 17,450 51,632 Sherwood, Hugh Lot 5/2-631, LO WS Deering Lake, 9.3 a. 21,700 21,700 Shklar, Gerald & Judith Lot 5-632, LB WS Wolf Hill Rd., 25 a. 13,700 25,900 39,600 Lot 5-633, LO ES Wolf Hill Rd. 4 a. 4,000 4,000		2.070		2.070
Lot 5-623, LB WS Reservoir Rd. 1 a. 5,250 5,650 10,900 Senese, Julius & Lillian Y. Senese Lot 4/1-708, LB SS Rte. 149 60 a. 14,990 10,000 24,990 Shedlow, Samuel & Anna (25,500) Lot 7/8-626, LO NS Tubbs Rd., 240 a. 8,400 8,400 Sheris, Edward Lot 5-627, LO Island in Reservoir 1,500 1,500 Sherk, F. Allen & Margaret B. Lot 5-628, LB ES Reservoir, 3.5 a. 17,850 8,250 26,100 Sherman, David B. & Jane (5,500) Lot 923, LO Driscoll Rd. 10 a. 350 350 Lot 924, LO WS Driscoll Rd. 5 a. (3,500) Lot 5-630, LB ES Reservoir Rd. 59.15 a. 34,182 17,450 51,632 Sherwood, Hugh Lot 5/2-631, LO WS Deering Lake, 9.3 a. 21,700 21,700 Shklar, Gerald & Judith Lot 5-632, LB WS Wolf Hill Rd., 25 a. Lat 5-633, LO ES Wolf Hill Rd. 4 a. 4,000 4,000		2,970		2,970
Senese, Julius & Lillian Y. Senese Lot 4/1-708, LB SS Rte. 149 60 a. 14,990 10,000 24,990 Shedlow, Samuel & Anna (25,500) Lot 7/8-626, LO NS Tubbs Rd., 240 a. 8,400 8,400 Sheris, Edward Lot 5-627, LO Island in Reservoir 1,500 1,500 Sherk, F. Allen & Margaret B. Lot 5-628, LB ES Reservoir, 3.5 a. 17,850 8,250 26,100 Sherman, David B. & Jane (5,500) Lot 923, LO Driscoll Rd. 10 a. 350 350 Lot 924, LO WS Driscoll Rd. 5 a. (3,500) 175 175 Sherwood, Ann G. Lot 5-630, LB ES Reservoir Rd. 59.15 a. 34,182 17,450 51,632 Sherwood, Hugh Lot 5/2-631, LO WS Deering Lake, 9.3 a. 21,700 21,700 Shklar, Gerald & Judith Lot 5-632, LB WS Wolf Hill Rd., 25 a. 13,700 25,900 39,600 Lot 5-633, LO ES Wolf Hill Rd. 4 a. 4,000 4,000		5 250	5 (50	10.000
Lot 4/1-708, LB SS Rte. 149 60 a. 14,990 10,000 24,990 Shedlow, Samuel & Anna (25,500) Lot 7/8-626, LO NS Tubbs Rd., 240 a. 8,400 8,400 Sheris, Edward Lot 5-627, LO Island in Reservoir 1,500 1,500 Sherk, F. Allen & Margaret B. Lot 5-628, LB ES Reservoir, 3.5 a. 17,850 8,250 26,100 Sherman, David B. & Jane (5,500) Lot 923, LO Driscoll Rd. 10 a. 350 350 Lot 924, LO WS Driscoll Rd. 5 a. (3,500) Lot 5-630, LB ES Reservoir Rd. 59.15 a. 34,182 17,450 51,632 Sherwood, Hugh Lot 5/2-631, LO WS Deering Lake, 9.3 a. 21,700 21,700 Shklar, Gerald & Judith Lot 5-632, LB WS Wolf Hill Rd., 25 a. 13,700 25,900 39,600 Lot 5-633, LO ES Wolf Hill Rd. 4 a. 4,000 4,000		3,230	3,030	10,900
Shedlow, Samuel & Anna Lot 7/8-626, LO NS Tubbs Rd., 240 a. Sheris, Edward Lot 5-627, LO Island in Reservoir Sherk, F. Allen & Margaret B. Lot 5-628, LB ES Reservoir, 3.5 a. Lot 923, LO Driscoll Rd. 10 a. Lot 924, LO WS Driscoll Rd. 5 a. Lot 5-630, LB ES Reservoir Rd. 59.15 a. Sherwood, Ann G. Lot 5/2-631, LO WS Deering Lake, 9.3 a. Sherwood, Hugh Lot 5/2-632, LB WS Wolf Hill Rd., 25 a. Lot 5-633, LO ES Wolf Hill Rd. 4 a. (25,500) 1,500 1,500 2,500 350 350 350 350 350 350 350 350 350		14 000	10.000	24 000
Lot 7/8-626, LO NS Tubbs Rd., 240 a. 8,400 Sheris, Edward Lot 5-627, LO Island in Reservoir 1,500 1,500 Sherk, F. Allen & Margaret B. Lot 5-628, LB ES Reservoir, 3.5 a. 17,850 8,250 26,100 Sherman, David B. & Jane (5,500) Lot 923, LO Driscoll Rd. 10 a. 350 350 Lot 924, LO WS Driscoll Rd. 5 a. (3,500) 175 175 Sherwood, Ann G. Lot 5-630, LB ES Reservoir Rd. 59.15 a. 34,182 17,450 51,632 Sherwood, Hugh Lot 5/2-631, LO WS Deering Lake, 9.3 a. 21,700 21,700 Shklar, Gerald & Judith Lot 5-632, LB WS Wolf Hill Rd., 25 a. 13,700 25,900 39,600 Lot 5-633, LO ES Wolf Hill Rd. 4 a. 4,000 4,000			10,000	24,990
Sheris, Edward Lot 5-627, LO Island in Reservoir Sherk, F. Allen & Margaret B. Lot 5-628, LB ES Reservoir, 3.5 a. Lot 923, LO Driscoll Rd. 10 a. Lot 924, LO WS Driscoll Rd. 5 a. Lot 5-630, LB ES Reservoir Rd. 59.15 a. Sherwood, Hugh Lot 5/2-631, LO WS Deering Lake, 9.3 a. Sherly Gerald & Judith Lot 5-632, LB WS Wolf Hill Rd., 25 a. Lot 5-633, LO ES Wolf Hill Rd. 4 a. 1,500 1,500 1,500 2,500 350 350 350 350 350 350 350 350 350				8 400
Lot 5-627, LO Island in Reservoir Sherk, F. Allen & Margaret B. Lot 5-628, LB ES Reservoir, 3.5 a. Sherman, David B. & Jane Lot 923, LO Driscoll Rd. 10 a. Lot 924, LO WS Driscoll Rd. 5 a. Lot 5-630, LB ES Reservoir Rd. 59.15 a. Sherwood, Ann G. Lot 5/2-631, LO WS Deering Lake, 9.3 a. Sherwood, Hugh Lot 5/2-632, LB WS Wolf Hill Rd., 25 a. Lot 5-633, LO ES Wolf Hill Rd. 4 a. 1,500 1,500 1,500 2,500 350 350 350 350 350 350 350 350 350		0,400		0,200
Sherk, F. Allen & Margaret B. Lot 5-628, LB ES Reservoir, 3.5 a. Sherman, David B. & Jane Lot 923, LO Driscoll Rd. 10 a. Lot 924, LO WS Driscoll Rd. 5 a. (3,500) 175 Sherwood, Ann G. Lot 5-630, LB ES Reservoir Rd. 59.15 a. Sherwood, Hugh Lot 5/2-631, LO WS Deering Lake, 9.3 a. Sherwood, And G. Lot 5-632, LB WS Wolf Hill Rd., 25 a. Lot 5-633, LO ES Wolf Hill Rd. 4 a. 4,000 Sherwood 4,000		1.500		1.500
Lot 5-628, LB ES Reservoir, 3.5 a. 17,850 8,250 26,100 Sherman, David B. & Jane (5,500) Lot 923, LO Driscoll Rd. 10 a. 350 350 Lot 924, LO WS Driscoll Rd. 5 a. (3,500) The service of the servoir Rd. 59.15 a. 34,182 17,450 51,632 Sherwood, Hugh Lot 5/2-631, LO WS Deering Lake, 9.3 a. 21,700 21,700 Shklar, Gerald & Judith Lot 5-632, LB WS Wolf Hill Rd., 25 a. Lot 5-633, LO ES Wolf Hill Rd. 4 a. 4,000 4,000		1,000		1,000
Sherman, David B. & Jane Lot 923, LO Driscoll Rd. 10 a. Lot 924, LO WS Driscoll Rd. 5 a. Sherwood, Ann G. Lot 5-630, LB ES Reservoir Rd. 59.15 a. Sherwood, Hugh Lot 5/2-631, LO WS Deering Lake, 9.3 a. Sherwood, Gerald & Judith Lot 5-632, LB WS Wolf Hill Rd., 25 a. Lot 5-633, LO ES Wolf Hill Rd. 4 a. Sherwood, Hugh Lot 5-633, LO ES Wolf Hill Rd. 4 a. Lot 5-633, LO ES Wolf Hill Rd. 4 a. Shorwood, Gerald & Judith Lot 5-633, LO ES Wolf Hill Rd. 4 a. Shorwood, Gerald & Judith Lot 5-633, LO ES Wolf Hill Rd. 4 a. Shorwood, Gerald & Judith Lot 5-633, LO ES Wolf Hill Rd. 4 a. Shorwood, Gerald & Judith Lot 5-633, LO ES Wolf Hill Rd. 4 a. Shorwood, Gerald & Judith Lot 5-633, LO ES Wolf Hill Rd. 4 a. Shorwood, Gerald & Judith Lot 5-633, LO ES Wolf Hill Rd. 4 a.		17.850	8,250	26.100
Lot 923, LO Driscoll Rd. 10 a. 350 (3,500) Lot 924, LO WS Driscoll Rd. 5 a. (3,500) 175 175 Sherwood, Ann G. Lot 5-630, LB ES Reservoir Rd. 59.15 a. 34,182 17,450 51,632 Sherwood, Hugh Lot 5/2-631, LO WS Deering Lake, 9.3 a. 21,700 21,700 Shklar, Gerald & Judith Lot 5-632, LB WS Wolf Hill Rd., 25 a. 13,700 25,900 39,600 Lot 5-633, LO ES Wolf Hill Rd. 4 a. 4,000 4,000			,	- 7
Lot 924, LO WS Driscoll Rd. 5 a. (3,500) 175 175 Sherwood, Ann G. Lot 5-630, LB ES Reservoir Rd. 59.15 a. 34,182 17,450 51,632 Sherwood, Hugh Lot 5/2-631, LO WS Deering Lake, 9.3 a. 21,700 21,700 Shklar, Gerald & Judith Lot 5-632, LB WS Wolf Hill Rd., 25 a. 13,700 25,900 39,600 Lot 5-633, LO ES Wolf Hill Rd. 4 a. 4,000 4,000				350
Sherwood, Ann G. Lot 5-630, LB ES Reservoir Rd. 59.15 a. Sherwood, Hugh Lot 5/2-631, LO WS Deering Lake, 9.3 a. Shklar, Gerald & Judith Lot 5-632, LB WS Wolf Hill Rd., 25 a. Lot 5-633, LO ES Wolf Hill Rd. 4 a. 175 34,182 17,450 51,632 21,700 21,700 39,600 4,000		(3,500)		
Lot 5-630, LB ES Reservoir Rd. 59.15 a. 34,182 17,450 51,632 Sherwood, Hugh Lot 5/2-631, LO WS Deering Lake, 9.3 a. 21,700 21,700 Shklar, Gerald & Judith Lot 5-632, LB WS Wolf Hill Rd., 25 a. 13,700 25,900 39,600 Lot 5-633, LO ES Wolf Hill Rd. 4 a. 4,000 4,000				175
Sherwood, Hugh Lot 5/2-631, LO WS Deering Lake, 9.3 a. 21,700 Shklar, Gerald & Judith Lot 5-632, LB WS Wolf Hill Rd., 25 a. 13,700 25,900 39,600 Lot 5-633, LO ES Wolf Hill Rd. 4 a. 4,000 4,000				
Lot 5/2-631, LO WS Deering Lake, 9.3 a. 21,700 Shklar, Gerald & Judith Lot 5-632, LB WS Wolf Hill Rd., 25 a. 13,700 25,900 39,600 Lot 5-633, LO ES Wolf Hill Rd. 4 a. 4,000 4,000	Lot 5-630, LB ES Reservoir Rd. 59.15 a.	34,182	17,450	51,632
Shklar, Gerald & Judith Lot 5-632, LB WS Wolf Hill Rd., 25 a. Lot 5-633, LO ES Wolf Hill Rd. 4 a. 13,700 25,900 39,600 4,000 4,000				
Lot 5-632, LB WS Wolf Hill Rd., 25 a. 13,700 25,900 39,600 Lot 5-633, LO ES Wolf Hill Rd. 4 a. 4,000 4,000		21,700		21,700
Lot 5-633, LO ES Wolf Hill Rd. 4 a. 4,000 4,000				
			25,900	
Lot 5-634, LO WS Reservoir 5,000 5,000				
	Lot 5-634, LU WS Reservoir	5,000		5,000

	LAND	BLDS.	TOTAL
Simes, William K. & Donna G.			
Lot 9-635, LO Hedgehog Mt. Rd., 1 a. Simons, Allen K. & Kathe P.	1,500		1,500
Lot 3-863, LO WS 2nd N.H. Tnpke. 12.2 a.	5,400		5,400
Simons, Richard & Margot E.	3,100		3,100
Lot 7-186, LB Off E. Deering Rd., 3.5 a.	3,250	3,220	6,470
Sleeper, Ethel	ĺ	•	-
Lot 11-638, LB Manselville Rd., 4 a.	7,850	8,400	16,250
Slocum, Robert & Ida/Sliney, James & Yvon			
Lot 4-072, LB Off E. Deering Rd.	2,250	4,500	6,750
Smith, Carl W. Jr. & Catherine T.	4 000	7 (50	12 520
Lot 10-639, LB ES Dudley Pond Rd. 5 a.	4,880	7,650	12,530
Smith, Ronald H. Lot 6-872, LO Blueberry Hill Rd., 4.2 a.	5,139		5,139
Smith, Ronald M. & Donna	(21,200)		3,137
Lot 5-347, LO Rte. 149, 21.2 a.	742		742
Snow, Ralph, Gladys & John	(49,880)		
Lot 8-642, LB WS Old Cty. Rd. 170 a.	10,767	21,675	32,442
Lot 8-643, LO ES Old Cty. Rd., 88.5 a.	(26,880)		
	2,400		2,400
Lot 9-750, LO ES Hedgehog Mt. Rd. 126.4 a.			
	3,540		3,540
Sokol, George & Marion M.	(19,410)	16560	24.440
Lot 1-213, LB WS Bartlett Hill Rd. 85 a.	7,880	16,560	24,440
Soukas, Hazel, Thelma Copadis, Annie Watsc Lot 10/7-644, LB NS Peter Woods Rd., 75 a.	11,440	12,850	24,290
Lot 7-645, LO SS Peter Woods Rd. 50 a.	(24,795)	12,050	21,270
	2,975		2,975
Soukas, Peter	•		,
Lot 7-646, LO WS Glen Rd. 25 a.	13,450		13,450
Soule, Byron W. & Heddy			
Lot 5-647, LB ES Old Cty. Rd.	2,750	5,200	7,950
Southard, Edwin R. & Marie L.	7 22 5	4 000	12.025
Lot 4-648, LTB ES E. Deering Rd., 1.5 a. Southwick, Kenneth W. & Shirley J.	7,225	4,800	12,025
Lot 6-869, LB Blueberry Hill 1.9 a.	3,970	17,950	21,920
Spakoski, Edward W. & Alexandra	2,7,0	17,750	21,720
Lot 10-649, LO WS Dudley Pond 9 a.	5,100		5,100
Lot 10-650, LO ES Dudley Pond 27 a.	12,300		12,300
Spears, George C. & Phyllis			
Lot 7-751, LO Glen Rd. 5 a.	3,800		3,800
Spence, William & Patricia	< 3 40		C 240
Lot 4-113, LO SS Rte. 149 4 a. Spohr, Robert L.	6,240		6,240
Lot 5-795, LB WS Res. Rd. & Res. 21.59 a.	24,600	5,100	29,700
Spragg, Howard E.	- 1,500	7,100	27,700
Lot 5-652, LO SS Wolf Hill Rd., 5.3 a.	4,636		4,636
Lot 5-653, LB ES Old Cty. Rd. & Wolf			
Hill Rd. 31.2 a.	20,240	18,620	38,860

	LAND	BLDS.	TOTAL
Standish, John W. & Virginia Lot 4-048, LO Cross Rd. 5 a.	4,650		4,650
Standke, Rudy & Sophie			
Lot 10-654, LB North Rd. 30 a.	14,830	5,950	20,780
Stickney, Anne M. Lot 6-659, LB WS 2nd N.H. Tnpke. 3 a.	4,710	16,630	21,340
Stiebeling, Helen	.,	,	,
Lot 10-660, LT Dudley Pond Rd. 8a.	3,920	2,800	6,720
Strepka, Robert J. & Anita Lot 933, LO Driscoll Rd. 5 a.	3,500		3,500
Stubbe, John	3,300		3,500
Lot 2-665, BO ES Deering Lake		6,400	6,400
Sullivan, Catherine E.			
Lot 5-666, LO WS Rte. 149 1.7 a.	2,260		2,260
Sutherland, William & Myrtle A. Lot 7-667, LB WS E. Deering Rd., 24 a.	22,550	17.050	20 600
Lot 7-668, LB ES E. Deering Rd., 6 a.	7,750	17,050 1,600	39,600 9,350
Sweeney, Mary Ann & Reginald	1,100	1,000	0,000
Lot T-730, TO Longwoods Park		3,950	3,950
Sweeney, Robert & Beverly			
Lot T-775, TO Longwoods Park		5,250	5,250
Swenson, Allan M. & Barbara J.	6550	16,000	22 440
Lot 5-239, LB WS Reservoir Swenson, Hilka	6,550 (16,650)	16,890	23,440
Lot 4/7-669, LB SS E. Deering Rd. 40 a.	6,500		22,100
Swillie, Clarence J. & Dorothy	-,	,	,
Lot 1/4-671, LO SS Rte. 149 40 a.	13,000		13,000
Sykes, Basil & Ida			
Lot 5-674, LB ES Reservoir	2,350	3,300	5,650
Taft, Irene K. Lot 8/11-731, LB WS Old Cty. Rd. 30 a.	15 865	43,830	59,695
Taft, Jay L.	15,005	15,050	57,075
Lot 921, LO Driscoll Rd. 5 a.	3,500		3,500
Lot 922, LO WS Driscoll Rd. 4.4 a.	3,300		3,300
Tanguay, Edward E. & Gloria L.			
Lot 5-678, LB WS Reservoir	3,550	7,750	11,300
Lot 5-025, LB WS Reservoir Tautkus, Richard C. & Nikki A.	3,250	350	3,600
Lot 934, LO Driscoll Rd. 10 a.	5,500		5,500
Taylor, Ronald & Martha	,,,,,,		,,,,,,,
Lot T-351, TO Johnson City (3)		5,740	5,740
Lot 9-808, Johnson City Park 4 a.	28,619	185	28,804
Testa, Pasquale L. & Gertrude C.	4.000		4.000
Lot 5-130, LO WS Deering Lake	4,000 5,000	6,700	4,000
Lot 5-680, LB WS Deering Lake Thieme, Carl W. & Channing R.	5,000	0,700	11,700
Lot 5,460, LB WS Res. & 3 islands	11,225	7,775	19,000
Thody, Charles & Beatrice			
Lot 12-681, LB Off WS Longwoods Rd., 1 a.	2,250	5,335	7,585

	LAND	BLDS.	TOTAL
Thompson, Claude W. Jr. & Muriel			
Lot 5-683, LB ES Reservoir	9,750	10,800	20,550
Thompson, William R. & Patricia	0.400		0.400
Lot 4/1-842, LO off Rte. 149 19.1 a.	9,100		9,100
Lot 4-876, LO WS Rte. 149 15 a.	18,996		18,996
Tiedemann, Charles Jr. & Margaret	0.000	0.150	1 = 4 = 0
Lot 5-110, LB WS Deering Reservoir, 1.02		6,150	15,450
Titcomb, David R.	(35,930)		4.070
Lot 4-850, LO off Rte. 149 79.7 a.	4,860		4,860
Titcomb, Esther A.	4 250	16 770	21 120
Lot 4-537, LB NS Rte. 149, 1.6 a.	7,330	16,770	21,120
Tobey Construction Co. Inc. Lot 5-685, LB ES Reservoir	5 200	6,050	11,350
Lot 5-686, LO ES Deering Reservoir, 8 a.	6,850	0,000	6,850
Tong, Curtis & Wavelene K.	0,000		0,000
Lot 4-848, LB E. Deering Rd., 49 a.	22,500	13,700	36,200
Lot 8-689, LO WS Rte. 149 11 a.	4,790	10,100	4,790
Lot 8-690, LO ES Rtc. 149 20 a.	10,470		10,470
Lot 4-691, LO NR. Weare line, 2.5 a.	3,600		3,600
Traulsen & Co. Inc.	0,000		0,000
Lot 1-696, LB Pleasant Pond Rd. 1.5 a.	3.210	9,320	12,530
Traulsen, Harry & Regine	(58,255)	,,,,,	12,550
Lot 2/1-692, LB WS Pleasant Pond Rd. 303		32,375	48,290
2/1-693, LO WS Pleasant	(12,600)	,- / -	,-,-
Pond Rd., 57 a.	6,040		6,040
Lot 1-694, LO ES Pleasant	(51,810)		-,-
Pond Rd., 305 a.	10,675		10,675
Lot 1-695, LO ES Pleasant	(8,060)		•
Pond Rd., 30 a.	1,050		1,050
Lot 1-697, LB WS Pleasant Pond Rd.	3,100	9,320	
Lot 2-225, LO SS Homestead Rd., 50 a.	(6,500)		
	1,750		1,750
Traulsen, Rose Heidi			
Lot 1-182, LB Pleasant Pond Rd.	2,460	9,320	11,780
Trowbridge, Danny E. & S. Linda			
Lot 3-699, LO Codman Hill Rd. 18 a.	6,600		6,600
Tucker, Charles H. & Marjorie			
Lot 5-702, LB WS Deering Lake	7,300	4,600	11,900
Tucker, Harvey B. & Joyce			
Lot 5-703, LB ES Reservoir	4,700	6 ,000	10,700
Underwood, Robert C. & Genevieve	4.000	= 000	0.000
Lot 5-706, LB ES Reservoir	4,000	5,800	9,800
Vaclavik, Charles A. & Mary A.	2.700		2 700
Lot 3-707, LO 2nd N.H. Tnpke. 6.5 a.	3,700		3,700
Vaillancourt, William J.			
Lot 4-837, LO Rte. 149 & Old	7 015		7 01 5
Francestown Rd. 6.2 a.	7,815		7,815
Van der Schoot, Theodorus & Ada	7.450	14,780	22,230
Lot 11-709, LB SS Clement Hill 5 a. Vento, Anthony W. & Katherine A.	7,430	17,/00	22,230
vento, Androny w. & Kadlerine A.			

	Land	Blds.	TOTAL
Lot 11-597, LB SS Clement Hill Rd.	3,050		
Verrill, Eric	10.020		10.020
Lot 2/3-137, LO WS Sky Farm Rd. 54 a. Viriyanon, Pakasit & Brenda	10,830		10,830
Lot T-908, TO Longwoods Park		6,375	6,375
Viti, Raymond & Linda		0,0.0	0,070
Lot 12-389, LO Manselville Rd. 34 a.	18,800		18,800
Vogel, Helen M.			
Lot 5-459, LB WS Deering Lake	2,950	7,400	10,350
Vogelien, Leo & Hazel	7 400	0.130	14.520
Lot 7-712, LB Clement Hill Rd. 9.3 a.	5,400	9,130	
Lot 10/7-713, LO Clement Hill Rd. 48.9 a. Walmsley, Arthur	15,400		15,400
Lot 5-714, LB WS Old Cty. Rd. 6 a.	8,640	16,000	24,640
Lot 5-715, LO WS Old Cty. Rd. 20 a.	14,130	10,000	14,130
Warnesky, Dennis & Stephanie	•		·
Lot 927, LO SS Tubbs Ĥill Rd. 5 a.	4,800		4,800
Wassman, Donald & Katherine			
Lot 8-717, LO Dickey Hill Rd.	1,500		1,500
Waters, Stephen G. & Jane	(26,795)	22.550	21 410
Lot 11-718, LB NS Clement Hill Rd. 79 a.	8,860	22,550	31,410
Wawrzynski, Jack & Ellen Lot 4-545, LB NS Rte. 149 5 a.	13,770	19,450	33,220
Weber, W. Allen & Marilyn	13,770	19,730	33,220
Lot 11-719, LB ES Rte. 149 3 a.	6,950	39,430	46,380
Webster, Lloyd & Annie	-,		,
Lot T-904, TO Johnson City Weeden, Walter W.		6,800	6,800
Weeden, Walter W.	(24,650)		
Lot 5-077, LB WS Rte. 149 & ES			
Reservoir Rd. 24.6 a.	15,708	29,630	45,338
Weinberg, Kenneth Yale	0.200	20.700	20.000
Lot 4-159, LB ES Cross Rd., 10 a.	9,300	20,700	30,000
Wells, Harold Lot 11-720, LT WS Rte. 149	2,440	6,600	9,040
Wharem, James E. & Irene	2,110	0,000	7,010
Lot 12-721, LO WS River Rd.	1,500		1,500
Wheeler, Frederick W. & Gloria M.	,		
Lot 4-331, LB Driscoll Rd. 5 a.	4,250	9,000	13,250
Wheeler, Ruby			
Lot 8/5-722, LB WS Old Cty. Rd. 135 a.	20,325	700	21,025
White, E. Laurence III	£ 110		5 110
Lot 7/4-551, LO off Gove Rd. 18 a. White, John & Marilyn	5,110		5,110
Lot 7-723, LO E. Deering Rd., 5 a.	3,000		3,000
White, Reginald S. & Barbara J.	0,000		0,000
Lot 5-724, LB Driftwood Isle	3,550	3,840	7,390
Whitney, Gary D. & Debra Bean	,		
Lot T-592, TO Longwoods Park		2,000	2,000
Whitney, Howard E. & Marguerite			
Lot 4-725, LB WS Rte. 149	4,650	10,800	15,450

	LAND	BLDS.	TOTAL
Wilder, Shepard J. & Pauline D. Lot 5-729, LB WS Reservoir	5,700	4,075	9,775
Williams, Howard F. & Marion C. Lot 8-735, LB ES Rte. 149, 4.5 a. Wilson, Jeannette	6,250	4,080	10,330
Lot 8-736, LO Dickey Hill Rd. Wilson, James C. Jr. & Marion L.	1,500		1,500
Lot 4-737, LO WS E. Deering Rd. 7 a. Lot 4-738, LB ES E. Deering Rd., 25 a. Wilson, Randall & Nina	10,490 16,650	2,800	10,490 19,4 50
Lot T-890, TO Longwoods Park Wilson, Robie & Therese		4,000	4,00 0
Lot 5-740, LO WS Reservoir Lot 5-741, LB WS Reservoir	7,000 7,700	7,025	7,000 14,725
Wilson, Rodman & Evangeline Lot 5-742, LB WS Reservoir	7,820	6,200	14,020
Wilson, Wayne L. & Rose M. Lot 6-743, LB NS Benn. Rd. 24 a. Lot 6-662, LO WS 2nd N.H. Tnpke. 7.6 a. Lot 6-656, LO WS 2nd N.H. Tnpke.	13,310 5,300 1,680	7,650	20,960 5,300 1,680
Winters, Robert Jr. & Linda Lot 8-818, LB Dickey Hill Rd. 5 a. Wing Danie & Flor	3,250	17,320	20,570
Wise, Dennis & Elsa Lot 3-193, LO WS 2nd N.H. Tnpke. 4.5 a. Wisnouskas, Eugene & Barbara A.	3,500		3,500
Lot 3-871, LO 2nd N.H. Tnpke. 8.06 a. Wolf, George F.	4,200 (38,750)		4,200
Lot 7-744, LB WS E. Deering Rd., 62 a. Lot 7-745, LO ES E. Deering Rd., 13 a.	7,497 (19,600) 1,490	44,300	51,797 1,490
Wood, Bradley	1,450		1,450
Lot 5-293, LB Driftwood Isle Wood, Daniel & Barbara	2,600	100	·
Lot 4-841, LO Off Rte. 149, 27.6 a. Wood, Fred I. & Evelyn L.	12,500		12,500
Lot 5-746, LB ES Reservoir Wood, Hazel & Murray	3,300	4,600	7,900
Lot 5-294, LB WS Deering Lake Wood, Robert W.	6,750	7,250	14,000
Lot 5-748, LB WS Reservoir Rd. 3 a. Wood, Wallace P. & Dorothy	4,590	200	4,790
Lot 8-749, LB WS Rte. 149, 28 a. Lot 5-556, LB ES Reservoir Woods, John A. & Georgia	14,150 4,500	6,850 3,840	21,000 8,340
Lot 11-349, LB NS Clement Hill Rd. 4 a. Wright, Harold & Ethel	6,600	11,100	17,700
Lot 5-751, LB Driftwood Isle Yeaple, Beverly	5,500	4,150	9,650
Lot 7-752, LO WS E. Deering Rd., 3 a.	5,950		5,950

V1- E C 0 D1	LIAND	DLDS.	TOTAL
Yeaple, Edna S. & Beverly	(24,250)		
Lot 7-753, LB ES E. Deering Rd., 87 a.	20,350	16 900	37,250
	20,000	10,000	01,200
Yeaple, Whitney S. & Kathleen C.			
Lot 5-754, LO ES Deering Lake, 2 a.	4,700		4,700
Lot 4-775, LB WS E. Deering Rd.	6,817	31,870	38,687
Lot 1775, DD WO E. Decing Rd.			50,007
Lot 5-756, LO WS Reservoir Rd., 20.5 a.	(12,200)		
	717		717
Young, Oscar D.			
	14 450	3.200	17 (50
Lot 3-757, LB ES 2nd N.H. Tnpke. 41 a.	14,450	3,200	17,650
Young, Robert T.	(8,400)		
Lot 11-435, LO NS Clement Hill Rd. 69 a.	2,415		2,415
			2,713
Lot 11-758, LB NS Clement Hill Rd. 32 a.	(16,945)		
	10,200	11,380	21,580
Lot 11-759, LO Clement Hill Rd. 2 a.	(4,630)		,
Lot 11-759, LO Cicilicit 11iii Ru. 2 a.			=0
	70		70
Young, Ruth Crary	(3,000)	`	
			560
Lot 10-264, LO NR North Rd. 16 a.	560		200
Lot 7/10/1/8-760, LB ES Clement	(100,550)		
Rd., 220.5 a.	10,947	33,400	44,347
			. 1,5
Lot 7/11/8-761, LB WS Old Clement	(86,825)		
Rd., 288.5 a.	13,127	2,550	15,677
Zantroski, Frederick & Beatrice			
	2 760	2.000	E 750
Lot 2-762, LB ES Old Cty. Rd.	2,760	2,990	5,750
Zielinski, Bronislaus & Annie			
Lot 5-763, LB WS Deering Lake	8,200	5,250	13,450
	0,200	0,200	10,100
Zielinski, Francis & Helene			
Lot 5-581, LB Driftwood Isle	3,800	5,750	9,550
,			,
	Í		.,
,	,		
			,,,,,,,,,,,,,,,,,,,,,,,,,,,,,,,,,,,,,,,
TAX EXEMPT PROPE			,,,,,,,,,,,,,,,,,,,,,,,,,,,,,,,,,,,,,,,
TAX EXEMPT PROPE			,,,,,,
TAX EXEMPT PROPE Christian Herald Children's Home			
TAX EXEMPT PROPE Christian Herald Children's Home		37,100	
TAX EXEMPT PROPE Christian Herald Children's Home Lot 8-128, Chapel		37,100	
TAX EXEMPT PROPE Christian Herald Children's Home Lot 8-128, Chapel Deering Community Church	RTY		37,100
TAX EXEMPT PROPE Christian Herald Children's Home Lot 8-128, Chapel Deering Community Church Lot 5-178			37,100
TAX EXEMPT PROPE Christian Herald Children's Home Lot 8-128, Chapel Deering Community Church Lot 5-178	RTY		37,100
TAX EXEMPT PROPE Christian Herald Children's Home Lot 8-128, Chapel Deering Community Church Lot 5-178 Deering Conference Center	R TY 6,410	66,000	37,100 72,410
TAX EXEMPT PROPE Christian Herald Children's Home Lot 8-128, Chapel Deering Community Church Lot 5-178 Deering Conference Center Lot 5-771, WS Reservoir 18 a.	RTY 6,410 86,700	66,000	37,100 72,410 88,100
TAX EXEMPT PROPE Christian Herald Children's Home Lot 8-128, Chapel Deering Community Church Lot 5-178 Deering Conference Center Lot 5-771, WS Reservoir 18 a. Lot 4-772, SS Rte. 149 15 a.	6,410 86,700 13,320	66,000 1,400 52,325	37,100 72,410 88,100 65,645
TAX EXEMPT PROPE Christian Herald Children's Home Lot 8-128, Chapel Deering Community Church Lot 5-178 Deering Conference Center Lot 5-771, WS Reservoir 18 a. Lot 4-772, SS Rte. 149 15 a.	6,410 86,700 13,320	66,000 1,400 52,325	37,100 72,410 88,100 65,645
TAX EXEMPT PROPE Christian Herald Children's Home Lot 8-128, Chapel Deering Community Church Lot 5-178 Deering Conference Center Lot 5-771, WS Reservoir 18 a. Lot 4-772, SS Rte. 149 15 a. Lot 4-778, NS Rte. 149 68 a.	6,410 86,700 13,320	66,000	37,100 72,410 88,100 65,645
TAX EXEMPT PROPE Christian Herald Children's Home Lot 8-128, Chapel Deering Community Church Lot 5-178 Deering Conference Center Lot 5-771, WS Reservoir 18 a. Lot 4-772, SS Rte. 149 15 a. Lot 4-778, NS Rte. 149 68 a. Deering, Town of	6,410 86,700 13,320	66,000 1,400 52,325	37,100 72,410 88,100 65,645
TAX EXEMPT PROPE Christian Herald Children's Home Lot 8-128, Chapel Deering Community Church Lot 5-178 Deering Conference Center Lot 5-771, WS Reservoir 18 a. Lot 4-772, SS Rte. 149 15 a. Lot 4-778, NS Rte. 149 68 a. Deering, Town of	6,410 86,700 13,320 50,980	66,000 1,400 52,325	37,100 72,410 88,100 65,645 164,780
TAX EXEMPT PROPE Christian Herald Children's Home Lot 8-128, Chapel Deering Community Church Lot 5-178 Deering Conference Center Lot 5-771, WS Reservoir 18 a. Lot 4-772, SS Rte. 149 15 a. Lot 4-778, NS Rte. 149 68 a. Deering, Town of Lot 10-864, Dudley Pond Rd.	6,410 86,700 13,320 50,980 1,500	66,000 1,400 52,325	37,100 72,410 88,100 65,645 164,780
TAX EXEMPT PROPE Christian Herald Children's Home Lot 8-128, Chapel Deering Community Church Lot 5-178 Deering Conference Center Lot 5-771, WS Reservoir 18 a. Lot 4-772, SS Rte. 149 15 a. Lot 4-778, NS Rte. 149 68 a. Deering, Town of Lot 10-864, Dudley Pond Rd. Lot 12/11-637, Manselville Rd. 13 a.	6,410 86,700 13,320 50,980 1,500 3,100	66,000 1,400 52,325	37,100 72,410 88,100 65,645 164,780 1,500 3,100
TAX EXEMPT PROPE Christian Herald Children's Home Lot 8-128, Chapel Deering Community Church Lot 5-178 Deering Conference Center Lot 5-771, WS Reservoir 18 a. Lot 4-772, SS Rte. 149 15 a. Lot 4-778, NS Rte. 149 68 a. Deering, Town of Lot 10-864, Dudley Pond Rd. Lot 12/11-637, Manselville Rd. 13 a. Lot 5-792, off ES Gregg Hill Rd.	6,410 86,700 13,320 50,980 1,500 3,100 3,500	66,000 1,400 52,325 113,800	37,100 72,410 88,100 65,645 164,780 1,500 3,100 3,500
TAX EXEMPT PROPE Christian Herald Children's Home Lot 8-128, Chapel Deering Community Church Lot 5-178 Deering Conference Center Lot 5-771, WS Reservoir 18 a. Lot 4-772, SS Rte. 149 15 a. Lot 4-778, NS Rte. 149 68 a. Deering, Town of Lot 10-864, Dudley Pond Rd. Lot 12/11-637, Manselville Rd. 13 a. Lot 5-792, off ES Gregg Hill Rd.	6,410 86,700 13,320 50,980 1,500 3,100 3,500	66,000 1,400 52,325 113,800	37,100 72,410 88,100 65,645 164,780 1,500 3,100 3,500
TAX EXEMPT PROPE Christian Herald Children's Home Lot 8-128, Chapel Deering Community Church Lot 5-178 Deering Conference Center Lot 5-771, WS Reservoir 18 a. Lot 4-772, SS Rte. 149 15 a. Lot 4-778, NS Rte. 149 68 a. Deering, Town of Lot 10-864, Dudley Pond Rd. Lot 12/11-637, Manselville Rd. 13 a. Lot 5-792, off ES Gregg Hill Rd. Lot 5-177, WS Rte. 149	6,410 86,700 13,320 50,980 1,500 3,100 3,500 12,330	66,000 1,400 52,325	37,100 72,410 88,100 65,645 164,780 1,500 3,100 3,500 55,170
TAX EXEMPT PROPE Christian Herald Children's Home Lot 8-128, Chapel Deering Community Church Lot 5-178 Deering Conference Center Lot 5-771, WS Reservoir 18 a. Lot 4-772, SS Rte. 149 15 a. Lot 4-778, NS Rte. 149 68 a. Deering, Town of Lot 10-864, Dudley Pond Rd. Lot 12/11-637, Manselville Rd. 13 a. Lot 5-792, off ES Gregg Hill Rd. Lot 5-177, WS Rte. 149 Lot 6-614, SS Bennington Rd.	6,410 86,700 13,320 50,980 1,500 3,100 3,500 12,330 1,500	66,000 1,400 52,325 113,800	37,100 72,410 88,100 65,645 164,780 1,500 3,100 3,500 55,170 1,500
TAX EXEMPT PROPE Christian Herald Children's Home Lot 8-128, Chapel Deering Community Church Lot 5-178 Deering Conference Center Lot 5-771, WS Reservoir 18 a. Lot 4-772, SS Rte. 149 15 a. Lot 4-778, NS Rte. 149 68 a. Deering, Town of Lot 10-864, Dudley Pond Rd. Lot 12/11-637, Manselville Rd. 13 a. Lot 5-792, off ES Gregg Hill Rd. Lot 5-177, WS Rte. 149 Lot 6-614, SS Bennington Rd. Lot 7-733, E. Deering	6,410 86,700 13,320 50,980 1,500 3,100 3,500 12,330	66,000 1,400 52,325 113,800 42,840	37,100 72,410 88,100 65,645 164,780 1,500 3,100 3,500 55,170 1,500 2,175
TAX EXEMPT PROPE Christian Herald Children's Home Lot 8-128, Chapel Deering Community Church Lot 5-178 Deering Conference Center Lot 5-771, WS Reservoir 18 a. Lot 4-772, SS Rte. 149 15 a. Lot 4-778, NS Rte. 149 68 a. Deering, Town of Lot 10-864, Dudley Pond Rd. Lot 12/11-637, Manselville Rd. 13 a. Lot 5-792, off ES Gregg Hill Rd. Lot 5-177, WS Rte. 149 Lot 6-614, SS Bennington Rd. Lot 7-733, E. Deering	6,410 86,700 13,320 50,980 1,500 3,100 3,500 12,330 1,500 2,175	66,000 1,400 52,325 113,800 42,840	37,100 72,410 88,100 65,645 164,780 1,500 3,100 3,500 55,170 1,500 2,175
TAX EXEMPT PROPE Christian Herald Children's Home Lot 8-128, Chapel Deering Community Church Lot 5-178 Deering Conference Center Lot 5-771, WS Reservoir 18 a. Lot 4-772, SS Rte. 149 15 a. Lot 4-778, NS Rte. 149 68 a. Deering, Town of Lot 10-864, Dudley Pond Rd. Lot 12/11-637, Manselville Rd. 13 a. Lot 5-792, off ES Gregg Hill Rd. Lot 5-177, WS Rte. 149 Lot 6-614, SS Bennington Rd.	6,410 86,700 13,320 50,980 1,500 3,100 3,500 12,330 1,500	66,000 1,400 52,325 113,800 42,840	37,100 72,410 88,100 65,645 164,780 1,500 3,100 3,500 55,170 1,500 2,175

LAND

BLDS. TOTAL

77,850 94,325 172,175

Lot 11/12-593, Gregg Lot 10 a. Nathaniel Hawthorne College

Lot 6-764, WS 2nd N.H. Tnpke.



