FIFTY-FIFTH ANNUAL REPORT

OF THE

CITY OF KEENE

CONTAINING

INAUGURAL CEREMONIES
ILLUSTRATED DEVELOPMENT

OF

BUSINESS SECTION

ORDINANCES AND JOINT RESOLUTIONS

PASSED BY THE CITY COUNCILS

WITH

REPORTS OF THE SEVERAL DEPARTMENTS

For 1928



KEENE, N. H.
SENTINEL PRINTING COMPANY
1928



Augustus B. Palmer, Kate L. Tilden, Philip H. Faulkner, Elizabeth S. Pressler.

Inspector of Buildings-Ralph H. Clark.

Health Officer-Fred C. Nims.

Board of Examiners—John H. Fitzgerald Ralph H. Clark, Dr. Arthur A Pratte.

Assessors-Ralph E. Proctor, John H. Smith,

George H. Lesure.

Tax Collector-Bertram A. Powers.

Trustees of Trust Funds—Walter R. Porter, 1931, Jerome E. Wright, 1930, Harold I. Chandler, 1929.

Police Officers—William H. Philbrick, Chief, Carl Swanstrom, Harry F. Buckminster, William J. Wheelock, Walter A. Perry, William C. Guillow, William Constock, Clarence E. Guillow, William Cotter, Walter M. Barnard, Charles S. Wright, George C. Erwin, James M. Erwin, Charles W. Scripture, William J. Callahan, Verne C. Swan, Everett N. Colby, Harry B. Muchmore, Burtis L. Parkman, Harry N. Aldrich, George W. Flint, Arthur P. Dugan, William F. Barrett, Cornelius H. Donovan, John P. Flanagan, Fred A. Ellis, John H. Pender, George W. Jenkins, Edward C. Furman, Joseph Myers, Guy F. Lombard, Henry L. Barrett, Ormand D. Stone, Humphrey O'Leary, Daniel M. Spaulding, John H. Fitzgerald, Michael F. Griffiin.

Railroad Police—Harry B. Muchmore, Wil-

liam P. Hayes, Leonard E. Hassett.

Surveyors of Wood—Adolphus M. Ross, Herbert Warner, Milan H. Johnson, William J. Callahan, Henry L. Barrett, Ira White, Frank W. Smith, Fred S. Barker, Elbridge H. Ingalls, Charles H. Mason, Lewis T. Travis, James F. Cady, Charles W. Boyd, Leston M. Barrett, George A. Ward, James P. Morse, Fred A. Rogers, Frank D. Constine, Daniel M. Spaulding Angus E. Currie, George W. Goodridge, Carl Ek. Max Thomas, Harold A. Peart, Nathan A. Moultrop, Edward J. P. Olmstead, Fred S. Rogers, Mark A. Mills, Alfred Kendall, Silas M. Spring, Edwin J. Chase, George E. Newman, Jr., Carl M. Lagerberg, Jr., Ralph W. Lane, John P. Sweeney, Antonie J. LaBounty, Burpee L. Hudson, Robert B. Chase, James Mugford.

Surveyors of Lumber—Adolphus M. Ross, Herbert Warner, Milan H. Johnson, William J. Callahan, Henry L. Barrett, Ira White, Frank W. Smith, Fred S. Barker, Elbridge H. Ingalls, Charles H. Mason, Lewis T. Travis, James F. Cady, Charles W. Boyd, Leston M. Barrett, George A. Ward, James P. Morse, Fred A. Rogers, Frank D. Constine, Daniel M. Spaulding, Angus E. Currie, George W. Goodridge, Carl Ek, Max Thomas, Harold A. Peart, Nathan A. Moultrop, Edward J. P. Olmstead, Fred S. Rogers, Mark A. Mills, Alfred Kendall, Silas M. Spring, Edwin J. Chase, George E. Newman, Jr., Carl M. Lagerberg, Jr., Ralph W. Lane, John P. Sweeney, Antonie J. LaBounty, Burpee L. Hudson, Robert B. Chase, James Mugford.

Weighers—Herbert A. Woodward, Everett N. Colby, Edward H. Newell, Wells R. Sargent, David H. Marcou, Eugene Desrussieau, Joseph Myers, George W. Rix, Lawrence A. Curran, Michael H. O'Neil.

Fence Viewers—Harry B. O'Neil, Ralph H.

Slark. Gaugers—Edward H. Newell, Elmer Watkins.

MUNICIPAL TELEPHONES Keene, City of, City Clerk, 3 Washing-

1	20	1672	1671	23	355-W	206	1509		415			225			1523-M	101-W	099	356-M	977
)			rt		West	ngton	shington	3 Wash-		Sabbidge,		Res. P. F. Babbidge, 7 Court	81 Baker	233 Rox	I	Res. Eugene B. Riley, 100 Blake 1101-W	83 Elm	Res. F. H. Whitcomb, 171 West 356-M	
			Clerk of Municipal Court	Fire Station, Vernon	Keene Public Library, 9 West.	Police Station, 11 Washington	Supt. Streets, Office, Washington	Tax Collector, Office, 13 Wash-		Water Works, P. F. Babbidge,	Sq	bidge, 7	Wallace,	Wright,		Riley, 10	hilbrick,	itcomb, 1	Board of Health
		ors	of Munio	tation, V	Public L	Station,	Streets, C	Collector,	ington	Works,	ot., Cen.	P. F. Bab	Arthur A.	Charles S.	У	ugene B.	Vm. H. P	F. H. Whi	of Healtl
	ton	Assessors	Clerk	Fire S	Keene	Police	Supt.	Tax C	ing	Water	Sur	Res. F	Res. A	Res. C	bury	Res. E	Res. V	Res. F	Board

CITY

GOVERNMENT

KEENE, N. H.

1929

Res. T. J. Locke1286-M

Incinerator

Res. Fred C. Nims, 391 Court....

CITY GOVERNMENT

KEENE, N. H., 1929

MAYOR,

City Clerk, FRANK H. WHITCOMB

Elmer B. Chamberlain, Assistant

FORREST L. CAREY

BOARD OF ALDERMEN PAUL H. JOY.

WARD 3. COWLING HILTON. PAUL D. MINNICK

WARD 4. JOHN H. KENNEDY EARL B. SPAULDING

WARD 5.

BOARD OF COMMON COUNCILMEN

WARD 1. George F. Knowlton, Emile Grube Howard W. Kirk.

Walter L. Moore, Robert H. Barnard, President, Nathan C. Sibley.

Frederick D. Mitchell, Roy E. Pratt William F. Barrett, Leston M. Bar-Robert D. Nims. ret, Earl W. Little.

WARD 5.

Thomas F. Guinane, Laurent L Gregoire, Harry L. Wellman.

Clerk—Harry E. Gale

Persons furnishing materials or services for the city may call for claims, which have been

on Saturday afternoon and evening, at the City properly approved, and allowed by the Auditor,

Clerk's office, No. 3, City Hall

Finance—Mayor Carey, Alderman Minnick JOINT STANDING COMMITTEES

Councilmen, W. F. Barrett and Pratt.

Mitchell and Guinane. Lands and Buildings-Alderman Kennedy Schools-Alderman Minnick, Councilmen

Councilmen Moore and Mitchell. Bridges and Streets-Alderman Spaulding

Councilmen Grube and L. M. Barrett.

Burial Grounds-Alderman Spaulding, Coun

cilmen Sibley and Wellman. Knowlton and Little. Fire Department-Alderman Joy, Councilmen

men W. F. Barrett and Moore. Street Lights-Alderman Kennedy, Council Water Works, Sewers, and Drains-Alderman

and Gregoire. Hilton, Councilmen Kirk and Sibley. Public Parks-Alderman Kennedy, Council Printing-Alderman Joy, Councilmen Nims

men Grube and L. M. Barrett. Engrossed Bills-Alderman Hilton, Council

men Knowlton and Guinane. Police-Alderman Minnick, Councilmen

men Nims and Wellman. Kirk and Nims. Public Library-Alderman Hilton, Council-

Board of Aldermen

STANDING COMMITTEES

Minnick and Kennedy. Licenses-Aldermen Hilton, Spaulding and Second Reading-Aldermen Joy,

Prentiss and Alderman Spaulding. Ladies Park-Mayor Carey, Mrs. Mary A. A Licensing Board-Mayor Carey, President

Barnard and Alderman Kennedy.

City Hall-Mayor Carey, President Barnard Common Council

and City Messenger Wright. W. F. Barrett and Gregoire. Election and . Bills on Second Reading-Councilmen Sibley Returns-Councilmen

M. Barrett and Pratt.

CITY OFFICERS

City Auditor-Walter M. Hubbard

City Solicitor-Roy M. Pickard.

Simpson, Dr. Arthur A. Pratte. Board of Health-Paul F. Babbidge, John H City Treasurer—Harold I. Chandler

Hayward Sealer of Weights and Measures-Edwin D City Messenger—Charles S. Wright

Justice of Municipal Court of Keene-Charles

nis J. Foley, Fred W. Towne.

Assistant Engineers-John H. Simpson, Den-

Chief Engineer-Eugene B. Riley.

J. Williams. Police Commissioners—Wells R. Sargent, Chairman; Clarence A. Wright, Philip H. Faulk-Clerk of the Municipal Court of Keene-Don

ner, Clerk.

Perry, Carl Swanstrom, Harry F. Buckminster, Chief of Police-William H. Philbrick Constables-William H. Philbrick, Walter A

William J. Wheelock.

City Physician—Charles S. Walker.

White, 80 Page St. Superintendent of Highways-Arthur A. Superintendent of Cemeteries-Bessie Overseer of Poor-Fred C. Nims. Sexton-Robert White, 80 Page St.

Denison. Superintendent of Water Works, Sewers and Drains—Paul F. Babbidge; Assistant, John A

Park Commissioner-Robert T. Kingsbury.

Assistant Librarians-Maude H. Sherman

Librarian-Mary L. Saxton.

Trustees of Public Library—Robert T. Kingsbury, John J. Colony, Herbert K. Faulkner, Lena C. Bishop.

Mary A. A. Prentiss, Lucy J. Dickinson, Carrie K. Hersey, Fred E. Howe, Ruth P. Huntress,



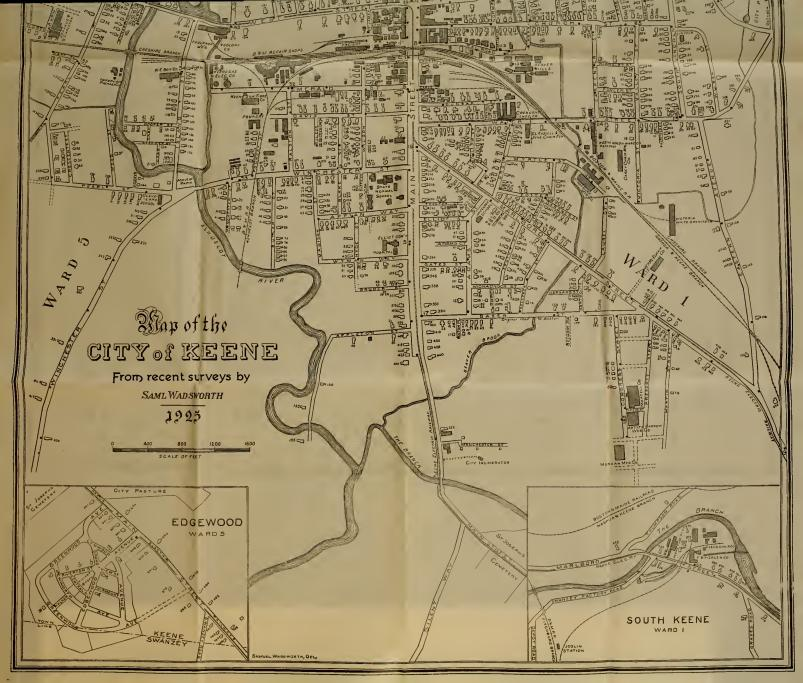


Cultury Reforms.

MAYOR 1928














FIFTY-FIFTH ANNUAL REPORT

OF THE

CITY OF KEENE

CONTAINING

INAUGURAL CEREMONIES
ILLUSTRATED DEVELOPMENT

OF

BUSINESS SECTION

ORDINANCES AND JOINT RESOLUTIONS

PASSED BY THE CITY COUNCILS


WITH

REPORTS OF THE SEVERAL DEPARTMENTS

For 1928



KERNE, N. H. SENTINEL PRINTING COMPANY 1928





ORGANIZATION OF CITY GOVERNMENT

Tuesday, January 3, 1928.

The members of the city government for the municipal year of 1928, having met for organization, agreeably to the provisions of the city charter, the convention was called to order by His Honor Mayor Jones at ten o'clock in the forenoon.

Hon. Roy M. Pickard made the announcement that, Arthur R. Jones having been notified of his election to the office of mayor for the current municipal term, was present for the purpose of taking the oath of office. The oath of office was administered by Hon. Roy M. Pickard, who introduced the Mayor to the aldermen and councilmen elect and to the citizens present.

After roll-call by the clerk, Mayor Jones administered the oath of office to the following named members of the board of aldermen and councilmen, to-wit:

BOARD OF ALDERMEN

Ward 1.—Forrest L. Carey.

Ward 2.—Arthur E. Gorges.

Ward 3.—John H. Fitzgerald.

Ward 4.—Earl B. Spaulding.

Ward 5.-Roger W. Goodnow.

BOARD OF COMMON COUNCIL

Ward 1.—Paul H. Joy.

Calixte J. Chabott.

Leon E. Beal.

Ward 2.—Paul D. Minnick.
Walter L. Moore.
Robert H. Barnard.

Ward 3.—William F. Barrett.
Orvis B. Fairbanks.
Cowling Hilton.

Ward 4.—Frederick D. Mitchell. Roy E. Pratt. Robert D. Nims.

Ward 5.—Joseph A. Barcomb.
Paul L. Minor.
James W. Cuthbert.

Prayer was offered by the Rev. William S. Gooch.

Prayer offered by the Rev. William S. Gooch at the inauguration of the City Government, 1928.

Our Father, at the beginning of a New Year, we come to Thee with thankful hearts, for all of thy manifold blessings. We thank thee for this land which we love. May we be ever mindful of the high ideals and lofty standards which have made this nation what it is. Remind us of our responsibility for the inculcation of these same noble purposes in all of the life and thought of our day.

May the ones, who at this time, take up their duties in the administration of the affairs of our city, remember that they serve Thee, through the service which they render to their fellow men. Grant that all of those in places of authority may look to Thee for wisdom and guidance.

Not alone for these do we ask thy blessing, but for every person in our city. Help every one of us to feel that we have a part in the effort to realize in our midst those things for which our Lord Jesus came to earth. These things we ask in the name of our Saviour Jesus Christ. Amen.

After the prayer Mayor Jones delivered his inaugural address. Frank H. Whitcomb was elected city clerk and Charles S. Wright city messenger, and the councils then adjourned until 7.30 o'clock.

At 7.30 o'clock in the evening the common council organized by the choice of Paul D. Minnick as president and Harry E. Gale clerk.

THE MAYOR'S ADDRESS

Members of the City Councils and Fellow Citizens:

It is gratifying to report for the third consecutive year that the city is in an excellent financial condition and has enjoyed a good, healthy growth.

One of your first and most important duties will call for passage of the budget for the year. The estimated budget will be found on Page 307 of the City Report, which I recommend that you study, so that you may have a clear understanding of it. You will note that several items have been reduced from last year's budget. This does not mean that we are going to curtail work on these items, but that we have unexpended balances from last year.

BONDED INDEBTEDNESS

The Union School District Bonds,	191,000.00
Water Works Bonds,	119,500.00
Bonded City Debt.	
Highway Bonds, 1922,	15,000.00
Cheshire County Jail Property, 1925,	12,000.00
Fire Station, 1926,	22,500.00
	260,000,00

360,000.00

The City Councils are not responsible for the Union School District Bonds. The councils are responsible for the Water Works Bonds, Highway Bonds, Cheshire County Jail Property Bonds and Fire Station Bonds.

With the ever increasing demand for all kinds of modern improvements and such excellent credit as the city enjoys, it will command all your thought and care to keep from running your city into debt. You will have to exercise due precaution

to distinguish between a public demand and a small group demand with a lot of enthusiasm and demonstration, urging that there is a general demand for this or that.

The city that is going to make the better growth in the future, will be the one with a small bonded debt, a fair valuation and low tax rate, and not one with a big bonded debt and palatial public buildings.

A rounded-out, balanced city that is attractive in every way, with good, well-kept highways and good water and sewer systems and a good school system, will be the more attractive to industry.

I urge that with due care we should be able to reduce taxes this year and at the same time make progress in the way of better highways, sidewalks, sewer and drainage.

I want to call your attention to the important and extensive work that the City Clerk, Mr. Whitcomb, is doing. He has rendered the city a most valuable service during the thirty years he has acted as City Clerk. He has seen the city grow from a \$6,283,854.00 corporation in 1898 to an \$18,988,300.00 corporation of today. His work has multiplied several times during his time of service. The editing of the City Report alone is a big task and requires a good deal of thought and knowledge. You will note that the report of 1927 or this 30th report which Mr. Whitcomb has edited unassisted, contains 548 pages. Mr. Whitcomb has served the city thirty years without any assistance and has done this without a vacation. He has been present at every meeting of the councils during this time.

The time has arrived when the city should provide him with an assistant so that he may not have to work beyond regular hours, and someone should be trained to carry on his work in case of sickness.

I therefore recommend that you create the office of an assistant city clerk to be filled by a young man with clerical training and methodical habits.

HIGHWAY DEPARTMENT

It is my desire that this department be put on a balanced program, whereby we build a certain amount of cement highway and cement sidewalks each year and at the same time improve the roads in the other sections, resurface old walks and build new walks on streets where there are none at present.

During the past year, we completed work on the Concord Road in connection with the state.

We rebuilt, regraded and oiled the following streets: Carpenter, Kingsbury, Upper Elm, Kelleher, Pine and Eastern Avenue.

1.2 miles of cement sidewalks were built, two miles of new sidewalks were constructed on streets that had none, and seventy-six carloads of trap rock were used in resurfacing ten miles of sidewalks. A total of \$5,838.00 was spent on sidewalks last year, in addition to \$8,634.34, the cost of cement walks. This is the largest sum ever spent in any one year on this work. We should do as much more this year as there is nothing which improves the appearance of the city so much as good sidewalks and the people as a whole enjoy them more than any other highway improvement.

I recommend on permanent highway work this year that we use one-half of our appropriation on the Chesterfield Road in connection with the state, the city to pay one-half and the state to pay one-half the cost. One-half of our permanent highway appropriation to be used on cement constructed highway within the city and that all this work shall be done under the direction of the Superintendent of Highways, with local labor, as from past experience we get better work done at a lower cost than when outside contractors do the work.

During the past two years the Concord Road was built in connection with the state, each paying one-half the cost. This work was done under the direction of Superintendent Wallace, at a saving of 20% of the price the state estimated and would have been willing to have contracted for.

FIRE DEPARTMENT

We should be proud of our Fire Department with the record they made during the past year, responding to 253 alarms, with a total fire loss of only \$15,682.74, which is a record the members of this department can be justly proud of. They are to be congratulated for the excellent manner in which they handled the fires the past year.

The equipment is modern and is kept in excellent condition. The only additional equipment I would recommend at this time is the purchase of a Foam Generator, to be used in case of oil or gasolene fires. With the large quantities of oil and gasolene stored in the city, we should be ready to fight such a fire.

POLICE DEPARTMENT

The work of this department is increasing from year to year and the department should have the whole-hearted cooperation and support of every citizen.

With the ever-increasing traffic problem, I recommend that our police authorities confer with the other police and town authorities in the state and see whether it is not possible to get a uniform traffic regulation throughout the state. With each town or city putting in different traffic regulations, it is a problem that is very annoying to the travelng public. In the past it was all right to have our local traffic regulations, but with the general use of the automobile, we should make our traffic regulations through the state as uniform as possible.

WATER-SEWER-DRAIN DEPARTMENT

This department is in excellent condition and will not require any unusual out-lay of money this year. During the past two years we have extended water and sewer mains to most of the sections of the city that were neglected in the past, so that today almost every part of the city is povided with both water and sewer services. I would recommend that we extend

both services to the new developments as soon as we are assured that they are needed.

About three miles of pipe of the 12 in. water main from the Stone Dam to Eastern Avenue, was cleaned last year, with a result that its carrying capacity was increased by 700,000 to 800,000 gallons per 24 hours.

We should clean some part of the water mains each year, in order to have water in volume in case of a big fire.

At the present time the city uses 1,800,000 gallons of water a day. If it were necessary, the present water mains would supply 3,000,000 gallons a day or enough water to supply a city double our present population.

AIRPORT

While the city cannot legally spend money for an aviation field, we should give thought to this mode of travel, as it will be but a few years before the aeroplane will be in common use, when it will be as essential to provide a landing field for aeroplanes as it is to provide good roads for automobiles today.

PARKS

We should give more thought to our public parks, particularly Fuller Park, which should be developed into one of Keene's beauty spots.

The beautifying of our city should have the approval and even the interest of every citizen. If we have this, we can make Keene a much more attractive city than it is. The citizens as a whole can help by removing all signs from their property and see that none are allowed on trees and poles on their property next to the traveled way. Those in the highways the city can and should remove, as there is nothing that detracts more from the appearance of a city than unsightly advertisement signs along the highways.

During the past year the city planted about 150 young elm trees in streets that had recently been developed, and we should continue this policy.

I would ask the people in the sections where trees are planted to take an interest and protect these young trees, as there is nothing that adds more to our beautiful city than trees.

HEALTH DEPARTMENT

It should be gratifying to the people that since the filter system was installed by the water department and the sewer system extended to all the thickly settled sections of the city, the health of the entire population of the city has improved, as shown by the health officers' report.

Total deaths rate per 1000 for 1925,	15.5
Total deaths rate per 1000 for 1926,	14.6
Total deaths rate per 1000 for 1927.	14.5

With the collection of garbage by the city, as provided Aug. 8, 1926 by the City Councils, it should make Keene one of the healthiest cities in the state.

The City has endeavored by ordinances against fishing to protect its water supply from pollution. This effort has not proven wholly effective. If the present ordinance cannot be enforced, I recommend that an attempt, be made by petition to the Fish & Game Commission to close against fishing all sources of our water supply.

NEW CEMETERY

The Committee on Burial Ground report that it will be necessary for the city to buy additional land for burial purposes within two years.

REMODELING CITY HALL

There are two reasons why the City Hall should be remodled.

First, it is inadequate and inconveniently arranged for the city business which is now done in it.

In this connecton the Mayor can now have no privacy when consulting with department heads or committees and has to provide office quarters elsewhere with clerical equipment for the transaction of the city's business with which he is concerned.

There is no reason why the people of Keene should expect their Mayor to provide such quarters. During the past two years I have been more than pleased to do this, but I do not feel that the city should impose upon the chief executive by having him provide quarters in order to transact the city's business in a businesslike manner.

Second: There is a public demand for a comfort station. The City Councils have been petitioned by practically every organization in the city, demanding it. Realizing both needs and after due thought and consideration, they decided the past year that it would be best to provide both together.

With this in view, they have submitted for your approval, plans that show how the building may be conveniently remodeled for both purposes and the cost.

There are three things which the councils and the voters should have foremost in their minds when considering this matter, namely, whether you will build a new city building, whether you will remodel your present building, or whether you will do nothing at all.

Public opinion seems more or less divided at the present time. There are a few things in connection with the remodeling plan that I feel as chief executive I should bring to your attention. First: In the City Hall, the city has one of the most valuable building lots around the square. If I am correctly informed, it is the second largest area bordering on the square; being exceeded only by the Cheshire House lot. This makes it very valuable.

Some advocates of a new City Hall primarily have one of two things in view—to sell the city a piece of property for a new City Hall, or to buy this valuable piece of property at what would seem like a fair price, but which in reality would be very cheap. The city would be very unwise to sell this property at this time, as we all have faith in Keene and that it is going to grow. Now if Keene does grow, as we all hope and anticipate in the future this property will be worth a good many thousand dollars more to sell then, than now, and the city in a future sale would be repaid for the expense of the proposed remodeling.

There are other people who are sincere in their belief that Keene should have a new City Hall. They seem to overlook the fact that when Keene builds a new City Hall and goes into larger quarters as would be the situation, overhead expenses will be substantially increased and the question is, with all of the other demands for public improvements which the people are making and have the privilege of enjoying every day, whether it is wise to make a large bonded debt for a municipal building that will be more ornamental than useful.

Criticism of the plan for remodeling has become somewhat intense on the part of some of its opponents, and even the good faith of the members of the councils has been attacked.

The suggestion that the public is being deceived or kept in the dark does not call for denial, but it does call for attention in showing the animosity behind the criticism and leads to the inquiry what is behind it.

CONCLUSION

When you were elected to your respective offices, you were chosen to manage the city's business. In order that you may do your whole duty and that you may serve your city best, you should be open-minded on all questions. Do not act with a prejudiced mind, but study both sides of the question. If you don't do this, it will interfere with the orderly conduct of the city's business.

ARTHUR R. JONES, Mayor.

January 3, 1928.



CITY GOVERNMENT KEENE, N. H.

1928

MAYOR ARTHUR R. JONES

CITY CLERK FRANK H. WHITCOMB

BOARD OF ALDERMEN

Ward 1.—Forrest L. Carey. Ward 2.—Arthur E. Gorges. Ward 3.—John H. Fitzgerald. Ward 4.—Earl B. Spaulding. Wrad 5.—Roger W. Goodnow.

BOARD OF COMMON COUNCILMEN

Ward 1.—Paul H. Joy.
Calixte J. Chabott.
Leon E. Beal.

Ward 2.—Paul D. Minnick. (President)
Walter L. Moore.
Robert H. Barnard.

Ward 3.—William F. Barrett.
Orvis B. Fairbanks.
Cowling Hilton.

Ward 4.—Frederick D. Mitchell. Roy E. Pratt. Rohert D. Nims.

Ward 5.—Joseph A. Barcomb.
Paul L. Minor.
James W. Cuthbert.
Clerk—Harry E. Gale

Persons furnishing materials or services for the city may call for claims, which have been properly approved, and allowed by the Auditor, on Saturday afternoon and evening, at the City Clerk's office, No. 3, City Hall.

JOINT STANDING COMMITTEES

Finance—Mayor Jones, Alderman Goodnow, Councilmen Beal and Barrett.

Schools-Alderman Carey, Councilmen Moore and Nims.

Lands and Buildings-Alderman Spaulding, Councilmen Beal and Mitchell.

Bridges and Streets—Alderman Carey, Councilmen Barcomb and Nims.

Burial Grounds—Alderman Spaulding, Councilmen Moore and Mitchell.

Fire Department—Alderman Gorges, Councilmen Chabott and Cuthbert.

Street Lights-Alderman Gorges, Councilmen Barrett and Joy.

Water Works, Sewers and Drains—Alderman Goodnow, Councilmen Barcomb and Hilton.

Printing-Alderman Spaulding, Councilmen Moore and Pratt.

Public Parks-Alderman Carey, Councilmen Barnard and Minor.

Engrossed Bills—Alderman Fitzgerald, Councilmen Chabott and Fairbanks.

Police—Alderman Fitzgerald, Councilmen Minor and Pratt.

Public Library—Alderman Goodnow, Councilmen Barnard and Cuthbert.

STANDING COMMITTEES

BOARD OF ALDERMEN

Bills on Second Reading—Aldermen Goodnow, Gorges, Spaulding.

Licenses—Aldermen Carey, Fitzgerald, Gorges.

Ladies' Park Commissioners—Mayor Jones, Mrs. Mary A. A. Prentiss, and Alderman Spaulding.

Licensing Board-Mayor Jones, President Minnick and Alderman Goodnow.

COMMON COUNCIL

City Hall-Mayor Jones, President Minnick and City Messenger Wright.

Election and Returns-Councilmen Barrett, Minor, Joy.

Bills on Second Reading—Councilmen Mitchell, Hilton,

CITY OFFICERS
CITY AUDITOR
WALTER M. HUBBARD

CITY SOLICITOR ROY M. PICKARD

CITY TREASURER
WALTER R. PORTER

BOARD OF HEALTH

Paul F. Babbidge, John H. Simpson, Dr. Arthur A. Pratte

CHIEF ENGINEER
EUGENE B. RILEY

ASSISTANT ENGINEERS

John H. Simpson, Dennis J. Foley, Fred W. Towne

SEALER OF WEIGHTS AND MEASURES EDWIN D. HAYWARD

CITY MESSENGER
CHARLES S. WRIGHT

JUSTICE OF THE MUNICIPAL COURT OF KEENE CHARLES A. MADDEN

CLERK OF THE MUNICIPAL COURT OF KEENE DON J. WILLIAMS

POLICE COMMISSIONERS

Wells R. Sargent, Chairman; Clarence A. Wright, Philip H. Faulkner, Clerk.

CHIEF OF POLICE
WILLIAM H. PHILBRICK

CONSTABLES

William H. Philbrick, Walter A. Perry, Carl Swandstrom, Harry F. Buckminster, William J. Wheelock.

CITY PHYSICIAN
CHARLES S. WALKER

SEXTON ROBERT WHITE

OVERSEER OF POOR FRED C. NIMS

SUPERINTENDENT OF CEMETERIES
BESSIE H. WHITE

SUPERINTENDENT OF HIGHWAYS ARTHUR A. WALLACE

SUPERINTENDENT OF WATER WORKS, SEWERS AND DRAINS
Paul F. Babbidge Assistant, John A. Denison

PARK COMMISSIONER ROBERT T KINGSBURY

LIBRARIAN MARY L SAXTON

ASSISTANT LIBRARIANS

Maude H. Sherman, Lena C. Bishop, Carolyn H. Wellman

TRUSTEES OF PUBLIC LIBRARY

Robert T. Kingsbury

John J. Colony

Ruth P. Huntress

Herbert K. Faulkner

Mary A. A. Prentiss

Lucy J. Dickinson

Carrie K. Hersey

Fred E. Howe

Ruth P. Huntress

Augustus B. Palmer

Kate L. Tilden

Philip H. Faulkner

Elizabeth S. Pressler

INSPECTOR OF BUILDINGS RALPH H. CLARK

HEALTH OFFICER FRED C. NIMS

BOARD OF EXAMINERS

John H. Fitzgerald, Ralph H. Clark, Dr. Arthur A. Pratte

ASSESSORS

Ralph E. Proctor, John H. Smith, George H. Lesure

TAX COLLECTOR BERTRAM A. POWERS

TRUSTEES OF TRUST FUNDS

Walter R. Porter, 1928; Wallace L. Mason, 1929; Arthur L. Wright, 1930.

POLICE OFFICERS

William H. Philbrick, Chief

Carl Swanstrom Burtis L. Parkman Harry N. Aldrich Harry F. Buckminster William J. Wheelock George W. Flint Walter A. Perry Arthur P. Dugan Louis Eno William F. Barrett William C. Hadley Cornelius H. Donovan T. Dwight Comstock John P. Flanagan Clarence E. Guillow Fred A. Ellis William Cotter John H. Pender Walter M. Barnard George W. Jenkins Charles S. Wright Edward C. Furman Joseph Myers George C. Erwin James M. Erwin Guy F. Lombard Charles W. Scripture Henry L. Barrett William J. Callahan Ormand D. Stone Verne C. Swan Humphrey O'Leary Everett N. Colby Charles A. Spead

RAILROAD POLICE

Harry B. Muchmore, William P. Hayes, Leonard E. Hassett

SURVEYORS OF WOOD

John Rule
Henry L. Barrett
Fred S. Barker
Edward J. P. Olmstead
Adolphus M. Ross
Edmund H. Pitcher
James F. Cady
Leston M. Barrett
Alfred Kendall
George E. Newman, Jr.
William J. Callahan

Harry B. Muchmore

David H. Marcou
Frank D. Constine
Daniel M. Spaulding
George W. Goodridge
Nathan A. Moultrop
Fred S. Rogers
Mark A. Mills
Silas M. Spring
Edwin J. Chase
Otis W. Vose

Daniel M. Spaulding

SURVEYORS OF LUMBER

Adolphus M. Ross Milan H. Johnson

John Rule

Henry L. Barrett Frank W. Smith Fred S. Barker Charles H. Mason James F. Cady

James P. Morse Angus E. Currie

Leston M. Barrett

Carl Ek

Harold A. Peart

Edward J. P. Olmstead

Alfred Kendall

George E. Newman, Jr. Herbert Warner

William J. Callahan

Ira White Elbridge H. Ingalls

Lewis T. Travis
Charles W. Boyd
George A. Ward
Fred A. Rogers
Frank D. Constine
Daniel M. Spaulding
George W. Goodridge

Max Thomas

Nathan A. Moultrop Fred S. Rogers Mark A. Mills Silas M. Spring Edwin J. Chase Otis W. Vose

Carl M. Lagerberg, Jr.

Ralph W. Lane
John P. Sweeney
Antoine J. LaBounty
Burpee L. Hudson

WEIGHERS

Herbert A. Woodward Fred E. Lawrence Everett N. Colby Edward H. Newell Wells R. Sargent David H. Marcou Eugene Desruisseau Joseph Myers
George W. Rix
Leon H. Cummings
Leon N. Sharkey
Fred O. Hamblett
Lawrence A. Curran

FENCE VIEWERS

Harry B. O'Neil

Ralph H. Clark

GAUGERS

Everett N. Colby

Edward H. Newell

MUNICIPAL TELEPHONES

Keene, City of, City Clerk, 3 Washington	50
Fire Station, Vernon	
Keene Public Library, 79 West	
Police Station, 11 Washington	
Supt. Streets, Office, Washington	
Tax Collector, Office, 13 Washington	
Water Works, P. F. Babbidge, Supt., Cen. Sq.	
Res. P. F. Babbidge, 70 Court	
Res. Arthur A. Wallace, 81 Baker	
Res. Charles S. Wright, 233 Roxbury	1523-M
Res. Eugene B. Riley, 100 Blake	
Res. Wm. H. Philbrick, 83 Elm	
Res. F. H. Whitcomb, 171 West	
Board of Health	
Res. Fred C. Nims, 391 Court	
Res. T. J. Locke	
Incinerator	

WARD OFFICERS

MODERATORS

Ward 1.—Arthur A. Wallace.

Ward 2.-Bertram A. Powers.

Ward 3.—George F. Kingsbury.

Ward 4.—Daniel M. Spaulding.

Ward 5.-John H. Kennedy.

CLERKS

Ward 1.—William J. Callahan.

Ward 2.—Glen N. Rowell.

Ward 3.-Leroy E. Fiske.

Ward 4.—Edwin D. Hayward.

Ward 5.—John F. Shea.

SELECTMEN

- Ward 1.—Albert C. Graves.
 Waldo W. Buckminster.
 Benjamin P. Hopkins.
- Ward 2.—Don J. Williams. Sidney J. Sawyer. Karl B. Greene.
- Ward 3.—Hervey P. Bemis.
 William P. Baldwin.
 Earl W. Little.
- Ward 4.—Lewis H. Dean. Frank E. Chase. Wilder F. Gates.
- Ward 5.—Richard J. Keyes.*

 Homer L. Trask.**

 Alexander S. Bruder.

 Clare E. Conant.

SUPERVISORS

Ward 1.—Charles S. Wright.

Ward 2.—Carlos L. Seavey.

Ward 3.—Henry L. Barrett.

Ward 4.—Charles A. Kingsbury.

Ward 5.—John B. Dee.

BALLOT INSPECTORS

Appointed by the Board of Mayor and Aldermen

Ward 1.—Merrick S. Tibbetts.
Ethel B. Davis.
Milan F. Jones.
Joseph A. Ryan.

*Resigned. **Appointed May 23; Sworn June 15, 1928.

- Ward 2.—Theodore P. Barton.
 Verne C. Swan.
 George J. Bennett.
 Bernard J. Gilbo.
- Ward 3.—Mildred E. Kingsbury.
 John H. Fitzgerald.
 William T. Winn.
 Cameron M. Empey.
- Ward 4.—Daniel E. Hathorn.
 Thomas M. Aldrich.
 Edward J. Carr.
 William E. Sweeney.
- Ward 5.—Lula F. Lesure.
 Roger W. Goodnow.
 Thomas R. Pickett.
 Michael A. Holleran.

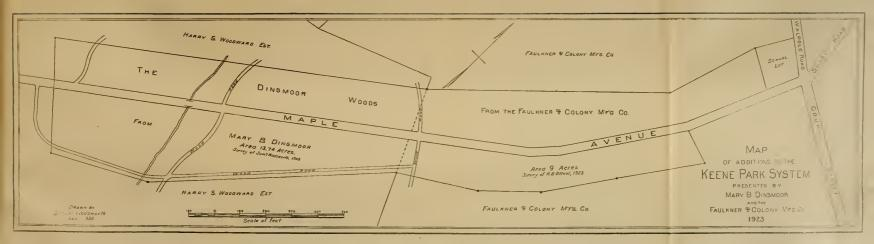
BALLOT INSPECTORS


- Ward 1.—Charles R. Rodgers.
 Ethel B. Davis.
 Arthur Boufford.
 James Keane.
- Ward 2.—Theodore P. Barton. Verne C. Swan. Daniel R. Cahalane. George J. Bennett.
- Ward 3.—Mildred E. Kingsbury.
 Cameron M. Empey.
 John H. Fitzgerald.
 William T. Winn.

Ward 4.—Daniel E. Hathorn.
Burtis L. Parkman.
William E. Sweeney.
Edward J. Carr.

Ward 5.—Lula F. Lesure.
Roger W. Goodnow.
Thomas R. Pickett.
Michael A. Holleran.







AREA OF KEENE PUBLIC PARKS, CITY LANDS AND CEMETERIES

Ward 1,	2.810	acres
Ward 2,	5,275	"
Ward 3,	2,310	"
Ward 4,	8,780	
Ward 5,	4,510	66
Title 0,		
Total area of Keene, 37 sq. miles,	23,685	acres
PARKS AND CITY LANDS		
Wheelock Park, original gift, ward 4,	23.97	acres
Wheelock Park, addition, ward 4,	15.35	66
Ladies' Wildwood Park, ward 4,	12.25	"
Robin Hood Forest, ward 2,	83.	"
City Park, ward 2,	16.15	"
Children's Wood, ward 2,	12.	"
Minister Lot, ward 2,	55.50	"
Central Park, ward 3,	.40	66
Ashuelot Park, ward 5,	1.	66
Faulkner & Colony, ward 4,	7.50	66
Dinsmoor Woods, ward 4,	13.	"
Fuller Park, ward 2,	3.82	"
m	242.04	
Total parks,	243.94	acres
City Pasture, Richards & Woodward Lot, ward 1,	80.40	acres
Sylvan Lake Lot, ward 3,	73.97	66
Stone Crusher Lot, ward 2,	14.37	4.6
Brooks Land, Beech Hill,	1.	"
Drummer Land, ward 3,	135.	"
Roux Gravel Bank, ward 3,	2.95	"

Lane Lot, ward 5, estimated,	30.00	acres
Merchant Gravel Bank, ward 2,	.90	"
Fairfield Land, ward 1,	18.60	"
Russell and Tucker Lands, Chesterfield road,	.50	6.6
Total city lands,	357.69	acres
CEMETERIES		
Woodland, East, ward 2,	26.10	acres
Woodland, West, ward 2,	12.25	"
Greenlawn, ward 2,	8.	"
Washington, ward 2,	1.68	4.6
North, ward 4, estimated,	.75	"
West Keene, ward 5,	2.63	66
West Hill, ward 4, estimated,	.25	66
Ash Swamp, ward 5, estimated,	.10	"
Catholic, East of Main street, ward 1,	6.25	4.6
Catholic, West of Main street, ward 5,	12.85	"
Total cemeteries,	70.90	acres
LENGTH AND WIDTH		
Greatest length of Keene, east and west,	8.163	miles
Greatest width of Keene, north and south,	6.562	"

AREA OF KEENE, N. H., BY WARDS, WITH AREA OF PARKS AND CEMETERIES

Ward Total Area	Parks	Cemeteries	Acreage Remaining
1, 2,810 acres		6 acres	2,804
2, 5,275 acres	170.47 acres	48 acres	5,056.53
3, 2,310 acres	.40 acres		2,309.6
4, 8,780 acres	51.57 acres	1 acre	8,727
5, 4,510 acres	1.	16 acres	4,494
23,685 acres	223.44 acres	71 acres	23,390.78

RELATIVE AREA OF LAND AND DATER IN THE CITY

	01	CECHE	
Ward	Land	Water	Total
1,	2,773 acres	37 acres	2,810 acres
2,	5,208 acres	67 acres	5,275 acres
3,	2,255 acres	55 acres	2,310 acres
4,	8,693 acres	87 acres	8,780 acres
5,	4,471 acres	39 acres	4,510 acres
Total,	23,400 acres	285 acres	23,685 acres
	POPU	LATION	
	1900	1910	1920

	1900	1910	1920
Ward 1	2,488	2,898	3,305
Ward 2	1,896	1,971	2,203
Ward 3	1,926	1,974	2,122
Ward 4	1,384	1,526	1,675
Ward 5	1,471	1,699	1,905
	9,165	10,068	11,210

APPROXIMATE AREA OF LAND OF THE CITY OF KEENE IN NELSON AND ROXBURY

Land around Echo lake, including water, Nelson,	77	acres
Land around Echo lake, including water, Roxbury,	785	6.6
Cota farm,	160	4.4
Buckminster lot,	60	"
Munsell lot,	30	6.6
Sipson lot,	1	"
French land,	11	"
Mark land,	79	"
Story land,	140	"
Kirk land,	18	"

Woodward farm and lands,	118 acres
Cass quarry and other lands,	72 "
Thayer land,	100 "
Total,	1,651 acres

In addition to the above the city owns and controls the stone and quarry rights on about 125 acres of land.

Area of Eeho lake,	140 acres
Area of Goose pond and lot,	74 ''
Area of Goose pond and islands,	52½''

DISTRIBUTION OF THE POPULATION OF KEENE (CITY PROPER) AS INDICATED BY DWELLINGS, ACCORDING TO THE MAP OF KEENE, CORRECTED TO NOVEMBER, 1920

(Each tenement that has a separate number is count	ted as
one dwelling.)	
In the northeast quarter, north of Roxbury street and	
east of the center of Main street, produced north-	
erly,	637
Northwest quarter, north of West street and west of line	
as above,	562
Southeast quarter, south of Roxbury street and east of	
Main,	585
Southwest quarter, south of West street and west of	
Main,	371
_	
Total number,	2,155

North of the center line of West and Roxbury st	treets, 1,199
South of same,	956
East of the center line of Main street, produced as	s above, 1,122
West of the same,	933

Ward 1, to limits of the map,	585
Ward 2, to limits of the map,	473
Ward 3, to limits of the map,	447
Ward 4, to limits of the map,	279
Ward 5, to limits of the map,	371

The center of population as indicated above has moved southerly and is now near the northwest corner of the High School lot on Washington street.

ALTITUDES, KEENE AND ROXBURY ABOVE SEA

On line of Water Works:

1,321 feet
991 ''
738 ''
866 ''
640 ''
640 ''
59 7 ''
483 ''

High lands in Roxbury:

Bassett hill,	1,639	feet
Banks hill,	1,561	6.6
Parker hill,	1,630	"
Horse hill,	1,530	66
Bald hill,	1,581	"

High lands around Keene:

Beech hill, at Horatian tower,	1,059 feet
Beech hill, north part,	1,060 ''
Floor of Horatian tower	1.084 ''

Hyland Hill, in Westmoreland, near town line,	1,525	feet
West hill, north peak,	1,168	6.6
West hill, south peak,	1,366	66
Stearns hill,	1,310	"
Gray's hill,	1,385	"
In north woods,	1,251	66
Surry mountain, near town line,	1,000	6.6
Surry summit, railroad,	830	6.6

LENGTH OF PAVEMENTS IN THE CITY OF KEENE

		OZ ILIJATILI
Granite block,	470 feet	.09 miles
Cement,	28,254 ''	5.36 ''
Macadam,	24,890 ''	4.71 ''
Bituminous macadam,	6,732 ''	1.28 ''
Brick,	3,300 ''	.64 ''
Total pavements,	63,646 feet	12.08 miles
Length of tar concrete sidewalks,	36,882 feet	7. miles
Length of cement concrete		
sidewalks,	29,274 ''	5.45 ''

LENGTH OF ROADS IN KEENE

Including the roads in use at the present time, as well as the old main roads that are but little used, but not discontinued.

Total length of roads, Total length of streets,	54.96 miles 44.37 "
W-4 11- 41 61'1	00.00 *1
Total length of highways,	99.33 miles

For a brief history of the highways of Keene see City Report of 1919, page 47.

A LIST OF BRIDGES AND LARGE CULVERTS IN KEENE WITH LOCATION, METHOD AND DATE OF CONSTRUCTION

(Numbers refer to location on accompanying map.)

minoria ida orda																		
Date	1840	1914		1820	1910	1921	1900	1921	1910	1910	1910	1908	1915			1915		
Method of Construction	Stone arch, four arches About 1840	Concrete, encased I beams	Wood (Discontinued as a public	highway) About 1820	Steel truss and beams, concrete floor	Steel truss and beams, concrete floor	Iron truss and beams, plank floor	Concrete culvert	Reinforced concrete	Steel tubes and concrete	Steel beams and arches, concrete floor	48-inch steel tube and concrete	Winchester, old road Concrete, encased I beams	Wood	Wood	Concrete, eneased I beams	Mood	Mood
Location	Main street	Main street	Appleton street		Winchester street	Island street	West street	Pearl street	Winchester street	Winchester street	Winchester street	Winchester street	Winchester, old road	Meadow road	Old Meadow road	West street	West hill base road	West hill base road
Stream	The Branch	Beaver brook	Ashuelot river		Ashuelot river	Ashuelot river	Ashuelot river	City ditch	Ash Swamp ditch	Ash Swamp ditch	Ash Swamp brook	Ditch	Ash Swamp brook	Ash Swamp brook	Ash Swamp brook	White brook	Small brook	
No.	1.	જાં	33		4		9	7.	8	9.	10.	11.	12.	13.	14.	15.	16.	17.

m.		_	1 10	0	1	ر د	c								5	5	0	œ	5	5	0		
Date		1991	1017	131	-	1915	CTAT						16		1915	1915	1920	1918	1915	1915	184		
Method of Construction	00	od	Whitcomb's mills r'd Concrete, encased I beams	Concrete, encased I beams	Wood (discontinued)	Concrete, encased I beams	Concrete, encased I beams	Wood	Wood	Refers to six stone culverts	pod	po	Wood truss, built and maintained by the	R. R. Co.	Concrete, encased I beams	Steel beam, concrete floor	Reinforced concrete T. beam	Reinforced concrete slab	Reinforced concrete slab	Concrete, encased I beams	Stone arch, two arches About 1840	Stone culvert	
Met	Wo	W 000	Co	Cor	M ₀	Col	Col	W	W	Re	W	Wood	M		S	Ste	Re	Re	Re	ပ္ပ	Sto	Sto	
Location	Old Chesterfield road Wood	Swanzey hill road	Whiteomb's mills r'd	Arch street	Pemberton road	Chesterfield road	Chesterfield road	Grimes road	Grimes road	Chesterfield road	Stearns or Glebe road Wood	Old town farm road	Westmoreland road		Arch street	Arch street	Summit road	Summit road	Wyman road	Court street	Court street	Surry west road	
Stream	Small brook		White brook	White brook	Stearns brook	Stearns brook	Small brook	Stearns brook	Small brook		Small brook	White brook	Over railroad		Black brook	Black brook	Black brook	Diekinson brook	Black brook	Dry bridge	Ashuelot river		
No.	18.	19.	20.	21.	22.	23.	24.	25.	26.	27.	28.	29.	30.		33	32.		24.	35.	36.	37.	38.	

e ²		_		10	,0	10	,0	_							_		_		03	40		
Date.		1921		1915	1915	1915	1915	1911							1911		1911		1922	1916		
Method of Construction.	Stone culvert	Reinforced concrete	Wood	Concrete, encased I beams	Concrete, encased I beams	Tile pipe and concrete	Reinforced concrete slab	Double concrete culvert	. Wood		. Wood		· Wood		West side road, Fall Reinforced concrete T. Beams		West side road, near Reinforced concrete T. Beams		Reinforced concrete slab	near Reinforced concrete slab		Wood
Location.	Darling road	Surry east road	Goose pond road	Surry east road	Sullivan road	Sullivan road	Sullivan road	West side road	Belvedere road, lower Wood	bridge	Belvedere road, mid-Wood	dle bridge	Belvedere road, upper Wood	bridge	West side road, Fall	hill	West side road, near	Concord road	Concord road	Concord road, near	Nurse road	Sullivan road
Stream.	Darling brook	Goose pond brook Surry east road	Goose pond brook Goose pond road	Sturtevant brook	Beaver brook	Ditch	Wilder brook	Wilder brook	Wilder brook		Wilder brook		49. Wilder brook		50. Beaver brook		51. Beaver brook		Beaver brook	Small brook		54. Ferry brook
No.	39.	40.	41.	42.	43.	44.	45.	46.	47.		48.		49.		20.		51.		52.	53.		54.

•	Location. Ferry brook road		Method of Construction. Wood	Date.
Ferry brook Concord road North Branch Eveleth road	Concord road Eveleth road		Concrete, encased I beams Steel truss and beams, wood floor	1916 1907 .
North Branch Branch road	Branch road		Steel truss and beams, wood floor. Maintained by Keene and Roxbury jointly	1908
	Concord road		3' x 6' concrete, reinforced	1924
Small brook Branch road near W. Nims	Branch road ne W. Nims		H. Keiniorced concrete slab	1910
North branch Roxbury middle road	Roxbury middle	road	Steel truss and beams, plank floor	1908
North branch Roxbury road	Roxbury road		Steel truss and beams, plank floor. Built and maintained by the town of Rox-	
			bury	1908
63. East branch Branch road	Branch road		Steel truss and beams, wood floor	1907
Small brook Marlboro road, town line	Marlboro road, town line	near	Marlboro road, near Reinforced concrete slab town line	1907
65. Tail race Marlboro road, S Keene	Marlboro road, S Keene	outh	Marlboro road, South Concrete, encased I beams Keene	1914
66. The Branch Marlboro road, S Keene	Marlboro road, S Keene	outh		1900
Tail race Swanzey Factory r'd Tail race Swanzey Factory r'd Beaver brook Baker street	Swanzey Factory 1 Swanzey Factory 1 Baker street	ئ م	Steel beams and arches, concrete floor Stone. Maintained by D. R. & F. A. Cole Concrete, encased I beams	1909 1915

Date.	1913		1914	1923	1922	1914	1922	1923	1922	1903		1901	1922		1915		1909		1902
Method of Construction.	Concrete, encased I beams	Wood	Reinforced concrete slab	Reinforced concrete beams and slab	Reinforced concrete slab	Concrete, encased I beams	Reinforced concrete slab	Reinforced concrete beams and slab	Reinforced concrete slab	cemetery Steel beams, concrete floor	,	Steel beams, concrete floor	Reinforced concrete slab	Stone	Concrete, encased I beams	Stone	30-inch steel pipe and concrete	Stone	48-inch iron pipe and earth fill
Location.	Marlboro street	Myrtle street	Victoria street	Water street	Harrison street	Church street	Roxbury street	Spring street	Beaver street	Woodland cemetery	foot bridge	Woodland cemetery	George street	George street	Giffin street	Giffin street	Elm street	Elm street	Court street
Stream.	70. Beaver brook	Beaver brook	Reservoir brook	Beaver brook	Beaver brook	Beaver brook	Beaver brook	Beaver brook	Beaver brook	Beaver brook		80. Beaver brook	Beaver brook	Tail race	Beaver brook	Canal	Fisher b'k Branch Elm street	Same brook	87. Fisher brook
No.	70.	(1.	72.	73.	74.	75.	.92	77.	78.	79.		80.	81.	65	83.	94.	85.	36.	87.

RECAPITULATION

Method of Construction.	No. of each
Stone arch,	2
Other stone bridges,	12
Steel truss, concrete floor,	2
Steel truss, plank floor,	6
Steel and tile pipes and concrete,	5
All concrete and steel,	44
All wood,	18
*Total.	89

*Number 27 refers to 5 extra culverts.

TOWN LINE PERAMBULATIONS, 1927 AND EACH SEVEN YEARS THEREAFTER.

Number of stone posts on the main roads, 21 Number of monuments, consisting of a stake with stones around it, that have to be found, renewed and marked, 126

A TABLE OF THE LENGTHS OF THE STREETS AND ROADS OF KEENE

Taken from actual measurement, recorded layouts and other available data, and including all public streets laid out, and all private ways used for public travel.

CITY STREETS.	
Name of Street	No. of Feet
Adams,	1,426
Allen court,	1,300
Appian Way,	1,048
Appleton, about,	1,900
Arch, to Westmoreland road,	4,570
Armory,	1,535
Ashuelot,	1,173
Ashuelot court,	360
Avon,	641
Baker,	2,530
Baldwin,	398
Barcomb,	431
Barker,	421
Beaver,	2,750
Beech,	745
Blake,	1,133
Blossom,	495
Boston place,	212
Bridge court,	278
Brook,	640
Bruder,	630
Butler court,	1,055
Carpenter,	1,089
Carroll,	2,058
Castle,	953
Cemetery,	208

Name of Street	No. of Feet
Central avenue,	317
Central square, about	650
Center,	378
Chestnut,	386
Church,	2,925
Colony Court,	431
Colorado,	1,032
Commercial,	510
Congress,	1,428
Coolidge,	454
Cottage,	570
Court, to Holbrook road,	10,573
Crescent,	847
Cross,	1,460
Crossfield,	183
Damon Court,	410
Dartmouth,	486
Davis,	1,581
Douglass,	1,093
Dover,	837
Duffy Court,	165
Dunbar,	995
Eastern avenue,	3,231
Edgewood avenue,	1,309
Edwards,	568
Elliot,	530
Ellis court,	490
Elm,	7,484
Emerald,	1,415
Fairfield court,	255
Fairmount,	359
Fairview,	996
Federal,	188
Forest,	1,390
Foster,	1,030

Name of Street N	o. of Feet
Foundry, about	500
Fowler,	478
Franklin,	926
Gardner,	426
Gates,	552
George,	2,107
Giffin,	808
Gilsum, to house 252,	3,050
Grandview,	568
Grant,	957
Green,	412
Green court,	140
Greenlawn,	361
Greenwood avenue,	2,675
Greenwood court,	140
Grove,	905
Gurnsey,	495
Hardy Court,	456
Harrison,	740
Hart place,	300
High,	1,737
Hooper,	600
Howard,	1,897
Howard court,	340
Hyde,	741
Hyde Extension,	2 8 5
Island,	2,012
Jennison,	365
June street,	583
Kelleher,	879
Kenworth avenue,	1,100
Kingsbury,	487
Knight, about,	1,950
Lamson,	427
Laurel,	897

Name of Street	No. of Feet
Leverett,	753
Linden,	261
Lincoln, North,	3,344
Lincoln, South,	1,983
Lynwood avenue,	1,223
Madison,	1,010
Main, to Swanzey line,	9,720
Maple,	467
Marlboro, to house 702, South Keene,	11,150
Martin,	750
May,	325
McKinley,	1,215
Mechanic,	822
Middle,	398
Monadnock,	606
Monadnock court,	158
Myrtle,	826
Mystic place,	220
Nelson,	930
Ninety-third,	283
North,	2,236
Norway avenue,	3 30
Oak,	471
Page,	988
Park,	578
Park avenue, to Wheelock park,	2,405
Pearl,	4,038
Perham,	435
Pine,	620
Pine avenue,	1,770
Pitcher, to north line of railroad land,	780
Pleasant,	444
Portland,	577
Probate,	665
Proctor court,	485

Name of Street No	of Feet
Prospect,	850
Putnam,	298
Railroad,	1,289
Railroad square, to St. James street,	400
Ralston,	941
Reservoir,	990
Richardson court,	574
Ridgewood avenue,	407
River,	1,697
Riverton,	493
Roosevelt,	461
Roxbury, to junction with Water street,	4,600
Roxbury court,	302
Rule,	2,184
Russell,	1,893
School,	1,830
South,	766
Spring,	1,125
Spruce,	1,605
St. James,	268
Sullivan,	2,369
Summer,	706
Taylor,	520
Terrace,	1,135
Tiffin,	214
Towns,	228
Union,	1,133
Valley,	1,097
Vernon,	534
Victoria,	866
Walker,	260
Washington, to Beaver brook bridge,	6,872
Washington avenue,	660
Water, to junction with Roxbury street,	4,800
Wells,	165

Name of Street	No. of Feet
West, to Blossom street,	7,055
Wheelock,	1,245
Wilber,	1,342
Wilcox,	352
Wilder, about,	900
Wilford,	421
Willow,	827
Willow Court,	206
Wilson,	1,217
Winchester,	8,900
Winchester court,	545
Winter,	894
Woodburn,	1,190
Woodbury,	1,663
Wright,	561
Wyman Way,	1,007

Total length, 234,309 feet, or 44.37 miles. LENGTH OF ROADS IN KEENE

Including the roads in use at the present time, as well as the old main roads that are but little used, but have not been discontinued.

discontinued.	
Roads	Length in Rods
Bradford avenue,	210
Branch, length of road in Keene,	475
(hapman,	560
Chesterfield,	1,020
('oneord,	1,105
Daniels hill,	124
Darling,	85
Dort,	147
Eveleth,	53
Felt,	141
Gilsum, hill road,	530
Gilsum, old road,	1,006
Gilsum, brook road,	1,090
Goose pond,	51

Roads Length	in Rods
Graves,	130
Hastings avenue,	206
Maple avenue,	353
Marlboro, from South Keene,	416
Matthews,	77
Meadow roads, including Pitcher street from the rail-	
road and the road leading from Pearl street,	433
Nims,	450
Nurse,	456
Roxbury, south road from the junction of Water street,	460
Roxbury, middle road,	460
Silent Way, to end of layout,	19
South Keene Depot,	37
Sullivan, from Concord road,	321
Sullivan, west branch,	175
Sullivan, Sawyer road,	21
Sullivan, brook road,	244
Surry, east road,	690
Surry, west road,	525
Swanzey, from Main street,	23
Swanzey Factory, to town line,	145
Thompson, Aaron road,	100
Towns, Samuel road,	68
Town farm,	140
Walpole, from Court street,	983
West hill, base,	425
Westmoreland, Grimes to the D. B. Stearns place,	265
Westmoreland, old or Hurricane,	1,333
Westmoreland, summit,	1,200
Whitcomb's mills,	210
Wilder,	164
Wyman,	462
Total length of roads, 17,588 rods, or 54.96 miles	
Total length of streets, 44.37 miles	
Total length of highways, 99.33 miles	

ELECTRIC LIGHTS

The Public Service Company of New Hampshire now has 629 incandescent, and 45 ornamental lights located in the City of Keene.

LOCATIONS OF 60 CANDLEPOWER LIGHTS December 1, 1927

Adams St. opposite 31 Adams, cor. Elliot-W-267.

Adams St. opposite No. 61-W-266.

Adams St. opposite No. 79, cor. Gates-W-264.

Adams St. opposite No. 111, cor. Monadnock-W-263.

Allen Ct. opposite No. 15-W-152.

Allen Court opposite No. 30.

Appleton St. opposite No. 26-W-239.

Appian Way opposite No. 72—W-220.

Appian Way opposite No. 30-W-221.

Arch St. opposite No. 8-W-67.

Arch St. opposite No. 18-W-68.

Arch St. opposite No. 34-W-69,

Arch St., opposite No. 42.

Arch St., opposite No. 49-W-70.

Arch St. opposite No. 62, cor. Bradford-W-71.

Arch St. opposite No. 77-W-72.

Arch St. opposite No. 91-W-73.

Armory St. opposite No. 137-W-165.

Armory St. opposite No. 43, cor. Spruce-W-160.

Armory St. opposite No. 93, cor. North-W-164.

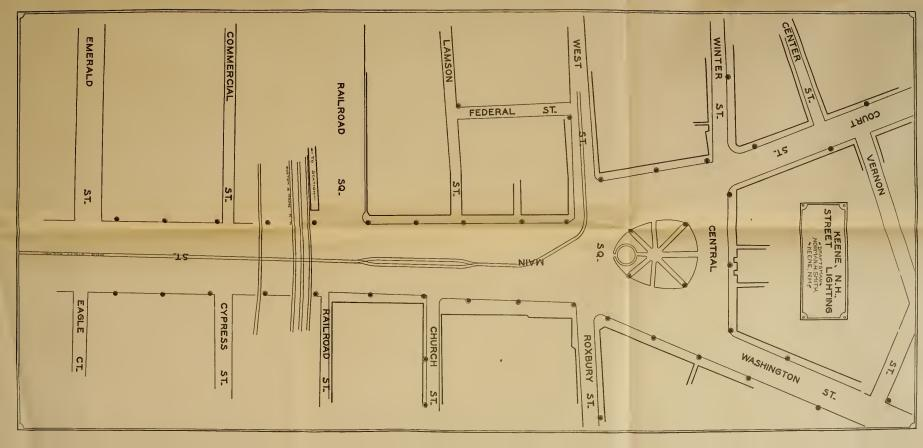
Ashuelot St. opposite No. 99, cor. Park-W-96.

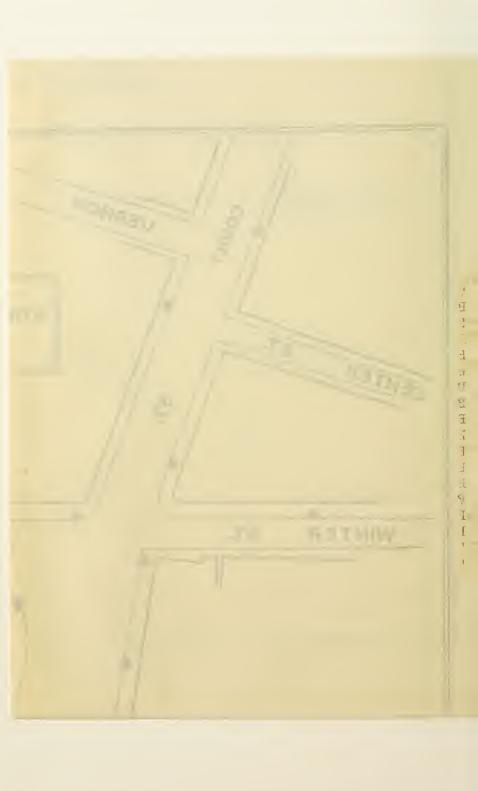
Ashuelot St. opposite No. 30-W-94.

Ashuelot St. opposite No. 51-W-95.

Avon St. 1st light—W-356.

Avon St. 2nd light-W-355.





Baker and Dartmouth-W-360.

Baker St. opposite No. 153-W-359.

Baker St. opposite No. 57, cor. Adams-W-262.

Baker St. opposite No. 217, cor. Congress-W-282.

Baker St. opposite No. 28-W-261.

Baker St. opposite No. 114, cor. Kelleher-W-278.

Baldwin St. corner Armory St.

Barker and Putnam St.—W-357.

Beaver St. opposite No. 13-E-116.

Beaver St. opposite No. 38, cor. Page-E-115.

Beaver St. opposite No. 59, cor. Brook-E-114.

Seaver St. opposite No. 77, cor. Damon ct.—E-112.

Beaver St. opposite No. 98, cor. Franklin-E-110.

Beaver St. opposite No. 120, cor. Dover—E-109.

Beaver St. opposite No. 149, cor. Beech-E-106.

Beaver St. opposite No. 181, cor. Douglass—E-104.

seaver St. opposite No. 205, cor. Grant—E-101. seaver St. opposite No. 235, cor. N. Lincoln—E-99,

Beaver St. opposite No. 264, cor. Oak—E-100.

Beech St. opposite No. 51-E-107.

seech St. opposite No. 18-E-108.

Belmont Ave. cor. Amherst.

Belmont ave. cor. Yale.

slake St. opposite No. 37-W-217.

Blake St. opposite No. 96.

Blossom St. cor. Ridgwood ave.

Boston Place opposite No. 14-W-368.

Brook St. opposite No. 21—E-119.

Brook St. opposite No. 46-E-118.

Bruder Ct. opposite No. 19.

Butler Ct. opposite No. 60—W-8.

Butler Ct. opposite No. 39—W-7.

Butler Ct. opposite No. 96—W-365. Carroll St. opposite No. 22—E-191.

Carroll St. opposite No. 47, cor. High—E-185.

Carroll St. opposite No. 74-E-186.

Carroll St. opposite No. 112-E-187.

Carroll St. opposite No. 155, cor. Spruce-W-162.

Carroll St., corner North.

Carpenter St. opposite No. 48, cor. Kingsbury-E-24.

Carpenter St. opposite No. 78, cor. Fowler-E-23.

Castle St. opposite No. 43, cor. River-W-99.

Castle St. opposite No. 77, cor. Barker-W-97.

Castle St. opposite Colorado St.

Centre St. opposite No. 23-W-180.

Chestnut St. opposite No. 18.

Church St. opposite No. 41, cor. Wells-E-60.

Church St., opposite No. 56.

Church St. opposite No. 71-E-61.

Church St. opposite No. 97, cor. Norway Ave.-E-63.

Church St. opposite No. 121-E-50.

Church St. opposite No. 135, cor. Harrison-E-49.

Church St. opposite No. 170, cor. Gurnsey-E-48.

Church St. opposite No. 202, cor. Edwards—E-47.

Church St. opposite No. 226-E-46.

Church St. opposite No. 263, cor. Valley-E-41.

Church St. opposite No. 245, eor. Probate-E-45.

Church St. opposite No. 289-E-40.

Coolidge St. opposite No. 21-E-193.

Colorado St. opposite No. 17-W-104.

Colorado St. opposite No. 39-W-103.

Colorado St. opposite No. 64-W-102.

Colorado St. opposite No. 88, cor. Park-W-101.

Colony Court opposite No. 28-E-262.

Congress St. Narrow Web-W-361.

Congress St. Morgan Mfg. Co.-W-362.

Congress St. opposite No. 33-W-281.

Congress St. opposite No. 71—W-280.

Cottage St. opposite No. 22—E-149.

Cottage St. opposite No. 51—E-150.

Court St. opposite No. 49-W-178.

Court St. opposite No. 65-W-176.

Court St. opposite No. 81-W-175.

Court St. opposite No. 91-W-174.

Court St. opposite No. 110-W-173.

Court St. opposite No. 122-W-171.

Court St. opposite No. 137-W-123.

Court St. opposite No. 151-W-124.

Court St. opposite No. 161-W-125.

Court St. opposite No. 180-W-126.

Court St. opposite No. 197-W-127.

Court St. opposite No. 209-W-128.

Court St. opposite No. 234—W-129.

Court St. opposite No. 248—W-130.

Court St. opposite No. 272—W-131.

Court St. opposite No. 289-W-363.

Court St. at Watering trough-W-343.

Court St. opposite No. 306-W-136.

Court St. opposite No. 327-W-137.

Court St. opposite No. 350-W-138.

Court St. opposite No. 374-W-140.

Court St. opposite No. 622—W-154.

Court St. opposite No. 644—W-155.

Court St. opposite No. 600—W-153. Court St. opposite No. 394—W-143.

Court St. opposite No. 334—W-143. Court St. opposite No. 416—W-144.

Court St. opposite No. 410 W-144

Court St. opposite No. 454—W-145.

Court St. opposite No. 480—W-146.

Court St. opposite No. 504—W-147.

Court St. opposite No. 533—W-148.

Court St. opposite No. 555—W-149.

Court St. opposite No. 572—W-150.

Court St. opposite No. 583—W-151.

Crescent St. opposite No. 8-W-31.

Crescent St. opposite No. 43-W-370.

Cross St. opposite No. 124—E-200.

Cross St. opposite No. 82-E-197.

Cross St. opposite No. 57—E-196.

Cross St. opposite No. 40-E-194.

Cross St. opposite No. 21-E-136.

Damon Ct. opposite No. 27—E-113.

Dartmouth St. opposite No. 11-W-283.

Dartmouth St. opposite No. 23-W-351.

Davis St. at B. & M. Crossing-W-344.

Davis St. opposite No. 83, cor. Blake-W-213.

Davis St. opposite No. 53, cor. Wilson-W-214.

Davis St. opposite No. 29-W-215.

Davis St. near Main-E-2.

Davis St. opposite No. 107, cor. Wilcox Terrace-W-212.

Douglass St. opposite No. 15-E-88.

Douglass St., opposite No. 41—E-89.

Douglass St. opposite No. 89—E-105.

Dover St. opposite No. 25-E-82.

Dover St. opposite No. 62-E-83.

Dunbar St. opposite No. 144 Main St.-E-15.

Dunbar St. opposite No. 18-E-14.

Dunbar St. opposite No. 40—E-13.

Dunbar St. opposite No. 52-E-12.

Dunbar St. opposite No. 78, cor. Crossfield-E-11.

Dunbar St. opposite No. 94-E-10.

Eastern Ave. opposite No. 31.

Eastern Ave. opposite No. 57-E-32.

Eastern Ave. opposite No. 90—E-33.

Eastern Ave. opposite No. 129—E-264.

Eastern Ave. opposite No. 143—E-265.

Eastern Ave. opposite No. 152—E-266.

Eastern Ave. opposite No. 170—E-267.

Eastern Ave. opposite No. 182—W-309.

Edgewood Ave. opposite No. 14-W-256.

Edgewood Ave. cor. Kenworth Ave.

Edwards St. opposite No. 36.

Elliot St. opposite No. 11-W-223.

Elliot St. opposite No. 31—W-268.

Ellis Ct. opposite No. 29—E-253.

Elm St. opposite No. 29-E-208.

Elm St. opposite No. 74-E-201.

Elm St. opposite No. 99-E-198.

Elm St. opposite No. 147, cor. High-E-190.

Elm St. opposite No. 126-E-199.

Elm St. opposite No. 172.

Elm St. opposite No. 193-E-189.

Elm St. opposite No. 347-W-167.

Elm St. opposite No. 309, cor. North-W-166.

Elm St. opposite No. 257, cor. Spruce—W-161.

Elm St. opposite No. 443-W-170.

Elm St. opposite No. 429-W-169.

Elm St. opposite No. 414-W-168.

Elm St. opposite No. 225-E-188.

Elm St. opposite No. 468-W-374.

Elm St. opposite No. 535-W-375.

Elm St. opposite No. 583—W-376.

Emerald St. opposite No. 7—W-203.

Emerald St. opposite No. 32-W-206.

Emerald St. opposite No. 53, cor. Wilson-W-207.

Emerald St. opposite No. 74—W-209.

Emerald St. opposite No. 105-W-210.

Emerald St. opposite No. 125-W-211.

Emerald St. opposite No. 142-W-2.

Fairfield Ct. opposite No. 17.

Fairview St. opposite No. 22-W-82.

Forest St. opposite No. 58, cor. Chestnut-W-157.

Forest St. corner Baldwin.

Forest St. opposite No. 97-W-159.

Forest St. opposite No. 29-W-156.

Foster St. opposite No. 28-W-312.

Foster St., opposite No. 71.

Franklin St. opposite No. 60-E-78.

Franklin St. opposite No. 28, cor. Spring-E-97.

Gardner St. opposite No. 20-W-311.

Gates St. opposite No. 21-W-265.

George St. opposite No. 44-E-156.

George St. opposite No. 92, cor. Knight-E-157.

George St. opposite No. 134, cor. Sullivan-E-158.

George St. opposite North Lincoln-E-159.

Griffin St. opposite No. 9.

Giffin St. opposite No. 21, cor. Knight-E-160.

Gilsum St. opposite No. 12-E-143.

Gilsum St. opposite No. 46-E-144.

Gilsum St. opposite No. 74—E-174.

Gilsum St. opposite No. 108-E-175.

Gilsum St. opposite No. 154—E-176.

Gilsum St. opposite No. 202-E-177.

Gilsum St. Corner Woodbury St.-E-251.

Grant St. opposite No. 21-E-103.

Grant St. opposite No. 45—E-102.

Grant St. opposite No. 75.

Green St. opposite No. 18-E-204.

Greenlawn St. opposite No. 33-E-139.

Greenlawn St., between School Buildings.

Greenwood Ave. opposite No. 16.

Grove St. opposite No. 76-W-313.

Grove St., at No. 51.

Grove St. opposite No. 39-W-314.

Gurnsey St. opposite No. 20.

Hardy Court opposite No. 28.

Harrison St. opposite No. 21-E-77.

High St. opposite No. 21-E-135.

High St. opposite No. 47, cor. Howard-E-183.

High St. opposite No. 73-E-184.

High St. opposite No. 152-W-187.

Hooper St. cor. Cady St.—W-372.

Howard St. opposite No. 19-E-192.

Howard St. opposite No. 82, cor. Maple-E-180.

Howard St. opposite No. 160, cor. Spruce-E-178.

Howard St. opposite No. 124—E-179.

Hyde St. opposite No. 47, cor. Wyman way.

Island St. at Bridge opposite No. 171-W-32.

Island St. opposite No. 136-W-33.

Island St. opposite No. 116-W-34.

Island St. opposite No. 25-W-37.

Island St. opposite No. 84-W-35.

Island St. opposite W-36 at B. & M. R. R. crossing.

Jennison St. opposite Gardner-W-312.

Keene City Clock No. 1-E-230.

Keene City Clock No. 2-E-231.

Keene City Clock No. 3-E-232.

Keene City Clock No. 4-E-233.

Kelleher St. opposite No. 34-W-276.

Kelleher St. opposite No. 58, cor. Monadnock-W-277.

Kenworth Ave. cor. Walker St.

Knight St. opposite No. 28.

Laurel St. opposite No. 65-W-358.

Laurel St. opposite No. 25.

Leverett St. opposite No. 42-W-100.

Leverett St. opposite No. 16-W-352.

Madison St. opposite No. 50, cor. Appian way-W-219.

Madison St. opposite No. 29-W-218.

Main St. by Catholic cemetery-W-251.

Main St. pole No. 106-W-250.

Main St. pole No. 109-W-249.

Main St. pole No. 112-W-248.

Main St. by Branch bridge-W-247.

Main St. opposite No. 549-W-252.

Main St. opposite No. 609-W-253.

Main St. opposite No. 540—W-246.

Main St. opposite No. 576—W-254.

Main St. opposite No. 643, cor. Edgewood Ave.-W-255.

Main St. opposite No. 679-W-259.

Main St. opposite No. 695-W-260.

Main St. opposite No. 522-W-245.

Main St. by Beaver Brook bridge No. 495-W-244.

Main St. opposite No. 459-W-243.

Main St. opposite No. 441-W-242.

Main St. opposite No. 419-W-241.

Main St. opposite No. 410-W-240.

Main St. opposite No. 400, cor. Appleton-W-238.

Main St. opposite No. 392, cor. Baker-W-237.

Main St. opposite No. 383-W-236.

Main St. opposite No. 380-W-235.

Main St. opposite No. 365—W-234.

Main St. opposite No. 358-W-233.

Main St. opposite No. 349, cor. Bruder Ct.-W-232.

Main St. opposite No. 340-W-231.

Main St. opposite No. 331, cor. Gates-W-230.

Main St. opposite No. 324—W-228.

Main St. opposite No. 305-W-227.

Main St. opposite No. 298, opp. Hospital—W-226.

Main St. opposite No. 284, cor. Elliot-W-224.

Main St. opposite No. 273-W-222.

Main St. opposite No. 266, cor. Proctor Ct.-W-332.

Main St. opposite No. 260-W-331.

Main St. opposite No. 246-W-330.

Main St. opposite No. 238—W-329.

Main St. opposite No. 232—W-328.

Main St. opposite No. 222—W-326.

Main St. opposite No. 174-E-242.

Main St. opposite No. 161, cor. Water-E-241.

Main St. opposite No. 156, cor. Davis-E-240.

Main St. opposite No. 143, cor. Dunbar-E-239.

Main St. opposite No. 134-E-238.

Main St. opposite No. 121, cor. Emerald-W-201.

Marlboro St. opposite No. 551-W-301.

Marlboro St. opposite No. 543-W-300.

Marlboro St. opposite No. 531-W-299.

Marlboro St. opposite No. 511-W-298.

Marlboro St. opposite No. 505-W-297.

Marlboro St. opposite No. 497-W-296.

Marlboro St. opposite No. 483—W-295.

Marlboro St. opposite No. 472-W-294.

Marlboro St. opposite No. 456-W-293.

Marlboro St. opposite No. 444, cor. Eastern Ave.-W-292.

Marlboro St. opposite No. 434-W-291.

Marlboro St. opposite No. 425-W-290.

Marlboro St. opposite No. 398-W-289.

Marlboro St. opposite No. 364, cor. Martin-W-288.

Marlboro St. opposite No. 340, cor. Prescott—W-287.

Marlboro St. opposite No. 296-W-286.

Marlboro St. opposite No. 275-W-285.

Marlboro St. opposite No. 249, cor. Laurel-W-284.

Marlboro St. opposite No. 216, at Bridge-W-279.

Marlboro St. opposite No. 187, cor. Kelleher-W-275.

Marlboro St. opposite No. 160, cor. Jennison-W-274.

Marlboro St. opposite No. 142-W-270.

Marlboro St. opposite No. 120-W-269.

Marlboro St. opposite No. 95, cor. Adams & Grove-W-317.

Marlboro St. opposite No. 80, cor. Willow-W-318.

Marlboro St. opposite No. 59-W-319.

Marlboro St. opposite No. 47-W-320.

Marlboro St. opposite No. 20-W-321.

Marlboro St. opposite No. 12-W-322.

Marlboro St. opposite No. 569-W-302.

Marlboro St. opposite No. 601-W-303.

Marlboro St. opposite No. 637-W-304.

Marlboro St. near Branch bridge-W-305.

Marlboro St. opposite No. 666—W-306.

Marlboro St. opposite No. 678-W-307.

Marlboro St. opposite No. 698-W-308.

Martin St. opposite No. 29-W-371.

Maple St. opposite No. 21-E-181.

Maple St. near Washington.

McKinley St. opposite No. 28, cor. Fairview-W-83.

McKinley St. opposite No. 20-W-84.

Mechanic St. opposite No. 67-W-177.

Mechanic St. opposite No. 51-E-207.

Mechanic St. opposite No. 29-E-206.

Mechanic St. opposite No. 10-E-209.

Middle St. opposite No. 17, cor. Centre-W-181.

Monadnock St., cor. South.

Myrtle St. opposite No. 37-W-315.

Myrtle St. at Foster St.-W-316.

North Lincoln St. opposite No. 24-E-98.

North Lincoln St. opposite No. 115-E-243.

North St. opposite No. 186-W-141.

North St. opposite No. 168-W-142.

Norway Ave. opposite Overall Shop-E-213.

Page St. opposite No. 29-E-117.

Page St. opposite No. 58-E-140.

Park Ave. opposite No. 5, cor. West-W-54.

Park Ave. opposite No. 10, cor. Burr Ave.-W-55.

Park Ave. opposite No. 20-W-56.

Park Ave. opposite No. 25-W-57.

Park Ave. opposite No. 35, cor. Russell-W-58.

Park Ave. opposite No. 42-W-59.

Park Ave. opposite No. 49, cor. Pine Ave.-W-60.

Park Ave. opposite No. 63-W-61.

Park Ave. opposite No. 74-W-62.

Park Ave. opposite No. 84, cor. Arch-W-63.

Park Ave. at Wheelock Park-W-64.

Park Avc. at Ladies' Park—W-65.

Park Ave. beyond Ladies' Park-W-66.

Park Ave., beyond W-66.

Park Ave. near Pine Bank St.

Park Ave., cor Arlington.

Park Ave., cor Stanhope St.

Park Ave. beyond Stanhope Ave.

Park St. opposite No. 26, cor. Wilder-W-93.

Pearl St. opposite No. 30-W-113.

Pearl St. opposite No. 78, at R. R.-W-114.

Pearl St. opposite No. 113-W-115.

Pearl St. opposite No. 162-W-116.

Pearl St. near No. 210-W-30.

Pearl St. opposite No. 235-W-29.

Pearl St. opposite No. 266, cor. Crescent-W-28.

Pearl St. opposite No. 315, cor. Wood-W-27.

Pearl St. opposite No. 339, cor. Wagner-W-364.

Pearl St. opposite No. 351-W-26.

Pearl St. corner Island.

Pine St. opposite No. 33-E-195.

Pine Ave. opposite No. 16, cor. Wheelock-W-75.

Pine Ave. opposite No. 17-W-76.

Pine Ave. opposite No. 29-W-77.

Pine Ave. opposite No. 45-W-78.

Pleasant St. opposite No. 28-E-205.

Portland St., corner Woodburn.

Portland St. corner River.

Prescott St. opposite No. 28.

Probate St. opposite No. 32-E-260.

Proctor Ct. opposite No. 29-W-333.

Prospect St. opposite No. 25-W-139.

Prospect St. opposite No. 39-W-369.

Prospect St. opposite No. 65, cor. Forest-W-163.

Ralston St. opposite No. 57-W-4.

Ralston St. opposite No. 29, cor. Davis-W-3

Railroad St. opposite No. 110 yard, cor. Harrison-E-54.

Railroad St. opposite No. 110 office-E-53.

Railroad St. opposite No. 92, cor. 93d-E-52.

Railroad St. opposite No. 61-E-57.

Railroad St. opposite No. 48-E-58.

Railroad Sq. Abbott Grocery-W-194.

Rear city hall—E-212.

Rear Water Works Office-E-214.

Richardson Ct. opposite No. 29-W-117.

River and Leverett Sts. opposite No. 49-W-98.

River and Putnam Sts.-W-354.

River St. opposite No. 65-W-378.

Riverton St. opposite No. 1-W-257.

Riverton St. opposite No. 15, cor. Kenworth Ave. - W-258.

Roosevelt St., cor. Fairview St.

Roxbury Court opposite No. 27.

Roxbury St. opposite No. 324, cor. Oak-E-94.

Roxbury St. opposite No. 299, cor. N. Lincoln-E-91.

Roxbury St. opposite No. 270, cor. Grant-E-90.

Roxbury St. opposite No. 248, cor. Douglass-E-87.

Roxbury St. opposite No. 229, cor. Probate—E-S6.

Roxbury St. opposite No. 212, cor. Beech-E-85.

Roxbury St. opposite No. 200, cor. Edwards-E-84.

Roxbury St. opposite No. 179, cor. Dover-E-81.

Roxbury St. opposite No. 163, cor. Gurnsey-E-80.

Roxbury St. opposite No. 147, cor. Franklin-E-79.

Roxbury St. opposite No. 130, cor. Harrison—E-76.

Roxbury St. opposite No. 87, cor. Norway Ave. & Roxbury Ct. —E-74.

Roxbury St. opposite No. 337, cor. Terrace—E-258.

Roxbury St. opposite No. 369, cor. Reservoir—E-95.

Roxbury St. opposite No. 403--E-96.

Roxbury St. opposite No. 115-E-75.

Roxbury St. opposite No. 65—E-73.

Roxbury St. opposite No. 43—E-72.

Rule St. opposite No. 11-E-254.

Rule St. opposite No. 37-E-255.

Russell St. opposite No. 58, cor. Roosevelt-W-80.

Russell St. opposite No. 41-W-79.

Russell St. opposite No. 17, cor. McKinley-W-74.

School St. opposite No. 155-W-122.

School St. opposite No. 142, cor. Leverett-W-121.

School St. opposite No. 128-W-120.

School St. opposite No. 102, cor. Castle-W-119.

School St. opposite No. 73, cor. Summer—W-111.

School St. opposite No. 54—W-110.

School St. opposite No. 27, cor. Winter-W-108.

South St. opposite No. 23—W-271.

South St. opposite No. 45—W-272.

So. Lincoln St. opposite No. 25-E-92.

So. Lincoln St. opposite No. 60-E-93.

So. Lincoln St. opposite No. 82, cor. Church-E-39.

So. Lincoln St. opposite No. 103-E-37.

So. Lincoln St. opposite No. 139-E-35.

So. Lincoln St. opposite No. 171-E-34.

St. James St. opposite No. 25, at R. R. (siding)-E-225.

Sullivan and Giffin Sts.-E-161.

Sullivan St. opposite No. 31-E-244.

Sullivan St. opposite No. 54-E-162.

Sullivan St. opposite No. 77-E-163.

Sullivan corner Concord Road—E-256.

Summer St. opposite No. 21.

Summer St. opposite No. 33, cor. Middle-W-182.

Summer St. opposite No. 53-W-112.

Spring St. opposite No. 47, cor. Town-E-121.

Spring St. opposite No. 26-E-124.

Spring St. opposite No. 77—E-120.

Spruce St. opposite No. 153—W-348.

Taylor St. opposite No. 26—E-123.

Taylor St. opposite No. 42, cor. Town-E-122.

Terrace St. opposite No. 53—E-182.

Union St. opposite No. 29—E-135.

Union St. opposite No. 54—E-203.

Union St. opposite No. 79, cor. Elm—E-202.

Union St. opposite No. 95—W-172.

Valley St. opposite No. 76, cor. Fowler—E-44.

Valley St. opposite No. 48, cor. Kingsbury-E-43.

Valley St. opposite No. 19-E-42.

Vernon St. opposite No. 12-E-215.

Vernon St. opposite No. 23, cor. Elm—E-216.

Vernon St. rear Fire Station-E-218.

Vernon St. opposite No. 39-E-219.

Washington Ave. opposite No. 41—E-173.

Washington St. at Beaver-Brook Bridge.

Washington St. opposite No. 573, cor. Concord-E-164.

Washington St. opposite No. 562-E-165.

Washington St. opposite No. 546-E-166.

Washington St. opposite No. 531—E-167.

Washington St. opposite No. 519—E-168.

Washington St. opposite No. 503-E-169.

Washington St. opposite No. 490-E-170.

Washington St. opposite No. 469, cor. Giffin-E-171.

Washington St. opposite No. 443-E-172.

Washington St. opposite No. 421, cor. George—E-155.

Washington St. opposite No. 391, cor. Wright-E-154.

Washington St. opposite No. 385-E-153.

Washington St. opposite No. 348, cor. Washington Ave.-E-152.

Washington St. opposite No. 323-E-148.

Washington St. opposite No. 301—E-147.

Washington St. opposite No. 281-E-146.

Washington St. opposite No. 273, cor. Maple & Cottage—E-145.

Washington St. opposite No. 257-E-142.

Washington St. opposite No. 242—E-141.

Washington St. opposite No. 224, cor. High & Greenlawn— E-138.

Washington St. opposite No. 203-E-137.

Washington St. opposite No. 190, cor. Cross—E-134.

Washington St. opposite No. 168—E-133.

Washington St. opposite No. 155, cor. Pine-E-132.

Washington St. opposite No. 140, cor. Union—E-131.

Washington St. opposite No. 124, eor. Beaver-E-130.

Washington St. opposite No. 106-E-129.

Washington St. opposite No. 90, cor. Mechanic-E-128.

Washington St. opposite No. 79, cor. Taylor-E-127.

Washington St. opposite No. 64—E-126.

Washington St. opposite No. 54, cor. Spring—E-125.

Water St. opposite No. 399.

Water St. opposite No. 331, cor. Eastern Ave.—E-29.

Water St. opposite No. 309, cor. S. Lincoln-E-28.

Water St. opposite No. 284, eor. Fairfield Ct.—E-27.

Water St. opposite No. 256, cor. Valley—E-26.

Water St. opposite No. 224-E-25.

Water St. opposite No. 206, cor. Carpenter-E-22.

Water St. opposite No. 181-E-21.

Water St. opposite No. 151, at R. R.—E-20.

Water St. opposite No. 141, at R. R. crossing-E-19.

Water St. opposite No. 131, at R. R.—E-18.

Water St. opposite No. 109, cor. Grove-E-17.

Water St. opposite No. 87-E-16.

Water St. opposite No. 63, cor. Willow-E-7.

Water St. opposite No. 32-E-5.

Water St. opposite No. 21-E-4.

Water St. opposite No. 7, cor. Main-E-6.

Water St. opposite No. 354, cor. Wilber-E-30.

West St. opposite No. 37-E-226.

West St. opposite No. 52, cor. St. James-E-223.

West St. opposite No. 63-E-222.

West St. opposite No. 78—E-221.

West St. opposite No. 86—E-220.

West St. opposite No. 100-W-190.

West St. opposite No. 111, cor. School-W-107.

West St. opposite No. 129—W-345.

West St. opposite No. 136, cor. Colorado—W-106.

West St. opposite No. 151-W-105.

West St. opposite No. 159, cor. Wilder—W-89.

West St. opposite No. 171—W-88.

West St. opposite No. 191-W-87.

West St. opposite No. 194-W-118.

West St. opposite No. 209, cor. Ashuelot-W-86.

West St. opposite No. 219, opposite (F. & C.) Woolen Mill—W-85.

West St. opposite No. 254, cor. Island-W-90.

West St. opposite No. 281-W-38.

West St. opposite No. 293—W-39.

West St. opposite No. 322-W-40.

West St. opposite No. 335, cor. Richardson Ct.-W-41.

West St. opposite No. 366, cor. Pearl-W-42.

West St. opposite No. 382-W-43.

West St. opposite No. 424, cor. Avon-W-44.

West St. opposite No. 465-W-45.

West St. opposite No. 481-W-46.

West St. opposite No. 507, cor. Fenway Rd.—W-47.

West St. opposite No. 539-W-49.

West St. opposite No. 532-W-48.

West St. opposite No. 545, cor. McKinley-W-50.

West St. opposite No. 563-W-51.

West St. opposite No. 569—W-52.

West St. opposite No. 586, cor. May & Pitcher-W-53.

West St. opposite No. 600, cor. Blossom-W-373.

Wilcox Terrace opposite No. 24-W-367.

Wilder St. opposite No. 32-W-91.

Wilder St. opposite No. 64-W-92.

Wilford St. opposite No. 22—E-151.

Wilford St. opposite No. 40, cor. Greenwood-E-252.

Willow St. opposite No. 38—E-9.

Willow St. opposite No. 19, cor. Willow Ct.—E-8.

Willow St. opposite No. 58—E-257.

Willow Court opposite No. 19.

Wilson St. opposite No. 6-W-208.

Wilson St. opposite No. 91-W-216.

Winchester St. opposite No. 9-W-334.

Winchester St. opposite No. 27-W-335.

Winchester St. opposite No. 51, cor. Wilson-W-336.

Winchester St. opposite No. 81, cor. Blake—W-337.

Winchester St. opposite No. 107, cor. Madison—W-338.

Winchester St. opposite No. 136, cor. Ralston—W-5.

Winchester St. opposite No. 153, cor. Butler Ct.—W-6.

Winchester St. opposite No. 176, at R. R.—W-9.

Winchester St. opposite No. 204, cor. Winchester Ct.—W-12.

Winchester St. opposite No. 232—W-13.

Winchester St. opposite No. 332-W-16.

Winchester St. opposite No. 343-W-17.

Winchester St. opposite No. 275—W-14.

Winchester St. opposite No. 297-W-15.

Winchester St. opposite No. 363-W-18.

Winchester St. opposite No. 391-W-19.

Winchester St. opposite No. 411-W-20.

Winchester St. opposite No. 429-W-21.

Winchester St. opposite No. 451-W-22.

Winchester St. opposite No. 471-W-23.

Winchester St. opposite No. 489-W-24.

Winchester St. opposite No. 513-W-25.

Winchester Ct. opposite No. 20-W-10.

Winchester St. opposite No. 42-W-11.

Wilber St. opposite No. 18.

Wilber St. opposite No. 31-E-38.

Wilber St. opposite No. 53-E-263.

Wilber St. opposite No. 97-E-31.

Winter St. opposite No. 67-W-184.

Winter St. opposite No. 45, cor. Middle-W-183.

Woodburn St. opposite No. 21.

Woodburn St. opposite No. 75-W-134.

Woodburn St., corner Linden—W-133.

Woodburn St. corner Perham St.—W-353.

Woodbury St. opposite No. 22-E-246 1st.

Woodbury St. opposite No. 36-E-250 2nd.

Wright St. opposite No. 26.

Wyman Way opposite No. 28.

Total number 623.

LOCATION OF 250 CANDLEPOWER LIGHTS

Railroad St. opposite No. 18.

Main St. opposite No. 289 (Hospital Entrance).

Total number 2.

LOCATION OF 600 CANDLEPOWER LIGHTS

Federal St. corner Lamson.

Main St. north corner Marlboro St.

Main St. south corner Marlboro St.

Main St. near Catholic Church.

Total number 4.

LOCATION OF 1000 CANDLEPOWER LIGHTS

Court St., 3 posts.
Washington St., 4 posts.
West St., corner Federal, 1 post.
Church St., 2 brackets.
Roxbury St., 1 post.
Winter St., 1 bracket.

Total number, 9 posts, 3 brackets.

LOCATION OF 1500 CANDLEPOWER LIGHTS

Central Square, 9 posts. Common, 4 posts. Main St., 20 posts.

Total number, 33.

Total number of lights—all sizes—674.

ILLUSTRATED DEVELOPMENT OF BUSINESS SECTION



A CHRONOLOGICAL RECORD OF EVENTS

PERTAINING TO THE GROWTH AND DEVELOPMENT OF THE

BUSINESS SECTION OF KEENE, INCLUDING CENTRAL SQUARE AND VICINITY, FROM THE EARLY SETTLEMENT OF UPPER ASHUELOT.

ILLUSTRATED BY MAPS SHOWING ITS GROWTH AT VARIOUS

PERIODS AND INDICATING BY DOTTED LINES, FOR COMPARISON, THE BOUNDARIES OF CENTRAL SQUARE AND RADIATING STREETS AS OCCUPIED AT THE PRESENT TIME.

COMPILED FROM THE PROPRIETORS RECORDS, TOWN AND CITY RECORDS, THE ANNALS OF KEENE BY SALMA HALE, HISTORY OF THE TOWN OF KEENE BY GEN. S. G. GRIFFIN, COUNTY AND PROBATE RECORDS, ETC.

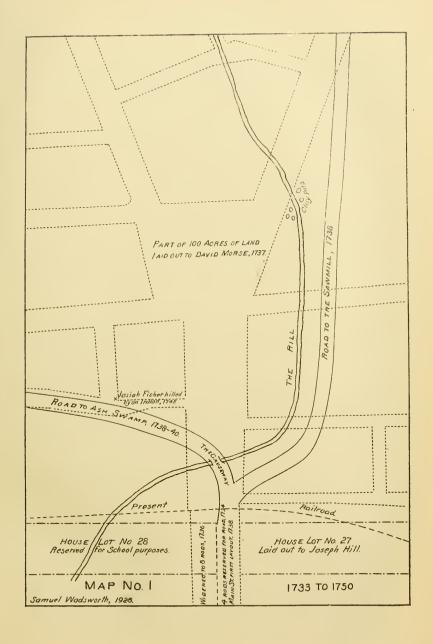
BY SAMUEL WADSWORTH, 1928.

1733.—On April 20, a committee was appointed by the House of Representatives of the Province of Massachusetts, to which this part of New Hampshire was supposed to belong, and approved by Gov. Belcher and the Council, to lay out two townships on the Ashuelot river above Northfield.

1734.—On Feb. 21, a return was made by the committee of a plat of two townships, each of the contents of six miles square, on each side of the Ashuelot river. On March 1st the committee was requested to lay out houselots in said towns, and reported on June 17 a plat of fifty-four lots of eight acres each, laid out in Upper Ashuelot, in the most

convenient place for building. The lots were numbered from one to fifty four, and were on each side of a four rod road, which is now the east half of our Main street. On June 26 the lots were assigned to the several grantees, the most northerly lot on the east side of the road being No. 27 and laid out to Joseph Hill, and lot No. 28 on the west side reserved for school purposes. The north line of lot 28 was where the south foundation of the former passenger station of the Cheshire railroad stood.

- 1736.—On October 1, the road between the house lots was widened by the proprietors from four to eight rods, by taking a strip four rods in width from the east end of the west tier of lots. The owners were reimbursed by having a strip of the same width added to the west end of their lots. To this action we are indebted for our present broad and beautiful Main street.
- 1737.—A division of one hundred acre lots was made, the first selection falling to David Morse, whose tract included a large part of the present Central Square and upper Main street, as well as the larger part of the compact part of the city northerly to Cross street.
- 1738.—A road was laid out from the southerly part of the town, passing between the house lots, and continuing northerly to the site chosen for a sawmill on Beaver brook. This was the first road formally laid out and recorded in Upper Ashuelot, and although not recorded by courses, there is evidence that it turned to the east at the north end of the house lots and followed the higher land between the small brook which then ran across Main street north of the present railroad, and Beaver brook, entering the present line of Washington street near Cross street.



- 1740.—About this time, or possibly in 1738 or 1739, a road was opened for travel from the north side of the house lots, crossing the small brook at the "causeway," thence turning westerly, nearly on the course shown on map No. 1, and running to Ash Swamp. That road entered the present line of West street nearly opposite School street, and from that point a road was laid out at the same time, or soon after, in a northerly direction, substantially where School street is, and continuing up the Ashuelot river. That road was for many years the only route from Keene to Surry and beyond. A part of the road from the causeway westerly was afterwards called Poverty Lane.
- 1745.—On July 10, Deacon Josiah Fisher was killed by an Indian on the north side of Poverty Lane, or near the north line of the present Lamson street, where the Griffin block now stands.
- 1747.—On account of the hostility of the Indians, the town was abandoned, the inhabitants returning to Massachusetts. It contained thirty one dwelling houses, several barns, a fort, a meeting house, saw and grist mill. All were burned by the Indians except four houses, one barn and the mills. Map No. 1 shows the beginning of the development of Central Square and vicinity during the above period.
- 1750-51.—Peace having been restored, the settlers began to return to the township. The exact date of the first arrivals is not known, but was during the years 1750 or 1751.
- 1753.—The town, heretofore called Upper Ashuelot, was incorporated under the name of Keene, the charter being granted on the eleventh day of April.
- 1754.—Prior to the burning of the town by the Indians, meeting houses had been erected in two localities. The first was built in 1737, and not completed, on the lot set aside for the purpose by the committee of 1734, immediately south of house lot No. 54, on the west side of Main street. That was on the site now occupied by the late residence of Elisha F. Kane, No. 441. The first burial ground, contain-

ing the remains of some of the earliest settlers, was located on the same lot. In 1741 the building was moved to a small eminence near the middle of the main street, nearly opposite the present location of the old Gen. James Wilson house, No. 129. The building was shingled, glass set and otherwise improved. The roadway in use at that time was on the east side of the building.

When the inhabitants returned and built new houses there was a demand for public worship and a temporary building of slabs, with an earth floor, was built on the west side of the main street near where the former Appleton house, now the Catholic parsonage, No. 173, now stands. In 1754 a new meeting house was built "on the road that goeth from the town street to the mills, on the highest ground between the causeway by William Smeeds and the bridge by the clay pits." This location was near where the soldiers monument now stands, and the meeting house was probably the first building erected between the present railroad and the north side of Central Square. Rev. Ezra Carpenter was the pastor.

This road was evidently a new road by a more direct route to the sawmill, via the present course of Washington street, although not formally laid out until several years later. On March 5, appears the first layout of a road to Ash Swamp, although that road had been travelled since 1738 or 1740. The easterly end of that road was called "Poverty lane." The new meeting house being set on the "highest ground" calls attention to the topography of that section at that time. From the small elevation that then stood on Main street and to which the first meeting house was moved in 1741, there was a downward slope, northerly, to the "Causeway," from thence rising in a much steeper grade than at present to the location of the new meeting house, then sloping downward to the bridge over the brook that flowed across the road a little north of the present city hall. From there the brook flowed in a southerly direction, near the rear of the present business blocks, and again crossed the road at the causeway and continued in a south-westerly direction to Ashuelot river. The bed of the book at the causeway, which was on Main street nearly opposite the Sentinel building, was so low that a person of average height could stand erect under the bridge. Recent excavations have shown that the top of the bridge was several feet below the present grade of Main street at that point.

West of the eauseway, along the brook, was a tract of low land, later called "Mr. Richardson's meadow," and on the east, between the present Roxbury and Church streets, and south of the latter, was a swamp or quagmire, which with the causeway overflowed during freshets and necessitated the use of boats. On each side of the brook near where the city hall now stands were some clay pits, owned by the town and annually rented to the highest bidder for the purpose of making brick. William Smeed lived on the east side of Main street a little south of the present railroad tracks, where Dr. Twitchell later had his residence. The Boston & Maine roundhouse was afterwards built on the site and is now used for a garage.

1761.—The Reverend Clement Sumner was settled by the town as minister of the church.

On Sept. 28, the selectmen laid out a road from the "North end of the street by the causeway by the crotch of the roads and running northerly to the sawmill, and beyond. This is the first recorded layout of the upper end of Main street, the east side of Central Square and Washington street. It was laid eight rods wide to the north side of David Morse's one hundred acre lot, which was in the vicinity of Cross street, and then followed the line of the old road, four rods wide to the sawmill, which was located on Beaver brook some thirty or forty rods north of the present location of Giffin Street.

1770.—Capt. Josiah Richardson moved to Keene from Leominister, Mass. and purchased all the land lying west of the

Main street and the road to the sawmill, northerly of house lot No. 28, and south of the present line of Mechanic street. This included the greater part of Central Square. He erected a building on the north side of 'Poverty lane,' about where St. James Parish house now stands, where he kept a store and tayern.

- 1771.—Benjamin Hall bought of Abner Sanger the land on the east side of the roads. Mr. Hall's land extended from near the present line of Beaver street, southerly, to near the location of Water street, he having bought, in 1861, of William Smeed, six lots on the east side of Main street. His son Dr. Zilba Hall subsequently kept a tavern in the Smeed house just south of the present railroad.
- 1772.—Rev. Clement Sumner was dismissed as pastor of the church. During the succeeding seven years no pastor was settled in the town.
- 1773.—Josiah Richardson applied to the town and was given permission to change the course of the easterly end of the road to Ash Swamp, or "Poverty lane," as it was then called, to run in a straight course from near where School street is now to the meeting house. This established the first road on the line of our West street. The Rev. Aaron Hall, who was settled as pastor of the church a few years later, built his house on the north side of this road, where the Keene Public Library now stands. Having the meeting house and pastor's house on the same road caused it to be named Piety lane. It was afterwards named Pleasant street.

Capt. Richardson erected a new dwelling house and tavern on that street, the building remaining in the same location for about 120 years, and was the same building that was removed to permit the erection of the Y. M. C. A. building in 1893. About the same time Capt. Richardson erected a building for a store at the corner of Main and West streets ,which was the first building to occupy the site of the present Elliot building, or St. John's block.

1775.—About this time the first mention is made of the "Green," which was the name given to the open space on the "town street" (Main street), south of the meeting house. It was used as a parade ground. One or two small detached houses are mentioned at this time as standing on either side of the "Green," but by whom built or for what purpose does not appear.

1778.—Benjamin Hall sold to Dr. Gideon Tiffany land on the east side of the road, east of the meeting house and north of the south line of the Cheshire House property. This was the land later known as the Edwards farm. Rev. Aaron Hall was settled by the town as pastor of the church.

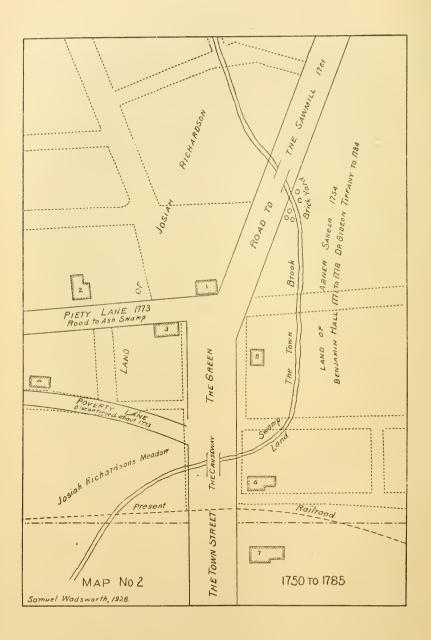
1780.—Dr. Ziba Hall was succeeded as tavern keeper by Aaron and Luther Emes. Their tavern was on the east side of Main street just south of the present railroad.

1784.—A committee was appointed by the town to sell the old meeting house and see about building a new one, to be located a little north and west of the old one.

1785.—A road was laid out by the Court from the Keene meeting house to Surry, and beyond. It was "measured along the present road leading to Surry," which was by the way of Pleasant (West) and School streets, Court street as now travelled not having then been opened. The town purchased of Josiah Richardson and Benjamin Hall one acre of land "a little north of the Meeting house" upon which the "Gaol" was built. This was the lot at the corner of Mechanic street. A wooden jail was built which was replaced in 1833 by one of granite, which stood until the jail at the upper end of Washington street was built in 1884. After the jail was built the road to the sawmill was called Prison street. The former jail, prior to 1785, had been located on Main street.

Lemuel Chandler and William McClellan bought one hundred acres or more of land east of the common and upper Main street, later known as the Edwards land. Asa Dunbar bought of Aaron Emes the lot on the west side of Main street just south of the former passenger station, upon which he erected a tavern, which he kept, and his widow Mary Dunbar, until sold to Daniel Watson in 1795. The building is the same now standing on the premises and occupied by the Crystal Cafe.

Lemuel Chandler sold to Aaron and Luther Emes five acres of land on the east side of the street, where the City Hall is now, but extending easterly to the meadow.



REFERENCES TO MAP NO. 2, 1750 TO 1785

- Meetinghouse, erected in 1754, completed in 1761.
 Capt. Josiah Richardson's house and tavern, built about 1773.
- Richardson's store, 1773, probably moved here from No. 4. 3.

4. Richardson's first store, built about 1770.

5. A one story frame building for stores. 6. Moses Johnson's house and store.

- House of William Smeed, 1754, afterwards occupied as a tavern by Dr. Ziba Hall, and later by Aaron and Luther Emes.
- 1786.—The town purchased of Capt. Josiah Richardson, for twenty pounds, about one acre of land north and west of the Meeting house, bounded south and east on the roads and on the west by Mr. Richardson's garden. The new meeting house was built on this land, a little north and west of the old one. It was a building seventy by fifty feet in size, with the longest side towards the south. It had a belfry and steeple on the west end, a porch on the east end. but the main entrance was in the middle of the south side. It was "raised" from June 28 to 30. The land which the town purchased, together with the roads on the south and east, was called the Meeting house Common and comprised the larger part of our Central Square. Lemuel Chandler built and opened a new tavern, called the Chandler House, which was the first building erected on the site of the present Cheshire House. Benjamin Hall sold to Thomas Wells a small lot of land south of the Chandler House, upon which Wells built a small store and shop.
- 1787.—William Lamson came to Keene and established a tannery on land of Josiah Richardson on the west side of Main street, although the conveyance of the land was not made until 1791. Stephen Chase, a blacksmith, bought of Lemuel Chandler and Aaron Emes two lots on the east side of the street, where the High School now stands, and built a house and blacksmith shop on the premises.
- 1788.—The new meeting house having been completed for use. the former building was offered to the county for a Court house, provided they would move it to the north-west corner of the common and allow the town to use it for town

meetings, etc. It was located in what is now the middle of the roadway to Court street, nearly opposite the Bullard & Shedd drug store, no road to the north having been laid out at that time. Benjamin Hall sold to Luther Emes his land on the east side of Main street south of the south line of the Chandler House land.

- 1789.—On October 10, Josiah Richardson conveyed to 29 grantees a strip of land 252 feet long and 10 feet wide, situated northerly of the new meeting house, upon which horse sheds had been built. They were built about where the front of Balls block and the First Church building now stands, extending west to the line of the court house and east nearly to Prison street. The grantees were as follows: Isaac Wyman, Jr., Gentleman, Asa Ware, Gent., Joseph Wilson, Gentleman, Thomas Baker, Esquire, Simeon Clark, Ycoman, Gersham Howe, Blacksmith, John Balch, Jr., Yeoman, William Bragg, Blacksmith, Thadeus Metcalf, Yeoman, Ezra Harvey, Yeoman, John Balch, Yeoman, Jesse Hall, Husbandman, Abiathor Pond, Yeoman, Luther Bragg, Blacksmith, Abijah Metcalf, Husbandman, Royal Blake, Husbandman, Reuben Daniels, Husbandman, Jesse Clark, Miller, Daniel Kingsbury, Gentleman, Timothy Ellis, Gentleman, Davis Howlett, Gentleman, Isaac Griswold, Gentleman, Abraham Wheeler, Jr., Gentleman, Abram Wheeler, Husbandman, James Wright, Gentleman, Ephraim Wright, Yeoman, William Wood, Husbandman, David Wilson, Gentleman, James Osgood, Yeoman, all of Keene in the County of Cheshire aforesaid.
- 1790.—Lemuel Chandler having died, the Chandler House was sold to Joseph and William Russell who kept it as a tavern until 1795.
- 1791.—The office of the New Hampshire Recorder, a newspaper established in 1787 and having previously occupied a building on the west side of Main street near where Mr. Wallace E. Mason now lives, was moved to a building south of the Chandler house. Post offices and post routes were estab-

lished by the state, and Josiah Richardson was appointed postmaster for Keene, the office being in his tavern on the site of the present Y. M. C. A. building. William Lamson purchased of Josiah Richardson a lot four by ten rods in size on the west side of Main street, where he had established, in 1787, his tannery business.

- 1792.—The first church bell to be used in Keene was purchased by the town and placed in the belfry of the new meeting-house. Daniel Watson bought of Josiah Richardson a lot eight by ten rods in size on the west side of Main street, which included all the land between the present Elliot block and the former Five Cent Savings Bank building, now Whipples. He built a shop for his own use as a sadler at the southeast corner, where the Wright block now stands, and conveyed the remainder to Moses Johnson. A store building had been previously built on the premises, which was the first building to stand on the site of the Buffum block, also a dwelling house had been built in the rear. Thomas Wells sold to Moses Johnson his land and building south of the Chandler House.
- 1793.—Josiah Richardson sold to the town of Keene "a piece of land sufficient to set a new schoolhouse upon in the Center School District, anywhere on the front side of Prison street north of the brook. To be set as near where the old schoolhouse stood as convenient." This location was where the Warren block now stands, and the record shows that a schoolhouse had previously occupied nearly the same site.
- 1794.—The town purchased a larger bell, weighing one thousand pounds, for the meetinghouse, also engaged Luther Smith, a clockmaker of Keene, to make a clock for the same to cost thirty six pounds, sterling. The clock was made and placed in position but there has been some doubt expressed whether it was mounted as a tower clock or for the interior. Recently discovered records have proved that it was mounted in the tower and had one exterior dial on the south side of the belfry. During the latter part of this year

or the first of 1795, the first United States postoffice was established in Keene. As a Bullard was appointed postmaster and the office was in his Coffee house which stood on the south corner of the present Dunbar and Main streets. At that time the principal stores and shops in Keene were on the east side of Main street between the Eagle Hotel and Water street, and that section was called Federal Row. Stephen Chase sold his land and buildings, where the High School lot is now, to James Wyman.

1795.—Dr. Thomas Edwards purchased the tavern formerly ealled the Chandler House and occupied it for several years. It was called Dr. Edwards' tavern. His wife was Matilda, sister of Lemuel Chandler. He also purchased the Peter Chandler farm of about one hundred acres, lying east of the common and on both sides of the present Roxbury street, which was then only a lane leading to the farm lands lying east, and to Dr. Edwards' house which was built soon after. The street was not laid out as a public highway until 1806. Daniel Watson bought of Mary Dunbar her tayern and land on the west side of Main street. This was part of the original lot No. 28, immediately south of the present railroad. It was occupied by Daniel Watson as his residence until his death in 1837. Dr. Thaddeus Maccarty bought the land and buildings, erected by Stephen Chase, where the High School lot is now. Peleg Sprague built a house on west side of Main street later Laton Martin's.

1796.—A new court house was crected by the county at the northwest corner of the common, or near the site of the old one, the former meeting house. It was also used by the town for its meetings, in consideration of allowing the county to locate the building on town land. A new road to Surry and Walpole was laid out this year from Pleasant street, where the Russell block now stands, and over the land now occupied by the buildings on the west side of Central Square, passing west of the new court house, an so on until it met the former road via of Pleas-

ant (West) and School streets. This was the first road travelled on or near the present line of the south end of Court street. The court house then stood in a direct line with the middle of Court street, as it now runs. The old court house, the former meeting house, was sold to Eliphalet Briggs and Silas Angier who moved it to the west side of Prison (Washington) street where the house of Mrs Pollard now stands. It was fitted as a two tenement house and occupied as such for about forty years when it came into the possession of John H. Fuller, a wool merchant, who divided it and moved the south half to what is now Railroad square for use as his wool house. It still stands there and is the southeasterly building occupied by J. Cushing & Co., grain merchants. The north half was sold in 1856 to H. T. H. Pierce who resided in it for several years when he moved it to the south side of Maple street and built the brick house now occupied by Mrs. Pollard. No. 256 Washington street. The old building still stands at No. 26 Maple street and, with the Cushing building, form the two halves of the old meeting house that was erected on the common upwards of 175 years ago.

- 1797.—Moses Johnson bought of Luther Emes all the land on the east side of Main street between Dr Edwards' line and house lot No. 27, or the lot on which was the tavern formerly occupied by Dr. Ziba Hall, and later by Aaron and Luther Emes. A building stood on the premises that had been occupied by Johnson as a dwelling and store, on the site of the present Gurnsey block. Dr. Thomas Edwards sold to Solomon Woods a small lot of land on the east side of the common on which stood a blacksmith shop, where the City Hall now stands.
- 1798.—Samuel Dinsmoor moved to the house of Moses Johnson mentioned above. His law office was for a time in the building south of Dr Edwards' tavern, but he later sueceeded Judge Daniel Newcomb in his office which stood

south of Dinsmoors residence, where the present railroad tracks are.

1799.—William Lamson purchased a strip of land on the west side of Main street as an addition to his tannery lot. John Prentiss established the New Hampshire Sentinel. office was at first in a building on lower Main street, but later in the same year he moved to the building south of Dr. Edwards' tayern. The Third New Hampshire Turnpike was chartered, running from Bellows Falls, Vermont, to Townsend, Mass. Its route through Keene was via the Walpole road and along the present Court street to the common, and thence by Main street and the Marlboro road. It was laid out on the west side of the court house the same as the former road. Dr. Daniel Adams succeeded Asa Bullard as postmaster, and moved the office to his residence on Main street where Charles C. Beedle now resides, No. 324. Abel Wilder bought of Josiah Richardson the land at the corner of the common and Prison streets. A house had recently been built on the premises which faced to the east on Prison street, a little north of the common. The house was said to have been the best in town at that time. It was afterwards turned one quarter round to the north line, facing the common, and was the same building, belonging to Elbridge Clarke, that was burned in the fire of 1880. Abel Wilder built soon after a frame house immediately north of the latter, or near the present location of house No. 18. That house was burned in 1846. Dr. Thomas Edwards conveyed to Amasa Allen a small lot of land on the east side of the common, where Allen erected a building for a store, the first building to occupy the site of the present Colony block. It was occupied by Allen & Bond.

1800.—William Lamson bought an additional strip of land one rod in width on the south side of his tannery lot on the west side of Main street. At this time David Forbes had a law office on the east side of the common immediately north of the store of Allen & Bond, and farther north or

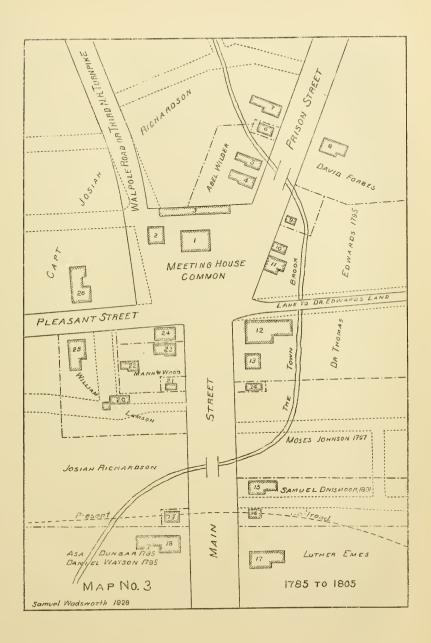
- about where the city hall now stands was a blacksmith shop owned by Joseph Dorr and occupied by Towns & Wright.
- 1801.—William Lamson bought of Josiah Richardson land on the west side of his tannery property extending to the south side of Pleasant street, on which he afterward built his dwelling house. Samuel Dinsmoor bought of Moses Johnson the house and lot on the east side of Main street where he had resided since 1798.
- 1802.—John G. Bond succeeded Dr. Adams as postmaster and the office was moved to the store of Allen & Bond on the east side of the common. The Branch Turnpike was chartered this year, running from the common in Keene to Fitzwilliam. Moses Johnson sold his property on the west side of Main street to Daniel Watson, James Mann and John Wood. Watson soon sold his interest to his partners and the firm of Mann & Wood was formed, occupying the former store of Moses Johnson on the site of the Buffum block.
- 1803.—The Cheshire Bank, the first bank established in Keene, was incorporated this year. The Dr. Maccarty estate on the east side of Prison street was sold to David Forbes. Josiah Richardson sold to Nathaniel Briggs a lot on the west side of Prison street, next north of the schoolhouse, where he built a house.
- 1804.—The Cheshire Bank bought of Josiah Richardson a lot of land on the west side of Main street, next north of Daniel Watsons, and erected a building for banking purposes. It stood on the site now occupied by the railroad tracks. William Lamson built his dwelling house which formerly stood on West street where the postoffice is now located. Roxbury street was first laid out this year but discontinued in 1805.
- 1805.—The Cheshire Turnpike, running from the common in Keene to Surry, on the east side of Ashuelot river, and thence to Drewsville and Charlestown, was chartered this year. The course from the common was the same as the

road laid out in 1796. Moses Johnson sold to Mann & Wood his remaining land on the east side of Main street, between that of Dr. Edwards and Samuel Dinsmoor, and Mann & Wood sold the south half of the same to John G. Bond. In the early part of this (19th) century the course of the Town brook was probably changed to run into Beaver brook as it now does, instead of crossing Main street at the Causeway and running to Ashuelot river as formerly. The work of making it a covered drain was probably commenced about this time, and continued as required. It has been wholly covered through this section of the town for nearly seventy years.

REFERENCES TO MAP NO. 3, 1785 TO 1805.

No.

- 1. Meetinghouse, built in 1786.
- 2. Court House and Town Hall. Old meetinghouse moved here in 1788. New Court House erected in 1796. Old building moved to Washington street.
- 3. Horse sheds, built in 1789.
- 4. Dwelling of Abel Wilder, built about 1800.
- 5. House built by Abel Wilder.
- 6. Schoolhouse in Central district, built in 1793 on or near the site of a former school building.
- Residence of Nathaniel Briggs, 1803.
- House and shop of David Forbes.
- Blacksmith shop.
- Law office of David Forbes.
- 11.
- Allen & Bond's store. Postoffice from 1802 to 1808. Chandler House, built in 1786. Dr. Edwards tavern after 1795.
- Building for stores and offices. Store and shop built by Thomas Wells in 1786. 14.
- Moses Johnson's store and dwelling. Occupied by Samuel Dinsmoor as a residence in 1798 and purchased by him in 1801.
- 16. Judge Daniel Newcomb's law office. Afterwards occupied by Samuel
- Tavern of Aaron and Luther Emes. 17.
- 18. Tavern of Asa and Mary Dunbar, 1785. Residence of Daniel Watson after 1795.
- 19. Cheshire Bank, built in 1804.
- 20. William Lamson's tannery, established in 1787.
- 21. Daniel Watson's saddler's shop, built in 1792.
- Dwelling owned by Mann & Wood.
- 23. Mann & Wood's store, built by Moses Johnson about 1792.
- 24. Store of Joseph Dorr.
- 25. William Lamson's residence, built in 1804.
- 26. Capt. Josiah Richardson's tavern. First postoffice in Keene, established by the state in 1791.



- 1806.—The office of the New Hampshire Sentinel was moved to the building formerly occupied by Moses Johnson, where the south part of the Gurnsey block now stands. Josiah Richardson sold to Noah Cooke a lot of land on the west side of Main street, south of and adjoining the Lamson tannery lot. A wooden building for stores and other purposes was erected on the lot but was burned in 1812. Mr. Cooke also bought of Mann & Wood a lot on the east side of Main street where the upper Lane block now stands. Mann & Wood also sold to Lockhart Willard the lot immediately south of the latter, including a part of what is now Church street. Josiah Richardson sold to John G. Bond all the land on the west side of Main street between the Cheshire Bank lot and that purchased by Noah Cooke. The road running east from the common was finally laid out this vear, and after Roxbury was incorporated, in 1812, was named Roxbury street. Nathaniel Briggs sold the house that he had recently built on the west side of Prison street to Thomas Shapley.
- 1807.—Lockhart Willard sold the lot on the east side of Main street that he bought in 1806 to William Lamson. John G. Bond bought of David Wilder about one fourth of an acre of land and a dwelling house on the east side of Prison street where the City Hall now stands. The lot had changed owners several times since bought by Soloman Woods in 1797. Abel Wilder sold to John G. Bond his land and buildings on the west side of Prison street.
- 1808.—Dr. Edwards sold his tavern property to William Pierce and it was then known as Pierce's tavern. Elihu Holbrook had been the landlord for several years. Noah Cooke erected a building on his lot on the east side of Main street, south of Pierce's tavern. The same building was removed by E. F. Lane when he built his upper block in 1891. Abel Wilder sold to Albe Cady his house and remaining land at the corner of the common and Prison street. The course of the Third New Hampshire Turnpike was changed, be-

tween the common and the residence of Abijah Wilder, the old Sun Tavern which has lately been replaced by house No. 314 Court street. It was laid out in a straight line where Court street is now, and the court house which stood on the common, in direct line with the new road, was moved to its west side to a lot purchased of Josiah Richardson on the site of the stores now occupied by the Bullard & Shedd Co. and G. H. Tilden & Co. Samuel Dinsmoor was appointed postmaster in place of John G. Bond, and the office removed to his residence or office on the east side of Main street near where the railroad is now located.

- 1809.—John Elliot came to Keene and entered business with Shubael Butterfield in the store south of Pierce's tavern. The Keene Engine Co. was organized, being the first successful attempt to introduce a fire engine in Keene. The town well, a cistern for fire purposes, which was located at the north end of Main street, was built about this time and remained until the introduction of running water in 1869. Josiah Richardson conveyed to Cheshire County, by lease, the lot upon which the court house had been moved, with the condition that it must never be used for any other purpose. William Pierce conveyed to Noah Cooke a narrow strip of land as an addition to his lot upon which he had erected his building in 1808.
- 1811.—Church street was laid out this year to Beaver brook, and was first called Beaver street. A road had been previously travelled over the same route which in some records was called "Frog lane," probably on account of the nature of the land through which it passed which has been called an alder swamp. Samuel Dinsmoor having been elected to Congress, his partner, Booz M. Atherton was appointed postmaster. William Pierce sold to Gilbert Mellen his tavern and land which he bought of Dr. Edwards in 1808. John G. Bond sold to John Wood land and buildings on the west side of Prison street where house No. 18 now stands. A frame building was erected about this time on land of

- John G. Bond on the west side of Main street north of the old Cheshire Bank building, occupied by Henry & Thomas Lyman, hatters, and called Lyman's Hat Shop. This building was afterwards moved to the east side of Main street a little south of the Eagle Hotel and made into a dwelling. It was again moved, soon after 1900, and now stands at No. 56 South street and has much the same appearance as when first built. On its first site, on the west side of Main street, it was replaced by a two story brick building which was taken down when the Sentinel block was built. It had been occupied for several years by Davis & Wright dealers in stoves, tinware, etc.
- 1812.—The wooden building on land of Noah Cooke on the west side of Main street, south of Lamson's tannery, was destroyed by fire.
- 1813.—Joseph Buffum succeeded Booz M. Atherton as postmaster. He was a lawyer and had taken the place of Mr. Atherton who had retired. The office was continued in the Dinsmoor law office on the east side of Main street. Dr. Amos Twitchell bought the house and lot on the east side of Main street, afterwards occupied by him and Dr. George B. Twitchell. It was the old tavern site of Dr. Ziba Hall and Aaron and Luther Emes, and stood near where Safford's garage now stands.
- 1814.—Aaron Appleton came from Dublin and formed a partnership with John Elliot. They bought of Josiah Richardson the store and lot on the corner of Main and Pleasant streets, formerly occupied by Joseph Dorr. The lot extended west to land of William Lamson. Noah Cooke sold to Abijah Kingsbury the southerly part of his lot on the west side of Main street, where his building was burned in 1812, and Mr. Kingsbury erected a building where he afterwards lived. The property remained in the Kingsbury family until 1901. It has now been remodeled and a third story added and it owned by Mr. A. H. Bruder. The north part of the same lot was conveyed by Noah Cooke to Wil-

liam Lamson, upon which he built, about this time, a two story frame building which was occupied by Abijah Kingsbury as a shoemakers shop for many years. It remained until removed to make room for the Lamson block in 1877. The old building was removed to the rear and occupied as a dwelling for several years and then taken down. Gilbert Mellen sold his tavern to Salem Sumner, but the property was divided, Mellen retaining the store building and land south of the tavern. Rev. Aaron Hall having died, Rev. David Olliphant succeeded him as pastor of the church. John Wood sold to Daniel Bradford the lot and house on the west side of Prison street, north of that recently purchased by Albe Cady. Eliphalet Briggs established about this time a cabinet shop on the west side of Prison street, north of Mr. Bradford, or where house No. 24 now stands.

1815.—Appleton & Elliot sold to A. & T. Hall thirty three feet from the west end of their lot on the south side of Pleasant street, where they built soon after the brick building now owned by the Elliot estate and occupied by the Balch Brothers. Appleton & Elliot sold the old building on their remaining lot, and erected the present Elliot building, or St. Johns block, two stories in height. The old building was removed to Court street and a second story added. It was the residence of Don H. Woodward, 151 Court street, until he built a new house in 1891, when it was removed to No. 37 Woodburn street. John Wood and Aaron and Timothy Hall also bought of Mann & Wood their land and buildings on the west side of Main street, and A. & T. Hall succeeded that firm in the store south of Appleton & Elliot, where they continued business for about fifty years. A store had been built on land south of their store building. or about where the Cheshire Bank now stands. A blacksmith shop had been built a little west of Main street between the Lyman hat shop and the old Cheshire Bank building, where Railroad square is now located, and occupied by Towns & David. Dr. Thomas Edwards sold to Phineas Fiske a lot on the corner of the common and Roxbury street, upon which he erected a frame building for store and offices. Justus Perry bought the store building of Amasa Allen on the east side of the common, and bought of Dr. Edwards the lot upon which it stood. This was on the site of the present Colony block. Gilbert Mallen sold to Daniel Bradford the store building and land south of his former tavern, where the south wing of the Cheshire House now stands.

- 1816.—William Lamson sold to Samuel Wood, Jr., the land and buildings on the east side of Main street at the corner of Church street. Mr. Wood established a bakery in the building and it continued for that business until about 1900. Justus Perry bought his homestead lot on the east side of Prison street where he removed the house and shop built by Stephen Chase about 1787 and built the Perry house that stood on the lot until it was moved to Roxbury court in 1912 to make room for the erection of the new High School building. Daniel Bradford sold his store building, purchased in 1815, to Phineas Fiske and he conveyed it to Lynds Wheeloek, who held it until 1838. Phineas Fiske sold his store and lot on the corner of the common and Roxbury street to Foster Alexander, who sold it the next year to William Lamson.
- 1817.—John G. Bond sold to John Wood his lot and buildings where the City Hall now stands. William Lamson bought of Foster Alexander the store and lot at the corner of the common and Roxbury street.
- 1818.—Thomas M. Edwards succeeded Joseph Buffum, who had been elected to Congress, as postmaster, and moved the postoffice to his law office over Lamson's store at the corner of the common and Roxbury street. Rev. Z. S. Barstow was settled as minister over the church, and was the last minister settled by the town. He continued as pastor for more than flfty years. John G. Bond sold to Daniel Adams his land and buildings on the west side of Main street be-

tween the Kingsbury lot and the Cheshire Bank.

- 1819.—Samuel A. Gerould came to town and bought the store of Ridgway & Rockwood in the Cooke building on the east side of Main street. Salem Sumner sold to Elijah Parker and Timothy Hall the tavern property at the corner of Main and Roxbury streets.
- 1820.—Ephraim Holland succeeded Salem Sumner as landlord of the tavern of Parker & Hall. The first movement leading to the development of Central Square in its present form was made this year, when meetings were held with a view to moving the buildings from the common and dispensing with the horse sheds. Josiah Richardson died, and was succeeded in the title of the real estate by his daughter and her husband, Joseph Dorr.
- 1821.—Abijah Wilder, Jr., bought of Joseph Dorr and wife, the land north of the common, between that of Albe Cady and the turnpike road, now Court street. John Wood sold to Justus Perry, land, with a house and wheelwright shop thereon, where the City Hall now stands. This included the lot sold by Dr. Thomas Edwards to Solomon Woods in 1797, but it had been transferred several times in the meantime.
- 1822.—George Sparhawk succeeded Ephraim Holland as proprietor of the tavern. On May 27 the tavern or former Chandler House, on the site of the Cheshire House, was destroyed by fire. The town well or cistern on the common was soon exhausted and bucket lines were formed to Beaver brook. The buildings immediately north and south were saved. The Keene Fire Society was formed and a new engine purchased. A new building of brick, called the Phoenix Hotel, was built the same year by Parker & Hall, and George Sparhawk continued as landlord.
- 1823.—George Tilden and John Prentiss formed a partnership in the book binding and the book and stationery business, and occupied the building south of A. & T. Hall's store, or where the Cheshire National Bank is now. Abijah Wilder,

Jr., built a new shop on the east side of the turnpike road, where the First Church block now stands, and commenced the manufacture of furniture and sleighs. Eliphalet Briggs, Jr., and John W. Briggs had previously established a cabinet shop, about 1814, on the west side of Prison street, where the house formerly of Dr. Carpenter now stands.

1824.—A new court house and town hall was built of brick on the site of the former building on the west side of the common. Joseph Dorr and wife gave a deed of the land to the county with the same condition that was in the former lease, that it should never be used for any other purpose. The same building now stands at the corner of Central Square and Winter street, the north half, occupied by the Bullard & Shedd Co. and others, having been but little changed in appearance, but the south half owned by the Chamberlain Co. and occupied by George H. Tilden & Co. and others, has been remodeled and a third story added. The old frame court house was moved to the west side of Court street where the Barker block now stands and used for business purposes until 1861 when it was destroyed by fire. Joseph Dorr and wife sold to the town of Keene a triangular strip of land west of the common as an addition to it. "For the use of the common and no other purpose." The land was west of the highway as laid out in 1796, and this conveyance established the lines of Central Square as now occupied. Joseph Dorr and wife conveyed to Samuel A. Gerould and John Prentiss lands on the west side of the common on which they soon after built their respective blocks.

1825.—John Prentiss and Samuel A. Gerould both built brick blocks on their respective lots on the west side of the common. As first built there was a passage way eleven feet wide between the buildings, and a space of about eight feet between the Gerould building and the court house on the north. John Prentiss moved his printing office to his new block and established a book store and bindery in the

north store. Mr. Gerould also established his business in his new building where he remained about fifty years. The Prentiss block still stands, owned by the heirs of Elbridge C. Whitcomb, but the Gerould block was removed to make room for the Chamberlain block built in 1904. Thomas M. Edwards built a small brick building on the north side of Roxbury street, a little east of Lamson's building, for his law office, and to which he moved the postoffice. John Hatch bought the Phoenix Hotel and became its landlord. Albe Cady sold to Abijah Wilder, Jr., his house and lot on the corner of the common and Prison street. John Towns bought of Daniel Adams his property on the west side of Main street, north of the Cheshire Bank, and occupied a building which formerly stood near the site of the Sentinel block, as a blacksmith shop.

- 1826.—Daniel Bradford sold to John H. Fuller the lot with buildings on the west side of Prison street, formerly occupied as a residence by Elbridge Clarke, No. 18 Washington street. The building at that time was of wood and stood about ten feet south of the present house. It was burned in 1846.
- 1827.—William Lamson replaced his wooden store building at the corner of the common and Roxbury street with a brick block. This was the building, owned by George H. Richards, that was destroyed by fire, with others, in 1865. It stood on the site of the present bank block. It had a hall called Music Hall, in the third story, which was one of the first halls for public use in town. Abijah Wilder, Jr., conveyed to Azel Wilder an undivided half interest in all his land and buildings on the north side of the common.

REFERENCES TO MAP NO. 4, 1805 TO 1827

No

Meetinghouse, built in 1786. 1

Horse sheds, built in 1789.

Cabinet shop of Abijah Wilder, Jr., built about 1823.

Building belonging to Abijah Wilder, Jr.

The Albe Cady house, built prior to 1800, purchased by Abijah Wilder. Jr. in 1825.

Former Abel Wilder house, owned by John H. Fuller.

Cabinet Shop of Eliphalet and John W. Briggs, established about

Schoolhouse in the Center district, built in 1793. 8.

Former house of Nathaniel Briggs, owned by John Wood and Eliphalet Briggs, Jr. Residence of Abel Wilder.

House owned by Eliphalet Briggs, Jr.

Dwelling house and wheelwright shop, owned by Justus Perry. 12.

Store and office building owned by Dr. Thomas Edwards, moved here 13. from the corner of Roxbury street.

Store of Justus Perry. 14.

- Brick block and store of William Lamson, Postoffice from 1818 to 1825, built in 1827, replacing a frame building erected in 1815, which was moved to No. 13.
- Law office of Thomas M. Edwards and postoffice from 1825 to 1833. 16. Phoenix Hotel, built on the site of the Chandler House which was 17. burned that year.

Store and office building, owned by Lynds Wheelock.

Store and office building, owned by Noah Cooke, built in 1808. Bakery of Samuel Wood, Jr., established in 1816. 19.

20.

21. Residence of Samuel Dinsmoor.

Office of Samuel Dinsmoor. Postoffice from 1808 to 1813. 22

23 Residence of Dr. Amos Twitchell, purchased in 1813.

Residence of Daniel Watson, purchased in 1795. 24.

25. Cheshire Bank, built in 1804.

Blacksmith shop of Towns & Davis. 26.

Lymans hat shop, a frame building erected about 1811, afterwards 27. removed and replaced by a brick building.

28. Residence of Abijah Kingsbury, built in 1814.

29. Building owned by William Lamson, built about 1814.

30. Store building owned by William Lamson.

31. William Lamson's tannery, established in 1787.

32. Daniel Watson's saddler's shop.

- 33. Dwelling belonging to Wood & Hall.
- 34. Store building belonging to Wood & Hall.

35. A. & T. Hall's store.

Appleton & Elliot's store, built in 1815. 36.

Brick dwelling, owned by Wood & Hall about 1815. 37.

Residence of William Lamson, built in 1804. 38.

39. Residence of Joseph Dorr, formerly the Richardson tavern, built about 1773.

Brick block of John Prentiss, built in 1825. 40.

41. Brick block of Samuel A. Gerould, built in 1825.

- 42. Court house and town hall, moved here in 1808 and replaced by a brick building in 1824.
- 43 The first frame courthouse, moved here in 1824.
- 44. The town well or cistern. Built about 1810. 45. Residence of Justus Perry, built in 1816.

1828.—As a result of the movement commenced in 1820 to enlarge and improve the common, the meeting house, heretofore standing on the common with the spire facing the west, was turned on quarter round and moved back to within four feet of its present position with the spire facing the south. The lot was given to the society by Abijah and Azel Wilder. The horse sheds that were erected on the north side of the common in 1789 were removed. Although the common had been cleared of buildings there seemed to be some doubt as to the title of the entire area and Joseph Dorr and wife gave a quitclaim deed to the town for a consideration of one hundred dollars, bounded as follows: "on the south by a line drawn from the north side of Appleton & Elliot's building to the north side of the Phoenix Hotel: on the east by a line passing along the front side of the buildings of William Lamson, Justus Perry and Dr. Thomas Edwards, on the north by land of Abijah Wilder, Jr., and on the west by a line passing on the front side of the court house and the buildings of Samuel A. Gerould and John Prentiss and extending to said Elliot's store, to be forever appropriated as a common and public highways. This defined the lines of the common as occupied since that time. and the present limits of Central Square. The common was then and for many years after an unimproved space, crossed by roads, and without trees. Abijah and Azel Wilder built the brick block at the north side of the common known as Wilder's building, now Ball's block, except the store at the west end, now occupied by the Telephone company, which was added several years later. As the block was first built it had no interior stairways but the upper stories were reached by exterior stairs on either end of the building.

Samuel Dinsmoor sold his residence on the east side of Main street, where the south part of the Gurnsey block now stands, to Collins H. Jaquith, reserving his office building, which stood where the railroad tracks are now, which he removed. The same building is now a part of the Poole residence, No. 320 Roxbury street. Samuel Dinsmoor bought of the widow of Peleg Sprague the house on the west side of Main street, later known as the Martin house, and moved to it. That house was removed when the Colonial Theatre was built on the same site. Collins H. Jaquith sold the north part of the former Dinsmoor lot to Thomas F. Ames, who erected and occupied the brick building later known as Baker's block, which was removed when the north part of the Gurnsey block was built.

Joseph Dorr sold to Samuel A. Gerould the land in the rear of his new block and in the rear of the court house, on the south side of Winter street as afterwards laid out. Mr. Gerould built a brick house on the lot where he afterwards lived, and subsequently moved a frame building to the lot, immediately west of the court house, which was used as a dwelling and shop. Both these buildings were removed when the Chamberlain block was built in 1904. The names of the streets leading from the common seemed to have been changed about this time to Washington, West and Court streets. A small building was erected by the Wilders on the north side of the common, east of the meeting house. This was afterward removed, and was said to have been part of the residence of Dr. Hill on Winter street. When the court house addition was built the old dwelling was removed to Church street. A larger building was erected on its former site on the north side of the common which has been recently removed to make room for the new edifice of the Keene National Bank.

At the annual town meeting it was voted to convey all right, title and interest of the town in and to the meeting house to the First Congregational Society, reserving the

- use of the house and bell on public occasions, with a right to hang a bell in the belfry and control the same. The Keene High School was established this year in December, and was taught in the east room of Wilder's new block.
- 1829.—The Keene Congregational Society (Unitarian) bought of Wood and Hall, who had acquired the title from John G. Bond, the lot on the south corner of Main and Church streets, and built the first Unitarian meetinghouse. Wood and Hall conveyed to Thomas F. Ames a narrow strip of land south of the latter as an addition to his lot. The two story blacksmith shop on the west side of Main street, owned by John Towns, immediately north of the Cheshire Bank was burned, but immediately rebuilt. There were two fire companies and two hand engines in town at that time.
- 1830.—Abijah and Azel Wilder conveyed by deed to the First Congregational Society the land upon which the meeting-house had been moved. John Wood sold to Eliphalet Briggs, Jr., a lot on the west side of Washington street, with the building that had been previously occupied by Mr. Briggs, as a cabinet shop. That was on the late Dr. Carpenter lot, No. 24 on that street. John Wood and Eliphalet Briggs sold to Whiteomb French the land and buildings previously occupied by him on the west side of Washington street north of the latter. Mr. French had opened a livery stable on the premises.
- 1832.—Winter street was laid out this year from the common to School street, two and one half rods wide. Joseph Dorr and wife sold to Zebediah Kise and Josiah Colony the land on the west side of the common now occupied by the Russell block, the Ashuclot National Bank building and the new block of Reginald Howe. The Dorrs also sold to Azel and Abijah Wilder, Jr., a large tract of land on the north side of Winter street, extending from Court to School streets, and included the present county lot, the old Armory and High school lots and others.

- 1833.—William Dinsmoor was appointed postmaster in place of Thomas M. Edwards, and the office was removed to his store in Wilder's building. Kise & Colony sold to the Ashuelot Bank their lot on the west side of the common and the bank erected two stories of the building which they afterwards occupied, now the Keene Savings Bank. They also sold to Elbridge Keyes and Joshua D. Colony the land south and in the rear of the bank lot, on which they built a brick building afterwards known as the Keves block. It was removed when the Russell block was built in 1895. The Cheshire Provident Institution was organized, with George Tilden as treasurer, and the bank located in his store where the Cheshire National Bank now is. The old county jail, of wood, on Washington street, corner of Mechanic, was replaced by a granite building, which remained on that site until the completion of a new jail on upper Washington street, now the Armory, in 1885.
- 1834.—John Towns sold his property on the west side of Main street, north of the bank, to Grosvenor Brooks. Samuel Dinsmoor probably moved his office building to Roxbury street, as he purchased this year the poperty now owned by the heirs of George E. Poole, No. 320, where the building was moved. Stillman French bought of Whitcomb French his property on the west side of Washington street, where the new Bennett block now stands, and continued the livery business.
- 1835.—Grosvenor Brooks sold his property to Heaton, Abderson and Metcalf, including all the land between the bank and the Kingsbury lot. John Prentiss sold to Samuel A. Gerould a narrow strip of land between their buildings, and Mr. Gerould extended his brick block to the south to occupy the passage that formerly separated the buildings. George Tilden then moved his store and the Cheshire Provident Bank to the new room thus provided. Abel Wilder bought of John Wood the house and lot on the west side

of Washington street where Mr. Wilder afterwards lived, now occupied as a store by Leon M. Willard.

- 1836.—The Phoenix Hotel was burned on the 6th of April. Later in the same year a fund was raised by subscription to rebuild, and Nathaniel Dana and Thomas H. Levett were appointed trustees to take charge of the funds, and to whom the real estate was sold. Collins H. Jaquith sold to John Towns his property on the east side of Main street. extending from Thomas F. Ames' lot to the land of Dr. Twitchell. The Keene Academy building was erected on the site of the present Junior High School on Winter street, on land donated for the purpose by Azel and Abijah Wilder, Jr. The building was three stories in height, the lower floor being a little below the level of the ground, and was used by the First Congregational Society as a chapel. for weekly meetings, until their church was remodeled in 1859. The second and third stories were used for school purposes.
- 1837.—The main part of the present Cheshire House was built during that summer, on the site of the Phoenix Hotel. Benaiah Cooke succeeded William Dinsmoor as postmaster, but still kept the office in the Wilder building. Dr. Thomas Edwards conveyed to his son Thomas M. Edwards all his real estate, about 150 acres, lying easterly of the common.
- 1838.—John Wood and A. & T. Hall obtained possession of the property south of the Cheshire House, where the south wing of the building now stands. The old frame building which stood there was replaced by the brick building now standing on the premises. Thomas M. Edwards sold to Silvanus Titus the land on the north side of Roxbury street, and Mr. Titus built the brick house afterwards occupied by Elbridge G. Whitcomb, now converted into stores. John Wood and A. & T. Hall bought of Salma Hale, executor of the will of Daniel Watson, the old Watson saddlers shop on the west side of Main street where the Wright block now stands.

1839.—The Baptist Society bought of Levi Willard the lot on the north side of Winter street and erected the brick church building, recently used as an armory, now the store of Bloomer & Haselton. Previous to this time the Baptist meetinghouse had been located on the south side of the old Westmoreland or Hurricane road a little west of Wilson pond. The bell in the present Baptist church was first used in the old building at West Keene. Daniel Watson having died in 1837, the house and lot formerly owned by him, south of the former passenger stations, was sold to Samuel Robinson. Abijah Wilder, Jr., conveyed to the trustees of the Keene Academy the lot on which the academy building had been erected. Azel Wilder, being one of the trustees, had previously conveyed his half interest to his brother.

The Dorr homestead on the north side of West street, formerly the tavern of Josiah Richardson, was conveyed to Harriet K. Evans, wife of Nathaniel Evans. Azel Wilder quitclaimed to Abijah Wilder, Jr., his interest in the old Cady lot at the corner of the common and Washington street.

1840.—The County of Cheshire bought of Henry Coolidge a small lot on the north corner of Winter and Court street. where they erected a granite building twenty eight by thirty two feet in size, for county offices and records. It was on the site of the present court house. Keves & Colony sold to Charles Sturtevant the west part of their store lot. on the north side of West street, and Mr. Sturtevant erected the building, which, with later additions has been standing there until removed by Reginald Howe to make room for his new block built this year, 1927. Joseph Dorr sold to Charles Lamson an addition to his homestead, on the west side of his house on West street. The town voted to release to the First Congregational Society whatever interest they had retained in the meetinghouse, except the bell. Joseph Dorr and wife gave a quitelaim deed of the land on which the court house was standing to Henry Coolidge.

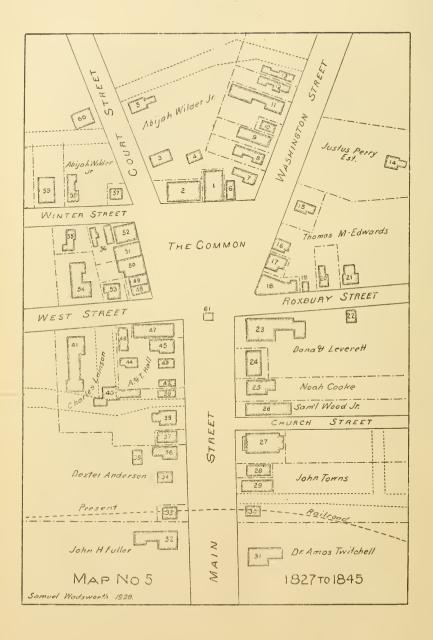
The significance of this conveyance will be seen by referring to the year 1857.

- 1841.—Charles L. Putnam was appointed postmaster and the office moved to the building south of the Cheshire House. The Daniel Watson house was sold to John H. Fuller. Robert C. Shelly bought of Thomas M. Edwards a lot on the north side of Roxbury street, and erected the building later known as the Kimball house, now occupied by C. E. Stickney and others.
- 1842.—Charles Sturtevant sold to John Prentiss the north part of his lot in the rear of the Prentiss building. Harriet K. Evans having died, her estate on the north side of West street was sold to Zebediah Kise.
- 1844.—The Forest Tree Society had been previously formed, the object of which was to plant trees and otherwise impove the beauty of the town. At a town meeting held this year it was voted "that the society have leave to fence and ornament a small portion of the common, of such size and shape as the selectmen deem compatible with the convenience of the public highways." A plan was prepared by George W. Sturtevant and the selectmen gave permission to enclose a circle three rods in diameter "as marked out."

A bitter opposition arose among the traders and other citizens to any eneroachment on the free and unobstructed use of the common as a parade ground, public market place and highways. The desired improvement was not carried out for several years. The common was described about that time as a "sandy waste." Charles Sturtevant sold his land and buildings on the north side of West street, west of Keyes & Colony's store to James B. Elliot. The Keene Center school district sold to Eliphalet Briggs the old schoolhouse and lot on the west side of Washington street, north of his cabinet shop, where the Warren block now stands. The Center district bought of James Buffum and John Wood a lot on the north side of Church street, and built the brick building where the school was kept

until 1883, when it was sold to S. W. Dickinson and has since been used as a laundry. Eliphalet Briggs sold to Augustus T. Wilder the house and lot on the west side of Washington street formerly of Abel Wilder, now occupied as a store by Leon M. Willard.

1845.—A charter was obtained for the Cheshire Railroad this year. William L. Foster was appointed postmaster and the office moved to the store now occupied by J. Fred Whitcomb.



REFERENCES TO MAP NO. 5, 1827 TO 1845

No.

- First Congregational Church, moved to this site in 1828. 1
- 2 Wilder's building, erected in 1828. Postoffice from 1833 to 1841.
- Cabinet shop of Abijah Wilder, Jr. 3

Building owned by Abijah Wilder, Jr. 4.

5. Abijah Wilder's residence.

- Store building of Abijah Wilder, Jr. 6.
- The Albe Cady house, owned by Abijah Wilder, Jr. 7. 8 Dwelling owned by John H. Fuller, burned in 1846.
- Cabinet shop of Eliphalet and J. W. Briggs, burned in 1846. 9
- Former schoolhouse, owned by Eliphalet Briggs, Jr., burned in 1846. 10.
- 11. House and livery stable of Stillman French.
- 12. Residence of Augustus T. Wilder.
- House owned by Eliphalet Briggs, Jr. 13. 14. Residence belonging to the Justus Perry estate.
- 15. Building owned by the Justus Perry estate.
- Store and office building owned by Thomas M. Edwards. 16.
- 17. Store and building owned by the Justus Perry estate.
- Brick store building owned by William Lamson. 18.
- Law office of Thomas M. Edwards. Postoffice from 1825 to 1833. 19. 20.
- House of Silvanus Titus, built about 1838.
- 21. House of Robert C. Shelly, built about 1841.
- 22. Fire engine house.
- 23. The Cheshire House, built in 1837 on the site of the Phoenix Hotel which was burned in 1836.
- 24. Store and office building, owned by Wood & Hall.
- 25. Store and office building, owned by the heirs of Noah Cooke.
- 26.
- Bakery of Samuel Wood. Unitarian Church, built in 1829. 27.
- 28. Brick building owned by Thomas F. Ames, built in 1828.
- 29. Brick store building, owned by John Towns.
- 30. Law office of Samuel Dinsmoor, moved to Roxbury street.
- 31. Residence of Dr. Amos Twitchell.
- 32. The Daniel Watson house, owned by John H. Fuller.
- 33. The Cheshire Bank.
- The Towns blacksmith shop. 34.
- 35. One half the old meetinghouse, built in 1754, moved here from Washington street by John H. Fuller for a wool house.
- 36. Brīck store building owned by Dexter Anderson. Residence of Abijah Kingsbury.
- 37.
- 38. Building owned by Charles Lamson.
- 39. Store building owned by Charles Lamson.
- 40. Charles Lamson's tannery.
- Residence of Charles Lamson. 41.
- The old Watson saddler's shop, owned by Wood & Hall. 42.
- 43. Store building, owned by Wood & Hall.
- 44. Dwelling, owned by Wood & Hall.
- A. & T. Hall's store. 45.
- Brick house, owned by Wood & Hall. 46.
- Brick store building of Appleton & Elliott. 47.
- Brick block owned by Keyes & Colony, built in 1833. . 48.

49. Ashuelot Bank building, erected in 1833.

50. Brick block, owned by John Prentiss.

51. Brick block, owned by Samuel A. Gerould.

52. Court House and Town hall. 53. House owned by James B. Elliot.

54. The old Richardson tavern, owned by Zebediah Kise.

55. Brick house owned by Zebediah Kise.

56. Residence of Samuel A. Gerould and a frame building owned by him.

57. County record building, erected in 1840. 58. House owned by Abijah Wilder, Jr.

59. Baptist Church, built in 1839.

60. The old frame courthouse, used for stores.

61. The town well or cistern.

1846.—The cabinet shop of Eliphalet Briggs on the west side of Washington street, and the two story brick school building immediately north, formerly of the Center school district and purchased by Mr. Briggs in 1844, as well as the two story dwelling on the south owned by John H. Fuller, were destroyed by fire. Mr. Briggs moved his cabinet business temporarily to the building standing on the present city hall lot, and the same year purchased the Ames building, on the east side of Main street, south of the Unitarian church, and afterwards moved his business to it. He also bought of John Towns the brick building immediately south, with the land in the rear, and extending to Dr. Twitchell's lot on the south. The land on the south, except a driveway twenty feet wide where Railroad street now is, was sold to the Cheshire Railroad Co., the building of the railroad having been commenced.

The location of the station and grounds were in question for sometime, many of the citizens wanting the depot located farther south on Main street. As an inducement to the railroad company to accept the present location, a subscription was raised and a large tract of land purchased west of Main street and south of West street, extending to the east line of land now owned by John J. Colony, and conveyed to the company. On Main street the land secured by the railroad company included the Cheshire Bank lot, the old Watson house and lot from John H. Fuller, and the

land between the bank lot and the Kingsbury building from Dexter Anderson; on the east side of the street the land of Eliphalet Briggs mentioned above, and a part of the Dr. Twitchell lot.

The Cheshire bank bought of John Wood and A. & T. Hall their present lot on the west side of Main street. Zebediah Kise sold the former Richardson homestead on the north side of West street to Harvey A. Bill, reserving the north part of the lot on Winter street, on which he built the present brick house numbered 16 on that street. Eliphalet Briggs sold to Daniel Adams and William S. Briggs the house now on the south corner of Vernon and Washington streets, and Dr. Adams sold his half to Mr. Briggs the following year. Eliphalet Briggs, Jr., sold to Stillman French the lot upon which the school house formerly stood.

- 1847.—The Cheshire bank erected two stories of the present bank building. The Cheshire Railroad Co. build the passenger station which formerly stood on the west line of Main street until removed when the present station was built in 1910. A committee was appointed by the town to see about purchasing land and building a town hall. The town had heretofore used the court house for its meetings. Zebediah Kise sold his lot and building on the south side of Winter street to Charles Keyes. The Keene Fire Society, formed in 1822, gave up its organization and turned over to the town all its apparatus, consisting of two fire engines, hose and buckets, as well as the engine house which stood on the Cheshire House land on the south side of Roxbury street.
- 1848.—The town purchased of the estate of Justus Perry the lot on which they erected the main part of the present city hall building. The Cheshire railroad was opened to Keene, and a charter obtained for the Ashuelot railroad. The county enlarged the lot on which the county building stood, by the purchase of land on the north of Abijah Wilder. The heirs of Henry Coolidge sold their interest in the former

court house lot, acquired from their father, to Samuel Wood. Abijah Wilder, Jr., conveyed to Henry and Amos Pond, by lease for twelve years, their building and land on the north side of the common, east of the meetinghouse. The Ponds enlarged and improved the building next the church, turned the old Cady house formerly facing Washington street, one quarter round and moved it to the north side of the common. The space between the two buildings was soon after filled with another building.

1849.—Selden F. White was appointed postmaster and the office was moved to his store in Wilders building, Azel Wilder, who had acquired from his brother the sole title to Wilder's building, sold the same to Henry and Amos Pond, who built an additional store on the west end, extending the building to the line of Court street. The outside stairways were removed and others made in the interior. John II. Fuller sold to Robert Shelly the land on the west side of Washington street, where his house was burned in 1846, and the present brick house, No. 18, was built.

1850.—Robert C. Shelly sold to Thomas M. Edwards his house and lot on the north side of Roxbury street. This was the so called Kimball house now occupied by C. E. Stickney and others.

1851.—The Cheshire House property was conveyed by Dana and Leverett to John Henry Elliot and Frank S. Fiske, and they conveyed it to Leonard Bisco and Elbridge G. Whitcomb. Samuel Wood sold his bakery property on the corner of Main and Church streets to Asa Duren and Peter B. Hayward. William Lamson sold to George H. Richards the brick block at the corner of Central Square and Roxbury street, and Mr. Richards established his watch and jewelry business in the corner store. The opposition which developed in 1844 to improving the common and using part of it for park purposes having subsided, The Forest Tree Society graded and improved a portion of it, set out trees and built a wooden fence around it. From a map of Keene published

in 1853, the part so improved seems to be about one hundred and twenty-five feet in length and width, but of an irregularly six sided shape, widest at the north end as now. It resembled in shape the burial coffins in use at that time and received the name of "Coffin common."

- 1852.—The Methodist Episcopal Society bought their lot on the west side of Court street of Abijah Wilder, and the following year built their first meetinghouse on it.
- 1853.—Joshua D. Colony was appointed postmaster and the office was moved to Richards' building on the cast side of Central Square. The High School was established in the Keene Academy building on the north side of Winter street. The land and building immediately south of the Cheshire House was secured through foreclosure by Francis A. Faulkner. The Baptist Society sold to Joseph Foster and Charles P. Felt, the north part of their lot where Foster & Felt continued the manufacture of organs and melodeons in the building later known as the gun shop.
- 1854.—The old Watson harness shop on the west side of Main street, north of Lamson's tannery, was burned.
- 1855.—The firm of A. & T. Hall having failed in business in 1850, their real estate on the west side of Main street and south side of West street was sold by Lewis Campbell, the assignee. The brick building on West street, west of Elliot's building, was bought by Amos C. Greely; the dwel-· ling house and land in the rear to Albert Kingsbury. The rest of the property on the west side of Main street, both north and south of the Cheshire bank was sold to Henry Pond. This included the old A. & T. Hall store building, where the Buffum block now stands. Henry Pond sold to the Cheshire County bank, which had just been organized. the lot immediately south of the Cheshire bank, and the brick building was erected, now owned by John C. Tierney, two stories in height. Asa Duren sold his half of the bakery property to his partner, Peter B. Hayward. Silvanus Titus sold his house on the north side of Roxbury street to

- Elbridge G. Whitcomb, who occupied it as a residence, and has been owned by his heirs until recently. Henry Pond built about this time the brick building on the west side of Main street later called Wright's block, now occupied by the Douglass Shoe Company.
- 1856.—Amos C. Greely bought of Francis A. Faulkner the block south of the Cheshire House. About this time a band stand was built on the north part of the park where the Ingersoll fountain was later located. It remained for several years, but was burned on a fourth of July morning as a part of the patriotic celebration of Young America. About this time also the old wooden fence around the park was removed, the park somewhat enlarged, and the lines changed to nearly its present form, and the present stone posts and iron rail fence built. The park did not extend so far south as now, and was not as wide at the south end. Gravel walks were also built through it. A tall flag pole erected for campaign purposes was standing near the south end of the park where it remained for several years. James B. Elliot sold to John W. Prentiss his lot and building on the north side of West street.
- 1857.—The county again enlarged the county record lot by purchasing land on the northwest side of Abijah Wilder. The title of the county to the old court house and lot having been forfeited by reason of renting a part for business purposes, the main part of the present court house was built during this and the following year on the site of the former county record building. Selden F. White and Amos L. Wood, executors of the will of Samuel Wood, who held a quit-claim deed of the premises, formerly given by Joseph Dorr and wife, also secured the title to the building from the court, and sold the south half of the land and building to Samuel A. Gerould. Mr. Gerould added a fourth story and remodeled the building, and is the same now owned by Wm. P. Chamberlain Co. and occupied by George H. Tilden & Co.

and others. Amos C. Greely sold to John Henry Elliot the brick building west of Elliot's block on the south side of West street. Elbridge Clarke bought of Abijah Wilder the land and buildings on the north side of Central Square, afterwards known as Clarke's block.

- 1858.—Josiah P. Cooke sold to Brigham Nims the former Noah Cooke property on the east side of Main street where the E. F. Lane upper block now stands. John Prentiss sold to Elbridge C. Whitcomb his brick block on the west side of Central Square. Abijah Wilder sold to the County of Cheshire a strip of land on the west side of the court house lot. Horatio J. Perry sold to Robert C. Shelly and George G. Sawyer, the Justus Perry store and lot on the east side of the square where the Colony block now stands.
- 1859.—The heirs of Eliphalet Briggs sold to Dr. A. S. Carpenter the brick house and lot on the west side of Washington street where Dr. Carpenter afterwards lived. The house was built by Eliphalet Briggs after the fire destroyed his cabinet shop, on the same site, in 1846. Shelly & Sawyer sold to Colony Brothers, proprietors of the Cheshire Mills at Harrisville, eighteen feet from the south side of their lot on the east side of the square. Shelly and Sawyer replaced the old Perry store building with a brick block three stories in height, and the Cheshire Mills Co. built one in connection with it, of the same height, with an ornamental iron front, painted white, and the lower floor of marble.

The First Congregational meetinghouse was moved to the north four feet, about this time, and remodelled to its present size and form. Thomas M. Edwards sold to George H. Richards his store, called the "white store" on the east side of Central Square north of the Shelly & Sawyer building, and including the land in the rear, as well as the small brick building on the north side of Roxbury street occupied by Mr. Edwards as a law office. Henry Pond sold to Stephen L. Randall the brick building on the west side of Main street, later known as Wrights block and now occu-

pied by the W. L. Douglass shoe company. Bisco & Whitcomb sold to Henry Pond the Cheshire House property, and Mr. Pond bought of Amos C. Greely the block immediately south of it. This brought together the different parts of the Cheshire House property, which was divided in 1814. Mr. Pond remodeled the brick block, connecting it to the Cheshire House by building upon the driveway that formerly separated the buildings, and finished the upper part into a public hall, called Cheshire hall. The building was known as the Cheshire block.

1860.—Henry Pond sold to Caleb T. Buffum the old A. & T. Hall store and lot on the west side of Main street where the Buffum block now stands. The Parish of St. James bought of the Cheshire Railroad Co. the lot on the south side of West street where their church now stands. Selden F. White and Amos L. Wood sold to Dauphin W. Buckminster the north half of the old court house and lot. That building, now owned by C. Gale Shedd and occupied by himself and others, remains in substantially the same form on the outside as originally built in 1824. Elliot's building was remodeled, another story being added, which was afterwards occupied by the Masonic lodges. John W. Prentiss sold to Francis E. Keyes, the building on the north side of West street, west of Keyes' store.

1861.—Thomas E. Hatch was appointed postmaster and the office removed to a small building erected for the purpose by Thomas M. Edwards, south of the town hall. The building on the west side of Court street, where the Barker block now stands, was destroyed by fire. This was the old frame court house, erected on the common in 1796, moved to the west side in 1808 and moved to this site in 1824 when the brick court house was erected. Foster & Felt sold their lot north of the Baptist church to George O. Leonard, who occupied the building for the manufacture and repair of guns and rifles.

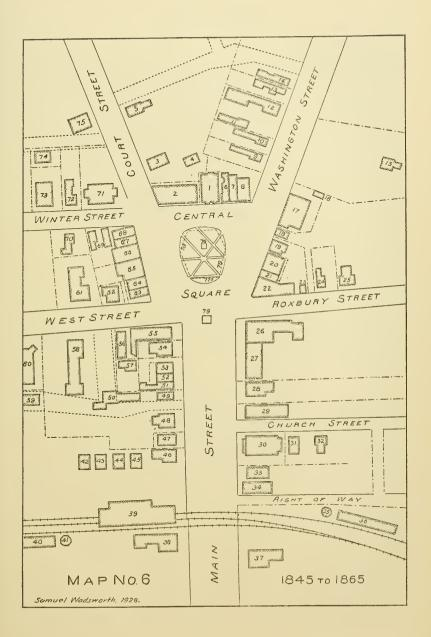
- 1862.—During the night of Feb. 6 the "old white store" on the east side of Central Square, owned by George H. Richards, was destroyed by fire. The south store was occupied by Stephen Barker, grocer, and the north by S. L. Randall, dealer in boots and shoes. The second story was occupied by Samuel Woodward as a tin shop.
- 1863.—The heirs of Eliphalet Briggs sold to S. L. Randall and S. O. Gates the brick building on the east side of Main street north of the railroad, where the south part of the Gurnsey block now stands. Henry Pond and the heirs of Amos Pond sold the old Wilder building on the north side of Central Square to George W. Ball, and it has since been known as Ball's block, and now owned by his heirs. Albert Kingsbury sold to S. L. Randall the dwelling house that he had occupied in the rear of the Cheshire bank. The St. James Parish built their church edifice this year. Henry Pond sold the Cheshire House and Cheshire block to George Doolittle and Augustus Grimes, and Mr. Doolittle became landlord of the hotel. The heirs of Justus Perry conveyed to Rev. William O. White the Perry homestead north of the town hall, now the High school lot.
- 1864.—Randall & Gates sold to George Burnap and Joseph M. Hyland the store north of the railroad which they bought in 1863. Shelly and Sawyer sold to Henry and Alfred T. Colony their brick block on the east side of Central Square. The belfry and tower on the City hall was built.
- 1865.—S. L. Randall conveyed to Leonard Wright one half interest in his block on the west side of Main street, as well as the dwelling in the rear of the Cheshire bank. George H. Richards sold to Charles Bridgman his white store lot on the east side of Central Square, where the Bridgman block now stands. Thomas M. Edwards and the Town of Keene exchanged deeds to establish the south and east lines of the town hall lot. The buildings on the east side of Central Square, including the Richards building on the corner of Roxbury street, the Cheshire Mills and the Shelly &

Sawver blocks, were destroyed by fire on the night of Oct. 20. The small buildings south of the town hall used for the postoffice, was torn down to prevent the fire spreading to the north. The post office was moved to the grand jury room in the court house for a short time and then to the west store of Elliot's building on the south side of West street. J. G. Warren bought of Stillman French his house and stable on the west side of Washington street. The main house was taken down in 1886 and the ell moved to No. 77 Spring street. The new Bennett block now occupies the site of the old house.

REFERENCES TO MAP NO. 6, 1845 TO 1865

No.

- 1. First Congregational Church, remodeled in 1859.
- Ball's block, extended to Court street in 1849, Postoffice from 1849
- 3. Dwelling, formerly Abijah Wilder's cabinet shop.
- 4. Dwelling owned by Abijah Wilder, Jr.
- 5. Residence of Abijah Wilder, Jr.
- 6. and 7. Store buildings owned by Elbridge Clarke.
- The old Cady house, owned by Elbridge Clarke. It was turned to face Central Square in 1848,
 - Residence of Robert C. Shelley.
- Residence of Dr. A. S. Carpenter. Site of the former Briggs cabinet 10.
- Stable building belonging to Stillman French. 11.
- House and livery stable of Stillman French.
- Residence of Augustus T. Wilder.
- Residence of William S. Briggs. 14.
- The former Justus Perry residence. 15.
- The Neptune Fire engine house.
- The Town Hall, erected in 1848. 17.
- Small building used for the postoffice from 1861 to 1865. 18.
- 19. Store building purchased by Charles Bridgman. It was burned in 1862.
- The Shelly & Sawyer brick block. Built in 1859 and burned in 1865. The Colony, white iron front block. Built in 1859 and burned in 1865. 20.
- 21.
- 22. George H. Richards building. Postoffice from 1853 to 1861. Burned in 1865.
- 23. Law office of Wheeler & Faulkner. Owned by George H. Richards.
- Residence of Elbridge G. Whitcomb.
- 25. The Kimball house, owned by Thomas M. Edwards.
- 26. The Cheshire House.
- 27. Cheshire block and Cheshire hall, remodeled in 1859.
- 28. The Cooke building, owned by Brigham Nims.29. Bakery of Peter B. Hayward.



- 30. The Unitarian Church.
- 31 and 32. Dwelling owned by Walter Searle, formerly by Justus Perry.
- 33. Cabinet shop of William S. Briggs, formerly the Ames building.
- 34. Brick store building owned by Burnap & Hyland.
- 35. Water tank of the Cheshire railroad.
- 36. Cheshire railroad woodshed.
- 37. Residence of Dr. George B. Twitchell.
- 38. The old Watson house, owned by the Cheshire Railroad Co.
- 39. Passenger station of the Cheshire railroad, built in 1847.
- 40. Cheshire railroad wood shed.
- 41. Water tank of the Cheshire railroad.
- 42, 43, 44. Store houses.
- 45. Wool house of John H. Fuller, later of Stephen K. Stone.
- 46. Brick store building, owned by the Cheshire Railroad Co.
- 47. The Kingsbury block.
- 48. Dwelling owned by Charles Lamson.
- 49. Stone building owned by Charles Lamson.
- 50. Charles Lamson's tannery.
- 51. Randall & Wright's brick block, built about 1855.
 - 52. Cheshire County Bank building, erected in 1856.
 - 53. Cheshire Bank building, erected in 1847.
 - 54. The A. & T. Hall building, owned by Caleb T. Buffum.
- 55. Brick block owned by John Henry Elliot.
- 56. Brick building owned by John Henry Elliot.
- 57. Dwelling, late of Albert Kingsbury, owned by Randall & Wright,
- 58. Residence of Charles Lamson.
- 59. Marble and granite shop.
- 60. St. James (Episcopal) Church, erected in 1863.
- The former Richardson tavern, late residence of Nathaniel Dana.
 Owned by Zebediah Kise.
- 62. Building owned by Francis E. Keyes.
- 63. Brick block owned by Francis E. Keyes.
- 64. Ashuelot Bank building.
- 65. Brick block of Elbridge G. Whitcomb, late of John Prentiss.
- 66. Brick block of Samuel A. Gerould.
- 67. South half of the former court house, remodeled and owned by Samuel A. Gerould.
- 68. North half of the old court house, owned by Dauphin W. Buckminster
- 69. Dwelling house of Samuel A. Gerould.
- 70. Brick house owned by Charles Keyes.
- 71. Court House, built in 1857-8.
- 72. Residence of Horatio Kimball, later of George O. Leonard.
- 73. The Baptist Church.
- 74. George O. Leonard's gun shop.
- 75. The former frame court house, moved here in 1824, burned in 1861.
- 76. Band stand.
- 77. Flag pole.
- 78. First fence of wood built around Central park.
- 79. The town well or cistern.

1866.—Charles Bridgman bought of Thomas M. Edwards a small addition to his lot and built the present Bridgman block. F. L. Sprague and others bought of Mr. Edwards the land between the Bridgman lot and the town hall and built the block now owned by Knowlton & Stone. Town of Keene built a room for the selectmen, now part of the office of the Superintendent of water works and sewers, with a room over it, by filling the space that was left between the new Sprague block and the town hall. Rev. William O. White sold to the Town of Keene an addition to the town hall lot on the north, a part of the Justus Perry homestead. Randall & Wright sold to Lucy Leonard the old dwelling and lot in the rear of the Cheshire Bank. George Doolittle sold to Fred A. Barker and Curtis E. Willard the Cheshire House property and they conveyed the same to Morgan J. Sherman, who became the landlord of the hotel and continued in that capacity for many years. Norris G. Gurnsey bought of Charles Keyes his residence on the south side of Winter street. F. W. Beckley bought the William S. Briggs house at the south corner of Vernon and Washington streets. East end of Centre street land out.

1867.—George H. Richards sold to William P. Wheeler and Francis A. Faulkner the brick law office building, formerly occupied by Thomas M. Edwards, and the firm of Wheeler & Faulkner continued to occupy it for the same purpose. The Keene Congregational Society (Unitarian) enlarged and remodeled their church edifice at the corner of Main and Church streets. A tower with a tall spire was built at the northwest corner and a new tower clock with four dials placed therein. D. W. Buckminster sold the building at the corner of Central Square and Winter street to E. N. & L. W. Cummings. J. G. Warren bought of Augustus T. Wilder his residence on Washington street and occupied it as a residence. Francis E. Keyes sold to O. H. Gillett the lot and building on the north side of West street west of

the Keyes store. That is where the block has been recently built by Reginald Howe.

1868.—William S. Briggs sold to Baker & Wellington the old Ames building on the east side of Main street where the north part of the Gurnsey block now stands, and Joseph M. Hyland sold to N. G. Gurnsey the old brick building at the corner of Railroad street, where the south part of the same block was erected in 1895. F. L. Sprague sold to M. T. Tottingham & Co. his block on the east side of Central Square, now the Knowlton & Stone building. The Court Street Congregational Church was built during this and the following year. The Elliot building was again remodeled, the present roof being built and St. John's hall enlarged for the use of the Masonic fraternity.

1869.—George H. Richards sold to Elisha F. Lane and Mr. Lane to the Cheshire Provident Institution, the lot at the corner of Central Square and Roxbury street. John Henry Elliot bought of Robert P. Leonard the Lucy Leonard lot in the rear of the Cheshire National Bank, Mr. Leonard reserving the old dwelling house standing on it, which was taken down and erected on Douglass street. The outside was never finished, showing the rough boarding. It was afterwards destroyed by fire. Mr. Elliot built on the former Leonard premises, at that time or soon after, the present brick building, connecting it with the building facing West street which he bought of Amos C. Greely in 1857. The old Methodist meeting house had recently been moved to the east side of Court street and was being used by the Court Street Congregational Society for their services during the erection of their new church. It was afterwards moved to the north side of Vernon street and became the Bethany Pentecostal Church. A part of Vernon street, from Court street easterly, was laid out this year. Dr. G. C. Hill bought the former Abijah Wilder house on the north side of Winter street which he used as a residence. The house was said to have formerly stood at the north side of

the common, east of the meeting house. When the Court house was enlarged it was moved to Church street.

- 1870.—Henry C. Handerson was appointed postmaster, the office being continued in the Elliot building on the south side of West street. The Bank and Colony blocks on the east side of Central Square were built this year. When nearly completed one of the most severe earthquakes ever felt in this vicinity occurred, which made the buildings tremble so violently that the workmen rushed outside, and looked back as if to see the buildings fall. The introduction of water from Goose pond, commenced in 1869, was completed, and the old town well or cistern at the head of Main street, being of no further use, was soon filled. A band stand was afterwards erected in the site, which stood for many years.
- 1871.—The Soldiers monument was erected this year. Farnum F. Lane bought the building at the corner of Central Square and Winter street, formerly the north half of the old court house. It was held by him and his heirs until recently sold to C. Gale Shedd. Railroad street was laid out as a public highway. It had previously been a passage or right of way established by Eliphalet Briggs to his property east of Main street.
- 1872.—Robert C. Shelly sold to Edwin Parks and he to Elbridge Clarke, the house on the west side of Washington street, afterwards used by him as a residence. The Baptist Society bought the Abijah Wilder homestead on Court street at the corner of Vernon.
- 1873.—Joseph G. Warren completed his brick block on Washington street, commenced in 1872.
- 1874.—The city government was organized this year. The new Baptist church was built on the Wilder lot on Court street. Dr. George B. Twitchell sold to the railroad company his house on Main street. The house was soon afterwards moved to the rear of No. 96 Main street, on what is now called Cypress court, and used for business purposes. The

railroad company built an engine house on the Twitchell lot, now (1927) used for a garage. The Keene Public Library was established. Henry C. Handerson, the postmaster, died and was succeeded in the office by his widow, Lydia M. Handerson. A mechanical fire alarm was attached to the bell of the city hall building. Vernon street was extended to Washington street. Dr. Twitchell bought of Thomas M. Edwards a house lot on the north side of Roxbury street.

- 1875.—Dr. Twitchell built his new house on Roxbury street, now the Odd Fellows building. The old ell of the Cheshire house was taken down and a new block, built of wood, on the south side of Roxbury street. Mrs. Lydia M. Handerson died and Dr. Thomas E. Hatch was appointed acting postmaster. Center street extended to School street.
- 1876.—The new High school building, now the Junior High, on Winter street was erected on the site of the old Academy building which was constructed in 1836, and had been occupied by the High school since 1853. The High school was kept in the city hall during the erection of the new building. As a Smith was appointed postmaster.
- 1877.—The old dwelling house on the Lamson property on the west side of Main street was moved to the rear and the present Lamson block erected in its place. The old house continued to be used as a dwelling until 1903, when it was taken down. The Keene Public Library was moved from the Colony block to Warrens block.
- 1878.—The First Congregational Society bought the property on the east side of Court street where the brick block now stands. The lot was formerly occupied by the cabinet shop of Abijah Wilder.
- 1879.—A new mechanical fire alarm striker was attached to the bell on the city hall building.
- 1880.—Clarke's block at the north side of Central Square, including the old Albe Cady house which was built soon after 1800, was nearly destroyed by fire. The present block

was built, and Liberty Hall which then occupied the third story of the building was dedicated. The city hall was enlarged and remodeled. An addition for a new room was built at the north end, the roof raised, tower extended, and a stage and balcony added. The city bought of Reuben Stewart, who had recently purchased it of the Baptist Society, the west part of the land on Vernon street, now occupied by the fire department. The Deluge engine house was moved from St. James street to this lot. Fisher Kirk and Sewall bought the store lot on the north side of West street formerly occupied by O. H. Gillett, where the new Howe block has been built this year, 1927.

- 1881.—The Public Library was moved to the new room built in 1880, at the north end of the City hall building. A large factory building was erected in the rear of the Lamson block, replacing the old tannery building that had stood there for nearly one hundred years. The factory building remained until taken down to make room for the Latchis theatre.
- 1882.—The brick building on the west side of Main street, formerly occupied by the Keene Five Cent Savings Bank, now by the jewelry store of Frank F. Stearns, was erected, replacing the old Lamson store building that was built during the early part of the last century. The heirs of Peter B. Hayward conveyed to George O. Hayward the bakery property at the corner of Main and Church streets.
- 1883.—Charles H. Stone bought of M. T. Tottingham & Co. their brick block next south of the city hall. The wooden block on the south side of Roxbury street, belonging to the Cheshire House property, was burned in August, and the present east wing of the Cheshire House built.
- 1884.—The City of Keene bought of the Baptist Society and of David M. Nichols, lands on the south side of Vernon street as additions to the fire department lot.

- 1885 The First Congregational Church block on Court street was built. The old Wilder cabinet shop that stood on the premises was moved to the rear, and was the most northerly of the two buildings that were removed in 1924 when the new parish house was built. George O. Hayward sold to N. G. Gurnsey & Sons the bakery property at the corner of Main and Church streets. The Cheshire Provident Institution bought of J. T. Colony and others the brick office building on Roxbury street, formerly the law office of Thomas M. Edwards and Wheeler & Faulkner, and built an addition to the bank block. The postoffice, which had occupied the adjoining store on the west, was moved to the new building, where it remained until removed to the Russell block in 1896. An additional story was built on the Keene National bank building, now Tierney's block. The Stevens fire alarm system was installed. A new building for the fire department was erected on Vernon street.
- 1886.—The new armory for the Keene Light Guards on Winter street was dedicated. It was formerly the Baptist meeting-house, built in 1839, with an addition on the north end extending to Center street. The Ashuelot Bank building was remodeled and a third story added. A third story was added to the Cheshire National bank building and other alterations made. Ormond E. Colony was appointed postmaster.
- 1890.—Rev. William O. White sold to Henry O. Coolidge, and Mr. Coolidge conveyed to the City of Keene the old Perry homestead on the east side of Washington street, for library and park purposes. Caleb T. Buffum built the present Buffum block on the west side of Main street, removing the old Λ. & T. Hall building that was erected by Moses Johnson about 1792. Vernon street was widened to better accommodate the fire department. Fred E. Barrett was appointed postmaster.

- 1891.—Elisha F. Lane bought of Brigham Nims the old Noah Cooke building and lot on the east side of Main street, south of the Cheshire House, and built the present brick building on that site. The south wing of the Cheshire house was again remodeled, the present front being built and the old Cheshire hall divided into rooms for hotel use. J. Fred Whitcomb, administrator of the estate of Mrs. Harvey A. Bill, sold to Charles L. Russell the Bill homestead on West street.
- 1892.—Charles L. Russell conveyed to the Young Mens Christian Association the Bill property on West street. The park in Central Square was enlarged a few feet at the south end, and with the adjoining portions of Central Square, filled and regraded. Concrete walks were laid in the park and granite paving around it. The fire station on Vernon street was enlarged. Main street was widened on the west side, and the line and grade established from West street to the railroad. The Sentinel Printing Co. purchased of the Young Mens Christian Association, who had bought it of the Railroad Co. in 1890, the old brick store and lot north of the passenger station.
- 1893.—The Sentinel building was erected this year and also that of the Young Mens Christian Association, the latter replacing the old Richardson tavern that was built about 1773, and later known as the Bill homestead.
- 1894.—The Keene Congregational Society (Unitarian) sold to Elisha F. Lane their lot at the corner of Main and Church streets, and Mr. Lane built the E. F. L. block. The society had purchased the old Dorr lot on Washington street in 1892, and erected the present stone church building this year. N. G. Gurnsey & Sons removed the old Ames building and built the north part of the Gurnsey block. Main street was widened and the line and grade established on the east side from Church to Railroad streets. The Holbrook Grocery Co. erected their warehouse on the east side of St. James street.

1895.—The Russell block at the corner of Central Square and West street was built, replacing the old Keves block built in 1833. The south part of the Gurnsey block was built on the site of the old Moses Johnson store and former residence of the elder Governor Samuel Dinsmoor and the birthplace of the younger governor. It was built prior to the year 1800. Fred A. Barker was appointed postmaster. A small addition was made to the rear of the city hall building to enlarge the office of the superintendent of water works and sewers. The Keene National bank sold its building on the west side of Main street to John C. Tierney and moved their banking rooms to the north room in the E. F. L. block which they have just vacated, (1927).

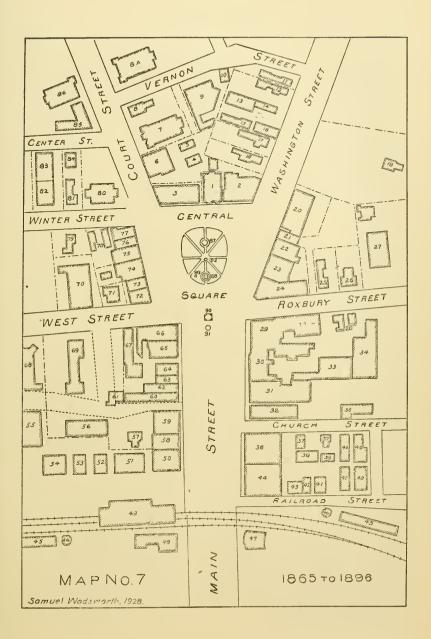
REFERENCES TO MAP NO. 7, 1865 TO 1896

Nο

- 1. First Congregational Church.
- Clarke's block.
- 3. Ball's block.
- 4. Dwelling.
- 5. Dwelling, formerly Abijah Wilder's cabinet shop.
- 6. Brick block owned by the First Congregational Society, built in 1885.
- 7. Baptist Church, built in 1874.
- 8. Baptist parsonage.
- 8A. Second Congregational Church, built in 1868.
- 9. Keene Fire Department building, erected in 1885 and enlarged in 1892.
 10. Former Deluge engine house, moved here.

- Residence of William S. Briggs.
 Residence of Joseph G. Warren.
 Livery stable.
 A one story building occupied by David Russell as a carriage and sleigh salesroom.
- 15. Building used in connection with the livery stable.16. Warren's block, built in 1873.

- Residence of Dr. A. S. Carpenter.
 Residence of Robert C. Shelly and later of Ervin J. Davis.
- The former Justus Perry residence.
- 20. The City Hall.
- 21. Charles H. Stones block, built in 1866.
- 22. Bridgman's block, built in 1866. 23. The Colony block, built in 1870.
- 24. Building of the Cheshire Provident Institution, built in 1870. An addition on the east was built in 1885.
- The Elbridge C. Whitcomb house. 25.
- 26. The old Kimball house.
- 27. Residence of Dr. George B. Twitchell, built in 1875.



- 28. Buildings belonging to the Cheshire House, moved here from Court street.
- 29. The Cheshire House,
- 29A. Cheshire House block, built in 1883. 30. South wing of the Cheshire House.
- 31. Elisha F. Lane's upper block, built in 1891.
- 32. Bakery of P. B. Hayward & Co.
- 33. Cheshire House stables.
- 34. Livery stable of F. C. & L. A. Nims.
- 35. Brick block of F. P. Duffy.
- 36. Elisha F. Lane's E. F. L. block, built in 1894.
- 37. Two Dwellings, owned by Walter Searle.
- 38. Large frame building used for an Armory.
- 39. Blacksmith shop of Young Jones. Moved here from the corner of Main and Marlboro streets.
- Buildings of the J. & F. French & Co.'s. carriage and sleigh manufactory.
- 41. Building owned by John M. Barry.
- 42, 43, Marble and granite works of Camille Gonyou.
- 44. The Gurnsey block, built in 1894, '95.
- 45. Woodsheds of the Cheshire railroad.
- 46. Water tanks of the Cheshire railroad.
- 47. Boston & Maine engine house, built in 1874 near the site of the Dr. Twitchell house.
- 48. The former Daniel Watson house, owned by the Cheshire Railroad Company.
- 49. The passenger station of the Cheshire railroad.
- 50. The Sentinel block, built in 1893.
- 51. Warehouse of J. Cushing & Co., grain merchants.
- 52, 53. Store houses.
- 54. Warehouse of D. L. Pollard & Co.
- 55. Warehouse of the Holbrook Grocery Company.
- 56. Factory building owned by the Griffin estate, built in 1881.
- 57. Former Lamson dwelling, moved back from Main street.
- 58. The old Kingsbury block.
- 59. The Lamson block, built in 1877.
- The Five Cent Savings Bank block, built in 1882, owned by the Griffin estate.
- 61. Part of the former Lamson tannery. Used as a stable.
- 62. Wright's block.
- 63. Tierney's block.
- 64. Cheshire National Bank block.
- 65. The Buffum block, built in 1890.
- 66. St. Johns block, owned by the heirs of John Henry Elliot.
- 67. Brick store building, owned by the Elliot estate.
- 68. St. James Church.
- 69. Former Lamson house, residence of Gen. S. G. Griffin.
- 70. The Young Mens Christian Ass'n building, erected in 1893.
- 71. Fisher, Kirk & Sewall's building.
- 72. The Russell block, built in 1895. Postoffice from 1896 to 1911.
- 73. Ashuelot National Bank.
- 74. The Whitcomb block.
- 75. The Gerould block.

76. Block owned by S. A. Gerould.

77. Block owned by Farnum F. Lane.

78. Dwelling house owned by Samuel A. Gerould.

79. Residence of Norris G. Gurnsey.

80. The Court House.

81.

Residence of Dr. Gardner C. Hill. Former Baptist Church, owned by Caleb T. Buffum. 82. 83. Addition to the Baptist church, used as an armory. 84. Former Leonard gun shop, moved here for a dwelling.

85.

- The Barker block, built about 1870.

 The Barker block, built about 1870.

 Grace Methodist Church, built in 1869 on the site of the former church, built in 1852, moved to Vernon street.

 The Allan Ingersoll fountain, erected in 1896, removed in 1913.

 A flag pole, removed in 1877 after standing several years.

 Band stand on the site of the old town well or cistern.
- 89. 90.

Watering trough, erected in 1870. Drinking fountain, erected about 1870. 92

- 1896.—A fountain, called the Ingersoll fountain, was erected in the park on Central Square from funds left by the will of Caroline H. Ingersoll in memory of her brother, Allan H. Ingersoll. It remained there about eighteen years when it was removed. The postoffice was moved from the Bank block to the Russell building at the corner of West street. An addition was made to the rear of the Cheshire National bank building. The east line of Main street was established from Roxbury street to Church street, and the roadway from Central Square to the railroad graded and a macadam pavement laid.
- 1897.—Charles A. Jones built the large building for manufacturing purposes on Church, Wells and Railroad streets, replacing the old buildings formerly used as a carriage manufactory by J. & F. French.
- 1898.—Jerry P. Wellman was appointed postmaster, E. F. Lane erected a small brick building for a store on the south side of Church street, east of the E. F. L. block.
- 1899.—Elisha F. Lane built a large extension on the east end of his upper block on the east side of Main street. Thaver library building, formerly the residence of Henry Colony, was completed and the Keene Public Library moved from its former location in the north store in the city hall building to it.

- 1900.—The Keene Electric Railway from Marlboro to West Keene was built. E. F. Lane bought of N. G. Gurnsey & Sons, the west part of their Bakery property, fronting on Main street, and Messrs. Gurnsey & Sons built their new bakery on the east part of their lot, on the north side of Church street, and moved their bakery into it. The bakery had been established in its former place since 1816. The Abbott Grocery Co. built a large addition to their warehouse on Railroad square, that they had occupied since 1890.
- 1901.—E. F. Lane built his brick block on the corner of Main and Church streets, where the bakery formerly stood. He also built a brick building on his Cooke lot on the east end of his upper block. The heirs of George Kingsbury sold to William P. Chamberlain the Kingsbury building on the west side of Main street. The property had been owned by the Kingsbury family since 1814. Mr. Chamberlain bought of Margaret L. Griffin a small piece of the Lamson land to enlarge his lot on the west. Mrs. F. A. Corey built the Corey block on the south side of Vernon street.
- 1904.—William P. Chamberlain & Co. bought of the heirs of Samuel A. Gerould their property on Central Square and Winter street and erected the Chamberlain block. A. H. Bruder bought of William P. Chamberlain the Kingsbury property on the west side of Main street and Mr. Bruder built a brick addition to the west end of the old Kingsbury building. A new band stand was built at the north end of Main street on the site of the old one removed a few years before. The Odd Fellows Association bought the Dr. George B. Twitchell homestead on Roxbury street and remodeled the house for their use. Wildey hall was built in connection with the old house.
- 1906.—The heirs of Elbridge Clarke sold the Clarke property on the north side of Central Square, and the house on the west side of Washington street to J. Whitney Buckminster, Adolf W. Pressler and Ervin J. Davis.

- 1907.—A part of the old Lamson property, belonging to the heirs of Margaret L. Griffin, was purchased by the Federal Government as a site for a post office building. A street (Federal street including part of Lamson street) was laid out southerly and westerly from West to St. James street, passing through the old tannery building that was built by William Lamson in 1787, which was removed. As the first postoffice established in Keene was in the old Richardson tavern on the site of the present Y. M. C. A. building, the new site will be directly opposite.
- 1910.—The old Lamson house on West street was demolished preparatory to the erection of the new postoffice. Ben O. Aldrich was appointed postmaster in the place of Jerry P. Wellman who had resigned. The new railway station was erected and the former station which was built in 1847, removed. Charles L. Griffin and others sold to the Nims Brothers a piece of land at the corner of West and Federal streets. Central Square was re-graded and a new pavement of vitrified brick laid.
- 1911.—The new Federal building for the postoffice was erected on the site of the former Lamson house. Nims Brothers built a new brick block for stores and offices on their new lot at the corner of West and Federal streets. Lamson street was extended to Main street. The house on Winter street formerly occupied by Dr. G. C. Hill was removed and an extension of the Court House towards the west commenced.
- 1912.—The erection of the new High School building on the Coolidge, or former Perry lot, was commenced. The Citizens National Bank and the Keene Savings Bank fitted up new quarters in the Russell block recently vacated by the post office. The Court house extension was completed this year. The heirs of John Henry Elliot bought of the Lamson estate a tract of land on the east side of Federal street, south of the new Nims building. Ornamental lights were placed around the Common on Central Square.

- 1913.—The land of Mrs. Mary Elliot, formerly the Edwards land, in the rear of the City Hall was purchased by the city as an addition to the City Hall lot, and new buildings ereeted on it for the use of Water and Sewer and the Highway departments. The Ingersoll fountain, erected in the park in 1896 was removed. Λ brick pavement was laid on West street from Central Square to St. James street.
- 1915.—About this time the Elliot block was built on the east side of Federal street.
- 1920.—Charles L. Griffin and others sold to Henry Swan the two Lamson blocks and all adjoining land formerly belonging to the Lamson estate on the west side of Main street, and Mr. Swan sold to Fred O. Whipple the block and land immediately north of Lamson street, between Main and Federal streets.
- 1921.—Elisha F. Lane sold to Charles C. Baldwin the northerly part of the former Laton Martin property on the west side of Main street. The heirs of Leonard Wright sold to Roy V. Whitney the Wright block on the west side of Main street.
- 1922.—Henry Swan sold to Demetrius Latchis the Lamson block and land west of it, being part of the Lamson estate which he purchased in 1920. He also sold to Arthur B. Nims the land north of Lamson street and west of Federal, where Mr. Nims erected the brick building now occupied by the Nims Plumbing Co. Flora B. Shepardson sold to F. Λ. Putnam & Co. the frame building on the north side of West street east of the Y. M. C. Λ. building, formerly owned by her father, James B. Fisher and occupied by Fisher, Kirk & Sewall dealers in stoves and tinware.
- 1923.—Charles C. Baldwin removed the old Laton Martin house on the west side of Main street which was built by the Hon. Peleg Sprague in 1795, and erected the Colonial theatre. Demetrius Latchis removed the old factory building in the rear of the Lamson block and built the Latchis theatre.

- 1924.—Additional land was purchased at the east end of the school lot and a large addition to the High School building erected. The Ashuelot and the Citizens National Banks combined under the name of the Ashuelot, Citizens National Bank, and bought the Russell block at the corner of Central Square and West street. The Keene Savings Bank bought the former Ashuelot Bank building. The Cheshire National Bank erected a new front and made other improvements to their Bank building. The First Congregational Society built a new Parish house on Court Square. in the rear of their church, removing the two old Wilder buildings that had occupied the site for many years. Charles C. Baldwin sold to Demetrius Latchis the Colonial theatre. Fred E Howe sold to Carl F Bloomer the old Armory building on the north side of Winter street, formerly the Baptist Church. The new Soldiers monument and flag pole was erected at the north end of Main street.
- 1925.—The Keene Savings Bank put on a new front and otherwise improved the old Ashuelot Bank building which they purchased in 1924. The Ashuelot, Citizens Bank also put a new front and remodeled its banking rooms in the Russell block. The Cheshire County Savings Bank also remodeled the banking rooms in the Bank block. Bloomer & Haselton re-fitted the Armory on Winter street for store purposes and later built an addition on the east side for the same purpose. The heirs of Elbridge G. Whitcomb sold to Morris Medvidosky the former Whitcomb homestead on Roxbury street and Mr. Medvidosky enlarged the house making two stores. F. A. Putnam & Co. sold the premises on the north side of West street, which they purchased in 1922, to George G. Doucoumes. New and brilliant street lights were installed around Central Square and on the adjacent parts of the radiating streets.
- 1926.—The Keene Fire Department building on Vernon street was badly damaged by fire. It was rebuilt on an enlarged and improved plan. The Keene National Bank purchased

of the Keene Gas & Electric Co. the old frame building and lot on the north side of Central Square, east of the church. The old building was taken down and the erection of a modern bank building commenced. Charles Gale Shedd bought of the heirs of the Farnum F. Lane estate the building which he had occupied at the corner of Central Square and Winter street. This building is the north half of the old Court House built in 1824. Reginald Howe sold to John Elliot the Buffum block on the west side of Main street which he had received as a share of the estate of Caleb T. Buffum. The Keene Gas & Electric Co. was sold to the Public Service Company of New Hampshire. Frank J. Bennett built the Bennett block on the west side of Washington street.

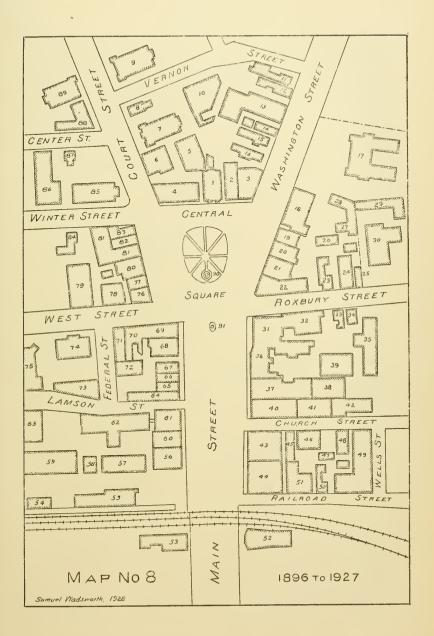
- 1927.—Reginald Howe bought of George J. Doucoumes the old frame building and lot on the north side of West street east of the Y. M. C. A. building, which he removed and erected the Howe block. The heirs of Elbridge C. Whitcomb conveyed all the remaining title to the Whiteomb block on the west side of Central Square to J. Fred Whitcomb. The heirs of Mrs. George Ball conveyed to Robert F. Carroll and Frank M. Wilder the Ball block on the north side of Central Square. The Gurnsey block at the corner of Main and Railroad streets was conveyed to J. J. Newberry & Co.
- 1928.—The City Hall was remodeled. The former stores were converted into city offices and a comfort station installed in the basement. The awning was removed and the exterior eleaned and re-finished

REFERENCES TO MAP NO. 8, 1896 TO 1927

With an index to dates under which, in the accompanying text, the establishment and development of the various lots and buildings can be traced.

No.

First Congregational Church or "Meetinghouse." 1754, 1773, '84, '86, 1. '88, '92, '94, 1828, '30, '40, '59.
2. Keene National Bank, 1926.



- Public Service Company of New Hampshire, block, 1799, 1808, '25, '27, '28, '39, '48, '57, '80, 1906, '26,
- Ball's block, owned by Carroll & Wilder, 1821, '27, '28, '49, '63, 1927,
- First Congregational Parish House, 1924.
- Former First Church block, owned by Frank Huntress. 1828, '78, '85.
- 7 Baptist Church, 1872, '74.
- Baptist parsonage, formerly the residence of Abijah Wilder, Jr. 8
- Court Street Congregational Church, formerly the Second Congregational, 1868.
- 10. Building of the Keene Fire Department, 1880, '84, '85, '92, 1926.
- 10A. The Corey block, 1901.
- 11. Former residence of F. A. Corev, now Dr. Tighe, 1846, '66,
- 12. Store of Leon M. Willard, electrician, 1835, '44, '67.
- 13. The Bennett block, 1803, '06, '30, '34, '65, 1926.
- 14. The Warren block, 1793, 1844, '46, '65, '73,
- 15. Former Dr. Carpenter house, owned by the Pub. Service Co. of N. H. 1814, '23, '30, '46, '59,
- 16. Former residence of Ervin J. Davis, owned by the Pub. Service Co. of N. H. 1799, 1807, '11, '14, '26, '46, '49, '72.
- 17.
- High School building, 1912, '24.
 The City Hall, 1785, '97, 1800, '07, '17, '21, '46, '47, '48, '64, '65, '66, '74, 18. '79, '80, '95, 1928.
- 19. The Knowlton & Stone block, 1866, '68, '83.
- 20. The Bridgman block, 1800, '59, '62, '66.
- The Colony block, 1799, 1815, '58, '59, '64, '65, '70. 21.
- The Cheshire County Savings Bank building, 1815, '16, '17, '27, '51, '65, 22.
- 23. Residence and store owned by Morris Medvidofsky, 1838, '55, 1925.
- Store building, formerly the Kimball house, owned by James T. 24. Melvin, 1841, '50.
- 25. Brick store of James T. Melvin.
- 26. Store house of Knowlton & Stone.
- 27. Building occupied by the Water & Sewer department, 1913.
- 28. Office of the Keene Highway Department, 1913.
- 29. Garages.
- 30. Odd Fellows building and Wildey hall, former residence of Dr. George B. Twitchell, 1874, '75, 1904.
- Cheshire House, owned by the heirs of Peter B. Hayward. 1786, '90, '95, 1808, '11, '14, '19, '22, '25, '36, '37, '51, '59, '63, '66. Cheshire House block. 1875, '83. 31.
- 33, 34. Store buildings belonging to the Cheshire House. Moved here from Court street.
- Garage, former livery stable of F. C. & L. A. Nims. South wing of the Cheshire House. 1786, '90, '91, '95, '99, 1808, '11, '15, '16, '38, '53, '56, '59, '63, '66, '91. The upper Elisha F. Lane block, 1786, 1806, '08, '58, '91, '99, 1901.
- 37.
- 38. Addition to the Lane block.
- Garage of Guy Fairfield. 39.
- Brick block erected by Elisha F. Lane on the site of the former bakery building. 1806, '07, '16, '51, '55, '82, '85, 1900, '01. 40.
- 41. Bakery of Gurnsey Brothers & Co. 1900.
- 42. The Duffy block.
- The E. F. L. block, owned by the E. F. Lane estate 1829, '67, '94.

- 44. The Gurnsey block. 1797, '98, 1801, '06, '28, '36, '46, '63, '64, '68, '94, '95, 1927.
- 45. Brick store building, erected by Elisha F. Lane. 1898.
- 46. The Ferdinand Petts block, moved from the rear of the lot.
- 47. Blacksmith shop. This was formerly the Freeman shop at the corner of Main and Marlboro streets.
- 48. Building formerly part of the J. & F. French carriage manufactory. Later the Majestic theatre.
- 49. Brick factory built by Charles A. Jones, 1897, now owned by the Fitch Motor Co.
- 50. Store building, formerly of John M. Barry.
- 51. Marble and granite works of Harry H. Spaulding.
- 52. Garage of Perley F. Safford. Site of the former Dr. Twitchell house. 1797, 1813, '74.
- 53. The Crystal Cafe, formerly the Daniel Watson house, 1785, '95, 1839, '41, '46.
- 54. The American Express office.
- The Boston & Maine passenger station. 1734, 1804, '15, '18, '45, '46, '47, 1910.
- Brick block of the Sentinel Printing Co. 1806, '11, '18, '25, '29, '34, '35, '46, '92, '93.
- 57. Warehouse of J. Cushing & Co., grain merchants.
- 58. Storehouse.
- 59. Warehouse of the Abbott Grocery Co. 1900.
- The Bruder block, formerly the Kingsbury building. 1806, '12, '14, 1901, '04.
- 61. The Lamson block, owned by Demetrius Latchis. 1814, '77, 1920, '22.
- 62. The Latchis theatre, 1923.
- 63. Warehouse of the Holbrook Grocery Co. 1894.
- Former Five Cent Savings Bank block, owned by Fred O. Whipple. 1882, 1920.
- The former Wright block, now owned by Roy V. Whitney. 1792, 1838, '54, 55, '59, '65, 1921.
- 66. Tierney's block, 1855, '85, '95.
- The Cheshire National Bank building. 1804, '15, '23, '33, '46, '47, '86, '96, 1924.
- The Buffum block, owned by John Elliot. Site of the old A. & T. Hall store. 1792, 1802, '15, '55, '60, '90, 1926.
- 69. The St. John block, owned by the Elliot heirs. 1773, 1814, '15, '60, '68.
- 70. Store building owned by the Elliots. 1814, '15, '55, '57.
- 71. Brick block of L. A. & F. C. Nims, 1910.
- 72. Brick building of the Elliot estate, 1792, 1815, '55, '63, '65, '66, '69, 1912, '15
- 73. Building of the Nims Plumbing Company, 1920, '22,
- 74. The U. S. Postoffice building, site of the former Lamson and Griffin house. 1801, '04, '40, 1907, '11.
- 75. St. James (Episcopal) Church and Parish house. 1770, 1860, '63.
- The Russell block, postoffice from 1896 to 1911. 1832, '33, '95, 1912, '24, '25.
- 77. The Keene Savings Bank building, formerly of the Ashuelot National Bank. 1833, '86, 1924, '25.
- 78. Reginald Howe's block. 1840, '44, '56, '60, '67, '80, 1922, '25, '27.

The Young Mens Christian Association building, site of the old Richardson tavern. 1773, 1820, '39, '42, '46, '91, '92, '93. The Whitcomb block, formerly of John Prentiss. 1824, '25, '35, '42,

80.

'58, 1927,

The Chamberlain block, site of the former Gerould building, 1824, 81. '25, '28, '35, 1904, 82. Brick building occupied by G. H. Tilden & Co., south half of the

former court house. 1808, '09, '24, '40, '48, '57, 1904.

Former Lane block, now owned by Charles G. Shedd, north half of 83. Former court house. 1808, '09, '24, '40, '48, '60, '67, '71, 1926. Former residence of Norris G. Gurnsey, 1846, '47, '66. The Court House, 1788, '96, 1808, '32, '40, '48, '57, '58, 1911, '12. Former Baptist Church, later the Armory, now owned by Carl F.

24

85

86. Bloomer, 1832, '39, '86, 1924, '26.

87. Dwelling, former Leonard's gun shop moved here.

88. The Barker block, 1861, '70.

Grace Methodist Church, 1852, '69. 89.

The Soldiers Monument, 1871.

Soldiers memorial of the World war, 1924.

Central Square or the Common. 1737, '61, '70, '86, '88, '89, 1820, '24, '28, '44, '51, '56, 1910, '12, '13, '25.

Center street, 1866, '75,

Church street, 1754, 1806, '11,

Court street, 1796, '99, 1805, '08, '28,

Federal street, 1907.

Lamson street, 1907, '11.

Main street, 1734, '36, '38, '54, '61, '75, '99, 1892, '94, '96.

Railroad street, 1846, '71.

Roxbury street, 1754, '95, 1804, '06,

Vernon street, 1869, '74, '90.

Washington street, 1754, '95, 1805, '06.

West street, 1740, '73, '85, 1828, 1913.

Winter street, 1832.

Piety lane, 1773.

Pleasant street, 1773, '85.

Poverty lane, 1740, '54, '73.

Prison street, 1785.

The Green, 1775, '88.

Coolidge park, 1787, '94, '95, 1803, '16, '63, '90.

The old Center schoolhouse, 1793, 1844, '46.

The old Court house and town hall, 1788, '96, 1808, '09, '24.

The old Cheshire bank, 1803, '04.

Old fire societies and engine house, 1809, '22, '29, '47.

The old horse sheds, 1789, 1820, '21, '28.

The old causeway and town brook, 1740, '54, '61, 1805.

The old jail or "Gaol," 1785, 1833.

Public library, 1874, '77, '81, '99,

Postoffices and postmasters, 1791, '94, '99, 1802, '08, '11, '13, '18, '25, '33, '37, '41, '45, '49, '53, '61, '65, '70, '74, '75, '76, '85, '86, '90, '95, '96, '98, 1907, 1911.

ORDINANCES AND JOINT RESOLUTIONS



ORDINANCES AND JOINT RESOLUTIONS

CITY OF KEENE

In the year of our Lord one thousand nine hundred and twenty-seven

AN ORDINANCE relating to firearms and explosives.

Be it ordained by the City Councils of the City of Keene, as follows:

Section 1. That the title of Chapter XXX of the Keene City Ordinances of November 20, 1924, shall henceforth be—RELATING TO FIREARMS AND EXPLOSIVES.

Section 2. That section 3 of said chapter be amended by striking out the whole section and insert in place thereof the following:

Section 3. The penalty for violation of sections 1 and 2 hereof shall be a fine not exceeding twenty dollars, and costs of prosecution.

Section 3. That new sections, to be known as section 4, section 5, section 6, be added to said chapter, which sections are as follows:

Section 4. No person, association, partnership or corporation, shall use, cause, or permit to be used, any building, land, or place, for the storage, deposit, or keeping of gunpowder, giant powder, dynamite, blasting powder, nitro-glycerine, or other like explosive, in quantities over 15 pounds, unless said building or place of deposit is at least 1,000 feet from any dwelling house, public road or public place, municipal water system, dam, reservoir, mains, or other principal parts thereof, and under a license from the Mayor and Board of Aldermen.

Section 5. Any person, association, partnership or corporation that shall violate the provisions of section 4 shall be fined not to exceed \$25 for each offense. The imposition of one penalty for any violation of section 4, shall not excuse the violation, or permit it to continue; and all violations or defects shall be required to be corrected or remedied within a reasonable time, and when not otherwise specified each five days that prohibited conditions are maintained, shall constitute a separate offense.

Section 6. The application of the penalty provided in section 5 shall not be held to prevent any action to secure the removal of the prohibited condition by suit at law or in equity, as provided by the ordinances of the city, or by the laws of the state.

Passed Dec. 1, 1927.

Keene, N. H., Dec. 16, 1927.

Mr. Herman K. Keller, Administrator of the Estate of the late Mrs. Elizabeth Wright, begs to give to the City of Keene, N. H., the sum of five hundred dollars, to be held in trust, the income only to be used for the upkeep and repairs of the Wright lots No's. 25 and 26, Sect. 5, in Woodland Cemetery, Keene, N. H.

The Estate of Elizabeth Wright, HERMAN K. KELLER, Executor.

A JOINT RESOLUTION relating to the Elizabeth Wright Cemetery Fund.

Resolved by the City Councils of the City of Keene, as follows:

That the city of Keene, by its councils, hereby accepts the Elizabeth Wright Cemetery fund of five hundred dollars, in trust, however, the income only to be used in the care of Lots No. 25 and 26, Sect. 5, Woodland Cemetery. The city clerk shall

receipt for said fund, which shall be invested by the Trustees of Trust Funds according to law.

Passed Dec. 29, 1927.

In the year of our Lord one thousand nine hundred and twenty-eight

A JOINT RESOLUTION relating to regular meetings.

Resolved by the City Councils of the City of Keene, as follows:

That the City Councils meet on the first and third Thursdays of each month, at 7.30 o'clock p. m., for the transaction of general business.

Passed Jan. 3, 1928.

A JOINT RESOLUTION providing for any deficiency in the City Treasury.

Resolved by the City Councils of the City of Keene, as follows:

That the joint standing committee on Finance be and hereby is authorized to borrow, on the credit of the City of Keene. sums of money, not exceeding in the aggregate the amount of fifty thousand dollars, sufficient to cover any deficiency in the treasury that may occur by reason of paying the current expenses of the city government; and to execute through the mayor and the city treasurer all papers necessary to carry out the provisions of this bill; said loans to be temporary and to be paid out of the revenues of the current year.

Passed Jan. 5, 1928.

No. 4 Cherry Hill, Bellows Falls, Vt.

To the City Councils:

The undersigned desires to give to the City of Keene, in trust, however, the sum of one hundred dollars, the income only to be used in the care of Lot No. 96, Greenlawn Cemetery, sit-

uated on West Avenue, intending that said income shall be used on my half of said lot.

I have accepted the City Clerk's receipt for said amount and desire the City of Keene to accept the same.

WILLIAM H. PIERCE.

A JOINT RESOLUTION relating to the William H. Pierce Cemetery Fund.

Resolved by the City Councils of the City of Keene, as follows:

That the City of Keene, by its councils, hereby accepts the William H. Pierce Cemetery Fund of one hundred dollars, in trust, however, the income only to be used in the care of his half of Lot No. 96 in Greenlawn Cemetery. The city clerk shall receipt for said fund, which shall be invested by the Trustees of Trust Funds according to law.

Passed Jan. 19, 1928.

To the City Councils:

The will of Milton Blake contains the following bequest:

2. I give and bequeath to the City of Keene the sum of one hundred dollars, in trust, the income thereof only to be used for the eare of my family lot in Woodland Cemetery.

The executor requests that you accept the fund.

Jan. 19, 1928. FRANK H. WHITCOMB.

A JOINT RESOLUTION relating to the Milton Blake Cemetery Fund.

Resolved by the City Councils of the City of Keene, as follows:

That the City of Keene, by its councils, hereby accepts the Milton Blake Cemetery fund of one hundred dollars, in trust, however, the income only to be used in the care of the Milton Blake family lot in Woodland Cemetery.

The city clerk shall receipt for said fund, which shall be invested by the Trustees of Trust Funds, according to law.

Passed Jan. 19, 1928.

A JOINT RESOLUTION relating to water.

Resolved by the City Councils of the City of Keene, as follows:

That the water main be extended beginning at Baker street then southerly in Belmont avenue about six hundred and thirty feet at an estimated cost of thirteen hundred dollars (\$1,300.00). Provided, however, that a suitable right of way be deeded to the City of Keene and that a guarantee of seven and one half percent be paid annually on cost of construction.

Passed Jan. 19, 1928.

AN ORDINANCE amending Chapter V, Sect. 1, City Ordinances.

Be it ordained by the City Councils of the City of Keene, as follows:

That at the end of the fifth line of Sect. 1, Chapter 5, City Ordinances, the words "and drain" be inserted.

Passed Jan. 19, 1928.

A JOINT RESOLUTION relating to the remodeling of City hall.

Resolved by the City Councils of the City of Keenc, as follows:

That the sum of twenty-eight thousand one hundred thirty-one dollars and seventy-five cents (\$28,131.75) be, and hereby is appropriated from any money in the treasury not otherwise appropriated, for the purpose of remodeling City hall.

That the joint standing committees on Finance and Land and Buildings be, and are hereby authorized to enter into a contract with Glenroy W. Scott, Contractor, for the remodeling of City Hall according to plans and specifications on file, as revised.

Passed Feb. 2, 1928. In Board of Common Council In Board of Mayor and Aldermen

Voted: That the American Flag shall be displayed at each and every polling place during elections by voters in their several wards.

Passed Feb. 16, 1928.

A JOINT RESOLUTION relating to water.

Resolved by the City Councils of the City of Keene, as follows:

That the water main be extended beginning at Park avenue then in Pine Banks Development on the following streets, Cedar, Needle and Cone a distance of fifteen hundred and seventy feet at an estimated cost of twenty five hundred dollars \$2,500.00). Provided, however, that a suitable right of way be deeded to the City of Keene and that a guarantee of seven and one half percent annually be paid on the cost of constructing said water main.

Passed Feb. 16, 1928.

Feb. 7, 1928.

Mr. Frank H. Whitcomb, City Clerk, Keene, New Hampshire.

Dear Sir: Clarissa A. Kendall Estate

I enclose herewith check for \$100.00, which is to be held in trust by the City of Keene and the income therefrom is to be used for the proper maintenance and care of the cemetery lot of the late Mrs. Clarissa A. Kendall.

Yours very truly,

J. J. LANDERS.

A JOINT RESOLUTION relating to the Clarissa A. Kendall Cemetery Fund.

Resolved by the City Councils of the City of Keene, as follows:

That the City of Keene, by its Councils, hereby accepts the Clarissa A. Kendall Cemetery fund of one hundred dollars, in trust, however, the income only to be used in the care of her lot in Woodland Cemetery.

The city clerk shall receipt for said fund, which shall be invested by the Trustees of Trust Funds according to law.

Passed Feb. 16, 1928.

A JOINT RESOLUTION relating to State Aid Trunk Line Maintenance.

Resolved by the City Councils of the City of Keene, as follows:

That in connection with a like sum to be set aside by the State of New Hampshire, the sum of seven thousand three hundred dollars be and hereby is appropriated for Trunk Line Maintenance.

Passed Feb. 16, 1928.

A JOINT RESOLUTION relating to sewers.

Resolved by the City Councils of the City of Keene, as follows:

That the sewer main be extended beginning at Marlboro street then in Eastern avenue about two hundred and fifty feet to house No. 195 Eastern avenue at an estimated cost of one hundred and seventy three dollars and seventy cents (\$173.70).

Passed Feb. 16, 1928.

A JOINT RESOLUTION relating to annual appropriations.

Resolved by the City Councils of the City of Keene as follows:

That in accordance with the recommendations of the Joint Standing Committee on Finance the following named sums be and hereby are appropriated:

Ordinary city charges,		\$18,000.00
Highway department		
General maintenance,	\$32,000.00	
Permanent improvement,	20,000.00	
Oil and tar treatment,	18,000.00	
Patrol maintenance,	8,000.00	
Permanent improvement of bridges	, 2,000.00	
Cement sidewalks,	3,000.00	
New equipment,	10,000.00	
Street cleaning,	3,300.00	
Snow removal,	3,000.00	
Street signs,	250.00	
Zone painting,	600.00	
Care of trees,	1,000.00	
Rubbish collection,	500.00	
Incinerator,	1,000.00	
New sidewalks,	3,000.00	
Engineering,	1,250.00	
		\$106,900.00
Fire department		
Maintenance,	\$18,500.00	
Inspection,	100.00	
		\$18,600.00
Police department,		15,000.00
Street lighting,		18,120.00
Public library		
Maintenance,	\$6,000.00	
Books,	1,100.00	
		\$7,100.00

Drain department		
Maintenance and construction,		\$8,000.00
Health activities and recreation		
Health department,	\$1,500.00	
Aid to Elliot Community hospital,	4,000.00	
Aid to Kecne District or Visiting	· · · · · · · · · · · · · · · · · · ·	
Nurse association,	1,500.00	
Public parks,	500.00	
Public play grounds,	800.00	
-		\$8,300.00
Overseer of poor		
City paupers,	\$4,000.00	
Aid to soldiers and their families,	1,000.00	
		\$5,000.00
Cemetry department,		2,000.00
Patriotic observances,		
Memorial Day,	\$300.00	
Fourth of July,	300.00	
-		\$600.00
Reforesting watershed,		400.00
Payments on indebtedness		
Arlington water notes,	\$2,500.00	
Highway construction, loan of 1922,	2,500.00	
County property note of 1925,	2,000.00	
Fire station, loan of 1926,	2,500.00	
Water improvement, notes loan of		
1924,	14,000.00	
Memorial annuity,	450.00	+00 050 00
_		\$23,950.00
Interest on indebtedness		
Arlington water notes,	\$318.75	
Highway construction, loan of 1922,	531.25	
County property, note of 1925,	540.00	
Fire station, loan of 1926,	1,012.50	

Water improvement, notes of 1924, 4,760.00

\$7.162.50

\$239,132,50

And that the sum of two hundred thousand dollars be raised by taxation the present year.

Passed Feb. 16, 1928.

A JOINT RESOLUTION relating to Pine Tree Blister Rust. Resolved by the City Councils of the City of Keene, as follows:

That the sum of four hundred dollars (\$400.00) be appropriated for the eradication of the Pine Tree Blister Rust on the city's land in the town of Roxbury.

Passed Feb. 16, 1928.

I desire to give to the City one hundred dollars (\$100) in trust the income to be used toward the care and maintenance of Lot five hundred forty-three (543) in Greenlawn Cemetery, and request that the City Councils accept the same.

Keene, New Hampshire, February 16, 1928.

MABEL B. DICKSON,
By her Attorney,
O. E. Cain.

A JOINT RESOLUTION relating to the Mabel B. Dickson Cemetery Fund.

Resolved by the City Councils of the City of Keene, as follows:

That the city of Keene, by its councils, hereby accepts the Mabel B. Dickson Cemetery fund of one hundred dollars, in trust, however, the income only to be used in the care of Lot No. 543 in Greenlawn Cemetery.

The city clerk shall receipt for said fund, which shall be invested by the Trustees of Trust Funds according to law.

Passed Mar. 1, 1928.

February 11, 1928.

Supt. of Cemeteries, 80 Page street, Keene, N. H.

In the will of the late Mason Foster, of whose estate I am executor, he left \$50 the income from which was to be used to keep up the grave of his father, Ephraim Foster, location of which is given as Lot 8, Sect. 5, Woodland, Beech Hill, Keene, N. H. As your cemetery organization will accept nothing less than \$100 donations for permanent care, the heirs here have donated the other \$50, as we are sure he would have left the required amount had he known.

Therefore I am enclosing a receipt for \$100 which if you will sign and return to the First National Bank of this city, they will forward you a draft for that amount.

Respectfully yours,

W. C. BUSH, JR., Executor.

A JOINT RESOLUTION relating to the Ephraim Foster Cemetery Fund.

Resolved by the City Councils of the City of Keene, as follows:

That the City of Keene, by its councils, hereby accepts the Ephraim Foster Cemetery fund of one hundred dollars, in trust, however, the income only to be used in the care of Lot No. 8, Section 5, Woodland Cemetery.

Said fund shall be invested by the Trustees of Trust Funds according to law.

Passed Mar. 1, 1928.

Keene, N. H., Feb. 17, 1928.

To the City Councils

By the will of Lucy R. Willard, late of Keene, she bequeathed to the City of Keene the sum of two hundred dollars to be held in trust. The income of same to be used for the per-

petual care of her Cemetery Lot No. 21, Sec. 9, Woodland Cemetery.

We are prepared to pay over this sum as soon as the City Councils will accept the same.

Respectfully,
F. M. LAMSON,
E. D. HAYWARD,
Executors.

A JOINT RESOLUTION relating to the Lucy R. Willard Cemetery Fund.

Resolved by the City Councils of the City of Keene, as follows:

That the City of Keene hereby accepts by its councils, the Lucy R. Willard Cemetery fund, in trust, however, the income only to be used in the care of Lot No. 21, Sect. 9, Woodland Cemetery.

The city clerk shall receipt for said fund, which shall be invested by the Trustees of Trust Funds according to law.

Passed Mar. 1, 1928.

AN ORDINANCE amending Chapter XXXIV, City Ordinances.

Be it ordained by the City Councils of the City of Keene, as follows:

That Chapter XXXIV, City Ordinances, be and hereby is amended by adding,

Section 23. The Inspector of Buildings shall receive for his services and all the duties of his office the sum of twelve hundred fifty dollars per annum, payable in equal monthly payments.

Passed Mar. 15, 1928.

To the City Councils of Keene:

Mrs. Victoria I. Edwards and Mrs. Fanny E. White desire to give to the City of Keene in trust, however, the sum of one hundred fifty dollars (\$150.00) to be called the Edwards-White fund, the income only to be used in the care of Lots No. 357-8 in Woodland Cemetery Extension known as the Luther Burgess lot.

I am ready to pay over said fund when notified of its acceptance.

F. B. SAWYER.

Keene, N. H., March 12, 1928.

A JOINT RESOLUTION relating to the Edwards-White Cemetery Fund.

Resolved by the City Councils of the City of Keene, as follows:

That the City of Keene, by its councils, hereby accepts the Edwards-White Cemetery fund of one hundred fifty dollars, in trust, however, the income only to be used in the care of Lot No. 357-8 in Woodland Cemetery, the extension being known as the Luther Burgess Lot.

The city clerk shall receipt for said fund, which shall be invested by the Trustees of Trust Funds, according to law.

A JOINT RESOLUTION relating to the Emma A. Maynard Cemetery Fund.

Resolved by the City Councils of the City of Keene, as follows:

That the City of Keene, by its councils, hereby accepts the Emma A. Maynard Cemetery fund of two hundred dollars, in trust, however, the income only to be used in the care of her lots numbered 105 and 106 in Greenlawn Cemetery.

The city clerk shall receipt for said fund, which shall be invested by the Trustees of Trust Funds according to law.

Passed Apr. 5, 1928.

March 31, 1928.

City of Keene. Keene, N. H. Gentlemen:

Paragraph Six of the will of Ella A. Dort, is as follows:

"I give and bequeath to the City of Keene the sum of two hundred dollars (\$200) the income to be used in caring for my cemetery lot in Greenlawn cemetery."

I am ready to pay this money to the city as soon as the proper votes are passed.

Yours very truly,

PHILIP H. FAULKNER.

A JOINT RESOLUTION relating to the Ella A. Dort Cemetery

Resolved by the City Councils of the City of Keene, as follows:

That the city of Keene, by its councils, hereby accepts the Ella A. Dort Cemtery Fund of two hundred dollars, in trust, however, the income only to be used in the care of her lot in Greenlawn Cemetery.

The city clerk shall receipt for said fund, which shall be invested by the Trustees of Trust Funds according to law.

Passed Apr. 5, 1928.

A JOINT RESOLUTION relating to permanent improvement of highways.

Resolved by the City Councils of the City of Keene, as follows:

That the City of Keene hereby accepts the State aid proposition for 1928 as to the construction of a cement concrete road, and in consideration of the State's offer to set aside \$30,000 for that purpose, the city in addition to the sum of \$20,000 heretofore appropriated for permanent improvement of high-

ways, hereby appropriates the further sum of \$10,000 for the above named purpose.

Passed Apr. 5, 1928.

A JOINT RESOLUTION relating to raising money by taxation.

Resolved by the City Councils of the City of Keene, as follows:

That in addition to the sum heretofore voted to be raised by taxation the present year, the further sum of ten thousand dollars be raised the current term and that the same be certified to the assessors.

Passed Apr. 5, 1928.

A JOINT RESOLUTION relating to cement highway construc-

Resolved by the City Councils of the City of Keene, as follows:

The mayor and joint standing committee on bridges and streets are hereby authorized and instructed to advertise for bids for Cement Concrete Highway Construction as per schedule attached and to contract for same in accordance with their best judgment or cause the highway department to construct same. All of said construction shall be under the supervision of the mayor and joint standing committee on bridges and streets. They are hereby instructed to make arrangements with contractor or the highway department in regards to using local help in accordance with their best judgment.

Said construction shall be commenced and completed within the year 1928 if possible.

WASHINGTON STREET

From Mechanic street to Concord road.

WINCHESTER STREET

From Main street to bridge.

From Main street to Duffy court, curbing.

MARLBORO STREET

From Jennison street to Baker street.
WEST STREET

From bridge to junction of state road, Park avenue and Arch street.

MAIN STREET

South from south track of B. & M. R. R. full width of street to Emerald street, thence to connect with present concrete on west side of street near the Catholic church.

Concrete curbs for both sides.

COURT STREET

From Mechanic street to North street.

ROXBURY STREET

From Central Square to Oak street. Passed Apr. 5, 1928.

A JOINT RESOLUTION relating to an issue of notes for cement concrete highway construction.

Resolved by the City Councils of the City of Keene, as follows:

That the joint standing committee on finance be and it is hereby authorized to pledge the credit of the City of Keene to the extent of one hundred sixty-five thousand dollars, by issuing and selling notes of the City of Keene for said sum. Said notes shall be drawn so that eleven thousand dollars of said issue shall mature on May 1, 1929, and eleven thousand dollars of said issue shall mature on the first day of May of the years 1930 to 1943 inclusive. They shall be issued in conformity with the provisions of Chapter 59, Public Laws of New Hampshire (1926) and shall be payable to bearer or to the registered holder thereof, of name and if issued to bearer, the coupons shall bear the facsimile signature of the treasurer and mayor of Keene, shall bear interest at a rate not to exceed four and one-half percent per annum to be fixed by the City Treasurer, shall be in such denominations and payable at such place as

the City Treasurer may determine, and the proceeds of such notes shall be paid into the City Treasury, as an appropriation for the construction of cement concrete streets, as described in a joint resolution relating to cement concrete highway construction.

PAUL D. MINNICK,
President of Council,
ARTHUR R. JONES,

Mayor.

Passed Apr. 5, 1928.

A JOINT RESOLUTION relating to collections and discounts on taxes.

Resolved by the City Councils of the City of Keene, as follows:

That the tax collector be and he is hereby authorized and instructed to allow a discount of two per centum on all taxes assessed the present year, which shall be paid on or before August 1st, 1928, except poll taxes, which are due and payable April 1st, 1928.

That the tax collector is hereby authorized to give notice in writing to persons whose taxes shall be unpaid, after the same have been due and payable for a period of two weeks and if the said taxes are not paid within fourteen days after the said notice, then the said collector may charge twenty cents for said notice and may distrain for the same.

That the tax collector is hereby authorized to appoint such deputies as he may see fit, which said deputies shall be sworn, give bond to the satisfaction of the city, and have the powers of collectors, and who may be removed at the pleasure of the collector.

Passed Apr. 19, 1928.

A JOINT RESOLUTION relating to water.

Resolved by the City Councils of the City of Keene, as follows:

That the water main be relaid beginning at Park avenue, then in Russell street to McKinley street at an estimated cost of seven hundred and thirty three dollars (\$733.00).

Passed Apr. 19, 1928.

A JOINT RESOLUTION relating to changing water services and constructing manholes on water and sewer mains on Park avenue and West street.

Resolved by the City Councils of the City of Keene, as follows:

That the sum of six hundred and thirty two dollars and twenty two cents be appropriated for this purpose.

Passed Apr. 19, 1928.

A JOINT RESOLUTION relative to clock for the fire alarm system.

Resolved by the City Councils of the City of Keene, as follows:

That the sum of three hundred dollars (\$300) be appropriated from any money in the treasury not otherwise appropriated, to purchase and install for the fire alarm system, master clock of the Standard Electric Time Company shown in their catalogue on page No. 7 and Fig. No. 104, list No. 12.

Passed Apr. 19, 1928.

A JOINT RESOLUTION relating to City Hall.

Resolved by the City Councils of the City of Keene, as follows:

That the free use of City Hall be granted to John Sedgwick Post, No. 4, G. A. R., on Wednesday, May 30, 1928.

Passed Apr. 19, 1928.

A JOINT RESOLUTION relating to the Edwin E. Bagley Cemetery Fund.

Resolved by the City Councils of the City of Keene, as follows:

The City of Keene, by its City Councils, hereby accepts the Edwin E. Bagley Cemetery Fund of \$100.00 in trust however, the income only to be used in the care of Lot No. 368, Greenlawn Cemetery. The fund shall be invested by the Trustees of Trust Funds according to law.

Passed May 3, 1928.

Leonia, N. J., April 28, 1928.

To the City Councils, Keene, N. H.

The undersigned desires to give to the City of Keene, in trust, however, the sum of \$200.00 the income only to be used in the care of Lot No. 425 in the N. E. Div. Woodland Cemetery. The fund will be sent when notified of its acceptance by the city.

H. W. FARWELL.

A JOINT RESOLUTION relating to the Herman W. Farwell Cemetery Fund.

Resolved by the City Councils of the City of Keene, as follows:

That the City of Keene, by its councils, hereby accepts the Herman W. Farwell Cemetery fund of two hundred dollars, in trust, however, the income only to be used in the care of Lot No. 425, in the N. E. Div. Woodland Cemetery.

The city clerk shall receipt for said fund, which shall be invested by the Trustees of Trust Funds, according to law.

Passed May 3, 1928.

A JOINT RESOLUTION requesting the use of City Hall.

Resolved by the City Councils of the City of Keene, as follows:

That the Reserve Officers Training Corp. Com. be granted the use of City Hall auditorium May twenty-first and twentysecond.

Passed May 3, 1928.

A JOINT RESOLUTION relating to changing water services in Winehester street.

Resolved by the City Councils of the City of Keene, as follows:

That the changes in water services required in Winchester street be made at a cost not to exceed \$490.78.

Passed May 3, 1928.

Executor's Notice to Legatees State of New Hampshire

County of Cheshire:

To the City of Keene, New Hampshire:

You are hereby notified that the subscriber has been appointed Executrix of the Will—(Administrator with Will annexed of the estate) of Frederick B. Pierce, late of Keene, in the County of Cheshire and State of New Hampshire.

That in and by said Will, the said City of Keene appears to be interested as a legatee.

Dated at Keene this fourth day of May, A. D. 1928.

MAUDE P. HOPKINS, Executrix.

P. O. Address, Keene, N. H.

Tenth: I give and bequeath to the City of Keene, in trust, the sum of two hundred dollars (\$200), the income thereof to be used in the eare and maintenance of my cemetery lot in Woodlawn Cemetery in said Keene.

A JOINT RESOLUTION relating to Frederick B. Pierce Cemetery Fund.

Resolved by the City Councils of the City of Keene, as follows:

That the City of Keenc, by its councils, hereby accepts the Frederick B. Pierce Cemetery Fund of two hundred dollars in trust, however, the income only to be used in the care of Lot No. 605, in Woodland Cemetery.

The city clerk shall receipt for said fund, which shall be invested by the Trustees of Trust Funds, according to law.

Passed May 17, 1928.

To the City Councils of the City of Keene:

Charles S. Walker, by authority of the Probate Court, as administrator of the estate of Florence M. Hyde, herewith presents his check as administrator for one hundred dollars (\$100) to the order of the City of Keene, the income to be used annually in the care of the grave in the cemetery in said Keene in which Florence M. Hyde is buried, and any remainder over in the care of the grave of her son, Walter N. Wilbur, which is one grave removed from hers, and requests the acceptance thereof by the City of Keene.

CHARLES S. WALKER.

Keene, New Hampshire, May 8, 1928.

A JOINT RESOLUTION relating to the Florence M. Hyde Cemetery Fund.

Resolved by the City Councils of the City of Keene, as follows:

That the City of Keene, by its councils, hereby accepts the Florence M. Hyde cemetery fund of one hundred dollars, in trust, however, the income to be used in care of Single Lot No. 115 in Woodland Cemetery and any remainder over, in the care of the grave of her son, Walter N. Wilbur, next beyond.

The above named fund shall be invested by the Trustees of Trust Funds, according to law.

Passed May 17, 1928.

A JOINT RESOLUTION relating to regular meetings.

Resolved by the City Councils of the City of Keene, as follows:

That the resolution passed Jan. 3, 1928 relating to regular meetings be so far modified, that the City Councils meet on the first and third Thursdays of each month during June, July, August and September 1928, at 6.30 o'clock p. m., for the transaction of general business.

Passed May 17, 1928.

May 15, 1928.

To the Mayor and City Government, City of Keene.

We respectfully petition your honorable board for the right to request the New Hampshire Department of Fisheries and Game to close to fishing and hunting the Keene water-shed, so-called, situated in the towns of Roxbury and Nelson. The Keene Chapter of the Izaak Walton League is interested in the closing of the above area for two reasons:

- (1) Sanitary. There is no doubt that hunting and fishing on the Keene water-shed results in a certain amount of pollution reaching our water system.
- (2) Conservation. The constantly growing amount of hunting and fishing occasions an increasingly serious drain on our fish and game resources. Years of experimentation have proved conclusively that the most practical means of conserving these resources and increasing them, to the great benefit of any community lies in establishing refuges or sanctuaries where fish and game may breed unmolested, then spread to surrounding unrestricted lands and waters.

KEENE CHAPTER,
IZAAK WALTON LEAGUE OF AMERICA,
bby Wakefield Dort, President.

A JOINT RESOLUTION relating to fish and game sanctuary. Resolved by the City Councils of the City of Keene, as follows:

That the City Councils hereby request the Keene Chapter of the Izaak Walton League to petition the State Fish and Game Commission to close water shed surrounding the water supply situate in the town of Roxbury and Nelson against hunting and fishing thereon.

Passed May 17, 1928.

Keene, N. H., May 1, 1928.

To the Honorable Mayor and Board of Aldermen. Gentlemen:

The members of the Board of Engineers of the Keene Fire Department have voted to reduce the department to fifty call men. The reduction to be automatic, by resignation or discharge.

E. B. RILEY, Chief.
F. W. TOWNE,
J. H. SIMPSON, Clerk,
D. J. FOLEY.

AN ORDINANCE amending Section 3 of Chapter VIII.

Be it ordained by the City Councils of the City of Keene, as follows:

That Section 3 of Chapter VIII be so far modified that the first three lines relating to pay of call men shall read as follows:

Section 3. Each member of every company in the fire department, known as call men, shall receive for his services at the rate of ninety-seven dollars per year, in addition to the sum allowed by law.

This ordinance shall take effect July 1, 1928.

Passed June 7, 1928.

Keene, N. H., May 31, 1928.

To the City Councils:

The undersigned desires to give to the City of Keene, in trust, however, the sum of one hundred dollars, to be known as the James H. O'Brien Cemetery fund, the interest only to be used in the care of Lot No. 669 in Woodland Cemetery.

WILLIAM H. O'BRIEN.

5 Putnam street, Cliftondale, Mass.

A JOINT RESOLUTION relating to James H. O'Brien Cemetery Fund.

Resolved by the City Councils of the City of Keene, as follows:

That the City of Keene, by its councils, hereby accepts the James H. O'Brien Cemetery Fund of one hundred dollars, in trust, however, the income only to be used in the care of Lot No. 669 in Woodland Cemetery. Said fund shall be invested by the Trustees of Trust Funds, according to law.

Passed June 7, 1928.

Keene, N. H., May 25, 1928.

The undersigned desires to give to the City of Keene, in trust, however, the sum of one hundred dollars to be known as the Virgil A. Wright cemetery fund, the interest only to be used in the care of Lot No. 90, Greenlawn Cemetery.

Respectfully, HARRY N. ALDRICH.

A JOINT RESOLUTION relating to the Virgil A. Wright Cemetery Fund.

Resolved by the City Councils of the City of Keene, as follows:

That the City of Keene, by its councils hereby accepts the Virgil A. Wright Cemetery Fund of one hundred dollars, in trust, however, the income only to be used in care of Lot No.

90 in Greenlawn Cemetery. Said fund shall be invested by the Trustees of Trust Funds according to law.

Passed June 7, 1928.

Keene, N. H., May 25, 1928.

The undersigned desires to give to the City of Keene, in trust, however, the sum of one hundred and fifty dollars to be known as the Harry N. Aldrich Cemetery Fund, the interest only to be used in the care of Lot No. 184, Greenlawn Cemetery.

Respectfully.

HARRY N. ALDRICH.

A JOINT RESOLUTION relating to the Harry N. Aldrich Cemetery Fund.

Resolved by the City Councils of the City of Keene, as follows:

That the City of Keene, by its councils hereby accepts the Harry N. Aldrich Cemetery Fund of one hundred fifty dollars, in trust, however, the income only to be used in care of Lot No. 184, Greenlawn Cemetery. Said fund shall be invested by the Trustees of Trust Funds according to law.

Passed June 7, 1928.

A JOINT RESOLUTION relating to electric lights on Maple street.

Resolved by the City Councils of the City of Keene, as follows:

That the Street Light Committee cause the present light on Maple street to be removed to the pole near the corner of Washington and Maple streets and a new light installed on the third pole on Maple street from Washington street.

Passed June 7, 1928.

A JOINT RESOLUTION relating to new drains.

Resolved by the City Councils of the City of Keene, as follows:

That a drain pipe be laid beginning at northwest corner of Spruce and Elm street, then northerly in an open ditch to North street at a cost of three hundred and seventy-five dollars.

Passed June 7, 1928,

A JOINT RESOLUTION relating to water and sewer.

Resolved by the City Councils of the City of Keene, as follows:

That the water main and sewer main be extended in June street, from the end of the pipes now laid in said street, then westerly in said street to house of A. S. Bingham. Provided, however, that a guarantee of seven and one half percent be paid annually on cost of constructing the water main. Estimated cost of water main four hundred dollars. Estimated cost of sewer main one hundred dollars.

Passed June 7, 1928.

A JOINT RESOLUTION relating to Water and sewer.

Resolved by the City Councils of the City of Keene, as follows:

That the water and sewer mains be extended beginning at the end of the pipes now laid in Speaker street then westerly in Speaker street about one hundred and fifty feet, provided, however, that a guarantee of seven and one half percent be paid annually on cost of construction. Estimated cost of water two hundred and fifteen dollars. Estimated cost of sewer eighty-six dollars.

Passed June 7, 1928.

AN ORDINANCE relative to all night parking.

Be it ordained by the City Councils of the City of Keene, as follows:

Section 1. There shall be no all night parking of motor vehicles upon any of the public streets of the City of Keene.

Section 2. Any violation of this ordinance shall be punishable by a fine not to exceed ten dollars for each offense.

Passed June 7, 1928.

EXECUTOR'S NOTICE TO LEGATEES State of New Hampshire

County of Cheshire:

To the City of Keene, New Hampshire:

You are hereby notified that the Subscriber has been appointed Executrix of the Will of George W. Sargent, late of Keene, in the County of Cheshire and State of New Hampshire.

That in and by said Will, the City of Keene appears to be interested as a legatee.

Date at Keene this 7th day of June, A. D. 1928.

MARY E. SARGENT. Executrix.

P. O. Address, Keene, New Hampshire.

"* * * I give and bequeath to the City of Keene, New Hampshire, the sum of two hundred dollars to be by it forever held in trust and the income thereof to be used by said City in keeping in a proper state of repair and maintenance the cemetery lot in said Keene in which I may be buried."

A JOINT RESOLUTION relating to the George W. Sargent Cemetery Fund.

Resolved by the City Councils of the City of Keene, as follows:

That the City of Keene by its councils, hereby accepts the George W. Sargent cemetery fund of two hundred dollars, in trust, however, the income only to be used in the care of the George W. Sargent lot in Woodland Cemetery. The city clerk shall receipt for said fund, which shall be invested by the Trustes of Trust Funds according to law.

Passed June 21, 1928.

Keene, N. H., June 21, 1928.

Mr. A. E. Gorges, Keene, N. H. Dear Sir:

Confirming our conversation in regard to improved lighting on the commercial section of Railroad street adjacent to Main street. In view of the fact that the transformers owned by this Company and now mounted on poles near the West end of a new building which is being erected by the Harris Auto Supply Company will in all probability be relocated in the near future, we recommend as a solution of your lighting problem the installation of a 1,000 candle power pole bracket such as are now in use in Church, Roxbury, and Winter streets. This bracket to be mounted on a pole at the North West corner of the new Auto Supply Company building.

The price of this bracket would be \$90.00 per year according to contract. It would replace one existing 250 candle power light which now costs the city \$36.00 per year. The proposed change would therefore, give 4 times the present illumination in this section at an increase in cost of only \$54.00 per year.

If you wish to consider the recommendation, our Company will install the 1,000 candle power pole bracket on trial as soon as its existing transformers and other equipment are removed from the pole at this location.

Should the city then decide to accept the improved lighting the price would be as above stated. Should they decide against it there would be no charge made for the trial installation.

We would be glad to have you advise us if you wish us to proceed with this trial installation so that we can place our order for the necessary material.

Yours very truly,

PUBLIC SERVICE COMPANY OF NEW HAMPSHIRE, J. H. Jackson, Dist. Supt. A JOINT RESOLUTION relating to a street light on Railroad street.

Resolved by the City Councils of the City of Keene, as follows:

That the Joint Standing Committee on Street Lights cause a 1,000 C. P. lamp to be installed on a pole bracket, at the North West Corner of the New Auto Supply Company's building on Railroad street, replacing one existing 250 C. P. light, which change will be an increased cost of \$54.00 per year.

Passed June 21, 1928.

June 20, 1928.

Mr. John Fitzgerald, Keene, N. H. Dear Mr. Fitzgerald:

As per your request we have prepared an estimate covering five new cells for the Police Station, City Hall, Keene, N. H.

We will furnish all material and labor necessary to erect five new cells for the sum of one thousand six hundred ninety dollars (\$1,690.00), plumbing in each cell and one unit located in cell room outside of cells for five hundred sixty-three dollars thirty cents (\$563.30). We will remove old cells, put a new section in the concrete floor, cut the old cells in sections and set same outside and do all necessary work in connection with installing new cells for the sum of one hundred forty-six dollars seventy cents (\$146.70), making a total for the completed job of twenty-four hundred dollars (\$2,400.00). This figure you will note is much lower than the original estimate for cells and plumbing.

In reference to the cells, in so far as I am able to judge the company who have agreed to furnish these cells installed are making a cell equal to the ones that were priced from \$2,500.00 to \$3,000.00. We are very much interested in this proposition and in quoting the above price we have added no profit whatever, but will feel amply repaid if we are able to see

this job completed at this time and we will be pleased to cooperate with you in any way in helping out this work in making a complete renovation while work is going forward.

Trusting this will give you the necessary information to place before your committee, I am

Very truly yours,
GLENROY W. SCOTT.

A JOINT RESOLUTION relating to police station.

Resolved by the City Councils of the City of Keene, as follows:

That the Joint Standing Committee on Police be and hereby is authorized to install 5 cells and six toilets in the police station and that the sum of \$2,400.00 be and hereby is appropriated from any money in the treasury for said purpose.

Passed June 21, 1928.

A JOINT RESOLUTION relating to water.

Resolved by the City Councils of the City of Keene, as follows:

That the water main be extended beginning at Main street then in Manchester street four hundred and seventy five feet at an estimated cost of eight hundred and eighty-eight dollars and fifty-five cents. Provided, however, that the necessary right of way be given and a guarantee of seven and a half percent be guaranteed annually on cost of constructing the water main.

Passed June 28, 1928.

A JOINT RESOLUTION relating to water.

Resolved by the City Councils of the City of Keene, as follows:

That the water main be extended from the end of the pipe now laid in Eagle Court, then in Eagle Court about four hunddred and fifty feet and that two hydrants be installed. Estimated cost of nine hundred and twenty dollars.

Passed June 28, 1928.

A JOINT RESOLUTION relating to sewer.

Resolved by the City Councils of the City of Keene, as follows:

That the sewer main be extended beginning at the North Keene sewer, so called, then southerly in Ellis Court about two hundred feet at an estimated cost of one hundred and twenty dollars (\$120.00).

Passed June 28, 1928.

A JOINT RESOLUTION relating to water and sewer.

Resolved by the City Councils of the City of Keene, as follows:

That the water and sewer mains be extended beginning at Pine avenue then northerly in Wheelock street about two hundred and twelve feet. Provided, however, that a guarantee of seven and one half percent be guaranteed annually on the cost of constructing the water main. Estimated cost of water three hundred and seventy dollars (\$370.00). Estimated cost of sewer one hundred and seven dollars (\$107.00).

Passed June 28, 1928.

A JOINT RESOLUTION relating to new drains.

Resolved by the City Councils of the City of Keene, as follows:

That the drain main be extended beginning at the end of the pipe now laid in North End ditch, so called, west of Howard street then westerly in said ditch to Carroll street at an estimated cost of nine hundred and thirty dollars.

Passed June 28, 1928.

A JOINT RESOLUTION relating to new drains.

Resolved by the City Councils of the City of Keene, as follows:

That the drain main be extended beginning at Church street, then northerly in Harrison street about two hundred

and fifty feet at an estimated cost of four hundred and twenty-five dollars (\$425.00).

That suitable catch basins be constructed in Harrison street south of Church street at an estimated cost of forty dollars (\$40.00).

Passed June 28, 1928.

Keene, N. H., June 23, 1928.

To the City Councils, Keene, N. H.

Upon your vote of acceptance the undersigned will pay the following legacy of the will of Charles A. Jones:

8. I give and bequeath to the City of Keene the sum of one thousand dollars, to be held in trust as a permanent fund, to be kept safely invested, and the annual income only to be paid to any organized band at the time being in Keene, for its general purposes and expenses.

Yours very truly, FRED HOOPER JONES, JOHN E. ALLEN,

Executors.

A JOINT RESOLUTION relating to the Charles A. Jones Band Fund.

Resolved by the City Councils of the City of Keene, as follows:

That the City of Keene, by its councils, hereby accepts the Charles A. Jones Band Fund, of one thousand dollars, in trust, however, the income only to be paid to any organized band in Keene for its general purposes and expenses.

The city clerk shall receipt for said fund which shall be invested by the Trustees of Trust Funds, according to law.

Passed June 28, 1928.

A JOINT RESOLUTION relating to adjournment.

Resolved by the City Councils of the City of Keene, as follows:

That when these bodies adjourn, it be to meet on the first Thursday of September, 1928, at 6.30 o'clock in the evening.

Passed June 28, 1928.

July 23, 1928.

To the City Councils:

The undersigned desires to give to the City of Keene, in trust, however, the sum of one hundred dollars, the income only to be used in the care of the John Milton Lot No. 407 in Greenlawn Cemetery.

ANNIE M. GOODRICH.

Amherst, N. H.

A JOINT RESOLUTION relating to the Annie M. Goodrich Cemetery Fund.

Resolved by the City Councils of the City of Keene, as follows:

That the City of Keene by its councils, hereby accepts the Annie M. Goodrich cemetery fund of one hundred dollars, in trust, however, the income only to be used in the care of the John Milton Lot No. 407 in Greenlawn Cemetery. Said fund shall be invested by the Trustees of Trust Funds according to law.

Passed Sept. 6, 1928.

To the City Councils:

The undersigned desires to give to the city of Keene, in trust, however, the sum of one hundred dollars, the income to be used in the care of the John Romans Lot in Greenlawn Cemetery and to be known as the John A. Romans Cemetery Fund.

MRS. ADDIE M. ROMANS,
44 Snow street,
Fitchburg, Massachusetts.

A JOINT RESOLUTION relating to the John A. Romans Cemetery Fund.

Resolved by the City Councils of the City of Keene, as follows:

That the City of Keene, by its councils, hereby accepts the John A. Romans Cemetery Fund of one hundred dollars, in trust, however, the income only to be used in the care of the John A. Romans Lot in Greenlawn Cemetery. Said fund shall be invested by the Trustees of Trust Funds, according to law.

Passed Sept. 6, 1928.

EXECUTOR'S NOTICE TO LEGATEES State of New Hampshire

County of Cheshire:

To the City of Keene, New Hampshire:

You are hereby notified that the Subscriber has been appointed Executrix of the Will of Harriet M. Follansbee, late of Keene, in the County of Cheshire and State of New Hampshire.

That in and by said Will, the City of Keene appears to be interested as a legatee.

I request acceptance of the same.

Dated at said Keene this 17th day of August, A. D. 1928. HARRIET I. GILLIS, Executrix.

P. O. Address, Keene, New Hampshire.

First: I give and bequeath to the City of Keene, in trust, the sum of one hundred dollars (\$100), to use the income annually in placing flowers on the thirtieth day of May in each year, or Memorial Day, on the graves of my husband, my

daughter Mary, my son Bertie and myself, which graves are located in the extension of Woodland Cemetery in said Keene.

A JOINT RESOLUTION relating to the Harriet M. Follansbee Cemetery Fund.

Resolved by the City Councils of the City of Keene, as follows:

That the City of Keene, by its councils, hereby accepts the Harriet M. Follansbee Cemetery Fund of one hundred dollars, in trust, however, the income only to be used annually in placing flowers on the thirtieth day of May in each year, or Memorial Day, on the graves of my husband, my daughter Mary, my son Bertie and myself, which graves are located in the extension of Woodland Cemetery. The city clerk shall receipt for said fund, which shall be invested by the Trustees of Trust Funds, according to law.

Passed Sept. 6, 1928.

A JOINT RESOLUTION relating to water and sewer.

Resolved by the City Councils of the City of Keene, as follows:

That the water main be extended beginning at the end of the pipe now laid in Nelson street then in said street about 350 feet at an estimated cost of four hundred and fifty dollars (\$450.00). Provided, however, that a guarantee of seven and one half percent on cost of constructing said water main be paid annually.

That the sewer main be extended beginning at Fairview street then in Nelson street about 350 feet at an estimated cost of two hundred and sixteen dollars (\$216.00).

Passed Sept. 6, 1928.

A JOINT RESOLUTION relating to changing of city government meeting.

Resolved by the City Councils of the City of Keene, as follows:

That the city government meeting of Sept. 20th be changed to Sept. 19th, 7.30 p. m.

Passed Sept. 6, 1928.

A JOINT RESOLUTION relating to water and sewer.

Resolved by the City Councils of the City of Keene, as follows:

That the water and sewer mains be extended beginning at a point about two hundred and forty six (246) feet westerly from Eastern avenue and extending southerly in a proposed street, the lay out for which is this day petitioned for, about two hundred and sixty (260) feet to a point in said proposed street at an estimated cost of water, three hundred and fifty-three dollars (\$353.00) and sewer, one hundred and fifty-five dollars (\$155.00). Provided, however, that a guarantee of seven and one-half percent be paid annually on the cost of constructing the water main.

Passed Sept. 19, 1928.

A JOINT RESOLUTION relating to the collection of garbage.

Resolved by the City Councils of the City of Keene, as follows:

That the sum of three thousand dollars be and hereby is appropriated from any money in the city treasury not otherwise appropriated, for the collection of garbage, under the direction of the Health Officer.

Passed Sept. 19, 1928.

Boston, Mass., Sept. 24, 1928.

To the City Councils of the City of Keene, N. H.

The undersigned desires to give to the City of Keene, in trust, however, the sum of \$500.00, the income only to be used for the eare of the Clark F. Rowell lot in Woodland Cemetery.

I will send a check payable to the order of the City of Keene, when I am notified of its acceptance by said city.

NELLIE R. SMITH.

A JOINT RESOLUTION relating to the Nellie R. Smith Cemetery Fund.

Resolved by the City Councils of the City of Keene, as follows:

That the City of Keene, by its councils, hereby accepts the Nellie R. Smith cemetery fund of five hundred dollars, in trust, however, the income only to be used in the care of the Clark F. Rowell Lot No. 29, section 5 in Woodland Cemetery.

The city clerk shall receipt for said fund which shall be invested by the Trustees of Trust Funds, according to law.

Passed Oct. 4, 1928.

To the City Councils, Keene, N. H.

The undesigned desires the give to the City of Keene the sum of one hundred dollars (in the form of a coupon Liberty bond) the income from same to be used in the care of the Charles H. Colby lot in Woodland Cemetery. I will deliver the bond upon notice of its acceptance.

BERTHA C. DAVIS.

A JOINT RESOLUTION relating to the Bertha Colby Davis Cemetery Fund.

Resolved by the City Councils of the City of Keene, as follows:

That the City of Keene, by its councils, hereby accepts the Bertha Colby Davis Cemetery Fund of one hundred dollars, in trust, however, the income only to be used in the care of the Charles H. Colby cemetery lot in Woodland cemetery. The city

clerk shall receipt for the fund and transmit the same to the Trustees of Trust Funds according to law.

Passed Oct. 4, 1928.

A JOINT RESOLUTION relating to street lights.

Resolved by the City Councils of the City of Keene, as follows:

That in accordance with the recommendations of the Joint Standing Committee, street lights be installed, in its discretion, on the following named streets: One light near No. 399 Water street; one light on Prescott street; one light halfway on Giffin street; two lights on Belmont avenue and one light on the corner of Greenwood and Lynwood avenues.

Passed Oct. 4 1928.

A JOINT RESOLUTION providing for any deficiency in the City Treasury.

Resolved by the City Councils of the City of Keene, as follows:

That the joint standing committee on Finance be and hereby is authorized to borrow, on the credit of the City of Keene, sums of money, not exceeding in the aggregate the amount of fifty thousand dollars, sufficient to cover any deficiency in the treasury that may occur by reason of paying the current expenses of the city government; and to execute through the mayor and the city treasurer all papers necessary to carry out the provisions of this bill; said loans to be temporary and to be paid out of the revenues of the current year.

Passed Oct. 4, 1928.

A JOINT RESOLUTION relating to new drains.

Resolved by the City Councils of the City of Keene, as follows:

That a drain be constructed beginning at a ditch crossing Pearl street south of No. 27 then northerly in Pearl street about three hundred feet at an estimated cost of three hundred and forty dollars (\$340.00).

Passed Oct. 18, 1928.

A JOINT RESOLUTION relating to street lights.

Resolved by the City Councils of the City of Keene, as follows:

That in accordance with the recommendations of the Joint Standing Committee, street lights be installed, in its discretion, on the following named streets: One light near No. 81 Grant street; one light on Washington street north of bridge; one light on Laurel street and one light near No. 9 Pitcher street.

Passed Oct. 18, 1928.

A JOINT RESOLUTION relating to sewer extension.

Resolved by the City Councils of the City of Keene, as follows:

That the sewer main be extended beginning at the end of the pipe now laid then easterly about one hundred and fifty feet, then northerly about three hundred feet to Giffin street, then easterly in Giffin street about one hundred feet to Knight street; then in Giffin street west of junction of main sewer about three hundred and fifty feet to Washington street. Length of pipe required about nine hundred feet. Estimated cost six hundred dollars (\$600.00).

Passed Oct. 18, 1928.

A JOINT RESOLUTION relating to city reports.

Resolved by the City Councils of the City of Keene, as follows:

That the Joint Standing Committee on Printing be and it is hereby authorized and instructed to cause a sufficient number of annual reports to be printed, which shall contain a likeness of the mayor of Keene, the proceeding of the inauguration of the city government in January last, with the joint resolutions and ordinances passed during the current term; together with the reports of the finance committee, trustees of trust funds, city officers who are required to report, and such other matter as may hereafter be ordered inserted by the board of mayor and aldermen; and that they shall be issued in such form and number as said committee may deem expedient; and that a sufficient number be bound in cloth for the use of city officers, and in leather for exchange.

Passed Oct. 18, 1928.

A JOINT RESOLUTION relating to new drains.

Resolved by the City Councils of the City of Keene, as follows:

That the drain main be extended beginning at South Lincoln street then in Wilber street about two hundred feet at an estimated cost of two hundred and eighty dollars.

Passed Nov. 1, 1928.

AN ORDINANCE relating to automobile traffic.

Be it ordained by the City Councils of the City of Keene, as follows:

Section 1. A "stop" signal may be placed upon any side street near its intersection with the main thoroughfare to which it leads, when the Police Department deems such action necessary by reason of traffic conditions.

Section 2. All operators of motor vehicles upon passing such "stop" sign, shall, before entering upon the main thoroughfare, slow down to a full stop.

Section 3. Any violation of this Ordinance shall be punished by a fine not to exceed ten dollars.

Passed Nov. 1, 1928.

A JOINT RESOLUTION relating to interest on bonds.

Resolved by the City Councils of the City of Keene, as follows:

That the sum of thirty-five hundred six dollars twenty-five cents (\$3,506.25) interest on one hundred sixty-five thousand dollars (\$165,000), Permanent Improvement Bonds, Loan of 1928, be and hereby is appropriated from any money in the treasury not otherwise appropriated.

Passed Nov. 1, 1928.

A JOINT RESOLUTION relating to street lights.

Resolved by the City Councils of the City of Keene, as follows:

That the joint standing committee on street lights cause a street light to be erected on the last pole on Park avenue and a light on the fourth pole beyond the Park entrance; also relocate the light now on sixth pole beyond Park entrance to the eighth pole.

Passed Nov. 1, 1928.

A JOINT RESOLUTION relating to City Hall.

Resolved by the City Councils of the City of Keene, as follows:

That the free use of City Hall be granted to John Sedgwick Post, No. 4, G. A. R., on Monday evening, November 22, 1928.

Passed Nov. 1, 1928.

A JOINT RESOLUTION relating to fire hydrant.

Resolved by the City Councils of the City of Keene, as follows:

That the Water Works, Sewers and Drains Department install a fire hydrant on Beech Hill near the house occupied by Mr. Harry Makin.

Passed Nov. 15, 1928.

A JOINT RESOLUTION relating to additional appropriations.

Resolved by the City Councils of the City of Keene, as follows:

That to meet the expenses of the current municipal year, the following sums be appropriated for departments, in addition to the various sums appropriated at the beginning of the year. Viz.:

Ordinary city charges,	\$7,000.00
City paupers,	5,000.00
Police department,	10,000.00
City aid to soldiers,	500.00

Passed Nov. 22, 1928.

A JOINT RESOLUTION relating to water and sewers.

Resolved by the City Councils of the City of Keene, as follows:

That the following changes in water and sewer services be made, also manholes constructed at the cost of ten thousand, nine hundred and fifty-four dollars and fifty-seven cents.

Arch,	\$52.05
Railroad	656.27
Park avenue and West,	190.16
Roxbury,	1,746,80
Main,	1,069.88
Marlboro,	523,43
Washington	3,826.77
Court,	1,893.20
Winchester,	996.01

\$10,954.57

Passed Nov. 22, 1928.

A JOINT RESOLUTION relating to drains.

Resolved by the City Councils of the City of Keene, as follows:

That the sum of two thousand, two hundred fourteen dollars and thirty-seven cents be appropriated for drains as follows:

Roxbury, Railroad,	\$1,363.38 850.99
	\$2,214.37

Passed Nov. 22, 1928.







REPORT OF FINANCE COMMITTEE

The Joint Standing Committee on Finance lay before the City Councils the following statement of all receipts and expenditures from December 1, 1927, to December 1, 1928, together with a schedule of the property, real and personal, belonging to the city, and the value thereof, and the amount of the city debt.

EXPENDITURES

ORDINARY CITY CHARGES

·			
Balance from last year,	\$1,309	20	
Appropriation,	18,000	00	
Additional appropriation,	7,000	00	
Rent of City Hall, collected by Messenger			
Wright,	1.825	00	
Rent of store,	325	00	
Telephone tolls collected,	14	50	
Balance from last year, Ballot Inspector			
appropriation,	15	00	
Public Service Company of New Hampshi	re,		
error voucher No. 4359,		26	
Return premium and discount,	1	38	
_	*		
			\$28,500.34
Paid Arthur R. Jones, salary, mayor,	\$500	00	
Roy M. Pickard, salary, solicitor,	500	00	
Walter M. Hubbard, salary, anditor,	350		
Frank H. Whitcomb, salary, city clerk,	2,000	00	
Elmer B. Chamberlain, assistant,	1,125		
Charles S. Wright, salary, city messenger,			
Ralph H. Clark, salary, building inspector			
Traipir II. Clark, Salary, building inspector	,	0	

Walter R. Porter, salary, treasurer,	100	00
Harry E. Gale, salary, clerk of common		
council,	100	00
Bertram A. Powers, salary, tax collector,	2,000	00
C. B. Perry & Sons, bond of tax collector,	60	00
Florence H. Frary, assisting tax collector,	936	00
Edwin D. Hayward, salary, assessor and		
sealer of weights and measures,	625	00
Ralph E. Proctor, salary, assessor,	500	00
George H. Lesure, salary, assessor,	500	00
George H. Lesure, for unusual and extra-		
ordinary services,	100	00
John H. Smith, salary, assessor,	375	00
John H. Smith, for unusual and extra-		
ordinary services,	100	00
Robert F. Carroll, assisting assessors,		
Country Club case,	34	12
John H. Smith, assisting assessors, Country		
Club case,	34	12
Edwin D. Hayward, unusual work,	5 0	00
Maud Russell, assisting assessors,	248	75
Mary E. Stapleton, assisting assessors,	319	50
John H. Pender, taxi service, assessors,	34	00
J. A. Wright & Co., Inc., folding and print-		
ing inventories, etc.,	69	50
Winfield M. Chaplin, transfers, recording tax	ζ	
sales, etc.,	115	37
Frank B. Kingsbury, assisting assessors,	25	00
Andrew J. Hinds, assisting assessors,	25	00
Clarence A. Chase, assisting assessors,	25	00
Arthur Barlow, assisting assessors,	25	00
Cameron M. Empey, assisting assessors,	25	00
Charles S. Wright, supervisor,	265	00
Carlos L. Seavey, supervisor,	406	45
Henry L. Barrett, supervisor,	323	00

Charles A. Kingsbury, supervisor,	328	00
Robert J. Patten, supervisor,		00
John B. Dee, supervisor,	292	
Arthur A. Wallace, salary, moderator,	5	
Bertram A. Powers, salary, moderator,	5	00
George F. Kingsbury, salary, moderator,	5	00
Daniel M. Spaulding, salary, moderator,	5	00
John H. Kennedy, salary, moderator,	5	00
William J. Callahan, salary, elerk, etc.,	7	00
Glen N. Rowell, salary, clerk, etc.,	7	00
Leroy E. Fiske, salary, clerk, etc.,	7	00
Edwin D. Hayward, salary, clerk, etc.,	7	00
John F. Shea, salary, clerk, etc.,	7	00
Albert C. Graves, salary, selectman, etc.,	5	50
Robert M. Clark, salary, selectman, etc.,	6	00
Paul H. Joy, salary, selectman, etc.,	6	00
Don J. Williams, salary, selectman, etc.,	6	00
Karl B. Greene, salary, selectman, etc.,	6	00
Sidney J. Sawyer, salary, selectman, etc.,	6	00
William P. Baldwin, salary, selectman, etc.,	6	00
Hervey J. Bemis, salary, selectman, etc.,		00
Orvis B. Fairbanks, salary, selectman, etc.,		00
Wilder F. Gates, salary, selectman, etc.,	6	00
Lewis H. Dean, salary, selectman etc.		00
Frank E. Chase salary selectman etc.		00
Alexander S. Bruder seleetman, etc.,		00
Richard J. Keyes, salary, selectman, etc.,		00
Paul L. Minor, salary, selectman, etc.,		00
Harold Sawyer, work, city hall,	_	00
Lewis H. Dean, work, eity hall,		50
Albert W. Drogue, work, city hall,	35	
Michael E. Drogue, work, eity hall,	172	
Roy S. Drogue, work, city hall,	35	
Raymond A. Bleau, work, city hall,		00
Mary J. Calkins, work, city hall,	217	20

Clarence Farr, work, city hall,		00
Ralph Huse, work, city hall,	4	00
Harold Dewyea, work, city hall,	1	00
Martin Powers, work, city hall,	3	50
John E. Pickett, work, city hall,	4	00
Elwin F. Sprague, work, city hall,	114	50
Howard Wheelock, work, city hall,	5	00
Norman Wright, work, city hall,	3	50
Clayton Barnard, work, city hall,	3	00
Herman Reed, work, city hall,		50
Harold Wright, work, city hall,		50
Manley W. Jones, firing boiler, etc.,	458	
Newell E. Kimball, work, city hall,		50
Sentinel Printing Co., election expenses,	167	
Frank H. Whiteomb, vital records, pos-	10.	
tage, etc.,	245	13
Fred S. Mason, tuning piano,		00
Manley W. Jones, setting up booths,		65
Highway Department, perambulation of	10	00
town lines,	177	00
George Sharkey, moving booths,		00
Charles S. Wright, preparing polling places,		25
		50
Herbert White, moving booths,		00
Milan W. Fitch, rent, ward room,		
Robertson Motor Co., rent, ward room,		00
C. C. Beedle Piano Co., rent, piano,		00
John H. Pender, delivering ballots,		00
Ben O. Aldrich, envelopes, stamps for repor		
etc.,	183	
Police Department, police service, city hall,	132	
Physicians, reporting births and deaths,	138	
Clergyman and others, reporting marriages,		00
F. J. Bennett Co., rent, ward room,		00
Price & Lee Co., directories,		00
The Bullard & Shedd Co., floor wax,	12	00

Pike & Whipple, goods, etc.,	5	75
C. H. Parker, moving booths,	12	00
Glenroy W. Scott, labor on building code,	35	00
Keene Screen Co., labor on building code,	42	65
Bertram A. Powers, expenses, N. H. Ass'n.,	12	00
Harvey E. Spencer, work, on roof,		15
Spalter's Book Store, goods,	293	37
Public Service Company of New Hampshire	€,	
goods,	15	61
Public Service Company of New Hampshire	<u>,</u>	
goods,	517	14
Osmon H. Hubbard, analysis,	10	00
New England Telephone & Telegraph Com-		
pany, instruments and tolls,	166	38
Granite State Studio, flood pictures,	20	00
Keene Water Works, water rates,	98	21
G. H. Aldrich & Sons, insurance,	38	10
Cheshire County Insurance Agency, in-		
surance,	62	50
Mason Insurance Agency, insurance,	56	00
A. Burt Palmer, insurance,	65	25
W. P. Chamberlain Co., repairs, etc.,	243	57
Leon M. Willard, goods and labor,	27	31
W. & L. E. Gurley, dies, seals, etc.,	8	85
Carter Coal Co., coal,	464	96
Barr Engineering Co., halftone, city hall,	5	94
Henry M. Seaver, building code,	150	00
Knowlton & Stone Co., goods,	20	07
G. H. Tilden & Co., goods,	149	45
Sentinel Printing Co., printing and adver-		
tising,	4,510	.83
Henry G. Neugebauer, lamps, etc.,	16	28
Walter T. Nims, letter heads, etc.,	46	25
American Railway Express Co., express,	2	40
Nims Plumbing Co., goods and labor,	64	64

W. V. Toomey & Co., goods and labor,	26	18
Nils A. Hansson, goods, etc.,		50
Central Market Co., soap,		50
J. I. Holcomb Machine Co., Inc., goods,	3	23
Highway Department, balance salary,		
building inspector,	78	00
Homer L. Trask, transcript,	5	00
William F. Donnahoe, teams, assessors,	12	00
Cheshire Coal Co., coal,	255	07
Hill, Smith & Co., Inc., stamp,	15	17
Howe & Hayward, repairing clock,	2	50
Flora M. Russell, watering tub,	3	00
Association New Hampshire, 1928 dues,		
assessors,	2	00
John H. Pender, taxi, sealer,	1	50
The Bullard & Shedd Co., goods,	1	02
A. E. Fish & Co., glass,		25
Philip H. Faulkner, attorney, refund Keene	,	
Country Club taxes 1925 and 1926,	1,797	38
Bion H. Whitehouse, pictures, city hall,	2	50
A. E. Martell Co., binders, etc.,	22	30
N. G. Gurnsey & Co., weighing,		60
Remington Rand Business Service, Inc.,		
typewriter, tax office,	78	75
T. L. Brassard, transporting weights, Hay-		
ward,	13	50
Enterprise Plating Co., house numbers,	45	82
Eugene Callahan, taxi, tax sales,	2	50
Frank H. Alden, carting, sealer,	1	00
John Wright, preparing polling places,	8	00
Keene Coal Co., coal,	396	41
John O. Benedict, firing boiler,	86	
Fred M. Barcomb, rebate on 1927 tax,		35
William E. Wright, eupboard, sealer,	5	00
Cheshire National Bank, express,		54

Steel Equipment Corp., clothes racks,	135	00
John Benedict, setting up booths,	11	20
Oscar P. Applin, repairing cupboard,	8	50
C. F. Worcester, painting flag pole,	20	00
George T. Johnson Co., goods,	3	75
Herman C. Rice, sign,	2	00
M. E. Proulx, table,	8	00
Boston & Maine, freight,		58
Ethel B. Davis, inspector,	20	00
Milan F. Jones, inspector,	10	00
Joseph A. Ryan, inspector,	5	00
Theodore P. Barton, inspector,	20	00
Verne C. Swan, inspector,	20	00
George J. Bennett, inspector,	20	00
Bernard J. Gilbo, inspector,	5	00
Mildred E. Kingsbury, inspector,	20	00
Cameron M. Empey, inspector,	20	00
John H. Fitzgerald, inspector,	20	00
William T. Winn, inspector,	20	00
Daniel E. Hathorn, inspector,	20	00
Edward J. Carr, inspector,	20	00
William E. Sweeney, inspector,	20	00
Lula F. Lesure, inspector,	20	00
Roger W. Goodnow, inspector,	20	00
Michael A. Holleran, inspector,	15	00
Daniel R. Cahalane, inspector,	15	00
Thomas R. Pickett, inspector,	10	00
Arthur J. Boufford, inspector,	5	00
James P. Keane, inspector,		00
Burtis L. Parkman, inspector,	_	00
Durins D. Larkman, inspector,	U	00

\$27,794 29

Balance to new account,

\$706 **05**

CITY PAUPERS

Balance from last year,	\$314	99
Appropriation,	4,000	00
Additional appropriation,	5,000	00
Deposited by Overseer, Cass & Ward,	Estate, 70	92

\$9,385 91

Paid Fred C. Nims, salary, overseer,	\$400	00
Cheshire County Savings Bank, rent, Mrs.		
Wellington,	192	00
County of Cheshire, eare of eity depend-		
ents,	2,030	14
Peter Cota, rent, Hullslander,	90	00
Mildred Bruder, support of self,	360	00
Laura Darby, support of self,	300	00
Minetta Estey, eare of Mary Breed,	360	00
Elliot Community Hospital, Magner,		
Breed, etc.,	537	96
W. L. Goodnow Co., goods, Gee and Foley,	91	72
Golden Rule Farm Association, eare of S.		
Beauregard,	162	90
Ellen Horrigan, support of self,	180	00
Frank Huntress, rent, J. Niehols,	96	00
New Hampshire Orphans' Home, support		
of Kenneth Locke,	111	75
George E. Mason, support of self,	150	00
Jennie Niehols, support of self,	144	00
Melvin I. Pishon, support of self,	120	00
Gladys Piper, support of self,	300	00
Wilfred C. Rivers, wood,	386	50
Charles L. Smith, wood,	59	50
Shea & Culliton, goods, Kellogg & Pasno,	14	99
John Tasoulas, rent, Follansbee,	52	00
Mrs. Henry Voudren, rent, Mrs. Foley,	135	00
Eugenie Wheeler, rent, Young,	144	00

Charles S. Walker, services, physician,	84	00
Mrs. Harry Kelly, support of self,	360	00
Joseph A. Barcomb, rent, Lena Patnode,	76	50
Carter Coal Co., coal, Arthur Maynard,	43	95
O. K. Fairbanks, goods, E. Patterson,	15	00
Fred C. Nims, fares,	8	36
Frank A. Taylor, support of self,	150	00
Edward J. Carr, rent, Grover Gee,	12	00
Fiore Dintino, Jean Lecuyer,	20	00
Gertrude Hathorn, rent, Mary Tolman,	135	00
Robert P. Hayward, rent, Carl Corey,	15	00
Fred J. Patnode, Jean Lecuyer and Bibault,	51	77
Atlantic & Pacific Tea Co., goods, Arthur		
Punt,	45	00
Edward H. Lord, sheriff's fees,	5	60
O. J. Howard & Co., burial, Mrs. Poisson,		
A. Cass,	200	00
The Aldrich Co., burial, C. Stacey,	57	80
Bessie H. White, burial, A. Cass,	8	00
Mrs. Myrle Follansbee, support of self,	120	00
Rupert Abbott, rent, Mrs. Follansbee,	80	00
Michael Driscoll, rent. Emile Bibault,	15	00
Mary Pregent, rent, Ida Davis,	72	00
State Board of Charities, Lena Richardson,	83	65
Mrs. Ernest Empey, support of self,	100	00
Fred W. Knight, wood, Follansbee,	13	50
Horatio W. Colony, rent, Mrs. Empey,	128	00
Kazanas Bros., goods, Mrs. E. Lestie,	20	00
Leander Page, milk, Follansbee,	16	52
Central Market Co., goods,	22	79
Mrs. Philip Desilets, rent, Mrs. Leslie,	20	00
Wallace Lawrence, rent, G. Piper,	48	00

\$8,445 90

CITY HALL

CITY HALL			
Appropriation,	\$28,131	75	
Apropriation for cells and toilets,	2,400	00	
,			
			\$30,531 75
Paid Ashton, Huntress & Alter, plans a	nd		, -
specifications,	\$2,682	50	
Glenroy W. Scott, alterations, City Hall,	27,631		
G. H. Aldrich & Sons, insurance,	,,	75	
Cheshire County Insurance Agency, in-			
surance.	50	00	
Glenroy W. Scott, cells installed,	2,400		
Mason Insurance Agency, insurance,	26		
E. Gorges & Son, cutting granite,	47		
and doing of the state of the s			\$32,838 00
			,000 00
Account overdrawn,			\$2,306 25
CIMIL TID WO GOLDINDS TID WI	TELL IS	. 5. 6	II IEG
CITY AID TO SOLDIERS AND TH			ILIES
Balance from last year,	\$124		
Appropriation,	1,000		
Additional appropriation,	500	00	
			\$1,624 13
			Ψ1,021 10
Paid Richard M. Barry, rent, Mrs. Brad	l-		φ1,021 10
Paid Richard M. Barry, rent, Mrs. Bradbury,	l- \$240	00	φ1,021 10
			Ψ1,021 10
bury,	\$240 300	00	41,021 10
bury, Mrs. Henry Bradbury, support of self,	\$240 300	00	ψ1,021 10
bury, Mrs. Henry Bradbury, support of self, Wheeler & Taylor, milk, Mrs. Bradbury	\$240 300	00 00	φ1,021 10
bury, Mrs. Henry Bradbury, support of self, Wheeler & Taylor, milk, Mrs. Bradbury The Bullard & Shedd Company, goods,	\$240 300 7, 183	00 00 50	φ1,021 10
bury, Mrs. Henry Bradbury, support of self, Wheeler & Taylor, milk, Mrs. Bradbury The Bullard & Shedd Company, goods, E. Boyle,	\$240 300 7, 183	00 00 50 50	ψ1,021 13
bury, Mrs. Henry Bradbury, support of self, Wheeler & Taylor, milk, Mrs. Bradbury The Bullard & Shedd Company, goods, E. Boyle, Wildred C. Rivers, wood,	\$240 300 7, 183 17 246 14	00 00 50 50	φ1,021 10
bury, Mrs. Henry Bradbury, support of self, Wheeler & Taylor, milk, Mrs. Bradbury The Bullard & Shedd Company, goods, E. Boyle, Wildred C. Rivers, wood, Charles S. Walker, services, physician,	\$240 300 7, 183 17 246 14 rich, 8	00 00 50 50 50	φ1,021 10
bury, Mrs. Henry Bradbury, support of self, Wheeler & Taylor, milk, Mrs. Bradbury The Bullard & Shedd Company, goods, E. Boyle, Wildred C. Rivers, wood, Charles S. Walker, services, physician, Carter Coal Company, coal, Clyde Goods	\$240 300 7, 183 17 246 14 rich, 8	00 00 50 50 50 75	ψ1,021 13

Boston Cash Store, goods, Robinson and			
Goodrich,	121	22	
E. L. Messer, goods, Horace Holcomb,	27	00	
Eugene Wheeler, rent, Horace Holcomb,	36	00	
Central Market Company, goods, Wilson and	f		
Holcomb,	19	76	
C. C. Worcester, milk, Mrs. Kurney,	13	92	
Guy Marshall, rent, Mrs. Lot Pender,	81	00	
Elliot Community hospital, F. LeClair,	90	71	
Mrs. Edward Nadeau, rent, Eva A. Gill,	15	00	
			\$1,435 56
		-	
Balance to new account,			\$188 57

COUNTY PAUPERS

Paid Cheshire County Savings Bank, rent,		
Annie Larkin,	\$108	00
Mrs. Edward Coffey, support of self,	120	00
Johanna Curran, support of self,	144	00
Ervin J. Davis,		
William Emery, rent, Roy Sprague,	36	00
Mrs. Charles Farnum, support of self,	132	00
Joseph Fish, care of Hall children,	108	00
Emma Flibotte, support of self,	120	00
James Magner, support of self,	120	00
Ida M. Petts, support of self,	120	00
Mary E. Sparrow, rent, Mrs. Charles Farnur	n, 12	00
John H. Smith, rent, Anna Johnson,	144	00
Frank Trubiano, support of self,	60	00
Arthur A. Wallace, rent, Mrs. Charles F.		
McCann,	120	00
Mrs. William T. Winn, care of Nellie Mahar,	, 120	00
Wilfred C. Rivers, wood,	351	75

W. L. Goodnow Co., goods, Thomas Mansfiel	d,	
Harris, etc.,	35	33
George E. Holbrook & Co., goods, Mrs. Ed-		
ward Coffey, Hazen,	9	94
Fred C. Nims, fares,	33	60
Charles S. Walker, services, physician,	5	00
Amsden's Shoe Store, goods. Roy Sprague,		
Hall children,	12	67
Elliot Community Hospital, care of J.		
Magner, Mary Breed, Gassett, Inez		
Norton,	236	13
Mrs. Henry Croteau, support of self,	5	00
Mrs. Maud Putney, rent, Mrs. H. Croteau,		
Mrs. Gotch,	110	00
Mrs. George Rockwell, support of self,	280	00
Mrs. Esreal Coutn, support of self,	240	
Keene Realty Co., rent, George Corey,	33	75
Carl Johnson, milk, Henry Croteau,	9	90
Ervin J. Davis, wood, George W. Davis,	23	
Walter H. Lacey, services, physician,	27	00
Mrs. Frank Pope, support of self,	155	00
Mrs. John Doody Gotch, support of self,	40	00
Henry A. Harris, support of self,	10	
Young Jones, rent, Mrs. Ida M. Petts,	32	
Shea & Culliton, goods, Phillips, Wilson,	14	92
Central Market Co., goods, Wilson,		
Sprague, Holcomb,	36	
Mrs. Louis Harper, rent, Henry Harris,	25	
Orvis K. Fairbanks, goods, Frank Lambert,	7	37
Atlantic & Pacific Tea Co., goods, Roy		
Sprague,	40	
Mrs. Thomas Lydon, support of self,	10	
Carter Coal Co., Mrs. Frank Pope,	34	
A. Don Marshall, rent Laplante,	25	
Mrs. Frank Pope, support of self,	30	00

Arthur A. Pratte, services, Annie Larkin,	22	00
Clifford W. Martin, goods, Norton, Mrs. J.		
Brooks,	14	64
Harry Greenleaf, goods, Mrs. Gotch,	9	82

\$3,384 22

COUNTY AID TO SOLDIERS AND THEIR FAMILIES

Paid Sarah Moultrop, support of self,	\$144 00
Wilfred C. Rivers, wood,	39 00
Atlantic & Pacific Tea Company, goods,	5 00
Mrs. Henry Kenney, support of self,	20 00
Mrs. Willie LaPlante, support of self,	40 00
A. Don Marshall, rent, Mrs. Lapointe,	25 00
Etta Temple, support of self,	30 00

\$303 00

HIGHWAY DEPARTMENT

Balance from last year,	\$20,598	96
Appropriation, general highway mainte-		
nance,	32,000	.00
Permanent improvement of bridges,	2,000	00
New equipment,	10,000	00
Street cleaning,	3,300	00
Snow removal,	3,000	00
Street signs,	250	00
Zoning painting,	600	00
Rubbish collection,	500	00
New sidewalks,	3,000	00
Engineering,	1,250	00
Deposited by superintendent,	1,480	49

\$77,979 45

Paid Arthur A. Wallace, salary, superin-		
	3,000	00
	,656	
	3,111	
Water, Sewer & Drain Department, goods	,	
and labor,	234	06
Andrew E. Towne, hay,	247	68
Henry G. Neugebauer, goods,	19	55
W. V. Toomey & Co., goods and labor,	101	96
W. L. Goodnow Co., goods,	45	65
Spalter's Book Store, goods,	126	70
Frank J. Avery, shoeing, etc.,	314	83
George H. Eames & Son, grain and hay,	317	90
M. S. Perkins Machine Co., goods and labor	89	69
W. H. Brooks, labor,	12	00
Public Service Company of New Hampshire,		
lighting,	109	96
Public Service Company of New Hampshire	,	
goods,	9	20
Knowlton & Stone Co., goods,	983	30
Perley F. Safford, goods,	106	60
Nils A. Hansson, goods and labor,	646	52
Vigneault's Melody Shop, signs,	70	00
Wilson's Ignition Shop, labor,	35	35
New England Telephone & Telegraph Com-		
pany, use of instruments and tolls,	166	
Elwin H. Applin, goods and labor,	792	
Clarence E. Stickney, goods,	24	
F. J. Bennett Company, goods and labor,	374	
Keene Water Works, water rates,		00
Beaver Mills, lumber and belt,	197	98
Standard Oil Company of New York,		
	3,475	
Standard Oil Company of New York, oil,	16	40

Robertson Motor Company, goods and		
labor,	1,181	07
Cheshire Oil Company, oil,	246	49
O. J. Champagne, goods and labor,	200	17
E. Maurice Wheeler, gravel,	11	40
Henry W. Nims, gravel,	4	50
Robert B. Chase, gravel,	24	20
Elmer E. Russell, gravel,	10	30
Henry M. Nims. gravel,	40	40
E. J. Haywood, gravel,		40
Keene Country Club, gravel,	19	25
George H. Davis, gravel,	1	90
Henry Speckman, gravel and team,	129	81
Nils Johnson, gravel,	1	10
Charles A. Kingsbury, gravel,		30
Carl Johnson, gravel,		70
Arthur L. Russell, gravel,		80
Orrin R. Stearns, gravel,	3	50
Byrd G. Hamilton, gravel,		80
Ben O. Aldrich, goods,		00
Dyar Sales & Machinery Company, goods,	13	00
Carter Coal Company, coal,	55	06
G. H. Aldrich & Sons, insurance,	148	
A. E. Fish & Company, lumber, work, etc.	, 151	57
J. Cushing Company, grain,	241	
Jonas Damon. labor,		75
A. Bert Palmer, insurance,		03
James L. Perry & Company, goods,	33	50
Andrew E. Towne, plowing walks,		20
Auto Supply Company, goods,		45
Franklin H. Ingalls, goods and labor,		50
Giffin Coal Company, coal,		81
Joseph E. Saunders, shoeing, etc.,		75
Sibley Oil Company, oil,	150	
Clarence N. Holman, plowing walks,	12	00

Davis-Harris Oil Company, oil,	182	61
W. T. Vaughn, goods,	12	75
Abbott Grocery Company, salt,	51	00
Gale E. Hill, welding, etc.,	109	00
Boston & Maine Railroad, freight,	115	43
Winfield M. Chaplin, recording deeds,	3	85
Fitch Motor Company, Inc., goods and		
labor,	37	80
First Congregational Church, rent, land,	10	00
Central Market Company, goods,	3	46
John B. Varick Company, climbers,	4	50
C. B. Martin, dynamite, etc.,	88	85
Spencer Hardware Company, goods,	155	84
W. F. Brockway, signs,	26	25
Ernest L. Cobb, goods and labor,	159	61
Goodnow Specialties Corporation, goods,		
etc.,	424	18
Pearson Bros., goods,	159	08
B. G. Hamilton, rings and expanders,	16	00
Fred O. Hamblet, man, team and gravel,	66	25
Keene Oil Company, Inc., kerosene and oil,	174	00
G. H. Tilden & Company, goods,	15	20
Leon M. Willard, goods,	4	75
W. A. Wood Company, goods,	13	
Mason Insurance Agency, insurance,	319	7 9
The Holbrook Grocery Company, salt,	17	82
Secretary of State, public laws,	20	00
Carey Chair Mfg. Company, wood and		
lumber,	115	
Walter T. Nims, time cards, etc.,	49	
The Price & Lee Company, directory,	6	
Andrew E. Towne, labor, etc.,	22	
Keene Wooden Ware Company, lumber,	272	88
Cheshire County Insurance Agency, insur-		
ance,	204	30

ANNUAL REPORT

Herman C. Rice, signs,	35	50
Nims Plumbing Company, goods and labor	, 5	56
New England Metal Culvert Company,		
culverts,	211	04
The Bond Company, goods,	L,188	47
Sentinel Printing Company, printing,	13	90
Acme White Lead & Color Works, goods,	104	13
Rival Company, goods,	12	91
B. L. Makepeace, Inc., goods,	201	22
Keene & Boston Express, express,	8	00
Bernard Boucher, axe handles,	6	00
E. I. DuPont DeNemours & Company, good	s, 54	28
Ivah H. Ballou, work,	12	76
W. R. Kirk, motors,	150	00
John Lucas & Co., Inc., goods,	10	70
American Railway Express Company, ex-		
press,	58	84
The L. H. Dean Grain Company, grain,	2	15
Robinson-Brett Lumber Company, lumber,	209	96
Edward H. Fletcher, plowing walks,	11	25
The Smith-Green Company, goods,	34	30
Dean S. Russell, hay,	194	31
Amsden's Shoe Store, goods,	35	90
George E. Holbrook & Company, goods,		50
The Golding-Keene Company, goods,	5	03
The T. I. Smith Company, paving mixer,		
etc.,	5,473	04
Carl H. Dodge, trip to Greenfield,	7	00
The Buffalo Springfield Roller Company,		
${f goods},$	14	49
Dean S. Russell. man, team and gravel,	61	15
Zimmerman's Garage, goods,	11	00
Harry E. Grower, goods,	19	
Army & Navy Store, goods,	122	40
Wamblu Corporation, signs,	109	50

Jennison's Garage, goods,	1	40
The Bullard & Shedd Company, goods,	14	70
Charles H. Vigneau, rent, machine,	3	00
New England Road Machinery Company,		
toggles,	16	60
Wallace Britton, lumber,	14	00
Springfield Waste Company, waste,	35	89
Cheshire Mine Supply Company, compressor,		
lubricator, etc., 1,	144	10
Kinney Manufacturing Company, goods,	296	49
John M. Duffy, goods,		50
Hildreth Granite Company, wire-rope,	5	40
Fred W. Knight, work, Graves Road,	79	
W. P. Chamberlain Company, goods,		00
M. O. Spaulding, lumber and labor,		97
George O. Platts & Company, goods,	25	64
H. I. Dallman Company, brooms, .	18	
Charles S. Wright, filing saws,		60
Massachusetts Broken Stone Co., dust,	16	
Keene Glass Company, goods,		75
Lombard Auto Company, goods,	5	35
, 1	164	92
W. H. Aldrich, services, D. Murphy,	5	00
Harry B. O'Neil, survey, Railroad Street,	71	75
Frank E. Woods, slabs,	6	
	175	00
	244	50
Granite State Studio, pictures, Court street,		00
Walter E. Day, labor, etc.,		00
D. Marion Brooks, damages, etc.,		65
	676	
Nellie Lynch, damages, etc.,		15
Arthur A. Wallace, gasoline, etc.,	6	25
C. D. Files Tractor Company, Inc., shin		
and point,	11	02

\$176,698 59

Grant M. Hall, filing saws,	1	00		
Engineering News Record, subscription,	5	00		
Boston & Maine Railroad, land, Railroad				
street.	1,762	50		
The Philip Carey Company, expansion	,			
joints,	196	66		
Keene Park Department, gravel and labor		00		
Arthur E. Gorges, oil,	/	20		
	48			
Town of Roxbury, labor and plank,		70		
James E. Burgin, truck, mixer, etc.,				
Robert F. Carroll, cement,	2,407	04		
			\$70,152	57
D.1			\$7,826	00
Balance to new acount,			\$1,040	00
THE CONTRACT OF THE TAXABLE AND A MARKET AND	OT III	OT	TTT 4 T/C	
PATROL SYSTEM OF MAINTENAN			LWAIS	
Balance to new account,		08		
Appropriation,	8,000	00		
_				
			\$8,005	08
Paid Frank H. Whitcomb, weekly pay-			40,	
	\$7,800	97		
	43			
Fred O. Hamblett, patrol,	45	20		
_			фП 0.40	F 0
			\$7,843	52
			44.04	
Balance to new account,			\$161	56
PERMANENT IMPROVEMENT OF	F HIG	HW	AYS	
Proceeds of Bonds Appropriation, \$1	68,019	50		
Deposited by Superintendent Wallace,	8,679			
- of contract of conference	,			

Paid Frank H. Whitcomb, weekly pay-		
rolls, \$70,7	95	04
The Carey Chair Mfg. Company, lumber, 2	07	38
Beaver Mills, lumber.	48	56
Blaw-Know Company, batchers, etc., 3,1	36	64
Keene Wooden Ware Company, lumber, 3	40	53
Knowlton & Stone Company, goods, 1,4	39	86
Frank H. Ridlon Company, motor, etc., 6	50	44
	97	
Robert F. Carroll, cement, 52.1		
	41	
Carter Coal Company, coal,	93	77
7	36	
	54	
1	31	00
	62	86
New England Road Machinery Company,		
crusher, etc., 2,1		05
Cheshire Maine Supply Company, steel, etc., 7	72	89
	94	60
	.57	
	293	45
M. S. Perkins Machine Company, goods and		
	18	
	09	14
Public Service Company of New Hampshire,		
goods that the seri	192	
Tim II. IIIIIbboti, govern that IIIbbot,	25	66
Irving L. Kibbee, repairing, etc.,	67	50
The note in the company, goods,	135	81
The Lockwood Engineering Company, goods,	37	65
Sullivan Machine Company, goods,		50
1 , ,	156	25
The Eureka Flint & Spar Company, shanks		2.5
and bits,	55	85

State Highway Department, beam molds, 26 00

Charles S. Wright, traffic officer,	62	00
American Steel & Wire Company, steel, 7,	,346	08
Pearson Bros., goods,	448	28
Nims Plumbing Company, goods,	31	62
Acme Road Machinery Company, goods,	73	60
Hedge & Mattheis Company, engine parts,	48	45
Robertson Motor Company, goods and		
labor,	67	81
D. F. Keating Company, paving finishing		
machine,	300	00
C. E. Stickney, goods,	2	05
Glenroy W. Scott, use of compressor,	21	94
George O. Platts, goods and labor,	64	88
Louis Tatelman, old boiler plates,	289	00
A. E. Fish & Company, lumber,	79	69
Keene Artificial Stone Company, gutter and		
roadway,	88	75
Leon M. Willard, goods,	2	30
Public Service Company of New Hampshire,		
power,	173	52
New England Telephone & Telegraph Com-		
pany, instruments and tools,	6	94
H. N. Kirk & Company, use of compressor,	40	00
Keene Water Works, goods and labor,	196	01
Keene Fire Depatment, hose,	195	00
<u> </u>		
		\$162,740 67
Balance to new account,		\$13.957 92

STATE PROJECT HIGHWAY CONSTRUCTION

Received from State, Jan. 19, 1928. \$4,552 97 Appropriation. 20,000 00

Additional appropriation,	10,000	00		
Paid account overdrawn, P. J. Holland, construction, Fred G. Huntley, patrol,	\$29,738 242		\$34,552 \$8,346	
			\$29,981	04
Account overdrawn,		•	\$38,327 \$3,774	
HIGHWAY MAINTENA	ANCE			
Treatment of Highways with Balance from last year, Appropriation, Deposited by Superintendent Wallace,	Oil and \$952 18,000 102	84 00		
			\$19,054	84
Paid Frank H. Whiteomb, weekly pay-			,	
rolls,	\$9,042			
Boston & Maine Railroad, freight, Independent Coal Tar Company, winter	376	65		
patch,	855	94		
American Tar Company, Tarite Special,				
Forrest L. Carey, slabs,		50		
The Barrett Company, Tarvia B,	4,528			
Sentinel Printing Company, eards,	23	50		
Standard Oil Company of New York, asphalt,	795	20		
			\$17,884	11

\$1,170 73

Balance to new account,

CEMENT CONCRETE WALKS

Balance from last year,	\$1,325	10	
Appropriation,	3,000	00	
Assessments deposited by Superintenden	t		
Wallace,	2,213	72	
			\$6,538 82
Paid Frank H. Whitcomb, weekly pay-			
rolls,	\$4,060	10	
The Philip Carey Company, expansion			
joints,	146	94	
Mathias-Hart Company, hose,	31	36	
Blaw-Know Company, batchers, etc.,	150	28	
Robinson-Brett Lumber Company, lumber	er, 175	05	
Keene Woodenware Company, lumber,	2 5	00	
A. E. Fish & Company, lumber,	137	51	
Nils A. Hansson, goods and labor,		00	
Knowlton & Stone Company, goods,	118	50	
Spencer Hardware Company, goods,	451	14	
Ivah H. Ballou, work,		70	
American Steel & Wire Company, wire,	80	56	
Robert F. Carroll, cement,	2,407	40	
			\$7,829 18
		-	
Account overdawn,			\$1,290 36

INCINERATOR			
Balance from last year,	\$1,911		
Deposited by superintendent,		00	
Appropriation,	1,000	00	
			ф0.041_40
Doid Enoul II Whiteemb			\$2,941 42
Paid Frank H. Whitcomb, weekly pay-	¢1.900	00	
rolls,	\$1,308	00	

Mason Insurance Agency, insurance,	20	00		
		_	\$1,328	00
Balance to new account,		•	\$1,613	42
MAINTENANCE OF TRUN	K LINE	S		
Appropriation,	\$7,300			
Paid by State of New Hampshire,	3,050			
		_	\$10,350	03
Paid account overdrawn,			\$4,153	81
Paid Perley L. Hale, patrolman,	\$1,682			
Clarence N. Holman, patrolman,	1,458			
Fred G. Huntley, patrolman,	4,361			
James T. Menter, patrolman,	1,727			
Sidney O. Davis, patrolman,	1,456			
Burt S. Ellis, patrolman,	205	75		
•			\$10,892	56
			\$15,046	97
Account overdrawn,			\$4,696	
Account overgrawn,			φ4,030	υx
SNOW REMOVAL	ı			
Paid Arthur A. Wallace, snow removal,	\$400	98		
Fred G. Huntley, snow removal,	9	33		
		_	\$410	31
FORESTRY WORK, CARE	OF TRE	ES		
Balance from last year,	\$2,340			
Appropriation,	1,000	00		
			\$3,340	01

Paid Frank H. Whitcomb, weekly pay-				
rolls,	\$1,336			
Nils A. Hansson, goods and labor,	15	11		
			\$1,351	56
Balance to new account, ZONING			\$1,988	45
Balance from last year,	\$362	24		
Paid Sentinel Printing Company, adver-				
tising,	\$23	25		
Balance to new account,			\$338	98
ELECTRIC STREET LIG	HTING			
Balance from last year	\$1,532	36		
Appropriation,	18,120	00		
		_	410.050	0.0
Paid Public Sauvice Company of New			\$19,652	36
Paid Public Service Company of New Hampshire, street lighting,			\$19,652 \$18,595	
			·	81
Hampshire, street lighting,	ŢŢ.		\$18,595	81
Hampshire, street lighting, Balance to new account,	\$1,286		\$18,595 	81
Hampshire, street lighting, Balance to new account, FIRE DEPARTMEN Balance from last year, Appropriation.	\$1,286 18,600	00	\$18,595 \$1,056	81
Hampshire, street lighting, Balance to new account, FIRE DEPARTMENT Balance from last year, Appropriation, State of New Hampshire, Forest Fire bil	\$1,286 18,600 l, 30	00 75	\$18,595 \$1,056	81
Hampshire, street lighting, Balance to new account, FIRE DEPARTMENT Balance from last year, Appropriation, State of New Hampshire, Forest Fire bill Fire service for other towns,	\$1,286 18,600 l, 30 125	00 75 00	\$18,595 \$1,056	81
Hampshire, street lighting, Balance to new account, FIRE DEPARTMEN Balance from last year, Appropriation. State of New Hampshire, Forest Fire bill Fire service for other towns, Deposited by Chief Engineer,	\$1,286 18,600 l, 30 125 230	00 75 00 00	\$18,595	81
Hampshire, street lighting, Balance to new account, FIRE DEPARTMENT Balance from last year, Appropriation, State of New Hampshire, Forest Fire bill Fire service for other towns,	\$1,286 18,600 l, 30 125	00 75 00 00	\$18,595	81
Hampshire, street lighting, Balance to new account, FIRE DEPARTMENT Balance from last year, Appropriation, State of New Hampshire, Forest Fire bill Fire service for other towns, Deposited by Chief Engineer, Appropriation for time clock,	\$1,286 18,600 1, 30 125 230 300	00 75 00 00	\$18,595	81
Hampshire, street lighting, Balance to new account, FIRE DEPARTMEN Balance from last year, Appropriation. State of New Hampshire, Forest Fire bill Fire service for other towns, Deposited by Chief Engineer,	\$1,286 18,600 1, 30 125 230 300	00 75 00 00 00	\$18,595 \$1,056	81

John H. Simpson, salary, assistant and clerk	1, 175	00
Dennis J. Foley, assistant engineer,	150	00
Fred W. Towne, associate engineer,	150	00
Lyman O. Cass, chauffeur,	1,664	00
Fred S. Morse, chauffeur,	1,664	00
Philip A. Barrett, chauffeur,	1,664	00
Frank M. Reid, chauffeur,	1,664	00
Melvin I. Pishon, extra driver,	260	00
Frank H. Whiteomb, still alarms pay-		
roll,	375	50
Frank H. Whiteomb, out of town pay-rolls,	25	00
Frank H. Whiteomb, brush fires, pay-rolls,	64	00
Joseph H. Whittaker, pay of fireman,		75
Frank H. Hopkins, pay of fireman,	18	75
F. A. Aldrin, pay of fireman,		50
Bertrand G. Symonds, pay of fireman,		91
Public Service Company of New Hampshire,		
lighting,	226	92
Public Service Company of New Hampshire,		0.1
goods,	57	21
New England Telephone & Telegraph Com-	00	0.7
pany, instruments and tolls, Abbott Grocery Company, goods,		67 33
Keene Oil Company, oil and gasoline,	150	
Keene Water Works, water rates,	31	
Nims Plumbing Company, goods,	47	
W. P. Chamberlain Company, repairs and	1.	O.L
goods,	3	75
M. S. Perkins Machine Company, goods and		
labor.	19	46
Earl C. Carpenter, oil and labor,		90
F. J. Bennett Company, goods,	1 39	
George O. Platts & Company, oil, etc.,	17	21
George Sharkey, labor,	5	00
Leon M. Willard, goods and labor,	181	30

Jonas Damon, labor,	58	60
Sentinel Printing Company, goods,	36	25
Carter Coal Company, coal,	73	10
Cheshire Laundry, laundry work,	26	35
Knowlton & Stone Company, goods,	5	39
Fairfield's Garage, goods,	3	25
Spalter's Book Store, goods,	35	05
The Bullard & Shedd Company, goods,	41	17
The Holbrook Grocery Company, goods,	48	88
Wetmore-Savage Engineering Service		
Company, goods,		84
Pearson Bros., goods,	24	
Boston & Maine Railroad, freight,		91
The Gamewell Company, goods,	560	
Spencer Hardware Company, goods,	33	
Walter T. Nims, printing, etc.,		00
W. L. Goodnow Company, goods,	216	12
W. V. Toomey & Company, goods and		
labor,	66	79
American LaFrance Fire Engine Com-		
pany, goods,		14
The Price & Lee Company, directory,	6	00
Jean P. Howe & Company, work, Fire		
Alarm Telegraph,	_	00
J. M. Hardy, goods,	951	
Fordyce J. Thomas, repairs, etc.,		40
W. A. Wood Company, motor oil,		00
Charles S. Payne, posting notices,	10	00
American Railway Express Company,	0	0.0
express,		32
A. E. Fish & Company, goods and labor		63
Samuel E. Jordan Brush Company goods	Ь	18
Standard Electric Time Company, elec-	976	00
tric time equipment,	276	
Markem Machine Company, ink,	3	00

38 25

9 13

42 15

Eureka Fire Hose Manufacturing Com-

Sootless Spark Plug Company, spark-

Mason Insurance Agency, insurance,

pany, goods,

plugs,

American LaFrance & Foamite Indus-				
tries, Inc., hose,	10	75		
Herbert L. White, trucking,		5 0		
Alpha Chemical Company, polish,	2	00		
E. B. Riley, expenses,	25	50		
Keene Coal Company, coal,	499	84		
Nils A. Hansson, spring,	1	50		
Deluge Hose Company, pay-roll,	1,645	00		
Keene Steam Fire Engine & Hose Com-	•			
pany, pay-roll,	1,770	00		
Washington Hook & Ladder Company,	,			
pay-roll,	1,382	50		
Fordyce J. Thomas, salary, engineer of	-,			
steamer,	60	00		
Bertrand G. Harvey, assistant engineer	00	00		
of steamer,	25	00		
Charles E. Witham, fireman of steamer,		00		
Fred W. Towne, painting fire alarm bo				
E. B. Riley, Chief Engineer, appropria-	168, 02	00		
	100	00		
tion, inspection,	100			
Samuel F. Thompson, services,	2	50		
Water Works Department, labor and	4.4	05		
cement,		05		
A. D. Mason, services,		50		
Keene Highway Department, labor,		00		
Michael Breen, Drum Corps,		00		
C. F. Worcester, truck at fire,	3	50		
			\$19,359	5 6
Balance to new account,			\$1,212	96

FIREMEN'S RELIEF FUND

Withdrawn from Firemen's	Relief Fund,	\$25	00
Paid Sidney A. Higgins,		\$25	00

POLICE DEPARTMENT

Appropriation,	\$15,000	00
Additional appropriation,	10,000	00
Deposited by chief of police,	1,389	87
Deposited by clerk of Municipal Court,	3,158	78

\$29,548 65

Deid a count amondmann	\$3,465	11
Paid account overdrawn,	фо,400	11
Paid William H. Philbrick, salary, chief of		
police,	\$2,358	30
Wells R. Sargent, salary, commissioner,	25	00
Clarence A. Wright, commissioner,	25	00
Philip H. Faulkner, commissioner and cler	k, 50	00
Charles A. Madden, salary, judge,	1,200	00
Chester B. Jordan, special justice,	33	00
Don J. Williams, salary, clerk,	400	00
Charles R. Dresser, salary, probation office	r, 100	00
Harry F. Buckminster, police duty,	1,891	75
Carl Swanstrom, police duty,	1,891	75
William J. Wheelock, police duty, ,	1,891	75
Walter A. Perry, police duty,	1,891	75
Louis Eno, police duty,	1,202	70
T. Dwight Comstock, police duty,	321	00
Clarence E. Guillow, police duty,	1,152	00
William Cotter, police duty,	261	00
Charles S. Wright, police duty,	45	00
Walter M. Barnard, police duty,	168	00
William C. Hadley, police duty,	1,734	00
Cornelius H. Donovan, police duty,	660	00
Henry L. Barrett, police duty,	7	50
William F. Barrett, police duty,	27	50

John P. Flanagan, police duty,	7	50
George W. Flint. police duty,	10	00
George C. Erwin, police duty,	25	00
Charles W. Scripture, police duty,	7	50
Daniel M. Spaulding, police duty,	7	50
Wilfred Arsenault, police duty,	182	00
William N. Forrest, police duty,	721	12
Michael Griffin, police duty,	555	00
Clifton A. Smith, police duty,	100	00
William H. Philbrick, Jr., work at station,	50	00
Ben O. Aldrich, stamps,	4	00
Public Service Company of New Hamp-		
shire, lighting,	250	36
Public Service Company of New Hamp-		
shire, goods,	49	
William H. Philbrick, expenses,	102	
T. J. Donahue, meals,	374	35
John H. Pender, taxi service,	741	
Leon M. Willard, goods,		56
Charles S. Walker, services, physician,		00
Ken-Gray Garage, auto service,	1	00,
New England Telephone & Telegraph		
Company, instruments and tolls,	239	
Keene Water Works, water rates,	110	
Zimmerman's Garage, goods,	206	
Sentinel Printing Company, printing, etc.,	111	
The National Survey, maps,		95
F. S. Field, taxi service,	1	00
The New Hampshire Odd Fellows, adver-	_	00
tising,		00
Knowlton & Stone Company, goods,		32
Monadnock Laundry, laundry work,		11
G. H. Tilden & Company, goods,		00
F. V. Dederick, services,		00
Ray E. Newman, washing windows,	21	00

Central Pharmacy, goods,	5	50
Spalter's Book Store, goods,	17	85
Eagle Hotel lodging,	2	30
F. J. Bennett Company, goods,	2	07
Shea & Culliton, goods,	17	66
Robert Boyle, witness fee,	2	12
Joseph Kersevitch, witness fee,	2	12
The Price & Lee Company, directory,	6	00
Nims Plumbing Company, goods and labor	,	50
Markem Machine Company, goods,		50
Jonas Damon, labor,	3	50
Royal Typewriter Company, Inc., type-		
writer,	102	50
M. Linsky & Bros., cap,	68	50
Henry G. Neugebauer, goods,	35	68
Charles J. Lane, repairs,	2	00
Osmon H. Hubbard, analysis of alcohol,	10	00
H. E. Cutler, photographs,	21	00
American Railway Express Company,		
express,	1	54
Clarence E. Stickney, goods and labor,		50
Eugene Callahan, taxi service,	687	25
Cheshire County Insurance Agency, in-		
surance.	10	50
Miller BrosNewton, gloves,	17	75
Standard Manufacturing Comany, stop		
signs,	63	14
Central Railroad Sign Company, traffic		
stop sign,	4	95
Fairfield's Garage, storage,	1	00
L. M. Picket, trucking and freight,	3	65
Spencer Hardware Company, goods,	19	72
Boston & Maine Railroad, freight,	7	30
Traffic Signal Corp talking lamp,	416	50
W. P. Chamberlain Company, goods,	19	80

Brassard Transfer, transporting,	4 25
Nils Λ. Hansson, goods,	10 00
Army & Navy Store, leggings,	3 25
Edward Donovan, witness fee,	2 12
John Henderson, witness fee,	2 12
Fred Bergeron, witness fee,	2 12
Eleanor Thomas, witness fee,	2 12
Alfred Getty, witness fee,	2 12
James Josephs, witness fee,	2 12
Hugh Waling, witness fee,	2 12
Francis Murphy, witness fee,	8 96
George T. Johnson, goods,	7 50

\$22,974 22

\$26,439 33

Balance to new account,

\$3,109 32

WATER WORKS AND SEWERS

\$15,498	4 0
14,000	00
4,760	00
48,088	19
100	00
5,396	79
2,500	00
632	22
	\$15,498 14,000 4,760 48,088 100 5,396 2,500 632

Appropriation, interest on water notes,				
loan of 1927,	318			
Appropriation, Pine Blister Rust,	400			
Error voucher No. 1917,	17	95		
-				
			\$91,712	30
Paid Paul F. Babbidge, salary, super-				
intendent,	\$1,800	00		
Town of Nelson, taxes, 1928.	66	94		
Town of Harrisville, taxes, 1928,	7	95		
Town of Roxbury taxes, 1928,	279	08		
Water Supply and protection notes, loan				
of 1924,	14,000	00		
Interest on water supply and protection				
notes, loan of 1924,	4,760	00		
Water Extension Notes, loan of 1927,	2,500	00		
Interest Water Extension notes, loan of				
1927,	318	75		
Frank H. Whitcomb, weekly pay-rolls,	29,707	70		
Neptune Meter Company, goods,	999	90		
Chadwick-Boston Lead Company, goods,	337	56		
O. J. Champagne, goods, etc.,	162	11		
Washburn-Garfield Company, goods,	96	95		
Carter Coal Company, coal,	155	76		
A. E. Fish & Company, goods,	11	69		
Darling Valve & Manufacturing Com-				
pany, goods,	863	42		
The Ludlow Valve & Manufacturing Com-				
pany, goods,	967	74		
Pearson Bros., goods,	339	06		
Boston & Maine Railroad, freight,	2,581	58		
Ray T. Watkins, goods, etc.,	191	45		
The Leadite Company goods,	11	88		
The Bond Company, goods,	68	75		
Joseph F. Avery, repairs,	63	25		

Public Service Company of New Hamp-		
shire, lighting,	199	05
American Railway Express Company,		
express,	47	88
New England Telephone & Telegraph		
Company, instruments and tolls,	86	69
Clarence E. Stickney, goods,	36	25
Knowlton & Stone Company, goods,	533	20
Keene Screen Company, sash, painting, etc.,	43	50
George O. Platts & Company, goods and		
labor,	396	59
National Water Main Cleaning Com-		
pany, goods, 2	,997	10
Union Water Meter Company, goods,	814	12
Ken-Gray Garage, goods,	2	25
Perley F. Safford, goods,	15	97
Gale E. Hill, labor,	45	75
Ben O. Aldrich, envelopes and stamps,	89	31
Robertson Motor Company, goods and		
labor,	156	11
M. O. Spaulding, goods and labor,	19	88
Pittsburg Equitable Meter Company, goods		
and freight,	15	47
M. S. Perkins Machine Company, goods		
and labor,	58	26
G. H. Aldrich & Sons, insurance,	. 89	
Lombard Auto Company, spark plug, etc.,	3	50
Kor-Ker Sales Company, goods,	24	50
The Ladies Dry Goods Exchanges, goods,	2	86
National Meter Company, goods,	451	18
Jonas Damon, labor,	76	21
Thayer Portable House Company, garage		
petition,	47	53
Simplex Valve & Meter Company, goods,	69	
Standard Oil Company of New York, goods,	77	69

Muller Company, goods,	37	31
Sullivan Machinery Company, repairs, etc.	73	95
Builders Iron Foundry, goods,	284	20
Wilson's Ignition Shop, labor, etc.,	4	25
Sumner & Dunbar, goods,	583	08
Nils A. Hansson, goods and labor,	31	60
William T. Vaughn, repairing,	1	40
Spencer Hardware Company, goods,	466	78
Spalter's Book Store, goods,	17	22
Sentinel Printing Company, printing, etc.,	38	00
Davis-Harris Oil Company, gasoline, etc.,	632	25
Cheshire County Insurance Agency, in-		
surance,	309	58
Nims Plumbing Company, goods,	111	25
Vernon G. Pratt, spark plugs, etc.,	129	20
Domestic Engine & Pump Company, goods,	3	74
Goodnow Specialties Corporation, goods,	141	39
The Keene Oil Company, Inc., goods,	1	20
Public Service Company of New Hamp-		
shire, goods and labor,	81	23
F. J. Bennett Company, goods and labor,	120	08
A. W. Chesterton Company, goods,	18	18
George H. Sampson & Company, goods,	281	22
The Price & Lee Company, directory,	6	00
A. E. Martell Company, goods,		03
Pierce-Perry Company, goods,	116	97
Walter T. Nims, goods,	20	00
Edward H. Lord, sheriff fees,	3	40
R. D. Wood & Company, goods,	34	-
Whitehead Metal Products Company. goods,		
Johnson-Barker Company, goods,	62	50
W. S. Darley & Company, sewer cleaner,	66	
Giant Manufacturing Company, pipe pusher,	73	
George A. Caldwell Company, box finder,	20	
Burr Foundry Company, rims and covers, 1	,394	15

Keene Woodenware Company, lumber,	176	46
Mason Insurance Agency, insurance,	33	55
Viking Steel Corporation, steel,	40	00
Fairfield's Garage, goods,	12	60
Amsden's Shoe Store, goods,	5	00
W. P. Chamberlain Company, goods,		48
The Bullard & Shedd Company, goods,	36	00
Central Foundry Company, goods,	2,977	05
J. J. Bidden Cordage Company, goods,	56	31
Palmer Clay Products Company, brick,	217	40
John Maneely Company, goods,	302	09
Boston Pipe & Fittings Company, die,	30	95
Addressograph Sales Agency, cards and oil,	,	97
Norwood Engineering Company, streeter		
plugs,	60	75
Keene & Boston Express, express,	1	90
Charles S. Walker, services, physician,		
F. Bently,	44	00
W. V. Toomey & Company, gods and labor,		96
Keene Artificial Stone Company, lumber,	25	00
Grant W. Hall, repairs, etc.,	42	25
The A. P. Smith Manufacturing Com-		
pany, goods,	475	
Beaver Mills, lumber,	26	72
John Rule, truck hire,	78	
Boston Sand & Gravel Company, sand,	1,821	68
Boston & Maine Railroad, pipe privilege,	5	00
R. E. Harris, drawing sand,	45	00
The American Brass Company, goods,	584	41
Red Hed Manufacturing Company,		
eouplings,	100	48
W. L. Goodnow Company, coats,	23	98
Elliot Community Hospital, F. LeClair,	241	28
Carpenter Manufacturing Company, goods,	20	44
George II. Eames & Son, goods,	1	68

Westen & Campaon convices etc	20	45		
Weston & Sampson, services, etc.,				
Hudson Steel & Iron Company, brass pipe				
The Nye Tool & Machinery Works, die	,	92		
Cheshire Oil Company, oil,	64	35		
Edison Manufacturing Corporation,				
valves, etc.,		64		
Hedge & Mattheis Company, shovels,	48	00		
J. N. Beauregard, spark plug,		75		
Peerless Casualty Company, stencils and				
labor,	26	72		
J. Cushing Company, sacks,	1	25		
Robinson-Brett Lumber Company, glass				
and lumber,	1	86		
The A. P. Smith Manufacturing Company	,			
goods,	119	55		
State Forester, work, Pine Blister Rust	, 357	70		
R. D. Wood & Company, goods,	*	00		
McClosky Torch Company, torches,	12	00		
George T. Johnson Company, goods,		75		
Central Market, goods,		14		
Franklin H. Ingalls, truck curtains,	3	00		
Keene Highway Department, cement,	307			
M. Glauber & Company, pins, etc.,		96		
Leon M. Willard, wire,		00		
neon M. Whald, Whe,				
			\$81,009	85
Balance to new account,			\$10,702	45
DRAINS				
Balance from last year,	\$1,169	54		
Appropriation,	8,000	00		
Balance for new drains, from last year,	1,307			
Appropriation for new drains, Roxbury	,			
and Railroad Streets,	2,214	37)

Paid Paul F. Babbidge, salary, superin-		
intendent,	\$600	00
Frank H. Whitcomb, weekly pay-rolls,	6,016	94
Davis-Harris Oil Company, oil and gas-		
oline,	385	00
Knowlton & Stone Company, goods,	133	79
A. E. Fish & Company, card index boxes,	5	20
Pearson Bros., goods,	26	82
Standard Oil Company of New York, goods	, 22	50
Sentinel Printing Company, printing, etc.,		75
Harry H. Burley, goods,	4	00
John M. Duffy, boots,	27	50
Spalter's Book Store, goods,	1	35
Carter Coal Company, coal,	12	72
Joseph F. Avery, repairing tools,	24	95
	1,233	70
W. V. Toomey & Company, goods and labor		
Boston & Maine Railroad, freight,	992	
A. E. Martell Company, binders,	7	79
The Bond Company, goods,	83	22
W. L. Goodnow Company, goods,		25
Palmer Clay Products Company, brick,	654	13
	,160	
Mathias-Hart Company, goods,	•	63
American Railway Express Company, ex-		
press,	1	86
New England Metal Culvert Company,		
culverts,	603	29
Viking Steel Corporation, steel,	22	92
J. J. Bidden Cordage Company, goods,	50	00
George H. Sampson Company, goods,	20	00
George H. Eames & Son, sacks,		50
McCloskey Torch Company, torch,	12	00

Keene Highway Department, cement,	272	25		
			\$12,427	02
Balance to new account,			\$264	41
BOUNTY ON HEDGE	EHOGS			
Paid account overdrawn,			\$2 9	60
Paid Perley E. Howard, bounty,	\$27	60		
Lawrence M. Gourley, bounty,		40		
Nelson D. Maine, bounty,		60)	
Harry E. Capron, bounty,		20		
Wilfred W. Vorce, bounty,		20		
Bernard M. Wilson, bounty,		80)	
Hollis W. Rowe, bounty,		40)	
Ernest D. French, bounty,		20)	
Israel Howard, bounty,		60)	
Charles E. N. Vigneau, bounty,	1	40)	
Leon T. Ellis, bounty,		60)	
Edward G. Haynes, bounty,		20)	
George Tatro, bounty,		20)	
Joseph Marcott, bounty,		20)	
George W. Brown, bounty,		20)	
Rodney Ellis, bounty,		20)	
			\$34	00
Account overdrawn,			\$63	60

SUPPORT OF SCHOOLS

Union School District

Balance due Union School District, on
1927 appropriation, 64,000 00
Dog License fees in treasury, April 1,
1928, 1,611 95

Appropriation, as per district warrant, 1927,	221,287	00		
		\$	286,898	95
Paid Harold I. Chandler, treasurer, balance on 1927, appropriation,	\$64,000	00		
Paid Harold I. Chandler, treasurer, dog license fees,	1,611	95		
Paid Harold I. Chandler, treasurer, on 1928 appropriation,	150,287	00		
		\$	215,898	95
Balance to new account,			\$71,000	00
DOMESTIC ANIMALS KILLE	D BY D	ΟG	S	
Dog license fees collected, Paid Alfred H. Boucher, hens killed by			\$1,653	26
dogs,	\$12	25		
Sentinel Printing Co., printing cards,		70		
Walter T. Nims, license blanks,		00		
C. D. Reese, dog license tags,		24		
Simon O'Hare, fee returned,		00		
William O. Hutchins, sheep killed by dog	s, 35	00		
			\$112	19
Balance in City Treasury, Dec. 1, 1928,			\$1,541	07
PARKS				
Balance from last year,	\$519	23		
Appropriation,	500			
Wheelock Forestry Fund Interest,	300	00		
Deposited by Commissioner Kingsbury,	143	00		
			\$1,562	23

Paid Robert T. Kingsbury, commissioner,			
salary,	\$25	00	
Ober H. White, work,	328	80	
Harry B. O'Neil, plans and survey Fuller			
Park, etc.,	38	59	
Gurnsey Bros. & Company, fish food,	4	16	
G. H. Aldrich & Sons, insurance,	22	00	
Orrin R. Stearns, work,	240	80	
Arthur A. Shurtleff, services, etc., Wheel-			
ock Park,	185	00	
A. Burt Palmer, insurance,	33	00	
Granite State Studio, pictures,	1	50	
Knowlton & Stone Company, goods,	13	25	
R. W. Payne, gravel and labor,	255	50	
Milton J. Fisher, work,	4	00	
Loyal Barton, survey and bounds,		25	
Fred Martin, work,	84	44	
Charles P. Russell, work, park,	14	00	
Henry F. Whiteomb, goods,	2	00	
Earl Smith, work, Ashuelot Park,	30	00	
George H. Eames & Son, seed,	46	00	
			\$1,350 79
		-	
Balance to new account,			\$111 44
	× = = = = = = = = = = = = = = = = = = =		
PUBLIC PLAY GROUP			
Appropriation,	\$800		
Deposited by Park Commissioner,	11	00	
-			
			\$811 00
Paid G. H. Tilden & Company, goods,	\$38		
Keene Highway Department, labor,	96		
Harold F. Drew, salary, instructor,	300		
Robert Greene, salary, assistant,	120	00	

Lorna Elwyn, salary, assistant, Barbara Wilber, salary, assistant, John Rule, moving and setting up bath he William Connor, examiner, The Bullard & Shedd Company, goods, Spalter's Book Store, goods, Gurnsey Brothers & Company, goods, Keene Electric Railway, transportation, Clarence A. Moore, goods, Goodell Art Store, prizes,	ouse, 55 5 8 2 157 18	00 04 00 49 10 90		
			\$963	23
Account overdrawn,			\$152	23
PUBLIC LIBRARY BO	OKS			
Appropriation,	\$1,100	00		
Deposited by librarian,	715			
Thayer & Chapin fund interest,	200	00		
Ingersoll fund interest,		62		
Maria W. Osborne fund interest,	4	54		
Mary R. Hall fund interest,		74		
-		—	10.000	
			\$2,083	
Paid account overdrawn,		0.0	\$426	81
Paid The H. R. Huntling Company, books				
G. H. Tilden & Company, books,	599			
Carol Cox Book Company, books,	165			
Mary L. Saxton, freight, express, etc.,		74		
American Library Association, books,		00		
John H. Kline, books,		50		
Washington Publishing Company, books, The National Library Bindery Company,	3	00		
books,	96	65		
The II. W. Wilson Company, books,		50		
The F. W. Faxton Company, books,	221			
The Price & Lee Company, directory,		00		

The New Hampshire Register, books, Charles W. Clark Company, books, The Book Shop for Boys & Girls, books, B. Westerman & Company, books, David Farquhar, books, The Union Library Association, books, Halford E. Wheeler, books, F. J. Barnard & Company, Inc., books, Dodd, Mead & Company, Inc., books, Library Book House, books, Library of Congress, books, Sampson & Murdock Company, books, Ginn & Company, books, F. A. Owen Publishing Company, R. R. Bowker Company, books, A. W. Shaw & Company, books, Himebaugh & Browne, Inc., books, Spalter's Book Store, books,	4 3 16 50 9 37 45 5 22 4 10 4 3 6 3 16	50 13 08 29 90 11 50 80 80 49 44 00 55 24 00 78 45 60			
——————————————————————————————————————			\$1,514	35	
		•	\$1,941	16	
Balance to new account,		•	\$141	98	
PUBLIC LIBRARY EXPEN	NSE				
Balance from last year, \$	31,077	45			
Appropriation,	6,000				
Henry O. Coolidge fund interest,	842				
Deposited by Theodore J. Locke,	5	50			
-	•		\$7,925	15	
Paid Mary L. Saxton, salary, librarian, \$	31,800	00	φ1,020	10	
Maude H. Sherman, salary, assistant,	962				
	1,050				
Carolyn H. Wellman, salary, assistant,	720				

Theodore J. Locke, salary, janitor,	966	64
Bessie H. McGregor, services,	103	50
Bernice Wilson, services,	317	96
Public Service Company of New Hamp-		
shire, lighting,	318	60
New England Telephone & Telegraph		
Company, instruments and tolls,	54	55
Giffin Coal Company, coal,	760	00
Pearson Bros., goods and labor,	139	69
Grant W. Hall, repairing,	6	65
Keene Water Works,, water rates,	6	34
W. P. Chamberlain Company, goods, etc.,	53	39
G. H. Tilden & Company, goods,	48	80
A. E. Fish & Company, repairing door, etc.,	20	83
Leon M. Willard, goods,	5	35
Bert G. Magnuson, waxing floors, etc.,	7 5	85
Herbert L. White, removing leaves, etc.,	31	50
M. O. Spaulding, pine and labor,	6	88
Knowlton & Stone Company, goods,	6	52
Remington Rand Business Service, Inc., goo	ds, 18	00
Spalter's Book Store, goods,	2	15
Cheshire Laundry, laundry work,	11	90
The H. R. Huntling Company, goods,		62
Gaylord Bros., goods,	4	40
Spencer Hardware Company, goods,	639	70
Orient Spray Company, spray,	8	40
Sentinel Printing Company, cards,	35	00
G. II. Aldrich & Sons, insurance,	57	31
Emergency Supply Company, goods,	2	00
Keene Screen Company, labor,		90
Fred O. Hamblet, removing limbs,	5	00
L. Stearns, painting flag poles	5	00

\$8,245 93

CEMETERIES

Balance from last year,	\$2,154	51
Appropriation,	2,000	00
Deposited by superintendent,	5,063	36
Income from cemetery funds,	2,929	69

\$12,147 56

		٩
Paid Bessie H. White, salary, superin-		
tendent,	\$1, 033	33
Frank H. Whitcomb, weekly pay-rolls,	6,908	49
F. J. Bennett Company, goods and labor,	185	43
E. Gorges & Son, resetting stones,	30	00
L. O. Bardwell, gravel,	14	00
Frank H. Whitcomb, recording deeds, etc.	., 8	40
Ben O. Aldrich, envelopes and stamps,	26	28
Grant M. Hall, filing saws,	3	25
Wassookeag Woolen Company, einders,	14	64
George H. Eames & Son, salt, etc.,	72	25
Harry B. O'Neil, plans and survey,	155	40
Joseph F. Avery, sharpening picks,	31	30
Knowlton & Stone Company, goods,	131	97
Ernest L. Cobb, goods and labor,	30	77
The Price & Lee Company, directory,	6	00
Mrs. Cora Dort, ashes,	5	00
Mrs. A. E. Fish, ashes,	4	00
Frigid Fluid Company, Inc., straps,	13	92
Beaver Mills, lumber,	1	44
G. H. Tilden & Company, goods,	4	31
Sentinel Printing Company, goods,	15	35
George K. Brinton, loam,	3	50
Arthur F. Weston, loam,	10	00
American Fence Construction Company,		
fence and erection,	997	47
W. F. Cobb Company, grass seed,	4	37
Mason Insurance Agency, insurance,	83	20
Spalter's Book Store, goods,		65

James V. McGreen, plants, Highway Department, gasoline, C. B. Martin, goods, Nims Plumbing Company, goods, W. P. Chamberlain Company, goods, Gus Wetmore, loam, O. J. Rousseau, color lining, A. Thomas Chilton, repairing cross, Northway Floral, goods, Ellis Bros. & Company, filling vases, E. H. Applin, goods, Keene Steam Laundry, laundry work, Fordyce J. Thomas, pickets, A. Burt Palmer, insurance, Walter R. Porter, Trustee for John Symonds fund, interest returned,	76 19 6 4 35 25 10 20 72 1 1 7	45 72 30 48 55 30 00 00 15 75 75 00 00 81		
			\$10,228	73
Balance to new account,			\$1,918	83
INTEREST ON BONDS	\$		\$1,918	83
INTEREST ON BONDS Highway Construction Bonds, loan of			\$1,91 8	83
INTEREST ON BONDS Highway Construction Bonds, loan of 1922, appropriation,	\$584		\$1,918	83
INTEREST ON BONDS Highway Construction Bonds, loan of 1922, appropriation, Paid City Treasurer, interest, loan of 1922,			\$1,918	83
INTEREST ON BONDS Highway Construction Bonds, loan of 1922, appropriation, Paid City Treasurer, interest, loan of 1922, County Property Notes, loan of 1925, ap-	\$584 \$584	38	\$1,918	83
INTEREST ON BONDS Highway Construction Bonds, loan of 1922, appropriation, Paid City Treasurer, interest, loan of 1922, County Property Notes, loan of 1925, appropriation,	\$584	38	\$1,918	83
INTEREST ON BONDS Highway Construction Bonds, loan of 1922, appropriation, Paid City Treasurer, interest, loan of 1922, County Property Notes, loan of 1925, appropriation, Paid Estate of John E. Colony, interest to	\$584 \$584 \$547	38 50	\$1,918	83
INTEREST ON BONDS Highway Construction Bonds, loan of 1922, appropriation, Paid City Treasurer, interest, loan of 1922, County Property Notes, loan of 1925, appropriation, Paid Estate of John E. Colony, interest to Aug. 1, 1928,	\$584 \$584	38 50	\$1,918	83
INTEREST ON BONDS Highway Construction Bonds, loan of 1922, appropriation, Paid City Treasurer, interest, loan of 1922, County Property Notes, loan of 1925, appropriation, Paid Estate of John E. Colony, interest to Aug. 1, 1928, Fire Station Notes, loan of 1926, appro-	\$584 \$584 \$547 \$547	38 50 50	\$1,918	83
INTEREST ON BONDS Highway Construction Bonds, loan of 1922, appropriation, Paid City Treasurer, interest, loan of 1922, County Property Notes, loan of 1925, appropriation, Paid Estate of John E. Colony, interest to Aug. 1, 1928, Fire Station Notes, loan of 1926, appropriation,	\$584 \$584 \$547	38 50 50	\$1,918	83
INTEREST ON BONDS Highway Construction Bonds, loan of 1922, appropriation, Paid City Treasurer, interest, loan of 1922, County Property Notes, loan of 1925, appropriation, Paid Estate of John E. Colony, interest to Aug. 1, 1928, Fire Station Notes, loan of 1926, appro-	\$584 \$584 \$547 \$547	38 50 50 26	\$1,918	83
INTEREST ON BONDS Highway Construction Bonds, loan of 1922, appropriation, Paid City Treasurer, interest, loan of 1922, County Property Notes, loan of 1925, appropriation, Paid Estate of John E. Colony, interest to Aug. 1, 1928, Fire Station Notes, loan of 1926, appropriation, Paid City Treasurer, interest on loan of 1926, Highway Construction Bonds, loan of	\$584 \$584 \$547 \$547 \$946	38 50 50 26	\$1,918	83
INTEREST ON BONDS Highway Construction Bonds, loan of 1922, appropriation, Paid City Treasurer, interest, loan of 1922, County Property Notes, loan of 1925, appropriation, Paid Estate of John E. Colony, interest to Aug. 1, 1928, Fire Station Notes, loan of 1926, appropriation, Paid City Treasurer, interest on loan of 1926, Highway Construction Bonds, loan of 1928, appropriation,	\$584 \$584 \$547 \$547 \$946	38 50 50 26 26	\$1,918	83
INTEREST ON BONDS Highway Construction Bonds, loan of 1922, appropriation, Paid City Treasurer, interest, loan of 1922, County Property Notes, loan of 1925, appropriation, Paid Estate of John E. Colony, interest to Aug. 1, 1928, Fire Station Notes, loan of 1926, appropriation, Paid City Treasurer, interest on loan of 1926, Highway Construction Bonds, loan of 1928, appropriation, Paid City Treasurer, interest on loan of	\$584 \$584 \$547 \$547 \$946 \$946	38 50 50 26 25	\$1,918	83

PAYMENT OF BONDS

Highway Construction Bonds, loan of		
1922, appropriation,	\$2,500 00	
Paid City Treasurer, loan of 1922,	\$2,500 00	
Fire Station Notes, loan of 1926, appro-		
priation,	\$2,500 00	
Paid City Treasurer, on loan of 1926,	\$2,500 00	
County Property Note, loan of 1925, ap-		
propriation,	\$2,000 00	
Paid on loan of 1925,	\$2,000 00	
HEALTH DEPARTME	NT	
Balance from last year,	\$1,649 06	
Appropriation,	1,500 00	
Deposited by Health Officer,	15 19	

\$3,164 25

Paid Fred C. Nims, salary, health officer, \$1,6	00	00
New England Telephone & Telegraph		
	00	85
Spalter's Book Store, goods,		13
Sentinel Printing Company, notices, etc.,	28	
Jennie B. Powers, services,	25	
Knowlton & Stone Company, goods,		12
John H. Pender, taxi service,	29	
	59	
Charles S. Walker, services,		
American Railway Express Company, express,		03
The Price & Lee Company, directory,	6	00
Wilfred C. Rivers, wood,	8	00
Keene Water Works, water rates,	5	38
Carey Chair Manufacturing Company,		
boards, etc.,	4	78
Garace B. Ewins, nursing, J. Pair,	32	14
C. B. Dolge Company, disinfecting candles,	35	28
Winnie Barlowe, care of Floyd Clark,	68	50
Eugene Callahan, taxi service,	2	50

Elliot Community Hospital, Floyd E. Clark, 10 14 The Bullard & Shedd Company, goods, 18 70 Atlantic & Pacific Tea Company, goods, Caldwell, 26 89 Abijah H. Barrett, milk, Caldwell, 12 70 Osmon H. Hubbard, services, Ruth Howard, 27 00 Keene Screen Company, screens, 13 44 Spencer Hardware Company, goods, 2 50 W. P. Chamberlain Company, goods, 6 00 H. G. Williams, services, Caldwell, 16 00 Balance to new account, \$1,016 42 GARBAGE COLLECTION Balance from last year, \$2,500 00 Appropriation, 3,000 00 Paid Waldemar Christopherson, \$3,000 00 Balance to new account, \$2,500 00 STATE TAX 1927 State tax assessed, \$46,662 40 Paid State Treasurer, State tax 1927, \$46,662 40 COUNTY TAX 1928 County tax assessed, 1928, \$29,940 43 Paid Wallace L. Mason, County Treasurer, County tax, 1928, \$29,940 43 GORDON-BISSELL POST, NO. 4 Appropriation for annuity, \$450 00 Paid Treasurer, Gordon-Bissell Post, \$450 00					
The Bullard & Shedd Company, goods, Atlantic & Pacific Tea Company, goods, Caldwell, Abijah H. Barrett, milk, Caldwell, Osmon H. Hubbard, services, Ruth Howard, Spencer Company, screens, W. P. Chamberlain Company, goods, H. G. Williams, services, Caldwell, GARBAGE COLLECTION Balance from last year, Appropriation, STATE TAX 1927 State tax assessed, Paid State Treasurer, State tax 1927, COUNTY TAX 1928 County tax assessed, 1928, Paid Wallace L. Mason, County Treasurer, County tax, 1928, GORDON-BISSELL POST, NO. 4 Appropriation for annuity, \$450 00	Elliot Community Hospital, Floyd E. Clark,	10	14		
Atlantic & Pacific Tea Company, goods, Caldwell, 26 89 Abijah H. Barrett, milk, Caldwell, 12 70 Osmon H. Hubbard, services, Ruth Howard, 27 00 Keene Screen Company, screens, 13 44 Spencer Hardware Company, goods, 2 50 W. P. Chamberlain Company, goods, 6 00 H. G. Williams, services, Caldwell, 16 00 Balance to new account, \$1,016 42 GARBAGE COLLECTION Balance from last year, \$2,500 00 Appropriation, 3,000 00 Paid Waldemar Christopherson, \$3,000 00 Balance to new account, \$2,500 00 STATE TAX 1927 State tax assessed, \$46,662 40 Paid State Treasurer, State tax 1927, \$46,662 40 COUNTY TAX 1928 County tax assessed, 1928, \$29,940 43 Paid Wallace L. Mason, County Treasurer, County tax, 1928, \$29,940 43 GORDON-BISSELL POST, NO. 4 Appropriation for annuity, \$450 00					
Abijah H. Barrett, milk, Caldwell, 12 70 Osmon H. Hubbard, services, Ruth Howard, 27 00 Keene Screen Company, screens, 13 44 Spencer Hardware Company, goods, 2 50 W. P. Chamberlain Company, goods, 6 00 H. G. Williams, services, Caldwell, 16 00 Balance to new account, \$1,016 42 GARBAGE COLLECTION Balance from last year, \$2,500 00 Appropriation, 3,000 00 Paid Waldemar Christopherson, \$3,000 00 Balance to new account, \$2,500 00 STATE TAX 1927 State tax assessed, \$46,662 40 Paid State Treasurer, State tax 1927, \$46,662 40 COUNTY TAX 1928 County tax assessed, 1928, \$29,940 43 Paid Wallace L. Mason, County Treasurer, County tax, 1928, \$29,940 43 GORDON-BISSELL POST, NO. 4 Appropriation for annuity, \$450 00					
Osmon H. Hubbard, services, Ruth Howard, 27 00 Keene Screen Company, screens, 13 44 Spencer Hardware Company, goods, 2 50 W. P. Chamberlain Company, goods, 6 00 H. G. Williams, services, Caldwell, 16 00 Balance to new account, \$1,016 42 GARBAGE COLLECTION Balance from last year, \$2,500 00 Appropriation, 3,000 00 Paid Waldemar Christopherson, \$3,000 00 Balance to new account, \$2,500 00 STATE TAX 1927 State tax assessed, \$46,662 40 Paid State Treasurer, State tax 1927, \$46,662 40 COUNTY TAX 1928 County tax assessed, 1928, \$29,940 43 Paid Wallace L. Mason, County Treasurer, County tax, 1928, \$29,940 43 GORDON-BISSELL POST, NO. 4 Appropriation for annuity, \$450 00	Caldwell,	26	89		
Keene Screen Company, screens, 13 44 Spencer Hardware Company, goods, 2 50 W. P. Chamberlain Company, goods, 6 00 H. G. Williams, services, Caldwell, 16 00 \$2,147 83 Balance to new account, \$1,016 42 GARBAGE COLLECTION Balance from last year, \$2,500 00 Appropriation, 3,000 00 Paid Waldemar Christopherson, \$3,000 00 STATE TAX 1927 State tax assessed, \$46,662 40 Paid State Treasurer, State tax 1927, \$46,662 40 COUNTY TAX 1928 County tax assessed, 1928, \$29,940 43 Paid Wallace L. Mason, County Treasurer, County tax, 1928, \$29,940 43 GORDON-BISSELL POST, NO. 4 Appropriation for annuity, \$450 00	Abijah H. Barrett, milk, Caldwell,	12	70		
Spencer Hardware Company, goods, W. P. Chamberlain Company, goods, G. 00	Osmon H. Hubbard, services, Ruth Howard,	27	00		
W. P. Chamberlain Company, goods, H. G. Williams, services, Caldwell, \$2,147 83 Balance to new account, GARBAGE COLLECTION Balance from last year, Appropriation, \$2,500 00 Paid Waldemar Christopherson, \$3,000 00 \$5,500 00 \$3,000 00 STATE TAX 1927 State tax assessed, \$46,662 40 Paid State Treasurer, State tax 1927, \$46,662 40 COUNTY TAX 1928 County tax assessed, 1928, County tax assessed, 1928, Paid Wallace L. Mason, County Treasurer, County tax, 1928, \$29,940 43 GORDON-BISSELL POST, NO. 4 Appropriation for annuity, \$450 00	Keene Screen Company, screens,	13	44		
H. G. Williams, services, Caldwell, 16 00 \$2,147 83 Balance to new account, GARBAGE COLLECTION Balance from last year, \$2,500 00 Appropriation, \$3,000 00 Paid Waldemar Christopherson, \$3,000 00 Balance to new account, \$2,500 00 STATE TAX 1927 State tax assessed, \$46,662 40 Paid State Treasurer, State tax 1927, \$46,662 40 COUNTY TAX 1928 County tax assessed, 1928, \$29,940 43 Paid Wallace L. Mason, County Treasurer, County tax, 1928, \$29,940 43 GORDON-BISSELL POST, NO. 4 Appropriation for annuity, \$450 00	Spencer Hardware Company, goods,				
Balance to new account, GARBAGE COLLECTION Balance from last year, Appropriation, Paid Waldemar Christopherson, STATE TAX 1927 State tax assessed, Paid State Treasurer, State tax 1927, COUNTY TAX 1928 County tax assessed, 1928, Paid Wallace L. Mason, County Treasurer, County tax, 1928, GORDON-BISSELL POST, NO. 4 Appropriation for annuity, \$1,016 42 \$1,016 42 \$2,500 00 \$5,500 00 \$3,000 00 \$2,500 00					
Balance to new account, GARBAGE COLLECTION Balance from last year, Appropriation, Paid Waldemar Christopherson, STATE TAX 1927 State tax assessed, Paid State Treasurer, State tax 1927, COUNTY TAX 1928 County tax assessed, 1928, Paid Wallace L. Mason, County Treasurer, County tax, 1928, GORDON-BISSELL POST, NO. 4 Appropriation for annuity, \$1,016 42 \$1,016 42 \$1,016 42 \$2,500 00 \$5,500 00 \$3,000 00 \$2,500 00	H. G. Williams, services, Caldwell,	16	00		
GARBAGE COLLECTION Balance from last year, \$2,500 00 Appropriation, \$3,000 00 Paid Waldemar Christopherson, \$3,000 00 Balance to new account, \$2,500 00 STATE TAX 1927 State tax assessed, \$46,662 40 Paid State Treasurer, State tax 1927, \$46,662 40 COUNTY TAX 1928 County tax assessed, 1928, \$29,940 43 Paid Wallace L. Mason, County Treasurer, County tax, 1928, \$29,940 43 GORDON-BISSELL POST, NO. 4 Appropriation for annuity, \$450 00			_	\$2,147	83
GARBAGE COLLECTION Balance from last year, \$2,500 00 Appropriation, 3,000 00 Paid Waldemar Christopherson, \$3,000 00 Balance to new account, \$2,500 00 STATE TAX 1927 State tax assessed, \$46,662 40 Paid State Treasurer, State tax 1927, \$46,662 40 COUNTY TAX 1928 County tax assessed, 1928, \$29,940 43 Paid Wallace L. Mason, County Treasurer, County tax, 1928, \$29,940 43 GORDON-BISSELL POST, NO. 4 Appropriation for annuity, \$450 00	Balance to new account.		-	\$1.016	42
Balance from last year, Appropriation, Paid Waldemar Christopherson, Balance to new account, STATE TAX 1927 State tax assessed, Paid State Treasurer, State tax 1927, COUNTY TAX 1928 County tax assessed, 1928, Paid Wallace L. Mason, County Treasurer, County tax, 1928, GORDON-BISSELL POST, NO. 4 Appropriation for annuity, \$2,500 00 \$3,000 00 \$3,000 00 \$3,000 00 \$3,000 00 \$45,500 00	· · · · · · · · · · · · · · · · · · ·	νT.		+-,	
Appropriation, 3,000 00 Paid Waldemar Christopherson, \$3,000 00 Balance to new account, \$2,500 00 STATE TAX 1927 State tax assessed, \$46,662 40 Paid State Treasurer, State tax 1927, \$46,662 40 COUNTY TAX 1928 County tax assessed, 1928, \$29,940 43 Paid Wallace L. Mason, County Treasurer, County tax, 1928, \$29,940 43 GORDON-BISSELL POST, NO. 4 Appropriation for annuity, \$450 00			00		
Paid Waldemar Christopherson, \$3,000 00 Balance to new account, \$2,500 00 STATE TAX 1927 State tax assessed, \$46,662 40 Paid State Treasurer, State tax 1927, \$46,662 40 COUNTY TAX 1928 County tax assessed, 1928, \$29,940 43 Paid Wallace L. Mason, County Treasurer, County tax, 1928, \$29,940 43 GORDON-BISSELL POST, NO. 4 Appropriation for annuity, \$450 00					
Paid Waldemar Christopherson, \$3,000 00 Balance to new account, \$2,500 00 STATE TAX 1927 State tax assessed, \$46,662 40 Paid State Treasurer, State tax 1927, \$46,662 40 COUNTY TAX 1928 County tax assessed, 1928, \$29,940 43 Paid Wallace L. Mason, County Treasurer, County tax, 1928, \$29,940 43 GORDON-BISSELL POST, NO. 4 Appropriation for annuity, \$450 00	Appropriation,	5,000			
Paid Waldemar Christopherson, \$3,000 00 Balance to new account, \$2,500 00 STATE TAX 1927 State tax assessed, \$46,662 40 Paid State Treasurer, State tax 1927, \$46,662 40 COUNTY TAX 1928 County tax assessed, 1928, \$29,940 43 Paid Wallace L. Mason, County Treasurer, County tax, 1928, \$29,940 43 GORDON-BISSELL POST, NO. 4 Appropriation for annuity, \$450 00				\$5,500	በበ
### \$3,000 00 Balance to new account, ### \$2,500 00 STATE TAX 1927 State tax assessed, \$46,662 40 Paid State Treasurer, State tax 1927, \$46,662 40 COUNTY TAX 1928 County tax assessed, 1928, \$29,940 43 Paid Wallace L. Mason, County Treasurer, County tax, 1928, \$29,940 43 GORDON-BISSELL POST, NO. 4 Appropriation for annuity, \$450 00	Paid Waldemar Christopherson \$	3.000	00	φο,ουυ	
Balance to new account, \$2,500 00 STATE TAX 1927 State tax assessed, \$46,662 40 Paid State Treasurer, State tax 1927, \$46,662 40 COUNTY TAX 1928 County tax assessed, 1928, \$29,940 43 Paid Wallace L. Mason, County Treasurer, County tax, 1928, \$29,940 43 GORDON-BISSELL POST, NO. 4 Appropriation for annuity, \$450 00	——————————————————————————————————————				
STATE TAX 1927 State tax assessed, \$46,662 40 Paid State Treasurer, State tax 1927, \$46,662 40 COUNTY TAX 1928 County tax assessed, 1928, \$29,940 43 Paid Wallace L. Mason, County Treasurer, County tax, 1928, \$29,940 43 GORDON-BISSELL POST, NO. 4 Appropriation for annuity, \$450 00				\$3,000	00
STATE TAX 1927 State tax assessed, \$46,662 40 Paid State Treasurer, State tax 1927, \$46,662 40 COUNTY TAX 1928 County tax assessed, 1928, \$29,940 43 Paid Wallace L. Mason, County Treasurer, County tax, 1928, \$29,940 43 GORDON-BISSELL POST, NO. 4 Appropriation for annuity, \$450 00			-		
State tax assessed, \$46,662 40 Paid State Treasurer, State tax 1927, \$46,662 40 COUNTY TAX 1928 County tax assessed, 1928, \$29,940 43 Paid Wallace L. Mason, County Treasurer, County tax, 1928, \$29,940 43 GORDON-BISSELL POST, NO. 4 Appropriation for annuity, \$450 00	Balance to new account,			\$2,500	00
Paid State Treasurer, State tax 1927, \$46,662 40 COUNTY TAX 1928 County tax assessed, 1928, \$29,940 43 Paid Wallace L. Mason, County Treasurer, County tax, 1928, \$29,940 43 GORDON-BISSELL POST, NO. 4 Appropriation for annuity, \$450 00	STATE TAX 1927				
COUNTY TAX 1928 County tax assessed, 1928, \$29,940 43 Paid Wallace L. Mason, County Treasurer, County tax, 1928, \$29,940 43 GORDON-BISSELL POST, NO. 4 Appropriation for annuity, \$450 00	State tax assessed, \$4	6,662	40		
County tax assessed, 1928, \$29,940 43 Paid Wallace L. Mason, County Treasurer, County tax, 1928, \$29,940 43 GORDON-BISSELL POST, NO. 4 Appropriation for annuity, \$450 00	Paid State Treasurer, State tax 1927, \$4	6,662	40		
County tax assessed, 1928, \$29,940 43 Paid Wallace L. Mason, County Treasurer, County tax, 1928, \$29,940 43 GORDON-BISSELL POST, NO. 4 Appropriation for annuity, \$450 00	COUNTY TAY 1998				
Paid Wallace L. Mason, County Treasurer, County tax, 1928, \$29,940 43 GORDON-BISSELL POST, NO. 4 Appropriation for annuity, \$450 00		940	43		
County tax, 1928, \$29,940 43 GORDON-BISSELL POST, NO. 4 Appropriation for annuity, \$450 00	, , ,	0,010	10		
GORDON-BISSELL POST, NO. 4 Appropriation for annuity, \$450 00	, , , , , , , , , , , , , , , , , , , ,	9 940	43		
Appropriation for annuity, \$450 00		•			
11 1	·				
Paid Treasurer, Gordon-Bissell Post, \$450 00	11 1				
	Paid Treasurer, Gordon-Bissell Post,	\$450	00		

\$700 00

\$100 00

MEMORIAL DAY OBSERVANCE \$300.00 Appropriation, Paid John Sedgewick Post, No. 4, G. A. R., \$300 00 FOURTH OF JULY OBSERVANCES \$300 00 Appropriation, Paid account overdrawn. \$88 44 Greenfield Military Band, services, \$175 00 Holbrook Fireworks Company, fireworks, 325 00 W. P. Chamberlain Company, trucking chairs, 80 Public Service Company of New Hampshire, wire, etc., 6 85 \$507 65 \$596 09 \$296 09 Account overdrawn, AID TO ELLIOT COMMUNITY HOSPITAL Appropriation, \$4,000 00 Maria A. Giffin fund interest, 41 69 \$4,041 69 Paid Treasurer, Elliot Community Hospital, aid to hospital and interest, \$4,041 69 KEENE VISITING OR DISTRICT NURSE ASSOCIATION \$1,500 00 Appropriation. Paid Treasurer, Keene Visiting or District Nurse Association, \$1,500 00

CEMETERY FUNDS REINVESTED

Appropriation,

Wesley H. Wheeler fund,

Paid Trustees of Trust Funds:

Elmer A. Underwood fund,	100	00
Ebenezer S. Stearns fund,	100	00
Ernest L. Stanford fund,	200	00
Witham fund,	100	00
Henry E. Wright fund,	100	00

\$700 00

CEMETERY FUNDS FOR INVESTMENT

Received from Donors,		\$3,500 00
Paid Trustees of Trust Funds:		
Elizabeth Wright fund,	\$500 00	
C. J. Woodward fund,	300 00	
William H. Pierce fund,	100 00	
Kate L. N. Benton fund,	100 00	
Milton Blake fund,	100 00	
Clarissa A. Kendall fund,	100 00	
Ephraim Foster fund,	100 00	
Lucy R. Willard fund,	200 00	
Mabel D. Dickson fund,	100 00	
Edwards-White fund,	150 00	
Emma A. Maynard fund,	200 00	
Edwin E. Bagley fund,	100 00	
Florence M. Hyde fund,	100 00	
Harry N. Aldrich fund,	150 00	
James H. O'Brien fund,	100 00	
Virgil A. Wright fund,	100 00	
Herman W. Farwell fund,	200 00	
George W. Sargent fund,	200 00	
Ella A. Dort fund,	200 00	
Annie M. Goodrich fund,	100 00	
John A. Romans fund,	100 00	
Frederick B. Pierce fund,	200 00	

\mathbf{B}	ΟI	RF	0	W	ED	MO	NEY
--------------	----	----	---	---	----	----	-----

DOMINO WED IN	1111
Appropriation,	\$45,362 50
Paid Cheshire National Bank, borrow	ed money and
interest,	\$45,362 50
Appropriation,	\$70,238 89
Paid Cheshire National Bank, borrow	ed money and
interest,	\$70,238 89
Appropriation,	\$100,000 00
Paid Cheshire National Bank, borrowe	ed money, \$100,000 00
Appropriation,	\$25,097 23
Paid Cheshire National Bank, borrowe	d money, \$25,097 23
CHARLES A. JONES B.	
Appropriation,	\$1,000 00
Paid Trustees of Trust Funds, fund,	\$1,000 00
MINISTER FUR	
Income on Minister Fund,	\$196 28
Paid Edward H. Newcomb,	\$24 54
Austin H. Reed,	24 54
Patrick J. Scott,	24 54
William S. Gooch,	24 54
C. Raymond Chappell,	24 53
Charles W. Frye,	24 53
James W. Shirton,	24 53
Oscar B. Hawes,	24 53 .
•	
	\$196 28
SIMMONS AND EASTBURN, MORS	SE AND HALL FUNDS
Income on Charity funds,	\$212 58
Paid Emily F. Hemphill,	\$15 1 9
Harriet E. Caldwell,	15 19
Emma C. Sprague,	15 19
Mary A. Joslin,	15 19
Lucretia Cummings,	15 19
<u> </u>	

Jerome E. Wright, agent,	15	19
Sarah Moultrop,	15	18
Mary L. Wright,	15	18
Mary Wellington,	15	18
Abbie Barrus,	15	18
Stella J. Gibbs,	15	18
Flora Lettenmayor,	15	18
Etta Temple,	15	18
Ida M. Petts,	15	18

\$212 58

RECAPITULATION

Receipts

Cash in City Treasury, Dec. 1, 1927, \$119,78	30	69
		00
B. A. Powers, collector, taxes, 1922,	21	00
B. A. Powers, collector, taxes, 1923,	00	30
B. A. Powers, collector, taxes, 1924,	23	94
B. A. Powers, collector, taxes, 1925,	71	44
B. A. Powers, collector, taxes, 1926, 3,43	33	45
B. A. Powers, collector, taxes, 1927, 83,82	27	84
B. A. Powers, collector, taxes, 1928, 382,71	12	48
B. A. Powers, automobile permits, 25,22	23	15
B. A. Powers, water assessments, 48,08	38	19
Frank H. Whitcomb, city clerk, collections, 7,71	15	85
Charles S. Wright, messenger, collections, 1,82	25	00
Mary L. Saxton, librarian, collections, 71	15	24
Theodore J. Locke, collections,	5	50
Bessie H. White, superintendent, collec-		
tions, 5,00	33	36
Paul F. Babbidge, superintendent water,		
collections, 5,39	96	79
Don J. Williams, clerk, municipal court,		
collections, 3,1	58	78
William II. Philbrick, chief of police,		
collections, 1,38	39	87
Philip H. Faulkner, police commissioner,		
collections,)5	00
Robert T. Kingsbury, park commissioner,		
collections,	43	00
Robert T. Kingsbury, play grounds, col-		
lections,	11	00
Ralph H. Clark, Plumbers License fees,	7	00
Fred C. Nims, overseer and health officer,		
collections, 3,94		
Eugene B. Riley, chief engineer, collections, 23	30	00

Arthur A. Wallace, superintendent, col-	
lections, 12,505	30
Insuranee tax, 2,153	21
Railroad tax, 15,325	19
Savings Bank tax, 6,893	05
Building and Loan Association tax, 1	90
Cemetery funds for reinvestment, 500	00
Cemetery funds for investment, 200	
Tax, interest and dividends, 23,996	99
Ann Louise Burt fund interest, 30	00
Thayer and Chapin fund interest, 200	
State, Trunk Line Construction, 4,552	97
State 222 Control of the control of	71
Trunk Line Maintenance, 3,050	03
Out of town missing	00
Borrowed money, 240,000	00
Proceeds of Cement highway construction	
notes 1928, 168,019	
1 carters, 11 cares,	00
Fireman's Relief fund, 25	00
Forrest Fires, 25	
Interest, Simmons, Eastburn & Morse funds, 212	
Interest, Minister fund, 196	
Interest, Ingersoll library fund, 40	
Interest, Ingersoll Ladies' Park fund, 40	
interior, interior,	74
Interest, Osborne nortary Zuna,	54
Interest on eemetery funds, 2,899	
Interest on J. Symonds fund, 97	
Interest on Coolidge fund, 842	
Interest, Maria A. Giffin Hospital fund, 41	
Interest, on Wheelock Forestry fund, 309	10

ANNUAL REPORT

EXPENDITURES

EZIENDITORES		
City orders outstanding, Dec. 1, 1927,	\$2,364	36
Ordinary city charges,	27,459	29
City paupers,	8,445	90
County paupers,	3,384	22
Highways,	70,152	57
Fire department,	19,359	56
Police department,	22,974	22
Water works and sewers,	81,009	85
Bounty,	34	00
Incinerator,	1,328	00
Drains,	12,427	02
Cemetery funds reinvested,	700	00
Cemetery funds invested,	3,500	00
Schools,	215,898	95
Street lighting,	18,595	81
Ballot inspectors,	3 35	00
Public library books,	1,514	35
Public library expense,	8,245	93
Cement concrete walk,	7,829	18
Construction cement concrete highways,	162,740	67
State aid project cement construction		
highways,	29,981	04
Patrol system, highway maintenance,	7,843	52
City aid to soldiers,	1,435	56
County aid to soldiers,	303	00
Public Parks,	1,350	79
Cemeteries,	10,228	73
Payment of highway bonds, loan of 1922,	2,500	00
Cheshire County notes, loan of 1925,	2,000	00
Fire Station notes, loan of 1926,	2,500	00
Interest on highway bonds, loan of 1922,	584	38
Interest on Cheshire County notes, loan		
of 1925,	547	50
Interest on fire station notes, loan of 1926	, 946	26
Interest on Cement concrete construction		

notes, loan of 1928,	3,506	25		
Gordon-Bissell Post, annuity,	450	00		
Elliot Community Hospital, aid and in-				
terest,	4,041	69		
Keene District or Visiting Nurse Asso-				
ciation,	1,500	00		
Maintenance of trunk lines and snow				
removal,	11,302	87		
Health department,	2,147			
Borrowed money,	240,698			
Play grounds,	963			
State tax,	46,662			
County tax,	29,940			
Zoning,	23			
Domestic Animals, killed by dogs,	112			
Forestry work,	1,351			
Memorial Day observance,	300			
Fourth of July observance,	507			
Treatment with oil and tar,	17,884			
Garbage collection,	3,000			
City Hall,	32,838			
Minister fund distributed,	196	28		
Simmons, Eastburn & Morse funds dis-				
tributed,	212			
Fireman's Relief fund,		00		
Charles A. Jones band fund,	1,000	00		
			0.0	20
		\$1,127,1		
Cash on hand, Dec. 1, 1928,		50,5	01	82
		A1 155 0	05	40
T '1 1 1 1 1 1 1 1 1 1 1 1 1 1 1 1 1 1 1		\$1,177,6		
Less city orders outstanding, Dec. 1, 1928	,	1,4	87	98
		ф1 17C 1	07	0.1
		\$1,176,1	91	64

CITY INDEBTEDNESS

HIGHWAY CONSTRUCTION BONDS, LOAN OF 1922

	Due	Rate of Interest	Amount Due
1929,	March 31,	$4\frac{1}{4}$ per cent,	\$2,500 00
1930,	4.6	"	2,500 00
1931,	"	"	2,500 00
1932,	"	"	2,500 00
1933,	4.6	44	2,500 00

\$12,500 00

CHESHIRE COUNTY JAIL PROPERTY, NOTES OF 1925 (FULLER PARK)

	Due	Rate of Interest	Amount Due
1929,	August 1	4½ per cent,	\$2,000 00
1930,	6.6	" "	2,000 00
1931,	"	"	2,000 00
1932,	"	"	2,000 00
1933,	"	"	2,000 00

\$10,000 00

FIRE STATION NOTES, LOAN OF 1926

	Due	Rate of Interest	Amount Due
1929,	September 1	$4\frac{1}{4}$ per cent,	\$2,500 00
1930,	4.6	66	2,500 00
1931,	4.6	44	2,500 00
1932,	"	4.6	2,500 00
1933,	"	6.6	2,500 00
1934,	"	6.6	2,500 00
1935,	"	6.4	2,500 00
1936,	66	66	2,500 00

\$20,000 00

CEMENT CONCRETE HIGHWAY CONSTRUCTION NOTES, LOAN OF 1928

Due		Rate of Interest	Amount Due
1929,	May 1	$4\frac{1}{4}$ per cent,	\$11,000 00
1930,	66	"	11,000 00
1931,	66	"	11,000 00
1932,	"	66	11,000 00
1933,	"	66	11,000 00
1934,	"	66	11,000 00
1935,	"	66	11,000 00
1936,	"	66	11,000 00
1937,	"	"	11,000 00
1938,	"	"	11,000 00
1939,	"	"	11,000 00
1940,	"	"	11,000 00
1941,	"	"	11,000 00
1942,	"	"	11,000 00
1943,	" "	"	11,000 00
,			•

\$165,000 00

WATER WORKS INDEBTEDNESS

WATER SUPPLY AND PROTECTION NOTES, LOAN OF 1924

	Due	Rate of Interest	Amount Due
1929,	September 1	$4\frac{1}{4}$ per cent,	\$14,000 00
1930,	"	"	14,000 00
1931,	"	"	14,000 00
1932,	"	4.6	14,000 00
1933,	"	"	14,000 00
1934,		66	14,000 00
1935,	"	"	14,000 00

\$98,000 00

WATER EXTENSION NOTES

Loan of 1927

Due 1929, November 29 1930, "	Rate of Interest, $4\frac{1}{4}$ per cent,	Amount Due \$2,500 00 2,500 00	
		\$5,000 00	
Total Water Works debt,		\$103,000 00	
Total bonded city debt,		207,500 00	
Total,		\$310,500 00	

ASSETS

Uncollected taxes, 1925,	\$81	72
Uncollected taxes, 1926,	2,082	46
Uncollected taxes, 1927,	8,010	68
Uncollected taxes, 1928,	117,149	30
Uncollected water assessments,	2,744	50
Water department bills receivable,	2,528	12
Highway department bills receivable,	5,545	11
Cemetery department bills receivable,	1,150	00
Balance due on Keene Electric Railway		
assessments, 1924,	842	98
Due from Town of Roxbury, tax case,	500	00
Due from State of New Hampshire, road		
project,	3,360	51
Due from State of New Hampshire, trunk		
lines maintenance,	3,309	74
Cash in city treasury, Dec. 1, 1928,	50,501	82

\$197,806 94

ANNUAL REPORT

LIABILITIES

Borrowed money,	\$100,000	00
Due Union School District, assessments	,	
. 1928,	71,000	00
Due State of New Hampshire, balance of		
State tax, 1928,	23,924	40
City orders outstanding, Dec. 1, 1928,	1,487	58
		\$196,411 98
Balance of assets over liabilities,		1,394 96
		\$197,806 94

TRUST FUNDS IN CARE OF TRUSTEES OF TRUST FUNDS

HIBBARD LEGACY, \$1,000.

Income used in taking care of Salma Hale lot in cemetery, balance for schools.

Deposited in Cheshire County Savings

Bank, Book No. 10504,

\$1,000 00

CHAS. S. FAULKNER LEGACY, \$2,500.

Income used in improving and ornamenting Woodland cemetery.

Cheshire County Savings Bank, Book

No. 3540.

\$2,500 00

SIMMONS AND EASTBURN FUND, \$1,980.35.

Given by David Simmons and Susan Eastburn. Interest for the relief and comfort of aged and infirm poor of Keene.

Addition given by Julius N. Morse in 1896.

Cheshire County Savings Bank, Book

No. 3539,

\$1,000 00

Keene Savings Bank, Book No. 2053,

980 35

\$1,980 35

MINISTER FUND, \$4,698.11.

Derived from sale of wood on "minister" lot and right of way, Connecticut River Power Co. Interest divided annually among the clergymen of Keene.

Cheshire County Savings Bank, Book

No. 3538,

\$1,276 38

Keene Savings Bank, Book No. 2008, 3,421 73

See 26th Annual Report, pages 132, 133, and Fifty-third Annual Report, page 98.

\$4.698 11

RUSSELL FUND, \$268.05.

Interest used in taking care of Lucinda Russell lot in cemetery, balance for improving and ornamenting Woodland cemetery,

Deposited in Cheshire County Savings

Bank, Book No. 1452,

\$268 05

FIREMEN'S RELIEF FUND, \$921.51. CALVIN H. ELLIS MEMORIAL ADDITION, \$500.00.

Interest to be used under direction of officers of fire department for relief of firemen injured in discharge of duty.

Keene Savings Bank, Book No. 1951, \$1,660.77

GATES FUND, \$89.35.

Interest to be used in taking care of the "Rufus Gates lot," and balance in improving Woodland cemetery.

Deposited in Cheshire County Savings

Bank, Book No. 1456,

\$89 35

COOLIDGE FUND, \$23,556.63.

Income to be used for maintenance of Keene Public library.

Invested in Hudson County, N. J., park

bonds, 4 per cent, Nos. 2347, 2348,

2707, 2708, due May 1, 1959, \$4,000 00

Keene Savings Bank, book No. 6221, Note of Union School district, 3½ per

te of Union School district, 3½ per

cent, 19,500 00

\$23,556 63

56 63

WHITNEY FUND, \$89.35.

Interest to be used annually in improving Lot No. 266 in Greenlawn cemetery.

Deposited in Cheshire County Savings

Bank, Book No. 1459,

\$89 35

NIMS FUND, \$75.41.

Interest to be used in taking care of the "Dauphin W. Nims lot," and balance in improving Greenlawn cemetery. Keene Savings Bank, Book No. 13041, \$75-41

L. J. COLONY LEGACY, \$754.12.

Interest to be used annually in taking care of the lots of Lewis J. Colony and Joshua D. Colony, in Woodland Cemetery, and balance for the general improvement of said cemetery.

Keene Savings Bank, Book No. 2054, \$754 12

BALL FUND, \$200.00.

MRS. HELEN ANN TAFT ADDITION, \$200

Interest to be used in taking care of the "George W. Ball lot" in Woodland cemetery and the "John Grimes and Mary Grimes Stearns lot," in West Keene cemetery and balance in improving Woodland and West Keene cemeteries.

Deposited in Cheshire County Savings

Bank, Book No. 11370,

\$400 00

JONES FUND, \$150.00.

Interest to be used in taking care of the "Ashley Jones lot," in Woodland cemetery, and the balance for such repairs and improvements as the city councils may direct.

Deposited in Cheshire County Savings

Bank, Book No. 8895,

\$150 00

TOWNS FUND, \$89.35.

Interest to be used, so far as needed, for the care of the "John Towns lot," in Woodland cemetery, and balance for repairs and improvements of said cemetery.

Deposited in Cheshire County Savings

Bank, Book No. 1453,

\$89 35

KEYES FUND, \$89.00

Interest to be used, so much as is needed, for the care of the "Zebadiah Keyes lot," in Washington street cemetery, and the "Harvey A. Bill lot," in Woodland cemetery, and balance for repairs and improvements in said cemeteries.

Keene Savings Bank, Book No. 13042,

\$89 00

INGERSOLL LEGACIES

PUBLIC LIBRARY FUND. \$893.52.

Interest to be used annually in the purchase of books for the public library, said books to be labeled "From the Ingersoll Donation."

Deposited in Cheshire County Savings

Bank, Book No. 1451,

\$893 52

LADIES' PARK FUND, \$893.52.

Interest to be used annually for the care of the Ladies' park, under the direction of Ladies' Park Commissioners.

Deposited in Cheshire County Savings

Bank, Book No. 1455,

\$893 52

(See 26th Annual Report, page 131.)

CEMETERY FUNDS, \$446.76.

Interest to be used annually in the care of the "Ingersoll burial lots," in the old cemetery on Washington street.

Deposited in Cheshire County Savings

Bank, Book No. 1457,

\$446 76

FLETCHER FUND, \$267.00.

Interest to be used, as far as needed, for the care and adorning of the "Fletcher lot," in Greenlawn cemetery and balance for the improvement of said cemetery.

Keene Savings Bank, Book No. 2055,

\$267 00

BOWKER FUND, \$268.05.

Interest to be used in taking care of the "Bowker lot," in Woodland cemetery and the monument erected on the said lot. Deposited in Cheshire County Savings

Bank, Book No. 1454,

\$268 05

PACKARD FUND, \$267.50.

Interest to be used in care of the "Packard lot," in Woodland cemetery, and "Vose lot" in Washington street cemetery and purchase flowers for the same, and the balance, if any, may be paid to the G. A. R. for the decoration of soldiers' graves, or expended as the city may direct.

Deposited in Cheshire County Savings

Bank, Book No. 3542,

\$267 50

FOSTER FUND, \$100.00.

Interest to be used in taking care of the lot in Woodland cemetery in which Jemina F. Foster and her husband are buried.

Keene Savings Bank, Book No. 9648,

\$100 00

WOODBURY FUND, \$300.00.

Deposited in the Keene Savings Bank. Interest to be used in taking care of his cemetery lot in Greenlawn cemetery.

Keene Savings Bank, Book No. 2057, \$300 00

SEARLE FUND, \$100.00.

Interest to be used in taking care of his cemetery lot in Washington street cemetery.

Keene Savings Bank, Book No. 9649,

\$100 00

THURSTON-STOWELL FUND, \$150.00.

Interest to be used in taking care of cemetery lot in Greenlawn cemetery.

Keene Savings Bank, Book No. 2056,

\$150 00

THAYER AND CHAPIN FUND, \$5,000.00.

Interest to be used for the purchase of books for the Keene public library, by the trustees.

One \$5,000 city of New Bedford, Mass., bond,

\$5,000 00

BINGHAM HEIRS FUND, \$100.00.

Interest to be used in taking care of Warren and Charles W. Bingham lot in Woodland cemetery.

Keene Savings Bank, Book No. 9650,

\$100 00

JOHN M. BLAKE FUND, \$100.00.

Income to be used in taking care of lot in Woodland cemetery.

Keene Savings Bank, Book No. 9651,

\$100 00

AUSTIN E. HOWARD FUND, \$100.00.

Income to be used in taking care of the Austin E. Howard lot in Woodland cemetery.

Keene Savings Bank, Book No. 9652,

\$100 00

ALBERT GODFREY FUND, \$100.00.

Income to be used in taking care of the Albert Godfrey lot in Woodland cemetery.

Keene Savings Bank, Book No. 9653,

\$100 00

HOLBROOK FUND, \$400.00.

Income to be used in taking care of the Samuel Robinson lot in Woodland cemetery, and the lot of George W. Holbrook in Greenlawn cemetery.

Keene Savings Bank, Book No. 9654,

\$400 00

POLICE BENEVOLENT FUND, \$1,183.17 CALVIN H. ELLIS MEMORIAL ADDITION, \$500.00

Income to be used for the relief of the police of Keene, injured in discharge of duty.

Keene Savings Bank, Book No. 1872,

\$1,895 47

GRATIA S. REED FUND, \$100.00.

Income to be used for care of lot in cemetery. Keene Savings Bank, Book No. 10189,

\$100 00

RALPH J. HOLT FUND, \$100.00.

Income to be used for care of lot in Woodland cemetery.
Keene Savings Bank, Book No. 10190, \$100 00

EDWARD JOSLIN FUND, \$500.00.

Income to be used for care of lot in Greenlawn Cemetery and surplus, if any, in general care of said cemetery.

Keene Savings Bank, Book No. 10682, \$500 00

REBECCA T. WILDER FUND, \$100.00.

Income to be used in care of family lot in West cemetery. Keene Savings Bank, Book No. 10191, \$100 00

JOHN SYMONDS FUND, \$500.00.

Income to be used for care of lot in Woodland cemetery. Keene Savings Bank, Book No. 10683, \$500 00

L. S. LORD FUND, \$200.00.

Income to be used for the care of lot in Woodland Cemetery.

On September 9, 1911, lot No. 24 in section 2, Woodland cemetery, was conveyed to Mary Cheever and her heirs and assigns, together with the gravestone and all rights and privileges to the said lot belonging, by Susan F. L. Bailey Lord, executrix of and residuary legatee under the will of Luther S. Lord.

Keene Savings Bank, Book No. 10192,

\$200 00

F. S. WHEELER FUND, \$100.00.

Income to be used for the care and repair of the Wheeler lot in Woodland cemetery.

Cheshire County Savings Bank, Book No. 13687. \$100.00

LORA STRATTON FUND, \$100.00.

Income to be used for the care of the Clark Dodge lot in Woodland cemetery.

Cheshire County Savings Bank, Book No. 13688,

\$100 00

HENRY GRIFFITH FUND AND JOSEPH E. GRIFFITH ADDITION, \$200.00.

Income to be used for the care of lot in Woodland cemetery where Henry Griffith is buried.

Cheshire County Savings Bank, Book No. 13689, \$200 00

SEMIRA STEARNS COLE FUND, \$100.00.

Income to be used for the care of lot No. 22, in section 8. Woodland cemetery.

Cheshire County Savings Bank, Book No. 13690, \$100 00

EDWARD COLE ALDRICH FUND, \$100.00.

Income to be used for the care of lot No. 34 in Greenlawn cemetery.

Cheshire County Savings Bank, Book No. 13691,

\$100 00

JENNIE E. BALL FUND, \$250.00.

Income to be used for the care of lot in Woodland cemeterv.

Cheshire County Savings Bank, Book No. 15404,

\$250 00

WALTER J. WHEELER FUND, \$100.00.

Income to be used in keeping in repair lot No. 19, section 2, Woodland cemetery.

Cheshire County Savings Bank, Book No. 15405, \$100 00

GEORGE BURNAP FUND, \$100.00

Income to be used in keeping in repair the Burnap lot in Woodland cemetery.

Cheshire County Savings Bank, Book No. 15406, \$100 00

MARY E. WATKINS FUND, \$100.00.

Income to be used in the care and adornment of the Stillman French lot in Woodland cemetery.

Cheshire County Savings Bank, Book No. 15407, \$100 00

ASAHEL NIMS FUND, \$100.00.

Income to be used in the care of the Nims lot, No. 17, section 4, Woodland cemetery.

Cheshire County Savings Bank, Book No. 15408, \$100 00

C. S. BLODGETT FUND, \$100.00.

Income to be used in the care of lot No. 22, in section No. 1, Woodland cemetery.
Cheshire County Savings Bank, Book No. 15409, \$100 00

ADDISON L. PARKER FUND, \$100.00.

Income to be used in the care of the Addison L. Parker lot in Woodland cemetery.

Cheshire County Savings Bank, Book No. 15410, \$100 00

MORTIMER W. BOND FUND, \$100.00.

Income to be used in care of lot No. 199, Greenlawn cemetery.

Cheshire County Savings Bank, Book No. 15411, \$100 00

ELLEN M. LANG FUND, \$200.00.

Income to be used in care of lot No. 18, section 1, Woodland cemetery.

Cheshire County Savings Bank, Book No. 16452, \$200 00

RACHAEL C. WOODWARD FUND, \$100.00.

Income to be used in the care of her lot in Woodland cemetery.

Cheshire County Savings Bank, Book No. 15412,

\$100 00

HARVEY PHILLIPS FUND, \$100.00.

Interest to be used in care of the Harvey Phillips lot in Woodland cemetery.

Keene Savings Bank, Book No. 11821,

\$100 00

ANN C. NIMS FUND, \$100.00.

Income to be used in care of the Ann C. Nims lot in Woodland cemetery.

Cheshire County Savings Bank, Book No. 17452,

\$100 00

TRYPHENA R. GUSTINE FUND, \$200.00.

Interest to be used in care of Thomas and Matthews lot, No. 22, in section No. 3, Woodland cemetery.

Keene Savings Bank, Book No. 11822,

\$200 00

GORDIS D. HARRIS FUND, \$200.00.

Income to be used in care of the Gordis D. Harris lot in Woodland cemetery.

Keene Savings Bank, Book No. 11823,

\$200 00

TAFT AND TYLER FUND, \$100.00.

Income to be used in care of lot No. 334, in Greenlawn cemetery.

Keene Savings Bank, Book No. 12392,

\$100 00

ADAMS, PERKINS AND HAYWARD FUND, \$300.00.

Income to be used in care of the Charles G. Adams lot, the Richard S. Perkins lot, and the Lemuel Hayward lot, numbered 31, 32 and 33, respectively, in section No. 10, Woodland cemetery.

Cheshire County Savings Bank, Book No. 16453,

\$300 00

BIAL W. WILLARD FUND, \$200.00.

Income to be used in the care of the Henry Willard and the William R. Marsh lots, in Woodland cemetery.
Cheshire County Savings Bank, Book No. 17451, \$200 00

ELISHA W. WILLARD FUND, \$100.00.

Income to be used in care of the grave of his sister, Mary Willard, who was buried in 1827.

Keene Savings Bank, Book No. 12393,

\$100 00

JUSTUS PERRY FUND, \$100.00.

Income to be used in eare of lot No. 45, in section No. 5, Woodland cemetery.

Deposited in Keene Savings Bank, Book No. 3744, \$100 00

ELIZABETH E. KEYES FUND, \$100.00.

Income to be used in care of lot in section 65, Washington street cemetery.

Deposited in Cheshire County Savings Bank, Book No. 4745,

\$100 00

HORATIO KIMBALL FUND, \$200.00.

Interest to be used in care of lot No. 17, section No. 6, in Woodland cemetery.

Deposited in Cheshire County Savings Bank, Book No. 17610,

\$200 00

MARY R. HALL CHARITABLE FUND, \$3,000.

Income to be used for worthy and poor women of Keene. Invested in three 4th Liberty bonds \$3,000 00 No. 434636—A 630251—E 609075.

MARY R. HALL LIBRARY FUND, \$500.

Income to be used in the purchase of books for the Keene Public library.

Deposited in Cheshire County Savings Bank, Book No. 15631,

\$500 00

JOHN A. WRIGHT FUND, \$200.00.

Income to be used in the care of lot No. 282, Greenlawn cemetery, where John A. Wright is buried, and for the care of the lot where John Lawrence is buried in section 76. Washington street cemetery.

Deposited in Keene Savings Bank, Book No. 3867, \$200 00

ELIZABETH HOSKING NIMS FUND, \$100.00.

Income to be used in the care of lot No. 25, in section No. 1, Woodland cemetery.

Deposited in Cheshire County Savings Bank, Book No. 4860.

\$100 00

JANE ALEXANDER FUND, \$100.00.

Income to be used for the care of lot No. 17, in section No. 9, Woodland cemetery.

Deposited in Cheshire County Savings Bank, Book No. 4859.

\$100 00

JULIA A. COBURN FUND, \$300.00.

Income to be used in the care of her lot in Woodland cemetery. (See joint resolution passed Feb. 21, 1907.)

Deposited in Cheshire County Savings Bank, Book

No. 4865.

\$300 00

HARRIET M. PHILLIPS FUND, \$150.00.

Income to be used in the care of the Bullard lot, No. 425, in Greenlawn cemetery.

Deposited in Cheshire County Savings Bank, Book No. 4902,

\$150 00

LYDIA C. NICHOLS FUND, \$100.00.

Income to be used in the care of lot No. 174, in Woodland cemetery.

Deposited in Keene Savings Bank, Book No. 3954,

\$100 00

ANN D. HEALD FUND, \$100.00.

Income to be used in the care of lot No. 76, in Greenlawn cemetery.

Deposited in Keene Savings Bank, Book No. 3953, \$100 00

MARY I. BUFFUM FUND, \$200.00.

Income to be used in the care of her family lot in Woodland cemetery, and any surplus may be used for the general care of said cemetery.

Deposited in Cheshire County Savings Bank, Book No. 4946,

\$200 00

GEORGE F. SANBORN FUND, \$100.00.

Income to be used in the care of lot No. 9, in section No. 7, Woodland cemetery.

Deposited in Keene Savings Bank, Book No. 4019, \$100 00

WILLIAM E. JAQUITH FUND, \$100.00.

Income to be used in the care of lot in Woodland cemetery where Samuel F. Fisher and family and William E. Jaquith and wife are buried, known as lot No. 10, in section No. 3.

Deposited in Cheshire County Savings Bank, Book

No. 5064, \$100 00

GEORGE ALEXANDER WHEELOCK FORESTRY FUND, \$5,000.00.

Income to be used for forestry work in the city parks (including the Minister lot, so-called).

Re-invested \$5,000 Northern Pacific Railway Co.,

five \$1,000.00 6% bonds, due 2047, \$4,800 00 Cheshire County Savings Bank, Book No. 14199, 200 00

CHRISTIAN PRESSLER FUND, \$200.00.

Income to be used in care of lot No. 333, Hillside avenue, Greenlawn cemetery.

Deposited in Cheshire County Savings Bank, Book No. 5088.

\$200 00

STEPHEN K. STONE FUND, \$100.00.

Income to be used in care of the Stephen K. Stone lot in Woodland cemetery.

Deposited in Keene Savings Bank, Book No. 4157, \$100 00

JOSEPH B. ABBOTT FUND, \$100.00.

Income to be used in care of lot No. 258, in Greenlawn cemetery.

Deposited in Keene Savings Bank, Book No. 5447, \$100 00

EMILY S. KINGSBURY FUND, \$100.00.

Income to be used in care of the George Kingsbury lot, numbered 5, in section 6, Woodland cemetery.

Deposited in Cheshire County Savings Bank, Book

No. 5206,

\$100 00

LUCRETIA J. TILTON FUND, \$1,000.00.

Income to be used in the care of lawn and structures on Crescent avenue in Woodland cemetery, numbered 43 in section 5.

Invested in Charleston, W. Va., 4½ per cent funding and improvement bonds, \$1,000 00 Two \$500.00 bonds.

ANNA M. C. MORSE FUND, \$500.00.

Income to be used in the care of the lot and the stones thereon in Woodland cemetery, No. 71, in section 3.

Invested in Charleston, W. Va., 4½ per cent funding and improvement bond.

\$500.00

MADISON FAIRBANKS FUND, \$100.00.

Income to be used in the care of lot numbered 5, in section 3, Woodland cemetery.

Deposited in Keene Savings Bank, Book No. 5465, \$100 00

CHESTER ALLEN FUND, \$100.00.

Income to be used in the care of lot numbered 86, in section 3, Woodland cemetery.

Deposited in Keene Savings Bank, Book No. 5473, \$100 00

WARREN J. LOVEJOY FUND, \$100.00.

Income to be used in the care of lot numbered 435, in Greenlawn cemetery.

Deposited in Keene Savings Bank, Book No. 5474, \$100 00

J. LOUISA WYMAN FUND, \$100.00.

Income to be used in the care of lot No. 15, in section No. 9, Woodland cemetery.

Deposited in Cheshire County Savings Bank, Book No. 5393, \$100 00

OBED G. DORT CEMETERY FUND, \$200.00.

Income to be used in the care of lot No. A, in section No. 10, Woodland cemetery.

Deposited in Keene Savings Bank, Book No. 5509, \$200 00

MARIA WAKEFIELD OSBORNE LIBRARY FUND, \$100.

Income to be used for the purchase of magazines for the ladies' reading room of the Keene Public library.

Deposited in Cheshire County Savings Bank, Book No. 5488, \$100 00

STELLA ELIZA LEACH CEMETERY FUND, \$100.00.

Income to be used in the care of the Ranney lot, No. 1, in eastern division of Woodland cemetery.

Deposited in Keene Savings Bank, Book No. 5605, \$100 00

MRS. EDWIN M. WHITE CEMETERY FUND, \$100.00.

Income to be used in the care of the Chapman lot, No. 43 in section No. 2, Woodland cemetery.

Deposited in Keene Savings Bank, Book No. 5650, \$100 00

MARY HARRIET ADAMS HURD CEMETERY FUND, \$100.

Income to be used in the care of lot No. 518, in eastern division of Woodland cemetery.

Deposited in Kecne Savings Bank, Book No. 5714, \$100 00

WARREN B. FITCH CEMETERY FUND, \$100.00.

Income to be used in the care of lot No. 326, in Greenlawn cemetery.

Deposited in Cheshire County Savings Bank, Book No. 5666, \$100 00

MARY E. STARKEY CEMETERY FUND, \$100.00.

Income to be used in the eare of her lot in Washington street cemetery, and in care of the burial lot of her father, Oren Shelley, in Woodland cemetery.

Deposited in Keene Savings Bank, Book No. 5781, \$100 00

CORA WALSH CEMETERY FUND, \$100.00.

Income to be used in the care of lot No. 92, in section No. 12, in Woodland eemetery.

Deposited in Keene Savings Bank, Book No. 5783, \$100 00

DON H. WOODWARD CEMETERY FUND, \$100.00.

Income to be used in the care of lot No.534, in the eastern division of Woodland cemetery.

Deposited in Cheshire County Savings Bank, Book No. 5694,

\$100 00

CHARLES L. RUSSELL CEMETERY FUND, \$300.00.

Income to be used in the care of lot No. 265, in Greenlawn cemetery.

Deposited in Keene Savings Bank, Book No. 5790, \$300 00

PHINEAS HANDERSON CEMETERY FUND, \$250.00.

Income to be used in the care of lot No. 18, in section No. 7, in Woodland cemetery.

Deposited in Cheshire County Savings Bank, Book No. 5700, \$250 00

WEALTHY A. PARKER CEMETERY FUND, \$100.00.

Income to be used in the care of the lot in Woodland cemetery where her father, William Parker is buried.

Deposited in Keene Savings Bank, Book No. 5813, \$100.00

ELLIOT CEMETERY FUND, \$200.00.

Income to be used in the care of the Elliot burial enclosure in Woodland cemetery, called the Campo Santo.

Deposited in Cheshire County Savings Bank, Book No. 5760,

\$200 00

FRENCH, WILLARD AND JONES CEMETERY FUND, \$200.

Income to be used in the care of lot No. 50, section No. 3, in Woodland cemetery.

Deposited in Keene Savings Bank, Book No. 5922, \$200 00

WILLIAM WILLARD CEMETERY FUND, \$100.00.

Income to be used in the care of lot No. 111, section No. 4, in Woodland cemetery.

Deposited in Keene Savings Bank, Book No. 5923, \$100 00

ESTHER D. PERRY CEMETERY FUND, \$100.00.

Income to be used in the care of lot No. 35, section 8, in Woodland cemetery.

Deposited in Cheshire County Savings Bank, Book No. 5843, \$100 00

OSMORE A. BINGHAM CEMETERY FUND, \$100.00.

Income to be used in the care of lot No. 99, section 12, in Woodland cemetery.

Deposited in Keene Savings Bank, Book No. 6005, \$100 00

THATCHER AND HUNT CEMETERY FUND, \$150.00.

Income to be used in the care of lot No. 148, in Greenlawn Cemetery.

Deposited in Keene Savings Bank, Book No. 6006, \$150 00

HATTIE M. HODSKINS CEMETERY FUND, \$100.00.

Income to be used in the care of lot No. 33, section 5, in Woodland cemetery.

Deposited in Keene Savings Bank, Book No. 5967, \$100 00

RHOBE M. TOTTINGHAM CEMETERY FUND, \$100.00.

Income to be used in the care of lot No. 42, in Greenlawn cemetery.

Deposited in Cheshire County Savings Bank, Book No. 6081, \$100 00

EMMA A. JOHNSON CEMETERY FUND, \$100.00.

Income to be used in the care of lot No. 256, in Greenlawn cemetery.

Deposited in Cheshire County Savings Bank, Book No. 6097, \$100 00

WILLIAM H. H. BEAL CEMETERY FUND, \$100.00.

Income to be used in care of lot No. 7, in section 4, Woodland cemetery.

Deposited in Keene Savings Bank, Book No. 6197, \$100 00

WEALTHEA T. WILLIAMS CEMETERY FUND, \$100.00.

Income to be used in care of lot No. 42 and lot 43, in section 4, Woodland cemetery.

Deposited in Cheshire County Savings Bank, Book No. 6254, \$100 00

MRS. JOSEPH F. PERRY CEMETERY FUND, \$100.00.

Income to be used in care of lot No. 38, in section 2, Woodland cemetery.

Deposited in Keene Savings Bank, Book No. 6266, \$100 00

EUGENE F. WOOD CEMETERY FUND, \$100.00.

Income to be used in care of lot No. 27, in section 8, Woodland cemetery.

Deposited in Cheshire County Savings Bank, Book No. 6350,

\$100 00

NORRIS G. GURNSEY CEMETERY FUND, \$200.00.

Income to be used in care of lot No. 44 and lot 45, section 11, in Woodland cemetery.

Deposited in Keene Savings Bank, Book No. 6306, \$2

\$200 00

ROYAL H. PORTER CEMETERY FUND, \$100.00.

Income to be used in care of lot No. 17, in section No. 2, in Woodland cemetery.

Deposited in Cheshire County Savings Bank, Book No. 6481,

\$100 00

AURELIA A. WILLARD CEMETERY FUND, \$100.00.

Income to be used in care of lot No. 32, in section No. 2, in Woodland cemetery.

Deposited in Cheshire County Savings Bank, Book No. 6480,

\$100 00

GEORGE H. MEAD CEMETERY FUND, \$100.00.

Income to be used in care of lot No. 28, in section No. 12, Woodland cemetery.

Deposited in Keene Savings Bank, Book No. 6396, \$100 00

KATHARINE FISKE LEVERETT CEMETERY FUND, \$100.

Income to be used in care of lot No. 29, in section No. 10, Woodland cemetery.

Deposited in Keene Savings Bank, Book No. 6419, \$100 00

MARY M. COOK CEMETERY FUND, \$100.00.

Income to be used in care of lot No. 37, in section No. 8, Woodland cemetery.

Deposited in Cheshire County Savings Bank, Book No. 6526,

\$100 00

ELMEDA L. PUTNAM CEMETERY FUND, \$100.00.

Income to be used in the care of lot No. 18, in Greenlawn cemetery.

Deposited in Cheshire County Savings Bank, Book No. 6591,

\$100 00

FANNY M. CLARK CEMETERY FUND, \$100.00.

Income to be used in care of her lot in Greenlawn cemetery.

Deposited in Keene Savings Bank, Book No. 6508, \$100 00

JEANETTE D. ROBERTS CEMETERY FUND, \$100.00.

Income to be used in the care of the Hirsch lot, numbered 40, in section No. 2, Woodland cemetery.

Deposited in Cheshire County Savings Bank, Book No. 6676,

\$100 00

HORACE L. GOODNOW CEMETERY FUND, \$150.00.

Income to be used in the care of lot No. 96 in section No. 12, Woodland cemetery.

Deposited in Keene Savings Bank, Book No. 6579, \$150 00

MIRANDA M. WELLS CEMETERY FUND, \$100.00.

Income to be used in the care of lot No. 506 in Greenlawn cemetery.

Deposited in Cheshire County Savings Bank, Book No. 6806,

\$100 00

ANNE M. BROWN CEMETERY FUND, \$100.00.

Income to be used in the care of lot No. 8, in section No. 5, Woodland cemetery.

Deposited in Keene Savings Bank, Book No. 6619, \$100 00

ANN LOUISA BURT CEMETERY FUND, \$1,500.00.

Income to be used in the care of lot No. 2, in section No. 11, and all its appointments, in Woodland cemetery.

Invested in two per cent United States Consols of 1930, \$1,500 00

LUCY ANNETTE THATCHER CEMETERY FUND, \$100.00.

Income to be used in the care of lot No. 73, in section No. 12, in Woodland cemetery.

Deposited in Cheshire County Savings Bank, Book No. 6875, \$100 00

ANSIL A. MORSE CEMETERY FUND, \$100.00.

Income to be used in the care of lot No. 5, Eastern avenue, in Woodland cemetery.

Deposited in Keene Savings Bank, Book No. 6655, \$100 00

JUSTUS FISHER CEMETERY FUND, \$100.00.

Income to be used in the care of lot No. 84, section No. 12, in Woodland cemetery.

Deposited in Keene Savings Bank, Book No. 6752, \$100 00

ARETUS F. GARDNER CEMETERY FUND, \$100.00.

Income to be used in the care of his lot in Greenlawn cemetery.

Deposited in Cheshire County Savings Bank, Book No. 6979, \$100 00

WILLARD I. BISHOP CEMETERY FUND, \$100.00.

Income to be used in the care of lot No. 456, in Woodland cemetery.

Deposited in Keene Savings Bank, Book No. 6798, \$100 00

HARRIET S. GIFFIN CEMETERY FUND, \$100.00.

Income to be used in the care of lot No. 59, in Greenlawn cemetery.

Deposited in Keene Savings Bank, Book No. 6945, \$100 00

BENJAMIN F. SAWYER CEMETERY FUND, \$100.00.

Income to be used in the care of lot No. 330, in Greenlawn cemetery.

Deposited in Keene Savings Bank, Book No. 6953, \$100 00

ABBIE TOWNE CEMETERY FUND, \$100.00.

Income to be used in care of lot No. 16, section No. 4, in Woodland cemetery.

Deposited in Keene Savings Bank, Book No. 7072, \$100 00

RUFUS S. GRAVES CEMETERY FUND, \$200.00.

Income to be used in the care of the Joshua Graves lot in Woodland cemetery; and the Rufus S. Graves lot in Greenlawn cemetery.

Deposited in Cheshire County Savings Bank, Book No. 7341, \$200 00

EDWIN S. FOSTER CEMETERY FUND, \$100.00.

Income to be used in the care of lot No. 523 in East Woodland cemetery.

Deposited in Cheshire County Savings Bank, Book No. 7399, \$100 00

N. MARIETTA CHAPMAN CEMETERY FUND, \$100.00.

Income to be used in the care of the Henry Chapman lot in Woodland cemetery.

Deposited in Keene Savings Bank, Book No. 7170, \$100 00

JOSEPH WRIGHT CEMETERY FUND, \$100.00.

Income to be used in the care of lot No. 81, in Greenlawn cemetery.

Deposited in Cheshire County Savings Bank, Book No. 7555, \$100 00

GEORGE W. PORTER CEMETERY FUND, \$200.00.

Income to be used in the care of the two lots of the late George W. Porter, in Woodland cemetery.

Deposited in Keene Savings Bank, Book No. 7290, \$200 00

CHARLES A. AND WARREN P. CHAPIN CEMETERY FUND, \$100.00.

Income to be used in the care of lot No. 12, in Greenlawn cemetery.

Deposited in Cheshire County Savings Bank, Book No. 7601, \$100 00

MARIA A. GIFFIN FUNDS.

ELLIOT CITY HOSPITAL FUND, \$1,000.00.

Interest to be used for the benefit of the Elliot City Hospital.

Deposited in Keene Savings Bank, Book No. 7409, \$11 94 Deposited in Cheshire County Savings Bank, Book

No. 20603, 1,000 00

\$1,011 94

CEMETERY FUND, \$500.00.

Interest to be used for the care of the lot in Woodland cemetery, where Allen Giffin is buried, and balance for the general care and improvement of said cemetery.

Deposited in Cheshire County Savings Bank, Book No. 7766,

\$500 00

JENNIE E. BURKE CEMETERY FUND, \$100.00.

Income to be used in the care of lot No. 356, Greenlawn cemetery.

Deposited in Keene Savings Bank, Book No. 7472, \$100 00

JOHN D. PROCTOR CEMETERY FUND, \$100.

Income to be used in the care of the lot in Woodland cemetery, where Theresa L. Proctor and Annie Holmes are buried. Deposited in Keene Savings Bank, Book No. 7475, \$100 00

JULIA A. CROSIER CEMETERY FUND, \$100.00.

Income to be used in the care of lot No. 399, in Greenlawn emetery.

Deposited in Keene Savings Bank, Book No. 7484, \$100 00

MUNRO AND FRASER CEMETERY FUND, \$100.

Income to be used in the care of lot No. 467, in Woodland cemetery.

Deposited in Keene Savings Bank, Book No. 7490, \$100 00

MARIA A. HOWES CEMETERY FUND, \$100.

Income to be used in the care of the Benjamin T. Howes lot, in Woodland cemetery.

Deposited in Keene Savings Bank, Book No. 7523, \$100 00

GEROULD CEMETERY FUND, \$200.

Income to be used in the care of lot No. 9, in section No. 11, in Woodland cemetery.

Deposited in Keene Savings Bank, Book No. 7522, \$200 00

WILLARD M. BROWN CEMETERY FUND, \$100.

Income to be used in the care of lot No. 150 in Greenlawn cemetery.

Deposited in Cheshire County Savings Bank, Book No. 8090, \$100 00

GEORGE L. BURDETT CEMETERY FUND, \$200.

Income to be used in care of lot No. 47, in Greenlawn cemetery.

Deposited in Keene Savings Bank, Book No. 7684, \$200 00

NANCY A. FADISH CEMETERY FUND, \$100.

Income to be used in care of lot No. 60, section No. 3, Woodland cemetery.

Deposited in Keene Savings Bank, Book No. 7717, \$100 00

BOYD CEMETERY FUND, \$100.

Income to be used in care of lot No. 47, in Greenlawn cemetery.

Deposited in Keene Savings Bank, Book No. 7795, \$100 00

ELIZABETH RANDALL McCOLLESTER CEMETERY FUND, \$100.

Income to be used in care of lot No. 91 in Greenlawn cemetery.

Deposited in Keene Savings Bank, Book No. 7816, \$100 00

MARY E. CHAMBERLAIN CEMETERY FUND, \$100 00

Income to be used in care of lot No. 15, Sect. No. 2, Woodland cemetery.

Deposited in Cheshire County Savings Bank, Book No. 8833, \$100 00

CAMILE GONYOU CEMETERY FUND, \$400.

Income to be used in care of lot No. 61 in Greenlawn cemetery.

Deposited in Keene Savings Bank, Book No. 7881, \$400 00

GARDNER C. HILL CEMETERY FUND, \$300.

Income to be used in care of lot No. 60, Greenlawn cemetery.

Deposited in Keene Savings Bank, Book No. 7890, \$300 00

THE GLAZIER CEMETERY FUND, \$100.

Income to be used in care of lot No. 309 in Greenlawn cemetery.

Deposited in Keene Savings Bank, Book No. 7902, \$100 00

HOSEA FOSTER CEMETERY FUND, \$100.

Income to be used in care of lot No. 25, Sect. No. 4, Woodland cemetery.

Deposited in Keene Savings Bank, Book No. 7924, \$100 00

J. W. BARSTOW CEMETERY FUND, \$150.

Income to be used in the care of the J. W. Barstow lot, numbered section 10, Washington Street cemetery.

Deposited in Keene Savings Bank, Book No. 7923, \$150 00

MARTHA A. NEWCOMB CEMETERY FUND, \$100.

Income to be used in care of the Reuben H. Newcomb lot E. Woodland cemetery.

Deposited in Keene Savings Bank, Book No. 7952, \$100 00

ZEBINA & REBECCA NEWELL CEMETERY FUND, \$100.

Income to be used in care of lot No. 48, Sect. No. 5, Woodland cemetery.

Deposited in Keene Savings Bank, Book No. 8150, \$100 00

JOHN BIXBY CEMETERY FUND, \$100.

Income to be used in care of Lot No. 1, Sect. No. 2, Woodland cemetery.

Deposited in Keene Savings Bank, Book No. 8151, \$100 00

HERBERT B. VIALL CEMETERY FUND, \$200.

Income to be used in care of Lot No. 263, Greenlawn cemetery.

Deposited in Cheshire County Savings Bank, Book No. 9755,

\$200 00

EKLUND CEMETERY FUND, \$100.

Income to be used in care of Lot No. 207, Greenlawn cemetery.

Deposited in Cheshire County Savings Bank, Book No. 9756, \$1

\$100 00

ELIZABETH HARVEY BLAKE CEMETERY FUND, \$190.

Income to be used in care of lot where her father, John T. Harvey, and her mother, Sarah P. Gurler Harvey, are buried. Deposited in Keene Savings Bank, Book No. 8153, \$190.00

CHARLES G. WILDER CEMETERY FUND, \$100.

Income to be used in care of Lot No. 138, Greenlawn cemetery.

Deposited in Keene Savings Bank, Book No. 8149, \$100 00

FRANCES A. SHELDON CEMETERY FUND, \$100.

Income to be used in care of lot No. 622, Woodland cemetery.

Deposited in Cheshire County Savings Bank, Book No. 9757,

\$100 00

GERTRUDE E. COWLES CEMETERY FUND, \$100.

Income to be used in care of the Charles S. Fisher lot, No. 58, Section 12, Woodland cemetery.

Deposited in Keene Savings Bank, Book No. 8152, \$100 00

JOHN E. KENNEY CEMETERY FUND, \$135.

Income to be used in care of the Balch lot, Sect. 69, Washington St. cemetery.

Deposited in Cheshire County Savings Bank, Book No. 9759,

\$135 00

JOHN R. WRIGHT CEMETERY FUND, \$100.

Income to be used in care of Lot No. 450, Woodland cemetery.

Deposited in Cheshire County Savings Bank, Book No. 9758,

\$100 00

\$100 00

ROY CEMETERY FUND, \$100.

Income to be used in the care of Lot No. 136 in Greenlawn cemetery.

Deposited in Cheshire County Savings Bank, Book No. 10056,

WILBUR F. CHANDLER CEMETERY FUND, \$100.

Income to be used in the care of Lot No. 25, in Woodland cemetery.

Deposited in Cheshire County Savings Bank, Book No. 10055,

\$100 00

BENJAMIN F. WHEELER CEMETERY FUND, \$100.

Income to be used in the care of the Benjamin F. Wheeler lot in Ash Swamp cemetery.

Deposited in Keene Savings Bank, Book No. 8259, \$100 00

ALMA W. FISHER CEMETERY FUND, \$400.

Income to be used in the care of Lot No. 65 in Greenlawn cemetery.

Deposited in Keene Savings Bank, Book No. 8258,

\$200 00

Deposited in Cheshire County Savings Bank,

Book No. 12314,

200 00

\$400 00

FREDERICK A. BOWEN CEMETERY FUND, \$100.

Income to be used in the care of Lot No. 336 in Woodland cemetery. $\,$

Deposited in Cheshire County Savings Bank, Book No. 10057,

\$100 00

ELISHA AYER CEMETERY FUND, \$100.

Income to be used in the care of Lot No. 12 in Sect. 2, in Woodland cemetery.

Deposited in Cheshire County Savings Bank, Book No. 10075,

IRVIN C. WHITE CEMETERY FUND, \$200.

Income to be used in the care of Lot No. 314 in Greenlawn cemetery.

Deposited in Keene Savings Bank, Book No. 8430, \$200 00

EVERETTA C. TAFT CEMETERY FUND, \$100.

Income to be used in the care of the Hosea Foster lot in Central Avenue, Woodland cemetery.

Deposited in Keene Savings Bank, Book No. 8431, \$100 00

PETER CONNOR CEMETERY FUND, \$200.

Income to be used in the care of Lot No. 615 in Woodland cemetery.

Deposited in Keene Savings Bank, Book No. 8428, \$200 00

LAURETTA M. BOIES CEMETERY FUND, \$200.

Income to be used in the care of Lot No. 18, Section 10, in Woodland cemetery.

Deposited in Keene Savings Bank, Book No. 8429, \$200 00

SARAH HALE THAYER JOSLIN CEMETERY FUND, \$100.

Income to be used in the care of the Thayer lot in West cemetery.

Deposited in Keene Savings Bank, Book No. 8476, \$100 00

FRANKLIN H. FAY CEMETERY FUND, \$100.

Income to be used in the care of Lot No. 156 in Greenlawn cemetery.

Deposited in Cheshire County Savings Bank, Book No. 10627,

MARY E. AUSTIN CEMETERY FUND, \$200.

Income to be used in the care of the Samuel Woodward lot in Woodland cemetery, No. 10 in Sect. 5.

Invested in Liberty bonds, 1917,

\$200 00

BEVERSTOCK CEMETERY FUND, \$200.

Income to be used in the care of Lot No. 119, N. E. Div., Woodland cemetery.

Invested in Liberty bonds, 1917,

\$100 00

Deposited in Cheshire County Savings Bank,

Book No. 11636,

100 00

\$200 00

AARON HALL DONATION CEMETERY FUND, \$100.

Income to be used in the care of the Aaron Hall lot, No. 4 in Sect. 5.

Invested in Liberty bonds, 1917,

\$100 00

FRANKLIN WADSWORTH CEMETERY FUND, \$100.

Income to be used in the care of Lot No. 41, Sect. 1, Woodland cemetery.

Invested in Liberty bonds, 1917,

\$100 00

RALPH E. WHITNEY CEMETERY FUND, \$100.

Income to be used in the care of the George E. Whitney lot, No. 50 in Greenlawn cemetery.

Invested in Liberty bonds, 1917,

\$100 00

EMMA E. P. HOLLAND CEMETERY FUND, \$200.

Income to be used in the care of grave lots marked Nos. 1, 2, 3, 4, 5, 6, 7, and 8, in the Washington cemetery Sect. 1; and tomb No. 3, in Sect. No. 2.

Deposited in Keene Savings Bank, Book No. 8675, \$200 00

WILLIAM H. PRECKLE CEMETERY FUND, \$100.

Income to be used in the care of Lot No. 14, Sect. 1, Woodland cemetery.

Deposited in Keene Savings Bank, Book No. 8674, \$100 00

BENJAMIN F. ALLEN CEMETERY FUND, \$300.

Income to be used in the care of his family lot in Green-lawn cemetery.

Deposited in Cheshire County Savings Bank, Book No. 10883.

\$300 00

JOSIAH L. SEWARD CEMETERY FUND, \$100.

Income to be used in the care of the David Seward lot in Woodland cemetery.

Deposited in Cheshire County Savings Bank, Book No. 10884,

\$100 00

LINN E. DRUMMER CEMETERY FUND, \$100.

Income to be used in the care of Lot No. 25, Sect. 5, Woodland cemetery.

Deposited in Keene Savings Bank, Book No. 8710, \$100 00

LURETTA A. BEDAW CEMETERY FUND, \$100.

Income to be used in the care of Lot No. 29, easterly part of Woodland cemetery.

Deposited in Keene Savings Bank, Book No. 8709, \$100 00

HOLLIS TAFT CEMETERY FUND, \$100.

Income to be used in the care of Lot No. 9, Sect. 2, Woodland cemetery.

Deposited in Keene Savings Bank, Book No. 8872, \$100 00

ASA COLE CEMETERY FUND, \$200.

Income to be used in the care of Lot No. 17, Sect. 12; and Lot No. 641, Woodland cemetery.

Deposited in Keene Savings Bank, Book No. 8873, \$200 00

ALBERT KINGSBURY CEMETERY FUND, \$100.

Income to be used in the care of the Albert Kingsbury lot in Greenlawn cemetery.

Deposited in Keene Savings Bank, Book No. 8993, \$100 00

GEORGE H. TILDEN CEMETERY FUND, \$100.

Income to be used in the care of the George H. Tilden lot in Greenlawn cemetery.

Deposited in Cheshire County Savings Bank, Book No. 11371,

\$100 00

JUDE S. SARGENT CEMETERY FUND, \$100.

Income to be used in the care of Lot No. 200 in Woodland cemetery.

Deposited in Cheshire County Savings Bank, Book No. 11498,

\$100 00

JOHN AND FLORA PORTER RUFFLE CEMETERY FUND, \$100.

Income to be used in the care of Lot No. 426 in Woodland cemetery.

Deposited in Keene Savings Bank, Book No. 9099, \$100 00

CHARLES W. HEATON CEMETERY FUND, \$200.

Income to be used in the care of Lot No. 3, Section No. 7 in Woodland cemetery.

Deposited in Keene Savings Bank, Book No. 9100, \$200 00

CHARLES H. NYE CEMETERY FUND, \$100.

Income to be used in the eare of Lot No. 37 in Section No. 5 in Woodland cemetery.

Deposited in Cheshire County Savings Bank, Book No. 11618,

\$100 00

JAMES HAROLD BISSELL CEMETERY FUND, \$100.

Income to be used in the eare of Lot No. 600 in Woodland eemetery.

Deposited in Keene Savings Bank, Book No. 9122, \$100 00

KENDALL C. SCOTT CEMETERY FUND, \$100.

Income to be used in the care of Lot No. 1, Section No. 11 in Woodland cemetery.

Deposited in Keene Savings Bank, Book No. 9121, \$100 00

CHARLES H. STONE CEMETERY FUND, \$200.

Income to be used in the care of Lot No. 12 in Section 11 in Woodland cemetery.

Deposited in Cheshire County Savings Bank, Book No. 11617.

\$200 00

MARY J. WILLSON CEMETERY FUND, \$100.

Income to be used in the care of Lot No. 30, Sect. 10, in Woodland cemetery.

Deposited in Cheshire County Savings Bank, Book No. 11627,

\$100 00

J. WHITNEY BUCKMINSTER CEMETERY FUND, \$200.

Income to be used in the care of Lot No. 255 in Greenlawn cemetery.

Deposited in Keene Savings Bank, Book No. 9186, \$200 00

GRAVES AND JACKSON CEMETERY FUND, \$100.

Income to be used in the care of Lots numbered 146 and 155, now included in one lot in Woodland cemetery.

Deposited in Keene Savings Bank, Book No. 9184, \$100 00

CHARLES P. PITCHER CEMETERY FUND, \$100.

Income to be used in the care of Lot No. 338 in Greenlawn cemetery.

Deposited in Keene Savings Bank, Book No. 9185, \$100 00

ISABELLA B. MERRILL CEMETERY FUND, \$100.

Income to be used in the care of Lot No. 315 in Green-lawn cemetery.

Deposited in Cheshire County Savings Bank, Book No. 16257,

\$100 00

ALBERT W. SPAULDING CEMETERY FUND, \$100.

Income to be used in the care of Lot A, Sect. 5 in Woodland cemetery.

Deposited in Cheshire County Savings Bank, Book No. 16258,

\$100 00

ANNA J. WHITNEY MARSH CEMETERY FUND, \$200.

Income to be used in the care of Lot No. 525 Woodland cemetery.

Deposited in Cheshire County Savings Bank, Book No. 16259,

\$200 00

GRACE I. DARLING CEMETERY FUND, \$100.

Income to be used in the care of the LaForest C. Darling lot numbered 126 in Greenlawn cemetery.

Deposited in Cheshire County Savings Bank, Book No. 16260,

DANIEL W. BROOKS CEMETERY FUND, \$100.

Income to be used in the eare of Lot No. C in Sect. No. 5, Woodland cemetery.

Deposited in Cheshire County Savings Bank,

Book No. 12146,

\$100 00

GEROULD E. FAY CEMETERY FUND, \$100.

Income to be used in the care of Lot No. 659 Woodland cemetery.

Deposited in Cheshire County Savings Bank,

Book No. 12145,

\$100 00

FREDERIC S. CROSSFIELD CEMETERY FUND, \$100.

Income to be used in the care of Lot No. 29-30 in Sect. 11, Woodland eemetery.

Deposited in Keene Savings Bank, Book No. 9494,

\$100 00

SARAH GORDON CEMETERY FUND, \$200.

Income to be used as follows: One-half in the care of the George A. Gordon lot in Greenlawn cemetery; and onehalf in the care of the Samuel Gordon burial lot in Woodland cemetery.

Deposited in Keene Savings Bank, Book No. 9400,

\$200 00

GRACE W. PATCH CEMETERY FUND, \$200.

Income to be used in the care of the William Rahn Lot No. 84 in Sect. No. 3, Woodland cemetery.

Deposited in Keene Savings Bank, Book No. 9495,

\$200 00

JOSEPH S. DACOTA CEMETERY FUND, \$50.

Income to be used in the care of the lot where Joseph S. Dacota is buried in Woodland cemetery.

Deposited in Cheshire County Savings Bank,

Book No. 15632,

\$50 00

ROBERTSON-BEVERSTOCK CEMETERY FUND, \$100

Income to be used in the care of the Robertson-Beverstock Lot No. 380 in Greenlawn cemetery.

Deposited in Cheshire County Savings Bank, Book No. 16261,

\$100 00

FLORA M. PITCHER CEMETERY FUND, \$200.

Income to be used in the care of Lot No. 87 in Greenlawn cemetery.

Deposited in Keene Savings Bank, Book No. 11689, \$200 00

MARTIN-RIX CEMETERY FUND, \$100.

Income to be used in the care of Lot No. 667 in Woodland cemetery.

Deposited in Keene Savings Bank, Book No. 11690, \$100 00

GEORGE W. BARNES CEMETERY FUND, \$100.

Income to be used in the care of Lot No. 5, in Sect. No. 2, Woodland cemetery.

Deposited in Keene Savings Bank, Book No. 11691, \$100 00

MADELLA BYAM FOWLER CEMETERY FUND, \$100.

Income to be used in the care of Lot No. 184 in Woodland cemetery.

Deposited in Keene Savings Bank, Book No. 11692, \$100 00

FRANKLIN D. KNAPP CEMETERY FUND, \$100.

Income to be used in the care of the Knapp-Titus lot in Greenlawn cemetery.

Deposited in Keene Savings Bank, Book No. 11693, \$100 00

MANLEY McCLURE CEMETERY FUND, \$100.

Income to be used in the care of Lot No. 6 in Sect. No. 1, Woodland cemetery.

Deposited in Cheshire County Savings Bank, Book No. 12313,

\$100 00

CALVIN H. ELLIS CEMETERY FUND, \$200.

Income to be used in the care of his lot in Woodland cemetery.

Deposited in Cheshire County Savings Bank,

Book No. 12372,

\$200 00

ESTELLA R. BELLIVEAU CEMETERY FUND, \$100.

Income to be used in the care of the Gates family Lot No. 78 in Greenlawn cemetery.

Deposited in Keene Savings Bank, Book No. 9575,

\$100 00

SILAS M. DINSMOOR CEMETERY FUND, \$100.

Income to be used in the care of Lot No. 381 in Greenlawn cemetery.

Deposited in Cheshire County Savings Bank, Book No. 12577.

\$100 00

GERTRUDE E. R. GATES CEMETERY FUND, \$100.

Income to be used in the care of Lot No. 35 in Section No. 2, Woodland cemetery.

Deposited in Cheshire County Savings Bank, Book No. 12578,

\$100 00

MARY ELIZABETH ELLIS CEMETERY FUND, \$100.

Income to be used in the care of Lot No. 347 in Greenlawn cemetery.

Deposited in Cheshire County Savings Bank, Book No. 12755,

SARAH J. DRUMMER CEMETERY FUND, \$100.

Income to be used in the care of Lot No. 73 in Section No. 3, Woodland cemetery.

Deposited in Cheshire County Savings Bank, Book No. 12756.

\$100 00

MARY J. FLINT CEMETERY FUND, \$200.

Income to be used in the care of Lot No. 61 in Section No. 4, Woodland cemetery.

Deposited in Cheshire County Savings Bank,

Book No. 13001,

\$200 00

ROSETTA P. HUDSON CEMETERY FUND, \$100.

Income to be used in the care of Lot No. 48 in Section No. 1, Woodland cemetery.

Deposited in Keene Savings Bank, Book No. 9825,

\$100 00

FRANCIS H. DEVINE, JR., CEMETERY FUND, \$100.

Income to be used in the care of Lot No. 646 in Woodland cemetery.

Invested in bond of the United States, No. 3147136,

\$100 00

LUCRETIA O. FISHER CEMETERY FUND, \$200.

Income to be used in the care of Lot No. 132, Greenlawn cemetery.

Deposited in Cheshire County Savings Bank,

Book No. 13040,

\$200 00

GEORGE H. NIMS CEMETERY FUND, \$200.

Income to be used in the care of Lot No. 36 in Greenlawn cemetery.

Deposited in Cheshire County Savings Bank, Book No. 13086,

\$200 00

WELLMAN-IRISH CEMETERY FUND, \$100.

Income to be used in the care of Lot No. 51 in Greenlawn cemetery, where Eli Dort is buried.

Deposited in Cheshire County Savings Bank, Book No. 13156,

\$100 00

HARRIET I. BUCKMINSTER CEMETERY FUND, \$100.

Income to be used in the care of Lot 14-15, Sect. 11, in Woodland cemetery.

Deposited in Cheshire County Savings Bank, Book No. 13189,

\$100 00

BUNTING CEMETERY FUND, \$100.

Income to be used in the care of Lot No. 54, Section No. 5, in Woodland cemetery.

Deposited in Keene Savings Bank, Book No. 9942, \$100 00

MARY E. SCOTT CEMETERY FUND, \$100.

Income to be used in the care of Lot No. 53, Section No. 4, Woodland cemetery.

Deposited in Cheshire County Savings Bank, Book No. 13260,

\$100 00

FRANK K. JEWETT CEMETERY FUND, \$100.

Income to be used in the care of Lot No. 643, in Woodland cemetery.

Deposited in Keene Savings Bank, Book No. 9968, \$100 00

ELBRIDGE KINGSBURY CEMETERY FUND, \$100.

Income to be used in the care of Lot No. 657 in Woodland cemetery.

Deposited in Keene Savings Bank, Book No. 9973, \$100 00

WITHAM CEMETERY FUND, \$100.

Income to be used in the care of Lot No. $436\frac{1}{2}$ in Woodland cemetery.

Deposited in Cheshire County Savings Bank, Book No. 21598,

\$100 00

ALBERT A. WOODWARD CEMETERY FUND, \$100.

Income to be used in the care of Lot No. 2, Section No. 4, Woodland cemetery.

Invested in bond of the United States,

No. 558444,

\$100 00

AUGUSTA BIDWELL CEMETERY FUND, \$100.

Income to be used in the care of Lot No. 66, Section No. 3, Woodland cemetery.

Deposited in Cheshire County Savings Bank,

Book No. 13434,

\$100 00

GEORGE L. WHITNEY CEMETERY FUND, \$100.

Income to be used in the care of Lot No. 658 in Woodland cemetery.

Deposited in Cheshire County Savings Bank,

Book No. 13435,

\$100 00

FREDERIC I. MOORE CEMETERY FUND, \$100.

Income to be used in the care of Lot No. 110 in West cemetery.

Deposited in Keene Savings Bank, Book No. 10074, \$100 00

ELLERY E. RUGG CEMETERY FUND, \$100.

Income to be used in the care of Lot No. 122 in Greenlawn cemetery.

Deposited in Cheshire County Savings Bank,

Book No. 13486,

FRANK A. RUGG CEMETERY FUND, \$100.

Income to be used in the care of Lot No. 13, in Section No. 10, Woodland cemetery.

Deposited in Keene Savings Bank, Book No. 10117, \$100 00

CHARLES O. BRIGGS CEMETERY FUND, \$100.

Income to be used in the care of Lot No. 35 in Woodland cemetery.

Invested in bond of the United States,

No. 3577827,

\$100 00

JOEL HOWE CEMETERY FUND, \$100.

Income to be used in the care of Lot No. 11, in Section No. 12, Woodland cemetery.

Deposited in Cheshire County Savings Bank,

Book No. 13612, \$100 00

SPALTER CEMETERY FUND, \$200.

Income to be used in the care of Lots numbered 37 and 39 in Greenlawn cemetery.

Deposited in Keene Savings Bank, Book No. 10164, \$200 00

JOHN E. HOLMAN CEMETERY FUND, \$100.

Income to be used in the care of Lot No. 520 in Woodland cemetery.

Invested in bond of United States,

No. 1933477,

\$100 00

WARDEN CEMETERY FUND, \$100.

Income to be used in the care of Lot No. 508, in Greenlawn cemetery.

Deposited in Keene Savings Bank, Book No. 10182, \$100 00

ISRAEL A. LOVELAND CEMETERY FUND, \$100

Income to be used in the care of Lot No. 617 in Woodland cemetery.

Deposited in Keene Savings Bank, Book No. 10206, \$100 00

ERNEST L. STANFORD CEMETERY FUND, \$200.

Income to be used in the care of Lot No. 653 in Woodland cemetery.

Deposited in Keene Savings Bank, Book No. 14209, \$200 00

MILAN H. JOHNSON CEMETERY FUND, \$100.

lncome to be used in the care of Lot No. 71 in Greenlawn cemetery.

Invested in bond of the United States,

No. B00686667,

\$100 00

ELMER A. UNDERWOOD CEMETERY FUND, \$100.

Income to be used in the care of the G. L. Greenwood lot, No. 38, in Sect. 8, Woodland cemetery.

Deposited in Keene Savings Bank, Book No. 14207, \$100 00

THE GERTRUDE M. STARKWEATHER CEMETERY FUND, \$100

Income to be used in the care fo Lot No. 11, in Section 10, Woodland cemetery.

Deposited in Keene Savings Bank, Book No. 10371, \$100 00

THE BECKLEY-COREY CEMETERY FUND, \$100.

Income to be used in the care of the D. W. Beckley lot, No. 6, in Sect. No. 4, Woodland cemetery.

Deposited in Cheshire County Savings Bank, Book No. 14041,

THE CARTER-JONES CEMETERY FUND, \$100.

Income to be used in the care of Lot No. 3, in Sect 1, Woodland cemetery.

Deposited in Cheshire County Savings Bank, Book No. 14007,

\$100 00

JAMES G. HARVEY CEMETERY FUND, \$100.

Income to be used in the care of Lot No. 404 in Woodland cemetery.

Deposited in Keene Savings Bank, Book No. 10412, \$100 00

HARRIET C. CONE CEMETERY FUND, \$100.

Income to be used in the care of Lot No. 279 in Greenlawn cemetery.

Deposited in Cheshire County Savings Bank, Book No. 14126,

\$100 00

HENRY W. HALL CEMETERY FUND, \$100.

Income to be used in the care of Lot No. 16, in Sect. No. 11, Woodland cemetery.

Deposited in Cheshire County Savings Bank, Book No. 14127,

\$100 00

EBENEZER S. STEARNS CEMETERY FUND, \$100.

Income to be used in the care of Lot No. 7, in Section 2, Woodland cemetery.

Deposited in Keene Savings Bank, Book No. 14208, \$100 00

FRANCIS READ CEMETERY FUND, \$100.

Income to be used in the care of Lot No. 107 in Greenlawn cemetery.

Deposited in Keene Savings Bank, Book No. 10461, \$100 00

WILLIAM H. HURD CEMETERY FUND, \$100.

Income to be used in the care of Lot No. 331 in Greenlawn cemetery.

Deposited in Keene Savings Bank, Book No. 10460,

\$100 00

FRANK C. AIKEN CEMETERY FUND, \$100.

Income to be used in the care of Lot No. 13, in Sect. No. 11, Woodland cemetery.

Deposited in Keene Savings Bank, Book No. 10524, \$100 00

HERBERT POND CEMETERY FUND, \$1,000.

Income to be used in the care of Lots 14-16, Section 7, Woodland cemetery; Lots Nos. 309-194 and Lot No. 37, in Woodland cemetery, preference being given to Lots 14-16.

Deposited in Cheshire County Savings Bank,

Book No. 14364,

\$1,000 00

CHARLES KINGSBURY CEMETERY FUND, \$100.

Income to be used in the care of Lot No. 37, in Sect. No. 2, Woodland cemetery.

Deposited in Keene Savings Bank, Book No. 10603, \$100 00

AUSTIN A. ELLIS CEMETERY FUND, \$100.

Income to be used in the care of lot in Woodland cemetery.

Deposited in Keene Savings Bank, Book No. 10681, \$100 00

NIMS-HOUGHTON CEMETERY FUND, \$100.

Income to be used in the care of Lot No. 48 in Greenlawn cemetery.

Invested in United States Bond, 4th, J00635209, \$100 00

THOMAS B. FISH CEMETERY FUND, \$100.

Income to be used in the care of lot in Greenlawn cemetery.

Deposited in Cheshire County Savings Bank, Book No. 14752.

\$100 00

WILLIAM P. CARLETON CEMETERY FUND, \$100.

Income to be used in the care of Lot No. 48 in Greenlawn cemetery.

Deposited in Cheshire County Savings Bank, Book No. 14753,

\$100 00

SYLVANUS A. MORSE CEMETERY FUND, \$100.

Income to be used in the care of Lot No. 342 in Greenlawn cemetery.

Deposited in Cheshire County Savings Bank, Book No. 14754.

\$100 00

TENNEY AND BAKER CEMETERY FUND, \$100.

Income to be used in the care of Lot No. 332 in Green-lawn cemetery.

Deposited in Keene Savings Bank, Book No. 10785, \$100 00

AMOS BANCROFT CEMETERY FUND, \$100.

Income to be used in the care of Lot No. 23, Sect. 6, Woodland cemetery.

Deposited in Keene Savings Bank, Book No. 10842, \$100 00

MRS. HENRY E. WRIGHT CEMETERY FUND, \$100.

Income to be used in the care of the Henry E. Wright lot in Woodland cemetery.

Deposited in Cheshire County Savings Bank, Book No. 21600, \$100 00

WILLIAM A. CLIFFORD CEMETERY FUND, \$100.

Income to be used in the care of the Wesley H. Wheeler lot, No. 55, Sect. 4, Woodland cemetery.

Deposited in Keene Savings Bank, Book No. 14206, \$100 00

ELWIN E. GILBERT CEMETERY FUND, \$200.

Income to be used in the care of Lot No. 500, in N. E. Div. Woodland cemetery.

Deposited in Keene Savings Bank, Book No. 11014, \$200 00

CYRUS PIPER CEMETERY FUND, \$100.

Income to be used in the care of Lot No. 41, Sect. 12, Woodland cemetery.

Deposited in Cheshire County Savings Bank,

Book No. 15148,

\$100 00

COOK-HARRINGTON CEMETERY FUND, \$200.

Income to be used in the care of the Cook-Harrington lot in Washington Cemetery.

Deposited in Cheshire County Savings Bank,

Book No. 15147,

\$200 00

C. A. HYLAND CEMETERY FUND, \$200.

Income of said fund to be used in the care of the Reuben Hyland lot number 18, Sect. 2, Woodland cemetery and the Jesse B. Hyland lot numbered 213 Greenlawn cemetery.

Deposited in Cheshire County Savings Bank,

Book No. 15166,

\$100 00

Deposited in Keene Savings Bank, Book No. 11056,

100 00

\$200 00

CALISTA PHILLIPS CEMETERY FUND, \$100.

Income to be used in the care of the Charles Phillips lot in Woodland cemetery.

Deposited in Cheshire County Savings Bank, Book No. 15195,

\$100 00

OLIN N. WARDWELL CEMETERY FUND, \$100.

Income to be used in the care of Lot No. 75, Section 4, Woodland cemetery.

Deposited in Cheshire County Savings Bank, Book No. 15243,

\$100 00

LEON E. WARDWELL CEMETERY FUND, \$100.

Income to be used in the care of Lot No. 8, Section 3, Woodland Cemetery.

Deposited in Cheshire County Savings Bank, Book No. 15244,

\$100 00

THE DANIEL WEBSTER BARKER CEMETERY FUND, \$100.

Income to be used in the care of Lot No. 111 in West Cemetery.

Deposited in Cheshire County Savings Bank, Book No. 15245,

\$100 00

MARTHA C. HOWES CEMETERY FUND, \$100.

Income to be used in the care of Lot No. 16, Sect. 8, Woodland Cemetery.

Deposited in Cheshire County Savings Bank, Book No. 15248,

JAMES H. SPENCER CEMETERY FUND, \$100.

Income to be used in the care of Lot No. 5, Sect. 21, Woodland Cemetery.

Deposited in Cheshire County Savings Bank, Book No. 15237,

\$100 00

MARY ELIZABETH SKINNER BECKWITH CEMETERY FUND, \$100.

Income to be used in the care of Lot No. 1, Section 3, Woodland cemetery.

Deposited in Cheshire County Savings Bank, Book No. 15323,

\$100 00

CHARLES H. WHITE CEMETERY FUND, \$100.

Income to be used in the care of Lot No. 34, Section 5. Woodland cemetery.

Deposited in Cheshire County Savings Bank, Book No. 15324.

\$100 00

CHARLES H. HOLTON CEMETERY FUND, \$100.

Income to be used in the care of Lot No. 31, Section 2, Woodland cemetery.

Deposited in Cheshire County Savings Bank, Book No. 15433,

\$100 00

L. IRENE TURNER CEMETERY FUND, \$100.

Income to be used in the care of Lot No. 439½, Greenlawn cemetery.

Invested in Fourth Liberty Bond, No. 01987258,

\$50 00

Deposited in Cheshire County Savings Bank,

Book No. 16262,

50 00

ABRAM AND DAVID GOOZEY CEMETERY FUND, \$100.

Income to be used in the care of Lot No. 51, Woodland cemetery.

Deposited in Cheshire County Savings Bank,

Book No. 15525,

\$100 00

LOUIS M. RICHARDS CEMETERY FUND, \$100.

Income to be used in the care of Lot No. 154, Greenlawn cemetery.

Deposited in Cheshire County Savings Bank,

Book No. 15526,

\$100 00

WILLIAM H. COY CEMETERY FUND, \$100.

Income to be used in the care of Lot No. 208, Greenlawn cemetery.

Deposited in Cheshire County Savings Bank,

Book No. 15527,

\$100 00

HALL-JOSLIN CEMETERY FUND, \$100.

Income to be used in the care of Lot No. 7, Section 8, Woodland cemetery.

Deposited in Cheshire County Savings Bank,

Book No. 15528,

\$100 00

ALBERT WEBSTER HOWE CEMETERY FUND, \$500.

Income to be used in the care of Lots Nos. 38 and 40, in Greenlawn cemetery.

Deposited in Cheshire County Savings Bank,

Book No. 15633,

\$500 00

NETTIE E. DAVIS CEMETERY FUND, \$100.

Income to be used in the care of Lot No. 47, Woodland cemetery.

Deposited in Keene Savings Bank, Book No. 11363, \$100 00

MARY E. ELLIS CEMETERY FUND, \$200.

Income to be used in the care of the Mary E. Ellis lot in Woodland cemetery.

Deposited in Cheshire County Savings Bank,

Book No. 15753,

\$200 00

ELLEN S. HEATON CEMETERY FUND, \$100.

Income to be used in the care of Lot No. 79, Section 3, Woodland cemetery.

Deposited in Keene Savings Bank, Book No. 11365, \$100 00

AUGUSTA WEBSTER CEMETERY FUND, \$100.

Income to be used in the care of Lot No. 92, Section 12, Woodland cemetery.

Deposited in Keene Savings Bank, Book No. 11377, \$100 00

STEPHEN GRANT CEMETERY FUND, \$100.

Income to be used in the care of Lot No. 113, Woodland cemetery.

Deposited in Cheshire County Savings Bank, Book No. 15889,

\$100 00

ELIJAH BLAKE CEMETERY FUND, \$100.

Income to be used in the care of the Elijah Blake lot in Woodland cemetery.

Deposited in Cheshire County Savings Bank, Book No. 15720.

\$100 00

CHARLES C. BUFFUM CEMETERY FUND, \$100.

Income to be used in the care of Lot No. 39, Section 10, Woodland cemetery.

Deposited in Cheshire County Savings Bank, Book No. 15718,

WILLIAM H. PRENTISS CEMETERY FUND, \$500.

Income to be used in the care of the John W. Prentiss and William II. Prentiss lots in Woodland cemetery, and the John Prentiss lot in Washington Street eemetery.

Deposited in Cheshire County Savings Bank, Book No. 15719,

\$500 00

ROBERT B. MUNSELL CEMETERY FUND, \$100.

Income to be used in the care of Lot No. 23, Section 3, Woodland cemetery.

Deposited in Keene Savings Bank, Book No. 11364, \$100 00

CHRISTINA L. FRED CEMETERY FUND, \$100.

Income to be used in the care of Lot No. 512 in Greenlawn cemetery.

Deposited in Keene Savings Bank, Book No. 11469, \$100 00

WILLARD R. HALE CEMETERY FUND, \$100.

Income to be used in the care of Lot No. 30, Section 1, Woodland cemetery.

Deposited in Keene Savings Bank, Book No. 11468, \$100 00

MAYNARD-HEATH CEMETERY FUND, \$100.

Income to be used in the care of Lot No. 46, Section 2, Woodland cemetery.

Deposited in Cheshire County Savings Bank, Book No. 15898,

\$100 00

HATTIE A. BOYCE CEMETERY FUND, \$200.

Income to be used in the care of Lot No. 35, Section 4, Woodland cemetery.

Deposited in Cheshire County Savings Bank, Book No. 15990,

\$200 00

OLIVE N. MARTIN CEMETERY FUND, \$200.

Income to be used in the care of Lot No. 79, Section 4, Woodland cemetery.

Deposited in Keene Savings Bank, Book No. 11589, \$200 00

SUSAN E. WRIGHT CEMETERY FUND, \$100.

Income to be used in the care of Lot No. 64, Section 3, Woodland cemetery.

Deposited in Cheshire County Savings Bank,

Book No. 16100,

\$100 00

MARY J. BARLOW CEMETERY FUND, \$100.

Income to be used in the care of Lot No. 216 in Greenlawn cemetery.

Deposited in Keene Savings Bank, Book No. 11651, \$100 00

WALTER C. FASSETT CEMETERY FUND, \$100.

Income to be used in the care of Lot No. 96 in Greenlawn cemetery.

Deposited in Cheshire County Savings Bank.

Book No. 16191,

\$100 00

CHARLES H. WHITE CEMETERY FUND, \$100.

Income to be used in the care of Lot No. 3 in Section 9, Woodland cemetery.

Deposited in Cheshire County Savings Bank, Book No. 16230,

\$100 00

GEORGE O. AND FRANK E. SHELLEY CEMETERY FUND, \$100.

Income to be used in the care of Lot No. 3, Section 13, in Woodland cemetery.

Deposited in Cheshire County Savings Bank,

Book No. 16309,

ABBIE TOWNE CEMETERY FUND, \$100.00.

Income to be used in the care of Lot No. 16, Section 4, Woodland Cemetery.

Deposited in Keene Savings Bank, Book No. 11824, \$100 00

ANNIE H. WALLACE CEMETERY FUND, \$100.00.

Income to be used in the eare of the one-half of the Hubbard lot in Greenlawn Cemetery, where Mrs. Wallace is buried.

Deposited in Cheshire County Savings Bank, Book

No. 16350, \$100 00

LUTHER M. PARKER CEMETERY FUND, \$100.00

Income to be used in the care of Lot No. 10, Section 2, Woodland cemetery.

Deposited in Cheshire County Savings Bank, Book No. 16509, \$100 00

LAURA B. BEAL CEMETERY FUND, \$150.00.

Income to be used in the eare of the Burnap-Batcheller Lot No. 7-8, Section 12, Woodland Cemetery.

Deposited in Keene Savings Bank, Book No. 11848, \$150 00

MARY ELIZABETH NIMS CEMETERY FUND, \$100.00.

Income to be used in the care of the Chester Nims lot in Woodland Cemetery.

Deposited in Keene Savings Bank, Book No. 11930, \$100 00

FRANCES WHITNEY FISHER CEMETERY FUND, \$200.00.

Income to be used in the care of Lot No. 67 in Greenlawn Cemetery.

Deposited in Cheshire County Savings Bank, Book No. 16760, \$200 00

FRANK C. PIKE CEMETERY FUND, \$200.00.

Income to be used in the care of the Pike-Pearson-Favor lot in Woodland Cemetery.

Deposited in Cheshire County Savings Bank, Book No. 16785,

\$200 00

CAROLINE C. BOLSTER CEMETERY FUND, \$100.00.

Income to be used in the care of the Almon Bolster Lot No. 166 in Greenlawn Cemetery.

Deposited in Keene Savings Bank, Book No. 12019, \$100 00

JEROME E. WRIGHT CEMETERY FUND, \$100.00.

Income to be used in the care of Lot No. 377 in Greenlawn Cemetery.

Deposited in Keene Savings Bank, Book No. 12038, \$100 00

SARAH L. WOOD CEMETERY FUND, \$150.00.

Income to be used in the care of the lot in Woodland Cemetery where she is buried.

Deposited in Keene Savings Bank, Book No. 12082, \$150 00

EMMA C. BAILEY CEMETERY FUND, \$100.00.

Income to be used in the care of the Stillman French lot in Woodland Cemetery.

Deposited in Cheshire County Savings Bank, Book No. 16944,

\$100 00

MARGARET CURRIER CEMETERY FUND, \$200.00.

Income to be used in the care of Lot No. 455 in Greenlawn cemetery.

Deposited in Cheshire County Savings Bank, Book No. 16985, \$200 00

LUCIUS L. ALLEN CEMETERY FUND, \$100.00.

Income to be used in the care of Lot No. 11, Greenlawn Cemetery.

Deposited in Cheshire County Savings Bank, Book No. 17016, \$100 00

MARIA H. KNIGHT CEMETERY FUND, \$150.00.

Income to be used in the care of Lot No. 7, Section 15, Woodland Cemetery.

Deposited in Cheshire County Savings Bank, Book No. 17017, \$150 00

DORR & FROST CEMETERY FUND, \$100.00.

' Income to be used in the care of Lot No. 30, Section 10, Woodland Cemetery.

Deposited in Keene Savings Bank, Book No. 12138, \$100 00

PRISCILLA B. JONES CEMETERY FUND, \$200.00.

Income to be used in the care of Lot No. 4, Section 8, Woodland Cemetery.

Deposited in Keene Savings Bank, Book No. 12141, \$200 00

SEWALL F. RUGG CEMETERY FUND, \$100.00.

Income to be used in the care of the Webster Lot No. 39, Section 12, Woodland Cemetery.

Deposited in Cheshire County Savings Bank, Book No. 17182, \$100 00

LOUIS A. NIMS CEMETERY FUND, \$150.00.

Income to be used in the care of his lot in Greenlawn Cemetery.

Deposited in Keene Savings Bank, Book No. 12235, \$150 00

JOHN C. FAIRBROTHER CEMETERY FUND, \$100.00

Income to be used in the care of the John and Martha Bennett cemetery lot in Greenlawn cemetery.

Deposited in Cheshire County Savings Bank, Book No. 17250, \$100 00

ALICE WHEELER CEMETERY FUND, \$200.00.

Income to be used in the care of the William P. Wheeler cemetery lot in Woodland Cemetery.

Deposited in Cheshire County Savings Bank, Book No. 17306, \$200 00

FLORENCE REED JOHNSON CEMETERY FUND, \$100.00.

Income to be used in the care of Lot No. 40, Section 4, Woodland Cemetery.

Deposited in Keene Savings Bank, Book No. 12349, \$100 00

BAKER CEMETERY FUND, \$100.00.

Income to be used in the care of Lot No. 137 in Greenlawn Cemetery.

Deposited in Keene Savings Bank, Book No. 12350, \$100 00

GEORGE H. EAMES CEMETERY FUND, \$200.00.

Income to be used in the care of the Eames Lot D in Sect. 11, Woodland ceemtery.

Deposited in Cheshire County Savings Bank, Book No. 17423, \$200 00

ROBERT LEVERONI CEMETERY FUND, \$200.00

Income to be used in the care of Lot No. 505, Woodland cemetery.

Deposited in Keene Savings Bank, Book No. 12397, \$200 00

FRANK A. RUSSELL CEMETERY FUND, \$100.00

Income to be used in the care of Lot No. 384, Greenlawn cemetery.

Deposited in Keene Savings Bank, Book No. 12510, \$100 00

EVERARD C. WILLARD CEMETERY FUND, \$100.00.

Income to be used in the care of the Atwood-Willard Cemetery lot in Woodland cemetery.

Deposited in Keene Savings Bank, Book No. 12511, \$100 00

LIZZIE M. PIERCE CEMETERY FUND, \$100.00.

Income to be used in the care of her cemetery lot.

Deposited in Keene Savings Bank, Book No. 12580, \$100 00

ELLA M. NEWELL CEMETERY FUND, \$100.00.

Income_to be used in the care of the Cressy-Johnson Lot No. 316, Greenlawn cemetery.

Deposited in Cheshire County Savings Bank, Book No. 17722, \$100 00

JAMES ANTHONY OLIVER CEMETERY FUND, \$100.00.

Income to be used in the care of the lot in Greenlawn cemetery where James Anthony Oliver is buried.

Deposited in Keene Savings Bank, Book No. 12582, \$100 00

DAVID CASS CEMETERY FUND, \$150.00.

Income to be used in the care of Lot No. 126, N. E. Div., Woodland cemetery.

Deposited in Cheshire County Savings Bank, Book , No. 17810, \$150 00

EMILY I. STEARNS CEMETERY FUND, \$100.00.

Income to be used in the care of the Arba T. Stearns lot in West cemetery.

Deposited in Keene Savings Bank, Book No. 12662, \$100 00

LOVE C. JONES CEMETERY FUND, \$200.00.

Income to be used in the care of the Petts and Baker Lot No. 34, Section 4, Woodland cemetery.

Deposited in Keene Savings Bank, Book No. 12674, \$200 00

SARAH L. MANN CEMETERY FUND, \$100.00.

Income to be used in the care of the Mann lot in Green-lawn cemetery.

Deposited in Keene Savings Bank, Book No. 12671, \$100.00

WILLIAM L. COGGINS CEMETERY FUND, \$100.00.

Income to be used in the care of the north half of Lot No. 370 in Greenlawn cemetery.

Deposited in Keene Savings Bank, Book No. 12672, \$100 00

HARRY S. WOODWARD CEMETERY FUND, \$150.00.

Income to be used in the care of Lot No. 8, Sect. 6, Woodland cemetery.

Deposited in Cheshire County Savings Bank, Book No. 17930, \$150 00

ELLEN A. WOODWARD CEMETERYY FUNDS, \$250.

Income of \$150, for the care of the David Wilson Lot Sect. 16, Washington cemetery.

Deposited in Cheshire County Savings Bank, Book No. 17929, \$150 00 Income of \$100.00 for the care of the Solomon Woodward Lot Sect. 8, West cemetery.

Deposited in Cheshire County Savings Bank, Book No. 17929,

\$100 **0**0

CHARLES L. AND WILLIAM L. GRIFFIN CEMETERY FUND, \$200.00.

Income to be used in the care of lot in Woodland cemetery, where General and Mrs. S. G. Griffin are buried.

Deposited in Keene Savings Bank, Book No. 12824, \$200 00

CASWELL I. HALE CEMETERY FUND, \$100 00.

Income to be used in the care of Lot No. 107, Sect. 4, Woodland cemetery.

Deposited in Cheshire County Savings Bank, Book No. 18170,

\$100 00

GILMAN CAREY CEMETERY FUND, \$100.00.

Income to be used in the care of Lot No. 52, Sect. 12, Woodland cemetery.

Deposited in Cheshire County Savings Bank, Book No. 18201,

\$100 00

MARY FOLLANSBEE CEMETERY FUND, \$100.00.

Income to be used in the care of Lot No. 1050, Woodland cemetery.

Deposited in Keene Savings Bank, Book No. 12843, \$100 00

ROSSIER CEMETERY FUND, \$100.00.

Income to be used in the care of Lot No. 1040, Woodland cemetery.

Deposited in Keene Savings Bank, Book No. 12842, \$100 00

PRENTICE W. CARLTON CEMETERY FUND, \$100.00.

Income to be used in the care of Lot No. 1034, Woodland cemetery.

Deposited in Cheshire County Savings Bank, Book No. 18258,

\$100 00

FREDERIC A. FAULKNER CEMETERY FUND, \$200.00.

Income to be used in the care of Lot No. 529, Woodland cemetery.

Deposited in Cheshire County Savings Bank, Book No. 18285,

\$200 00

GEORGE H. BRIDGMAN CEMETERY FUND, \$200.00.

Income to be used in the care of Lot No. 273, Greenlawn cemetery.

Deposited in Keene Savings Bank, Book No. 12883, \$200 00

MARIA CUMMINGS CEMETERY FUND, \$200.00.

Income to be used in the care of Lot No. 12, Sect. 12, Woodland cemetery.

Deposited in Keene Savings Bank, Book No. 12884, \$200 00

ALICE J. DAVIS CEMETERY FUND, \$100.00.

Income to be used in the care of Lot No. 374, Greenlawn cemetery.

Deposited in Keene Savings Bank, Book No. 12890, \$100 00

JOSIAH H. CARTER CEMETERY FUND, \$100.00.

Income to be used in the care of Lot No. 29, Sect. 4, Woodland cemetery.

Deposited in Keene Savings Bank, Book No. 12907, \$100 00

ASA S. AND CASSIUS M. WHITE CEMETERY FUND, \$100,00.

Income to be used in the care of Lot No. 83, Sect. 3, Woodland cemetery.

Deposited in Keene Savings Bank, Book No. 12908, \$100 00

MARY J. HENSHAW CEMETERY FUND, \$100.00.

Income to be used in the care of the Henshaw-Morse Lot in Greenlawn cemetery.

Deposited in Keene Savings Bank, Book No. 12939, \$100 00

LAURA E. MASON MEMORIAL CEMETERY FUND

The income thereof to be used in the improvement of the cemeteries of Keene.

Cheshire County Savings Bank, Book No. 19012, \$5,362 36

JULIA FAY HYLAND CEMETERY FUND, \$100.00.

Income to be used in the care of the Joseph M. Hyland lot in Woodland cemetery.

Deposited in Keene Savings Bank, Book No. 12996,

\$100 00

ELLEN M. KNOWLTON CEMETERY FUND, \$100.00.

Income to be used in the care of Lot No. 14, Section 4, Woodland cemetery.

Deposited in Cheshire County Savings
Bank, Book No. 18486,

\$100 00

LILLIAN COIT BURR CEMETERY FUND, \$100.00.

Income to be used in the care of her lot in Greenlawn cemetery.

Deposited in Keene Savings Bank, Book No. 13039,

\$100 00

LAURA E. MASON CEMETERY FUND, \$200.00.

Income to be used in the care of the Mason lot on Central Avenue, Greenlawn cemetery.

Deposited in Keene Savings Bank, Book No. 13069,

\$200 00

LITTLE-ISHAM CEMETERY FUND, \$100.00.

Income to be used in the care of Lot No. 281 Central Avenue, Greenlawn cemetery.

Deposited in Cheshire County Savings Bank, Book No. 18801,

\$100 00

LEWIS ELLIS CEMETERY FUND, \$100.00.

Income to be used in the care of the Lewis Ellis lot, No. 48 Pine Avenue, Woodland cemetery.

Deposited in Keene Savings Bank, Book No. 13154,

\$100 00

JOSEPH S. DOOLITTLE CEMETERY FUND, \$200.00.

Income to be used in the care of Lot No. 414 in Woodland Deposited in Keene Savings Bank, Book

No. 13211,

\$200 00

NEHEMIAH HART CEMETERY FUND, \$100.00.

Income to be used in the care of the Nehemiah Hart lot No. 7, West cemetery.

Deposited in Cheshire County Jivings Bank, Book No. 19082,

\$100 00

CHANDLER W. CRESSEY CEMETERY FUND, \$100.00.

Income to be used in the care of Lot No. 18, Section 11, Woodland cemetery.

Deposited in Keene Savings Bank, Book No. 13244,

\$100 00

DANIEL THOMPSON CEMETERY FUND, \$100.00.

Income to be used in the care of Lot No. 4A, Woodland (W) cemetery.

Deposited in Cheshire County Savings

Bank, Book No. 19133,

\$100 00

JOHN P. GAY CEMETERY FUND, \$100.00.

Income to be used in the care of the John P. Gay lot in Greenlawn cemetery.

Deposited in Keene Savings Bank, Book

No. 13369,

\$100 00

HARRY L. HOUGHTON CEMETERY FUND, \$100.00.

Income to be used in the care of the Henry D. Houghton lot in West cemetery.

Deposited in Cheshire County Savings

Bank, Book No. 19343,

\$100 00

CHARLES L. GOODWIN CEMETERY FUND, \$100.00.

Income to be used in the care of the part owned by C. L. Goodwin in a Woodland cemetery lot.

Deposited in Keene Savings Bank, Book

No. 13414,

\$100 00

CHARLES E. THOMAS CEMETERY FUND, \$100.00.

Income to be used in the care of Lot No. 46, Woodland (E.) cemetery.

Deposited in Cheshire County Savings

Bank, Book No. 19344,

\$100 00

EMMA J. WAKEFIELD CEMETERY FUND, \$100.00.

Income to be used in the care of Lot No. 65, Section 3, Woodland cemetery.

Deposited in Keene Savings Bank, Book

No. 13481,

\$100 00

CAROLINE A. CARR CEMETERY FUND, \$100.00.

Income to be used in the care of Lot No. 23, Section 1, Woodland cemetery.

Deposited in Keene Savings Bank, Book No. 13496,

\$100 00

HERBERT A. AND ALVIN W. DAVIS CEMETERY FUND, \$100.00.

Income to be used in the care of the Davis Lot, Sect. 13, Woodland Cemetery.

Deposited in Keene Savings Bank, Book No. 13580, \$100 00

ALBERT W. GREEN CEMETERY FUND, \$200.

Income to be used in the care of Lot. No. 190, South Avenue, Greenlawn Cemetery.

Deposited in Keene Savings Bank, Book No. 13693, \$200 00

ADDIE E. THOMAS CEMETERY FUND, \$100.

Income to be used in the care of Lot No. 27, Greenlawn Cemetery.

Deposited in Keene Savings Bank, Book No. 13694, \$100 00

EMMA F. LOW CEMETERY FUND, \$200.

Income to be used in the care of the Pike and Sawyer lot in Greenlawn Cemetery.

Deposited in Keene Savings Bank, Book No. 13692, \$200 00

WILLIE A. DODGE CEMETERY FUND, \$100.

Income to be used in the care of the Dodge Lot in Greenlawn Cemetery.

Deposited in Cheshire County Savings Bank, Book No. 19983, \$100 00

GUSTAF WALSTROM CEMETERY FUND, \$100.

Income to be used in the carc of Lot No. 410, N. E. Div., Woodland Cemetery.

Deposited in Cheshire County Savings Bank, Book No. 19982, \$100 00

MURRAY J. BLISS CEMETERY FUND, \$200.

Income to be used in the care of Lot No. 652 in Woodland Cemetery.

Deposited in Keene Savings Bank, Book No. 13797, \$200 00

JAMES F. DODGE CEMETERY FUND, \$100.

Income to be used in the care of the Dodge lot in Woodland Cemetery.

Deposited in Cheshire County Savings Bank, Book No. 19981, \$100 00

JENNIE L. ELLIS CEMETERY FUND, \$100.

Income to be used in the care of Gurler lot in West Cemetery.

Deposited in Cheshire County Savings Bank, Book No. 20040, \$100 00

PHOEBE LISCORD CEMETERY FUND, \$100.

Income to be used in the care of Lot No. 510, Greenlawn Cemetery.

Deposited in Cheshire County Savings Bank, Book No. 20041, \$100 00

THERON HAYWARD CEMETERY FUND, \$100.

Income to be used in the care of Lot No. 82, Greenlawn Cemetery.

Deposited in Keene Savings Bank, Book No. 13843, \$100 00

HOWLAND-SMITH CEMETERY FUND, \$300.00.

Income to be used in the care of Lot No. 87, Sect. 3, Woodland Cemetery.

Deposited in Cheshire County Savings Bank, Book No. 20160, \$300 00

WHITNEY-RUSSELL CEMETERY FUND, \$100.

Income to be used in the care of Lot F, Sect. 10, Woodland Cemetery.

Deposited in Cheshire County Savings Bank, Book No. 20161, \$100 00

JAMES A. TOOF CEMETERY FUND, \$200.

Income to be used in the care of Lot No. 1051, Woodland Cemetery.

Deposited in Keene Savings Bank, Book No. 13891, \$200 00

MARTHA R. FAULKNER CEMETERY FUND, \$250.

Income to be used in the care of Lot in Greenlawn Cemetery, where Francis Child Faulkner is buried.

Deposited in Keene Savings Bank, Book No. 13892, \$250 00

CLARA E. COLE CEMETERY FUND, \$100.

Income to be used in the care of Lot No. 22, Sect. 8, Woodland Cemetery.

Deposited in Cheshire County Savings Bank, Book No. 20162, \$100 00

GEORGE L. AND SUSAN C. ELLIS CEMETERY FUND, \$100.

Income to be used in the care of Lot No. 80, Washington Cemetery.

Deposited in Cheshire County Savings Bank, Book No. 20019, \$100 00

WIGGETT-READ-ALLEN CEMETERY FUND, \$100.

Income to be used in the care of Lot No. 453, Woodland Cemetery.

Deposited in Cheshire County Savings Bank, Book No. 20263,

\$100 00

NETTIE M. WALDO CEMETERY FUND, \$100.

Income to be used in the care of Lot No. 59, Sect. 12, Woodland Cemetery.

Deposited in Cheshire County Savings Bank, Book No. 20265,

\$100 00

LUELLA M. SAWYER CEMETERY FUND, \$100.

Income to be used in the care of Lot No. 164, Woodland Cemetery.

Deposited in Cheshire County Savings Bank, Book No. 20266,

\$100 00

HARRIET R. EMMONS CEMETERY FUND, \$200.

Income to be used in the care of the Luther P. Alden and the Mrs. Joseph F. Emmons Cemetery Lots, Woodland Cemetery.

Deposited in Cheshire County Savings Bank, Book No. 20264,

\$200 00

CARRIE R. HUTCHINS HILL CEMETERY FUNDS, \$500.

Income on three hundred dollars to be used in the care of the Benjamin Dorr Hutchins lot in Woodland Cemetery.

Deposited in Keene Savings Bank, Book No. 13975, \$300 00

Income on two hundred dollars to be used in the care of the Jason French lot in Woodland Cemetery.

Deposited in Keene Savings Bank, Book No. 13976, \$200 00

\$500 00

ALICE M. HART CEMETERY FUND, \$100.

Income to be used in the care of the Hart lot in Greenlawn Cemetery.

Deposited in Cheshire County Savings Bank, Book No. 20354, \$1

\$100 00

MARCUS V. DAMON CEMETERY FUND, \$100.

Income to be used in the care of Lot No. 375, Woodland Cemetery.

Deposited in Cheshire County Savings Bank, Book No. 20431,

\$100 00

FRANK E. BAKER CEMETERY FUND, \$200.

Income to be used in the care of Lot No. 152, Greenlawn Cemetery.

Deposited in Cheshire County Savings Bank, Book No. 20432,

\$200 00

KNAPP-PETERS CEMETERY FUND, \$100.

Income to be used in the care of Lot No. 258, Woodland Cemetery.

Deposited in Keene Savings Bank, Book No. 14055, \$100 00

CARRIE M. NIMS CEMETERY FUND, \$200.

Income to be used in the care of Lot No. 36, Greenlawn Cemetery.

Deposited in Keene Savings Bank, Book No. 14054, \$200 00

HENRY A. WOODBURY CEMETERY FUND, \$100.

Income to be used in the care of Lot No. 49, Woodland Cemetery.

Deposited in Keene Savings Bank, Book No. 14092, \$100 00

WARREN ABBOTT CEMETERY FUND, \$100.

Income to be used in the care of Lot No. 195, Greenlawn Cemetery.

Deposited in Keene Savings Bank, Book No. 14091, \$100 00

JAMES W. DODGE CEMETERY FUND, \$500.

Income to be used in the care of Lot No. 46, Sect. 1; and Lot No. 29, Sect. 5, Woodland Cemetery.

The balance, if any, to be used for general improvement and adornment of said cemetery.

Deposited in Keene Savings Bank Book No. 14099, \$500 00

FLAVEL BEAL CEMETERY FUND, \$200.

Income to be used in the care of the Flavel Beal lot in Greenlawn Cemetery.

Deposited in Keene Savings Bank, Book No. 14118, \$200 00 cemetery.

ELIZABETH WRIGHT CEMETERY FUND, \$500

Income only to be used in the care of Lots No. 25 and 26, Sect. 5, Woodland Cemetery.

Deposited in Cheshire County Savings Bank, Book No. 20819, \$500 00

CLEMENT J. WOODWARD CEMETERY FUND, \$300.

Income only to be used in the care of the Clement J. Woodward Lot in Woodland Cemetery.

Deposited in Cheshire County Savings Bank, Book No. 20820, \$300 00

WILLIAM H. PIERCE CEMETERY FUND, \$100.

Income only to be used in the care of Lot No. 96 Greenlawn Cemetery upon the half owned by said Pierce. Deposited in Cheshire County Savings Bank, Book No. 20867, \$100 00

KATE LANMON NIMS BENTON CEMETERY FUND, \$100.

Accumulated income only to be used for care and maintenance of monuments on Lot No. 25, Sect. 1, Woodland Cemetery. When the accumulated income shall amount to one hundred fifty dollars, the income thereafter may be used in the care of said lot, or other lots in said Cemetery, while said accumulated income continues to equal \$150.

Deposited in Cheshire County Savings Bank, Book

No. 20868, \$100 00

MILTON BLAKE CEMETERY FUND, \$100.

Income only to be used in the care of the Milton Blake lot in Woodland Cemetery.

Deposited in Keene Savings Bank, Book No. 14247, \$100 00

CLARISSA A. KENDALL CEMETERY FUND, \$100.

Income only to be used in the care of the Clarissa A. Kendall lot in Woodland Cemetery.

Deposited in Keene Savings Bank, Book No. 14294, \$100 00

EPHRAIM FOSTER CEMETERY FUND, \$100.

Income only to be used in the care of Lot No. 8, Sect. 5, Woodland Cemetery.

Deposited in Keene Savings Bank, Book No. 14303, \$100 00

LUCY R. WILLARD CEMETERY FUND, \$200.

Income only to be used in the care of Lot No. 21, Sect. 9, Woodland Cemetery.

Deposited in Cheshire County Savings Bank, Book No. 21029, \$200 00

MABEL B. DICKSON CEMETERY FUND, \$100.

Income only to be used in the care of Lot No. 543, Greenlawn Cemetery.

Deposited in Cheshire County Savings Bank, Book No. 21030, \$100 00

EDWARDS-WHITE CEMETERY FUND, \$150.

Income only to be used in the care of Lots No. 357-8, Woodland Cemetery.

Deposited in Cheshire County Savings Bank, Book No. 21031, \$150 00

EMMA A. MAYNARD CEMETERY FUND, \$200.

Income only to be used in the care of Lots No. 105-6, Greenlawn Cemetery.

Deposited in Keene Savings Bank, Book No. 14412, \$200 00

FLORENCE M. HYDE CEMETERY FUND, \$100.

Income to be used in care of Single Lot No. 115 in Woodland Cemetery and if any remainder over, in the care of the grave of her son, Walter N. Wilbur, next beyond.

Deposited in Cheshire County Savings Bank, Book

No. 21157, \$100 00

EDWIN E. BAGLEY CEMETERY FUND, \$100.

Income only to be used in the care of Lot No. 368 in Greenlawn Cemetery.

Deposited in Cheshire County Savings Bank, Book No. 21158, \$100 00

JAMES H. O'BRIEN CEMETERY FUND, \$100.

Income only to be used in the care of Lot No. 669 in Woodland Cemetery.

Deposited in Cheshire County Savings Bank, Book No. 21159, \$100 00

VIRGIL A. WRIGHT CEMETERY FUND, \$100.

Income only to be used in care of Lot No. 90 in Greenlawn Cemetery.

Deposited in Cheshire County Savings Bank, Book No. 21160, \$100 00

ANNUAL REPORT

HARRY N. ALDRICH CEMETERY FUND, \$150.

Income only to be used in care of Lot No. 184 in Greenlawn Cemetery.

Deposited in Cheshire County Savings Bank, Book No. 21161, \$150 00

HERMAN W. FARWELL CEMETERY FUND, \$200.

Income only to be used in the care of Lot No. 425, in the N. E. Div. Woodland Cemetery.

Deposited in Keene Savings Bank, Book No. 14651, \$200 00

ELLA A. DORT CEMETERY FUND, \$200.

Income only to be used in the care of her Lot in Green-lawn Cemetery.

Deposited in Keene Savings Bank, Book No. 14735, \$200 00

GEORGE W. SARGENT CEMETERY FUND, \$200.

Income only to be used in the care of the George W. Sargent Lot in Woodland Cemetery.

Deposited in Keene Savings Bank, Book No. 14736, \$200 00

CHARLES A. JONES BAND FUND, \$1,000.

Income only to be paid to any organized band in Keene for its general purposes and expenses.

Deposited in Cheshire County Savings Bank, Book No. 21282, \$1,000 00

ANNIE M. GOODRICH CEMETERY FUND, \$100.

Income only to be used in the care of the John Milton Lot No. 407 in Greenlawn Cemetery.

Deposited in Keene Savings Bank, Book No. 14816, \$100 00

JOHN A. ROMANS CEMETERY FUND \$100.

Income only to be used in the care of the John A. Romans Lot in Greenlawn Cemetery.

Deposited in Cheshire County Savings Bank, Book No. 21523,

\$100 00

FREDERICK B. PIERCE CEMETERY FUND

Income only to be used in the care of Lot No. 605, Woodland Cemetery.

Deposited in Cheshire County Savings Bank Book No. 21599,

\$200 00

SCHEDULE OF TRUST FUNDS

CEMETERY TRUST FUNDS INVESTED BY THE CITY

Hibbard legacy,	\$1,000	00
Charles S. Faulkner legacy,	2,500	00
Russell fund,	268	05
Gates fund,	89	35
Whitney fund,	89	35
Lewis J. Colony fund,	754	12
Towns fund,	89	35
Ingersoll fund,	446	76
Fletcher fund,	267	00
Bowker fund,	26 8	05
Keyes fund,	89	00
Nims fund,	7 5	41
Packard fund,	267	50
Woodbury fund,	300	00
Thurston-Stowell fund,	150	00
Justus Perry fund,	100	00
Elizabeth E. Keyes fund,	100	00
Horatio Kimball fund,	200	00
Ann D. Heald fund,	100	00
Lydia C. Nichols fund,	100	00
John A. Wright fund,	200	00
Elizabeth Hosking Nims fund,	100	00
Foster fund,	100	00
Searle fund,	100	00
Bingham heirs fund,	100	00
John M. Blake fund,	100	00
Austin E. Howard fund,	100	00
Albert Godfrey fund,	100	00
Holbrook fund,	400	00
Silas M. Dinsmoor fund,	100	00

O + 1- T D O - + f 1	100.00
Gertrude E. R. Gates fund, Mary Elizabeth Ellis fund,	100 00 100 00
Sarah J. Drummer fund,	100 00
Mary J. Flint fund,	200 00
Ball fund,	400 00
Rosetta P. Hudson fund,	100 00
Francis H. Devine fund,	100 00
Lucretia O. Fisher fund,	200 00
George H. Nims fund,	200 00
Wellman-Irish fund,	100 00
Harriet I. Buckminster fund,	100 00
Bunting fund,	100 00
Mary E. Scott fund,	100 00
Frank K. Jewett fund,	100 00
Elbridge Kingsbury fund,	100 00
Augusta Bidwell fund,	100 00
George L. Whitney fund,	100 00
Witham fund,	100 00
Albert A. Woodward fund,	100 00
Frederic I. Moore fund,	100 00
Ellery E. Rugg fund,	100 00
Frank A. Rugg fund,	100 00
Charles O. Briggs fund,	100 00
Joel Howe fund,	100 00
Spalter fund,	200 00
John E. Holman fund,	100 00
Jane Alexander fund,	100 00
Harriet M. Phillips fund,	150 00
Julia A. Colburn fund,	300 00
Mary I. Buffum fund,	200 00
George F. Sanborn fund,	100 00
William E. Jaquith fund,	100 00
Christian Pressler fund,	200 00
Stephen K. Stone fund,	100 00
Joseph B. Abbott fund,	100 00
Emily S. Kingsbury fund,	100 00

Lucretia J. Tilton fund,	1,000 00
Anna M. C. Morse fund,	500 00
Madison Fairbanks fund,	100 00
Chester Allen fund,	100 00
Warren J. Lovejoy fund,	100 00
J. Louisa Wyman fund,	100 00
Obed G. Dort fund,	200 00
Stella E. Leach fund,	100 00
Mrs. Edwin M. White fund,	100 00
Mary H. A. Hurd fund,	100 00
Elmeda L. Putnam fund,	100 00
Fanny M. Clark fund,	100 00
Jeanette D. Roberts fund,	100 00
Horace L. Goodnow fund,	150 00
Miranda M. Wells fund,	100 00
Anne M. Brown fund,	100 00
Ann Louisa Burt fund,	1,500 00
Lucy A. Thatcher fund,	100 00
Ansil A. Morse fund,	100 00
Justus Fisher fund,	100 00
Aretus F. Gardner fund,	100 00
Willard I. Bishop fund,	100 00
Warren B. Fitch fund,	100 00
Mary E. Starkey fund,	100 00
Cora Walsh fund,	100 00
Don H. Woodward fund,	100 00
Charles L. Russell fund,	300 00
Phineas Handerson fund,	250 00
Wealthy A. Parker fund,	100 00
Elliot fund,	200 00
French, Willard and Jones fund,	200 00
William Willard fund,	100 00
Esther D. Perry fund,	100 00
Osmore A. Bingham fund,	100 00
Thatcher and Hunt fund,	150 00
Hattie M. Hodskins fund,	100 00
•	

Rhobe M. Tottingham fund,	100 00
Emma A. Johnson fund,	100 00
William H. H. Beal fund,	100 00
Wealthea T. Williams fund,	100 00
Mrs. Joseph F. Perry fund,	100 00
Eugene F. Wood fund,	100 00
Norris G. Gurnsey fund,	200 00
Royal H. Porter fund,	100 00
Aurelia A. Willard fund,	100 00
George H. Mead fund,	100 00
Katharine Fiske Leverett fund,	100 00
Mary M. Cooke fund,	100 00
Harriet S. Giffin fund,	100 00
Benjamin F. Sawyer fund,	100 00
Charles A. and Warren P. Chapin fund,	100 00
Maria A. Giffin fund,	500 00
George W. Porter fund,	200 00
Jennie E. Burke fund,	100 00
John D. Proctor fund,	100 00
Julia A. Crosier fund,	100 00
Munro and Fraser fund,	100 00
Maria A. Howes fund,	100 00
Gerould fund,	200 00
Willard M. Brown fund,	100 00
Abbie Towne fund,	100 00
Rufus S. Graves fund,	200 00
Edwin S. Foster fund,	100 00
N. Marietta Chapman fund,	100 00
Joseph Wright fund,	100 00
Jones fund,	150 00
George L. Burdett fund,	200 00
Naney S. Fadish fund,	100 00
Boyd fund,	100 00
Elizabeth R. McCollester fund,	100 00
Mary E. Chamberlain fund,	100 00
Camille Gonyou fund,	400 00

Q 1 Q IIII 6 1	000	00
Gardner C. Hill fund,	300	
Glazier fund,	100	
Hosea Foster fund,	100	
J. W. Barstow fund,	150	
Martha A. Newcomb fund,	100	
Zebina and Rebecca Newell fund,	100	
John Bixby fund,	100	
Herbert B. Viall fund,	200	
Eklund fund,	100	
Elizabeth Harvey Blake fund,	190	00
Charles G. Wilder fund,	100	00
Frances A. Sheldon fund,	100	00
Gertrude E. Cowles fund,	100	00
John E. Kenney fund,	135	00
John R. Wright fund,	100	00
C. L. Roy fund,	100	00
Benjamin F. Wheeler fund,	100	00
Wilbur F. Chandler fund,	100	00
Alma W. Fisher fund,	400	00
Frederick A. Bowen fund,	100	00
Elisha Ayer fund,	100	00
Irvin C. White fund,	200	00
Everetta C. Taft fund,	100	
Peter Connor fund,	200	
Lauretta M. Boies fund,	200	
Sarah H. T. Joslin fund,	100	
Franklin H. Fay fund,	100	
Mary E. Austin fund,	200	
Elizabeth M. Beverstock fund,	200	
Aaron Hall fund,	100	
Franklin Wadsworth fund,	100	
Ralph E. Whitney fund,	100	
Emma E. P. Holland fund,	200	
William H. Preckle fund,	100	
Benjamin F. Allen fund,	300	
	100	
Josiah L. Seward fund,	100	00

Linn E. Drummer fund,	100 00
Luretta M. Bedaw fund,	100 00
Hollis Taft fund,	100 00
Asa Cole fund,	200 00
Albert Kingsbury fund,	100 00
George H. Tilden fund,	100 00
Jude S. Sargent fund,	100 00
John and Flora P. Ruffle fund,	100 00
Charles W. Heaton fund,	200 00
Charles H. Nye fund,	100 00
James H. Bissell fund,	100 00
Kendall C. Scott fund,	100 00
Charles H. Stone fund,	200 00
Mary J. Willson fund,	100 00
J. Whitney Buckminister fund,	200 00
Graves and Jackson fund,	100 00
Charles P. Pitcher fund,	100 00
Isabella B. Merrill fund,	100 00
Albert W. Spaulding fund,	100 00
Anna J. Whitney Marsh fund,	200 00
Grace I. Darling fund,	100 00
Joseph S. Dacota fund,	50 00
Robertson-Beverstock fund,	100 00
Flora M. Pitcher fund,	200 00
Martin-Rix fund,	100 00
George W. Barnes fund,	100 00
Madella Byam Fowler fund,	100 00
Franklin D. Knapp fund,	100 00
Daniel W. Brooks fund,	100 00
Gerould E. Fay fund,	100 00
Frederic S. Crossfield fund,	100 00
Sarah Gordon fund,	200 00
Grace W. Patch fund,	200 00
Manley McClure fund,	100 00
Calvin H. Ellis fund,	200 00
Estella R. Belliveau fund,	100 00
	200 00

Gratia S. Reed fund,	100	00
Ralph J. Holt fund,	100	00
Rebecca T. Wilder fund,	100	00
L. S. Lord fund,	200	00
F. S. Wheeler fund,	100	00
Lora Stratton fund,	100	00
Henry Griffith fund,	100	00
Semira S. Cole fund,	100	00
Edward Cole Aldrich fund,	100	00
Warden fund,	100	00
Israel A. Loveland fund,	100	00
Gertrude M. Starkweather fund,	100	00
Carter-Jones fund,	100	00
Beckley-Corey fund,	100	00
James G. Harvey fund,	100	00
Harriet C. Cone fund,	100	00
Henry W. Hall fund,	100	00
Francis Read fund,	100	00
William H. Hurd fund,	100	00
Ernest L. Stanford fund,	200	00
Milan H. Johnson fund,	100	00
Elmer A. Underwood fund,	100	00
Ebenezer S. Stearns fund,	100	00
Frank C. Aiken fund,	100	00
Herbert Pond fund,	1,000	00
Charles Kingsbury fund,	100	
Edward Joslin fund,	500	00
John Symonds fund,	500	00
Austin A. Ellis fund,	100	00
Thomas B. Fish fund,	100	00
Sylvanus A. Morse fund,	100	00
William P. Carleton fund,	100	00
Nims-Houghton fund,	100	00
Tenney & Baker fund,	100	
Amos Bancroft fund,	100	
Mrs. Henry E. Wright fund,	100	

William A. Clifford fund,	100	00
Elwin E. Gilbert fund,	200	
Cyrus-Piper fund,	100	
Cook-Harrington fund,	200	
C. A. Hyland fund,	200	
Calista Phillips fund,	100	
D. W. Barker fund,	100	
· · · · · · · · · · · · · · · · · · ·	100	
J. H. Speneer fund,	100	
Olin N. Wardwell fund,	100	
Leon E. Wardwell fund,	100	
Martha C. Howes fund,	100	
L. Irene Turner fund,	100	
G. O. and F. E. Shelley fund,	250	
Jennie E. Ball fund,	100	
Walter J. Wheeler fund,	100	
George Burnap fund,	100	
Mary E. Watkins fund,		
Asahel Nims fund,	100 100	
C. S. Blodgett fund,		
Addison L. Parker fund,	100	
Mortimer W. Bond fund,	100	
Rachel C. Woodward fund,	100	
Mary E. S. Beckwith fund,	100	
Charles H. White fund,	100	
Charles H. Holton fund,	100	
Abram and David Goozey fund,	100	
Louis M. Richards fund,	100	
William H. Coy fund,	100	
Hall-Joslin fund,	100	
Albert Webster Howe fund,	500	
Nettie E. Davis fund,	100	
Mary E. Ellis fund,	200	
Ellen S. Heaton fund,	100	
Augusta J. Webster fund,	100	
Stephen Grant fund,	100	
Elijah Blake fund,	100	00

Charles C. Buffum fund,	100 00
Mary R. Hall Library fund,	500 00
Mary R. Hall Charitable fund,	3,000 00
William H. Prentiss fund,	500 00
Robert B. Munsell fund,	100 00
Christina L. Fred fund,	100 00
Willard R. Hale fund,	100 00
Maynard-Heath fund,	100 00
Hattie A. Boyce fund,	200 00
Olive N. Martin fund,	200 00
Susan E. Wright fund,	100 00
Mary J. Barlow fund,	100 00
Walter C. Fassett fund,	100 00
Charles H. White fund,	100 00
Abbie Towne fund,	100 00
Annie H. Wallace fund,	100 00
Luther M. Parker fund,	100 00
Laura B. Beal fund,	150 00
Mary Elizabeth Nims fund,	100 00
Frances Whitney Fisher fund,	200 00
Frank C. Pike fund,	200 00
Caroline C. Bolster fund,	100 00
Jerome E. Wright fund,	100 00
Sarah L. Wood fund,	150 00
Emma C. Bailey fund,	100 00
Margaret Currier fund,	200 00
Lucius L. Allen fund,	100 00
Maria H. Knight fund,	150 00
Dorr and Frost fund,	100 00
Priscilla B. Jones fund,	200 00
Sewall F. Rugg fund,	100 00
Louis A. Nims fund,	150 00
John C. Fairbrother fund,	100 00
Alice Wheeler fund,	200 00
Florence R. Johnson fund,	100 00
Baker fund,	100 00

Harvey Phillips fund,	100	00
Ellen Lang fund,	200	00
Tryphena R. Gustine fund,	200	00
Gordis D. Harris fund,	200	00
Adams, Perkins and Hayward fund,	300	00
Taft and Tyler fund,	100	00
Biall W. Willard fund,	200	00
Elisha W. Willard fund,	100	00
Ann C. Nims fund,	100	00
George H. Eames fund,	200	00
Robert Leveroni fund,	200	00
Frank A. Russell fund,	100	00
Everard C. Willard fund,	100	00
Lizzie M. Pierce fund,	100	00
Ella M. Newell fund,	100	00
James Anthony Oliver fund,	100	00
David Cass fund,	150	00
Emily I. Stearns fund,	100	00
Love C. Jones fund,	200	00
Sarah L. Mann fund,	100	00
William L. Coggins fund,	100	00
Harry S. Woodward fund,	150	00
Ellen A. Woodward funds,	250	00
Griffin fund,	200	00
Caswell I. Hale fund,	100	00
Gilman Carey fund,	100	00
Mary Follansbee fund,	100	00
Rossier fund,	100	00
Prentice W. Carlton fund,	100	00
Frederic A. Faulkner fund,	200	00
George H. Bridgman fund,	200	00
Maria Cummings fund,	200	00
Alice J. Davis fund,	100	00
Josiah H. Carter fund,	100	00
Asa S. & C. M. White fund,	100	
Mary J. Henshaw fund,	100	00

Julia Fay Hyland fund,	100 00
Ellen M. Knowlton fund,	100 00
Lillian Coit Burr fund,	100 00
Laura E .Mason fund,	200 00
Little-Isham fund,	100 00
Lewis Ellis fund,	100 00
Joseph S. Doolittle fund,	200 00
Nehemiah Hart fund,	100 00
Chandler W. Cressey fund,	100 00
Daniel Thompson fund,	100 00
John P. Gay fund,	100 00
Harry L. Houghton fund,	100 00
Charles L. Goodwin fund,	100 00
Charles E. Thomas fund,	100 00
Emma J. Wakefield fund,	100 00
Caroline A. Carr fund,	100 00
Laura E. Mason Memorial fund,	5,362 36
Herbert A. and Alvin W. Davis fund,	100 00
Albert W. Green fund,	200 00
Addie E. Thomas fund,	100 00
Emma F. Low fund,	200 00
Willie A. Dodge fund,	100 00
Gustaf Walstrom fund,	100 00
Murray J. Bliss fund,	200 00
James F. Dodge fund,	100 00
Jennie L. Ellis fund,	100 00
Phoebe Liscord fund,	100 00
Theron Hayward fund,	100 00
Howland-Smith fund,	300 00
Whitney-Russell fund,	100 00
James A. Toof fund,	200 00
Martha Faulkner fund,	250 00
Clara E. Cole fund,	100 00
George L. & Susan C. Ellis fund,	100 00
Wiggett-Read-Allan fund,	100 00

Nettie M. Waldo fund,	100 00
Luella M. Sawyer fund,	100 00
Harriet R. Emmons fund,	200 00
Carrie R. Hill funds,	500 00
Alice M. Hart fund,	100 00
Marcus V. Damon fund,	100 00
Joseph E. Griffith addition to Henry	
Griffith fund,	100 00
Frank E. Baker fund,	200 00
Knapp-Peters fund,	100 00
Carrie M. Nims fund,	200 00
James W. Dodge fund,	500 00
Flavel Beal fund,	200 00
Henry A. Woodburn fund,	100 00
Warren Abbott fund,	100 00

CEMETERY FUNDS FOR INVESTMENT

Paid Trustees of Trust Funds:

I ald Illistees of Illust I dids.	
Elizabeth Wright fund,	500 00
C. J. Woodward fund,	300 00
William H. Pieree fund,	100 00
Kate L. N. Benton fund,	100 00
Milton Blake fund,	100 00
(Iarissa A. Kendall fund,	100 00
Ephraim Foster fund,	100 00
Lucy R. Willard fund,	200 00
Mabel D. Diekson fund,	100 00
Edwards-White fund,	150 00
Emma A. Maynard fund,	200 00
Edwin E. Bagley fund,	100 00
Florence M. Hyde fund,	100 00
Harry N. Aldrich fund,	150 00
James H. O'Brien fund,	100 00
Virgil A. Wright fund,	100 00
Herman W. Farwell fund,	200 00
George W. Sargent fund,	200 00

Ella A. Dort fund,	200	00
Annie M. Goodrich fund,	100	00
John A. Romans fund,	100	00
Frederick B. Pierce fund,	200	00

OTHER TRUST FUNDS INVESTED BY THE CITY

Simmons, Eastburn and Morse Funds,	
(Charitable),	\$1,980 35
Minister fund,	4,698 11
Firemen's Relief Fund,	1,660 77
Ingersoll Library Fund,	893 52
Ladies Park fund,	893 52
Thayer and Chapin fund (Library),	5,000 00
Police Benevolent fund,	1,895 47
George A. Wheelock Forestry Fund,	5,000 00
Mary R. Hall Charitable fund,	3,000 00
Mary R. Hall Library Fund,	500 00
Maria Wakefield Osborne fund (Library),	100 00
Maria A. Giffin, hospital,	1,011 94

\$26,633 68

TRUST FUNDS INVESTED BY THE TRUSTEES OF KEENE PUBLIC LIBRARY

Julia B. Thayer fund,

\$10,000 00

EXTRACT FROM WILL OF JULIA B. THAYER

"I give and bequeath to the trustees of the Thayer Library building at Keene, New Hampshire, the sum of ten thousand dollars, the income thereof to be used by said trustees for the maintenance of said library or for the care and maintenance of said library building as said trustees shall in their discretion deem best."

TRUST FUNDS IN HANDS OF THE CITY OF KEENE FOR A PUBLIC LIBRARY BUILDING OR FOR FURNISHING THE SAME

Henry O. Coolidge fund, \$23,556 63
John Symonds fund, (see further trustee's report), 13,938 78

\$37,495 41

1,000 00

See 17th Annual Report, pages 28-31; and 29th Annual Report, pages 59, 60. See also Chapter 292, Laws of 1909.

JOHN A. DRUMMER BEQUEST

The John A. Drummer Charitable fund comprises 135 acres of pasture and woodland, accepted in trust by the city councils, April 1, 1920, the income to be divided among the poor of Keene the same as the income from the Simmons, Eastburn and Morse funds are divided. Under the care and direction of the Park Commissioner and Board of Mayor and Aldermen.

SECURITIES IN WHICH TRUST FUNDS ARE INVESTED LIBRARY BOOK FUNDS

Thayer and Chapin fund, city of New Bedford,		
Mass., bond,	\$5,000	00
Mary R. Hall fund, Victory Loan bonds,	500	00
Ingersoll fund, Cheshire County Savings Bank, book		
No. 1451,	893	52
Maria Wakefield Osborne fund, Cheshire County		
Savings Bank, book No. 5488,	100	00
CHARITABLE AND IMPROVEMENT FUNDS		
Simmons, Eastburn and Morse fund, Keene Savings		
Bank, book No. 2053,	\$980	35
Simmons, Eastburn and Morse fund, Cheshire Coun-		

ty Savings Bank, book No. 3539,

ANNUAL REPORT

Minister fund, Keene Savings Bank, book No. 2008,	3,421	73
Minister fund, Cheshire County Savings Bank, book		• •
No. 3538,	1,276	38
Firemen's Relief fund, Keene Savings Bank, book	:	
No. 1951,	1,660	77
Police Benevolent fund, Keene Savings Bank, book		4.77
No. 1872, Ingersoll Ladies' Wildwood Park fund, Cheshire	1,895	47
County Savings Bank, book No. 1455,	893	52
Mary R. Hall Charitable fund, town of Amesbury.		02
Mass., bond,	3,000	00
George Alexander Wheelock Forestry fund, Chica-		
go, Burlington and Quincy, and Northern Pa-		
cific Great Northern bonds, 4 per cent,	5,000	00
Marie A. Giffin Elliot City Hospital fund, Cheshire County Savings Bank, Book No.		
20603, \$1,000 00)	
Keene Savings Bank, book No. 7409, 11 94		
,	-	
	\$1,011	94
Charles A. Jones Band Fund, Cheshire County Sav-		
ings Bank, Book No. 21282,	\$1,000	00
TRUST FUNDS IN HANDS OF TRUSTEES		
Total Cemetery Funds,	\$70,641	30
Other Funds,	27,633	
Coolidge Fund,	23,556	
	\$121,831	
John Symonds Fund, City Treasurer, Trustee,	13,938	78
Total Trust Funds, under municipal care,	\$135,770	39

REPORT OF TRUSTEES OF TRUST FUNDS

To the Auditor of the City of Keene:

The Board of Trustees of Trust Funds submit the following report of the receipts and expenditures for the year ending December 1st, 1928.

A detailed statement of the securities held by them on December 1st, 1928 and the particular Trust to which they belong, appears on other pages of this report.

Respectfully submitted, W. R. PORTER, W. L. MASON,

Trustees.

RECEIPT		
Clement J. Woodward Fund,	\$300	00
Elizabeth Wright Fund,	500	00
Wesley H. Wheeler Fund, Liberty Bonds		
sold,	100	00
Elmer A. Underwood Fund, Liberty		
Bonds sold,	100	00
Ebenezer S. Stearns Fund, Liberty		
Bonds sold,	100	00
Ernest L. Stanford Fund, Liberty Bonds		
sold,	200	00
William H. Pierce Fund,	100	00
Kate L. Nims Benton Fund,	100	00
Milton Blake Fund,	100	00
Clarissa A. Kendall Fund,	100	00
Ephraim Foster Fund,	100	00
Lucy R. Willard Fund,	200	00
Mabel D. Dickson Fund,	100	00
Edwards-White Fund,	150	00

Emma A. Maynard Fund,	200	00
Florence M. Hyde Fund,	100	00
Edwin E. Bagley Fund,	100	00
James H. O'Brien Fund,	100	00
Virgil A. Wright Fund,	100	00
Harry N. Aldrich Fund,	150	00
Herman W. Farwell Fund,	200	00
George W. Sargent Fund,	200	00
Ella A. Dort Fund,	200	00
Charles A. Jones Band Fund,	1,000	00
Anne Goodrich Fund,	100	00
John A. Romans Fund,	100	00
Witham Fund Liberty Bonds sold,	100	00
Frederick B. Pierce Fund,	200	00
Henry E. Wright Fund Lib. Bonds sold,	100	00
Interest Simmons & Eastburn Charitable		
Fund,	85	09
Maria A. Giffin Hospital Fund,	41	69
Interest Ingersoll Ladies Park Fund,	40	62
Interest Ingersoll Library Fund,	40	62
Interest Mary R. Hall Library Fund,	22	74
Interest Mary R. Hall Charitable Fund,	127	50
Interest George A. Wheelock Forestry Fund,	, 309	10
Interest Maria W. Osborn Library Fund,	4	54
Interest H. O. Coolidge Library Fund,	160	00
Interest Lucretia Tilton Cemetery Fund,	45	00
Interest Anna C. Morse Cemetery Fund,	22	50
Interest Ministers Fund,	196	28
Interest Keene Savings Bank, various		
Cemetery funds,	1,141	65
Interest Cheshire County Savings Bank		
various Cemetery funds,	1,618	30
Interest Liberty Bonds, various Cem-		
etery Funds,	61	63

DISBURSEMENTS

Cemetery Funds deposited in Keene Sav-	,	
ings Bank,	\$1,700 0	0
Cemetery Funds deposited in Cheshire		
County Savings Bank,	2,500 0	0
Charles A. Jones Band Fund deposited in		
Cheshire County Savings Bank,	1,000 0	0
Paid City Treasurer for distribution in		
accordance with the provisions of		
Trust Funds,	3,917 20	6

\$9,117 26

PROPERTY BELONGING TO THE CITY

City water works, including water mains pipe lines, permanent equipment and		
lands at Echo Lake, Beech Hill and		
	648,000	00
,	,	
Water Works, stock, tools, trucks, etc.,	6,000	
City hall building and lot,	150,000	00
Building and Elliot land, rear of city	0	0.0
hall,	25,000	
Thayer Library building and lot,	30,000	
Fire department property,	14,000	
Fire station, land and buildings,	50,000	00
Highway department property,	42,401	00
City pasture and incinerator,	8,000	00
Stone quarry and land,	1,000	00
Merchant gravel bank,	600	00
Wheelock park,	10,000	00
Robin Hood forest,	5,000	00
Children's wood,	300	
Minister wood lot,	600	00
Ladies park,	5,000	00
Thayer lot,	1,500	
Gravel bank, off Main Street,	100	
Gravel bank, lower Main Street,	3,000	
Dinsmoor Woods, Five-Mile Square	0,000	00
Drive,	2,500	٥٥
•	2,000	00
Faulkner & Colony Mfg. Co., gift,	9.000	00
Five-Mile Drive,	2,000	
Fuller Park,	10,000	00
•		

Total, \$1,015,001 00

PROPERTY BELONGING TO THE CITY OF KEENE IN ROXBURY, NELSON AND HARRISVILLE

Description	Value
S. A. Nason and R. S. Frost,	\$8,125 00
Aqueducts and reservoirs,	17 ,500 00
Part of Brown farm,	875 00
Wadsworth and Banks land,	10,000 00
Edward Cota farm,	2,500 00
Sipson land,	125 00
Buckminster land,	750 00
Munsell land,	188 00
Mark and Dakin land,	875 00
Kirk land,	500 00
Dakin land and building,	250 00
Clark land, Nason stone ledge,	1,625 00
Almon Woodward farm,	1,300 00
Flint land,	550 00
Clark and Nason land,	100 00
Bridge and Carpenter stone ledge,	2,050 00
Thayer lot,	1, 500 00
Davis lot,	750 00
Rolf lot,	750 00
Rolf lot,	1,500 00

\$51,813 00

PROPERTY BELONGING TO UNION SCHOOL DISTRICT

The area of lots and valuation of lands and school houses in the City of Keene, belonging to Union School District, is as follows:

TOTTO WB.			
	Area of Lot	Va	luation
	Square Feet	Land	Buildings
High school,	73,500	\$19,500.00	\$250,000.00
Junior High school,	28,400	6,100.00	60,000.00
Tilden school,	19,850	625.00	36,000.00
Fuller school,	14,850	300.00	4,000.00
North Washington school,	22,675	470.00	3,000.00
Roosevelt school,	64,500	3,000.00	50,000.00
Washington school,	61,235	7,275.00	20,000.00
Franklin school,			20,000 00
Lincoln school,	32,080	900.00	40,000.00
Wheelock school,	59,020	1,500.00	40,000.00
Symonds school,	215,000	\$8,500.00	\$70,000.00
Cleveland school,	2,100	525.00	5,000.00
Surburban school buildings	S,		15,300.00
	593,210	\$48,695.00	\$613,300.00

Total area, 378,210 square feet or 8.7 acres.

Total valuation:

Lands, \$48,695.00 Buildings, 613,300.00

Total valuation, \$661,995.00

BONDED INDEBTEDNESS OF UNION SCHOOL DISTRICT

ROOSEVELT SCHOOL BUILDING BONDS, LOAN OF 1921

Due	Rate of Interest	Amount	Due
1929	5 per cent	\$5,000	00
1930		5,000	00
1931	4.6	5,000	00

\$15,000 00

UNION SCHOOL DISTRICT, KEENE, N. H., HIGH SCHOOL BONDS, LOAN OF 1924

Due	Rate of Interest	Amount Due
1929	$4\frac{1}{4}$ per cent	\$10,000 00
1930	66	10,000 00
1931	6.6	10,000 00
1932	4.6	10,000 00
1933	6.6	10,000 00
1934	"	10,000 00

\$60,000 00

UNION SCHOOL DISTRICT, KEENE, N. H., LINCOLN SCHOOL BONDS, LOAN OF 1925

Due	Rate of Interest	Amount Due
1929	4½ per cent	\$5,000 00

\$5,000 00

UNION SCHOOL DISTRICT, KEENE, N. H., TILDEN SCHOOL ADDITION AND WEST KEENE SCHOOL

LOAN OF 1927

Due	Rate Of Interest	Amount Due
1929	$4\frac{1}{4}$ per cent	\$13,000 00
1930	6.6	13,000 00
1931	66	13,000 00
1932	66	13,000 00
1933	6.6	13,000 00
1934	6.6	13,000 00

\$78,000 00

Total bonded indebtedness of Union School District,

\$158,000 00

COOLIDGE LOT NOTE, \$19,500.00.

In favor of City of Keene, dated October 2, 1911, due October 1, 1961, interest at 3½ per cent, payable April 1st and October 1st.

TAX ASSESSMENT FOR 1928

Valuation of the city, real estate, etc.	\$20,517,222.00
Exemption except as to state and county tax	
Value of polls	14,520.00
Tax assessed for the year (rate of taxation \$2.35 per \$100)	
State tax	46,662.40
County tax	29,940.43
City tax	200,000.00
Union School District tax	221,287.00
Increase in valuation	1,518,922.00

Polls, Valuation and Taxes Assessed from 1874 to 1928 Inclusive

Taxes	Additional in C. S. D. per \$100.	Additional in U. S. D. per \$100	Rate of taxation per \$100	Valuation	No. Polls	Year
\$61,065.		\$0.04	\$1.36	\$4,298,386,00	1919	1874
67,354.		.28	1.12	4,676,117.00	1789	1875
07,334.		.20				1075
72,341		.25	1.00	5,737,350.00	1813	1876
75,961		.30	1.08	4,852,664.00	1842	1877
75,639.		.30	1.10	5,366,918.00	1815	1878
62.521.3		.22	.83	5.081,876.00	1717	1879
62,521.8 60,758.	1	.02	1.00	5,757,752.00	1802	1880
70,601.4		03	1.09	5,671,628.00	1842	1881
67,430,		.03 .04	1.05	5,849,418.00	1900	1882
73,909.		.05	1.15	5,936,182.00	1908	1883
		.03	1.15	5,930,162.00	1795	1884
72,281.	1	.03		5,922,043.00		
72,910.0		.12	1.10	5,849,292.00	1869	1885
77.764.		.13	1.15	5,938,529.00	1845	1886
70,894.0			1.15	5,950,922.00	1961	1887
80,105.8	\$0.06	.075	1.20	6,089,996.00	1999	1888
81,688.	.05	.10	1.20	6,096,732.00	2075	1889
91,870.9	.08	.16	1.30	6,117,404.00	2046	1890
84,153.	.08	.095	1.25	6,051,111.00	2126	1891
86.895.9	.02	.125	1.25	6,156,366.00	2027	1892
						1893
89,400.9	.05	.14	1.25	6,259,608.00	2051	
82,235.0	.03	.085	1.25	6,280,468.00	2032	1894
83,393.	.10	.15	1.15	6,223,142.00	2090	1895
99,341.9	.06	.175	1.35	6,293,686.00	2173	1896
96,434.7	.025	.145	1.35	6,266,894.00	2173	1897
96,699.4		.145	1.35	6,283,854.00	2274	1898
95,775.8	.05	.125	1.35	6,285,466.00	2276	1899
102,363.2		.18	1.40	6,305,182.00	2297	1900
103,314.9		.17	1.40	6,392,250,00	2415	1901
109,777.2	.01	.18		6,537,616,00	2505	1902
110,731.	.01	-10	1.45	6,604,180,00	2471	1903
		.18	1.45			1903
107,722.8		(1.55	6,949.862.00	2454	
108,820.4			1.55	7,020,671.00	2502	1905
114,659.3		i	1.60	7,166,210,00	2541	1906
122,564.5			1.70	7,209,682.00	2565	1907
124,392.3			1.70	7,317,197.00	2584	1908
147,805.7		1	2.00	7,390,288.00	2679	1909
130,763.2			1.70	7,691,954.00	2721	1910
136,482.2	i	1	1.70	8,028,369.00	2751	1911
151,155.2	1		1.65	9,160,926.00	2859	1912
176,871,1		i	1.75	10,106,925.00	2929	1913
175,014.1	× \$2.00)	(Poll ta	1.70	9,965,704.00	2847	1914
185,922.4	(\$2.00)	(1011 ta	1.80	10,017,694.00	2802	1915
	- 66	44 44				1916
201,967.6		66 6	1.90	10,337,630.00	2776	
204,417.6		"	1.80	11,000.150.00	2912	1917
238,078.3			2.05	11,286,824.00	2963	1918
285.633.6	po.00	66 6	2.40	11,495,050.00	2772	1919
338,558.8	5.00	46 6	2.60	12,262,025.00	2997	1920
363,089.3	5.00	66 6	2.55	12,885,876.00	6313	1921
418,467.8	5.00	66 6	2.30	16,613,724.00	6632	1922
404,592.7	5,00	66 61	2.25	16,024,706.00	6736	1923
404,658.3	5.00	46 6	2.22	16,295,074.00	6457	1924
707,030.0	3.00	anldia	4.44	10,255,074.00	0737	1724
464 729 0		soldiers	256	17 020 526 00	6591	1925
464,738.9		(Poll tag	2.56	17,039,526.00		
478,125.6	402.00		2.50	18,224,840.00	6728	1926
488,347.2	\$2.00		2.45	18,988,300.00	7146	1927
504,945.8	\$2.00	66 66	2.35	20,517,222.00	7260	1928

ESTIMATED EXPENSES FOR 1929

To the City Councils:

The Joint Standing Committee on Finance presents the following estimates of the amounts necessary to be raised for the year 1929.

the year 1929.				
Ordinary city charges,		:	\$21,000	00
Highway Department				
General maintenance,	\$24,000			
Permanent cement improvement,	36,000	00		
Oil and Tar treatment,	10,000	00		
Patrol maintenance,	8,000	00		
Permanent improvement of bridges,	2,000	00		
Cement sidewalks,	5,000	00		
New equipment,	10,000	00		
Street cleaning,	3,300	00		
Snow removal,	3,000	00		
Street signs,	250	00		
Zone painting,	600	00		
Care of trees,	1,000	00		
Rubbish collection,	500	00		
Incinerator,	1,000	00		
New sidewalks,	1,000	00		
Engineering,	1,250	00		
Fire Department	-	\$	106,900	00
Maintenance,	19,900	00		
Inspection,	100			
		-	20,000	00
Dell's Description			20,000	
Police Department,			18,000	
Street lighting,			18,120	00

Drain Department Maintenance and Construction, Health activities and recreation Health department, Aid to Elliot Community Hospital, Aid to Keene District or Visiting Nurse Association, Public parks, Public play grounds, Overseer of poor City paupers, Aid to soldiers and their families, Cemetery Department, Patriotic observances Memorial Day, Fourth of July, Reforesting watershed, Payments on indebtedness Cement Highway Loan of 1928, Arlington Water notes, Highway construction, loan of 1926, Water improvement, notes loan of 1924, 14,000 00 7,100 00 8,000 00 4,000 00 8,300 00 8,300 00 600 00 4,000 00 2,000 00 2,000 00 1,000 00 2,000 00 2,500 00 2,500 00 2,500 00 2,500 00 400 00	Public Library Maintenance, Books,	6,000 (1,100 (
Drain Department 8,000 00 Health activities and recreation 1,500 00 Health department, 4,000 00 Aid to Elliot Community Hospital, 4,000 00 Aid to Keene District or Visiting 1,500 00 Nurse Association, 500 00 Public parks, 500 00 Public play grounds, 800 00 Overseer of poor 4,000 00 City paupers, 4,000 00 Aid to soldiers and their families, 5,000 00 Patriotic observances 300 00 Memorial Day, 300 00 Fourth of July, 300 00 Reforesting watershed, 400 00 Payments on indebtedness 600 00 Cement Highway Loan of 1928, 11,000 00 Arlington Water notes, 2,500 00 Highway construction, loan of 1925, 2,000 00 Fire Station, loan of 1926, 2,500 00 Water improvement, notes loan of 4,000 00	-				0.0
Maintenance and Construction, 8,000 00 Health activities and recreation 1,500 00 Health department, 4,000 00 Aid to Elliot Community Hospital, 4,000 00 Aid to Keene District or Visiting 1,500 00 Nurse Association, 500 00 Public parks, 500 00 Public play grounds, 800 00 Overseer of poor 4,000 00 City paupers, 4,000 00 Aid to soldiers and their families, 5,000 00 Cemetery Department, 2,000 00 Patriotic observances 300 00 Memorial Day, 300 00 Fourth of July, 300 00 Reforesting watershed, 400 00 Payments on indebtedness 600 00 Cement Highway Loan of 1928, 11,000 00 Arlington Water notes, 2,500 00 Highway construction, loan of 1925, 2,000 00 Fire Station, loan of 1926, 2,500 00 Water improvement, notes loan of 400 00	Duain Department			7,100	00
Health activities and recreation Health department, 1,500 00 Aid to Elliot Community Hospital, 4,000 00 Aid to Keene District or Visiting Nurse Association, 1,500 00 Public parks, 500 00 Public play grounds, 800 00 8,300 00	*			8.000	00
Aid to Elliot Community Hospital, Aid to Keene District or Visiting Nurse Association, Public parks, Public play grounds, Overseer of poor City paupers, Aid to soldiers and their families, Cemetery Department, Patriotic observances Memorial Day, Fourth of July, Reforesting watershed, Payments on indebtedness Cement Highway Loan of 1928, Arlington Water notes, Highway construction, loan of 1922, County property note of 1925, Fire Station, loan of 1926, Water improvement, notes loan of				-,	-
Aid to Keene District or Visiting Nurse Association, Public parks, Public play grounds, 800 00 Overseer of poor City paupers, Aid to soldiers and their families, Cemetery Department, Patriotic observances Memorial Day, Fourth of July, Reforesting watershed, Payments on indebtedness Cement Highway Loan of 1928, Arlington Water notes, Highway construction, loan of 1922, County property note of 1925, Fire Station, loan of 1926, Water improvement, notes loan of					
Nurse Association, Public parks, Public play grounds, Source Public play grounds, Source Source Public play grounds, Source S		4,000	00		
Public parks, Public play grounds, 8,300 00 Overseer of poor City paupers, Aid to soldiers and their families, Aid to soldiers and their families, Cemetery Department, Patriotic observances Memorial Day, Fourth of July, 300 00 Reforesting watershed, Payments on indebtedness Cement Highway Loan of 1928, Arlington Water notes, Highway construction, loan of 1922, County property note of 1925, Fire Station, loan of 1926, Water improvement, notes loan of	=	1 700	0.0		
Public play grounds, 800 00 Overseer of poor	·				
Overseer of poor	* / /				
Overseer of poor	r dono play grounds,				
City paupers, Aid to soldiers and their families, Aid to soldiers and their families, Cemetery Department, Patriotic observances Memorial Day, Fourth of July, 300 00 Reforesting watershed, Payments on indebtedness Cement Highway Loan of 1928, Arlington Water notes, Highway construction, loan of 1922, County property note of 1925, Fire Station, loan of 1926, Water improvement, notes loan of				8,300	00
Aid to soldiers and their families, 1,000 00 Cemetery Department, 2,000 00 Patriotic observances Memorial Day, 300 00 Fourth of July, 300 00 Reforesting watershed, 400 00 Payments on indebtedness Cement Highway Loan of 1928, 11,000 00 Arlington Water notes, 2,500 00 Highway construction, loan of 1922, 2,500 00 County property note of 1925, 2,000 00 Fire Station, loan of 1926, 2,500 00 Water improvement, notes loan of	Overseer of poor				
Cemetery Department, 2,000 00 Patriotic observances Memorial Day, 300 00 Fourth of July, 300 00 Reforesting watershed, 400 00 Payments on indebtedness Cement Highway Loan of 1928, 11,000 00 Arlington Water notes, 2,500 00 Highway construction, loan of 1922, 2,500 00 County property note of 1925, 2,000 00 Fire Station, loan of 1926, 2,500 00 Water improvement, notes loan of					
Cemetery Department, 2,000 00 Patriotic observances 300 00 Memorial Day, 300 00 Fourth of July, 300 00 Reforesting watershed, 600 00 Payments on indebtedness 400 00 Cement Highway Loan of 1928, 11,000 00 Arlington Water notes, 2,500 00 Highway construction, loan of 1922, 2,500 00 County property note of 1925, 2,000 00 Fire Station, loan of 1926, 2,500 00 Water improvement, notes loan of 300 00	Aid to soldiers and their families,	1,000	00		
Cemetery Department, 2,000 00 Patriotic observances 300 00 Memorial Day, 300 00 Fourth of July, 300 00 Reforesting watershed, 600 00 Payments on indebtedness 400 00 Cement Highway Loan of 1928, 11,000 00 Arlington Water notes, 2,500 00 Highway construction, loan of 1922, 2,500 00 County property note of 1925, 2,000 00 Fire Station, loan of 1926, 2,500 00 Water improvement, notes loan of 300 00				5,000	00
Patriotic observances Memorial Day, Fourth of July, 300 00 Reforesting watershed, Payments on indebtedness Cement Highway Loan of 1928, Arlington Water notes, Highway construction, loan of 1922, County property note of 1925, Fire Station, loan of 1926, Water improvement, notes loan of	Cemetery Department				
Fourth of July, 300 00 Reforesting watershed, 400 00 Reforesting watershed, 400 00 Payments on indebtedness Cement Highway Loan of 1928, 11,000 00 Arlington Water notes, 2,500 00 Highway construction, loan of 1922, 2,500 00 County property note of 1925, 2,000 00 Fire Station, loan of 1926, 2,500 00 Water improvement, notes loan of				2,000	
Reforesting watershed, Payments on indebtedness Cement Highway Loan of 1928, Arlington Water notes, Highway construction, loan of 1922, County property note of 1925, Fire Station, loan of 1926, Water improvement, notes loan of	Memorial Day,	300	00		
Reforesting watershed, Payments on indebtedness Cement Highway Loan of 1928, 11,000 00 Arlington Water notes, 2,500 00 Highway construction, loan of 1922, 2,500 00 County property note of 1925, 2,000 00 Fire Station, loan of 1926, 2,500 00 Water improvement, notes loan of	Fourth of July,	300	00		
Reforesting watershed, Payments on indebtedness Cement Highway Loan of 1928, 11,000 00 Arlington Water notes, 2,500 00 Highway construction, loan of 1922, 2,500 00 County property note of 1925, 2,000 00 Fire Station, loan of 1926, 2,500 00 Water improvement, notes loan of			_		
Payments on indebtedness Cement Highway Loan of 1928, 11,000 00 Arlington Water notes, 2,500 00 Highway construction, loan of 1922, 2,500 00 County property note of 1925, 2,000 00 Fire Station, loan of 1926, 2,500 00 Water improvement, notes loan of					
Cement Highway Loan of 1928, 11,000 00 Arlington Water notes, 2,500 00 Highway construction, loan of 1922, 2,500 00 County property note of 1925, 2,000 00 Fire Station, loan of 1926, 2,500 00 Water improvement, notes loan of	,			400	00
Arlington Water notes, 2,500 00 Highway construction, loan of 1922, 2,500 00 County property note of 1925, 2,000 00 Fire Station, loan of 1926, 2,500 00 Water improvement, notes loan of	v	11 000	00		
Highway construction, loan of 1922, 2,500 00 County property note of 1925, 2,000 00 Fire Station, loan of 1926, 2,500 00 Water improvement, notes loan of					
County property note of 1925, 2,000 00 Fire Station, loan of 1926, 2,500 00 Water improvement, notes loan of					
Water improvement, notes loan of					
		2,500	00		
1924, 14,000 00	- · · · · · · · · · · · · · · · · · · ·				
	1924,	14,000	00		

\$263,485 00

Memorial annuity,	450	00	
			34,950 00
Interest on indebtedness			
Cement Highway Loan of 1928,	7,012	50	
Arlington water notes,	212	50	
Highway construction, loan of 1922,	425	00	
County property, note of 1925,	450	00	
Fire Station, loan of 1926,	850	00	
Water improvement, notes of 1924,	4,165	00	
			13,115 00
		_	

And respectfully recommends that the sum of \$210,000.00 be raised by taxation.

ARTHUR R. JONES, Mayor.
ROGER W. GOODNOW, Alderman.
WILLIAM F. BARRETT, Councilman.
LEON E. BEAL, Councilman.
Joint Standing Committee on Finance.

REPORT OF CITY TREASURER

December 1st, 1928.

To the Honorable Board of Aldermen:-

I hand you herewith my report as Treasurer of the City of Keene for the term beginning December 1st, 1927 and ending December 1st, 1928.

RECEIPTS

Balanee on hand December 1st, 1927,	\$119,780 69
B. A. Powers, Collector, taxes 1928,	384,168 81
B. A. Powers, Collector, taxes 1927,	82,371 51
B. A. Powers, Collector, taxes 1926,	3,433 45
B. A. Powers, Collector, taxes 1925,	471 44
B. A. Powers, Collector, taxes 1924,	323 94
B. A. Powers, Collector, taxes 1923,	300 30
B. A. Powers, Collector, taxes 1922,	21 00
B. A. Powers, Collector, taxes 1921,	22 00
B. A. Powers, Collector, water,	48,088 19
B. A. Powers, Collector, auto permits,	25,223 15
F. H. Whiteomb, City Clerk,	7,715 85
Bessie H. White, Supt. Cemeteries,	5,063 36
Arthur A. Wallace, Supt. Highways,	12,505 30
P. F. Babbidge, Supt. Water Works,	5,396 79
C. S. Wright, City Messenger,	1,825 00
M. L. Saxton, Librarian,	715 24
Fred C. Nims, Health Officer,	3,942 20
E. B. Riley, Chief Fire Dept.,	230 00
P. H. Faulkner, Clerk,	105 00
W. H. Philbrick, Police Dept.,	1,389 87
Don J. Williams, Clerk,	3,158 78
W. R. Porter, City Treasurer,	469,779 47
R. T. Kingsbury, Park Dept.,	154 00

T. J. Locke, Old Books and Papers sold,	5 50
R. H. Clark, Plumbers License,	7 00
	\$1,176,197 84
DISBURSEMENTS	
City Orders Paid,	\$1,125,696 02

Balances on hand December 1st, 1928,

ANNUAL REPORT

\$1,176,197 84

50,501 82

351

W. R. PORTER, Treasurer.

REPORT OF TRUSTEES OF JOHN SYMONDS FUND

To the Honorable Mayor and City Councils:-

I herewith submit a list of the securities and investments and receipts and disbursements of the John Symonds Fund as of December 1st, 1928.

ASSETS

Cash on hand December 1st, 1928,	\$211	81
Cheshire County Savings Bank,	2,500	00
Cheshire County Savings Bank,	2,150	00
Keene Savings Bank,	5,576	97
\$1,000. Boston & Albany R. R. Co. Bond,	1,000	00
J. P. Rust mortgage 5% note,	2,500	00

\$13,938 78

RECEIPTS

Cash on hand December 1st, 1927,	\$184	50
\$1,000. Second Liberty Loan Bond,	1,000	00
Interest on J. P. Rust note,	125	00
Interest on Boston & Albany R. R. Co. bond	l, 40	00
\$2,400. Third Liberty Loan Bonds sold,	2,400	00
Interest on \$2,400. Third Liberty Loan		
Bond,	102	00
Interest on J. P. Rust note,	62	50
Interest on Cheshire County Savings		
Bank Book,	97	81

\$4,011 81

LESS DISBURSEMENTS

Deposited in Cheshire County

Savings Bank, \$2,500 00

Deposited in Keene Savings

Bank, 1,300 00

\$3,800 **Q0**

Balance December 1, 1928,

\$211 81

W. R. PORTER, Trustees.



WATER WORKS, SEWERS AND DRAINS

SUPERINTENDENT

PAUL F. BABBIDGE

Residence, 70 Court St. Office, City Hall

Telephone call, 225 Telephone call, 1053

Assistant Superintendent, John A. Denison Residence, Warren Block, Telephone call, 1239-Y

ITEMS OF INTEREST

The Keene Water Works were established and have been extended from time to time by authority of a charter from the legislature of New Hampshire, granted July 3, 1861, and amendments thereto dated June 24, 1868.

The first contract was made with the Patent Water and Gas Pipe Co., of New Jersey, September 3, 1868.

Water was let into the system November, 1869.

1872.

Beech Hill reservoir was built and connected with the system.

1882.

The Waring system of sewers was adopted and turned over to the city in 1883.

1886

The Roxbury supply was brought into the city via Beech Hill.

1890.

The first meters were installed.

1891.

Ten and one-half miles of cement lined pipe were replaced with cast iron. There remains in service (1916) 7,047 feet in Court Street, 400 in Roxbury Street, and 186 in West Street.

1902.

Additional water from Roxbury was brought into the city via South Keene.

1908.

The Board of Water Commissioners was abolished by the City Councils.

1910.

The dam at Echo Lake was rebuilt, raising the water in the lake six feet.

1914.

The meter system was adopted and all services ordered metered.

1917.

Guards maintained at Echo Lake for three months.

1924.

By vote of the City Councils two filters and a storage reservoir were authorized. One filter and reservoir on Beech Hill and one filter at the stone dam.

1925.

The Beech Hill filter and reservoir was completed and water turned into City October 7, increasing the pressure about twenty-five pounds.

An Altitude Valve was placed in the Court Street main thereby eliminating all waste and reducing the pressure in the old cement lined pipe.

The stone dam filter was completed and water turned on December 9th.

1927.

The 12 inch main pipe from the Stone dam to Eastern Avenue was cleaned, about 14,500 ft. and 3,000 ft. of 8 inch, increasing the capacity 700,000 to 800,000 gals. daily.

1928.

1,300 tons of sand was placed in the Stone dam and Beech Hill Filters.

ALTITUDES OF THE LAKES, DAMS AND PIPE LINES OF THE KEENE WATER WORKS

	Feet
Railroad crossing at Main Street,	483
Gauge in water office,	499
West Keene,	5 05
South Keene,	560
North Keene,	557
Stone dam,	73 8
Quarry dam,	1,017
Pipe top of Beech Hill,	866
Echo Lake,	1,327
Sylvan Lake,	640
Beech Hill reservoir,	597
New reservoir,	69 8

SUPERINTENDENT'S REPORT

To His Honor the Mayor, and City Councils:

Reported December 1, 1927,

Additions to December 1, 1928

Gentlemen:—I herewith submit the fifty-ninth annual report of the Water Department, the forty-fifth annual report of the Sewer Department; the thirty-first annual report of the Drain Department and the fourteenth annual report of the Meter Department for the year ending December 1, 1928.

WATER DEPARTMENT

SERVICE PIPES

2,844

70

Additions to December 1, 1320,		•	U
Whole number December 1, 1928,		2,91	4
FINANCIAL			
Balance brought forward,	\$16,065	90	
Assessments,	48,088	19	
Appropriated,	22,628	92	
Rent,	100	00	
Town of Roxbury,	590	00	
Cash, labor and stock,	5,396	7 9	
			0
WATER			
Paid out,		\$81,009 8	5
Office and shop,	\$3,407	36	
General repairs,	3,770	42	
Extensions,	8,157		
Sewers,	5,954	45	
Meters,	4,816		
Services,	3,826		

Yard,	320	00
Trucks,	3,250	82
Garage,	124	55
Echo Lake,	60	40
Quarry dam road,	150	00
Stone dam filter,	2,585	15
Stone dam road and man holes,	315	00
Beech hill filters,	1,000	73
Beech hill road,	75	00
Pumps,	176	98
Hydrants and Gates,	1,680	24
Boiler,	87	23
Taxes,	353	87
Bonds and interest,	21,578	75
Cement Roads,	10,954	57
Sand in filters,	4,388	07
Clearing land,	978	84
Cleaning pipe,	2,997	10

	\$81,009	85
Balance forward,	11,859	95
Assessments unpaid,	2,744	50
Bills receivable,	2,528	12

WATER LOAN 1924

1929	September 1	41/4%,	\$14,000 00
1930	"	"	14,000 00
1931	"	44	14,000 00
1932	"	66	14,000 00
1933	6.6	"	14,000 00
1934	"	66	14,000 00
1935	"	"	14,000 00

WATER LOAN 1927

	WAIDN DOAN 1921				
1929	November 29 $4\frac{1}{4}\%$,	\$2,500	00		
1930	"	2,500	00		
10.50		_,000			
	_				
				\$5,000	
Total	Water Works Debt,		\$	103,000	00
	WATER PIPE LAID IN	1928			
	COURT STREET HYDRAN	TV			
Stock,		\$228	20		
Labor,		104			
Labor,		104	20		
	~~				
				\$332	45
	CEDAR STREET				
Stock,		\$882	90		
Labor,		269	50		
				ф1 15O	40
				\$1,152	40
04 - 1-	CONE STREET	6110	00		
Stock,		\$119			
Labor,	,	50	75		
	_				
				\$169	75
	NEEDLE STREET			4	
Stock,		\$857	00		
Labor.		255			
Labor		200	UU		
	-				
				\$1,112	85
	SPEAKER STREET				
Stock,		\$154	10		
Labor,		73	93		
•					
				\$22 8	09
	CADEN OFFICE			\$440	03
Stool	CADEY STREET	Φ4Ω	00		
Stock,		\$49			
Labor	,	18	92		
	_				
				\$68	84
				•	

ANNUAL REP	O	RT	
------------	---	----	--

363

Stock, \$544 50 241 75 Labor,

\$786 25

WHEELOCK STREET

Stock, \$233 00 Labor, 114 54

\$347 54

JUNE STREET

Stock, \$185 50 Labor, 136 25

\$321 75

ROXBURY STREET

Stock, \$280 28 Labor, 57 00

\$337 28

CITY HALL

Stock, \$144 90 Labor, 37 00

> \$181 90 MAIN

Stock,

\$125 60 Labor, 60 60

\$186 20

EAGLE COURT

Stock, \$458 15 Labor, 275 12

\$733 27

CITY OF KEENE

Stock, Labor,	BELMONT AVENUE	\$729 331			
Stock, Labor,	NELSON STREET	\$311 119		\$1,060	90
Stock, Labor,	RALSTON STREET	\$128 24	65 00	\$430	18
Stock, Labor,	HANCOCK STREET	\$244 111		\$152	65
Cost of extensions, I		\$8,157 403,065		\$3 55	57
Cost of reconstruction Cost of filters, 1928, Reported Dec. 1, 192	n Dec. 1, 1928,	\$390 147,372	00	98,148	
				147,762	25
Total cost of works D	ec. 1, 1928,		\$	657,134	14
Sand, Freight, Labor and trucks,	SAND FOR FILTERS	\$1,821 1,384		1,097	13

Gasoline, oil, etc.,	43	65
Telephone,	1	20
Weston & Sampson,	39	45

3,290 94

\$4,388 07

Cost \$3.37½ per ton.

WATER PIPE LAID IN 1928

Street	М. Н.	Hyd.	Gate	6"	4"
Court	2		1	78	
Cedar		1	2	770	
Cone			ĺ	145	
Needle		1	2	731	
Speaker				172	
Cady			1	44	
Russell		1	1	457	
Wheelock			1	206	
June	ĺ			186	
Roxbury	7	1	2	36	
City Hall			1	74	
Main	7		1		81
Eagle Ct.		2	1	365	
Belmont Ave.	1	1	1	627	
Nelson				342	
Ralston		1	1	9	
Hancock	1		1	216	
Arch	1				
West	2				
Washington	17				
Winchester	4				
Railroad	8				
Totals	48	8	16	4458	81

METER DEPARTMENT

Bills paid,	\$4,816	11
Office,	\$400 00	
Reading and billing,	820 42	
Shop,	914 30	
General repairs,	738 81	
Truck,	267 34	
New Mcters,	1,675 54	
	\$4,816	11
Cost of new meters, 1928,	\$1,675 54	ĽΙ
Reported Dec. 1, 1927,	36,843 90	
Cost of meters Dec. 1, 1928,	\$38,519	14
Meters in service Dec. 1, 1928.	2,64	

KEENE WATER WORKS

1, 1928.
$\overline{}$
December
in Use
i.
Pipes
istribution
and D
[ain

Streets			i	WROUGHT			CAST	CAST IRON PIPE.	PIPE.					CEMBNT LINED.	LINE	۵
Hydronia	STREETS,	n.snt	loH	IRON.				٠.	•0	.0	.0		-	•u	·u	·u
nn, Ave. 3 1320 thart Place 1 404 1450 ourf 2 1144 340 nn 1 1614 24 1180 nn 1 1 1614 3260 4 t Courf 3 1710 34 3260 4 d 1 1 1 1 1 d 1 1 1 1 1 d 2 1 1 2 1 d 1 1 1 1 1 d 2 2 2 2 2 d 4 84 170 2400 1 Arington 1 780 627 1 Court 1 601 627 1 Place 2 2 2 2 Dlace 2 2 2 2 1 1 601 627 1 Court 1 2 2 2 2 Place 2 2 2 2 2 1 2 2 2 2 2 2 3 </th <th></th> <th>P≰H</th> <th>Man</th> <th>ai S</th> <th>.ai 🏃</th> <th>ni 9</th> <th>ai 8</th> <th>101</th> <th>121</th> <th>! †I</th> <th>91</th> <th>. tz</th> <th>ni 4</th> <th>12 i</th> <th>! †I</th> <th>16 1</th>		P≰H	Man	ai S	.ai 🏃	ni 9	ai 8	101	121	! † I	91	. tz	ni 4	12 i	! † I	16 1
Hart Place 1 1 400 100	Arlington, Ave.	ಣ				1320						:				
Way 404 1157 ourt 1144 340 way 1 144 340 way 1 144 340 n 1 144 340 t. Court 1 1 1614 24 1180 t. Court 2 00 2 188 d 1 1 1614 24 1180 d 2 2 330 888 d 2 2 330 888 d 4 84 170 2400 t. Ave. 4 84 170 2400 t. Ave. 627 Court. 1 601 627 Place 2 89 200 n 1 84 135 n 2 89 200 n 2 89 241 n	Avon	-	-			626										0
way 4 404 1157 way 4 47 1167 way 4 1236 616 t 1 1 1 200 24 1180 t 200 24 1180 d 1 1 1 200 660 d 2 2 2 330 888 d 2 2 2 2792 2 2 2792 d 4 4 84 170 2400 Arlington 4 4 170 490 t 4 490 490 t 4 4 170 490 t 4 500 4 170 L Ave. 2 2 200 2 2 200 L Ave. 2 2 200 2 2 200 Dlace 2 2 200 2 200 1 2 2 200 2 200 2 200 1 2 2 200 2 200 2 200 1 2 2 200 2 200 2 200 2 2 3 3 200 2 200 2 200 3 3 200 3 200 3 200 4 3 2 200 4 2 200 4 2 200 2 2 2 200 2 200 2 200 <td>Avon to Hart Place</td> <td>=</td> <td>-</td> <td></td> <td></td> <td></td> <td></td> <td>:</td> <td>:</td> <td></td> <td></td> <td>-</td> <td>-</td> <td></td> <td>-</td> <td></td>	Avon to Hart Place	=	-					:	:			-	-		-	
way 2 1144 340 way 4 1614 24 1180 t 1 1 1 200 2 t 200 3 200 2 2 d 1 1 1 200 2 d 2 200 3 260 6 d 2 2 330 888 8 d 2 2 2 2 2 524 1242 1420 6 6 Arlington 4 84 170 2400 t Ave. 1 780 620 Court. 1 601 627 627 Court. 1 289 200 6 Place 2 36 541 932	Adams	ಣ	Ť		404	_		:		:					:	-
Way Langton 1144 340 n 1 1614 1236 616 t 1 1 1614 24 1180 t 2 200 2792 660 d 1 2 2792 660 d 2 224 2792 670 a 4 84 170 2400 Arlington 1 780 627 627 Court 1 601 627 627 Court 1 289 200 627 Place 2 289 200 641 blace 4 36 541 932	Allen Court				437			:	-			-	1		:	
Way 4 1614 1236 616 t. 1 1 200 24 616 t. 200 200 24 1180 d 1 200 2792 2792 d 2 22 524 1242 1420 d 4 4 84 170 2400 Arington 1 780 627 260 Court. 1 601 627 260 Place 2 289 200 200 n 2 2 2 2	Armory	22			1144								:			:
ot Court Arlington Arlington Tt Ave. Date of Court To Court	Appian Way	4		:	1236											-
ot Court. 1 1 1 200 24 1180 cd 2000000000000000000000000000000000000	Appleton	=	-	1614		616					-		-		:	
ot Court 1	Ashuelot	-	ਜ		24	1180	:		- -	i		:	-			
rd	Ashuelot Court			200				:	-				-			
rd 1 1 2 2792 2792 2792 2792 2792 2792 279	Arch	က	-	1710	34	3260		4	:		-					
rd 1 2 330 2792 888 88 88 88 88 88 88 88 88 88 88 88 8	Bruder	_				099)		:			-			
Arlington tt Ave. Court. Dlace The state of	Bradford	-				2792		:	:		-					:
Arlington It Ave. Court I Place II Ave. II Court	Blake	22			330	888			-			:			:	
Arlington It Ave. Court In Place In Mark Ave. In I	Barker		-		524		- 1								-	
Arlington Arlington It Ave. Court. Date of the content of the count of the coun	Baker	67	i						:		-					
. Arlington nt Ave Court. in n Place n Pla	Beaver	4	i		84							Ī				
Arlington 1 (80 490 10 490 10 490 10 490 10 490 10 490 10 490 10 490 10 490 10 490 10 40 10 10 10 10 10 1	Brook	-	Ī		100	069		:	:						:	
1 601 500 627 601 60	Beech Arlington	- -	Ī		001	490										
$ \begin{array}{c ccccccccccccccccccccccccccccccccccc$	Belmont Ave	-	Ī			627										
289 200 135 135 135 541	Butler Court	7			601			:								
200 135 135 541	Baldwin				289									:		i
4 4 36 541	Boston Place							:								:
4 36 541	Blossom						- 1	:	1				:			
	Congress	4			36											

ANNUAL REPORT

Main and Distribution Pipes in Use December 1, 1928.—Continued

. STREETS.	_	:			CAST	CAST IRON PIPE.	Pipe.				0	CEMENT LINED.	LINE	D.
	trant					·u	•u	·u	·u	υ.		·u	•u	•¤
		ni S	ni t	ni 9	ni 8	101	121	: + I	91	54 !	ai t	121	14:	91
Castle	1			715						_	_			
Cady	_			44					_	-	-	_	-	
Carpenter	က			1158					_	-	1			
Chestnut			450		-		_		1	-	-	_		1
Court	20		452	344			8407					6037	520	490
Chase Court		262								-	_			
Central Square	က	-	241	52	300	120	350				i			
Center			420											
Colony Court				200		•		_						
Church	4		09	3088										
Colorado	1		12	910										
Carroll	83		1562	249				-		:				
Cedar	H			270				-		-		-	-	
Cottage	-		684			-				-	_			
Coolidge			575											
City Hall	-		:	424		-		-		-				
Cone				145						_		-		
Crescent				1080	- :					-				
Cross	<u>ਜ਼</u>		36		1485	Ì		-			i			
Dover	<u>~</u>		865						_	Ť				
Davis	 8		24	1505	-	_	Ī		_	i				
Douglas	- -	. 225	689		_	-			Ī	-	-			
Dunbar	<u></u>		202	1400	-			-		-	-			
Damon Court	_		400			1				-				
Dartmouth			372								i			
Duffy Court				212	-	1	Ī			-				
Eagle Court	- 77			373	-	÷		Ī	÷	Ť	Ť	-	:	
Edwards			630						-	-				:

CITY OF KEENE

ANNUAL REPORT

Main and Distribution Pipes in Us e December 1, 1928.—Continued

		ļ	WROUGHT			CAS	CAST IRON PIPE.	PIPE.				0	CEMENT LINED.	LINE	ė
7	sin	olol	IRON.						-			-	-		
C L KEE L S.	Нудга	Man H	ai S.	.ni 4	.ni	.ni 8	.ni 01	.ni SI	.ai +1	.ni 91	.ni 4S	.ni Þ	.ai SI	.ai \$1	.ai 91
Harrison	1			24		1138				(
High	-			1820											
Howard	က			09	1880										
Howard Court			337	24											
Howard Place	-	_	190												
Hyde					099										
Hastings Avenue			1000									-			
Hooner				_	609										
Hart Place	-				300					_	+	Ť			
Island	ಣ	H		120	2070					-	<u> </u>				
Jennison	ਜ				425	:			-		-	i			
June					999				:	:	1	1			
Kenworth Avenue	T			12	220		-			-	-	1	:		
Kelleher	87				924			-	1		<u> </u>	-			:
Kingsbury		:			260					:	Ť	i			
Knight	67				896		-				i				
Leverett	F			36	820							1			
Linden	-			36	-	-		:	7	-	+	+	-		
Lamson	-	ਜ			445	09	- :			Ť	+	-			
Laurel	ਜ	-					916				Ť	:			
Laurel to Water	=				12		960		1		-	:			
Madison	-			516		- 1	_				1	<u> </u>		:	
Main	24	-1		6236	ಯ	4034	126	1738	:	-	Ť	1			
Off Main	1			:	327			:	:		i				
Monadnock				358					1	-	Ť	Ť	Ī		:
Monadnock Court		-		140					7	Ť	+	Ť		Ī	
McKinley	က			524	736			:		-	i	-	:		
Monle	_	_		L ECO		_	_		_	-		-			

CITY OF KEENE

										A	N	N	U	AI	,]	RE	P	OF	?T	1											37	71
1		.ni	91							:		:																	:			
LINE		.ni	14					:		:				:	:		-	:	:		:	:										
CEMENT LINED.		.ni	21																													
		,a	: Þ							-		-							:			:										
		.ni	54								-					:	:	:	-	:				:								
	-	.ni	91						i	i	:			-			:		:	-		-		-								
	-	.ni	ÞΙ	4600						-		-					:				-	:		:				:				
PIPE.	-	,ni	12	3209 4600						-								:	-	-		:		:	:					:	1	
CAST IRON PIPE.	-	.ni	10	:							:	-	-			:		:			:	:	:	:								
CAS	-	.0	i 8	3456											260			-		-	1	1462	3000									
	-	·u	ı 9	4389	1100		1218	270	2 5	CT	400	594	594	325		1988	462		337	120	09.		2487			4000					320	
	-	.0	ıi þ	116	48	450	36	2	-		-			_	1390	_		384		290	674	48	48	634	805	72	-	24	320	610	349	415
WROUGHT	IRON.	٠,	ıi S				086	7007																	_		450	520	120			
- 1	[0]	Ηu	ьM	4				Ī	i	-	-	_																				
.,	sļu	dra	ΛH	20	2	i	G	7	:			1		7	2	-			1	22	-	ണ	9			9				7		
		STREETS.		Warlboro	Machanic	Middle		Myrtle	May	Martin	Norway Avenue	Teedle	Nelson	Ninetv-Third	North Lincoln	Torth	Norton	Oak	Prescott	Page	Pine	Pine Avenue	ark Avenue	Park	Proctor Court	Pearl	Pitcher	Pleasant	Portland	Prospect	Probate	Perham

Main and Distribution Pipes in Use December 1, 1928.—Continued

	_	WROUGHT			CAST	CAST IRON PIPE.	PIPE.				Ü	CEMENT LINED.	LINE	
·	_	IRON.	-		-	-		-	-		-	-		
STREETS.	rdra H n		·ti	·u	·u	.ni	.ni	.ni	.ai	.ni	·u	.ni	.ni	.ai
	-	5 !	i t	! 9	. 8	01	21	† [91	 5¢	: þ	12	þΙ	91
Pinehurst Ave.	2			1200		-				-				
Royal Ave.	22			1450		-		-	_	-	_			
Railroad	6		120		1517	-		-						
Railroad Square	22	_	100	515		:		:	:					
Ralston	67		24	6	1000	-								
Riverton Avenue				490										
Roxbury Court			314	21										
River	-		16	960	_		-			-				
Roxbury	- - -	12	180	343			2960	564	392	129		400	190	200
Roosevelt	<u></u>		20	490										
Russell	67			1465					_	-	-			
Richardson Court	=			595										
Reservoir			250							_				
Ridgewood Avenue	-		12	362										
Rule	က			2296										
Stanhope Ave.	-			566										
Speaker	_			334										
School	4	H	26	990	860									
South Lincoln	4		36		1990									
South		152	640	136	- 3									
Spring	က		36	1244	-									
St. James			418											
Spruce	Ħ	669	12	200						_	_			
Sullivan	4			2036										
Swanzey Factory Road	ī	1		255										
Summer	H	-	424	396										
Sturtevant Place		190		-										
Попрови		-	1007	-	-	-	-	-	-	-				

CITY OF KEENE

								1	11	IN	U	A)	L :	RI	СP	0	R7	ľ											3	73
	.ni	91																											:	
LINE	.ni	ŧΙ																												
CEMBNT LINED.	.ni	21	-																											
	·ui		-																									186		
	.ni	52				-																								
	.ni	91																												
	.ai	ÞΙ				<u>.</u>																_							:	-
PIPE.	.ni	15		-	_	-															:									
CAST IRON PIPE.	.ai	10																												
CAS	.ni	8								594				3696		270					2550	:						5840		
	.ni	9	178					890	340	_	144	840	235	613		3611		260				639	220	532				1943	0	340
	.ni	t	-	500	800	48	1255	_	1697	128	12			260	200	101	408	12	356	069	4524		12	430		260		: 0	12021	20
WROUGHT	IRON.	7				263			-							307			-						329		923			
9	an Hol	N	-	-						П		П		21					i		ro			F				2		Ī
*s	ydrant	н		-				7	` -	<u></u>		87		16	1	00	7	T	7	22	14	_	T	·				14	N 7	-
	STREETS.		Tiffin	Taylor	Terrace	Towns	Union	Victoria	Valley	Vernon	Off Vernon	Wilder Court	Off Woodbury	Washington	Washington Avenue	Water	Wilford	Walker Avenue	Willow	Wilson	Winchester	Wright	Winchester Court	Winter	Wagner	Wells	Wood	West	Woodburn	Wilcox Terrace

Main and Distribution Pipes in Use December 1, 1928.—Continued

374								CI	TY
		.ni	9				:		490
	INED	.ni	t)	1					520
	CEMENT LINED	.ni	21				-		6437
_	CEN	.ai	1	1		-	:		981
nued		,ai	+7	-		+			129
onti		.ni	91			<u></u>	264		656 12
0		.ai	†I			-	351	30	545
1928	PE	.ni	21			-	325	892	879 5
r 1,	CAST IRON PIPE		_	-	: :			252 11	11 28
nbe	r Iro	ai.	10			<u> </u>	•••		390
ecei	CAS	.ni	8				120 14255		59700
Use L		"ni	9	365	181	1880	420	24	119555 59700 3961 28879 5545 656 129 186 6437 520 496
es in		.ai	· †	654		122	684	36	54255
tion Pip	WROUGHT	in.	7					675	12803 54255
ibu	.slol	н пь	N						390 81
Distr	*51	удтап	н	<u> </u>	*	⊣ 87		က	390
Main and Distribution Pipes in Use December 1, 1928.—Continued		STREETS.		Wilber Wyman Way	Wyman Way Court	Woodbury	Main	Roxbury Main No. 2 Branch Road	Totals

RECAPITULATION

Wrought iron pipe Cast iron pipe Cement lined pipe	12,803 274,751 7,428	ft.
	294.982	ft.

55 miles, 4,582 ft.

Manholes, 81.

Hydrants, 362 public, 28 private.

NO. AND LOCATION OF FIRE HYDRANTS

No.	Post	Flush	Street	Location
348	D		Arlingt'n A	Ave.North side, near Park ave.
349	D		"	South side, near Linden St.
350	D		66	South side, near Beech st.
282	L*		Avon	East side, cor. Norton st.
1	\mathbf{L}		Arch	South side, near Dr. Russell's.
221	\mathbf{L}		66	South side, opposite Spaulding's.
235	Cn*		66	South side, 200 ft. east of Bradford st.
2	L		Adams	West side, cor. Elliot st.
3	\mathbf{L}		66	West side, cor. Gate st.
4	\mathbf{L}		"	West side, cor. Baker st.
5	$_{ m L}$		Armory	West side, cor. North st.
246	\mathbf{L}		44	East side, 100 ft. north of Baldwin st.
247	\mathbf{L}		Appleton	North side at brick yard.
6	M*		Appian Wa	y South side, between Main and Madi- son sts.
7	\mathbf{L}		66	South side, opposite Madison st.
8	\mathbf{L}		Ashuelot	West side, south of Park st.
308	\mathbf{L}		Bradford	West side, south of H. H. Colony's.
292	\mathbf{L}		Baker	North side, cor. Dartmouth st.
293	\mathbf{L}		66	South side, 400 ft. east of Kelleher st.
9	\mathbf{L}		Beaver	South side, opposite Page st.
10	\mathbf{L}		66	South side, west of Beaver brook.
12	L		66	North side, east of Beech st.
13	$\tilde{\mathbf{\Gamma}}$		"	North side, west of Grant st.
14	L		Beech	East side between Beaver and Rox- bury sts.
360	D		Belmont A	ve. East side opp. Amherst St.
15	M		Butler Cou	rt West side, south of Winchester st.
242	L		Blake	West side, near no 29.
339	D		"	East side, opposite No. 83.
340	D		Bruder	South side, opposite No. 33.
303	Ļ		Brook	East side, near No. 33.
271	L		Congress	East side, cor. Baker st.
$\frac{272}{273}$	L L		"	East side, cor. Second st.
296	D*		"	East side, cor. Tiffin st.
258	L		Crescent	East side, cor. Fourth st.
	M 4-wa	TŽ	Central Sq.	West side, near No. — South side of Park.
17	L	y	central sq.	Northeast side of Park.
	L 3-way	7	66	Northwest side of Park.
248	L	7	City Hall	Rear of City Hall.
18	$\widetilde{\mathbf{L}}$		Church	North side, west cor. Norway ave.
19	Ĺ		"	North side, opposite Wells st.
20	$\overline{f L}$		"	South side, east of Gurnsey st.
21	$\overline{\mathbf{L}}$		66	South side, opposite Probate st.
22	L		Colorado	West side, north of West st.
23	L		Cottage	North side, east end of street.
24	M 3-wa	У	Court	West side, front of Court House.

*L—Ludlow. Cn—Coffin. M—Matthews. D—Darling.

NO. AND LOCATION OF FIRE HYDRANTS—Continued

No.	Post	Flush Street	Location
25	\mathbf{M}	Court	West side, opposite Vernon st.
26	\mathbf{M}	46	West side, opposite Mechanic st.
27	M	66	West side, south cor. School st.
28	M	66	West side, opposite Cross st.
29	$ar{ ext{L}}$	66	East side, north cor. High st.
30	Ļ	44	West side, opposite Forest st.
31	Ļ	66	West side, north cor. Portland st.
32	L	"	West side, south of Linden st.
3 3 34	L L	"	West side, opposite North st.
35	L	"	East side, north of North st.
36	M	44	West side, at glue works. West side, at glue works.
37	L	"	West side, at give works. West side, near Elm st.
38	M	44	West side, near H. M. Darling's.
39	L	44	East side, near Levi Allen's.
. 234	Ĺ	66	West side, near Holman's.
354	Ď	**	East side, near Donnelly's.
40	Ĺ	Carpenter	West side, opposite Fowler st.
278	D	"	West side, near Kingsbury st.
279	D	66	West side, near Church st.
41	\mathbf{L}	Cross	North side, east of Howard st.
42	L	"	North side, opposite Green st.
43	L	"	South side, west cor. of Elm st.
44	L	Castle	North side, opposite Ashuelot st
333	D	Carroll	East side, cor. of North st.
45	L	Carroll	East side, north of High st.
274	M		East side, near Spruce st.
361	M	Cedar	South side 350 feet from Park Ave.
$\begin{array}{c} 46 \\ 253 \end{array}$	$_{ m M}^{ m L}$	Davis	North side, east, cor. of Wilson st.
301	L	66	North side, at foundry. North side, near No. 87.
47	L	Douglass	West side, north of Roxbury st.
48	Ď	Dunbar	North side, west side of shoe shop.
49	Ĺ	" "	North side, opposite Crossfield st.
50	Ĺ	66	South side, east of Main st.
239	M	Dover	East side, south of No. 25.
11	L	46	East side, cor. Beaver st.
357	D	Eagle Court	South side at Robertson Motor Co.
358	D	Eagle Court	350 feet East of Main St.
325	\mathbf{L}	Ellis	East side, near No. 45.
51	\mathbf{L}	Elm	East side, north of Mechanic st.
52	L	**	East side, near Union st.
53	ŗ	"	East side, north cor. of High st.
54	L	"	East side, opposite Baldwin st.
55 E.C	L	66	East side, south cor. of Spruce st.
56 57	L	66	West side, north of North st.
215	$egin{array}{c} \mathbf{L} \ \mathbf{L} \end{array}$	46	East side, north of North st.
266	L	66	North side, opposite ice house. East side, near No. 454.
200 58	M	Emerald	South side, east cor. of Wilson st.
90	IVI	Emeralu	Bouth Side, east cor. or wilson At.

NO. AND LOCATION OF FIRE HYDRANTS-Continued

No.	Post	Flush Street	Location
59	M	Emerald	
00	TAT	Emeraid	North side, opposite Dunn & Salis
60	D	64	bury's.
61		66	North side, opposite Ralston st. North side, west of Ralston st.
62		44	South side, west of Railroad.
63		44	East side, in gas works yard.
288		V	South side, near canal.
64	13 0 17 0	H* Emerald	North side, near master mechanic's.
224	L	Eastern Ave.	East side, north of railroad crossing.
225	$\tilde{ m L}$	"	East side, near house No. 152.
226	$\tilde{ m L}$	44	West side, north of house No. 127.
227	$\overline{ m L}$	44	West side, south of Water st.
261	L	Edgewood	At the end of line A.
	L 3-wa		West side, south of West st.
65	L	Forest	West side, south of Baldwin st.
66	M	Franklin	West side, north of Spring st.
326	L	Fairview	West side, near No. 22.
341	D	Foster	South side near No. 29.
342	D	46	West side, opposite No. 77.
67	\mathbf{L}	George	South side, opposite Sullivan st.
68	L	44	North side, west of Beaver brook.
254	L	44	North side, cor. Knight st.
255	\mathbf{L}	66	South side, west of N. Lincoln st.
69	\mathbf{L}	Gilsum	West side, south cor. North st.
70	\mathbf{L}	46	West side, north of Washington.
312	Ĺ	66	West side, at No. 160.
313	$\tilde{\Gamma}$	66	West side, at No. 202.
314	ŗ		West side, opposite Woodbury st.
71	L	Grove	West side, opposite Myrtle st.
280			West side, near Water st.
$\frac{72}{327}$	L	Grant	West side, north of Roxbury st.
73	L	Hardy Pl.	East side, north end of court.
	M D 3-wa	Harrison "	East side, north cor. Church st.
75	L 5-wa		East side, south of Beaver brook.
76	Ĺ	High	South side, east cor. of Carroll st.
77	Ĺ	Howard "	West side, north cor. High st.
78	Ľ	44	East side, north of Maple st. East side, opposite Spruce st.
132	L	Hart Pl.	North side, end of place.
79	Ĺ	Island	West side, south of Railroad.
233	M	**	West side, opposite No. 130.
289		v "	East side, near No. 84.
214	L	Jennison	East side, cor. of Foster st.
80	$\overline{ m L}$	Kelleher	East side, opposite house No. 45.
209	L	"	West side, cor. of Baker st.
264	L	Knight	East side, cor. of Giffin st.
334	D	"	West side, north of Giffin st.
267	\mathbf{L}	Kenworth Ave	North side, cor. of Riverton ave.

^{*}H-Humphrey

NO. AND LOCATION OF FIRE HYDRANTS-Continued

No. Post Flush	Street	Location
	urel	East side, north of No. 71.
335 D "		To Water st., west of Carey Factory.
	ncoln	West side, south of Church st.
83 L '	64	West side, south of Church st.
04 1	46	West side, north cor. of Water st.
89 L	14	West side, south of Roxbury st.
	ncoln	East side, south cor. of Beaver st. East side, north cor. of Roxbury st.
87 M Ma		West side, south cor. of West st.
88 L 3-way		East side, south cor. of Church st.
305 L 3-way	44	West side, north of Lamson st.
	14	East side, north of Church st.
	66	East side, south of Roxbury st.
89 M	"	West side, north cor. of Railroad sq.
90 M	66	West side, south of railroad.
353 D 3-way "		East side, south cor. of Cypress st.
91 M	s	West side, south cor. of Emerald st.
494 D 5-way	66	East side, cor. Eagle ct.
34 L	"	West side, south cor. Davis st.
	44	East side, south cor. of Marlboro st.
	66	West side, south cor. Winchester st. West side, north cor. Appian way.
	66	West side, front of City Hospital.
	44	West side, south of Gates st.
	44	West side, opposite Baker st.
99 M		West side, front of E. F. Lane's.
	44	300 ft., near Lane barn.
100 L 3-way	16	West side at Pottery.
TOT D	44	East side, opposite No. 621.
104 L	46	East side, opposite Edgewood.
79T T	66	East side, near No. 661.
202 1	66	East side, near No. 685.
200 L		East side, near Swanzey line.
	arlbo ro	South side, east of Main st.
	66	South side, opposite Grove st.
100 11	46	South side, west of Kelleher st. South side, east of Beaver brook.
	44	South side, west of Baker st.
	66	North side, west of Baker st.
	**	North side, east of Baker st.
	44	South side, east of Baker st.
210 L	46	East side, at Eastern ave.
411 11	44	East side, near Cole's.
211 11	66	East side, opposite No. 505.
414 11	46	East side, south of No. 534.
219 L	"	East side, near schoolhouse.
010	44	North side, west of No. 50.
010 D	"	North side, west corner of Willow st.
	44	North side, opposite South st.
341 D		South side, west of Dartmouth st.

NO. AND LOCATION OF FIRE HYDRANTS—Continued

No.	Post	Flush Street	Location
322	D	Marlboro	South side, east of No. 271.
323	D	44	South side, west of Martin st.
324	D	66	South side west of No. 419.
110	Ĺ	McKinley	South side, east of Park ave.
111	$\widetilde{\mathbf{L}}$	86	West side, south of Russell st.
195	Ĺ	6.8	West side, cor. West st.
112	M	Mechanic	North side, east cor. Pleasant st.
113	M	66	North side, west cor. Elm st.
114	M	Middle	West side, opposite Centre st.
115	M	Myrtle	North side, opposite Foster st.
116	M	66	West side, east of Beaver brook.
308	L	Martin	West side, 400 feet south of Marlboro.
362	D	Needle	South side, 200 feet from Angle.
286	L	North	South side, east of No. 186.
317	$\overline{ m L}$	Ninety-third	East side, south of Church st.
309	L	Prescott	West side, south of Marlboro st.
117	L	Park	North side, west of Colorado st.
118	L	Park Ave.	East side, north of West st.
119	L	4 44	East side, cor. of Russell st.
120	\mathbf{L}	66	East side, north of Russell st.
121	$_{\rm L}$	66	East side, opposite Arch st.
343	D	64	East side, near cor. of Pinebank St.
344	D	66	East side, near cor. of Stanhope ave.
122	\mathbf{L}	Pearl	West side, north of railroad.
123	\mathbf{L}	68	West side, south of Hart place.
124	\mathbf{L}	66	West side, at Ash Swamp road.
125	\mathbf{L}	66	West side, near turn of road.
126	\mathbf{L}	**	North side, 600 ft. west of schoolhouse.
127	\mathbf{L}	**	South side, west of schoolhouse.
128	H	Prospect	North side, west of Forest st., near top
000		20	of hill.
236	$_{ m L}$	Page	West side, near house No. 40.
285	L		East side, near Greenlawn st.
222	L	Pine Ave.	East side, near house No. 17.
223	L	81	East side, near house No. 45.
284	D		East side, north of Park ave.
346	D	Pinenurst Av	South side, near Linden St.
347		Donal Asso	South side, near Beech st.
$\frac{351}{352}$	D D	Royal Ave.	South side, 300 ft. west of Park ave.
330	D	Dulo	South side, 200 ft. west of Linden st.
331	D	Rule	West side, opposite No. 24.
332	L	44	East side, opposite No. 54.
260	L	Ridgew'd Av.	East side, south of No. 73. South side, cor. May st.
291	L	Russell	West side, near Roosevelt st.
201	D	russen "	East side, 100 south of McKinley St.
228	L	Roosevelt	West side, cor. of Fairview st.
$\begin{array}{c} 228 \\ 129 \end{array}$	L	Railroad	North side, west cor. Wells st.
130	D	itani bad	South side, near Wright's meat house.
131	M	66	South side, east of 93rd st.
TOI	747		Donata Diao, onto or other

NO. AND LOCATION OF FIRE HYDRANTS-Continued

No.	Post	Flush Street	Location
133	\mathbf{M}	Railroad	North side, at Beaver Mills office.
134	H	66	Southwest cor. Cheshire chair shop.
135	L	66	West of Cheshire chair shop.
136	$_{\rm L}$	44	East of furniture shop.
137	L	"	South side of furniture shop.
138	L	Railroad Sq.	South side, west of passenger depot.
139	L	43	North side, opposite freight depot.
140	L	Ralston	East side, north cor. of Davis st.
355	D	66	East side, north cor. of Winchester.
141	D	Roxbury	South side, near livery stable.
142	M	••	North side, front of No. 28.
143	M	66	North side, opposite Norway ave.
144	M	**	South side, opposite Franklin st.
145	$\overline{\mathbf{L}}$	66	North side, east cor. of Beech st.
356	D		South side, opposite Grant.
147		Н "	West side, opposite Terrace st.
283	L		North side, at No. 394.
243	L		West side, opposite No. 24.
$\begin{array}{c} 81 \\ 256 \end{array}$	L L	River	West side, opposite Leverett st.
$\frac{256}{257}$	L	Sullivan	West side, cor. Giffin st.
281	L	"	West side, at Barcomb st. West side, north of No. 70.
329	L	44	West side, opposite Rule.
148	Ĺ	School	East side, north of Winter st.
149	L	School	East side, south of Castle st.
150	Ĺ	44	East side, cor. of West st.
151	Ĺ	44	East side, opposite Leverett st.
152	Ĺ	Spring	North side, west cor. of Towns st.
153	Ĺ	g	North side, east cor. of Brook st.
269	$\widetilde{\mathbf{L}}$	"	South side, east of Washington st.
154	L	Spruce	North side, east cor. of Forest st.
155	$\overline{\mathrm{M}}$	South	West side, south of Marlboro st.
156	L	Summer	North side, opposite Middle st.
218	\mathbf{L}	South Keene	
219	\mathbf{L}	66	At railroad crossing.
220	L	**	South side, top of hill.
240	L 3-way		South side, near Cole's mill.
345	D	Stanhope Av	. South side, 550 ft. from Park ave.
244	\mathbf{L}	Terrace	West side, near No. 61.
157	M	Tannery	West side.
158	\mathbf{L}	Taylor	North side, east of Towns st.
159	L	Union	North side, east cor. of Green st.
160	L	Valley	West side, south of Church st.
161	D	Vernon	North side, west cor. of Elm st.
337	D	"	North side, cor. Washington st.
338	Ď		North side, cor. Court st.
295	L	off Vernon	Rear Baptist Church.
	L 3-way		At end of street.
162	M	Washington "	East side, north of City Hall.
163	M	•	East side, north cor. of Spring st.

NO. AND LOCATION OF FIRE HYDRANTS-Continued

No.	Post	Flush Street	Location
164	L	Washington	West side, north cor. of Mechanic st.
165	L	46	East side, north cor. of Beaver st.
166	L	66	West side, north cor. of Pine st.
251	$\bar{\overline{\mathbf{L}}}$	66	East side, near No. 555.
259	Ĺ	44	East side, north of Burdett chair shop.
252	$\tilde{ ext{L}}$	44	East side, at Concord road.
167	Ĺ	66	East side, south of Greenlawn st.
168	Ĺ		East side, south cor. of Cottage st.
169	$\widetilde{\mathbf{L}}$	44	East side, south of Wilford st.
170	Ĺ	46	East side, south of Washington ave.
171	Ĺ	46	East side, north of George st.
172	Ĺ	6.6	East side, north of George st.
173	Ĺ	66	East side, near Morse's.
238	Ĺ	4.6	East side, north of No. 541.
174	$\tilde{ m L}$	Wash'gt'n Av	North side, west cor. of Ellis ct.
175	Ĺ	Water	South side, east of Main st.
176	Ĺ	44	South side, west cor. of Willow st.
177	Ĺ	66	South side, west of Grove st.
	L 3-wa	v 41	South side, east of Russell's factory.
	L 3-wa		North side, east of railroad.
179	L	46	South side, east of railroad.
180	Ĺ	4.6	South side, opposite Valley st.
181	Ĺ	46	South side, top of hill.
182	Ĺ	Wilford	North side, near Green's shop.
217	Ĺ	Wheelock	East side, cor. of Russell st.
183	Ĺ	Willow	East side, south of Water st.
229	Ĺ	"	West side, 200 ft. north of Marlboro st.
230	Ĺ	Wilber	West side, 300 ft. north of Water st.
184	M	Winter	South side, opposite Middle st.
185	L	Woodburn	East side, south cor. Linden st.
232	Ĺ	"	East side, opposite Perham st.
186	Ĺ	West	North side.
275	Ď	3-way "	South side, cor. St. James st.
187	$\widetilde{ m L}$	"	North side, west of St. James st.
188	· M	44	North side, east cor. of Colorado st.
276	P	46	North side, cor. Wilder st.
189	M	46	North side, east cor. of Ashuelot st.
190	Ĺ	66	South side, west cor. of Island st.
191	L	66	North side, west of bridge.
192	L	66	North side, opposite Pearl st.
193	L	66	North side, west of Pearl st.
194	L	66	North side, opposite C. P. Pitcher's.
196	M	44	North side, opposite Tannery place.
197	D	46	North side, opposite Foster's house.
198	M	Winchester	North side, opposite Madison st.
245	L	46	North side, west cor. Wilson st.
199	\mathbf{M}	66	North side, west of railroad.
200	M	66	North side, opposite Winchester ct.
202		н "	West side, south of schoolhouse.
203		н "	West side, opposite Whitcomb farm.

NO. AND LOCATION OF FIRE HYDRANTS-Continued.

No.	Post	Flush	Street	Location
204		H	Winchester	East side, near No. 460.
205	L		66	West side, at brick house.
206		H	66	East side, at Williams farm.
297	L		44	West side, south of schoolhouse.
298	L		**	West side, near No. 335.
299	L		44	West side, near No. 363.
300	L		66	West side, near No. 391.
207		H	44	East side, Hamblett old place.
208	L		Wilson	West side, south of Davis st.
237	L		44	East side, near Commercial st.
216	L		Wyman Way	North side, east cor. of Hyde st.
311	L 3-way		"	North side, opposite No. 28.
241	L		Wilder	East side, north of M. O. Spaulding's.
268	L		Walker Ave.	West side, cor. Greenwood ave.
270	L			At south end of court.
290	L		Woodbury	North side, opposite No. 22.
310	\mathbf{L}		H	North side, opposite No. 46.
302	\mathbf{E}^*		Wilcox Ter.	East side at end of street.
328	L		Wright	North side.

^{*}Eddy

PRIVATE HYDRANTS IN USE DECEMBER 4, 1928

- 1 L Faulkner & Colony, northeast corner of mill.
- 2 L Faulkner & Colony, southeast corner of mill.
- 3 L Faulkner & Colony, southwest corner of office.
- 10 C Faulkner & Colony, south of dye house.
- 4 L Faulkner & Colony, northwest corner of mill.
- 11 C Faulkner & Colony, northwest corner of boiler house.
- 13 C Faulkner & Colony, west of coal shed.
 - 5 L J. P. Rust, south side Water street, east of mill.
 - 6 L J. P. Rust, east side of mill, half-way of mill.
 - 7 L J. P. Rust, southeast corner of dry house.
 - 8 L J. P. Rust, west side of mill, half way of mill.
 - 9 L Fowler's Mill, south side of mill, east of boiler house.
- 12 L Keene Gas & Electric Co., Ralston St., S. E. corner of lot.
- 14 L B. & M. R. R., N. of main line R. R., near machine shop.
- 15 L B. & M. R. R., near turntable, B. & M. R. R.
- 16 L F. B. Pierce Co., at mill.
- 17 L Burdett Chair Co., rear of mill.
- 18 L Impervious Package Co., at sawmill, Pearl street.
- 19 L Beaver Mills, in yard south of mills.
- 20 L Beaver Mills, in yard, south of mills.
- 21 H B. & M. R. R., near office.
- 22 L B. & M. R. R., south of blacksmith shop.
- 23 L Keene Mica Co., west side Ralston St., south of shop.
- 24 L B. & M. R. R., north of main office.
- 25 K 3-way, McElwain, north end of shop.
- 26 K 3-way, McElwain, south of shop.
- 27 L 3-way, Sprague & Carleton, east of shop.
- 28 D 2-way, Rear of high school.

ANNUAL REPORT					
RECAPITULATION OF HYDRANTS, 1928					
Matthews post, 4-way	1				
Matthews post, 3-way	2				
Matthews post, 2-way	49				
Ludlow post, 3-way	15				
Ludlow post, 2-way	229				
T 11					

390

Ludlow post, 3-way	15
Ludlow post, 2-way	229
Darling post, 3-way	4
Darling post, 2-way	50
Eddy post, 2-way	1
Humphrey flush, 2-way	8
Coffin post, 2-way	1
Humphrey post, 2-way	2
Total public hydrants	362
Total private hydrants	28

Total number of hydrants in use December 1.....

SEWER DEPARTMENT

Reported Dec 1, 1927,	2,3	370	
Additions to Dec. 1, 1928,		49	
Whole number Dec. 1, 1928,			2,419
PAID OUT			
Bills paid,			\$5,954 45
Office,	\$600		
Services,	980		
Yard,	100		
General repairs,	1,348		
Trucks,	610		
New Sewers,	2,315	74	
			AF 054 45
CHWIND DIDE I AID II	T 1000		\$5,954 45
SEWER PIPE LAID IN	N 1928		
CHARLES STREET			
Stock,	\$ 37		
Labor,	97	55	
			4105 05
SPEAKER STREET			\$135 05
Stock,	\$30	55	
Labor,		25	
14001,			
			\$84 80
CADY STREET			•
Stock,	\$11		
Labor,	17	05	
	_		\$28 30
WHEELOCK STREET	r \$48	25	
Stock,		30	
Labor,		-00	
			\$117 55
			фтт (99

	ANNUAL REPORT		387
Stock,	EASTERN AVENUE	\$63 00	
Labor,		113 62	
	AVON STREET	400.70	\$176 62
Stock, Labor,		\$99 70 61 72	
20001,	_		
	JUNE STREET	150 00	\$161 4 2
Stock, Labor,		\$52 30 135 05	
Labor,	_		
	VICTORIA STREET		\$187 35
Stock,		\$35 25 35 50	
Labor,	_		
	NELSON STREET		\$ 70 75
Stock,	NELSON SIREEI	\$82 10	
Labor,		168 64	
	_		\$250 74
Gu. 1	HANCOCK STREET	\$68 30	
Stock, Labor,		84 36	
,	-		
	GEORGE TO GIFFIN		\$152 66
Stock,		\$171 35	
Labor,		265 80	
			\$437 15

MARLBORO STREET M. H.

Stock,	\$35 60		
Labor,	55 00		
,			
		\$90	60
GIFFIN	STREET		
Stock,	\$104 25		
Labor,	318 50		
		\$422	7 5
		\$2,315	74
Cost of new sewers, 1928,	\$2,315 74		
Reported Dec. 1, 1927,	142,901 63		

\$145,217 37

Total cost of New Sewers Dec. 1, 1928,

SEWER PIPE LAID IN 1928

Street	М. Н.	6"	8"
Charles		105	
Speaker		175	İ
Cady	ĺ	55	
Wheelock		220	
Eastern Avenue		245	
Avon		184	
June		190	j
Vietoria		101	ĺ
Nelson		450	
Hancock		225	ĺ
George to Giffin	3	313	117
Park Ave	6		ĺ
West	4		
Winchester	4		İ
Marlboro	3		
Washington	17		
Railroad	7		
Court	11		
Roxbury	8		
Water	1		
Giffin		375	
ļ-			
Totals	64	2638	117

CITY OF KEENE

KEENE SEWERS

Mains and Laterals in Use December 1, 1928

	DA TT	Tank	6 in.	0 :- 1	10 :- 1	10 :	110 :-	10 :-
STREET	м. н.	lank		8 in.	10 in.	12 in.	15 in.	18 in.
Adams			1528				l	
Adams Court			214]			
Appian Way	1	1	1325	1				1
Armory		1	1700					
Appleton			258					
Ashuelot	3			1	1741	<u> </u>	}	
Ashuelot Court			314					
Appleton		1	400	400	1		1	1
Avon			184					
Blossom	}		135					
Barker			1 -00	512				
Baldwin	·····		250		1			
Baker	4		1114		1065		}	
Dogram	1 3	3			1000			
Beaver		3	760					
Breck	2		605			750	J	
Brook Count	1 4		008	'		150	1085	
Butler Court	, .		931			·····	1000	
Blake			200		· · · · · · · · · · · · · · · · · · ·			
Boston Place			535					
Bruder								
Cady		.]	55					
Charles		. [203					
Chase Place			128			ļ		
Congress] 4		450		608			
Crescent]		600			J		
Castle			272		ļ <u> </u>			
Colorado		1			514			
Carpenter	Į	[995					
Carroll	1				J	j	.]	
Central Square	3		280		285	[[ļ
Centre		.] 1					.]	
Church	. 8	1			·			
Chestnut	[265					
City Hall	1	1	312				Į	
Coolidge	1	1]		
Court	13	si	3431	<u> </u>	655	<u>]</u>	.]	
Cross	Ì	2	1000	1				
Clark's block	Í	. [185	il	.]	Í		
Crossfield		Î	206			Ì	1	
Cottage			560		Ĭ	·	l	1
Dartmouth		1	450					
Duffy Court	l	.,	200					
Damon Court			400					
Davis	3		150			1400		
Douglass	}	1						
Dover		_	000				}	
Dunbar	1	1	1112				1	
Dunbai	1 1	1 1	1 1112	.1	1	1	1	1

Mains and Laterals in Use December 1, 1928.—Continued.

STREET	M. H	I. '	Tank	6 in.	8 in.	10 in.	12 in.	15 in.	18 in.
Edgewood, Main	1	71			-	200	2250		i
Eastern Avenue	١,	110		1056	 				
Edwards				441					}
		··\	••••••	880		1			
Ellis Court		· -	- 1	300	J	1		,	,
				3600	537	135			
	1	1		1089	551	190			
		솹		275	·····	650			
Edgewood Avenue	1	-1.		215 85					
Federal	1	- 1							ļ
Foundry				585	P40				
Fairview		٠٠, ٢٠		534	516				
Fairfield Court				220					
Forest].		1354					
Franklin			1	000					
Fowler				262]				
Foster				600		[
George		5		1465	1002]]]]
George to Giffin	1	3		407	317	[[
Gardner	1			194	[
Gates	j	Ì.		185	Ì	Ì	Ì	İ	ļ
Gilsum		- 7		2297	ſ	ĺ		Í	
Grant			1	842					
Green		"	_	450					
Greenlawn		1		350					
Grove			1	895					
Gurnsey	ļ	···	-	1 452					
Greenwood Avenue				195	1	250			
Greenwood Court				130					
C 1 0 0 1	·····	···/·		375					
				225			***********		
Hancock Hardy Place	1			464					
	ļ			548] [
Hooper Hart Place	i	- 1		300					
		4		300				560	
Harrison	Į.	70	3	1588				300	
High	ļ	1	3	1199		314			}
Howard	!	-1.		218	,,,,,,,,,,,,,,,,,,,,,,,,,,,,,,,,,,,,,,,				
Howard Court									
Howard Place		J.		200					
Hyde				430					
Island]	3].		1506			• • • • • • • • • • • • • • • • • • • •		
Jennison	[[188					
June	J			554	J			4040	
Kenworth Avenue		1[50		180		1040	
Kelleher		3			J				
Kingsbury		{		416					
Lamson		1]		285					
Lincoln)		2	1990]
Leverett		(286	360				
Laurel		5				1150			
	1	1.							

Mains and Laterals in Use December 1, 1928.—Continued.

STREET	М. Н.	Tank	6 in.	8 in.	10 in.	12 in.	15 in.	18 in.
May	1	<u> </u>	370	<u>'</u>	· · · ·	i		i
Main	10			1619	440	1022		
Marlboro	22							
Off Marlboro	ĺ	·	200					
Maple		1	426	}				}
Mechanic	1		450	320				
Middle		1	325					
Monadnock		ľl	570	Í	Í			
Monadnock Court	1	ì	142					
Myrtle	Í	İ	620	İ				
Mystic			200					
McKinley	1		356	750	1			
Martin	l		720	1	Í. .		l	
Norway Avenue	İ	İ	317	i	i	i	İ	
Ninety-third			170					
North			1741					
North Lincoln	1		815					
Norton	2	i			500			
Nelson			700		Í			
Oak		1	505	i			1	
Prescott		l	330			}		
Proctor Court	1		494					
Park			672					
Page		1	1232					
Pine	İ	. İ	j 510	j		İ		
		[1024	600				
Pleasant			480					
Probate	Í	ſ	726	ſ	(Í	Í	f
Prospect]	1	710]]	Ì]
Portland			168	350				
Park Avenue	8		1072	454	1506		Í	İ
Pearl	8)	Ì	Ì	Ì	3838	1
Reservoir]		425		1	 	ļ	
Russell) 1		873	630]	}		
River	ľ 1	[445	1230			ľ	ľ
Richardson Court		.)	800		1	1	Ì	
Railroad		. 1			{		ļ	
Railroad Square			460		1			
Ralston	2		350	Í .	Í	680	İ	
Roxbury	12	2	3029	800]	Ì]	1
Roosevelt	İ	. j	425	İ	Ì	İ	İ	Ì
Roxbury Court	Í	[300	ſ	Í	Í 	<u> </u>	
Riverton Avenue	1	IJ	490		487			
Ridgewood Avenue		L	362					
Speaker	ļ		351					
Sullivan]	.]	2100]]
Sturtevant	[206					(·····
School	<u>[</u>	1	1720					
South			506]	[ļ
							•	•

Mains and Laterals in Use December 1, 1928.—Continued.

STREET	М. Н.	Tank	6 in.	8 in.	10 in.	12 in.	15 in.	18 in.
Spring		1		1	. •	l	1	1
Spruce	3	1	483	917				1
Summer	Ì	1	. 690				1	1
St. James		1	270					
Taylor		1	500					
Tiffin		.)	178					
Terrace		1	825				{	
Towns		1	190				1	1
Union		2	740					
Valley		1	1050					
Vernon	2	1	133		387			
Victoria	2	:i	883	190		1		1
Wilford			500					
Washington	22	1	6600					
Washington Avenue		Í	520					
Water	2	2	3343	665				
West	21	. 1	3015		775	1120	1506	
Willow		1						
Wagner		ĺ	190	·				
Woodburn	3		275	1355				
Wells		f	70	Í				
Wilson	l	2	724					
Woodbury			685					
Off Woodbury		1	250					
Winchester	7	1	2234	950			200	
Winchester Court			550	İ				
Wilbur			880			Í		İ
Wilcox Terrace			350					
Winter		1	850	[l
Wyman Way		ĺ	1288	100				
Wyman Way Court		1	180]	1	Ì	Í	İ
Whitcomb Farm	2		l	ļ	1			1162
Wheelock	1		220	364				
Wilder		ſ	850	([
Beaver main	17	1					6180	
Beaver mills	• • • • • • • • • • • • • • • • • • • •	<u> </u>	315		[
North End main	13				1457	2861		
		<u> </u>			<u> </u>	 	<u> </u>	
Totals	255	(136369	20516	13299	10083	14409	1162

RECAPITULATION

6-inch pipe	 136,369	ft.
8-inch pipe	20,516	ft.
10-inch pipe	 13,299	ft.
12-inch pipe	 10,083	ft.
15-inch pipe	 14,409	ft.
	 1,162	ft.
	195,838	ft.

Or 37 miles, 278 ft.

DRAIN DEPARTMENT

D 1 6 1	40.455	0.0		
Balance forward,	\$2,477			
Appropriations,	8,000			
Appropriations,	2,214	37		
			\$12,691	37
Bills paid,			\$12,427	
Office,	\$600	00	φ12,τ21	04
General repairs,	1,921			
Trucks,				
	725			
New Drains,	9,179	90		
			\$12,427	02
Balance in city treasury,			\$264	
			1	
DRAIN PIPE LAID I	N 1928			
PEARL STREET	1020			
Stock,	\$255	05		
Labor,	184			
Easter,	104	00		
***************************************			\$439	10
Stock, WASHINGTON STRE		05		
· ·	\$422			
Labor,	679	80		
			\$1,102	75
Stock, HIGH STREET		กร		
Labor,	\$252			
Labor,	180	ÜΙ		
			1.40=	
			\$432	26
ROXBURY STREE		00		
Stock,	\$751			
Labor,	612	38		
		—		
			\$1,363	38

ŝ

CITY OF KEENE

	HARRISON STREET				
Stock,		\$206			
Labor,		151	98		
				\$358	73
	SPRUCE STREET			4000	• •
Stock,		\$644	45		
Labor,		209	47		
				\$853	92
	MARLBORO STREET	?		φυσο	
Stock,		\$621	28		
Labor,		378	46		
,					
				\$999	74
	CARROLL STREET			φυσυ	11
Stock,		\$12	50		
Labor,			70		
,					
				φορ	90
	ELM STREET			\$20	20
Stock,	EDM OTHERI	\$187	65		
Labor,		120			
Labor,		120	10		
			_		
	THEOR OFFICE AND DADY	A 7777ATTTTT		\$308	05
Stock,	WEST STREET AND PARK	\$709	75		
Labor,		495			
павог,		430	10		
				\$1,204	91
Cu 1	COURT STREET	4440	40		
Stock,		\$448			
Labor,		412	16		
				\$860	56

A	ATA	TTT	AT	RE	DO:	mg
A	INT	V I)	$A I_A$	R RG	ru	R.I.

Stock, Labor,	WINCHESTER STREE	\$51	43 80		
	MAIN STREET			\$ 78	23
Stock,		\$134			
Labor,		172	57		
				+00=	•
		,		\$307	08
Stock,	RAILROAD STREET	\$26 8	89		
Labor,		582			
——— ,					
				\$850	99
Cost of new drains,	1928,	\$9,179	90	·	
Reported Dec. 1, 19	27,	106,480			
m . 1	T) 1 1000				
Total cost of drains	Dec. 1, 1928,		\$1	15,660	65

CITY OF KEENE

DRAIN PIPE LAID IN 1928

Street	8	10	12	20	C. B.	М. Н.
Pearl	50		300		8	
Washington	148	376	150		1	
High	75	402			6	
Roxbury	72	244			51	
Harrison	44	280			5	
Washington to Carroll		54	16	600	1	
Marlboro	110		144		10	
Carroll	16				1	
Elm			404			
West	156	206	422	ĺ	9	
Court	172	466	144		20	
Main	74				1	
Railroad	214	Ì	ĺ	ĺ	13	
North	40		ĺ	ĺ	2	
Prospect	40		Ì	Ì	2	
Park Ave.	48		ĺ	Ì	1	
Totals	1259	2028	1580	600	131	

STREETS STR						PIPE.						-	sais			чэ
Pay 32 235 26 368 470 1120 Pay 30 40 100 100 100 100 100 1120 <t< th=""><th>STREETS.</th><th>ni 0</th><th>.ni 8</th><th>.ni 01</th><th>.ni 21</th><th>ai SI</th><th>.ni 81</th><th>.ni 02</th><th>32 in.</th><th>24 in.</th><th>.ai 0£</th><th>.ni 9£</th><th>Catch-bas</th><th>Setard</th><th>Manholes</th><th>Open Dit</th></t<>	STREETS.	ni 0	.ni 8	.ni 01	.ni 21	ai SI	.ni 81	.ni 02	32 in.	24 in.	.ai 0£	.ni 9£	Catch-bas	Setard	Manholes	Open Dit
Vay 40 40 100 100 100 1120 8 726 100	Adams	32		26	368		470						13			
30 100	Appian Way		40				1120						က		<u>ස</u>	
Square September September September Square September Square September S	Appleton	30													-	
Square S	Arch				100	100								က	:	
193 193 193 194 195	Armory		55				-				-	7	1		÷	
10 148 224 40 130 200	Ashuelot		00					193			Ī		-1	:	.77	
10 296 400 130 930	Allen Ct.			726			:				:	-	4		:	
10 254 40 130 530 543 482 1200 530 543 482 1200 530 543 482 1200 540	Barker			296									9		:	
110 254 40 254 40 254 40 258 280 80 600 280 80 600 280 80 600 280 80 600 600	Baker		09		400	130		:		930				-	<u>~</u> :	
140 254 40 40 40 40 40 40 40	Beaver		303		482	1200		-					31	2	=	
110 148 224 40	Brook	40		:				-				-	വ		:	
15 425 15 425	Beech	110			40							:	9		:	
15 425 600	Blake	280										-	14	-	:	:
Square 28 214 806 500 500 500 500 500 500 500 500 500 5	Baldwin										_		က			
tuare 288 214 806 500 500 1652 288 50 500 500 500 500 600 320 1653 1932 1534 540 600 320 1653 1932 1534 540 600 500 600 500 600 500 600 500 600 500 600 6	Congress		30	- :						009	-	:	-1		:	
tuare 288 214 806 500 320 154 288 530 40 200 1653 1932 1554 540 20 1658 200	City Hall		200	-			-						4	2	:	
uare 16 62 325 288 50 574 uare 288 214 806 500 320 154 220 94 600 320 154 26 625 562 598 530 40 76 470 208 220 150 20 1653 1932 1534 540	Chestnut	:	- 1		:								က		- 1	
$\begin{array}{c ccccccccccccccccccccccccccccccccccc$	Carpenter	16		325	288	20	-			:	574		10		: 23	:
$\begin{array}{c ccccccccccccccccccccccccccccccccccc$	Carroll	288		806	200	:			:			:	19	23	-	-
[d 26 625 562 598 530 40	Central Square			009	320	154				:			22			
(d 26 625 562 598 530 40 76 470 208 220 50 1653 1932 1534 540	Center			94									4	က	:	
Color Colo	Church	26		562	598	530	40				-		23			
76 470 208 150 50 1653 1932 1534 540	Crossfield				220				-	:		-	21		:	
200 1653 1932 1534 540	Colorado	92		208			120						6		-	
200 1653 1932 1534 540	Coolidge	20												<u> </u>		
986 986	Court	007	Ξ		1534	240		:		-	-	-	47			
1007 Del 140	Cross	34											10			

ANNUAL REPORT

CITY OF KEENE

APPROXIMATE TABLE OF SURFACE DRAINS IN USE DEC. 1, 1928.—Continued.

					PIPE.							suis		S	dəi
STREETS.	.ai 9	.ni 8	.ni 01	.ni SI	.ni čl	.ai 81	.ni 0S	.ai SS	.ni þ2	.ai 08	.ni 9£	Catch-ba	Grates	Manhole	Open Di
Castle		32	30	126		85				-		5		-	
Davis		46	_	800	632	-						10		-	
Douglass		20										T			
Dover	12	226	273									9	1	_	
Dunbar	178	68	550	550								15			
Duffy Court		16	20									22		_	
Edwards	130	20	252	230								9			
Elliot		550	:									7	1		
Elm	218	208	342	2297		18	380					27	13		
Emerald	226	262	420	545	315		_					18	13	-	
Edgewood		-			:					-		10			
Eastern Ave.		20	:	92		4						4		-	
Fowler		36	526								:	4		<u> </u>	
Forest	_	330	150	_								6		2	
Fairview		20	388									LO.	23	:	
Franklin	20	480										00			
Foster	40	980										9		-	
Federal			140						_			7			
George		_		74						_		T			
Grant	-	40				_						23			
Gilsum		80	200	504					150			10	22		
Green		12		415									က		
Greenlawn	40	200										4		- :	
Grove	112	570										10			
Gurnsey	30	170										20	_	<u>:</u>	
Hardy Place		106	436							-	-	6		<u>:</u>	
Hvde	_	26							_	_		-		_	

						AN	IN	U.	A.	L :	RI	СP	O	R'	Г												101
η	Open Dite				:																						
	Manholes	-		류	-	- -	÷	<u>:</u>	-6	;	67	600	_	-	107	:	_	-		_	_	-	_	-	; -	<u>-</u>	급
	Setates	8		13	eo		-		-		000	īG	IC.	4	-	1	_	-		_	_	T	7	6	9	0	<u>-</u>
suis	Catch-bas	∞	21	77	12	-	: 1 er	0 0	-	- 67	200	54	4	-	1 29	2	2	70	20	H	000	673	LC	4	7	87	23
	36 in.	-		-		T-	-				-						_	_			-				-	_	_
	.ni 08		<u> </u>	-																							
	24 in.		: (24		:								656													
	.ni 22													550													
	.ni 02																								<u> </u>		
	.ai 8I						. –				9		210	230											_		
PIPE.	ai čI					<u> </u>		630	_			728												275			1073
	"ni Sľ	250	i.	270	_	<u>:</u>	34				_	1538				710	140		260						630	44	196
	.ni 01		402		_	102		224			1277		68			126	:	176	. :		812	_	380				
	.ai 8					68		84	55	40	3293	1040			300		40	190	90		28	130	112	20		40	422
	ai 6	20	240	140	1007		9				173	212		95	80							100	20				
	STREETS,	Harrison	High	lowalu Felond	Statud	Kingsbury	Kelleher	Leverett	Lamson	Maple	Main	Marlboro	Mechanic	Madison	Middle	McKinley	North	North Lincoln	Norway Avenue	Oak	Page	Pine	Pearl	Pleasant	Probate	Prospect	Park Avenue

APPROXIMATE TABLE OF SURFACE DRAINS IN USE DEC. 1, 1928.—Continued.

Action 16 16 16 16 17 18 18 18 18 18 18 18 18 18 18 18 18 18	_				_	_	ţS		S	[D]
enue 18 22 260 220 564 enue 77 116 1330 77 116 1330 77 116 1330 77 1083 1080 77 1083 1080 77 1083 1080 77 1083 1080 78 1080 78 1080 78 1080 79 10 80 12 100 80 12 100 80 12 100 80 12 100 80 12 100 80 12 100 80 12 100 80 12 100 80 12 100 80 12 100 80 12 100 80 12 100 80 12 100 80 12 100 80 12 100 80 12 100 80 12 100 80 12 12 100 80 12 12 100 80 12 12 100 80 12 12 12 100 80 12 12 12 12 100 80 12 12 12 12 12 12 12 12 12 12 12 12 12			.ni 02			.ai 9£	Catch-ba	Grates	Manhole	Open Dit
enue 200 385 828 564	220	_		_	_		87			
168 376 288 300 100					-		16		+	
168 376 288 1080 300 1	330						12			
Ct. 692 60 1083 1080 300 son Court 26 276 220 220 son Court 26 200 250 220 ss 70 609 250 250 ss 76 112 44 42 ss 76 112 44 42 incoln 26 380 950 775 avine 16 124 431 431 avine 6 164 376 94 ss 24 335 772 180	-	1290	_				31		-	
Son Court 692 72 1083 1080 80	300		628				2	22	4	
7 Ct. Ct. 62 200 276 220 son Court 26 20 250 250 220 son Court 30 80 12 100 100 es 76 147 44 42 42 fs 1180 465 86 342 fncoln 26 380 950 775 775 avine 6 164 376 94 94 fs 124 431 71 431 fs 124 335 180	080	-	:		128	920	51		9	-
son Court 40 200 220 26 26 20 220 80 12 100 100 70 609 250 100 85 147 44 42 18 106 86 342 180 465 380 950 775 avine 6 164 376 94 24 335 180 94 94	- :	-					9			
es 76 112 100		-		_	-		ച	-	-	
es 76 112 100	_		-				Ŧ		-	
es 76 609 250 100 609 250 100 609 250 100 609 250 100 609 250 100 609 250 100 609 250 100 609 60 60 60 60 60 60 60 60 60 60 60 60 60		-		67	28				-	
es 70 609 250 42 42 42 42 42 44 42 42 44 42 44 42 44 42 44 44	100	-					11	F	:	
es 76 147 44 42			-	-	-		2	00		
avine 6 164 376 94 94 94 94 94 94 94 95 95 95 95 95 95 95 95 95 95 95 95 95	42	250					4	က	+	
avine	342			4			=		-	
avine 180 465 950 775 avine 16 124 376 94 8 8 950 8 95		-		-			22		-	
avine 16 124 431		_	_	_	_		10		+	
16 124 431	775						23		-	
16 124 431 6 164 376 94 6 164 376 94 6 172 180 6 172 180				-			T			
71 431 6 164 376 94 72 180			-				က	=	-	
6 164 376 94 24 335 180		:					6		:	
24 335 180 1 180 1 1 1 1 1 1 1 1 1 1 1 1 1 1 1		_	21						+	
24 335 94 72 180		-		_			11	N		
24 335 180	94	-	- !	-			ಣ	ಣ	-	
72 180		_					4		-	
CEL TO		626					2	Ħ	€ 63	
210 010		-		-			10			-
1012 2503 336		09	09	319	6		52	က	_	

CITY OF KEENE

APPROXIMATE TABLE OF SURFACE DRAINS IN USE DEC. 1, 1928.—Continued.

цэз	Open Di							720	10602	1536	2560 2214	17195
S	Manhole	=		4						0.1		185 47
	Grates	14	18 3	П	9			41				:
suis	Catch-ba	15.22	702	6 22	16	014		, 	7	7		1233
	36 in.											921
	.ni 0£											574
	.ni \$2		310				855			1263		550 4473
	.ni SS	-										
	.ni 02			324						307		2733
	.ni 81		250	200			360		2400	613	246	7082 32834 29317 33644 13832 8884
PIPE.	.ni čl		1413	610				$\frac{1052}{180}$	20	214	1400	13832
	.ni 21	1830	2748	1112				140	340	16		33644
	.ni 01	78	448 310	278	200	200			340	54		29317
	.ni 8	548	470	428	182	40			240			240
	.ni 0	934	30		392				350			7082
	Streets.	Washington Avenue	water Wilson West	Wells Winchester	Wyman Way Winter	Wilbur Woodburn Wilcov Torrage	Private Land	St. James to River Roxbury to Water	Railroad Land Elliot to brook	Beaver Brook Portland to West	Tannery Ditch Arch to West	Beech Hill Filter

RECAPITULATION

Manholes	47
Catch basins	1233
Grates	185

Pipe drains, 134,844 ft. equals 25 miles, 2844 ft.

Stone drains, 710 ft.

Open drains, 17,195 ft. equals 3 miles, 1355 ft.

1300 tons of sand were placed in the Beech Hill and Stone Dam filters.

For extensions Water, Sewer & Drains see tables.

All services changed from galvanized pipe to brass pipe under the eement roads and manholes built for water gates and sewer stand pipes.

RECOMMENDATIONS

I respectfully recommend:

St.

That the pipe be cleaned in the following streets: Eastern Ave. from Marlboro St. to Water St. to Lincoln

Lincoln St. from Water St. to Beaver St.

Beaver St. from Lincoln St. to Washington St.

Appian Way, from Main St. through Madison St. to Winchester St.

Court St. from West St. to the Altitude Valve.

Park Ave., from West St. to Arch St.

Emerald St., from Main St. to Ralston.

Ralston St., from Emerald St. to Winchester St.

Winchester St., from Madison to Pearl St.

Pearl St., from Winchester St. to West St.

That the 2" pipe in Pleasant Street be replaced with 6" pipe.

That the 2" pipe in Greenlawn Street be replaced with 6" pipe.

That the 2" pipe in Davis Street be replaced with 6" pipe.

Respectfully submitted,
PAUL F. BABBIDGE,
Superintendent.

REPORT OF ASSESSORS

To the Honorable Board of Mayor and Aldermen of the City of Keene:

The Board of Assessors of the City of Keene respectfully submit the following report as provided by the terms of the ordinance under which said board was created.

Total appraised valuation of all the real estate in the city assessed for taxation for the year 1928.

Land and buildings, Mills and machinery, \$16,310,662 00 1,370,199 00

\$17,680,861 00

Total appraised valuation of all the personal estate in the city assessed for taxation for the year 1928,

\$2,836,361 00

Total valuation, not including automobiles,

\$20,517,222 00

Tax rate, \$2.35.

National Bank tax,

Taxes on real estate and personal, Taxes from polls, 7,260, \$482,155.93 14,520 00

State and county taxes, on exempted properties,

2,222 94 6,047 00

Amount to be collected by tax collector for the year 1928,

\$504,945 87

THE REAL ESTATE WITHIN THE CITY LIMITS OWNED BY THE CITY AND THE VALUE OF THE SAME

Ward	
4. Wheelock park, 23.97 acres; addition, 15.35,	\$10,000 00
2. Robin Hood forest, 83 acres,	5,000 00
2. *City Park, 16.15 acres.	
2. Children's Wood park, 12 acres,	300 00
2. Minister lot, 55.50 acres,	600 00
3. Central Park, 0.40 acres.	
1. City pasture, 68.70 acres, and buildings,	8,000 00
3. *Sylvan Lake, 73.97 acres.	
2. Stone crusher lot, 14.37 acres.	
1. Fairfield land, 18.60 acres,	3,000 00
Brooks land, 1 acre,	50 00
4. Ladies' Wildwood park, 12.25 acres,	5,000 00
2. City Hall block,	150,000 00
3. City fire station,	50,000 00
2. Land and buildings in rear of City Hall,	25,000 00
Sand bank, Lower Main Street,	3,000 00
Dinsmoor Woods,	2,500 00
Faulkner & Colony,	2,000 00
Fuller Park,	10,000 00

^{*}See property Keene Water Works.

EXEMPTIONS BY VOTE OF CITY GOVERNMENT

EXEMPTED PROPERTIES PAYING CITY AND COUNTY TAXES

Carey Manufacturing Co., machinery, \$5,000; stock in trade, \$17,000; lands and buildings, \$32,000, expires February 19, 1930.

Keene Silk Fibre Mills, Emerald Street, land and buildings, \$45,000; machinery, \$38,000; stock in trade, \$30,000; expires October 2, 1929.

McElwain Co., new brick building, \$100,000; stock in trade, \$48,645; machinery, \$62,000; expires February 19, 1930.

Sprague & Carleton, off West Street, machinery, \$9,500; stock in trade, \$61,000; land and buildings, \$65,000; expires March 30, 1930.

Wasookeag Woolen Mill, machinery, \$41,000; stock in trade, \$47,500; expires June 6, 1928.

APPRAISED VALUE OF REAL ESTATE IN BUSINESS DISTRICT

	DISTRICT	
Wa	rd	
5.	Abbott Grocery Co., buildings and land. Buildings, Railroad Square,	8,000 00
	9,380 square feet land,	12,000 00
5.	American Express Building,	5,500 00
4.	Ashuelot-Citizens Bank, area of land, 2,135 square feet.	
	Value of land,	15,000 00
	Value of buildings,	85,000 00
5.	Baldwin, C. C., 4,518 square feet of land and Commercial Garage,	17,000 00
3.	Ball's Block, area of land, 8,312 feet.	
	Value of land,	45,500 00
	Value of buildings,	29,500 00
1.	Bardis, Mrs. A., South Portion Eagle Hotel, Land and Buildings,	20,000 00
3.	Bennett, Frank J.	
	House, Washington St.,	
	and Block,	70,000 00
	Land, 12,715 sq. ft.,	30,000 00
4.	Bloomer Carl F., Armory.	
	Land, 10,300 sq. ft.,	10,000 00
	Building,	9,000 00
1.	Borafsky, Isadore, Railroad St., 4,950 sq. ft.	

12,000 00

Land and buildings,

Wa	ard		
1.	Barry, Riehard M., area of land, 5,200 feet.		
	Value of land, R. R. Street,	4,440	00
	Value of buildings,	2,560	00
5.	Boston & Maine Railroad, land and garage		
	and round house,	10,500	00
2.	Bridgman, Chas. Estate, area of land, 3,780 feet	•	
	Value of land,	15,200	00
	Value of buildings,	34,800	00
5.	Booras & Meleones, area of land, 2,770 feet.		
	Value of land,	13,850	00
	Value of buildings,	46,150	00
4.	Chamberlain, W. P. Co., area of land, 10,320		
	feet.		
	Value of land,	50,000	00
	Value of buildings,	150,000	00
2.	Cheshire County Bank, area of land, 5,763 feet.		
	Value of land,	28,800	
	Value of buildings,	91,200	00
5.	Cheshire National Bank, area of land, 1,975 feet		
	Value of land,	10,000	
	Value of buildings,	50,000	00
2.	Colony, George H. Estate, area of land, 5,118		
	square feet.	04.000	0.0
	Value of land,	21,000	
_	Value of buildings,	64,000	
5.	Crystal Cafe, land and buildings,	14,000	00
5.	Doukas Bros.	10.000	00
	Land,	12,000	
0	Building,	13,000	00
3.	* ' -	7.000	00
	Value of land,	7,000	
E	Value of buildings,	14,000	
-5.	Cushing, J. Estate, buildings,	5,000	
	8,397 square feet, land,	11,500	00

	ard		
1.	, ,		
	5,885 feet.		
	Value of land,	5,000	
	Value of buildings,	10,000	00
1.	Duffy Mary A., Church Street, area of land,		
	3.385 square feet.		
	Value of land and building, French block,	5,000	00
	Value of buildings and land,	6,000	00
5.	Elliot, W. H. & J. W., area of land, 11,235		
	square feet.		
	Value of land,	51,000	00
	Value of buildings,	109,000	00
	Elliot, W. H. Est. and J. W.,	,	
	4,530 sq. ft. land,	22,000	00
	Value of buildings,	43,000	00
1.	Ellis, Mrs. Bertram, area of land, 61,880 square	,	
	feet.		
	Value of land,	165,000	00
	Value of buildings,	85,000	
1.		,	
	Value of building,	20,000	00
	Fitch and Sturtevant, Church and R. R. St.	,	
	16,300 sq. ft. land, value of land,	17,000	00
	Value of buildings,	28,000	00
5.		,	
	feet.		
	Value of land,	30,000	00
	Value of buildings,	30,000	
5.		,	
	square feet.		
		0.000	00

St. James Street. Value of land,

Value of buildings,

Howe, Reginald, West St.,

3,006 sq. ft. land,

Value of buildings,

9,000 00

31,000 00

12,000 00

48,000 00

Wa	rd		
4.	Keene Savings Bank, 1,320 square feet.		
	Value of land,	6,000	00
	Value of buildings,	24,000	00
5.	Keene Washing Products Co., Railroad St.,		
	7,348 feet land and building,	4,000	00
1.	Lane, Elisha F., E. F. L. Block, area of land,		
	10,250 square feet.		
	Value of land,	51,250	00
	Value of buildings,	108,750	00
1.	Lane block, area of land, 28,880 square feet.		
	Value of land,	77,000	00
	Value of buildings,	138,000	00
3.	Keene National Bank.		
	Area of land about 5,350 sq. ft.	26,750	00
	Value building,	108,250	00
5.	Lane, E. F., Exchange block, area of land,		
	Value of land,	30,000	00
	Value of buildings,	70,000	00
5.	Latchis, Demetrios, total area of land, 28,905		
	square feet,	80,909	00
	Lamson block and theatre,	104,091	00
5.	Latchis, Demetrios, Main and Commercial St.,		
	Value of land,	25,000	00
	Value of buildings,	140,000	00
3.	Libbares, George and Fred, area of land,		
	2,485 square feet.		
	Value of land,	4,970	00
	Value of buildings,	20,030	00
2.	Medvidofsky, Morris, Est., Roxbury St.,		
	7,200 sq. feet.		
	Land and buildings,	16,500	00
2.	Melvin, James T., area of land, 7,800 square		
	feet.		
	Value of land,	7,000	
	Value of buildings,	13,000	00

Wa	rd		
3.			
	5,670 sq. ft. of land,	17,000	00
	Value of building,	41,000	00
1.	Newberry, J. Co., area of land, 9,430 sq. ft.		
	Value of land,	47,150	00
	Value of buildings,	127,850	00
5.	, , , , , , , , , , , , , , , , , , , ,		
	Street, area of land, 3,504 square feet.		
	Value of land,	6,000	
	Value of building,	18,000	00
5.	, , , , , , , , , , , , , , , , , , , ,		
	square feet.	0.000	00
	Value of land,	9,000 36,000	
	Value of buildings,	30,000	UU
1.	Nims, Mrs. Sidney A., Church Street, area of land, 3,537 square feet.		
	Value of land,	7,074	00
	Value of buildings,	20,926	00
1.	O'Neil, Daniel E. land and buildings,	23,000	00
	Public Service Co. of N. H.,		
	24,150 sq. ft. land,	72,450	00
	Buildings,	27,550	00
5.	Pananides Blk., land and building,	26,500	00
1.	Petts, Ferdinand, area of land, 10,000 square feet.		
	Value of land,	13,000	00
	Value of buildings,	5,000	
1.	Paquet, Marie, Proctor Court.	Í	
	Laundry and machinery and cement		
	building,	6,500	00
1.	Robertson Motor Co., land and buildings,	61,000	00
1.	Saunders, Joseph F., area of land, 5,788 square	,	1
	feet.		,
	Land and buildings,	2,500	00

20,000 00

Wa	rd.		
5.	Sentinel Printing Co., area of land, 4,815 square feet.		
	Value of land,	24,075	00
	Value of buildings,	85,925	
	Shedd, Chas. G., cor Winter St.	00,020	00
	Value of land, 1,800 sq. ft.,	9,000	OΩ
	Value building,	16,000	
1	Spencer Hardware Co., area of land, 9,690	10,000	00
Τ.	square feet.		
	Value of land and buildings,	23,000	00-
9	Stone, Charles H. Estate, area of land, 2,025	25,000	00
2.	square feet.		
	Value of land,	10,125	00
	Value of buildings,	21,875	
1.	Swift & Co., area of land, 2,370 square feet.	21,010	00
	Value of land and buildings,	8,000	00
5.	Tierney, John C., area of land, 1,465 square fee	,	
	Value of land,	7,335	00
	Value of buildings,	17,165	
5.	Whitney, Roy V.	ĺ	
	Value of land,	11,300	00
	Value of buildings,	18,700	00
5.	Whipple, Fred O., area of land, 4,182 square		
	feet. Part of Lamson property.		
	Value of land,	15,260	00
	Value of buildings,	24,740	00
1.	Whipple, Fred O. Est., Merriam Property		
	and Scenic Theatre.		
	Land and Buildings,	35,000	00
4.	Whitcomb, Elbridge G. Estate, area of land,		
	5,676 square feet.		
	Value of land,	28,380	
	Value of buildings,	26,620	00

1. Wright, Mrs. J. H., area of land, 9,200 square ft.

Value of land and buildings,

APPRAISED VALUE OF ALL MANUFACTURING PLANTS IN CITY FOR 1928

Ashuelot Shoe Co., machinery,	8,304	00
Beaver Mills, land and buildings,	150,000	00
Machinery,	5,000	00
Beverstock, C. D. Co., machinery,	6,850	00
Burr Foundry Co., land and buildings (O. E. Cain),	14,500	00
Conn. River Power Co. of N. H.		
38 Towers 204—Poles and wire,	74,500	00
Crescent Shoe Co., machinery,	6,350	00
Daly Bros. Shoe Co., machinery,	25,000	00
Demerette, Fisher & Co., Emerald Street, land and		
buildings,	22,000	00
Dodds Granite Co., land and buildings,	15,000	0 0
Faulkner & Colony Mfg. Co., land and buildings,		
and Machinery,	210,000	
Fish, A. E. & Co., shops, land and machinery,	23,500	
General Ice Cream Corp., machinery,	1,000	
Golding-Keene Co., land and buildings,	11,000	
Machinery,	25,000	
Goodnow, W. L. Co., machinery,	2,000	00
Gurnsey Bros. Co., machinery,	500	
Gurnsey, R. F., machinery,	500	
Hop Lee Laundry, machinery,	500	
Impervious Package Co., land and buildings,	18,000	
Machinery,	4,000	
Pearl Street, land and buildings,	20,000	
International Narrow Fabric Co., land and building		
Machinery,	30,000	
Jones, Robert C. Est., land, shop,	3,800	
Jones, William E., shop,	1,800	00
Joyce & Dedo, machinery,	800	
Kafelt Mfg. Co., machinery,	4,000	00
Keene Artistic Narrow Web Co.,		
Factory No. 1 and 2,	40,000	
Machinery,	32,500	00

Keene Chair Co., land and buildings,	20,000 00
Machinery,	3,300 00
Keene Glue Co., land, buildings,	10,000 00
Keene Glues Inc., machinery,	500 00
Keene Mica Co., land and buildings,	17,600 00
Machinery,	1,200 00
Keene Washing Products Co., land and buildings,	4,000 00
Machinery,	500 00
Keene Woodenware Co., land, buildings and ma-	
chinery,	70,000 00
Kingsbury Mfg. Co., buildings and land,	85,000 00
Machinery,	30,000 00
Kingsbury Machine Tool Co., factory building,	35,000 00
Latchis, Demetrios, machinery,	4,000 00
Lane, Elisha F. Estate, brick building (Water St.),	18,000 00
Lane, Fred E., land and building,	20,000 00
Machinery,	1,500 00
Lombard Auto Co., shops and machinery,	1,200 00
Lynnwood Heel Co., land and buildings,	35,000 00
Machinery,	15,000 00
Markem Machine Co., machinery,	6,000 00
Martell, A. E. Co., land and buildings,	50,000 00
Machinery,	40,000 00
Nordman, A. C., shop and machinery,	700 00
N. E. Box Co., land, buildings and machinery,	35,000 00
N. H. Mica & Mining Co., land, buildings and ma-	
chinery,	10,000 00
Norwood, Calef Co., mill and machinery,	20,000 00
Paquette, Marie, laundry and machinery,	5,500 00
Perkins Machine Co., factory and house,	28,000 00
Machinery,	5,000 00
Pitcher & Coogan, land, 3,000 square feet, and	
buildings (Keene Screen Co.),	3,500 00
Machinery,	900 00
Pittsburg Plate Glass Co., land and buildings,	15,000 00
Machinery,	19,805 00

Putnam, Fred A. Mfg. Co., land, buildings and		
machinery,	21,000	00
Putney, C. G., laundry building house, land and		
machinery,	17,000	00
Rosseau, Octave, shop and machinery,	2,300	00
Russell, C. L. and Sons, land and buildings,	35,000	00
Machinery,	4,000	00
Scenie Theatre, machinery,	1,500	00
Sentinel Printing Co., land and buildings,	110,000	00
Machinery,	40,000	00
Swan & Whitcomb, land and building,	13,500	00
Thayer Portable House Co., mill and machinery,	5,000	00
Warner Box Co., machinery,	2,000	00
Wassookeag Woolen Mfg. Co., land and buildings,	41,000	00
Watch The Wear Overall Co., factory, land and		
machinery,	26,750	00
Wilcox Comb Co., factory and land,	60,000	00
Machinery,	15,000	00
Wright, John A. & Co., land, buildings and ma-		
chinery,	28,000	00
Woods, Donald E., old pottery building,	5,000	00

STOCK IN TRADE OF MANUFACTURERS AND BUSINESS CONCERNS OF \$500 OR MORE

Abbott Grocery Co.,	\$116,982 00
Adams, Mrs. Charles E.,	700 00
Aldrich Co.,	3,500 00
Amsden, Harry A., Mrs.,	11,891 00
Applin, E. H.,	3,000 00
Army and Navy Store,	10,000 00
Ashuelot Shoe Co.,	23,000 00
Auto Supply Co.,	2,500 00
Balch Bros.,	6,700 00
Bisbee, Kenneth D.,	1,200 00
Berkley Textile Co.,	9,500 00
Brault, Silver,	2,000 00
Bullard, Ervin M.,	700 00
Butler, O. B.,	500 00
Bay State Tea & Butter Co.,	1,100 00
Beaver Mills,	45,000 00
Bullard & Shedd Co.,	18,000 00
Bardis, James J.,	9,400 00
Beedle, C. C. & Co.,	6,100 00
Bennett, F. J. & Co.,	14,000 00
Bent, J. H.,	3,000 00
Beverstock, O. D. Co.,	9,090 00
Bergeron, Arthur P.,	14,000 00
Bon Ton Restaurant,	1,000 00
Burley, Harry H.,	22,000 00
Batchelder Tire Service Co.,	1,500 00
Bloomer & Haselton,	16,006 00
Brooks, Clarence W.,	2,000 00
Burr Foundry Co., O. E. Cain,	2,500 00
Boufford, Nora,	500 00
Brisk, Joseph L.,	800 00
Boufford Bros.,	3,000 00
Brown, W. N.,	7 50 00

Boston Cash Store,	1,200 00
Butterfield, Andrew,	700 00
Carpenter, F. A. & Co.,	4,000 00
Carroll, Edw. G.,	1,000 00
Central Market,	2,458 00
Cheshire Clothing Co.,	18,500 00
Chabbott, Eli,	7,200 00
Chamberlain, Wm. P. Co.,	107,783 00
Cheshire Beef Co.,	6,986 00
Cummings, Fred J., ice and lumber,	4,000 00
Cushing, J. & Co.,	15,000 00
Carter Coal Co.,	7,000 00
Cheshire Oil Co.,	2,500 00
Chilton, Thomas,	700 00
Crescent Shoe Co.,	21,000 00
Crocker, Harry, 2 places,	2,500 00
Cloverdale Co.,	2,224 00
Carpenter, Earl C.,	4,000 00
Cohen, Louis (Market),	1,200 00
Cheshire Coal Co.,	4,094 00
Cook, George L.,	2,000 00
Carkins, Chas. S.,	500 00
Cutler, H. E.,	500 00
Daly Bros. Shoe Co.,	35,000 00
Danglo, Anthony,	500 00
Davis & Harris,	10,000 00
Damon, Jonas,	600 00
Davis, Archie,	7,000 00
Doukas Bros.,	3,000 00
Duffy, John M.,	14,500 00
Davis, Harold W.,	800 00
Demerette Fisher & Co.,	5,000 00
Duchesneau, Thos. J.,	1,300 00
Dean, L. H. Grain Co.,	1,184 00
D'Intino Pasquale,	500 00
Douglas Shoe Co.,	5,600 00

Ellis Bros., Co.,	1,000 00
Eames, George H. & Son,	11,000 00
Fairbanks, O. K. & Son,	12,000 00
Fairfield, Guy,	12,000 00
Fitch Motor Co.,	5,000 00
Fishman Department Store,	4,000 00
Fish, A. E. & Co.,	20,000 00
First Nat'l Stores Inc. (3 stores),	6,550 00
Farr, Norman H.,	6,000 00
Faulkner & Colony Mfg. Co.,	144,800 00
Finkelstein, Julia,	3,500 00
Fitch, Milan,	1,800 00
General Ice Cream Corp.,	500 00
Grower, Harry C.,	9,000 00
Giffin Coal Co.,	11,000 00
Giffin, John,	2,500 00
Goodell Art Store,	500 00
Gorges, Howard H.,	1,200 00
Goodnow Specialties Corp.,	10,000 00
Goodnow, W. L. Co.,	105,000 00
Gurnsey Bro. & Co.,	14,000 00
Gurnsey, N. G. & Co.,	17,000 00
Gurnsey, Robert F.,	700 00
Golding-Keene Co.,	7,417 00
Gorges, Edward & Son,	1,000 00
Greenleaf, Harry,	500 00
Hansson, Nils,	1,500 00
Harvey, Clarence E.,	1,000 00
Hewett, C. B. & Bro., at Glue Co.,	600 00
Holton, Fanny M.,	600 00
Howard, O. J. & Co.,	2,000 00
Houran, D. F., Inc., 2 stores,	2,550 00
Houpis, Nick J.,	1,000 00
Holbrook Grocery Co.,	146,210 00
Hmiliko, Jacko,	500 00
Holbrook, Geo. E. & Co.,	8,550 00

Holdredge & Hilton,	3,100 00
Howe, Fred E.,	1,000 00
Howes, Jean P. & Co.,	4,500 00
Howe & Hayward,	6,000 00
Howe, Reginald F.,	1,900 00
Herdman, Walter S.,	700 00
Impervious Paekage Co.,	22,000 00
International Narrow Fabric Co.,	16,000 00
Jaquith, Forrest L.,	800 00
Jennison, Warren H.,	4,500 00
Johnson, Ernest A.,	5,000 00
Joyce & Dedo,	500 00
Kafelt Mfg. Co.,	1,200 00
Kazanas Bros., 2 stores,	3,700 00
Keating, Jeremiah and James,	700 00
Keene Cash Market,	2,000 00
Kirk, Walter and Herbert,	500 00
Katheryn Gown Shop,	1,000 00
Keene Glues Inc.,	1,500 00
Keene Woodenware Co.,	90,000 00
Kingsbury Mfg. Co.,	83,867 00
Knowlton & Stone Co.,	50,000 00
Keene Chair Co.,	25,000 00
Keene Miea Co.,	3,150 00
Keene Screen Co.,	5,600 00
Ken-Gray Garage,	12,500 00
Kimball, Edw. L.,	2,000 00
Kingsbury Machine Tool Co.,	30,300 00
Keene Coal Co.,	7,000 00
Keene Washing Products Co.,	2,847 00
King, Lewis S.,	1,500 00
Knight, Oscar A.,	700 00
Keene Artistic N. W. Co.,	30,000 00
Keene Oil Co.,	5,000 00
Knowlton, Geo. F.,	1,000 00
Kidder & Whitehouse,	1,850 00

r 11 110	1 000 00
Lane, Fred E.,	1,200 00 2,000 00
Leveroni, R. P.,	,
Lesure, George H.,	1,000 00
Litchman, Hyman,	1,500 00
Ladies' Dry Goods Exchange,	10,050 00
Lombard Auto Co., Inc.,	1,200 00
Levine, Harris,	2,500 00
Libbares Bros.,	1,500 00
Lincoln, G. L., Furniture Co.,	14,000 00
Linen Shop,	2,000 00
Lis, Michael,	1,700 00
Lynn Wood Heel,	20,000 00
Mansfield, Harry E.,	1,000 00
Melvin, James T.,	2,000 00
Messer, Edward L.,	4,750 00
Markem Machine Co.,	8,000 00
Miller BrosNewton,	21,000 00
Medvidofsky, M., Estate,	2,500 00
Martell, A. E. Co.,	97,000 00
Martin, Clifford,	1,500 00
Masiello, Mettio V.,	1,000 00
Molly's Shop,	1,000 00
Mostaci Ermino,	500 00
Morin, Fred J.,	700 00
Morganmade, Inc.,	13,377 00
Naramore, Frank J.,	600 00
Nolin's, Inc.,	12,000 00
N. E. Box Co.,	25,900 00
Nims, Arthur B.,	12,650 00
Nims, Walter T.,	1,000 00
Neugebauer, Henry G.,	3,500 00
Norwood, Calef & Co.,	95,000 00
N. H. Miea & Mining Co.,	11,500 00
O'Brien, Timothy,	500 00
O'Neil, Daniel,	1,000 00
Outlet Stores,	10,000 00
Outliet Stores,	10,000

Occhipinti, Frank,	500 00
Parker, Calvert,	1,000 00
Patnode, Fred J.,	2,000 00
Pearson Bros.,	31,000 00
Pearson, Wm.,	15,000 00
Peerless Laundry,	500 00
Perry, James L. & Co.,	6,000 00
Perkins & Griffin,	5,215 00
Perkins Machine Co.,	4,000 00
Pelletier, Winfred,	1,000 00
Pollard, Helen S.,	1,500 00
Phelps Piano Co.,	2,000 00
Pike & Whipple,	10,000 00
Pittsburg Plate Glass Co.,	17,340 00
Public Service Co. of N. H.,	63,295 00
Putnam Mfg. Co.,	2,650 00
Putney, Charles G.,	500 00
Puritan Candy Shop,	1,600 00
Perry, Frank W.,	500 00
Platts, Geo. O. & Co.	500 00
Quint, Abraham,	9,500 00
Quinn, Arthur W. Estate,	1,500 00
Rivers, W. C.,	500 00
Rice, Herman C.,	3,200 00
Robinson-Brett Lumber Co.,	30,000 00
Roun'dy, Louis E.,	26,000 00
Reynolds, Judson A.,	1,000 00
Robertson Motor Co.,	35,000 00
Russell, C. L. & Sons,	47,000 00
Roche, Carl,	500 00
Roehe, M. G.,	2,000 00
Rowell, A. N.,	900 00
Sallie Wellman Book Shop,	1,200 00
Scott, Averell May Tag Co.,	1,400 00
Scott, Glenroy W.,	1,500 00
Sibley Oil Co.,	3,500 00

Sands, Taylor and Woods, at O. K. Fairbanks &	& Son. 729	00
Sawyer, Walter A.,	7,000	00
Sawyer, Wm. W. Estate,	3,380	
Sentinel Printing Co.,	5,000	00
Service Wood Heel Co.,	3,000	00
Shea & Culliton,	2,250	00
Smyth Specialty Store,	1,850	00
Spalter's Book Store,	6,800	00
Spencer Hardware Co.,	131,267	00
Springfield Towel Supply Co.,	500	00
Standard Oil Co.,	20,000	00
Safford, Perley F.,	13,100	00
Spaulding, M. O.,	4,000	00
Stearns, Frank F.,	8,000	00
Stearns, Harry E.,	1,000	00
Steele, George W.,	4,500	00
Sterling, E. O.,	550	00
Stickney, Clarence E.,	4,000	00
Stone Geo. F., Est.,	800	00
Stewart Motor Sales Co.,	1,000	00
Stone, John M.,	500	00
Storey, F. S.,	3,000	00
Swift & Co.,	4,500	00
Spaulding, Harry,	1,000	
Sturtevant, Clifford L.,	10,450	
Surprise Store,	625	
Sweeney, Edwin C.,	2,000	
Singer Sewing Machine Co.,	575	
Towne, Geo. E.,	786	
Town, Andrew E.,	500	
Toomey, W. V. & Co.,	2,500	
Tatelman, Louis,	5,000	
Thayer Portable House Co.,	9,500	
The Great A. & P. Tea Co., 4 stores,	8,084	
Tilden, George H. & Co.,	15,810	
Tasivlas, John,	1,000	00

Vigneault, Henry J.,	3,200 00
Woods, D. E.,	
	700 00
Warner Box Co.,	2,000 00
Watch the Wear Overall Co.,	30,0 00 00
Whiteomb, J. Fred,	15,000 00
Willard, Leon M.,	5,150 00
Wileox Comb Co.,	71,000 00
Williams, Don J.,	6,650 00
Woods, Frank,	3,525 00
Woods, Donald E.,	700 00
Woodworth, F. W. & Co.,	9,241 00
Wright, William E.,	500 00
Wright, J. A. & Co.,	6,000 00
Watkins, Karl,	1,000 00
Waling, Donald, Est.,	1,000 00
Wyman, D. H. and F. D.,	2,000 00
Wilson, Harry E.,	2,000 00
Yettaw, Louis W.,	1,500 00
Yettaw, David,	500 00
Zimmerman, Geo. W., Jr.,	1,500 00
Zimmerman Bros., Garage,	2,500 00
,	2,000 00

POLL TAX ABATEMENTS FOR 1927

Adams, Selma, here temporarily.

Alfond, Rose, lives in Lynn.

Alfond, Simon, lives in Lynn.

Amiss, Nellie, dead.

Amlaw, Octavia, over 70.

Anderson, Selma, not taxable.

Appleyard, Grace, not taxable.

Appleyard, John, not taxable.

Aubin, Samuel, duplicate tax.

Bahan, Alice, duplicate tax.

Bagley, Mrs. J., dead.

Bean, Clarence, moved to Springfield.

Bean, Genevieve, moved to Springfield.

Beauregard, John, charity.

Beauregard, Mrs. L. J., not 21.

Berger, Abe, not taxable.

Beville, Joseph, duplicate tax paid.

Blake, Ethel, duplicate tax paid.

Blanchard, Dorothy, not 21.

Blow, Francis, not taxable.

Boin, John, World War Veteran.

Boynton, Mildred, not taxable.

Brown, Eva, dead.

Burke, Effie, dead.

Burke, Eva, not taxable.

Brooks, Yvonne, not 21.

Bushey, Homer, World War Veteran.

Buswell, Irene, not 21.

Buswell, Mrs. Edgar, not 21.

Bradbury, Mary, charity.

Calderello, Caromel, duplicate tax paid.

Canderel, Tony, World War Veteran.

Canty, William, over 70.

Carkins, Edward, here temporarily.

Carkins, Harriet, here temporarily.

Cass, Ada, not 21. Cass, Lyman, World War Veteran. Chabot, Eli, Jr., World War Veteran. Chapman, C. E., lives in Peterboro. Chapman, Mrs. C. E., lives in Peterboro. Chukler, Lewis, address unknown. Chukler, Mary, address unknown. Clark, Willard B., not 21. Colgrove, Kate, soldiers widow. Collins, Hazel L., not taxable. Cone, Dwight W., World War Veteran. Connors, Harry, paid in Sullivan. Cooper, William, error. Couter, Frank, World War Veteran. Croteau, Ernest, duplicate paid. Crowley, Mrs. B., over 70. Cutting, Henry, paid in Marlow. Cutting, Mrs. Henry, paid in Marlow. Dailey, Charles, World War Veteran. Decoto, George, paid in Wilton. Davis, Verna, error. Demers, Amy, unknown. Dillant, Edward, paid in Marlow. Dillant, Emma, paid in Marlow. Doane, Gladys, not taxable. Doinning, Lottie, duplicate tax paid. Doody, Etta, over 70. Drolett, Osee, World War Veteran. Ducette, Amanda, unknown. Duffy, Mary J., not taxable. Duncklee, Roy, not taxable. Duncklee, Mrs. Roy, not taxable. Duprea, Albert, unknown. Durant, Mrs. M. P., dead. Elliot, John World War Veteran. Fisher, Flora, paid in Winchester.

Forshey, Charles, left town.

Frizzett, Hulda, not found.

Fuller, Chester, not taxable.

Fuller, Mrs. Chester, not taxable.

Gibson, Edith, duplicate paid.

Gilbo, John, not found.

Gilbo, Mrs. John, not found.

Hale, Ethel, paid in Stoddard.

Hanley, E. T., World War Veteran.

Hanley, Mrs. E. T., duplicate tax.

Harper, Elizabeth, duplicate paid.

Harper, Louis, duplicate paid.

Hebert, Alcide, over 70.

Higgins, Christy, not taxable.

Horne, Stanley, moved to Concord.

Horrigan, Ellen, charity.

Howland, Daniel, World War Veteran.

Hulslander, Delia, charity.

Hurlbert, Blanche M., removed to Bellows Falls.

Hurlbert, Forrester, removed to Bellows Falls.

Johnson, Anna, charity.

Johnson, J. H., World War Veteran.

Karr, Vivian, not 21.

Kelley, Harriet, not 21.

Lacoille, Eva, not 21.

LaCoille, Harry, not 21.

Largane, Antoine, not taxable.

Langtry, Ethel, not taxable.

Langtry, Roy, not taxable.

Lashua, Mrs. Stewart, not 21.

Lemieux, Georgianna, soldier's widow.

Locke, Flora A., over 70.

Lower, Eddie, not taxable.

Lynch, John H., not taxable.

Lyndahl, J., unknown.

Marion, Leo A., World War Veteran.

Martin. Gordon E., not taxable. Mason, Fred, duplicate tax paid. Mathews, Frank, paid in Marlboro. McCann, Grace, charity. McCov. Clyde, lives in Gilsum. MePhee, Mauriee, not taxable. Miller, Henry, not 21. Miller, Mary, not 21. Mills, Robert, duplicate tax paid. Mills, Mrs. Robert, not 21. Miner, Mrs. Abigail, charity. Morse, James, error. Moultrop, Alford, World War Veteran. Northrop, Cora, paid in Maine. Noves, Sherman N., World War Veteran. Osgood, C. C., pays in Nelson. Page, Louis, pays in Nelson. Pappatholmes, Stavros, not taxable. Parenteau, Antonio, duplicate tax paid. Parker, Sarah A., over 70. Parker, Eugene O., not taxable. Parker, Walter, World War Veteran. Patnode, Fred, duplicate tax. Piper, George, not taxable. Piper, Gladys, charity. Pollard, L. C., pays in Marlow. Pollard, Mrs. Louise, pays in Marlow. Pollard, W. A., World War Veteran. Priest, Christina, lives in Nelson. Priest, Helen, lives in Nelson. Reed, Mrs. Parisina, over 70. Reed, Mrs. Walter, duplicate tax. Reed, Mrs. W. O., not taxable. Renzuella, Jerry, World War Veteran. Renzuella, Elizabeth, not 21. Reynolds, Edgar, World War Veteran.

Richardson, Lillian, unknown.

Ring, Mrs. Ellis, not taxable.

Rivers, Mrs. Charles, not 21.

Roberts, Henry, not found.

Robidoux, Harry, World War Veteran.

Rookus, John, not found.

Rowe, Walter, pays in Harrisville.

Rowe, Mrs. Walter, pays in Harrisville.

Russell, Mrs. John, over 70.

Sadaques, Israel, Spanish War Veteran.

Sargent, Walter, not taxable.

Scammell, Edith, lives in Brattleboro.

Scammell, John, lives in Brattleboro.

Secore, Lescore, charity.

Secore, Meline, charity.

Shaw, Chase, not 21.

Shea, Maurice, charity.

Smith, Charles J., left town.

Smith, Mrs. Charles J., left town.

Stafford, Rena, duplicate tax paid.

Starkey, Gladys, pays in Swanzey.

Swanzey, Frank, not taxable.

Sylvester, Frank, World War Veteran.

Sylcani, Raymond, not found.

Thomas, Sarah, World War Nurse.

Thompson, Mrs. Carl, not 21.

Tinker, Oscar, over 70.

Thayer, Mrs. Elmo, not 21.

Twitchell, Damon C., lives in Vermont.

Voudren, Henry, lives in Springfield.

Wallace, Mrs. Don, not taxable.

Walstrom, Ruth, not taxable.

Weare, Mrs. M. M., duplicate tax.

Webster, Paul, World War Veteran.

Weeks, Bernard, World War Veteran.

Weiner, Edna, lives in New York.

Wellman, Harry, World War Veteran.
White, Charles, World War Veteran.
White, John, over 70.
Woods, Henry, not found.
Woods, Velima, not found.
Wilson, Mrs. John B., not 21.
Willard, Mrs. Samuel, not found.
Woodward, Benj., not found.
Woodward, Mrs. Benj., not found.
Wright, Myrtle, not taxable.
Wyman, Edith J., duplicate tax paid.
Yelle, Mrs. James, not 21.

REAL ESTATE ABATEMENTS FOR 1927

Alliton, Donald H., over assessment,	\$22	05
Batchelder, John H., duplicate tax,	4	90
Beaver, Mills, over assessment,	245	00
Beauregard, James, duplicate tax,	80	85
Bell, Harry, over assessment,	1	84
Brough, Charles, duplicate tax,	36	75
Ballou, Claude A., no cow,		61
Carpenter, Merrill D., error,	2	00
Croteau, William H., over assessment,	9	80
Dambraucas, Dermardas, duplicate,	7	35
Davis, Fred W., watering trough,	3	00
Desruisseau, Eugene, duplicate tax,	6	13
Edson, Lena, watering trough,	3	00
Fadon, James, error,	7	35
Gaillardetz, Ed., over assessment,	24	50
Gem City Electric Co., over assessment,	49	00
Grand Union Tea Co., error,	7	35
Johnson, Mary L., error,	1	23
Nims, Henry W., no horse,	2	45
LaPlante, George, over assessment,	7	35
Peterson, Fred, watering trough,	3	00

Seaver, Leon, duplicate tax, Winch, Bessie, no horse, 9 80 2 45

Respectfully,
GEORGE H. LESURE,
RALPH E. PROCTOR,
JOHN H. SMITH,

Assessors of Keene.

REPORT OF CITY CLERK

To His Honor The Mayor and Gentlemen of the City Councils: I herewith submit a report of my receipts and deposits from December 1, 1927, to December 1, 1928.

Rent of land, rear of city hall,	\$100 00)
Rent of store,	325 00	j
Returned premium and discount,	1 38	,
Dog license fees,	1,653 26	į
Miscellaneous license fees,	103 00	
Billiard, pool and alley licenses,	290 00	
Histories and Vital Statistics sold,	9 50	
Telephone tolls collected,	14 50	
Cemetery funds for investment,	3,500 00	
Fire department service,	80 00	
Error on voucher, water department,	17 95	
Error on voucher, ordinary city charges,	10 26	
Town of Roxbury, tax refund,	590 00	
Charles A. Jones, band fund, for investment,	1,000 00	
Candidates' fees,	21 00	
	-	

\$7,715 85

Respectfully , $% \left(\frac{1}{2}\right) =\left(\frac{1}{2}\right) \left(\frac{1}{2}\right$

FRANK H. WHITCOMB,

City Clerk.

December 1, 1928.

REPORT OF CITY MESSENGER

To His Honor the Mayor and the City Councils:

In accordance with the City Ordinance, I submit my eleventh annual report as City Messenger and Janitor of City Hall building. All moneys received for the rental of City Hall from societies, organizations and individuals have been deposited with the City Treasurer and vouchers returned to the City Clerk.

Statement of monthly receipts as follows:

December, 1927,	\$227 00
January, 1928,	359 00
February, 1928,	412 00
March, 1928,	173 00
April, 1928,	122 00
May, 1928,	110 00
July, 1928,	74 00
September, 1928,	42 00
November, 1928,	306 00

\$1,825 00

I wish to thank the Mayor and City Committee for advice and courtesies extended to me during the past year.

Respectfully submitted,

CHARLES S. WRIGHT,

City Messenger.

December 1, 1928.

REPORT OF SUPERINTENDENT OF HIGHWAYS

To His Honor the Mayor and Gentlemen of the City Councils:

I beg leave to submit a report of the Highway Department for the year of 1928.

After careful consideration of the cost of maintenance of streets subjected to the heaviest traffic, it was deemed best by the Mayor and councils to construct these streets of more permanent materials. Consequently, a plan was mapped out to improve the principal streets radiating from Central Square by building concrete pavements to a point, where in most cases the state aid commences. A bond issue of \$165,000 was provided to finance this work. To carry on this work a road paver was purchased, this machine being paid for out of our fund for new equipment. After receiving quotations for crushed stone or washed gravel, and after considering the cost of same and the possibility of delay in shipments, it was plainly evident that it was economy for the city to purchase equipment and open the old granite quarry on the Concord Road.

The cost of the crusher was \$1,884; installation and building bins, \$6,411.63; air compressor, \$1,132.30; for batchers from the Blaw Knox Co., \$470.40; for motors from the Frank Ridlon Co., \$487.50; for motors from W. R. Kirk, \$150. Some of the larger items of equipment needed to build these roads are as follows: 2,000 feet of 9 inch road forms costing \$1,480; 2,000 feet of 6 inch road forms costing \$1,240; mechanical cement finisher, \$300; jack hammers, drills and other supplies, \$1,444.62; dynamite and caps, \$2,293.45; 7,900 pieces of steel reinforcing mats, \$17,254.37; calcium chloride, \$1,640.62; cement and handling, \$57,893.38.

The total cost charged to this work, including labor and material was \$162,235.64; with credits for empty cement sacks

returned; cement sold to the Water Department; materials on hand; credits for cement sacks now due; for materials used in construction of Railroad St. pavement: \$10,879.09.

Total cost of this work, \$151,356 55

Cost of curbing at edge of pavements on Main St.,

Roxbury and Washington Sts., 10,050 55

Total cost of concrete pavement, \$141,306 00

Total number of square yards in pavement, 62,364


Total cost per square yard, \$2.265

The City has an asset at this time the crusher, dynamos, air compressor, pneumatic tools, storage bins, road forms, etc.; the whole cost of which is included in the price of \$2.265 per square yard of pavement.

In connection with this work, Wright St., Meadow Road, Wood St., Wagner St., Belmont Ave., Branch Road, Roxbury Middle Road, Laurel St., Edward St., streets in Arlington, and other streets have been greatly improved with the crushed stone and other good materials excavated from the streets which have been paved with concrete. The cost of excavation and loading this material was charged to Permanent Improvement, the hauling and spreading only, being charged to the several streets.

PERMANENT STREET WORK

The permanent improvement money was spent on the following streets: West St. and Park Ave., 4838 feet between West St. bridge and Arch St.; Winchester St., 2391 feet between Ashuelot River Bridge and Main St.; Marlboro St., 1650 feet between Jennison and Baker streets; Washington St., 6,000 feet between Mechanic St. and Concord Road; Court St. from Mechanic St. to a point 3386 feet northerly near house No. 401 Main St., 950 feet between Winchester St. and the south rail of the south track of the B. & M. Railroad; Roxbury St., 3200 feet between Central Square and Oak St. These concrete pavements are all 20 feet or more in width, and are the thickened



Cement Road Construction, Court Street Looking South

edge type, being 6 inches thick in the center, 6 inches thick 2 feet from the edge, and 9 inches thick at the edges.

Expansion joints were placed 50 feet apart; and the concrete was reinforced with electric welded steel mesh weighing about 64 pounds to 100 square feet. The ends of the 50 foot slabs were dowelled together but no dowells were placed lengthwise in the slabs which are of monolithic construction. Calcium chloride was used, 200 pounds being dissolved in 50 gallons of water; 1 quart of liquor to each bag of cement. The pavement was not cured by wetting or covering, and was opened in seven days to all traffic. Crushed granite was used entirely for course aggregate, and proportions of concrete mixture were approximately 1 1/10—2 1/10—3 7/10.

After completing the original bond issue program of concrete paving, the Department began work on Railroad Street. This pavement was laid about 24 feet wide and at the Western End joining Main St., additional land on the South Side was purchased from the Boston & Maine Railroad. This strip of land was about 6 feet wide at Main St. and extended 356 feet easterly to a point opposite the center of Wells St. An exchange of land with the Beaver Mills Co. was made on the Easterly End of the street which was advantageous to both parties. The City obtaining additional land on the North Side allowing a better entrance to Harrison St., and the Beaver Mills receiving a strip on the South Side of the street next to their Mill buildings. The cost of this paving was \$9,181.33 including curbing, and the expense was borne by the general street maintenance fund.

The construction work on these concrete pavements has been done by the City Highway Department in a thorough manner; the best of materials used; local help employed; and the people of Keene should take pride in the fact that theirs was the first city in the state to purchase paving equipment and operate a quarry.

OIL AND TAR TREATMENT

Owing to the concrete construction of the Main streets, it gave an opportunity to do more oiling on outlying streets. To complete this work it required:

complete this work it required.	
4 cars K. P., American Tar Co.,	\$2,540 98
4 cars Tarvia, Barrett Co., cost applied,	4,631 82
1 car No. 6, Standard Oil Co., cost applied,	795 20
Labor mixing K. P., etc.,	7,783 70
Labor for sanding streets, etc.,	2,163 90

Total, \$17,915 60

Although the main streets may be constructed with concrete, there will continue to be many streets and roads that can be better maintained with oil and tar than in any other way, as the oil and tar binds gravel together and saves considerable washing.

PERMANENT STATE ROAD

Aside from our own program of cement construction, and in conjunction with the State Highway Department it was decided to spend the joint fund for concrete pavement on the Chesterfield Road. The contract for 1.63 miles of this construction 18 feet wide, was let to P. J. Holland, and cost \$59,964 56.

CONCRETE SIDEWALKS

Concrete walks 6648 feet in length and with a total of 5114 square yards, were constructed this season. The estimate for these walks included parts of Middle St., Gurnsey St., Winchester St., Wilson St., High St., Barker St., Court St., West St., and Main St., but, in addition to these walks, the construction of concrete pavements on Main, Roxbury, Washington and Railroads Sts. made advisable the construction of concrete walks in connection with the paving work. This work was done on portions of these streets. The remodelling of the City Hall made necessary the building of a walk in front of that building and also in the alley-way leading to the office of the Water Department.

CARE OF TREES

Last spring many egg clusters of Brown Tail moths were found and for this reason all trees in the center of the city were examined and these eggs destroyed. Also, a considerable number of dead trees were removed and some trimming done at a total cost of \$1,351 56.

SNOW REMOVAL

Last winter not much time was needed for snow removal, so the help was employed in graveling the East Surry and Walpole roads.

GRAVEL WALKS

Over one-half mile of gravel walks have been built on Park Ave. from Wheelock Park to Arlington.

The work of building sidewalks on lower Main St. was continued this year to Edgewood Ave.

CLEAN UP WEEK

This year the usual plan was followed and an extra collection made during fire prevention week.

ARTHUR A. WALLACE,

Supt. of Highways.

1928

PROPERTY USED BY THE HIGHWAY DEPARTMENT

Office, work room and garage in rear of City Hall.

Stable and shed at Fire Station.

City Pasture, barn, storehouse and shed.

Old Quarry Lot.

Main St. gravel bank.

Merchants gravel bank.

Incinerator and equipment.

4 Horses,

\$300 00

7	Harnesses,	100	00
	Hay, grain, stable equipment,	200	00
3	Street sprinklers,	300	00
	Sidewalk plows,	400	00
	Heavy wagon,	50	00
3	Two horse sleds,	75	00
1	Phosphate spreader,	50	00
1	Horse drawn sweeper,	50	00
2	Pony graders,	200	00
3	Two horse dump carts,	150	00
1	one horse dump cart,	50	00
1	Climax road grader,	100	00
1	Adams road grader,	500	00
5	Sand sleds,	100	00
1	Sargent snow plow,	500	00
1	Snow roller,	10	00
3	Wooden scrapers, snow,	15	00
3	Sidewalk rollers,	50	00
1	Road roller,	600	00
10	Road drags,	150	00
1	Harrow,	20	00
1	Steam roller,	1,000	00
1	Scarifier,	10	00
1	Spraying machine,	500	00
1	Loader,	500	00
2	Cellar scrapers,	16	00
2	Stone boats,	10	00
1	Wheel boat,	100	00
1	Stump puller,	5	00
1	Stone crushing plant and tools,	10,000	00
1	Sereening plant,	400	00
7	Hand screens,	14	00
25	Street cleaning cans,	20	00
4	Neckyokes,	20	00
10	0 Chains,	50	00
2	Dirt plows,	20	00

2	Rooter plows,	25	00
1	Steel tripod,	10	25
3	Hydrant wrenches,	2	25
2	Ford dump trucks,	600	00
1	Truck body,	20	00
1	Ford jitney,	10	00
1	Chevrolet roadster,	200	00
4	Graham trucks,	3,000	00
1	Springfield motor sweeper,	2,500	00
1	Caterpillar tractor,	3,500	00
2	Cold patch mixers,	400	00
1	Forge,	3	00
1	Forge and blacksmith tools,	50	00
10	Wooden rakes,	10	00
1	Chain falls,	10	00
2	Jack screws,	7	00
	Garage tools, oil grease, gas,	200	00
1	Cement mixer,	10	00
2	Sidewalk cement mixers and tools,	2,000	00
3	Asphalt kettles and tools,	200	00
10	Five gal. cans,	5	00
50) Bbls. cold patch,	500	00
	Bbls. tarvia,	40	00
100	Lanterns,	50	00
5	Rubber hats,	2	50
20	Pairs rubber boots,	20	00
	Rubber raincoats,	25	00
3	Tool boxes,	50	00
10	Stone picks,	7	00
4	Gravel hooks,	2	00
	Track tongs,	4	00
10	Iron rakes,	5	00
100	Shovels,	25	00
	Axes,	12	00
	Tamping bars,	4	00
.5	Tampers,	5	00


50	Picks and handles,	50	00
	Mattocks,	8	00
12	Stone forks,	12	00
	Crowbars,	15	00
1	Pinch bar,	1	00
1	Bush Hammer,	2	00
	Carpenter tools,	100	00
10	Hoes,	5	00
4	Forks,	4	00
5	Ice chisels,	10	00
9	Grate bars,	6	00
10	Bush hooks,	10	00
5	Cross cut saws,	17	00
2	One man saws,	10	00
10	Hand saws,	10	00
3	Scythes and snaths,	5	00
2	Blasting battery and stone tools,	100	00
1	Lawn mower,	1	00
3	Ladders,	40	00
1	Sewer pump,	15	00
10	Wheel barrows,	40	00
1	Hand sled,	10	00
1	Set platform scales,	20	00
1	Grind stone,	10	00
2	Pr. tree climbers,	15	00
1	Step ladder,	3	00
400	Feet garden hose,	50	00
	Ropes and blocks,	100	00
	Engineering equipment,	300	00
	Office furnishings,	500	00
	Paving bricks, 9,000,	180	00
	Second Hand Lumber, 10,500 bd. ft.,	200	00
	Water pipe, 300 ft.,	50	00
*	Metal culvert,	50	
100	Stone boundary posts,	100	
	Expansion joint material,	10	00

Steel reinforcing,	1,844 00
Zone paint, and machine,	75 00
1 Smith Paver,	5,000 00
1 Finisher,	300 00
2,000 ft. of 6 in. road forms,	1,240 00
2,000 ft. of 9 in. road forms,	1,480 00
Sidewalk forms & dividing plates,	154 00
Hand Screeds,	100 00

\$42,401 00

Cash received by the Highway Department of the City of Keene, N. H. for the fiscal year beginning December 1st, 1927 and ending December 1st, 1928.

Dec.	1	Frank M. Clerico, cement walk,	\$30	00
4 4	3	Stafford M. Boardman, cement walk,	36	67
4.4	8	A Amlaw, filling,	3	30
"	8	J. Myers, oil,		75
4.4	10	Keene Glass Co.,	2	00
4.4	12	A. E. Martell Co.,	4	00
		Union School District,	26	25
		J. E. Barry, gravel,		50
4.4	14	Mrs. Isabel Carney, cement walks,	43	27
		John Woodbury, gravel,	5	00
"	16	Murray V. Wright, cement walks,	34	96
6.6	17	City of Keene, town lines,	177	00
6.6	21	Frank Slocumb, cement walks,	21	25
"	22	Geo. W. S. Platts, cement walks,	40	40
4.4	24	A. F. Weston, M. D.,	26	66
4.6	24	Frank M. Packard, cement side walks,	48	55
4.6	29	Herbert D. Fogg, eement side walks,	165	84
		Merril D. Carpenter, cement side walks,	63	75
		Frank O. Whipple, cement side walks,	118	58
4.4	30	Keene Oil Co., oil and tar treatment,	25	00
		Frank M. Clerico, cement side walk,	19	62
"	31	A. A. Wallace, telephone,		15



Cement Road Construction, Court Street Looking North

6.6	31	Austin C. Hill, concrete side walk,	44	29
		Hamlin L. Lockwood, concrete side walk,	68	03
1928				
Jan.	3	Fred C. Nims, gasoline,	45	93
6.6	7	Alice H. Ellis, cement side walks,	129	67
6.6	7	Fredyrum Henrickson, cement side walks,	14	89
	9	Estate of Ralph D. Smith, cement side walks,	80	82
"	9	Walter L. Goodnow, cement side walks,	31	78
6.6	10	Frank E. Aldrich, cement side walks,	101	91
		Irving L. Kibbee, cement side walks,	35	00
6.6	11	George E. Newman, cement sidewalks,	5	00
4.6	16	James L. Perry, cement side walks, "	29	08
4.6	19	Cheshire Coal Co., cement side walks,	64	10
6.6	26	Sibley Oil Co., rebate,	10	00
Feb.	6	Irving L. Kibbee, cement walk,	42	44
6.6	6	State of N. H. by (A. A. W.), snow bill,	18	00
"	9	Town of Gilsum, town lines,	33	00
6.6	9	A. A. Wallace, telephone,		25
6.6	10	Frank C. Potter, cement walk,	83	80
4.4	11	Chas. E. Adams, cement walk,	29	02
"	16	State of N. II. by (A. A. W.) snow bill,	31	25
"	25	Arthur A. Wallace, snow bill Feb. 11,	143	50
6.6	25	Arthur A. Wallace, snow bill Feb. 18,	126	43
Mar.	10	Arthur A. Wallace, snow bill Mar. 3,	23	95
6.6	14	J. Howell Jackson, cement side walk,	37	21
"	17	Wilton H. Spalter, cement side walk,	73	31
"	24	Arthur A. Wallace, snow bill,	42	65
"	24	Arthur A. Wallace, snow bill to Mar. 17,	15	20
"	24	High. Dept., adjustment of R. H. Clarks salary	, 78	00
6.6	24	A. H. Barrett,	10	00
Apr.	2	F. H. Dinkel, cement walk,	28	36
6.6	2	Winthrop Faulkner, cement walk,	40	55
"	2	Edwin White, cement walk,	46	00
"	2	Mrs. Mary A. White, cement walk,	24	57
"	3	William W. Freeman, cement walk,	5	00
"	3	Mrs. Sarah E. Cooke Est., cement walk,	72	88

4.4	7	Gravel,		30
6.6	7	F. J. Bennett Co.,	6	50
6.6	7	Arthur A. Wallace, battery,	19	50
	11	Charles E. Adams, cement walk,	30	00
4.4	14	John Marcott, gravel,		15
	18	Fredyum Henrickson, cement walks,	14	00
4.6	21	Keene Winter Sports,	96	00
6.6	21	Geo. C. Moore, stone dust,	5	85
4.6	26	Public Service Co. of N. II.,	5	00
4.4	30	Chas L. Smith, incinerator ashes,	30	00
May	2	A. J. Cloutier, gravel,		50
4.6	2	Ira J. Prouty, M. D., cement walk,	75	50
	8	County of Cheshire, sand,	3	00
6	18	Sibley Oil Co., gravel,	13	60
4.4	29	State of New Hampshire, snow removal,	182	55
	29	R. O. T. C. Encampment,	10	00
June	16	John Marcott, gravel,		15
6.6	16	Cemetery Department, gasoline,	76	72
	19	Frank G. Underwood,	10	00
6.6	26	Forest L. (arey, dynamite,		70
July	23	E. A. Jones, caleium chloride,	1	50
4.4	28	Wm. Halpin, ealeium ehloride,	3	00
6.6	30	Keene Oil Co.,	9	50
6.6	31	Keene Unitarian Society,	3	00
Aug.	1	Town of Dublin, cal. chloride,	12	
6.6	10	Louis Tattleman,	35	00
	13	Chas. S. Wright, gasoline,	6	00
Sept.	1	Robert F. Carroll, cement sacks returned,	4,187	20
6.6	20	Robert F. Carroll, cement saeks returned,	43	10
4.4	24	Knowlton & Stone Co., eement sacks returned	ed, 73	53
Oct.	15	H. A. Turner (Turner Inn), oiling walks,	65	00
4.4	18	McLane & Davis,	30	
4.6	18	Robert F. Carroll, eement sacks returned,	2,154	
	23	Keene Artificial Stone,	5	25
6.6	25	Keene Oil Co.,		50
4.4	25	Wm. W. Freeman, stone dust,	8	00

		ANNUAL REPORT	4	47
"	26	Country Club (A. A. W.), dynamite,	1 2	20
"	31	Keene Artificial Stone Co., c. chloride,	1 5	50
Nov.	2	R. H. Turner, cement walks,	58 5	51
"	2	Willard F. Wilber, cement walks (part)	, 38 0)6
6.6	3	Geo. W. Clyde, (error),	4 ()5
"	3	Forest L. Carey,	21 (00
"	10	Keene Water Sewer & Drain Dept., perm-		
		anent improvement,	544 4	
"	10	Keene Water, Sewer & Drains Dept., high		
"	14	Court St. Cong. Society, cement walks,	55 (
"	16	Keene Artificial Stone Co., c. chloride,	1 5	
"	17	Fire Dept., highways,	15 (
6.6	20 21	Ervin J. Davis, cement walks,	159 8	
	21	Axel Pearson, gas,	1 (
• 6	23	Frank W. Perry, cement walks,	67 2	
66	26 26	Union School District, highways, Ralph H. Clark, alcorene,	31 5	อบ 50
"	27	City of Keene, Railroad St., perm. im-	~)0
	41	provement,	1,676 5	57
"	27	George W. Clyde, cement walk,	10 (
			\$12,505 B	 30
FUN	DS (COLLECTED AND DEPOSITED WITH TREASURER IN 1928	THE CIT	Y
Incin	erat	01,	\$30 (00
Oil a	nd ta	ar treatment,	102 (00
Perm	aner	nt improvement,	8,679 ()9
Ceme	ent w	valks,	2,213 7	
fligh	ways	s,	1,480 4	19
			\$12,505	30
	EXI	PENDED FOR NEW EQUIPMENT FOR	1928	
May		Smith Paver and freight,	\$5,454	06
·		Compressor,	1,132 3	

Sept. 15 Smith sidewalk mixer, Freight,			30 49
		\$7,512	15
EXPENDED FOR MOTOR VEHICLE	ES AND	REPAIRS	5
Caterpillar tractor,	\$3,750	00	
Less allowance on old tractor,	750		
·			
		\$3,000	
Graham Trucks (No. 3-4), repairs,			31
Graham Trucks (No. 5-6), repairs,			02
Caterpillar Tractor, repairs,			45
Steam roller, repairs,			66
Dodge Roadster, repairs,			84
Tires and Tubes,		1,271	
Ford Jitney, repairs,		144	
Ford Trucks (No. 9-10), repairs,		331	
Motor Sweeper, repairs,			10 50
Chevrolet, repairs,			10
Cement paver, repairs, Supplies and other repairs,		473	
supplies and other repairs,		410	40
		\$7,310	80
EXPENDED IN REPAIRS ON ROADS LABOR BY PATROLM		INCLUDI	NG
Belvedere Road,		\$16	
Braneh Road,		1,491	05
Chapman or Mackey Road,			33
Chesterfield Road,			50
Ferry Brook Road,			67
Gilsum old Road,			00
Graves Road,			00
Gunn Road,			50
Robert Hayward road,		8	67

ANNUAL REPORT	449
Mathews Road,	66 25
Meadow Road,	267 88
Nims Road,	50 83
Roxbury So. Road,	251 82
Sullivan West Road,	12 27
Surry East Road,	1,528 61
Surry West Road,	36 00
Swanzey Factory Road,	7 50
Walpole Hill Road,	2,829 08
Wyman Road,	153 65
Railings,	36 28
EXPENDED FOR LABOR BY PATROLMEN AS FR. B. Chase and helper on Upper Court St., Walpole	
and Surry roads,	\$1,528 93
Elmer E. Russell and helper on Chesterfield Road and branches,	2,013 34
Bert E. Gates on Bradford St., Base Road and other	,
West Hill roads,	234 00
Frank Moore on Concord Hill Road and branches,	286 89
EXPENDED ON GRAVEL SIDEWALKS NOT IN REPAIRS BY PATROLMEN	ICLUDING
Main,	\$9 00
Park Avenue,	534 40
West,	18 00
Various walks,	68 02
	\$629 42
EXPENDED FOR MOVING SNOW	
Shoveling and drawing off,	\$73 12
Plowing sidewalks,	339 42
Snowing Arch Bridge,	9 77
Breaking roads,	14 00

\$436 31

1928 EXPENDED IN REPAIRING STREETS NOT INCLUDING LABOR BY PATROLMEN

Arlington Streets,	\$1,192	90
Belmont Avenue,	424	63
Bridge Street,	16	80
Carroll Street,	45	66
Court Street,	805	33
Eastern Avenue,	13	05
Edwards Street,	75	60
Ellis Ct.,	330	35
Elm Street,	1,658	63
George Street,	8	67
Greenwood Avenue,	41	00
Harrison Street,	16	00
High Street,	9	00
Island Street,	26	55
Laurel Street,	116	50
Main Street,	92	25
Marlboro Street,	67	50
North Street,	35	50
Perham Street,	186	61
Pinehurst Street,	155	50
Pitcher Street,	203	00
Prospect Street,	30	75
Railroad Street,	9,181	33
River Street,	24	00
Spruce Street,	39	25
Thompson Street,	18	50
Wagner Street,	173	17
Washington Street,	1,047	
Wheelock Street,	240	50
Winchester Street,	58	42
Wood Street,	189	55
West Street,	152	
Wright Street,	608	
Various Streets,	42	50

EXPENDED	FOR	LABOR	on	STREETS	AND	WALKS	IN
		C	ITY	BY			

Patrolmen Arthur Rule,	\$1,266	20
Patrolmen R. G. Shattuck,	1,399	18
MISCELLANEOUS EXPENDITURES		
The Park Central Sq., Main, West, Court, Washing-		
ton and Roxbury Streets,	\$2,380	05
Office and supplies,	1,287	85
Garage supplies and repairs,	194	54
City teams not including drivers salaries,	1,267	38
Tools and repairs,	3,699	38
Gasoline and oil,	4,384	92
Lumber,	772	19
Gravel bills,	129	25
General maintenance,	2,476	86
Labor for various Departments and Individuals,	827	50
Cleaning Streets, grate and gutters,	1,729	99
Surveying and supplies,	1,281	75
Street and traffic signs including labor on same,	270	08
Sanding walks,	1,030	79
Bridges and culverts,	164	16
Zone painting,	182	25
Zone painting, paint and supplies,	510	59
Insurance,	761	12
Patching streets with gravel, tarvia and asphalt,	282	48
Rubbish collection,	597	75
Labor on Concord Road Hill, bank and crusher,	445	06
Incinerator, labor and insurance,	1,328	00
Patrol,	7,844	42
Concrete or cement sidewalks,	7,835	44
Forestry care of trees,	1,351	56
Oil and tar treatment,	17,915	60
Permanent improvement,	162,235	64
ARTHUR A. WALLACE,		

Superintendent of Highways.

Keene, N. H., Dec. 10, 1928.

REPORT OF PARK COMMISSIONER

To the Honorable Mayor and City Councils:

The annual report of the Park Commissioner is submitted herewith, together with recommendations for the coming year.

During the year a plan for the development of Fuller Park has been completed by Mr. Arthur A. Shurtleff of Boston, the landscape architect of the Metropolitan Park System and many other notable projects, and it is earnestly recommended that a special appropriation be made in order that a large part of this plan may be carried out during the coming year. The lower portion of the park that was graded and seeded during the previous year has been kept mowed, resulting in an improved appearance, and the portion west of the Armory has been ploughed, graded and seeded and a sidewalk built on the west side, of surplus filling. The possibilities of this park both for beauty and recreation are so great that its early development will be a source of pride and gratification to the entire city.

At Wheelock Park, as a result of a detour through it during the construction of cement roads, and of trucking of lumber it was necessary to repair some of the roads with gravel, about half of the expense being borne by the highway department, and the truck owners. The constantly increasing use of the park as the city play ground and by many gatherings necessitates increased supervision and labor and, with the present limited appropriation, leaves practically no money available for the other park lands.

Some thinning in the Drummer land and clearing in Robin Hood Park and the Dinsmoor and Faulkner & Colony Woods has been accomplished at practically no expense and, while it is recommended that these lands be kept as natural forest lands. a considerable amount of clearing and work on the roads would

make them more attractive and available to the public, it is, therefor, recommended that an annual appropriation of one thousand dollars be made for the use of the department.

Respectfully submitted,

ROBERT T. KINGSBURY,

Park Commissioner.

REPORT OF CITY PHYSICIAN

To the Honorable, Mayor and City Government of Keene, N. H.:
I herewith submit my report as City Physician for the year 1928.

There has not been any serious epidemic during the year. Two individuals have died who were assisted by the city.

No births were recorded by the city physician.

Medical and minor surgical care was given to persons suffering from the following, disease of bladder, and prostate, colds, organic heart and kidney complications, scarlet fever, erysipelos, bronchitis, various scalp and body wounds, insanity and alcoholism.

Number of house visits,	62
Keene Police Dept.,	13
Keene Highway Dept., office,	9
Keene Water Dept, office,	10

Respectfully,

CHARLES S. WALKER.

Keene, N. H., Dec. 3, 1928.

REPORT OF BOARD OF HEALTH

To His Honor the Mayor and Gentlemen of the City Councils:

We hereby submit the report of the Board of Health, together with the report of the Health Officer for the year ending December 1, 1928.

As his report will show the City has been very free from disease, and the work of the Health Officer has been most satisfactory.

We refer you to his report for a detailed account of the work accomplished in this department.

FINANCIAL				
Balance on hand December 1, 1927,	\$1,649	06		
Appropriation for 1928,	1,500	00		
Cash received and deposited with the	,			
City Treasurer for refund on tele-				
phone calls,	15	09		
-				
			\$3,164	15
Paid F. C. Nims, salary,	\$1,600	00		
Aid to syphilletic cases,	27	00		
, , , , , , , , , , , , , , , , , , ,	250	07		
	243	42		
-				
			\$2,120	49
		_		
Aid to people in quarantine, Bills for supplies, telephone, killing cats, and taxi service,			\$2,120	49

Balance on hand December 1, 1928,

Respectfully submitted,

A. A. PRATTE, M. D., President, PAUL F. BABBIDGE, Secretary, JOHN H. SIMPSON.

\$1,043 66

REPORT OF HEALTH OFFICER

To the Board of Health:

I hereby submit my report as Health Officer for the City of Keene for the year ending December 1, 1928.

There has been the least number of contagious and infectious diseases reported during the last year of any year in a long time. There have been only fifteen cases of scarlet fever reported at various times during the year, and only thirty-seven cases in all of any reportable diseases, with not a single death of any reportable disease except tuberculosis, which is a very low record for a City of twelve thousand, and I think that the general health has been very good in the whole City.

I wish again to call the attention of parents to the law in regard to reporting measles, chicken pox, mumps, and whooping cough, and to warn them to keep children, with any of these diseases at home and not allow them to play with other children, or on the street or public places.

COMMUNICABLE DISEASES REPORTED

December 1, 1927—December 1, 1928

	D	J	F	M	A	M	J	J	A	S	0	N	Total
Chicken Pox		1	ĺ	ĺ) '	'	Ι΄	1	l '	1
Gonorreha					2		1	2			1	1	5
Measles				[3	2	ĺ	ĺ	1	2			7
Scarlet Feber		3	2	2	1	3	1		1			2	15
Syphillis						1		Ì	1	1			2
Tuberculosis	1	2	·		1			1	1	1			5
Whooping Cough	2)									2
	3	6	2	2	7	6	2	3	2	2	0	2	37

Deaths from communicable diseases:	
Pneumonia	7
Tuberculosis	7
From other causes	165
-	
Total deaths	179

Total death rate per 1,000, 13.7.

SANITARY INSPECTIONS

This important work of the department is increasing each year, not only in the City proper but on its outskirts as well, with the increasing number of small stores, road stands, and over night camps that are continually starting up, requires no little attention to keep them in a sanitary condition so that the public health may be protected. These places are all inspected several times during the year by myself, and as often as possible by the State inspector, and I think that you will find in his report that he found them in a very satisfactory condition.

GARBAGE COLLECTION

The ordinance providing for the collection of garbage by the City has been in effect a little over a year, and has worked out very satisfactorily, I had but very few complaints from either the collector or the public, and if the people would read their cards which tell them just what kind of receptical they must provide, and just what they can put in it, and where they must keep it, it would be a great help to the collector, and the service he would be able to render.

MILK SUPPLY

During the year I have issued one hundred and eighteen licenses to dealers and producers, and fifty-three to stores, refused three and revoked one:

It looks to me as if the milk situation in the City will be quite a serious question in the near future, the farmers in the surrounding towns have not been making as much milk the last summer and fall as they have in the past.

The City ordinance requires that all milk sold in the City must be drawn from tuberculin tested cows, and some dealers have not been able to get enough milk of this quality to supply their customers this summer and fall, and have been oblidged to send away and get pasteurized milk, which is all right although they say that some of their customers do not like the taste of it. There is no question that pasteurized milk (if correctly prepared) comes the nearest to protecting the consumer from infectious disease of any milk sold, and it looks to me as though the City will be oblidged to use more of this milk, or else the dairymen and farmers will have to increase their production. The State inspector was here in October and we inspected the premises of nearly all the principal dealers, and found that they had made many improvements during the last year, and some were preparing to make more, the inspector in one or two cases suggested that they make some changes in their premises. and the method of handling their milk, which they agreed to do.

Respectfully submitted,

FRED C. NIMS,

Health Officer.

December 1, 1928.

INSPECTION OF PLUMBING
Permits issued Water tests
NATURE OF PLUMBING INSTALLED
New work in new houses
New work in old houses
Alterations and additions

				F	ZI5	TT	HR.	ES	(T)	ISI	'AL	ιLi	ED						
Closets										-				1.					
Sinks																			
Bowls																			
Baths																			
Trays																			
Urinals																			
Du	rin	g t	he	yea	ar i	Ih	av	e o	rde	erec	l th	е	dis	con	tin	uai	nce	of	9

ANNUAL REPORT

dry toilets, and the houses connected with the public sewer.

Respectfully submitted,

FRED C. NIMS, Inspector of Plumbing.

459

December 1, 1928.

REPORT OF INSPECTOR OF BUILDING

To his Honor the Mayor, and Board of Aldermen:

I herewith submit my report for the year 1928.

Building permits to the number of 213 have been issued since the 6th day of Feb. 1928 divided as follows:

Residences,	44
Additions to residences,	52
Repairs to residences,	10
One car garages,	57
Two car garages,	19
Greenhouses,	2
Shops, storehouses, etc.,	4
Sheds, henhouses, etc.,	17

Two residences outside the fire district have been moved to new locations, and quite extensive alterations and improvements have been made to several brick blocks in the center of the city, especially to the Gurnsey, Lane and Museum Blocks and the Eagle Hotel. The outside appearance of these buildings has also been greatly improved.

The Keene City Hall has been remodelled and a comfort station installed in the basement, the exterior brickwork has also been cleaned by sandblasting.

I believe that most of the contractors and builders have complied with the Building and Zoning ordinances and that violations have been through carelessness or misinterpretation of the laws rather than from intention to evade or cheapen construction.

Over seven hundred inspections have been made in connection with building work and electric wire installation, and more would have been made except for pressure of other work.

Sixty-four new house numbers have been given out this year.

Respectfully submitted,

RALPH H. CLARK,

Inspector of Building.

Keene, N. H., Dec. 10, 1928.

REPORT OF TRUSTEES OF KEENE PUBLIC LIBRARY

To the Honorable Mayor and City Councils:

Gentlemen:—The Trustees of the Keene Public Library submit the following report:

Since the Children's Room was opened it has been a source of intense pleasure and gratification to watch each year the increasing interest taken by the children of the City. This interest and patronage of the Children's Room is an outstanding feature of the Library's worth and influence.

Another change in the Librarian for this room was made made necessary in the summer as Mrs. Caroline H. Wellman removed from Keene. Miss Berniee Wilson, a resident of the city who substituted for Miss Maud H. Sherman during the latter's illness this spring, was engaged to fill the position and although she is not a graduate of any training school, she has had enough experience combined with a natural ability to have been very successful in working with the young people. Our very able and efficient Librarian, Miss Saxton, has given much time to assist and instruct her in Library efficiency and other members of the staff have shared in the work.

The Vacation Reading Club was especially active this year. There has not been as large an increase in the general circulation this year for several reasons, the one most affecting it being the fact that the Summer school was held this year at the Plymouth Normal and another that funds were not available to make large purchases for current fiction, since replacements for the Reference room were necessary and a new edition of Historical books.

It is especially gratifying to hear visitors and patrons, engaged in research work, speak appreciatively of the assistance

rendered and the kindly interest shown by Miss Saxton and the assistant librarians.

The library has received several gifts of books, valuable both for their age and subjects. Three books of especial interest were a bequest from the late Dr. J. Whitney Barstow. A Geneva Bible, a volume of Latin Poetry published in 1627 bound in Vellum, in excellent condition, and a book descriptive of the Egyptian obelisks brought to this country, the method of removal, transportation and erection.

There are numerous repairs needed this year to keep the building in good condition. These the Trustees hope to accomplish in the near future.

We refer you to the excellent report of the librarian herewith appended for a more detailed account of the work and statistics.

MARY A. A. PRENTISS,

Secretary.

Dec. 4, 1928.

President, Mr. Philip H. Faulkner; Vice-President, Mr. John J. Colony; Secretary, Mrs. William H. Prentiss; Treasurer, Mr. Robert T. Kingsbury.

Book Committee—Miss Kate L. Tilden, Mrs. Charles H. Hersey, Mrs. Adolph Pressler, Mrs. LaFell Dickinson.

Auditing Committee—Mr. Fred E. Howe, Mrs. Frank C. Huntress, Mr. A. B. Palmer.

Administration Committee—Dr. Herbert K. Faulkner, Mrs. William H. Prentiss, Miss Kate L. Tilden, Mrs. John J. Colony.

Library Hall and Art Room Committee—Mrs. Frank C. Huntress, Mrs. LaFell Dickinson.

REPORT OF LIBRARIAN

To the Board of Trustees of the Keene Public Library:

The report of the librarian for the year 1927-1928 is herewith presented:

The year closes with a record of which indicates a healthy growth in circulation. The increase this year brings the gain of the last five years up to 23,081. This has been accomplished with very little additional income but it is obvious that such a record can not be maintained without greater financial resources and more assistance.

There is a growing call for the latest books in almost every subject as people turn more and more to the library for such information and added to that is an imperative demand for new fiction, while the item alone of keeping books in repair and rebound as well as that of replacing those worn beyond the point of rebinding is a big one especially in the juvenile department. Very little replacing has been done this year and the list of those desirable to restore to our shelves is large. To carry on an institution as important to the community as the library is a constant problem for economy with efficiency.

The library is again acting as distributing agent for the books of the University Extension Course which the teachers of the city are taking. Arrangements have been made with two Junior High Schools for regular instruction in the use of the library in the coming months. Library Hall has been used for the monthly meetings of the Historical Society and the so-called club room has been used by many groups for committee purposes.

The old set of the Encyclopedia Americana has been turned in to the publishers and a recent edition secured and a similar offer has just been accepted for The New Larned's History for Ready Reference.

The Vacation Reading of the children was put on a little different basis this last summer by the offering of prizes of books for the greatest number of books from a selected list read and reported on satisfactorily. The result was that the books were unusually well chosen and the reports showed more careful reading than formerly. Thus we feel that the introduction of a somewhat debatable method, in this case, proved of value. A boy and a girl were the recipients of the gifts which were awarded at a story-hour given to those who had been vacation-readers. Miss Martha Randall of the Normal School told stories of European children both real and legendary. During Book Week, a contest involving the finding of hidden book-titles in a story was enjoyed by thirty children and for two almost perfect and very neat papers, Mr. Kingsbury of the Tilden Book Store presented books.

Miss Bernice Wilson, a student for two years at the Normal School and who has acted as page and later as substitute during the past two years has been assisting since the first of August when Mrs. Carolyn Wellman gave up a position here to open a circulating library in Manchester.

A member of your Board and the librarian attended a joint meeting of the Massachusetts and Western Massachusetts library Clubs at the Jones Library in Amherst which was formally opened the previous day.

A steady growth in accessions since the building of the stack-room in 1911 and 1912 finds the shelving today crowded and another bookcase will become a necessity possibly before another year. For two years, the process of placing the less used books in several classes in the basement stack-room has alone kept the present book-stacks from being over-crowded. There is still some unused space in the lower stack.

A few repairs needed about the building in the coming year and additions and improvements in equipment have already been reported in detail to the Administration Committee. It is a pleasure to acknowledge once again loyal support and assistance from Trustees and Staff, and in anticipation of its continuance to look forward to a year of greater usefulness.

Respectfully submitted,

MARY LUCINA SAXTON,

Librarian.

STATISTICS IN THE FORM RECOMMENDED BY THE AMERICAN LIBRARY ASSOCIATION

Report of the year ending November 30, 1928:	
Population of the city, census of 1920,	11,210
Terms of use: Free to all inhabitants of the city.	
Total number of agencies: one central library.	
Number of days open during the year,	301
Hours open each week for lending,	66
Hours open each week for reading, November-June,	74
Hours open each week for reading, July-October,	72
Number of volumes at beginning of year,	27,100
Number of volumes added during the year by purchase,	744
Number of volumes added during the year by gift,	59
Number of volumes added during the year by binding,	19
Number of volumes lost and discarded during year,	501
Total number of volumes at end of year,	27,421
Number of volumes lent for home use,	80,984
Number of volumes of fiction lent for home use,	57,324
Number of adult borrowers registered during year,	591
Number of juvenile borrowers registered during year,	267
Total number of borrowers registered during year,	858
ADDITIONAL STATISTICS	
Total circulation, 1926-1927,	79,551
Total circulation, 1927-1928,	81,380
Increase in circulation,	1,829
Largest number of volumes issued in one month, March,	8,870
Largest number of volumes issued in one day, March 10	543

ANNUAL REPORT	467
Average daily circulation,	270
Total juvenile circulation,	20,697
Increase in juvenile circulation,	1,669
Number of volumes lent to schools,	396
Circulation of books from school for home use,	437
Number of pictures lent,	2,658
Number of Sunday readers,	425
RECORD OF CIRCULATION BY CLASSES	
General works,	499
Periodicals,	2,790
Philosophy and Religion,	1,377
Social science,	2,469
Philology,	122
Natural sciences,	1,564
Useful arts,	1,206
Fine arts,	1,321
Literature,	4,170
History,	2,102
Travel,	3,036
Biography,	2,538
Fiction,	57,324
CASH ACCOUNT	
Cash on hand Nov. 29, 1927, \$5 00	
Received from fines, non-resident fees, etc., 740 97	
	\$745 97
EXPENDITURES	
Deposited with City Treasurer, fines, etc.,	\$715 24
Express, \$2 72	
Freight and truckage, 4 50	
Postals and stamps, 4 60	
1 ostais and stamps, 4 00	

Supplies, Books and pamphlets,	2 34 11 57
Cash on hand Nov. 30, 1928,	25 73 5 00
To be refunded to book account, ex	\$745 97 epress, etc., \$14.16.

REPORT OF CITY SOLICITOR

To His Honor the Mayor, and Members of the City Councils:

I beg to submit herewith my report as City Solicitor of the City of Keene for the year 1928.

The duties of this office are defined in some detail in section 2 of Chapter 10 of the City Ordinances as revised November 20th, 1924. The City Solicitor is legal adviser to the City and to its officials he shall draw all contracts, agreements or other legal instruments which may be required of him by the City Government; he shall commence, prosecute or defend any and all suits and actions in which the City is interested; shall advise the City Government and city officials upon legal questions, and in general shall represent the City in all legal matters. This enumeration of the duties of the Solicitor shows that it is impossible to give a report that will name all matters that come before the City Solicitor each year. They may be roughly divided into four group sas follows:

1. Requests for legal advice from city departments.

Such requests come from the Mayor, the assessors, tax collector, building inspector, highway department, and in fact from nearly all of the many departments which carry on the work of the City. Sometimes the advice given is oral, but in certain cases where the questions are more difficult, written opinions are given. The zoning law which has been in effect in Keene for two years has brought to this office many legal questions. I have endeavored to advise correctly in all these numerous cases.

2. Drafting Resolutions and Ordinances and other legal instruments.

These require considerable care and attention, and it is hoped that the city ordinances and resolutions that have been drafted have fulfilled some need of the city.

3. Prosecutions of violations of City Ordinances and lesser infractions of the state law.

There have been the usual number of such matters which have been or will be finally disposed of before the Municipal Court of Keene. Reference is made to the report of the Police Commissioners in another part of the City Report as to the number of such violations.

4. Appearances in civil actions in which the City is an interested party.

The following disposition has been made of the cases mentioned in the City Report for the year 1927:

Equity No. 869—Keene Country Club v. Keene.

Equity No. 1038—Keene Country Club v. Keene.

Equity No. 1162-Keene Country Club v. Keene.

The above cases were petitions by the Keene Country Club for abatement of taxes for the years 1925, 1926 and 1927. The Master before whom the first two cases were heard decided that the Country Club was entitled to an abatement and found that the fair value of its property for the years in question was \$35,000. Some further adjustments were necessary to make the tax levied upon this property proportional to that levied on other property in the City, and he found that the Club was entitled to abatement as follows:

1925	 \$492.14
1926	 515.33

These amounts with interest and costs were paid.

No. 1176 was not tried, but was settled on the basis provided by the above decisions. The amount paid back for the year 1927 was \$504.21 with interest and costs.

Certain other suits are pending. Among them are

Equity No. 1048—Latchis v. City of Keene.

Equity No. 1126—Latchis v. City of Keene.

Equity No. 1168—Latchis v. City of Keene.

These are all tax cases in which Mr. Latchis seeks an abatement of his taxes by reason of alleged excessive value. The facts are more fully set out in my report for 1927 to which ref-

erence may be had. These cases should be tried early in 1928.

Equity No. 1106—Harry F. Mason v. Portland Construction Company and City of Keene, and the Maryland Casualty Company. The nature of this case is fully set out in my report for 1927 to which reference may be had. The case is on our court list for hearing at this term of our Superior Court, and probably will be disposed of before January 1st. I do not believe there is any liability against the City.

There is now pending in the District Court of the United States an important case as follows:

Equity No. 187—America Land Company v. City of Keene. The facts in this case are as follows: The City of Keene purchased in 1922 about thirty acres of land owned by the late Elisha F. Lane, west of Main Street, south of Beaver Brook and on each side of the Branch. The City sold this land to the America Land Company in 1925, and conveyed by warranty deed. The Land Company surveyed and platted the tract and advertised and sold lots. Our Zoning Act became effective about January 1, 1927, and the part south of the Branch was placed in the unrestricted district in which no dwelling can be built without the consent of the Board of Adjustment, provided by the Zoning Act. The part north of the Branch was placed in the semi-resident district. The Land Company complains that the part south of the Branch suffered a loss of value by this treatment. It has not been possible to adjust the differences between the Company and the City of Keene, and this suit is pending in the District Court of the United States. It probably will be tried before Judge Morris in January. I advised the City Government that I did not feel competent to prepare and try this case, and they authorized me to retain counsel to prepare and try the case. Mr. DeWitt Howe of Warren, Howe & Wilson of Manchester has been engaged for that purpose.

Respectfully submitted,

ROY M. PICKARD,

REPORT OF SUPERINTENDENT OF CEMETERIES

To His Honor the Mayor and Gentlemen of the City Councils:

I submit the report of the Cemetery Department for the year ending November 30, 1928.

The regular routine work has progressed in the customary manner.

Considerable road work has been done, 232 loads of filling have been used on the roads in Greenlawn and Woodland Cemeteries. A new iron fence 1,212 feet long was erected in Woodland Cemetery last Spring. The old wooden fences should be replaced by iron fences as fast as possible as they are good for ten years service without any attention after erection.

We have some new wall maps of Greenlawn and Woodland Cemeteries corrected to date and showing new lots added.

We have developed twenty new lots and more are in process of development. There have been twenty-four lots sold during the year.

There have been one hundred thirty-four burials and one removal.

The receipts for the year are as follows:

December, 1927,	\$792	95
January, 1928,	526	00
February, 1928,	150	00
March, 1928,	180	00
April, 1928,	381	00
May, 1928,	349	61
June, 1928,	296	90
July, 1928,	461	90
August, 1928,	211	00
September, 1928,	441	00

October, 1928, November, 1928, 513 00 800 00

\$5,063 36

The foregoing amount has been deposited with the City Treasurer and I hold vouchers for the same.

Respectfully submitted,

BESSIE H. WHITE,

Superintendent.

Keene, N. H., November 30, 1928.

REPORT OF DIRECTOR OF PUBLIC PLAYGROUNDS

PLAYGROUND REPORT FOR THE SUMMER OF 1928

The playground work for this season was conducted at Wheelock Park, perhaps the most beautiful natural layout used for this purpose anywhere in New England. The Wade-Across on the Ashuelot river was used again for the swimming classes. The playground was open five days a week during the season, weather permitting, from nine until four o'clock, the Wade-Across being under supervision in the afternoon.

The playground was open thirty-five full days, five days being lost because of rain, while weather conditions permitted the use of the Wade-Across on thirty afternoons. The average daily attendance at Wheelock Park was 212, and at the Wade-Across 65. The total attendance for both for the season was 9,280, an increase of about 3,000 above any previous registration, representing approximately a 50% gain.

A program of free play, games, athletics, and story-telling was carried out at Wheelock Park, and general swimming, as well as training classes, was conducted at the Wade-Across. Twenty-three children learned to swim, eight were able to pass the advanced swimmer's test, and two each passed the junior and senior life-saver's examinations.

Several feature days were held at the Park during August, including a Doll Day, Junior Olympics Day, and Costume Day. These were very popular with the children, and small prizes were awarded the winners. The season closed with the field day at the Park, at which refreshments were served to the children. The largest attendance on record was attained on this day, reaching 750.

The playgrounds, for the third season, were under the direction of Mr. Drew, assisted by Robert Greene, Lorna Elwyn, and Barbara Wilber.

Respectfully submitted,

HAROLD F. DREW,

Director of Playgrounds.

REPORT OF OVERSEER OF POOR

To His Honor the Mayor and Gentlemen of the City Councils:

I hereby submit the annual report for the year ending December first, 1928.

There has been a very large increase in the cost of maintaining this department this year. This does not mean that there are so many more poor people in the City than there have been in previous years, but it is due to several reasons:

The winter of 1927-1928 was a very hard one for the laboring class, work was very scarce and it was very hard for them to get along. Another thing, there has been more desertion this year than usual, which means that if a man leaves his wife and family the City must support them until he can be found and brought back. Another thing, there have been more people sent to the County farm for various crimes this year than usual. In these cases the County gets the benefit of the mans work while the City has to support the family, which to me does not seem fair to the City, although it is the law. Another thing, I have been obliged to put more people in hospitals this year than usual, some in the Elliot Community and some at the County farm. Up to July first the price at the County farm was ten dollars a week, at that time the price was raised to fifteen dollars a week.

These are the principal reasons for the increase in the cost of maintaining this department this year.

I wish at this time, on behalf of The City and myself to thank all Churches, societies, and private Citizens, also the Bureau of Public Service, the Keene District or Visiting Nurse Association, who have in many ways aided the poor people in the City, and I can not help but feel that with the fine cooperation which we have with all of this group that the poor people of the City are well taken care of.

During the year I have furnished aid to City and County dependents, also dependent soldiers and their families, as follows: (and I hope every Citizen will read the list carefully, and I will be only to glad to listen to any suggestion they have to make.)

CITY PAUPERS

Bruder, Mildred,	\$360	00
Breed, Mary,	360	00
Beaureguard Geo. (children),	177	40
Breed, John,	95	85
Bibault, Emile,	70	02
Corey, Carl,	22	25
Cass, Almon,	278	71
Darby, Laura,	362	00
Davis, Ida,	72	00
Eaton, James,	260	00
Empy, Julia,	230	50
Foley, Mrs. William,	154	17
Fellows, Ellen,	41	25
Follansbee, Mae,	2 89	27
Gee, Grover,	164	41
Gilbert, Lillie,	25	72
Hulslander, Mrs. Peter,	90	00
Horrigan, Ellen,	180	00
Howland, Florence,	54	92
Kelley, Lillian,	360	00
Kellogue, George,	5	00
Lock, Kenneth,	111	75
Lower, Fred,	32	00
LeCuyer, Jean,	34	00
Lesley, Ora,	40	00
Mason, George E.,	150	00
Maynard, Marguerite,	35	70
Nickols, Jennie,	240	00
Piper, Gladys,	476	10

Patnode, Lena,	76 50
Patterson, Charles E.,	50 57
Pasno, Charles,	16 49
Punt, Arthur,	51 50
Poisson, Mederic,	50 00
Ryan, Thomas,	$52 \ 15$
Richardson, Lena,	83 65
Stone, Ella,	214 75
Snow, Olin,	$260 \ 00$
Smith, Charles,	423 85
Stacy, Charles,	260 22
St. John, James,	24 50
Smith, Eva,	52 78
Taylor, Frank,	150 00
Tolman, Mary,	135 00
Ward, Ada,	221 00
Wyman, Frank H.,	585 00
Wellington, Mary E.,	192 00
Wall, Delia,	27 50
Young, William,	335 82

\$8,036 30

CITY DEPENDENT SOLDIERS AND WIDOWS

Aid to a Soldier,	\$38	83
Aid to a Soldier,	105	76
Aid to a Soldier,	99	36
Aid to a Soldier,	91	14
Aid to a Soldier,	75	25
Boyle, Emily,	16	10
Bradbury, Mrs. Harry,	871	20
Cummings, Lucretia,	20	00
Gill, Eva,	15	00
Pender, Annie,	100	50

During the year I have collected and deposited with the City Treasurer as follows:

Charles Parkhurst Estate,	\$23 5	8
Almon Cass Estate,	15 0	00
Ada Ward Estate,	55 9	2

\$94 50

FRED C. NIMS,

Overseer of Poor.

Keene, December 1, 1928.

COUNTY PAUPERS

October 1, 1927 to October 1, 1928

Brooks, Joseph,	\$4	90
Brown, Mrs. Henry,	27	00
Curren, Johanna,	144	00
Coutu, Mrs. Israel,	240	00
Coffie, Mrs. Edward,	171	50
Corey, George,	53	25
Capigh, Chester,	4	49
Croteau, Henry,	110	13
Davis, George W.,	111	43
Doe, John,	2	67
Farnum, Mrs. Charles,	144	00
Flibotte, Emma,	120	00
Foss, Mawris,	24	18
Gassett, Charles,	120	28
Gotch, Mrs. John,	134	22
Hall, Frances & Levi,	123	00
Harris, Henry,	45	00
Hazen, James,	4	94
Johnson, Anna,	144	00
Kahn, John,	2	26
Larkin, Annie,	130	00
Lambert, Frank,	7	37

Lydon, Mrs. Thomas,	10	00
Mansfield, Thomas,	30	33
McCann, Mrs. Chas.,	120	00
Mahar, Nellie,	120	00
Magner, James,	197	28
Norton, Ineze,	38	57
Norton, Vivian,	9	74
Petts, Ida,	176	50
Phillips, Everett,	5	00
Pope, Mrs. Frank,	235	75
Rockwell, Mrs. George,	380	35
Storace & Zinn,	70	00
Sprague, Mrs. Roy,	131	32
Trubiano, Frank,	60	00
Wilson, Fred,	41	13
White, Frankie,	26	
	20	-00

\$3,520 59

COUNTY DEPENDENT SOLDIERS AND WIDOWS

Aid to a Soldier,	\$33	92
Aid to a Soldier,	5	00
Aid to a Soldier,	95	00
Moultrop, Sarah,	178	00

\$311 92

During the year I have collected with the City Treasurer as follows:

FROM CHESHIRE COUNTY PAUPER ACCOUNT

May 26, 1928,	\$2,272	77
October 24, 1928,	1,247	82

\$3,520 59

FROM CHESHIRE COUNTY DEPENDENT SOLDIER'S ACCOUNT

May 26, 1928, October 24, 1928, \$126 00 185 92

\$311 92

FRED C. NIMS,

Overseer of Poor.

Keene, December 1, 1928.

REPORT OF CLERK OF UNION SCHOOL DISTRICT

To the Honorable Board of Mayor and Aldermen of the City of Keene:

I, Edward L. Gay, Clerk of Union School District, hereby certify, that at the Annual Meeting of said district, held on the 29th day of March, A. D., 1928, it was voted to raise and appropriate the current year the following named sums:

For the support of schools,	\$170,705	00
For construction and equipment,	2,000	00
For payment of debt,	33,000	00
For payment of interest,	8,230	00
For per capita tax,	4,352	00
For grading new school house lot at West Keene,	3,000	00

\$221,287 00

And I hereby further certify, that John J. Colony, Allison N. Piper and Harry C. Shaw were duly elected as members of the Board of Education for the term of three years next ensuing.

EDWARD L. GAY,

Attest:

EDWARD L. GAY,

Clerk.

Assessment to be raised by taxation, \$221,287.00.

A true copy:

Attest:

FRANK H. WHITCOMB, City Clerk.

REPORT OF POLICE COMMISSIONERS

To His Honor the Mayor and Board of Aldermen:

The Board of Police Commissioners respectfully submit the following report for the quarter ending February 29, 1928.

Number of arrests: Males, 120; Females, 1; Total, 121.

For the following offences:

	Number
Assault,	1
Bastardy,	1
Breaking and entering,	4
Carrying concealed weapons,	1
Drunkenness,	59
Escaped prisoners,	1
Attempting Murder,	1
Safe Keeping,	1
Fornication,	1
Insane,	1
Larceny,	9
Non support,	4
Suspicious person,	6
Violating liquor law,	23
Violating auto law,	2
Driving drunk,	1
Loiterers,	4
Returned to County Farm,	1
Number of persons given lodgings,	339
Lights left burning by mistake,	112
Lights not burning,	• 45
Value of goods left out after hours,	\$ 79 50

Lost and stolen property recovered, Doors found unlocked and opened, \$1,320 00 181

For the Board of Police Commissioners,

PHILIP H. FAULKNER,

Clerk.

Keene, N. H., March 1, 1928.

REPORT OF POLICE COMMISSIONERS

To His Honor the Mayor and Board of Aldermen:

The Board of Police Commissioners respectfully submit the following report for the quarter ending May 31, 1928.

Number of arrests: Males, 169; Females, 3; Total, 172.

For the following offences:

	Number
Brawl and tumult,	1
Assault,	6
Attempting rape,	3
Auto speeding,	3
Bastardy,	3
Breaking and entering,	4
Disorderly conduct,	8
Disorderly house,	1
Disturbing the peace,	3
Drunkenness,	74
Over loading,	2
Receiving stolen goods,	1
Track walking,	3
Runaway boy,	1
Vagrancy,	3
Gambling,	9
Larceny,	8
Non support,	6
Obtaining money under false pretenses,	1
Suspicious person,	2
Violating liquor law,	11
Violating auto law,	6
Driving drunk,	1

Surrendered by Bondsmen,	1
Safe keeping,	8
Entering to assault,	3
Number of persons given lodgings,	459
Lights left burning by mistake,	109
Lights not burning,	73
Value of goods left out after hours,	\$85 00
Lost and stolen property recovered,	\$1,500 00
Doors found unlocked and opened,	206
Received for private police work and de-	
posited with city treasurer,	\$965 00

For the Board of Police Commissioners,

PHILIP H. FAULKNER,

Clerk.

Keene, N. H., June 1, 1928.

REPORT OF POLICE COMMISSIONERS

To His Honor the Mayor and Board of Aldermen:

The Board of Police Commissioners respectfully submit the following report for the quarter ending August 31, 1928.

Number of arrests: Male, 189; Females, 9; Total, 198.

For the following offences:

	Number
Assault,	3
Assault upon officer,	1
Attempting rape,	1
Auto speeding,	14
Begging,	1
Breaking and entering,	5
Cruelty to animals,	1
Disorderly house,	1
Drunkenness,	68
Escaped prisoners,	1
Forgery,	5
Over loading,	3
Violation of Parole,	1
Present where Gambling,	1
Track Walking,	11
Gambling,	9
Larceny,	5
Non support,	10
Violating liquor law,	15
Violating auto law,	24
Driving drunk,	10
Safe Keeping,	5
Laseivious Conduct,	1

Vagrancy,	1
Arrested for out-of-town officers,	2
Number of persons given lodgings,	146
Lights left burning by mistake,	1 39
Lights not burning,	96
Value of goods left out after hours,	\$15 75
Lost and stolen property recovered,	\$830 00
Fire alarm boxes pulled by officers,	1
Doors found unlocked and opened,	172
Received for private police work and deposited with	
city treasurer,	\$450 87

For the Board of Police Commissioners,

PHILIP H. FAULKNER,

Clerk.

Keene, N. H., September 1, 1928.

REPORT OF POLICE COMMISSIONERS

To His Honor the Mayor and Board of Aldermen:

The Board of Police Commissioners respectfully submit the following report for the quarter ending November 30, 1928.

Number of arrests: Males, 186; Females, 8; Total, 194.

For the following offences:

	Number
Arson,	1
Assault,	2
Assault upon officer,	1
Attempting rape,	2
Auto speeding,	9
Bastardy,	2
Begging,	1
Breaking and entering,	2
Carrying concealed weapons,	1
Disorderly conduct,	1
Disorderly house,	1
Drunkenness,	60
Forgery,	1
Attempting Murder,	1
Safe Keeping,	1
Track walking,	14
Capias,	4
Fish & Game Violations,	3
Larceny,	8
Non support,	3
Suspicious person,	1
Violating liquor law,	35
Violating auto law,	20

Driving drunk,	13
Adultery,	3
Fornication,	2
Contempt of Court,	2
Arrested for out-of-town officers,	4
Number of persons given lodgings,	221
Lights left burning by mistake,	168
Lights not burning,	82
Value of goods left out after hours,	\$28 00
Lost and stolen property recovered,	\$375 00
Doors found unlocked and opened,	195
Lights left burning by mistake,	168
Received for private police work and deposited with	
city treasurer,	\$367 50

For the Board of Police Commissioners,

PHILIP H. FAULKNER,

Clerk.

Keene, N. H., December 1, 1928.

REPORT OF CHIEF ENGINEER FIRE DEPARTMENT

To His Honor the Mayor and Board of Aldermen:

I hereby submit my report for the year ending December 1, 1928.

There were 26 bell alarms; 239 still alarms and 11 out-of-town calls, making a total of 276 alarms.

, 0		
The estimated value of buildings damaged by	fire, \$775,550	00
Damage to buildings,	8,904	72
Insurance on said buildings,	455,150	
Insurance paid,	8,904	72
Value of contents of said buildings,	324,473	83
Damage to said contents,	17,465	97
Insurance on said property,	321,050	00
Insurance paid,	17,465	97

The Department has on hand 8,750 feet of double jacket fire hose, and 1,500 feet of linen hose on hose reel and in hose house at South Keene.

During the year there has been turned over to the Water Department 400 feet of No. 2 hose, also 1,350 feet to the Highway Department for their cement road work.

The Motor Apparatus and its equipment including tools are in very good condition, except the steam fire engine which is 45 years old. In the near future this piece should be replaced by a modern Pumping Engine.

The Fire Alarm System is in A No. 1 condition. During the year 160 new cells of battery have been put into service, replacing the old battery on the four working circuits of the system. There has been installed at the corner of Main and Railroad Streets a new Pedestal also a new Fire Alarm Box of the latest quick pull type, and the old wood pole has been removed. This

makes a big improvement on this corner. All wires have been changed to the South side of Railroad Street as far down as 93rd Street and the poles on the North side removed. The Fire Alarm Boxes have been painted with a red enamel instead of regular red paint as the enamel will keep its color much longer. A new Fire Alarm Box should be purchased to replace Box 22 on Fire Station.

RECOMMENDATIONS

The Board of Engineers recommend the purchase of 1,000 feet of fire hose.

A Fire alarm box to replace Box No. 22 on fire station.

A wire basket for Ladder Truck for carrying extra equipment.

A Foam Generator outfit for the extinguishing of oil fires.

Also that the old tar concrete in front of Fire Station be replaced by cement concrete.

Two new Smoke and Gas masks. Also that a hydrant be installed on Proctor Court and the flush hydrants on lower Winchester Street be replaced by post hydrants.

To His Honor the Mayor and Members of the Joint Standing Committee on Fire Department, Members of the Board of Engineers, Officers and members of the department, and to the public, I extend my sincere thanks and appreciation for the aid and support rendered me during the year.

EUGENE B. RILEY,

Chief Engineer Fire Dept.

PERSONNEL OF FIRE DEPARTMENT

BOARD OF ENGINEERS

Eugene B. Riley, Chief; Fred W. Towne, Associate; John H. Simpson, Assistant and Clerk; Dennis J. Foley, Assistant.

CAPTAINS

John A. Dennison, Keene Steam Fire Engine and Hose Co.; Elwin H. Applin, Deluge Hose Company; Frank W. Streeter, Washington Hook and Ladder Co.

PERMANENT DRIVERS

Lyman O. Cass, Ladder Truck; Fred S. Morse, Pumping Engine; Philip A. Barrett, Combination No. 2; Frank M. Reid, Combination No. 1.

SUBSTITUTE

Melvin I. Pishon.

KEENE STEAM FIRE ENGINE AND HOSE CO

Lieut. H. W. Mason, Lieut. G. S. Raymond, Clerk C. F. Russell, F. J. Bennett, H. L. Barrett, R. E. Bridge, W. H. Beauregard, F. R. Austin, G. C. Erwin, F. A. Johnson, E. W. Little, R. O. Mitchell, B. G. Harvey, W. R. Messer, J. F. Piper, F. A. Russell, F. F. Stearns, J. M. Sewell, F. J. Thomas, R. H. Turner, C. E. Witham.

DELUGE HOSE COMPANY

Lieut. L. H. Dean, Lieut. A. D. Irwin, Clerk W. C. Howes, C. M. Ballou, E. J. Bahan, Wm. David, C. S. Dean, E. R. Damon, L. M. Fitch, Frank Foley, T. J. O'Connell, E. T. Keating, J. J. Keating, Wm. Morrison, S. W. Pollock, T. E. Roache, H. V. Roache, V. E. Swan, H. H. Spaulding.

WASHINGTON HOOK AND LADDER COMPANY

Lieut. T. B. Wallbank, Lieut. W. B. Stickles, Clerk C. H. Symonds, E. J. Auger, D. P. Driscoll, S. F. Guyette, M. A. Holeren, Sidney Higgins, A. D. Mason, M. I. Pishon, T. R. Pickett, E. L. Reason, C. E. Symonds, G. C. Symonds, S. F. Thompson, W. T. Winn.

APPARATUS AND EQUIPMENT

KISSEL COMBINATION CHEMICAL AND HOSE, 1,000

feet fire hose, 200 feet chemical hose, one 26 foot extension ladder, one 14 foot roof ladder, two 40 gallon chemical tanks, two 3 gallon extinguishers, one foamite extinguisher, four shut-off nozzles, one siamese for two streams into one, one hydrant gate, one set reversable couplings, two hydrant wrenches, two axes, one crow bar, one plaster hook, one adjustable door opener, two electric lanterns, two kerosene lanterns, one smoke helmet, one first aid kit, hose spanners, ladder straps, rubber coats, boots, hats, and mittens.

MACK LADDER TRUCK AND CHEMICAL. 239 feet of ladders, one 40 gallon chemical tank, two 3 gallon extinguishers, one Eastman Deluge set, one Baker Cellar pipe, one combination door opener and hose shut-off clamp, two axes, two hammer picks, two crow bars, one tin roof cutter, six ladder dogs, two plaster hooks, four pike poles, one pull down hook, one Cooper hose jacket, one pair 24 inch wire cutters, six hay forks, two hay knives, four kerosene lanterns, chains, ropes, Rubber coats, boots, hats and mittens.

AHRENS FOX TRIPLE COMBINATION HOSE, PUMP

AND BOOSTER. A 750 gallon pump, 1,200 feet of fire hose, a 60 gallon booster tank, 200 feet chemical hose, two 3 gallon extinguishers, two shut-off nozzles, one siamese for one stream into two, one hydrant gate, two hydrant wrenches, one set of reversable couplings, two axes, one crow bar, one plaster hook, one hydraulic jack, one 20 foot extension ladder, one 12 foot roof ladder, one pair 24 inch wire cutters, two electric lanterns, two kerosene lanterns, spanners, ladder straps, rubber coats, boots, hats and mittens.

REO COMBINATION CHEMICAL AND HOSE. 800 feet fire hose, 200 feet chemical hose, one 20 foot extension ladder, one 12 foot roof ladder, two 30 gallon chemical tanks, two 3 gallon extinguishers, one foam extinguisher, one Morse three-way turret nozzle, one set reversable couplings, three shut-off nozzles, two axes, two plaster hooks, one crow bar, one hydrant gate, two hydrant wrenches, two electric lanterns, two kerosene lanterns, spanners, ladder straps, rubber coats, boots, hats and mittens.

AMOSKEAG 500 GALLON STEAM FIRE ENGINE. Tractor drawn.

CHIEF'S CAR. OLDSMOBILE COUPE.

ONE HORSE DRAWN HOSE WAGON.

RELIEF LADDER TRUCK. Horse drawn. 357 feet of ladders.

FOREST FIRE EQUIPMENT

17 3-gallon extinguishers, one 5-gallon pump tank, 57 shovels, 24 hoes, 22 14-quart water pails.

FIRE ALARM TELEGRAPH

- Box 5 Main Street at Community Hospital.
- Box 6 Main Street cor. Emerald.
- Box 7 St. James Street opp. Holbrook Wholesale Grocery.
- Box 8 Main Street corner Railroad.
- Box 9 Central Square on City Hall.
- Box 13 Railroad Street at Beaver Mills.
- Box 14 Water Street corner Grove.
- Box 15 Water Street corner South Lincoln.
- Box 16 Main Street corner Marlboro.
- Box 17 Main Street corner Baker.
- Box 18 Marlboro Street corner Kelleher.
- Box 19. Marlboro Street near No. 500.
- Box 113 Railroad Street corner 93rd.
- Box 114 Water Street at Keene Woodenware Co.
- Box 115 Church Street corner Valley.
- Box 118 Marlboro Street corner Martin.
- Box 142 Willow Street.
- Box 143 Myrtle Street at Kingsbury Mfg. Co.
- Box 174 Main Street at Edgewood.
- Box 182 Congress Street at Keene Artistic Narrow Webb.
- Box 22 Vernon Street on Fire Station.
- Box 23 Roxbury Street corner Beech.
- Box 24 Beaver Street corner Dover.
- Box 25 Washington Street near Giffin.
- Box 26 Spring Street corner Brook.
- Box 27 Washington Street corner Washington Avenue.
- Box 28 Beaver Street corner North Lincoln.
- Box 31 Washington Street opposite Pine.
- Box 32 Elm Street corner High.
- Box 33 Washington Street corner Cottage.
- Box 35 Court Street corner Prospect.
- Box 36 Elm Street corner North.
- Box 37 Mechanic Street corner Pleasant.
- Box 41 Middle Street corner Centre.

- Box 42 West Street corner School.
- Box 43 West Street corner Ashuelot.
- Box 45 Castle Street corner Barker.
- Box 46 Court Street corner School.
- Box 47 Court Street at Glue Co.
- Box 51 Winchester Street corner Blake.
- Box 52 Emerald Street corner Ralston.
- Box 53 Winchester Street corner Winchester Court.
- Box 54. Island Street opp. New England Box Co.
- Box 57 Pearl Street South of track.
- Box 521 Emerald Street at Boston & Maine Shops.
- Box 65 South Keene at Chair shop.
- Box 72 West Street corner Park Avenue.
- Box 73 Park Avenue corner Arch.

2 blows, still alarm; 3 blows, all out; 12, military call; 122, brush fire call.

NO SCHOOL STORM SIGNALS

Three (3) blasts, (approximately 5 seconds long at 3 second intervals) on steam whistle at Impervious Package Co. and Keene Woodenware Co. or C. L. Russell Chair Co.

In stormy weather, notice to be telephoned from School Office, as follows:

- 8:05 a. m. Signal-No forenoon session.
- 1:05 p. m. Signal-No afternoon session.
- 11:05 a.m. Signal—One session. Grades above the second will remain at school until one o'clock.

The Superintendent has the right to strike one blow on the Fire Alarm at any time to test the circuits. Also to ring in one round from any box, preceded by a single blow exactly five minutes after the noon stroke on Saturdays, for the purpose of testing the boxes.

BOX ALARMS FOR THE YEAR DEC. 1 TO DEC. 1

January 5, Box 23, 10:30 p. m., Charles Warren. Lace curtains. January 20, Box 6, 1:45 a. m. Boston & Maine. Fruit store, cellar fire. January 27, Box 9, 9:46 a. m. Frank Huntress Restaurant. Basement

fire.

February 8, Box 14, 10:30 p. m. C. L. Russell & Son Chair Shop. No fire.

February 22, Box 14, 8:20 a. m. Mary Donavon. Roof fire.
March 3, Box 8, 5:50 p. m. Leon Fitch Shoe Shop. Storage room.
April 18, Box 8, 2:10 a. m. E. F. Lane Est. Bowling alley.
April 21, Box 17, 9:40 a. m. E. Paquet Cheshire Laundry. Basement fire.

April 21, Box 14, 2:55 p. m. H. E. Swan, Daley Shoe Co. Waste leather. April 23, Box 17, 12:07 p. m. City Pasture. Tar kettle. May 9, Box 122, 8:00 p. m. Gilsum Road. No fire. May 13, Box 122, 2:10 p. m. Keene Air Port. Brush fire. May 17, Box 18, 10:45 a. m. J. Sivigny. Roof fire. June 19, Box 8, 2:00 a. m. E. F. L. Block. Mattress. July 7, Box 8, 1:45 a. m. Newbury Block. Partition fire. July 16, Box 25, 3:05 p. m. Blanchard. Automobile and shed. July 27, Box 115, 5:05 a. m. W. R. Kirk. Wood heel shop. July 27, Box 23, 3:05 p. m. S. M. Spring. Barn. August 5, Box 9, 6:50 a. m. Dodges Pharmacy. Electric motor. September 3, Box 113, 3:05 a. m. False alarm. September 13, Box 57, 1:55 p. m. Mike Driscoll. Barn. September 29, Box 6, 11:05 p. m. Louis Tatleman. Junk shop. October 11, Box 9, 5:30 a. m. Mary Doyle. Partition fire. October 14, Box 23, 8:20 p. m. Geo. H. Perry. Cellar fire. October 15, Box 53, 8:20 p. m. Chas. Sutton. Partition fire. November 23, Box 53, 8:50 p. m. Joe Duquette. Bureau fire.

STILL ALARMS DEC. 1 TO DEC. 1

Giving date and time, location, owner or occupant and nature. December 1, 9:50 a. m. 259 Marlboro St., L. N. Harper. Chimney fire. December 1, 10:20 a. m. 337 Roxbury St., Walter Fassett. Chimney

fire.

December 1, 1:15 p. m. 106 Beaver St., Louis Betts. Roof and chimney.

December 2, 5:50 a. m. 460 Winchester St., Octave Aubin. Chimney fire.

December 3, 9:30 a. m. 99 Spring St., Willard Wilber. Chimney fire. December 3, 4:00 p. m. 207 Church St., Miss Tooney. Oven fire. December 4, 10:00 p. m. 28 So. Lincoln, Elwin Fairbanks. Chimney fire.

December 9, 6:30 p. m. West Hill, Edward Constine. Chimney fire. December 9, 7:55 p. m. 29 Elm St., Mrs. Houghton. Chimney fire. December 10, 8:45 a. m. 378 Elm St., Howard Georges. Chimney fire. December 10, 11:05 a. m. 47 Park Ave., H. Hoisington. Chimney fire. December 10, 5:20 p. m. 707 Main St., A. B. Smith, Chimney fire. December 11, 2:25 p. m. 54 School St., Dr. Lacey. Chimney fire. December 12, 10:50 a. m. 20 Park Ave., Walter Brooks. Chimney fire.

December 15, 8:55 a. m. 20 Terrace St., Sidney Dean . Chimney fire. December 18, 4:30 p. m. 77 Sullivan St., Desrosiers. Chimney fire. December 23, 5:30 p. m. 201 Elm St., Mrs. A. Warwick. Chimney fire. December 24, 1:10 p. m. Spragueville, Leander Page. Roof fire. December 24, 3:10 p. m. 171 Island St., Barcomb Store. Chimney fire. December 24, 4:10 p. m. 575 Washington, Peter Cota. Chimney fire. December 25, 10:25 a. m. Swanzey Factory, Clark Keith. Chimney fire. December 25, 5:05 p. m. 84 Valley, Chas. Wheeler. Chimney fire. December 26, 12:45 p. m. Branch Road, Putnam. Chimney fire. December 26, 1:20 p. m. 684 Main, Geo. Mark Est. Chimney fire. December 26, 5:00 p. m. 202 Gilsum, Chas. Hodskins. Chimney fire. December 28, 12:30 a. m. Emerald St., O. D. Beverstock, Sprinkler

December 28, 7:55 a. m. 87 Beaver St., R. M. Barry. Chimney fire. December 28, 10:35 a. m. 47 Washington Ave, Fred Tinker. Chimney fire.

alarm.

December 28, 3:10 p. m. 40 Page St., Roy Stone. Chimney fire.
December 28, 6:15 p. m. 40 Page St., Roy Stone. Chimney fire.
December 28, 8:10 p. m. Fraternity House, State of N. H. Steam.
December 29, 3:15 p. m. 9 Madison St., Luigi Papilo. Chimney fire.
January 1, 1:15 p. m. 26 Foundry St., C. L. Sutton. Chimney fire.
January 1, 9:50 p. m. W. Surry Road, Oscar Pellerin. Chimney fire.
January 2, 10:25 a. m. 228 Winchester, Ludger Bergeron. Chimney fire.

January 2, 11:05 a. m. 29 Cross St., R. B. Holman. Chimney fire. January 5, 4:45 p. m. 152 Church, Mrs. Sebastion. Chimney fire. January 9, 8:30 p. m. 177 Elm, W. Wilber. Chimney fire. January 11, 12:15 p. m. 84 Carpenter, Lester Turner. Chimney fire. January 12, 5:15 p. m. 25 Edwards, Eugene Callahan. Chimney fire. January 15, 7:45 p. m. Swanzey Factory, Leander Page. Chimney fire. January 16, 7:40 a. m. Charles St., no number given. No fire. January 16, 8:50 a. m. 62 Pine St., R. C. Goodrich. Chimney fire. January 16, 5:10 p. m. 17 Castle, Myron Nims. Chimney fire. January 16, 5:10 p. m. 17 Castle, Myron Nims. Chimney fire. January 17, 7:20 p. m. 51 Butler Ct., Miss Jordan. Chimney fire. January 18, 8:30 a. m. 18 Butler Ct., Carmine Dintino. Chimney fire. January 20, 1:40 a. m. Main Street, Keene Fruit Co. Basement fire. January 20, 11:05 a. m. 47 Washington Ave., Fred Tinker. Chimney

fire.

January 21, 10:40 a. m. 37 Wilford, Mrs. Medvidofsky. Chimney fire.

January 21, 12:02 p. m. 176 Howard, A. D. Henderson. Chimney fire.

January 21, 2:30 p. m. 113 Pearl, Edward Griffin. Chimney fire.

January 22, 10:15 a. m. 73 Eastern Ave., Bert Reid. Chimney fire.

January 23, 2:15 a. m. 92 Beaver, Lucille Boyea. Chimney fire.

January 23, 11:05 a. m. 81 Church St., Edw. Jones. Chimney fire.

January 25, 12:50 p. m. 37 Beaver St., Ralph Turner. Chimney fire.

January 25, 6:25 a. m. Swanzey Factory. A. J. Lawrence. Chimney fire.

January 25, 6:30 p. m. Swanzey, Robert Page. Chimney fire. January 26, 9:05 a. m. 8 Sullivan, A. Wilber. Chimney fire. January 26, 10:05 a. m. 20 Dartmouth, Walter Beaudette. Chimney fire. January 26, 3:15 p. m. 41 Park Ave., H. L. Parker. Chimney fire. January 26, 5:20 p. m. 20 Russell, Russell Davis. Chimney fire. January 26, 10:45 p. m. Crystal Cafe, 18 Main. Stove pipe. January 27, 9:10 a. m. 64 Colorado, J. B. Gaillardetz. Chimney fire. January 27, 9:45 a. m. Court St., Monadnock Restaurant. Thawing

pipes.

January 28, 7:40 a. m. 17 Castle, Myron Nims. Chimney fire.
January 29, 6:20 a. m. 541 Winchester, Jessie Tuttle. Chimney fire.
January 29, 8:50 a. m. 17 Maple, J. H. Wright. Chimney fire.
January 29, 11:30 a. m. 285 Marlboro, C. Sturtevant. Chimney fire.
January 29, 9:45 p. m. 71 Sullivan, Amos Blanchard. Chimney fire.
January 30, 7:00 a. m. 210 Winchester, Mike Driscoll. Stove pipe.
January 31, 6:30 a. m. 152 Church, Edw. Sebastian. Chimney fire.
January 31, 7:15 a. m. 44 Coolidge, Frank Huntress. Chimney fire.
January 31, 7:25 a. m. 201 Carroll, W. H. Emery. Chimney fire.
February 1, 6:50 p. m. 87 Marlboro, Chas. Stamos. Chimney fire.
February 1, 9:40 p. m. E. Westmoreland, O. G. Thompson. Chimney

fire.

February 2, 9:05 p. m. 178 Carroll, R. M. Barry. Chimney fire. February 5, 10:45 a. m. 41 Park Ave., Harold Parker. Chimney fire. February 6, 9:10 a. m. 134 So. Lincoln, Francis Burpee. Chimney fire. February 12, 10:25 a. m. 109 George, Louis Rule. Chimney fire. February 13, 3:30 p. m. 71 Church St., C. Donovan. Chimney fire. February 14, 7:15 a. m. 538 Washington, Peter Cota. Stove pipe. February 19, 8:30 a. m. 76 Island, John Sweeney. Chimney fire. February 19, 9:00 a. m. 363 Winchester, C. M. C. Phillips. Chimney

fire.

February 19, 9:20 a. m. 391 Winchester, W. I. Fuller. Chimney fire. February 20, 6:20 p. m. 82 Butler Ct., DiGiulio G. Chimney fire. February 20, 7:15 p. m. Eagle Ct., Int. Narrow Fabric. Chimney fire. February 21, 3:10 p. m. 374 Court, Fred Cummings. Chimney fire. February 22, 3:10 p. m. 34 Foster, Mary Donovan. Partition. February 22, 4:45 p. m. Swanzey Factory, Edw. LaBounty. Chimney

fire.

February 25, 6:20 a. m. 26 Park St., Arthur Barker. Chimney fire. February 25, 6:40 a. m. Walpole Rd., H. O. Whippie. Chimney fire. February 25, 9:30 a. m. 35 Forest, E. D. Holbrook. Stove pipe. February 25, 9:35 a. m. 10 Wilford, Geo. E. Emerson. Stove pipe. February 25, 9:45 a. m. 305 Winchester, Philip J. Deislets. Chimney

fire.

February 25, 11:50 a. m. 403 Roxbury, Jos. Gorman. Chimney fire. February 25, 4:30 p. m. 36 Ellis Ct., Loyal Barton. Chimney fire. February 25, 7:25 p. m. 55 Beaver, John Smith. Chimney fire. March 1, 6:50 a. m. 95 High, Edw. H. Bartlett. Chimney fire. March 1, 5:45 p. m. 167 Winchester, Daniel Hathorne. Chimney fire. March 1, 6:15 p. m. 21 Kelleher, Frank Phillips. Chimney fire. March 1, 6:45 p. m. Edgewood, Arthur Stone. Chimney fire. March 2, 8:30 a. m. 64 Carroll, Mrs. Harry Taylor. Chimney fire. March 3, 5:45 p. m. Church & R. R. Sts., Leon Fitch. Cutting room. March 3, 6:45 p. m. 26 Forest, Geo. Erwin. Chimney fire. March 4, 10:55 a. m. 26 Elm, Robert Heywood. Chimney fire. March 4, 1:30 p. m. 235 Pearl, E. Propercio. Chimney fire. March 4, 4:10 p. m. 153 Spruce, Wyman Lawrence. Chimney fire.

March 5, 10:30 a. m. 72 No. Lincoln, Frank Jolly. Chimney fire. March 5, 2:10 p. m. 149 So. Lincoln, Oscar Elwell. Grass fire. March 5, 8:10 a.m. 153 Church, E. Joubert. Chimney fire. March 5, 8:15 p. m. 71 Church, C. Donovan. Chimney fire. March 6, 12:20 p. m. 148 Gilsum, E. E. Brown. Chimney fire. March 7, 8:10 p. m. 30 School, Louis Litchfield. Ashes. March 8, 7:55 p. m. 148 Gilsum, E. E. Brown. Chimney fire. March 9, 9:55 a.m. Main St., Doukas Bros. Chimney fire. March 9, 10 a. m. 153 Spruce, Wyman Lawrence. Chimney fire. March 12, 8:45 a. m. 131 Armory, Mrs. E. Kingsbury. Chimney fire. March 12, 10:30 p. m. Swanzey Factory. Bedaw. Chimney fire. March 13, 6:10 p. m. Eagle Ct., F. J. Avery. Roof fire. March 16, 6:35 a. m. Walpole Rd., W. H. Whippie. Chimney fire. March 18, 6:30 a. m. 387 Elm, David Fish. Chimney fire. March 18, 6:30 a. m. 387 Elm, David Fish. Chimney fire.

March 20, 7:00 a. m. 276 Water, A. E. Towne. Chimney fire.

March 21, 6:55 a. m. 21 Maple, R. M. Barry. Chimney fire.

March 21, 4:10 p. m. 37 Washington Ave., R. M. Barry. Chimney fire.

March 26, 3:25 p. m. off Laurel St., L. P. Harper. Grass fire.

March 28, 9:10 a. m. 99 Foster St., Taft Est. Chimney fire.

March 28, 7:45 p. m. 43 Leverett, Henry Corliss. Closet fire.

March 29, 11:40 a. m. Summit Road, R. P. Haywood. Grass fire.

March 30, 12:55 p. m. 86 Winter St., Mrs. L. Carpenter. Chimney fire. March 31, 12:45 p. m. 160 Winchester, Alesio Papile. Chimney fire. March 31, 5:50 p. m. 30 Fairview, H. C. Curtis. Chimney fire. April 1, 11:15 a. m. Off Pearl St. Grass fire. April 1, 11:55 a. m. 77 Foster St., Kingsbury Mfg. Co. Chimney fire. April 1, 7:40 p. m. 12 Pearl St., P. J. LaBounty. Chimney fire. April 2, 9:00 a. m. Upper Knights St., A. J. LaBounty. Chimney fire. April 4, 2:50 p. m. 681 Court St., Clarence Holman. Furnace pipe. April 5, 1:55 p. m. Off Arch St., D. E. Hathorn. Grass fire. April 5, 3:05 p. m. Silent Way, Keene Forestry. Grass fire. April 5, 3:25 p. m. Pine Avenue. Grass fire. April 6, 4:00 p. m. Emerald St., Keene Service. Truck fire. April 6, 4.25 p. m. 214 Washington, Miss R. A. Briggs. Grass fire. April 7, 9:50 a. m. Wheelock St., H. Kendall. Grass fire. April 8, 9:00 p. m. Old Walpole Rd., Vonnett. Automobile. April 9, 7:00 a. m. 10 Green Ct., Eugene Wheeler. Chimney fire. April 9, 11:15 a. m. 96 George St., H. H. Lowell. Chimney fire. April 10, 1:25 p. m. Allen Court, G. F. Kingsbury. Grass fire. April 10, 7:40 p. m. 21 Page St., Arthur Bowker. Chimney fire. April 11, 11:30 a. m. 321 Elm St., Roy Forbes. Chimney fire. April 11, 4:40 p. m. Off Gilsum St., C. Sturtevant. Brush fire. April 13, 1:20 p. m. 88 Baker St., Mrs. Carrie Pope. Chimney fire. April 15, 1:10 p. m. 8 Sullivan, A. S. Henderson. Chimney fire. April 18, 12:02 p. m. Washington St., Cemetery. Grass fire. April 19, 12:40 p. m. Russell St., Lawton. Grass fire. April 19, 9:15 p. m. 517 Marlboro, Walter Reed. Chimney fire. April 20, 1:40 p. m. 20 Duffy Ct., Samuel Whitney. Roof fire. April 20, 4:00 p. m. Bradford St., B. & M. & Country Club. fire. April 21, 2:55 p. m. Dunbar St., Daly Shoe Co. Waste leather.

April 21, 3:20 p. m. Matthews Rd., Yale Forestry. Brush fire. April 23, 12:05 p. m. Main St., City of Keene. Tar kettle.

April 27, 8:30 a. m. Main St., City of Keene. Tar kettle.
April 29, 8:15 a. m. 21 Pleasant St., no such number. No fire.
April 29, 1:45 p. m. 345 Winchester, M. J. Kidder. Chimney fire.
May 4, 6:05 a. m. 36 Kelleher, C. J. VanNess. Chimney fire.
May 4, 4:30 p. m. E. Surry Rd., Frank Pond. Grass fire.
May 5, 10:30 a. m. 24 Park Ave., Jess Moore. Garage roof.
May 6, 7:00 a. m. E. Swanzey Rd., Willard Whitcomb. Roof fire.
May 6, 8:10 a. m. 45 Beech, Ben O. Aldrich. Chimney fire.
May 7, 4:35 p. m. Foundry St., B. & M. R. R. Grass and ties.
May 8, 1:20 p. m. 550 West St., J. P. Rust. Tan bark.
May 8, 4:55 p. m. Court at 4 Corners, Faulkner & Colony. Brush fire.
May 12, 1:15 p. m. 12 Monadnock Ct., L. E. Daggett. Roof fire.
May 12, 1:15 p. m. 12 Monadnock Ct., L. E. Daggett. Roof fire.
May 14, 8:20 a. m. Park Avenue, Cement Spreader. Gasoline tank.
May 16, 4:47 p. m. Arch Street, K. H. Alumni Field. Pine needles.
May 17, 6:15 a. m. 573 West, F. M. Farr Est. Chimney fire.
May 19, 9:35 a. m. 37 Washington Ave., James Hurt, Jr. Chimney fire.

May 19, 11:55 p. m. 44 Grove St., F. S. Morse. Chimney fire.
May 23, 8:55 p. m. 38 High, G. S. Jones. Chimney fire.
May 25, 9:10 a. m. 8 Sullivan, Willard Wilber. Chimney fire.
June 6, 7:30 p. m. 368 Court, Edward Crosby. Pail Gasoline.
June 7, 4:35 p. m. 235 Pearl, Emile Propercio. Stove pipe.
June 11, 8:10 a. m. 88 Roxbury, Chas. Knight. Chimney fire.
June 13, 5:45 a. m. Foundry St., Dow Co. Foundry. Window casing.
June 14, 2:40 p. m. 45 Terrace, Patrick Robbins. Closet fire.
June 16, 3:45 p. m. 443 Elm, Wm. Emery. Chimney fire.
June 22, 4:20 p. m. 50 Forest, M. Cantlin. Chimney fire.
June 22, 5:40 p. m. 25 Edwards, P. Sweeney. Chimney fire.
June 27, 3:45 p. m. Railroad, G. Hill. Truck.
July 3, 9:30 p. m. 142 Marlboro, Mrs. Rose Mason. Roof fire.
July 6, 6:40 a. m. 289 Main, Mrs. Mary Doyle. Stove pipe.
July 8, 8:40 a. m. 98 Carroll, John Smith. Chimney fire.
July 10, 2:55 p. m. 23 Ralston, Louis Tatleman. Chimney fire.
July 27, 3:45 p. m. 369 Roxbury, S. M. Spring. Barn.
August 3, 7:57 a m. 88 Baker, J. S. Taft Est. Chimney fire.
August 6, 5:30 p. m. 23 Franklin, Watkins. Chimney fire.
August 6, 5:30 p. m. 23 Franklin, Watkins. Chimney fire.
August 17, 7:20 a. m. 131 Armory, Mrs. E. L. Kingsbury. Chimney

fire.

August 23, 8:40 a. m. 23 West, James Towne. Automobile. August 29, 11:55 a. m. 26 Maple, Cleon Heald. Chimney fire. September 4, 12:55 a. m. 296 Court, F. B. Mitchel. Chimney fire. September 10, 2:45 p. m. 28 Green, Eugene Wheeler. Chimney fire. September 13, 7:15 p. m. 12 Central Sq., Mary Wellington. Elec. iron. September 15, 1:40 p. m. Gilsum Road, owner unknown. Automobile. September 16, 9:05 p. m. 128 Main, Robertson Motor Co. Wiring. September 17, 4:30 p. m. Washington, City Hall. Wiring. September 19, 2:00 p. m. 45 Brook, Marion Hudson. Chimney fire. September 19, 10:30 p. m. 48 Elliot, Thibodeau. Chimney fire.

September 26, 11:20 p. m. 29 Blake, David Kennedy. Stove pipe. September 29, 7:05 a. m. 56 Dover, A. P. Morse. Chimney fire. September 30, 5:10 p. m. 86 Arch, W. J. Hebert. Chimney fire. October 1, 3:15 a. m. Ralston, Louis Tatleman. Junk shop. October 1, 7:50 a.m. 13 McKinley, R. E. White. Stove pipe. October 4, 4:25 p. m. 68 Colorado, Geo. Bouffard. Roof fire. October 5, 7:15 p. m. 191 West, L. D. Colony. Chimney fire. October 7, 6:05 a. m. 25 Pine, Frank Sawyer. Chimney fire. October 10, 5:10 p. m. Central Sq., E. M. Jones. Automobile. October 12, 6:20 a.m. 85 Wood, Arthur Hebert. Chimney fire. October 12, 5:05 p. m. 30 High, Britton. Chimney fire. October 15, 9:55 a. m. 179 So. Lincoln, E. W. Savage. Chimney fire. October 16, 6:10 a. m. 35 Armory, D. F. Carter. Chimney fire. October 20, 11:05 a m. Off Wilber, R. E. Forbes. Grass fire. October 20, 4:50 p. m. Reservoir, Robin Hood Park. Brush fire. October 22, 10:45 a. m. 101 High, Edw. Bartlett. Chimney fire. October 29, 6:20 p. m. 96 George, H. H. Lowell. Chimney fire. October 30, 11:50 a. m. 50 Douglas, W. A. Lawrence. Stove pipe. October 31, 1:45 p. m. Old Gilsum Rd, Minister lot. Brush fire. October 31, 2:40 p. m. Old Gilsum Rd., Minister lot. Brush fire. October 31, 4:15 p. m. 25 Cottage, Harry Vorce. Chimney fire. November 1, 5:40 p. m. 84 Church, Frank Occhipinti. Chimney fire. November 2, 4:20 a. m. Main St., owner unknown. Automobile. November 4, 2:30 p. m. 10 Fairfield Ct., Wm. Burnell. Chimney fire. November 5, 12:30 a. m. 247 Washington, G. B. Robertson. Leaves in yard.

November 6, 11:30 a. m. 31 Maple, W. T. Winn. Chimney fire.
November 6, 5:50 p. m. 95 Valley, C. F. Russell. Chimney fire.
November 7, 5:30 p m. 41 Park Ave., H. L. Parker. Chimney fire.
November 9, 4:30 p m. 20 Park Ave., Walter Brooks. Chimney fire.
November 19, 1:40 a. m. 443 Elm, Charles Rivers. Chimney fire.
November 20, 6:50 p. m. 266 Main, Ben O. Aldrich. Chimney fire.
November 21, 12:50 p. m. Branch Road, P. W. Ellis. Chimney fire.
November 22, 5:25 p. m. 100 Beaver, George Cota. Chimney fire.
November 22, 5:25 p. m. 63 Franklin, W. Boyce. Chimney fire.
November 24, 8:57 p. m. 148 Gilsum, Jennie Mansfield. Chimney fire.
November 27, 7:40 a. m. 129 Church, Mrs. F. C. Pike. Chimney fire.
November 27, 11:30 a. m. 356 Marlboro, Peter Bourrasso. Chimney

fire.

November 27, 4:00 p. m. 17 North, W. C. Goodrich. Stove pipe.

STATEMENT OF FIRES OCCURRING IN THE CITY OF KEENE FROM DEC. 1, 1927 TO NOV. 30, 1928, INCLUSIVE

STATEMENT OF FIRES OCCURRING IN THE CITY OF KEENE FROM DEC. 1, 1927, TO NOV. 30, 1928, INCLUSIVE

9	Class of	How occumied	Oumer	Occupant		BUILDINGS	INGS			CONTENTS			Total or	Cause of Rive
Date	Blds.	Bids, lion occupied			Value	Damage	Insur- 1	lnsur- V ance Pd.	Value	Damage	Insur- ance	- Insur- Partial ance Pd Loss	Partial Loss	
13	,,	Barn	M. F. Driscoll	Same	4,000	725.00		725.00	2,500.00	445.00	2,000	445.00	3	Struck by lightning
13	Brick	Store & Dwe'	g II. S. Graves	H. M. Bartlett	20,000		20,000	2.83	1,000.00		1,000	34.45	,,	Electric flat iron
. 29	Steel cv	Junk Store hse	Louis Tatelman	Same	2,000	-	1,000	1,000.001	2,742.25	(1)	3,750	2,742.25	333	Unknown
Oct. 14	Mood	Dwelling	S. W. Perry	F. M. Hadley	4,000		2,800	150.00	1,500.00		1,000	39.00	"	Rubbish barrel
., 15	**	, ,,	C. L. Sutton	Same	5,000		2,500	275.50	1,500.00		200	30.00	,,	Stove (sheet iron)
Nov. 6	"	"	W. T. Winn	3	5,000		3,700	20.00					,,	Chimney
27	3	"	L. J. Tuttle, Est. Tenants	Tenants	[6,000]	3.00	200	3.00]			_		3	
1					1 1 1 1 1 1 1	100 000 000	4-05- 55-4	101 .000	200000000000000000000000000000000000000	10 10 1 10 10 10 10 10 10 10 10 10 10 10	-020 1001	10 10 10 10 10 10 10 10 10 10 10 10 10 1		

|\$775,550|\$8,904,72|\$455,150|\$8,904.72|\$324,473.83|\$17,465.97|\$321,050|\$17,465.97

JOHN H. SIMPSON, Clerk.

REPORT OF SEALER OF WEIGHTS AND MEASURES

To the Honorable Board of Mayor and Aldermen of the City of Keene:

I have tested and sealed all of the scales and measures used in trade in the City. I have tested all of the coal weighing scales and found them all in good condition. There are now 35 or more stores outside of the business center of the City.

The largest part of the sealer's work now is testing and sealing gasoline pumps. During the past year I have tested and sealed 124 pumps, of which 34 are new pumps put in this year. This increases the sealer's work very materially each year. There should be some way for making a charge for each pump sealed. I have tested as many as 7 pumps at one stand, and from two to four at several stands. I do not think that, for the accommodation of the public it is necessary to have so many pumps.

EDWIN D. HAYWARD,

Sealer.

Keene, December 1, 1928.

REPORT OF TAX COLLECTOR

To the Honorable Board of Mayor and Aldermen:

1 herewith submit the following report:

Amount collected,

WATER COLLECTIONS

Amount collected on meters,	\$48,068 18	
Deposited with treasurer,	\$48,068	18

AUTOMOBILE PERMITS

Deposited with treasurer,	\$25,223 15
1928 TAXES	
Amount to be collected,	\$504,945 87
Discount allowed,	\$5,084 09
Collected and deposited,	382,712 48
Uncollected,	117,149 30
	\$504,945 87

\$25,223 15

	1927 TAXES				
Balance last report,		\$91,673	11		
Interest,	×	2,054	89)	
				\$9 3,72 8 (00
Collected and deposited,		\$84,797	56		
Abatements,		919	76	1	
Uncollected,		8,010	68		

\$93,728 00

1926 TAXES

Balance last report, Interest,	\$4,966 92 \$548 99	
1110010000		
Collected and deposited,	\$5,515 9 \$3,433 45)T
Uncollected,	2,082 46	
	\$5,515 9	1
1925	TAXES	
Balance last report,	\$432 0 4	
Interest,	121 12	
	\$553 1	6
Collected and deposited,	\$471 44	
Uncollected,	81 72	
	\$553 1	6
1924	TAXES	
Collected and deposited,	\$227 38	
Interest,	96 56	
		Л
1000	·	±
	TAXES	
Collected and deposited, Interest,	\$212 50 87 80	
1110010009		
	\$300 3	0
1922	TAXES	
Collected and deposited,	\$15 00	
Interest,	6 00	
	\$21 0	0

1921 TAXES

Collected and deposited, Interest, \$15 00 7 00

\$22 00

Respectfully,

BERTRAM A. POWERS,

Collector.

Keene, N. H., Nov. 30, 1928.

REPORT OF CITY AUDITOR

To His Honor the Mayor and Members of the City Councils:

I have examined the bonds, notes, deposit books and other securities belonging to the City in the hands of the city treasurer and the trustees of trust funds, and find the same correctly set forth in the proper schedules to be printed in the annual report.

I have also examined the books and vouchers of the several officers and find that their collections and deposits for the year ending Nov. 30th, 1927, were as follows:

	Recei	pts	Deposits
Tax collector, taxes,	\$471,112	45	\$471,112 45
Tax collector, auto permits,	25,223	15	25,223 15
Tax collector, water assessments,	48,088	19	48,088 19
City clerk,	7,715	85	7,715 85
City messenger,	1,825	00	1,825 00
Librarian,	715	24	715 24
Janitor, public library,	5	50	5 50
Superintendent cemeteries,	5,063	36	5,063 36
Supt. water works, sewers and drains	s, 5,396	79	5,396 79
Clerk municipal court,	3,158	78	3,158 78
City marshal,	1,389	87	1,389 87
Police commission,	105	00	105 00
Park commissioner,	154	00	154 00
Ralph G. Clark, plumbers' license fe	es, 7	00	7 00
Overseer of poor and health officer,	3,942	20	3,942 20
Chief engineer,	230	00	230 00
Supt. highways,	12,505	30	12,505 30
City treasurer,	469,779	47	469,779 47

^{\$1,056,417 15 \$1,056,417 15}

I have examined, verified and allowed all claims paid by the City during the fiscal year, amounting to \$1,124,819.24 and the disbursements as reported by the City Clerk agree with the entries made by the Auditor in his book.

Respectfully submitted,
WALTER M. HUBBARD, City Auditor.

VITAL STATISTICS

To His Honor the Mayor and Gentlemen of the City Councils:

In compliance with an act of the legislature, passed June session, 1887, amended by the legislature of 1889, requiring "clerks of towns and cities to furnish a transcript of the record of births, marriages and deaths to the municipal officers for publication in the annual report," I herewith submit the following:

FRANK H. WHITCOMB,

City Clerk.

BIRTHS REGISTERED IN THE CITY OF KEENE, N. H., FOR THE YEAR ENDING NOVEMBER 30, 1928.

Age of Mother	300 300 300 300 300 300 300 300 300 300
Age of Father	222 23 23 24 24 24 24 24 24 24 24 24 24 24 24 24
Birthplace of Mother.	West Point Keene Nova Scotia Greece Hillsboro Lewiston, Me. Malden, Mass. W. Milan York, M. Korterdam, J., N. V. Rougulston, Vt. Bennington, Vt. Chesterfield Allenburg, N. V. Greece Keene England Marlboro Keene
Birthplace of Father.	North Weare Framingham, Ms. Free Greece Greece Fitchburg, Mass. Taunton, Mass. Rutland, Vt. Keene Keene Keene Keene Keene Keene Keene Keene Keene Salisbury, N. V. E. Berlin, Com. St. Albans, Vt. Con. St. Albans, Vt. Con. St. Albans, Vt. Greece Lincoln, Me. Marcellus, N. Y. Marlow Marcellus, N. Y. Marlow Marcellus, N. Y. Marlow Lowell, Mass. Greensboro, Vt. Creensboro, Vt. Creensboro, Vt. Lowell, Mass. Greensboro, Vt. Littleton, Mass. Greensboro, Vt. Littleton, Mass. Keene
Occupation of Father.	Chauffeur Inspector Steel polisher Chauffeur Wood worker Mason Insurance agent Clauffeur Clerk Bookkeeper Printer Pail maker Carlander Weaver Trock driver (Grage Asst. Manager Teamster Sane cutter Outner Carpenter Asst. Manager Asst. Manager Asst. Manager Asst. Manager Shoe cutter Outneber Carpenter Asst. Manager Shoe cutter Outneber Carpenter
Maiden Name of Mother,	Mary S. Aldrich Gladys Naramore Beatrice A. Beardsley Bethel Zahos Ethel Zahos Ellen L. Colby Lillian Pelletiere Mary A. Rudolf Irene A. Wiggett Wilmar Hagar Hagar Hagar Louise Godlican Corise Godlican Freda Robbins Edna E. E. Carey Anna M. LaMere Edna E. E. Carey Anna M. LaMere Edna E. E. Quim Wamic E. Carey Anna M. LaMere Edna E. E. Quim Wamic E. Carey Anna M. LaMere Edna E. E. Quim Wamic E. Corise Rosie Kazanas Lottie Williams Beatrice Everard 31adys Neaves Esther E. Maynard Mary Robertson Eva Waterman Frances Dunbar Arice Louiselle
Name of Father.	John Hadley Berry E. Dunham George E. Piper Leonard T. Lewis Constantino J. Continos William J. Prevost William J. Prevost William J. Prevost William J. Prespier Weginald R. Stebbins Joseph H. Johnson Joseph H. Johnson Jeanence A. Derby Lawrence A. Derby Lawrence A. Derby Lawrence A. Curran Luouis J. Campbell Thos. H. Rudolph Alex. William Robinson Thos. H. Rudolph Hall S. Wannel Bert E. Daniels Jas. G. Guamonos Bervard F. Dolan Philip H. Pregent Victor A. Hulslander Joseph D. Haynes John C. Dodds, Jr. Guseph C. Eisner Harold Carkin Harold Carkin
Male or Constant of Semale. Living or Semilloorn. No. of child of A. A. Constant of Cons	NAMES Name
Name of Child (if any).	Sept. 26 John Gordon Dec. 1 Edward Valmore 3 Stanley Elwood 3 Richard Tolman 6 Thelma Louise 6 Thelma Louise 7 Robert Gordon 9 Robert Gordon 9 Marceline Aubine 11 Alberta Mildred 12 Shirley Am 13 Lougee Charles 14 James Francis 14 James Francis 14 James Alline 15 Gorge Henry 18 James 19 Paul Stanley, Jr. 20 Joyce Alline 20 Joyce Alline 20 Joyce Alline 20 Joyce Alline 20 John Charles, III 22 Westey Calvin 22 John Charles, III 22 John Charles, III 22 Joyce Alline 23 Joyce Alline 24 Carol Frances 25 Garoline Marion Marceline Marion Marceline Marcelin
Date of Birth	Sept. 26 C. 7. 31 Sept. 26 Sept. 26 Sept. 28 Sept.

BIRTHS REGISTERED IN THE CITY OF KEENE, N. H., FOR THE YEAR ENDING NOVEMBER 30, 1928.

ge of Mother	908253453555555555555555555555555555555555
ge of Father.	8822238939993382828234 882223893999938838
Birthplace of Mother.	Sweden Sweden Leominster, Mass. Keene Ninchester Sallivan Ilyattleboro, Vt. Saranac, N. V. Finland Syracuse, N. V. Fanland Syracuse, N. V. Fanland Ass. Keene Italy Hinsdale Nelson N
Birthplace of Father,	Keene Wilmington, Mass. Canada Keene Swanzey Nova Scotia Keene Keene Waltham, Mass. Waltham, Mass. Kerbory Finland Warlboro Keene Finland Sullivan Fitaly Fitaly Keene Keene Weshoro, Mass. Weshoro, Mass. Sweden Brooklyn, N. Y. Montreal, P. Q. Keene Keene Neene Neene Keene
Occupation of Father.	Mechanic Spinner Carpenter Manager Clerk Undertaker Paniner Paniner Paniner Paniner Paniner Paniner Paniner Paniner Machinist Shoc cutter Shoc cutter Metar cutter Machinist Shoc worker Shoc worker
Maiden Name of Mother.	Edith Ostrom Beatrice Croteau Dora Provencher Dorothy Ingalls Florence Willis Lottie S. Cummings Agnes H. Mack Mary L. Nisson Ama Heinotenen Florence Maenche Ruth E. Rice Bertla M. Beteau Viena H. Antella Edna Sevigney Carmela Di Lorenzo Abigail Streeter Bessie C. Priest Mary E. Parker Marion 1. Dore Marion 1. Dore Marion 1. Dore Madalyn Brockway Hillda A. Nissinen Eunic A. Hall Ruth W. Griffin Madalyn Brockway Hillda A. Nissinen Eunic A. Hall
Name of Pather.	Clinton Bissell Walter J. Caron Walter J. Caron J. Walter J. Caron J. Harrol B. Blanchard J. Harrol B. Holbrook J. Samuel Croteau S. Samuel Croteau S. Martin A. Salminen S. Malvin S. Perkins J. Mayoleon H. Roya Martin A. Salminen S. Mapoleon H. Roya Martin A. Salminen J. Mapoleon H. Roya J. Mayoleon J. Mayole
wing or ditto no wing or ditto or ditto or dilliborm.	
ale or O o w	NATIONAL SERVICE SERVICE OF THE PROPERTY OF TH
Name of Child (it any).	1927 Dec. 27 Christine Emily 28 Lorraine Celia 29 Joseph L. Jules 1928 The Priscilla Jane 6 Neal Cummings 10 Frank James 10 Frank James 11 Arnold Paul 12 Amy Lydia 13 Norma Carolyn 14 Lawrence Stanley 15 Gloria Alice 15 Gloria Alice 15 Gloria Alice 15 Gloria Alice 16 Eclan Margaret 16 Evelyn Pearl 17 Mary Kittredge 18 Shirley May 20 Winoma Doris 21 Edmond David 22 Shirley May 22 Winoma Beanor 33 Viola Eleanor 30 Eunice Ann 27 William Frederick 27 Beverly Jane 27 William Frederick 27 Beverly Jane 27 William Frederick 27 Beverly Jane 28 Mary Gloria 29 Richard Edward 29 Richard Edward
drift lo str	1927 1928 1928 1928 1928 1928 1928 1928 1928

BIRTHS REGISTERED IN THE CITY OF KEENE, N. H., FOR THE YEAR ENDING NOVEMBER 30, 1928.

Age of Mother.	23.25.33.25.33.25.33.25.33.35.35
Age of Father.	23488 4488322222222222222222222222222222
Birthplace of Mother.	Templeton, Mass, Italy Greece Shrewsbury, Ms. Swanzer, Creensboro, Vt. Maldoboro, Me. Keene Walpole Keene Chester, Vt. Salisburg, Vt. Salisburg, Vt. Salisburg, Vt. Salisburg, Vt. Salisburg, Vt. Salisburg, Vt. Salisburg, Vt. Salisburg, Vt. Salisburg, Vt. Salisburg, Vt. Salisburg, Vt. Salisburg, Vt. Salisburg, Vt. Sermer Westmoreland Springfield, Vt. Keene Westmoreland Westmoreland Westmoreland Westmoreland Westmoreland Westmoreland Westmoreland Westmoreland Westmoreland Westmoreland Greene Keene Greenfield, Ms.
Birthplace of Father.	Hardwick, Vt. Italy Greece Greece Ouincy, Mass. Withon Marlow Marlow Winchester Marlow Winchester Marlow Winchester Marlow Westmoreland Amarlow Reene Reene Ashuelot Reene Ashuelot Reene Ashuelot Reene Ashuelot Reene Ashuelot Keene
Occupation of Father.	Clerk Hardwich Laborer Greece Baker Greece Ricevilla Heel shop Guincy, Electrician Wilton Policeman Newport Shoe worker Marlow Salesman Keene Cement worker Marlow Railroad See Hand Cluster, Shoe worker Canada Railroad See Hand Cluster, Shoe worker Canada Painter Canada Painter Canada Painter Keene Proprietor of store Keene Proprietor of store Ashuelot Mill hand Gardner, Cappenter Keene Proprietor of store Ashuelot Mill hand Gardner, Cappenter Nowa Soc Canada
Maiden Name of Mother.	jwendolyn K. Mullett Clerk Elizabeth Di Guilio Laborer Iren M. Any V. Alako Irene M. Dickinson Jaker- Margaret E. Gabree Heel sh Catherine Fitzgerald Electric Ruth M. Cuthbertson Policem Arrora Bergeron Cement Anico G. Bahan Shoe sh Nona C. Patneacude Railroad Charlotte Piper Barbara A. Taglor Meat or Alice Gilbert Piper Charlotte Piper Barbara A. Taglor Meat or Charlotte Piper Barbara A. Taglor Meat or Charlotte Piper Barbara A. Taglor Meat or Charlotte Piper Barbara A. Taglor Meat or Charlotte Piper Barbara A. Taglor Meat or Charlotte Piper Barbara A. Taglor Meat or Charlotte Piper Barbara A. Taglor Meat or Charlotte Piper Charlotte Piper Barbara A. Taglor Meat or Charlotte Piper Charlotte Piper Charlotte Piper Charlotte Piper Charlotte Piper Charlotte Piper Charlotte Piper Charlotte
Name of Father.	Jasper W. Hunt Clement Di Bernardo Clement Di Bernardo Dibn Tasoullas Frederick W. Ring Walter Whippie Andrew F. Butterfield Thos. D. Constock Marshall H. Putnam William A. Vardley Henry C. Thomas Clarles Crouch Ralph W. Ferguson Adelard Brousseau William O'Leary George L. Goodnow Henry J. Kenney Fred F. Sanborn Fred Castor Henry F. Barrett Henry F. Barrett Henry F. Barrett Henry F. Barrett
Male or Female. Living or Stillborn. Mo. of child 1st, 2d, etc.	FFZNFFNFFMMFMFFMFAMFMFMFMFF HJJJJJJJJJJJJJJJJJJJJJJJJJJJJJJJJJJJ
Name of Child (if any),	Mary Mary Anthony 11 Hary Franklin 12 Hansine Alice 13 Anne Elizabeth 14 Anne Elizabeth 15 Gordon Cuttherrson 17 Jane Marie 20 William Lawrence 24 Marion Nona 25 Janes 26 Janes 27 Janes 37 Janes 38 Janes 4 Mary 5 Donald Dona 38 Jines 4 Mary 5 Donald Leonard 4 Robert Earl 6 Lorene Helen 10 Clarence Carl 11 Henry Ralph 10 Clarence Carl 12 Robert Henry 14 Elden Laura 14 Walter Francis 14 Doris Evelyn 16 Aubrey Wyman 18 Irene
Date of Birth.	Feb. 3. 3. 2. 2. 2. 2. 2. 2. 2. 2. 2. 2. 2. 2. 2.

BIRTHS REGISTERED IN THE CITY OF KEENE, N. H., FOR THE YEAR ENDING NOVEMBER 30, 1928.

Age of Mother.	38 118 32 32 32 32 116 116 117 117	35	25 25 25 25 25 25 25 25 25 25 25 25 25 2
Age of Father	233 233 240 250 250 270 270 270 270 270 270 270 270 270 27	32	2888 2888 2888 2888 2888 2888 2888 288
Birthplace of Mother.	Winchendon, Mass Winchester Washua Pomfret, Vt. Keene Keene Keene Contengay, N. Y. Manchester Winchester Winchester Winchester Winchester	Keene Keene	Canada St. Johnsbury, Vt. Ellenburg, N. Y. Morrisville, Vt. Nashua Branchville, N. J. Proctor, Vt. Marlboro, Mass. Manchester, Mass. Morrester, Mass. Marlboro
Birthplace of Father,	Glens Falls, N. Y. Winchendon, Cooleville, Mass. Winchester North Stratford Northamper, Vt. Keene Rast Brogan, P. Keene Northampton, Ms. Keene Canada West Royalto Chateaugay, I. Marlboro Marlboro Winchester Keene Westene Roskingham, Vt. Marlboro Winchester Keene Roskingham, Vt. Brattleboro, Ninchester Roseingham, Vt. Brattleboro, Ninchester Resene	Keene Keene	Canada Neene Keene Newburyport, Mass. Canada, Vt. Ceene Canada Leene Leene Leene Leene
Occupation of Father	Box worker Mill worker Hotel leeper Pail turner Engineer Shoe maker Wood chopper Campenter Truck driver Medanic Counterman	Supt. Chair Shop Keene Physician Keene	Shoe maker Wood chopper Chair finisher Grain dealer Teacher Dairyman Railroad Engineer. Shoe maker Laborer
Maiden Name of Mother.	Gladys Corey Emily Bryant Mary Kelly Florence Beaudette Isabelle Randall Priscilla Muchmore Elvira H. Jolley Mrians A. Carey Lillian Flags Mary M. Miner Edith Harris Midded Walker Anna Tetreault	J. Pearl Wyman Anne T. Upham	Alphema Lecuyer Laura Dutile trene Hamfin Lila Cutler Dorothy Small Martha McDaholds Marga't B. Flanagan Lillian Buisson Martha Riley Mary Covella
Name of Father.	Peter Pair Herbert Joslyn Herbert Joslyn Michael Davidson Harold Blake Sumner Fisher Joseph Gagne Brugene D. Nadeau Aime Paquet Frank L. Besaw Godyn Son, Smith Raymond Ward	4 Henry F. Barrett 2 Everett N. Whitcomb	Albert Joyal Sirael Coutu Affred Cote, Jr. Lewis H. Dean Charles Huntington Theodore F. Frizzell Michael Hickey Emest G. Guilbert Philip Carroll High Carroll Joseph Di Domenico
No. ofchild g a	4	4 0	www.ww.dw-40
Mancolling or Action of Ac		, h	44444 4 4444
Male or C o w	NNTATATAMNA	M	MFFFFFMMNFF
Name of Child (if any)	Mar. 11 Harold Stanley 20 Floyd Webster 20 Particia Ann 20 Particia Ann 21 Helen Alberta 22 Martha Elizabeth 22 Theresa Mary 22 Leo Eugene 22 Hoard Ame 23 Hoad Ame 24 Paul Ame 25 Loyd Franklin 26 John Deloss, Jr. 36 John Deloss, Jr. 36 John Persas Shirley	8 Ellis Symonds 8 Martha	1 Donald Paul 3 Loretta Mary Anne 5 Sinivey Irene 4 Charlotte 4 Jane Ellen 4 Katharine Louise 5 Bernard Joseph 8 Ernest 8 Binomas George 10 Cecclia Hilda
Date of Birth.	Mar. 11 20 20 20 20 20 20 20 20 20 20 20 20 20	Dec. 8 Ellis S 1926 June 8 Martha	Appr 7 3 3 3 3 3 3 4 4 4 4 4 4 4 4 4 4 4 4 4

BIRTHS REGISTERED IN THE CITY OF KEENE, N. H., FOR THE YEAR ENDING NOVEMBER 30, 1928.

Age of Mother.	35 222 22 22 22 22 22 22 22 22 22 22 22 2
Age of Father	33.25 33.35
Birthplace of Mother.	keene Riegelsville, Pa. Greece Westminster, Vt. Keene Wox Swanzey Jamaica, Vt. Rowbury W. Swanzey Jamaica, Vt. Reene Marlboro Lowell, Vt. Keene Marlboro Lowell, Vt. Keene Marlboro Lowell, Vt. Keene Marlboro Lowell, Vt. Keene Marlboro Lowell, Vt. Keene Keene Marlboro Lowell, Vt. Keene Gilsum Arlboro Lowell, Vt. Keene Keene Keene Keene Keene Keene Keene Keene Keene Keene Keene Keene Keene Keene Keene Keene Keene Keene Gilsum Arlboro Lokcago, Illi Keene Gilsum Keene Gilsum Keene Schenectady, Nr. V. Keene
Birthplace of Father.	
Occupation of Father.	Mill supt Barber Store manager Creece Store manager Creece Spiner Business man Schenectady, N. Y Steam fitter Chopper
Maiden Name of Mother,	Lucy Kingsbury Emily Cota Ruth M. Watson G'rgia Gianakopoulos Mabel Leach Frances Barrett Beatrice V. Howard Bertha M. Bartlett Famic Robbins Agnes Willett Agnes Willett Agnes Willett Famic Finkelsein Ramie Finkelsein Mary Daly Carroll Gertrudde Rumrill Mary Palazone Flornetta Emmond Ruth E. Sheldon Lois Whitney Loiretta Emmond Lois Whitney Barbara E. Hubbard Bernice Ballou Dolive B. Beteau Sylvia M. Stoodley Lily Lofgren Barbara E. Hubbard Bernice Ballou Loiretta Emmond Ruth E. Sheldon Lois Whitney Loiretta Emmond Ruth Loigren Ruth E. Sheldon Lois Whitney Loiretta Emmond Barbara E. Hubbard Bernice Ballou Brigera Hubbard Bernice Ballou Brigera Hubbard Bernice Ballou Loiretta Emmonds
Name of Father.	Allison N. Piper Robert J. Nareau Harold B. Clymer George F. Libbare Clifford A. Ball Elic D. Waling William Hooper William Hooper Wilfred Deyo Orvis J. Fish Geward S. Kingsbury Moris Merritt Thomas Lampros Charles E. Vigneau Edward B. Vigneau Max E. Wing Max E. Wing George F. Tadfe Dennis L. Walch Leonard E. Hassett Paul F. Rule Paul F. Rule Paul F. Rule Paul F. Rule Paul F. Rule Paul F. Rule Clonarde G. Hassett John W. Watts Phillip K. Brown Charles G. Wilder Charles G. Wilder Earl N. Lane Ernest Thoin Harry S. Kent Homer W. Forcier Stephen W. Poricer
Stillborn. H. No ofchild of Ist, 2d,etc.	14402-1-100244012-202020-101241411-1-1012-2020-1012-202020-1012-202020-1012-
Mare or Condition of Condition	ZFFFZZZZZZZZZZZZZZZZZZZZZZZZZZZZZZZZZZ
Name of Child (if any).	12 Roy Kingsbury 13 Pauline Ann 14 Barbara May 18 Charles Walter 20 Barrett 21 William Dana 21 William Dana 22 Viviam Eveline 22 Viviam Eveline 24 Clarence Joseph 24 Clarence Joseph 25 Herbert Saul 26 — Lamprose 27 Wigneau 28 — Wigneau 28 — Wigneau 28 — Wigneau 28 — Max Basil 1 Am 29 Robert Edward 4 Paul Frank, Jr. 5 Frederick Ronald 6 Phillip King, Jr. 6 Sylvia May 8 Am Marie 9 Ann Marie 9 Ann Marie 10 Homer Walter, Jr. 12 Stephen William, Jr. 12 Stephen William, Jr.
Date of Birth	Aga V May May May May May May May May May May

BIRTHS REGISTERED IN THE CITY OF KEENE, N. H., FOR THE YEAR ENDING NOVEMBER 30, 1928.

per.	oM to aga	20 31 20	36	24	23 25 25 25 25 25 25 25 25 25 25 25 25 25
her.	Age of Fatl	22 445 288	26	34	228 228 228 228 228 228 228 228 228 23 24 25 25 25 25 25 25 25 25 25 25 25 25 25
	Birthplace of Mother.	Vermont Quechee, Vt. Northampton, Ms.	Scotland	Keene	Sunapee Brevert, Mass, Brasher F'ls, N.Y. Grafton, Vt. Roxbur, Natick, Mass. Natick, Mass. Natick, Mass. Rathmore, Md. Frene Pittsfield, Me. Frene Mass. Harrisville Manchester Keene Mass. Natick Mass. Natick Mass. Rindge Nisshua New Hampshire Greece Littleton Marlboro
	Birthplace of Father.	New York Edan, Vt. Velna, Russia	Winchendon, Mass.	Hinsdale	Wilmot Canton, N. Y. Holyoke, Mass. Sweden Somerville, Me. Somerville, Me. Nova Scotia Gardner, Mass. Unity, Me. Marlboto Ellenburg, N. Y. Marlboto Ellenburg, N. Y. Keene Littleton Keene Canada New Hampshire Canada New Hampshire Careece Nova Scotia
	Occupation of Father.	Laborer Fireman Chair maker	Merchant	Carpenter	Section foreman Laborer Section foreman Laborer Professor Professor Farmer Farmer Chalfeur Chalfeur Chalfeur Chalfeur Carpenter Treas, Coal Co Shoe maker Inten'l Fabric Co, Laborer L
5	Maiden Name of Mother,	Bernice Seems Bessie Shattuck Agnes Krebo	Christine Walker	Nina C. Allen	Ruth L. Clossey Clara E. Currier Clara Pasno Ethel P. Moultrop Heter C. Phillips Dora O. Hayward Dora O. Hayward Annette V. Harvey Toris E. Bond Margaret Discoll Midred H. Evans Eva F. Willard Eva F. Willard Leona B. Cross Elizabeth F. Carroll May I. Carri May I. Carri May I. Carri May I. Faubert Louise La Page Ellen Chale Ravona Skaggss Angelina Wilcox
	Name of Father.	Maurice K. Bartley Ernest H. Adams Anthony Wydo	Walter L. Goodnow	2 Julius D. Perham	Louis A. Colby Clara Basey Roy Walker Roy Walker William L. Stacy Helto C. Phillips Frank H. Blackt'n, Jr Dora O. Hayward Frank H. Blackt'n, Jr Dora O. Hayward David A. Mosher David A. Mosher Erebert E. Parrher Doris E. Bond Clair W. Cook George A. Punt Elgen J. Libarre Elgen J. Libarre Elgen J. Libarre Elgen J. Carly Carlos E. Barnes Joseph E. Davis Frank W. Sylvestre Joseph E. Davis Joseph E. Davis Joseph E. Davis Joseph E. Davis Joseph E. Davis Joseph E. Davis Joseph E. Davis Joseph E. Davis Joseph E. Davis Joseph E. Davis Joseph E. Davis Joseph E. Davis Joseph E. Davis Joseph E. Davis Joseph E. Janene Joseph E. Davis Joseph E. Janene Joseph E. Davis Joseph E
nd ion.	No. ofchild 1st, 2d,etc.	1 9 1	~~_	2	181101011111111111111111111111111111111
Sex and Condition	Living or Stillborn.			J	
C S	Male or Female.	MHM		M	KHRHAZEZEAZHEHAZEZ
	Name of Child (if any).	May 12 Richard James 14 Aves Maxine 16 John Anthony	Dec. 5 Persis Christine	Aug. 18 Alton Levi	May 17 — Clossey 17 Actalaide Bertha 20 Emma May 22 Laura Mae 24 Richard Ansell 25 Friscilla 25 Frank Henry, 3rd 26 David Arthur, Jr. 28 Madeline Ivis 28 Madeline Ivis 28 Madeline Ivis 4 Martine T. 5 Jane Elizabeth 6 Richard Earl 6 Richard Earl 6 Richard Earl 6 Richard Earl 7 Janes 7 Janes 10 Virginia Marilyn 12 Clifford Richard
.db.	Date of Bli	May 12 14 16	Dec. 5	Aug. 18	M

BIRTHS REGISTERED IN THE CITY OF KEENE, N. H., FOR THE YEAR ENDING NOVEMBER 30, 1928.

ाञ्चा	Age of Mor	23102222233310 2322233310 2322233310 23233310 23233310 2323310 23233310 232331
her	Age of Fat	300202020202020202020202020202020202020
	, Birthplace of Mother.	Boston, Mass. Barre, Vt. Keene Swanzey Keene Fizwilliam Ashby, Mass Corban Helcuburg, N. Y. Helcuburg, N. Y. Reading, Vt. Reaene Winchendon, Mass. Winchendon, Mass. Winchendon, Mass. Walpole Swanzey Haly Canada Keene Walbole Walpole Swanzey Lialy Canada Keene Walbole Swanzey Lialy Canada Keene Marlboro Liany Canada Keene Marlboro Marlboro Marlboro Marlboro Marlboro Marlboro Marlboro Marlboro Marlboro Marlboro Marlboro Marlboro Marlboro Marlboro Marlboro Marlboro Marlboro Marlboro Marlboro
	Birthplace of Father.	Vermont New Haven, Conn. Millord Canada Malone, N. Y. Swanton, Vt. Keene Walpole Onstable, N. Y. Keene Wallingford, Vt. Ferrisburg, Vt. Ferrisburg, Vt. Ferrisburg, Vt. Ferrisburg, Vt. Ferrisburg, Vt. Ferrisburg, Vt. Ferrisburg, Vt. Ferrisburg, Vt. Ferrisburg, Vt. Ferrisburg, Vt. Ferrisburg, Wt. Ferrisburg, Wt. Ferrisburg, Wt. Ferrisburg, Wt. Ferrisburg, Wt. Ferrisburg, Wt. Ferrisburg, Wt. Ferrisburg, Wt. Keene Reene Reene Reene Reene Resne Resne Resne Rashna Rass. Bay City, Mich. Fitzwilliam Nashna Rashna Rashna Rashna Rashna Rashna Rashna Rashna Rashna Rashna Rashna Rashna
	Occupation of Father.	lanitor High Sc'l Vermont Cement worker Telephone man Laborer Polltry man Pail maker Podler Dealer Pedeler Ferrisbu Ferrisbu Comb shop Ferrisbu Feene Fire man Feene Fi
	Maiden Name of Mother.	Evelyn Kerr Mary Patenaude Katherine Tolman Grace Murray Cora E. Smith Cora E. Smith Cora G. Bazzell Pearl I. Randall Winnau Vincent Sadie I. Mallett May V. Gallagher Helen G. Kowley Grace Bartley Fanny A. Davis Fanny A. Davis Fanny A. Davis Fanny A. Davis Fanny A. Davis Grace Bartley Grace Bartley Grace Bartley Grace Bartley Grace Bartley Grace Bartley Grace Bartley Grace Bartley Grace Bartley Grace Bartley Ana L. Livingston Marietta Lalle Clarice Dow Ana E. Zumpke Clarice Dow Anic A. Therrien Estella Fletcher Lillian Hiiva Mary I. Hosker Grace Castor Susan M. Fisher
	Name of Father.	John B. Wilson Edward O. Woods Howard J. Britton Charles M. Sears Joseph Lariviere Joseph Forcier Joseph Forcier John Martin Hubbard John J. Zimmerman George A. Zeden John J. Zimmerman George A. Zeden John J. Zimmerman George A. Zeden John J. Zimmerman George A. Zeden Winford W. Waters Orrin G. Baker Orrin G. Baker Orrin G. Baker Orrin G. Baker Orrin G. Baker Orrin G. Baker Chester E. Pierce William J. Reed William J. Reed William J. Reabh Wolliam J. Reabh Wolliam J. Lacasse Charles J. Lacasse Charles J. Lacasse Leon E. Derby Arthur G. O'Neil Harland E. Sterling Eliner E. Crosby
nd 10n.	No. ofchild 1st, 2d,etc.	700000000000000000000000000000000000000
Sex and Condition	Living or	
Co	Male or Female.	
	Name of Child (if any).	12 Ann Marie 13 Ann Marie 14 Verna Florence 14 Frank Charles 16 Beverley Mary 22 Phyllis May 22 Phyllis May 22 Fhilip Austin 23 Glen Clifford 24 June Barbara 25 Phillip Austin 28 Herma Norma 29 Joseph Francis 29 Joseph Francis 30 Mabel Arlene 1017 I Ann Eldora 4 Dorothy Caroline 4 Ruth Louise 4 William Sherman 5 John Leonard 7 John Leonard 8 Ralph Marshall 8 Ranch Marin, Jr. 9 Kaneth Marin, Jr. 9 Stanley Russell 12 Charles Edward 12 Charles Edward 12 Charles Edward 12 Charles Edward 12 Virginia Madelin
4 2.	Date of Bir	June 12 121 122 123 124 130 130 130 130 130 130 130 130 130 130

BIRTHS REGISTERED IN THE CITY OF KEENE, N. H., FOR THE YEAR ENDING NOVEMBER 30, 1928.

was of Mother	30 33	254 27 27 27 27 27 27 27 27 27 27 27 27 27
Age of Path:	33 443 40 21	7508428485554565554565555555555555555555555
Birthplace of Mother.	Greece Sharon Spgs., N. Y. Keene Serbia	Russia New Hampshire S.f. Johns, Canada Ashlord, Comn Hillsboro Hillsboro No. Woodstock Connecticut Fitzwilliam W. Va. Marhoro Reene Keene Harrisouliadelphia, Pa. Dublin Dublin Marisville Nova Scotia
Birthplace of Father.	Greece Temple, Mass. Swanzey Serbia	Russia Russia Reusia St. Johns, Canada St. Johns, Canada St. Johns, Canada St. Johns, Canada St. Johns, Canada St. Johns, Canada Norway Norway Reene Norway
Occupation of Father.	Merchant Blacksmith Foreman Copper smith	Laborer Laborer Plumber Laborer Merchant Merchant Merchant Chauffeur Night patrol Silk F. Mill Accountant Cour Inspector Vard clerk Banker File cutter Clerk Machinist Truck driver Steam fitter Theatre mgr. Wood Heel Co. Shoe shop Carpenter
Maiden Name of Mother.	Mary Megalogenis Merchan Hildred E. Empire Blacksmi Albina M. Bourassa Foreman Liza Demetro	Elizabeth Skilskey Madeline Soucie Elizabeth Brayley Namie Lee Doris Elimwood Marginh Olsen Gretta Hodston Mildred A. Eno Alberta Shea Beulah Davey Ruth Burgum Wilma Derby Helena Fontaine Helena Fontaine Alberta Fontaine Marguet Donovan Helena Fontaine Lilly E. Stromgren Donnovan Hazel Blanchard
Name of Pather.	5 George J. Bardis 2 Francis J. Avery 3 George L. Young 3 George Vlado	Martin Zitke George Rixford William Doyle Guy A. Read Charles V. Pratt Iva S. Tonseth Walter Pitcher Ira E. Bannard Harry D. Randall Harry D. Randall Harry D. Randall Leon W. Loos Fred'k F. Norris Paul B. Hayward I.eo J. Breen John J. Renzulla Jeo J. Breen John Y. Wilton Richard E. Boyle Wm. V. Toomey Kemeth A. Leithead Thomas M. Flavin James P. Black Albert V. Hitton Richard E. Boyle Wm. V. Toomey Kemeth A. Leithead Thomas M. Flavin James P. Black
No. ofchild of Ist, 2d,etc.	2000 0	NUNWHWUUNUWUH4W00WU4-40
Hemsle, on the standard of the	חחח ח	
Male or Pemale.	FFF X	-142724425442424242424
Name of Child (if any).	" Bardis Bardis 13 Bardis 15 Midred Elizabeth 18 Pauline Ramona 1880 194	15 Leona Henry 20 William Daniel 20 Nelson George 20 James Eaton 21 Firstilla Ann 22 Eleanor Bertha 23 Priscilla Ann 25 Leon Earl 26 Marjory Derby 27 Marjory Derby 28 Marjory Derby 29 Edward Franklin 31 Leo Gerard 31 Fred'k David 31 Charlotte Irene 27 Elaine Agnes 28 Kemeth Allen, Jr. 26 Catherine 4 Eunice Pauline 5 Hazel Myrna
Date of Birth.	July 13 " 15 " 15 1880 July 15	11928 11928 1200

BIRTHS REGISTERED IN THE CITY OF KEENE, N. H., FOR THE YEAR ENDING NOVEMBER 30, 1928.

100	Age of Moth	22 22 23 23 21	27	21	23	26	17	22	24 118 122 223 30 30 27 27 27 16 31
.19	Age of Fath	288338	35	23	25	34	19	24	222 222 24 44 44 27 27 27 27
	Birthplace of Mother.	Nashua Keene St. Albans, Vt. St. Abans, Vt. Winchester	Gilsum	Ashburnham, Mass.	Marlow	Washington	Chicago, III.	Chicago, III.	E. Brookfield, Ms. Bennington, Vt. W. Swanzey Keene Keene Marlbookfield, Vt. Junction City, Kan. Monville, Conn. Keene Troy
	Birthplace of Father.	Keene Canada Harrisville Harrisville Irisburg, Vt.	Gilsum	Nelson	Keene	Marlow	Patterson, N. J.	Patterson, N. J.	Ware, Mass. New York Brockton, Mass. Eastp' Chester Ct. Keene Harrisville, The Brandon, Vt. New Brunswick, Ca. Blooville, Conn. Keene Littleton
	Occupation of Father,	Mechanic Shipping clerk Janitor Vood shop	Chair maker	Chair maker	Farmer	Carpenter	Coppersmith	Coppersmith	Wood heeler Stove sawyer Express Co. Frinter Silver Polish Co. Mechanic Ralitorad fireman Papar maker Mechanic Shoe maker
	Maiden Name of Mother,	Catherine Flemming Mechanic Ella Olmstead Shipping Melvina Campbell Janitor Melvina Campbell Janitor Alta Lawrence Wood sh	Sarah J. Bolster	Fannie E. Burgess	Florence E. Rogers	Eldora S. Farnsworth Carpenter	Stephaine Dimetrio	Stephaine Dimetrio	viets agne low ker flunt rker han
Name of Father.		George N. Bergeron Giles G. Kendall Arthur Stone Arthur Stone Harry Dunn	Gardner W. 1sham	Augustus C. White	1 Frank O. Wright	1 Frederick A. Lewis	1 Anthony Churon	Anthony Churon	6 Wilfred P. Rivers I Samuel Duquette Hare Champ 2 Carl F. Thomsen Ruth Fred Hazlah E. Wanan Harlan M. Brown Chessie M. Pari Harlan W. Jeffery S William W. Jeffery Richard C. Williams Viola Wabel Vang Alfred H. Auger I Lawrence W. Enderson Annie Stone
nd ion.	No. ofchild 1st, 2d,etc.	28108	-					2	
Sex and Condition	Living or		7	<u>-</u> -		1			777777777
s Co	Male or Female.	MArrr	M	Ĭ±,	[1]	[T.	Z	M	FFFMFFMMMFF
	Name of Child (if any).	6 George Junior 6 Allen Neil 9 Dorothy Elizabeth 9 Doris Jane 9 Ruth Mae	fune 8 Alfred Gardner 1868	June 6 Hattie Jane	fune 16 Jennie Charity 1894	Jan. 21 Florence Elizabeth	Apr 20 Francis	May 10 Michael 1928	4 Betty Lou Cheever 13 Dorothy Agues 14 Marion Anna 15 Andrew Arthur 16 Janice Elaine 16 Ruth Eleanor 18 Stuart Laurence 18 Kemeth Edwin 18 Rosaland Elaine 19 Patricia June
ц3-	Date of Bir	Aug. 6	June 8 1868	June 6 1878	June 16 1894	Jan. 21 1907	Apr 20 1912	May 10 1928	Aug. 13

BIRTHS REGISTERED IN THE CITY OF KEENE, N. H., FOR THE YEAR ENDING NOVEMBER 30, 1928.

Age of Mother	22 22 23 33 38 29 29	22 40 40 40 52 53 53 53 53 53 53 53 53 53 53 53 53 53
Age of Father	24 6 6 6 7 8 3 3 8 6 7 8 9 8 9 8 9 8 9 9 9 9 9 9 9 9 9 9 9 9	2 8 9 2 2 2 2 2 2 2 2 2 2 2 2 2 2 2 2 2
Birthplace of Mother.	Keene Bellows Falls, Vt. Bellows Falls, Vt. Richmond Montreal, Ca. Alstead Alstead Providence, R. I. Marlboro	Ellenburg, N. Y. Campbellton, N. B. Italy Neme Lawrence, Mass. Marlboro Gilsum So. Royalton, Ms. Keene Ashuelot Richmond Canaan, Vt. Biddeford, Me. Ellenburg, N. Y. Gardner, Mass. Alstead Winchester
Birthplace of Father.	Keene Winchester Orono, Me. Boxbury Chicago, III. Fitchburg, Mass. Freeborg, N. J.	Ca. rmany eey oorgia Me, t, Mass. Vt.
Occupation of Father,	Wood worker Manager of store Manager of store Filling station Chair maker Farmer Shoe cutter Laundry	Chair shop Manifacturer Laborer Watchman Farmer Salesman Blox maker Suveyor Boxnaker Suveyor
Maiden Name of Mother,	Marion Boucher Beatrice Cota Christine Hamblet Exilda Gravel Victoria N. Webster Mary L. Dimitrie Sara M. Chandler Eva J. La Rock	Addie Lemere Chair shop Bisolina Bucciu Cora E. Champagne Watchman Alice Capron Esther Moynihan Chillian Olmstead Gladys Leach Heina Little Box maker Marion Avery Tree Doucette Boxmaker Minnie M. Hayes Debbie Mayou Debbie May
Name of Father.	A Albert Drogue Winfred Young Winfred Young Earl Bartler Earl Bartler Earl Bartler Earl Bartler Earl Barron Earl Barron Earl Barron Earl Barron Earl Barron Earl Barron Earl Barron	John Buskey Frederick Graf Batista Lazzaro Bujiver H. Patenode Charles T. Richardson Charles T. Richardson Harry W. Kelly Robert F. Quigley Robert F. Quigley William Hubbard Edmund Rob James Abrams Millard M. Wear James Abrams Arthur Hammond Graftes L. Brown Orlyn J. Martin Archie I. Davis
No. ofchild o d	408080888	£ 2071108081113112814
Living or a gring a gring a		7 575577777777777
Male or S o S	ZFFZZFFZF	Z FZFFFZZJFZ Z
Name of Child (if any).	Aug. 19 Donald Roy 19 Nadine Beatrice 19 Richard Earl 19 Richard Earl 19 James Nathan 22 Geraldine Emice 22 Virginia May 29 Louis Chandler 30 Janice Elaine	Sept. 3 John William 1928 Aug. 31 Sept. 3 Rargaret Adele Aug. 31 Sept. 3 Ruh Trene 6 Arlene 6 Arlene 1 Robert Gerald 11 Alton Ellsworth 11 Alton Ellsworth 11 Alton Ellsworth 11 Alton Ellsworth 12 Shirley 18 Robert Alex 18 Rometh Burdette 19 Leo Ralph 20 Richard Clifford 23 Henry Haven 24 Lilliam May 25 Richard Sisson
Date of Birth	Aug. 19 6. 19 6. 19 6. 19 6. 22 6. 22 6. 24 6. 30	Sept. 3 1928 1928 1928 1919 16 1919 16 112 112 113 114 115 116 117 118 118 118 118 118 118 118 118 118

BIRTHS REGISTERED IN THE CITY OF KEENE, N. H., FOR THE YEAR ENDING NOVEMBER 30, 1928.

Jer.	Age of Moth	36	26	28	34	220 220 220 220 230 230 230 230 230 230
.19	Age of Fath	35	29	31	37	250 272 282 283 272 283 273 274 273 274 274 275 275 275 275 275 275 275 275 275 275
	Birthplace of Mother.	Keene Brattleboro, Vt.	Claremont	Claremont	Claremont	Canada Mariboro Swanzey Grandville, Vt. Swanzey Moores Forks, N. Y. Keene Kipton, Vt. Malden, Mass. Mariboro Haly Greene Greenwich, Conn. Keene Brasher Falls, N. Y. Keene Brasher Falls, N. Y. Windtester
	Birthplace of Father.	Keene Canada	Keene	Keene	Keene	la ridge, Mass. Libans, Vt. Libans, Vt. Rse, Mass. la no, Me. eey eey rse, Mass.
	Occupation of Father.	Physician Taxi prop	lron moulder	Iron moulder	Iron moulder	Handle Factory Cama Shoe ander Keen Candy maker Keen Chair maker Keen Chair maker Keen Printer Keen Printer Keen Printer Keen Printer Keen Printer Keen Printer Keen Medanic Melro Painter Cana Shoe maker Melro Mochanic Cana Shoe maker Keen Mochanic Cana Shoe maker Keen Mochanic Cana Shoe maker Keen Mochanic Cana Shoe maker Keen Mochanic Cana Shoe shop worker Italy Clint Mason Shoe shop worker Italy Clint Mason Shoe shop worker Italy Clint Mason Shoe shop worker Italy Clint Mason Shoe Hanter Keen Keen Keen Clint Mason Shoe Maker Keen Keen Keen Keen Keen Keen Keen Ke
	Maiden Name of Mother.	Anne T. Upham Eva Spaulding	Ann E. Butterfield	Ann E. Butterfield	Ann E. Butterfield	Nellie Bergeron Florence Edwards Helen English Mamie Simonds Eunice Trombley Florence Forley Catherine Oliver Aldea Forcier Lillian Hill Elise Murray Mildred Hopkins Florence M. Peltier Florence M. Peltier Hornence M. Petter Amette D'Intino Lillian M. Hartford Carrie Peterson Mary E. Bergeron Kuth A. Rugg Kuth A. Rugg Kuth A. Rugg Rose A. Brooks Laura A. Hill Myrtie Lanigan
	Name of Father.	Everett Whitcomb	1 Marcus M. Smith	2 Marcus M. Smith	Marcus M. Smith	4 George Olmstead, Sr. 6 Arthur L. Perkins G. Clifford O. Roali I Trank Amlaw 2 George Bressett 2 George Bressett 2 George Bressett 1 Fernewan Tucker 1 Raph H. Cota 1 Permewan Tucker 1 Raph E. Gray 12 Joseph A. Lamoureux II Emile Properzio Hollis E. Brown II Emest W. Page 1 Frederick F. Potter 1 Frederick F. Potter 5 Charles A. Pasno 4 Clyde A. Goodrich I Stoph Thibodeau
d n.	1st, 2d,etc.			2	8	40021224111234E
Sex and Condition.	Stillborn.	_ 	I	1		カリコットリー・カリー・カー・カー・カー・カー・カー・カー・カー・カー・カー・カー・カー・カー・カー
Se	Male or Female. Living or Stillborn. No. ofchild Ist, 2d, etc.	X	Ţ.	(Ti	<u></u>	ZFZZFZFFFFFFZZFFZFF
	Name of Child (if any).	Sept. 26 Peter Newcomb 28 Theresa Emma	Mar. 17 Mary Alice 1871	Nov. 23 Myra Amelia 1877	uly 13 Maud Marie	Sept. 30 Janues Paul (30 Beverly Lois 30 Vernal Gilbert Apr. 1 Gordon Bourassa Oct. 5 Kemeth Edward (5 Shirley Margaret (8 Marion Teresa 11 Lillian Justina (11 Ellian Justina (16 Shirley Frances (17 Edward Raymond (17 Edward Raymond (17 Edward Raymond (17 Edward Raymond (17 Firscilla Jean (17 Priscilla Jean (17 Priscilla Jean (18 Frederick Franklin, Jr. (18 Borothy Etta (19 Sally Ann (19 Sally Ann
.н.	nia to stad	Sept. 26	Mar. 17 1871	Nov. 23 1877	July 13 1928	Sept. 30 00c. 1 00c. 1 100 110 110 110 110 110 110 1

BIRTHS REGISTERED IN THE CITY OF KEENE, N. H., FOR THE YEAR ENDING NOVEMBER 30, 1928.

Age of Mother.	23. 25. 25. 25. 25. 25. 25. 25. 25. 25. 25
Age of Father	8.8.8.8.8.8.8.8.8.8.8.8.8.8.8.8.8.8.8.
Birthplace of Mother.	Springueld, Vt. East Bolton, Ca. Winchester Marlboro Marlboro Marlboro Marlboro Marlboro Mer Chester, Vt. England Gorham Sullivan Kema, W. Va. W. Hampton, Ms. Fitchburg, Mass. Marlboro Chesterifeld Winchendon, Mass. Laconia Norway, Me. Dorchester, Mass. Keene Marlboro Marlboro Chesterifeld Winchendon, Mass. Keene Norway, Me. Dorchester, Mass. Keene Norway, Me. Mt. Holley, Vt. Keene Norway, Me. Dorchester, Mass. Mit. Holley, Vt. Sreece Worcester, Mass. Billerica, Mass. Billerica, Mass. Billerica, Mass. Billerica, Mass. Billerica, Mass. Billerica, Mass. Billerica, Mass. Billerica, Mass.
Birthplace of Father.	Keene Biddeford, Me. East Keene St. Encolie, Que. Marlb Nova Scotia Baverhill, Mass. Canad Finland Novenester N. Shapleigh, Me. Cheste Swanzey Allenhand Rarlboro Resmontal Remna Resmontal Canada Resmontal Canada Resmontal Canada Resmontal Canada Resmontal Canada Resmontal Canada Resmontal Canada Resmontal Canada Rarlboro Marlboro Marlboro Marlboro Marlboro Marlboro Cheste Resmontal Graniterille, Vt. Keene Graniterille, Vt. Keene Graniterille, Vt. Keene Graniterille, Vt. Keene Graniterille, Vt. Mt. H Greece Sardiner, Me. Keene Greece Sardiner, Me. Keene Greece Sardiner, Me. Keene Greene Steene Keene
Occupation of Father	Laborer Laborer Try maker Grocer deliverer Baker Baker Butcher Shoe cutter Carpenter Shoe maker Laborer Cook Machinist Tramster Filorist Filorist Filorist Truckman Weaver Carpenter Filorist Fi
Maiden Name of Mother.	Besther M. Robinson Anna Ingalis Isabelle Bean Addie L. Hill Emma Lepitre Emma Lepitre Lena M. Brandt Mildred Person Millicent E. Moore Ruth Blandin Ruth Blandin Ruth Blandin Ruth Blandin Ruth Blandin Ruth Brands Allorianger Ruth Blandin Ruth Brandin Mildred A. DeForge Chessie V. Richards Louis W. Carey Margaret Hammond Mildred A. DeForge Carolyn Johnson Grace E. Paulson Gertrude M. Barnes Mabel M. Johnson Gertrude M. Barnes Mabel M. Johnson Gertrude M. Barnes Mabel M. Johnson Gertrude M. Barnes Mabel M. Johnson Gertrude E. Paulson Gertrude E. Paulson Gertrude Carolyn Johnson Gertrude Carolyn Johnson Gertrude Carolyn Johnson Gertrude Carolyn Johnson Gertrude Carolyn Johnson Gertrude Carolyn Johnson Gertrude Carolyn Johnson Gertrude Carolyn Johnson Gertrude M. Barnes Mabel M. Johnson Gertrude Carolyn Johnson Gertrude Carolyn Johnson Gertrude Carolyn Johnson Gertrude Carolyn Johnson Gertrude Carolyn Johnson Gertrude Carolyn Johnson Gertrude Carolyn Johnson Gertrude Carolyn Johnson Johnson Gertrude A. Scott
Name of Father.	Geo. E. Scarborough Willis Small John Drisson John Drisson Libert F. Marshall Libert F. Courtemanche Martin Kuntu Martin Kuntu Martin Kuntu Chauncy Weeks Frank W. Sharkey Wilfred Croteau Wilfred Croteau Wilfred Croteau Wilfred Croteau Wilfred Croteau Wilfred Croteau Wilfred Croteau Wilfred Croteau Wilfred Croteau Wilfred Croteau Wilfred Croteau Wilfred Croteau Wilfred Croteau Francis J. Rodrick Fremis J. Rodrick Fremis J. Rodrick Jeremiah F. McCarthy Cland R. Brown Broward W. White Howard W. W. Kirk Loward W. Kirk Francis W. C. MacLean Francis W. C. MacLean Francis W. Kirk Francis W. Kirk Francis W. Kirk Francis W. Libbares Francis W. Libbares Francis W. Libbares Charles Libbare
Male or Consults o	
Semale. Living or Give Stillborn. No. of child or Give Stillborn. No. of child of Stillborn.	
Male or O	TEATHER AND AND AND AND AND AND AND AND AND AND
Name of Child (if any)	Bernard Edward 22 Barbara Gertrude 22 Bargaret Elizabeth 26 Margaret Elizabeth 28 Arnold Frederick 29 Arnold Frederick 20 Howard Rodger 20 Howard Rodger 20 Howard Rodger 20 Howard Rodger 20 Elaine Mary 4 Robert Francis 4 Robert Francis 5 Dorothy Marie 9 Ellen Ruth 9 Arthie Herbert 15 Lillian Abbie 15 Jessie Amette 16 Herbert Hoover 15 Lillian Abbie 17 Jessie Amette 18 Bedwin Francis 18 Edwin Francis 19 Jessie Amette 11 Jessie Amette 18 Jessie Pauline 18 Jenei Seaver 17 Louis 20 Nelson Prescott 20 Nelson Prescott
Date or Birth.	Oct. 28 28 28 28 28 28 28 28 28 28 28 28 28

BIRTHS REGISTERED IN THE CITY OF KEENE, N. H., FOR THE YEAR ENDING NOVEMBER 30, 1928.

Mother.	to sgA	26 24 24 30 30 18 19
Pather	Age of	37 27 29 29 29 29
Birthplace of	Mother,	Keene Keene Keene N. Walpole Mass, Chesterfield Keene
Birthplace of	Father.	Italy Merrimack Boston, Mass. Harrisville Middleboro, Mass. Lynn, Mass.
Occupation of	Father.	/eaver eacher Iachinist Sast earetaker aborer arrier
Maiden Name	of Mother.	Norina Papile Grace E. Sweeny Helen T. Shea Louise E. Baldasara A Barbara G. Sears Wilhelmina MacLean
Name of Father.		Pasquale DiLuzio Robert E. Warkins Christian R. Nielson Chas. M. Bergeron Kenneth F. Thomas Altheri Farinoli
hild o a	No ofe 1st, 2d,	218121
Sex and Condition or hild	Living	
CON	Male or Female Living Stillbor	MENER
illd	(if any).	25 Biagio William 26 Edward Robert 28 Mary Eleanor 28 Charles Alfred 28 Bernice Ethel 30 Robert Francis
Birth	Date of	Nov. 25

sidence lal Sta- person	Donald	ter, Ms.	eves	ter, Vt.	. Gooch	Keene	appell	Keene	Hawes	Keene	Scott	Keene	mb J P	Keene	mb J P	Keene
Name, Residence and Official Sta- tron of person by whom mar- ried.	1st Rv F A M'Donald	Worcester, Ms.	1st Rv F H Reeves	Westminster, Vt.	1st Rv. W. S. Gooch		 1st Rv C R Chappell		lst Rv. O. B. Hawes		lst Rv. P. J. Scott		2d F H Whitc'mb J P		2d F H Whitc'mb J P	
Condition.*	1st]	1st	1st	lst	1st	1st	lst	lst	lst	1st	lst	lst	2d	1st	2d	2d
Birthplace of Parents.			Hinsdale	Marlow Andover, Ms.	tia 🐞	Sunapee Nova Scotia	Boxford, Mass. Monkton, Vt.	Swanzey Canada	Winchester Alburg, Vt.	Canada	Canada Canada		Goddard Orange, Mass.	Gill, Mass. France		Nantucket, Ms. Canada Eden. Me.
Names of Parents.	George D. Hooper	John H. Howard	Verney DeL. Smith Hinsdale	Arthur H. Walker Andover,	ck 3s			azeau	Amy B. Hill Henry Doody	Amede Poisson	Adelina Oulette Joseph Nadeau	B. H. C. Butler	Chas. L. Goddard	Donat Champagne	Lorin A. Dunham Nantucket,	Lizzie Harlow Nantuck Arthur O. Chapman Canada Evelyn F. Luvey Eden. N
Place of Birth of each.	Walpole	Roxbury	Rockingham, Vt	Winchester	New Loudon	Boxford, Mass.	Keene	Haverhill, Ms.	Alburg, Vt.	Keene	Northfield, Ms.	Кеепе	Athol	France	Nantucket, Ms.	Eden, Me.
Occupation of Groom and Bride.	Steam fitter		30 Laborer		25 Clerk		24 Shoe worker		20 Textile		21 Chopper		53 Lumber		Farmer	
Age in years.	21	16	30	16	25	18	24	16	20	20	21	16	53	36	. 53	35
Residence of each at time of Marriage.	Worcester, Ms. 21 Steam fitter	Keene	Keene	Bellows Fs, Vt. 16	Swanzey	Keene	Keene	Dublin	Keene	Keene	Keene	Keene	Keene	Manchester	Nantucket Ms. 53 Farmer	Reno, Nev.
Name and Surname each at time of Groom and Bride. of Marriage.	William Hooper	Beatrice Howard	John D. L. Smith	Mildred W. Walker	Edward F. Edmunds	Gladys E. Lyon	John T. Bushey	Irene A. Brazeau	Raymond L. Doody	Marie A. Poisson	Eugene H. Nadeau	Miriam A. Chase	Albert H. Goddard	Marie L. Champagne	Harry Dunham	Bertha M. Powers
Place of 1	Oct. 17 Worcester, Ms. William Hooper	щ	29 Westmins'r, Vt. John D. L. Smith	A	7 Keene	0	9 Keene J			Fil		F		H		
Date of Mar- riage.	1927 Oct. 17		Oct. 29		Dec. 7		Dec. 9		Dec. 10 Keene		Dec. 10 Keene		Dec. 12 Keene		Dec. 14 Keene	

^{*}What marriage-whether 1st, 2d, etc.

Date of Mar- rage.	Place of Marriage,	Name and Surname Residence of each at time of Groom and Bride. of Marriage.	Residence of each at time of Marriage.	Residence of E Occupation each at time E of Groom and of Marriage.	Place of Birth of each.	Names of Parents.	Birthplace of Parents.	Name tion tion by w	Name,Residence and Official Sta- tion of person by whom mar- ried.
Dec. 14 Keene	ene	Leonard S. Lash	Keene 1	17 Textile	Malone, N. Y.	ų	\ <u> </u>	st Rv. A.	st Rv. A. H. Reed
		Harriet Besnette	North'pton Ms 21	11	Malone, N. Y.		N.Y.	1st	Keene
Dec. 15 Keene	ene	Clyde G. Lower	Keene 2	23 Truckman	Keene	Harriet Mussaw Antoine J. Lower	Ν. Υ.	1st Rv C	C R Chappell
		Myrtle A. Beal	Keene 2	22	Lisbon F., Me.		e	st	Keene
Dec. 21 Keene	ene	Harold H. Paulson	Leominst'r, Ms. 30 Railroad	0 Railroad	Wakefield, Ms.	ok n	d, Me.	St Rv E 1	lst Rv E H Newcomb
		Ida E. Knowlton	Leominst'r, Ms. 21		Leominst'r, Ms.	Eva E. Janson Christie Knowlton		st	Кеепе
Dec. 22 Keene	ene	Chester E. Pierce	Keene 2	20 Comb shop	Westboro, Ms.	Lizzie A. Salisbury Providence, R I Ernest Pierce Hopkinton, Ms.		XV.	C. W. Frve
		Hazel G. Stone	Keene 1	17	Winchendon Ms	(sic) one		1st	Keene
Dec. 25 Keene	ene	Ludwig Werninger	Brooklyn, N Y 23 Painter		Germany		mı	1st Rv. A.	. H. Reed
		Emmy A. Grube	Brooklyn, N Y 22		Germany	Ernest E. Grube		st	Keene
Dec. 28 Marlboro	rlboro	Ernest R. Knowlton, Jr. Keene		20 Shoe worker	Keene	a		st Rv. W	1st Rv. W. L. Dee
		Lillian A. Harper	Marlboro 1	19[Marlboro		Hartford, Ct. 1 Keene	st	Marlboro
Dec. 31 Keene	ne	Charles R. Rice	Keene 2	20 Heeler	Keene	Alice A. Cloutier Chas. O. Rice	Chester, Vt.	st Rv E	lst Rv E H Newcomb
		Estella L. Fletcher	Swanzey 1	16	Keene	Maude E. Bates Leon M. Fletcher	Keene Wardsboro, Vt.	st	Keene
Dec. 31 Keene	ne	Robert Zinn	Keene 2	23 Weaver	Jermany 1	Bessie E. Olmstead	Marlboro Germany	_	
		Adelaide Piepalis	Swanzey 13	18	Athol, Mass.	Emily Jacob Vinson Piepalis	Germany Lithuania Lithuania	st Rv. P.	1st Rv. P. J. Scott 1st Keene

^{*}What marriage-whether 1st, 2d, etc.

Date of Mar- riage.	Place of Martiage.	Name and Surname of Groom and Bride.	Residence of each at time of Marriage.	Occupation of Groom and Bride.	Place of Birth of each.	Names of Parents.	Birthplace of Parents.	Name, Residence and Official Startion of person in by whom married.
1928 Jan.	Z Keene	Joseph H. Abare	Keene	22 Teamster	Iroy	Edmund Abare	Rutland, Vt.	1st Rv. P. J. Scott
		Edna T. Pelletier	Keene	22	Cohoes, N. Y.	Annie Mills Cyrelle Pelletier	Sciota, N. Y.	1st Keene
Jan.	7 Keene	Leon E. Derby	Keene	21 Pail turner	Fitzwilliam	Edwin H. Derby	Lunenberg, Ms.	1st Rv. W. S. Gooch
		Lillian E. Hiiva	Marlboro	18	Marlboro	Jacob Hiiva	Munson, Ms. Finland	lst Keene
Jan. 1	Jan. 14 Keene	Samuel F. Duquette	Keene	20 Stave sawyer	Buckm'nt'n N Y	Elizabeth Walkama Finland Joseph Duquette Plattsbu	Finland Plattsburg, N V	Ist Rv H A Blanch'd
		Irene M. Champagne	Keene	18	Bennington, Vt.	Sabo Champagne		1st Keene
Jan. 2	21 Keene	Cleon L. Emerson	W. Swanzey	19 Lumber	Swanzey	Amy 1. Kimball Harry S. Emerson		1st Rv C R Chappell
		Evelyn L. Hale	Keene	16	Buckland, Mass.	Alice Burum Benj. F. Hale	Kichmond Conway, Mass.	1st Keéne
Jan. 2	24 Keene	Daniel F. Power	Taunton, Ms.	43 Texas Co.	Taunton, Mass.	Sadie Stetson William Power	Greenfield, Ms. Ireland	1st Rv J A McCarthy
		Anna E. Doyle	Keene	39	St. Johns, N B	Maria Sharkey Daniel J. Doyle	Norton, Ms. St. John, N. B.	Ist Keene
Jan,	Jan, 26 Keene	Robert A. Hunt	Keene	20 Toy maker	Haverhill	George W. Hunt	St. John, IN. B. Charlest'n, Vt.	lst.Rv. C. W. Frye
		Hazel D. Woodward	Keene	18	Springfield, Ms.	Fred'k S. Woodw'd Boston, Mass.	Boston, Mass.	1st Keene
Jan. 2	26 Keene	Howard J. Britton	Keene	20 Box maker	New Haven, Ct	Harriet V. Sleeper Hardwick, Ms. Elmer S. Britton Keene	Hardwick, Ms. Keene	Ist Rv C R Chappell
		Catherine Tolman	Keene	18	Keene	Edie Cloud Morris W. Tolman Vin'l Haven Me	Brighton, Vt. Vin'l Haven Me	1st Keene
Feb.	Z Keene	James P. Black, Jr.	Keene	20 Inspector	Wrentham, Ms.	Mary A. Haggerty Keene James P. Black Nova	Nova Scotia	1st Rv. A. H. Reed
		Charlotte I. Martin	Keene	20	Keene	Clifford W. Martin Richmond	Cambridge, Ms. Richmond	1st Keene

^{*}What marriage-whether 1st, 2d, etc.

с

Date of Mar- riage.	Piace of Marriage.	Name and Surname	Residence of each at time of Marriage.	Occupation of Groom and Bride.	Place of Birth ofeach.	Names of Parents,	Birthplace of Farents.	Condition.*	Name, Residence and Official Starting tion of person right whom married.	ence Sta- rson nar-
Feb. 6	6 Keene	Chester M. Chambers		Worcester, Ms. 25 Webb pressman Dudley, Ms.	Dudley, Ms.	Myrtie Carpenter	Acworth	1st	1st Rv. W. S. Gooch	rooch
		Olive A. Treen	Worcester, Ms. 17		St. John, N. B.	nc		lst	**	Keene
Feb. 6	6 Keene	Martin F. Crosby	Keene	24 Salesman	Surry	Geo. E. Crosby Nova Scotia	Nova Scotia	İst	1st Rv J A McCarthy	rthy
		Seraphine La Blanc	Keene	25	Keene	Geo. N. La Blanc Westford, Ms.	Westford, Ms.	lst	**	Keene
Feb. 14	Feb. 14 Keene	Alfred J. Lawrence	Keene	20 Shoe maker	Burlington, Vt.	Alfred G. Lawrence	Burlington, Vt.	lst	1st Rv J A McCarthy	rthy
		Olive B. Beteau	Keene	17	Bartonsville, Vt	Louis Beteau	Canada	1st	24	Keene
Feb. 17	Feb. 17 Keene	John H. Woodbury, Jr Sullivan		21 Farmer	Sullivan	>	Canada Newport, Vt.	lst	1st Rv. W. S. Gooch	rooch
		Elvira E. Whitney	Keene	19	Nashua		Vermont	1st	124	Keene
Feb. 18	Feb. 18 Keene	Arthur D. Fuller	Springfield, Ms. 21 Student	21 Student	Waterbury, Ct.	Edwin C. Fuller	Vermont S. Norwalk, Ct Morris Conn	lst	lst Rv. W. S. G	Gooch
		Helen Doolittle	Torrington, Ct. 19	61	Torrington, Ct.	Maurice Doolittle Mt. Carnel, Ct.	Mt. Carmel, Ct	1st	×	Keene
Feb. 2	Feb. 20 Rochester	Alphonse Cormier	Keene	24 Shoe opr	Rochester	Louis Cormier	Saco, Me	1st	1st Rv. J. A. Roy	γ
		Lillian Desmarais	Rochester	25	Somersworth	Valmore Desmarais	Canada	1st	Roch	Rochester
Feb. 2]	21 Keene	Ernest C. Martin	Keene	58 Machinist	Holland, Vt.	Israel Martin	Thetford, Vt.	2d	Rv C R Chappell	ppell
		Hattie L. Scott	Keene	56	Hancock	Henry C. Stevens	Stoddard	2d	X	Keene
Feb. 2	Feb. 24 Keene	Sidney W. Greene	Keene	22 Woodworker	Montague, Ms.	Den L. Greene	Alstead	1st	1st Rv C R Chappell	ppell
		Ada M. Royce	Keene	19	Jaffrey	John B. Royce Ada E. Barber	Rindge Westmins'r, Ms	1st	μū	Keene

Date of Mar- riage.	Place of Marriage.	Name and Surname of Groom and Bride.	Residence of the each at time of Marriage.	Occupation prior Bride.	Place of Birth of each.	Names of Parents.	Birthplace of Parents	Name, Residence and Official State tion of person by whom marial by whom marial fied.
Feb. 27	Feb. 27 Keene	William N. Ward	Keene	18 Shoe worker	Keene	Fred W. Ward	Fitzwilliam Ellenburg, N Y	1st C B Jordan, J P
		Faustina L. Hunt	Keene 1	18	Burnham, Me.	Edward P. Hunt	Maine Augusta, Me.	1st Keene
Jan. 15	Jan. 15 Hillsborough	Charles V. Pratt	Keene 2	20 Carpenter	Marlboro, Ms.		s v	1st Rv F A M Coad
		Dorris Ellinwood	Hillsborough 21	pri	Hillsborough	て		Ist Hillsborough
Feb. 2	Brattleboro, Vt.	2 Brattleboro, Vt. Roland H. Burt	Keene 2	21 Truck driver	Swanzey	2	Westmoreland	1st Rv. M. S. Czatt
		Christine K. Goodell	Swanzey 1	18	Swanzey	Morris L. Goodell	Swanzey	1st Brattleboro, Vt.
Mar.	3 Keene	George E. Scarborough Keene		17 Pail maker	Keene	ngh	Swallzey Bristol, Vt.	Ist Rv. P. J. Scott
		Esther M. Robinson	Keene 2	20	Springfield, Vt.	Adolphus Robinson Canada	Canada Canada Williston Vt	1st Keene
Mar.	Mar. 3 Keene	Altieri Farinoli	Keene (2	28 Letter carrier Lynn Mass.		Casar Farinoli Mary M Valz		Ist Rv C R Chappell
		Wilhelmina I, MacLean Keene		81	Keene	n e	Scotland	1st Keene
Mar.	Mar. 3 Keene	Alfred S. Patnode	Keene 3	37 Laborer	Chesterfield	Jos. W. Patnode	Canada Isle La Mont Vt	1st Rv. C. W. Frye
		Madeline T. Scott	Keene 2	22	Chesterfield	Frank O. Scott	Chesterfield	1st Keene
Mar. 4 Keene	4 Keene	Carl E. Benson	Dedham, Ms. 2	24 Clerk	Dedham, Ms.	Andrew Benson	Sweden	Ist Rv. A. H. Reed
		Kather'e W. Hutchins'n Jamaica Pl Ms 18	Jamaica Pl Ms 1	8	Dedham, Ms.	Frank Hutchinson	Salem, Mass.	1st Keene
Mar.	Mar. 8 Keene	Harry E. Applin	Keene 4	47 Chair maker	Swanzey	_	Swanzey	1st Rv. W. S. Gooch
		Mary A. Holman	K eene 3	33	Nova Scotia		Nova Scotia Nova Scotia	1st Keene

928
, 1
30
November
ENDING
YEAR
FOR THE
Ë
ż
NE,
KEE
OF]
ITY
\cup
THE
Z
ISTEREI
REG
SES
HAG
ARR
Z

 ∞

Marriage, of			-				Name, Ke	Name, Residence
	Name and Surname of Groom and Bride.	Residence or each at time of Marriage.	Occupation Occupation Bride.	Place of Birth Ofeach	Names of Parents.	Birthplace of Parents,	and Official Station of person by whom maring ried.	al Sta- person mar
Mar. 9 Winchester Be	Bert D. Farr	Keene	17 Laborer	Lewiston, Me.		Auburn, Me	1st B C Merrill, J	, Ј Р
Rı	Ruth E. Woodward	Winchester	21	Troy	Alfred H. Woodard	Ms.	1st Win	Winchester
Mar. 12 Keene Li	Linwood O. Travis	Bellows F., Vt 34 Carpenter		Greenfield	is	Swanzey Deering	1st Rv C R Chappell	nappell
<u>G</u> 1	Gladys M. Stoodley	Keene	35	Saxtons R., Vt	ey	Vt.	1st	Keene
Mar. 14 Keene H.	Harold N. Slater	Keene	24 Painter	Kingston, N Y	William Slater	Kingston, N. V.	1st Rv. A. H.	Reed
H	Hazel R. Cross	Keene	16	W Chazy, N Y	Tross	- > > 3 > 2	1st	Keene
Mar. 21 Keene Ho	Herbert F. Robbins	Keene	33 Florist	Westmoreland	IS.	×	1st Rv. W. S.	S. Gooch
Lo	Louise W. Carey	Keene	21	Chesterfield		reland	1st	Keene
Mar. 21 Keene Ro	Robert W. Huse	Keene	19 Lumberman 1	Northfield, Ms.	Robert P. Huse	/t.	1st Rv. A. H.	Reed
ď	Doris M. Strong	Keene	16	Keene	3	Barre, Vt.	1st	Keene
Mar. 22 Keene Ca	Carl Calandro	Marlbehead, Ms 38Salesman		Italy		,	2d Rv C R Chappell	nappell
Le	Lena E. Falls	Springfield, Ms 29		Milford	ison	Scotia	2d	Keene
Mar. 22 Keene Ro	Roy W. Jordan	Keene	24 Mechanic	Winchester	Roscoe T. Jordan		1st Rv. C. W. Frye	Frye
M	Mary E. Hildreth	Keene	18	Keene	George E. Hildreth Keene		2d	Keene
Mar. 23 Ludlow, Vt. Ro	Robert H. Carter	Springfield, Vt. 21 Surveyor	21 Surveyor 1	Ludlow, Vt.	George E. Carter Hyde Park,	Vt.	1st Rv. E. G. French	French
[<u>E</u>]	Elizabeth S. Harder	Keene	19	Keene	Ernest W. Harder Gilsum Charlotte E. Fields Mt. Holly, Vt.	Vt.	1st Ludle	Ludlow, Vt.

Marriages Registered in the City of Keene, N. H., for the Year Ending November 30, 1928

Date of Mat riage.	Pluce of Marriage.	Name and Surname Residence of each at time of Groom and Bride. of Marriage.	Residence of as each at time by of Marriage. In Second	Occupation of Groom and Age Bride.	nd Place of Birth of each.	Names of Parents.	Birthplace of Parents.	Condition *	Name, Residence and Official Sta- tion of person by whom mar- ried.
Mar. 25 Keene	Keene	Isaac Budnitz	Newport 2	29 Merchant	Russia	Alex. Budnitz	Russia	lst Ra	1st Rab L Rabinowatz
		Mildred Aliber	Keene 2	24	Russia	Aaron Aliber		1st	Keene
Mar, 29 Keene	Keene	James W. Burnham	Keene	23 Laborer	Bath, Me.	Ida Conen Chas. F. Burnham	Russia Bath, Me.	lst F F	lst F H Whitc'mb J P
		Clara J. Richardson	Keene	19	Keene	Fred E. Richards'n Surry	, a Tar	1st	Keene
Mar. 27 Keene	Keene	Robert Lefevre	Keene 2	27 Chair maker	Denmark	C. Lefevre Denma	Denmark	lst Rv.	lst Rv. A. H. Reed
		Blanche M. Cross	Keene	20	W Chazy, N Y	Joseph Cross	W Chazy, N Y	1st	Keene
Apr. 7	7 Hinsdale	Freeman C. Whittemore Keene		44 Teamster	Winchester	emore	Winchester	2d Rv.	J. A. Haines
		Marion G. Bragg	Keene	24	Winchester	Frank Bragg	ster	2d	Hinsdale
Apr. 9	9 Keene	Joseph Forcier, Jr.	Keene	23 Pail maker	Keene	Clara Shepard Joseph Forcier	Canada	lst Rv	lst Rv. P. J. Scott
		Pearl I. Randall	Keene 1	[61	Chester, Vt.	Charles Randall	Vt	1st	Keene
Apr. 9	9 Keene	Clement J. Duhaime	Keene 2	23 Box maker	Jaffrey	Homer Duhaime	leid, vi	lst Rv.	lst Rv. P. J. Scott
		Armande Paquette	Keene 1	81	Canada	Joseph Paquette	Canada	1st	Keene
Apr. 9	9 Keene	Ernest J. Beauregard	Keene	21 Service stati	21 Service station Maynard, Ms.			lst Rv.	lst Rv. P. J. Scott
		Eldora A. Deslauriers Keene		23	Keene	Arthur Deslauriers		lst	Keene
Apr.	Keene	Joseph H. E. Hebert	Keene	21 Yarn Weigher Keene	er Keene		Ware, Mass. Canada	$\frac{1}{1}$ Rv	1st Rv J A McCarthy
		Irene A. Larmay	Keene	21	Tupper La'e NY	Wm. Larmay Mary A. Gilbo	Canada Plattsburg, N Y Keene	lst	Keene

Name, Residence in and Official Station of person in by whom maritied.	1st Rv E H Newcomb	1st Keene	1st Rv. W. S. Gooch	1st Keene	2d Rv. F. O. Harlow	2d Swanzey	1st Rv E H Newcomb	1st Keene	1st Rv. W. S. Gooch	2d Keene	1st Rv. A. H. Reed	1st Keene	1st Rv. P. J. Scott	1st Keene	1st F H Whitc'mb J P	1st Keene
Birthplace of Parents.	Winchester	St. Johns, N. B.	Winchester	Rochester, Vt.	Koxbury Winchester	Swanzey Sussex, N. B.	Deep River, Ct	Boston, Mass.	Mount Ve'n NY	New York	Canada Westmoreland	Alstead Providence, R 1	Boston Cor N Y	Fitchburg, Ms.	Waitfield, Vt.	Troy
Names of Parents.	Wm. E. Whittem'e Winchester	Drenza R. Lounder St. Johns, N. B.	Percy L. Bryant	Charles Smith Rochester, Vt.	Albert J. Plummer V	Chesly J. Cripps	Laura M. Howe Paul W. Jones	John W. Evans	Perry B. Warner	Orville M. Everett New York	Rollin S. Craig	John Sullivan	Lawrence E. Gilbo Boston Cor N V	Wm. Smith Fitchby	John E. Sloan	Artemas O. Peck Annie I., Clark
Place of Birth of each.	Swanzey	Harrisville	Winchester	Keene	Swanzey	Brookline, Ms.	Suffield, Ct.	Haverhill, Ms.	Malone, N. 1.	Malone, N. Y.	E. Alstead	Providence, R I	Keene	Athol, Mass.	Franklin	Fitzwilliam
Occupation P. OfGroom and Bride.	24 Chair maker		20 Foreman		26 Pail turner		21 Clerk	0	Auto dealer		21 Shoe maker		30 Watch maker Keene	4	23 Percher	3
Residence of each at time of Marriage.		Keene 23	Keene 20	Keene 17	Keene 20	Keene 29	Suffield, Ct. 2	Westfield, Ms. 20	Malone, N. Y. 31 Auto dealer	Malone, N. Y. 24	Keene 2	Keene 19	Keene 3	Keene 24	Keene 2.	Swanzey 23
Name and Surname of Groom and Bride.	Clarence E. Whittem'e Keene	Alice L. Lounder	Harold L. Bryant	Ethel M. Smith	Albert L. Plummer	Mabel L. Stoddard	Sidney K. Jones	Ann L. Evans	Lavergne A. Warner	Esther Medora Everett Malone,	George A. Craig	Margaret M. Sullivan Keene	Earl Martin Gilbo	Ruth M. Smith	John A. Sloan	Evelyn R. Peck
Place of Marriage.	Apr. 17 Keene		Apr. 18 Keene		Apr. 18 W. Swanzey		Apr. 19 Keene		Apr. 24 Keene		Apr. 29 Keene		1 Keene		3 Keene	
Date of Mar- riage.	Apr.		Apr. 1		Apr. 1		Apr. 1		Apr.		Apr.		May		May	

^{*}What marriage-whether 1st, 2d, etc.

MARRIAGES REGISTERED IN THE CITY OF KEENE, N. H., FOR THE YEAR ENDING NOVEMBER 30, 1928

NUINI	KINGES IVEN	MARKINGES INEGISTENED IN THE CITY OF INCENTE, THE	10 1110		TTT				
Date of Mar- riage.	Place of Marriage.	Name and Surname of Groom and Bride.	Residence of each at time of Marriage.	Occupation of Groom and Bride.	Place of Birth of each.	Names of Parents.	Birthplace of Parents.	Nam and tion tion by verified.	Name, Residence and Official Sta- tion of person by whom mar- ried.
May 4	May 4 Newport	Andrew O. Ball	Sullivan	17 Laborer	Sullivan	Francis O. Ball	Marlboro 1	1st Rv	1st Rv H W Watkins
		Grace E. Paulson	Keene 2	20	Boston, Mass.	lson		1st	Newport
May 5	5 Charlestown	Robert A. Semple	Keene 3	32 Engraver	Pittsfield, Ms.		cook, Ct	1st Rv.	1st Rv. L. G. Chase
		Lillian E. Nims	Keene 3	30	Keene	SI		1st	Claremont
May 7	7 W. Swanzey	Frank H. Amlaw	Keene 2	26 Chair maker	Keene		re, N V	1st Rv	1st Rv D M Cleveland
		Eunice M. Rivers	Keene 2	20	Swanzey			2d	W. Swanzey
May 8	8 Keene	Roland A. Farr	K eene	20 Chopper	Bowdoin, Me.	Agnes Straight Charles A. Farr	Reeseville, N 1 Brunswick, Me. 1	lst F H	lst F H Whitc'mb J P
		Vivian Willette	Keene 1	14	Sullivan			1st	Keene
May 9	9 Keene	Frank W. Leslie	Keene 4	41 Teamster	Syracuse, N Y	Clarence B. Leslie	17.4	2d Rv	2d Rv C R Chappell
		Myrtle Fowler	Keene	27	Gilsum	Fitz W. Corey		2d	Keene
May 9	9 Keene	Fenton W. Fuller	Keene 3	31 Chef	New Boston	Fred A. Fuller	oston	2d F H	F H Whitc'mb J P
		Annabelle Simms	Keene	32	Harrisville		Vt.	2d	Keene
May 11	Winchendon Ms	May 11 Winchendon Ms Eugene S. Smith	Keene	45 Piano tuner	Keene			lst Rv.	lst Rv. W. H. Nobbs
		Marguerite R. Randall Keene		21	Medford, Ms.	Clarence E. Randall Maine	Mass	1st W	Winchend'n, Ms
May 12	May 12 Keene	Elwin G. Bailey	Keene	26 Box maker	Lyndeborough	Clarence A. Bailey E. Milton	and de	1st Rv.	1st Rv. A. H. Reed
		Irene T. Higgins	Keene	19	Keene	ins Daley	n Sno Io	1st	Keene
				The state of the s			Market and the second s		

^{*}What marriage-whether 1st, 2d, etc.

								-	
Date of Mar- rlage.	Place of Marriage.	Name and Surname of Groom and Bride.	Residence of each at time of Marriage.	Occupation of Groom and Bride.	Place of Birth of each.	Names of Parents.	Birthplace of Parents.	Condition.*	Name, Residence and Official Sta- tion of person by whom mar- ried.
May 19 Keene	Keene	Elwin A. Treat	Breesport, N Y 20 Grocer		Erie, N. Y.	James H. Treat	Breesport, N. V.	lst Rv	1st Rv E H Newcomb
		Dorothy Holbrook	Keene 2	26 F	Keene E	Edw'd F. Holbrook		1st	Keene
May 27 Keene	Keene	Raymond A. Waters	Keene 2	21 Toy maker	Wallingf'd, Vt	Fred C. Waters		2d Rv.	2d Rv. O. B. Hawes
		Viola G. Bartley	Keene 2	20 F	Reading, Vt.	Jas. H. Bartley	Dresden, N. Y.	lst	Keene
May 30 Keene	Keene	Richard J. Castor	Keene 2	27 Box maker (Gilsum	ler	Highgate, Vt.		Rv J A McCarthy
		Lena M. Willette	K eene 1	17 I	Keene L			_	Keene
May 28 Keene	Keene	William H. Young	Keene 4	41 Shoe manuf'r Boston, Mass.		Emma Lamere Henry C. Young	Ms.	2d Rv.	2d Rv. A. H. Reed
		Vera E. Pratt	Keene 2	23 Nurse	N Hanover, Ms	Sarah Harding William Pratt		lst	Keene
June 11 Keene	Keene	Oscar L. Dion	Keene 2	20 Chair maker	Keene F	Helen Fratt (sic) Ferdinand J. Dion	Warwick, Que.	1st Rv	1st Rv H A Blanch'd
		Dora Hamelin	Keene 2	21 Shoe maker I	Lyon Mt., N Y		Ellenburgh N Y	lst	Keene
June 11 Keene	Keene	Alfred F. Thibault	Keene 2	20 Shoe cutter I	Derry J	Joseph Thibault	Canada Canada	1st Rv	1st Rv J A McCarthy
		Mary A. B. Quintin	Keene 2	24 Shoe worker	Athol Mass. I	Leonidas Quintin		lst	Keene
June 16 Keene	Keene	William F. Fales	Long Isl'd, N Y 21 Mfg.		Chemist Brooklyn, N Y	William H. Fales	n, N. V.	lst F F	1st F H Whitc'mb J P
		Barbara D. Crouch	Gardner, Ms. 2	20 At home G	Gardner, Ms. E	nch		lst	Keene
June 18 Keene	Keene	Alphonse J. Giard	Keene 2	21 Chair maker	Gardner, Ms. F	Frank Giard Mary D Richard	Canada Sanada	lst Rv.	P. J. Scott
		Mary E. Morin	Keene 2	21 Shoe shop C	Canada	Narcesse Morin		lst	Keene

^{*}What marriage-whether 1st, 2d, etc.

INTERIO	THE OTHER	MANNIAGES INEGISTENCED IN THIS CITY OF INCENTS, IN. 11:, I ON THIS	1 10 1110	יון יון יחוחחי	1., I OIL 111L		LINE ENDING INVENIDEN 30, 1720	CE.IX	70, 100
Date of Mar- riage.	Place of Marriage.	Name and Surname cach at time of Groom and Bride. of Marriage.		Occupation of Groom and Bride.	Place of Birth of each.	Names of Parents,	Birthplace of Parents.	Nam Nam Condition.*	Name,Residence and Official Sta- tion of person by whom mar- ried.
June 14 Keene	Keene	Demetrios C. Blastos	Keene	32 Candy mer	Greece	Constant's Blastos Greece		st Rv S	st Rv S J Angeledes
		Anna S. Bardis	Keene	12	Keene	ardis		lst[Nashua
June 16 Keene	Кепе	Edwin B. Ruggles	Quincy, Ms.	27 Supt Y M C A Palmer, Ms.		Anna Souris Chas. S. Ruggles Fitchburg, Ms.		lst Rv.	1st Rv. O. B. Hawes
		Helena Wheeler	Keene	27	Keene	non	IMS.	2d	Keene
June 16 Keene	Keene	Elmer L. MacKenzie	Keene	22 Baker	Boston, Ms.	Leslie A. Gay Surry John A. MacKenzie Prince Edw. Is	S	Ist Rv I	lst Rv E H Newcomb
		Dorothy H. Hoisington Keene		21	Putney, Vt.	H. S. Hoisington Hartford, Vt.		1st	Keene
June 16 Keene	Keene	Frank Judd, Jr.	Keene	24 Heel factory	Haverhill, Ms.	Frank Judd		lst Rv.	A. H. Reed
		Elizabeth M. Sabolevski Keene	Keene	81	Russia	Fannie E. Bowley Sivewmark tills Waslow Sabolevski Russia		1st	Keene
June 18 Keene	Keene	Albert F. Carkin	Keene	63 Chair finisher Wilton		kin		2d Rv H	2d Rv H ABlanchard
		Minnie David	Keene	8#	Rutland, Vt.	lel		2d [Keene
June 19 Keene	Keene	Ashley S. Mason	Keene	28 Salesman	Gilsum	William C. Mason	y	1st Rv E	1st Rv E H Newcomb
		Louise I. Wilder	Keene	25	Keene	5	gf'd Vt	1st	Keene
June 20 Keene	Keene	Frank C. Moore	Keene	21 Highway	Keene		Westminst'r, Vt	1st Rv E	1st Rv E H Newcomb
		Eldora M. Davis	Keene	19	Keene	Fred W. Davis	Roxbury	1st	Keene
June 23 Keene	Keene	Joseph Kasinas, Jr.	Keene	21 Shoe maker	New York, N Y		Lithuania	lst Rv.	1st Rv. P. J. Scott
		Helen M. M. Bolt	Swanzey	24	Worcester, Ms.	Veronica Vadiau Charles J. Bolt Helen Cheney		1st	Keene
						The state of the s			

^{*}What marriage-whether 1st, 2d, etc.

Date of Mar- riage,	Place of Marriage.	Name and Surname of Groom and Bride.	Residence of each at time of Marriage.	Occupation of Grom and Bride.	Place of Birth Oleach.	Names of Parents,	Birthplace of Farents.	Name, Residence and Official States of tion of person of the py whom maried.
June 23 Keene	Keene	Donat Gaillardetz	Keene 2	26 Shoe maker	Canada	Severin Gaillardetz Canada		1st Rv J A McCarthy
		Irene Hebert	Keene 2	21	Canada	Anthine Hebert		1st Keene
June 23 Keene	Keene	Richard Patnode	Keene 2	25 Highway	Swanzey	te	ster, Vt.	1st Rv E H Newcomb
		Florence I. Putnam	Keene 1	19 Highway	Winchester	e e	<u> </u>	St
June 25 Keene	Keene	Sewall V. King	Keene 5	51 Carpenter	New Salem Ms	Rawson King	New Salem Ms 2	2d Rv. W. S. Gooch
		Eva J. Smith	Keene 4	40	Orange, Mass.		n K	2d Keene
June 25 Keene	Keene	Leo Valley	Keene 2	23 Weaver	Athol, Mass.	Joseph Valley	× ×	lst Rv. P. J. Scott
		Blanche M. Dora	Keene	22	Burke, N. Y.			lst Keene
June 26 Keene	Keene	Walter M. Tacy	Keene 3	35 Salesman	Barnett, Vt.		Troy, N. Y. 2	2d Rv. W. S. Gooch
		Annis E. Ballou	Keene 3	33	Swanzey	no		1st Keene
June 30 Keene	Keene	Fred A. Sporbert	Keene 3	35 Textile	Meriden, Ct.	Richard Sporbert	Swanzey N'hampton, Ms. 1	1st Rv E H Newcomb
		Florence N. Fuller	Keene 2	20	Weston, Vt.			lst Keene
June 30 Keene	Keene	Carl E. Wilbur	Keene 2	28 Shoe maker	Surry	Winfield E. Wilbur	 	1st Rv. O. B. Hawes
		Gertrude M. Pyke	Athol, Mass. 2	21	Athol, Ms.		ld, Ms.	1st Keene
June 30 Keene	Keene	Harold N. Everett	Keene	27 Laborer	Stoddard		Dedham, Ms.	1st Rv H ABlanchard
		Eva M. Caron	Sullivan 2	24	Lawrence, Ms.	Albert Caron Keene Octavie Desruisse'x Canada	COLIA	1st Keene

*What marriage-whether 1st, 2d, etc.

MARRIAGES REGISTERED IN THE CITY OF KEENE, N. H., FOR THE YEAR ENDING NOVEMBER 30, 1928	
ENDING	
YEAR	
, FOR THE	
N. H.	
KEENE	
CITY OF	
IN THE	
REGISTERED	
MARRIAGES	TATION OF THE PERSON OF THE PE

MAR	RIAGES REC	Marriages Registered in the City of Keene, N.	CITY OF K		Н., FOR ТНЕ		NG NOVEME	YEAR ENDING NOVEMBER 30, 1928
Date of Mar- riage.	Place of Marriage.	Name and Surname of Groom and Bride.	Residence of each at time of Marriage.	Occupation of Groom and Bride.	Place of Birth ofeach.	Names of Parents.	Birthplace of Parents	Name, Residence and Official Station of person in by whom married.
June 30 Keene	Keene	Rosco N. Brannan	Detroit, Mich.	27 Insurance	Lowell, Mass.	Fred'k B. Brannon New Bruncwick		1st Rv. O. B. Hawes
		Rachael Stickney	Keene	23	Keene	Clarence Stickney		lst Keene
July 1 Keene	Keene	Hanford A. Marshall	Keene	19 Shoe maker	Westfield, Me.			1st Rv. C.R. Chappell
		Anna Columbus	Keene	20	Boston, Ms.	9.0		lst Keene
June 28	W Hartford, Ct	June 28 W Hartford, Ct Kenneth R. Steady	Keene	30 Physician	Berlin	Edward A. Steady	rook, P Q	1st Rv. J. F. Halliday
		Hazel E. Palmer	Keene	26	New London Ct	Chauncy W. Palmer		lst W. Hartford, Ct.
June 30 Keene	Keene	Clarence E. Dickinson Southington, Ct 46 Machinist	Southington, Ct		Meriden, Ct.	Edwin E. Dickins'n Hartford,	Z.	1st Rv. J. N. Seaver
		Dorothy M. Kline	Keene	30	S. Medford, Ms	John B. Kline		st Tilton
July 9	9 Keene	Albert H. Stone	Marlboro	23 Laborer	Marlboro		N Z	1st Rv J A McCarthy
		Mary J. A. Lambert	Keene	27	Keene	Henry Lambert		1st Keene
July 9	9 Keene	Omer V. Bonnette	Marlboro	24 Laborer	Canada	Eli Bonnette		1st Rv J A McCarthy
		Aurora Gosselin	Keene	22	Canada	Alfred Gosselin		1st Keene
July 14 Keene	Keene	Edward C. Hale	Keene	20 Section hand	Shelburne Fs Ms		ne F Ms	1st Rv. A. H. Reed
		Helen R. Stone	Keene	21	Ashburnh'm Ms	Robert A. Stone		1st Keene
July 21 Keene	Keene	Arthur E. Ellis	Keene	52 Highway	Keene	Aaron S. Ellis Swanz	ey	4h F H Whitc'mb J P
		Dorothy E. Chase	Chester, Vt.	22	Chester, Vt.	Marvin D. Chase Emma S. Wilkins	Ann, N V w, Vt.	1st Keene

Street Edward N. Pasno Keene 49 Mason Fitzwilliam Israel Pasno Cara Davis Cara	Date of Mar riage.	Place of	Name and Surname of Groom and Bride.	Residence of each at time of Marriage.	Occupation Of Oron and Bride.	Place of Birth Of each	Names of Parents.	Birthpiace of Parents,	Name, and Of tion condition by wh	Name, Residence and Official Sta- tion of person by whom mar- ried.
Emma Belle Brooks Keene 49 Brasher F N Margirla Margirla Canada Canada Margirla Vandren Canada Margirla Vandren P. E. 1s. Moseph D. Boufford E. Coleman Malden, Ms. 28 Salesman Boston, Ms. Goore E. Coleman Malden, Ms. 28 Salesman Boston, Ms. Goore E. Boufford Canada Leona G. Spring Keene 21 Margirla M. Spring Canada Canada Canada Canada Canada Canada Canada Canada Canada Canada Canada Canada Canada Canada Canada Canada Canada Canada Canada Care Martiand Vt. Canada Can	July 21	Keene	Edward N. Pasno				srael Pasno		2d Rv. C.	W. Frye
Irving B. MacKimon Wellesley, Ms. 28 Salesman Boston, Ms. Donald MacKen P. E. 1s. Mildred E. Coleman Malden, Ms. 25 Salesman Salesman Boston, Ms. 25 Calais, Mc. 20 Calais, Mc. 20 Calais, Mc. 20 Calais, Mc. 20 Calais, Mc. 20 Canada Cana			Emma Belle Brooks			×	Alex, Besaw		2d 	Keene
Mildred E. Coleman Malden, Ms. 25 Calais, Me. Jones S. Coleman Galais, Me. Jones D. Boufford E. Coleman Reene 23 Weaver Collinsv'e, Ms. Geo. L. Boufford Canada Can	Aug. 4	Keene	Irving B. MacKinnon	Wellesley, Ms.			Jonald MacKinnon		Ist Rv. A.	H. Reed
Joseph D. Boufford Keene 23 Weaver Collinsv'e, Ms. Goo. L. Boufford Canada Leona G. Spring Keene 40 Weaver Hartland, Vt. Carry Whitney Keene Rosamond P. Fairbanks Keene Cladys M. Henderson Keene Mary Erde A. Chace Cladys M. Mary Bombolo Hungary Hangary Cladys M. Henderson Keene Cladys M. Henderson Keene Mary Bombolo Hungary Cladys M. Henderson Keene Mary Bombolo Hungary Cladys M. Henderson Keene Mary Bombolo Cladys M. Henderson Keene Mary Bombolo Cladys M. Henderson Keene Mary Bombolo Cladys M. Henderson Keene M. Keene M. Keene M. Keene M. Keene Mary Bombolo Cladys M. Henderson Keene M.			Mildred E. Coleman				fones S. Coleman	Calais, Me.	Ist	Keene
Leona G. Spring Leona G. Spring Leona G. Spring Leona G. Spring Leona G. Spring Allan D. Whitney Keene Allan D. Whitney Keene Crace E. Green Rosamond P. Fairbanks Reene Rosamond P. Fairbanks Reene Angelo Chiovetti Keene Cladys M. Henderson Clady M. Mary Dednarten Cladys M. Henderson Cladys M. Henderson Keene Cladys M. Henderson Keene Cladys M. Henderson Keene Cladys M. Henderson Clad	Aug. 4	Keene	Joseph D. Boufford				Geo. L. Boufford	Canada Canada	Ist Rv HA	Blanchard
Allam D. Whitney Keene 40 Weaver Hartland, VL. Lucues Whitney Hartland, VL. Certurde Balch Hartland, VL. Certurde Balch Hartland, VL. Salisman Keene 27 Teacher Keene 125 Mechanic Glaven Chiovetti Keene 27 Teacher 125 Mechanic Glaven Chiovetti Keene 27 Mechanic Gladys M. Henderson Keene 125 Mechanic Reme Arthur Fairbanks Glassmand P. Fairbanks Keene 125 Mechanic New York, N. Y. Peter Chiovetti Italy Gladys M. Henderson Keene 19 Keene 19 Keene 19 Keene Chiovetti Gladys M. Henderson Schnectady N. Y. Schnecty N. Y. Winford Close Chiverth, N. Y. Ist R. H. Whitch Gladys M. John Miller Keene 14 Coppersmith Providence, R. Joseph Miller Cambridge, Ms. Hong Gladys M. Hungary 18t Hungary 18t Hungary 18t Mary Erdle Hungary 18t Hungary 18t Mary Erdle Hungary 18t Hungary 18t Mary Erdle Msymery Erdle Hungary 18t Hungary 18t Mary Erdle Hungary 18t Mary Erdle Hungary 18t Hungary 18t Mary Erdle Msymery Erdle Hungary 18t Hungary 18t Mary Erdle Hungary 18t Mary Erdle Hungary 18t Mary Erdle Msymery Erdle Hungary 18t Hungary 18t Mary Erdle Msymery Erdle Hungary 18t Hungary 18t Mary Erdle Msymery Erdle Hungary 18t Hungary 18t Msymery Erdle Msymery Erdle Hungary 18t Hungary 18t Msymery Erdle Msymery Erdle Msymery Erdle Hungary 18t Hungary 18t Msymery Erdle Msymery E			Leona G. Spring				Silas M. Spring		[st	Keene
Grace E. Green Keene 25 Gilsum Gelt und Deltarden Sullivan Clarent Deltarden Sullivan Clarent Deltarden Class Clas		Lebanon	Allan D. Whitney				Lucius Whitney	Hartland, Vt.		
Noyes C. Stickney Keene 27 Teacher Keene Clave Stickney Warren. Me. Stickney Warren. Me. Steene Clave Stickney Warren. Me. Steene Clave Stickney Warren. Me. Steene Arthur Fairbanks Keene Lilia F. Gates Lilia F. Gates Gilsum Steene 19			Grace E. Green				Henry W. Howard	; ^	2d	Tilton
Rosamond P. Fairbanks Keene 23 Reene Arthorized	Aug. 8	Keene	Noyes C. Stickney				lora D. Cady Clarence Stickney		Ist Rv. C. R	. Chappell
Angelo Chiovetti Keene 25 Mechanic New York, NY Peter Chiovetti Italy Gladys M. Henderson Keene 19 Kee			Rosamond P. Fairbanks				Arthur Fairbanks	Keene	Ist	Keene
Gladys M. Henderson Keene 19 Keene Affred Henderson Philadelphia Pa 1st Emma Macdonald Schnectady N V 20 Violinist Schenect'y N V Erie A. Chace Schnectady N V 19 Schenect'y N V Winford Close Ushers, N V 1st F H Whitc'r Schnect's N V Winford Close Ushers, N V 1st F H Whitc'r Schnect's N V Winford Close Ushers, N V 1st F H Whitc'r Schnect's N V Winford Close Ushers, N V 1st F H Whitc'r Schnect's N V Winford Close Ushers, N V 1st F H Whitc'r Cambridge, Mary Erdle Hungary 1st F H Whitc'r Cambridge, Ms. George Erdle Hungary 1st	Aug. 18	Keene	Angelo Chiovetti			N	Peter Chiovetti	Italy	Ist Rv J A	McCarthy
Durwood C. Chace Schnectady N V 20 Violinist Schenect'y N V Enthua Mactorial Schenect's N V Enthua Mary Endle Schnectady N V 10 Schenect'y N V Winford Close Ushers, N. Y. Marcia E. Hoag Clifton Pk. N V Mary Endle Keene 39 Cambridge, Ms Genia China Hungary China China Hungary			Gladys M. Henderson				Alfred Henderson	Philadelphia Pa	Ist	Keene
Marjorie L. Close Schnectady N Y 19 Schenect's N Y Winford Close Raymert n, Y Y Y Y Y Warrier Clifton Pk, N Y Y Y Y Y Y Y Y Y Y Y Y Y Y Y Y Y Y	Aug. 22	Keene	Durwood C. Chace	Schnectady N Y			7	Spencert'n, N V	lst F H Wh	itc'mb J P
John Miller Keene 14 Coppersmith Providence, R I Statut E. House Mary Bombolo Cantion in the companion of t			Marjorie L. Close	Schnectady N Y			ě	Ushers, N. Y.	lst	Keene
Keene 39 Cambridge, Ms George Erdle Hungary Ist	Aug. 27	Keene	John Miller			Providence, R 1	foseph Miller	California	Ist F H Wh	itc'mb J P
			Mary Erdle			Ms			Ist	Keene

^{*}What marriage-whether 1st, 2d, etc.

∞
N
6
_
0
30
K
Ξ
B
I
1
VEMB
\geq
0
7
-
(5
\subseteq
4
$\overline{}$
NDIN
(1)
Ш
X
AR
Щ
C
-
田
I
THE
\approx
0
FOR
:
\mathbb{T}
_
÷
ż
ż
ż
÷
ENE, N.
EENE, N.
EENE, N.
EENE, N.
EENE, N.
EENE, N.
EENE, N.
EENE, N.
ITY OF KEENE, N.
EENE, N.
ITY OF KEENE, N.
ITY OF KEENE, N.
ITY OF KEENE, N.
ITY OF KEENE, N.
ITY OF KEENE, N.
ITY OF KEENE, N.
ITY OF KEENE, N.
D IN THE CITY OF KEENE, N.
D IN THE CITY OF KEENE, N.
ITY OF KEENE, N.
D IN THE CITY OF KEENE, N.
TERED IN THE CITY OF KEENE, N.
TERED IN THE CITY OF KEENE, N.
TERED IN THE CITY OF KEENE, N.
TERED IN THE CITY OF KEENE, N.
EGISTERED IN THE CITY OF KEENE, N.
D IN THE CITY OF KEENE, N.
EGISTERED IN THE CITY OF KEENE, N.
S REGISTERED IN THE CITY OF KEENE, N.
EGISTERED IN THE CITY OF KEENE, N.
S REGISTERED IN THE CITY OF KEENE, N.
S REGISTERED IN THE CITY OF KEENE, N.
S REGISTERED IN THE CITY OF KEENE, N.
S REGISTERED IN THE CITY OF KEENE, N.
ARRIAGES REGISTERED IN THE CITY OF KEENE, N.
S REGISTERED IN THE CITY OF KEENE, N.

Uate of Mar- riage.	Place of Marriage.	Name and Surname of Groom and Bride.	Residence of 116. of Marriage. in A	Occupation of Groom and Bride.	Place of Birth of each.	Names of Parents.	Birthplace of Parents.	Condition *	Name, Residence and Official Sta- tion of person by whom mar
Aug. 27 Keene	Keene	Norman F. Castor	Keene	21 Truck driver	Keene J	oseph Castor	Highgate, Vt.	1st Rv	1st Rv. C. W. Frye
		Isabel M. Nims	Neene 1	81	Sullivan A	Allan M. Nims	Sullivan	lst	Keene
Aug. 27	Aug. 27 Orange, Ms.	Warren Delano	Keene	45 Clerk	Charlest'n, Ms. W	Willard F. Delano	Sullivan	2d Rv	2d Rv. A. A. Blair
		Bernice I. Bryant	Keene	37	Orange, Ms.	Lyman W. Bryant		lst	Orange, Mass.
Aug. 30 Keene	Keene	Anthony Churon	Keene	40 Coppersmith	Patterson, N. J. M.	Mary A. Beshaw Michael Churon	Patterson, N. J.	1st F	1st F H Whitc'mb J P
		Stephanie Dimetrio	Keene	38	Chicago, III. A	Adelbert Dimetrio	Hungary	1st	Keene
Aug. 30 Keene	Keene	Elphege Parenteau	Keene	25 Laster	Canada A	Gooda Garner Adeford Parenteau	Hungary Canada	1st Rv	1st Rv HA Blanchard
		Antoinette Gaillardetz Keene		21	Harrisville J	ean B. Gaillardetz	Canada	lst	Keene
June 30	St. Albans, Vt.	June 30 St. Albans, Vt. Norman W. Sanborn	Keene	25 Insurance	Hebron N	Alma Vincent Norman W. Sanborn	Canada E. Hebron	1st Rv	1st Rv A G Chandler
		Gwendolyn Davis	St. Albans, Vt. 23	3	Bakersfield, Vt. R	Viola Ford Rolland B. Davis	Fairfield, Vt.	1st	Belvidere
Sept. 1 Keene	Keene	Ralph M. Stowell	Athol, Mass.	26 Painter	Springfield, Vt.	Janice Chandler Wm. C. Stowell	Selvidere Cornish	lst Rv	1st Rv E H Newcomb
		Christine M. Sibley	Athol, Mass.	27	Fitzwilliam F	Ada L. Kobinson Harry A. Sibley	Weathershid Vt Turners F Ms	1st	Keene
Sept. 2	Kennebunk, Me.	Sept. 2 Kennebunk, Me. Dwight P. Anrold	Keene	21 Machinist	Essex, Ct. E	Endell M. Arnold	Ss. Conn.	1st Rv	1st Rv. T. B. Hughes
		Blanche E. Bickford	Peterboro 1	18	Rochester A	Mary A. Parker Arthur Bickford	Essex, Ct. Strafford	1st	Kennebunk, Me.
Sept. 2	Kennebunk, Me.	2 Kennebunk, Me. Ernest A. Bennett	Keene	22 Baker	Manchester A	Arthur Bennett	Manchester	1st Rv	1st Rv. T. B. Hughes
		Vera V. Smith	Peterboro	19	Manchester V	Wm. J. Smith Vera Patterson	Concord New Hamps're	1st	Kennebunk, Me.
*111	*M7hot mounique minether 1st	11							

Place of Marriage.	Name and Surname of Groom and Bride.	Residence of each at time of Marriage.	Occupation Occupation of Groom and Reference Bride.	Place of Birth of each.	Names of Parents.	Birthplace of Parents.	Name, Residence and Official Star- ition of person in the by whom mar of ried.
	Ephraim B. Gauthier	Waterbury, Ct.	Waterbury, Ct. 25 Watch maker Canada		Celestine Gauthier C		Rv. P. J. S.
	Blanche M. Gregoire	Keene	20	Keene		Harrisville 1	1st Keene
	Omer Robitaille	Lowell, Ms.	22 Laborer	Lowell	taille	Canada Canada	Rv HA Blan
	Irene Morin	Keene	22	Canada	r r		lst Keene
Sept. 3 Manchester	Oscar R. Trombley	Marlboro	24 Handle mkr	Marlboro		Ms.	Rv C P
	lva Thayer	Keene	33	Marlboro		Sullivan Marlow	2d Manchester
5 Alton Bay	James A. Towns	Keene	21 Musician	Keene	e	rd	Rv C R Hai
	Gladys E. Archibald	Haverhill	25	Haverhill, Ms.			1st Alton
	William J. Goff	Flat River, Mo 29 Auditor	29 Auditor	Desota, Mo.		St. Louis, Mo. St. Louis, Mo.	F H Whitc'n
	Ruth Cotter	Boston, Mass.	33	San Francisco	Ernst Buchse	Germany	Zd Keene
	Archie Medonti	Keene	43 Cook	ltaly	Peter Medonti Teresa	Italy Italy	Rv. P. J. Sc
	Rose A. Richards	Keene	37	Marlboro	Asa Bonnette	la	2d Keene
	Edward J. Bouchie, Jr. Keene	Кеепе	21 Shoe maker	Keene	Edward J. Bouchie Nancy Yettaw	Winchester Bradley P. N Y	RvH ABland
	Marguerite D. Martin Keene	Keene	19	Keene	Wm. S. Martin Olive Champagne	Burlington, Vt. Ellenburg, N Y	lst Keene
	Frances J. Driscoll	Keene	25 Clerk	Keene	Cornelius Driscoll Hannah Lombard	1reland 1reland	Kvij A McC
	Lucy V. B. Larmay	Keene	25	Derrick, N. Y.	Wm. H. Larmay	Brandon, Vt.	1st Keene

^{*}What marriage-whether 1st, 2d, etc.

Marriages Registered in the City of Keene, N. H., for the Year Ending November 30, 1928

MARK	TAGES IVE	MARKINGES KEGISTERED IN THE CITY OF INCENSION THE TERM ENDING TOTAL STATE		CEINE, IN. II	", TON THE	I LIM LINDII	TACATIVITY	JEN 201 1250
Date of Mar- riage.	Place of Marriage.	Name and Surname of Groom and Bride.	Residence of each at time of Marriage.	Occupation Prof Groom and Bride.	Place of Birth of each.	Names of Parents,	Birthplace of Parents,	Name, Residence and Official Sta- tion of person tion by whom mar
Sept. 15 Keene	Keene	Cleon E. Boyea	Keene 2	21 Welder	Keene	Joseph Boyea Denancora N	A I	1st Rv. P. J. Scott
		Margaret A. Nash	W. Swanzey 1	19	Swanzey	Cleveland R. Nash Gilsum	Gilsum	1st Keene
Sept. 15 Keene	Keene	Alfred M. Whittem're Chicago, Ill.		32 Civil Engr	Needham, Ms.	Larrie Whitemore W Roxbury, Ms	bury, Ms	1st Rv. A. H. Reed
		Julia C. Applin	Keene 3	32	Keene	Oscar P. Applin	7	1st Keene
Sept. 12 Keene	Keene	Henry Larro	Marlboro 2	23 Truckman	Marlboro		The same of the same of	1st Rv' J A McCarthy
		Leona M. Trombley	Keene 2	20	Keene	David Trombley	Adamsville, Ca	1st Keene
Sept. 15	Sept. 15 Claremont	Karl B. Greene	Keene 2	27 Binder	Keene	F.	St. Albans, Vt.	1st Rv. L. G. Chase
		Helen A. Thompson	Keene 2	25	Hartland, Me.	Thos. W. Thompson	~ m	1st Claremont
Sept. 15	Sept. 15 Claremont	Guy C. Robinson	Marlboro 3	36 Laborer	Marlboro	nos	Mount Vernon	2d Rv. L. G. Chase
		Marian C. Greene	Keene 2	59	Keene	a	ns, Vt.	1st Claremont
Sept. 15	Sept. 15 Rochester	Morton G. Searles	Keene 2	23 Pressman	Milford		Milford	1st Rv. Do'd Fraser
		Gladys A. Stone	Keene 2	20	Dublin	Henry Stone	in, N Y	1st Rochester
Sept. 15 Keene	Keene	Ralph W. Leland	Keene 2	24 Truck driver New Boston	New Boston		Syracuse, N Y	lst Rv. A. H. Reed
		Justine 1. Rosbury	Ashburnh'm Ms 21		S A'burnh'm Ms		Ms	1st Keene
Sept. 17 Keene	Keene	Edward C. Dimock	Boston, Ms. 2	22 Engineer	Boston, Ms.)imock	MES.	lst Rv E H Newcomb
		Gertrude A. Caffray	Boston, Ms. 2	25	Dedham, Ms.	Geo. R. Caffray Yonkers, Anna M. Weschrob Germany	N. V.	1st Keene

Brattleboro, Vt. 19 Clerk Townsend, Vt. Harvey P. Capen Andover. Brattleboro, Vt. 19 Clerk Feene 65 Barber Highgate, Vt. Daniel Oliver Shedon. Seene 65 Barber Highgate, Vt. Sophia Curtis Shedon. Sophia Curtis Richmond Delilah E. Harris Richmond Delilah E. Harris Richmond Myrie A. Capent' Arworth 10 Louis Betts I Grescy C. Clifford W. Martin Britan Glover V. Clifford W. Martin Richmond Myrie A. Capent' Arworth 10 Louis Davis Shaline Reene 72 Salesman Glover, Vt. William Gray Neare Salzine Salzine Neene 72 Salesman Glover, Vt. William Gray Neare Salzine Sarb Burham Glover V. William Gray Neare Salzine Sarb Burham Glover V. Salzine Surry Danin Lebouneau Brotham Glover V. Salzine Surry Danin Lebouneau Cookingham, Vt. 25 Student Neene Certrude L. Woods Finland Minne Noppa Finland Minne Noppa Finland Minne Noppa Finland Neene Certrude L. Woods Martino Charles E. Spiller Finland Chirchmar Ms. 22 School teacher Wells, Me. Emma Ainslier Finland Chirchmar Ainslie Chirchmar Chir	Date of Mar- riage.	Place of Marriage.	Name and Surname Residence of cach at time of Groom and Bride. of Marriage.		Occupation of Groom and Bride.	Place of Birth of each.	Names of Parents.	Birthplace of Parents.	Name, Residence and Official Staring it ion of person in icd incd
Mary Neilson Brattleboro, Vt. 19 Peru, Vt. William Oliver Keene 65 Barber Highgate, Vt. Fannie L. Martin Keene 49 Richmond Frank J. C. Betts Keene 22 Clerk Jersey City, N J Phyllis W. Martin Keene 40 Truck driver Walpole Leon R. Britton Martow 47 Weare George O. Gray Keene 72 Salesman Glover, Vt. May L. Reed Keene 71 Surry Malcom E. Davis Keene 72 Stone shop Keene Ina M. Heckler Harrisville 18 Harrisville Ernest M. Codding Rockingham, Vt 25 Stutent Newfane, Vt. Bernice M. Dillant Keene 21 Washington Va. Lee R. Spiller Keene 28 School teacher, Wells, Me. Hulia M. Holden Firchhure 22 Winoseki Vt	Sept. 18 Keen	e	Harry Z, Capen	Brattleboro, Vt. 1		Vt.			1st Rv E H Newcomb
William Oliver Keene 65 Barber Highgate, Vt. Famie L. Martin Keene 49 Richmond Frank J. C. Betts Keene 22 Clerk Jersey City, N J Phyllis W. Martin Keene 40 Truck driver Walpole Ida May Philbrick Marlow 47 Weare George O. Gray Keene 72 Salesman Glover, Vt. Mary L. Reed Keene 71 Shoe shop Keene Ina M. Heckler Harrisville 18 Harrisville Ernest M. Codding Rockingham, Vt 25 Student Nwashington Ennest M. Dillant Keene 28 School teacher, Wells, Me. Iulia M. Holden Fitchhure 28 Ninoseki Vt			Mary Neilson	Brattleboro, Vt. 1					1st Keene
Frank J. C. Betts Keene 49 Richmond Frank J. C. Betts Keene 22 Clerk Jersey City, N J Phyllis W. Martin Keene 23 Richmond Leon R. Britton Keene 40 Truck driver Walpole Ida May Philbrick Marlow 47 Weare George O. Gray Keene 72 Salesman Glover, Vt. Mary L. Reed 71 Sulesman Glover, Vt. Malcom E. Davis Keene 19 Shoe shop Keene Ina M. Heckler Harrisville 18 Ernest M. Codding Rockingham, Vt 25 Student Newfane, Vt. Bernice M. Dillant Keene 21 Washington Firchhurg Me 22 National Withouse International Marional Richhurg Me 22 National Marional Ma	Sept. 19 Keen	ie					=	Vt.	3d Rv J A McCarthy
Frank J. C. Betts Keene 22 Clerk Jersey City, N J Phyllis W. Martin Keene 23 Leon R. Britton Keene 40 Truck driver Walpole Ida May Philbrick Marlow 47 George O. Gray Keene 72 Salesman Glover, Vt. Mary L. Reed Keene 71 Malcom E. Davis Keene 19 Shoe shop Keene Ina M. Heckler Harrisville 18 Ernest M. Codding Rockingham, Vt 25 Student Newfane, Vt. Bernice M. Dillant Keene 21 Mushington Keene 21 Mushington Keene 22 Mushington Keene 23 Mushington Keene 23 Mushington Keene 24 Mushington Keene 24 Mushington Keene 28 Mushington Keene 24 Mushington Keene 28 Mushington K			Fannie L. Martin			Richmond	Henry R. Martin	, t	1st Keene
Phyllis W. Martin Keene 23 Richmond Leon R. Britton Keene 40 Truck driver Walpole Ida May Philbrick Keene 72 Salesman Glover, Vt. Mary L. Reed Keene 71 Surry Malcom E. Davis Keene 19 Shoe shop Keene Ina M. Heckler Harrisville 18 Harrisville Ernest M. Codding Rockingham, Vt 25 Student Newfane, Vt. Bernice M. Dillant Keene 21 Washington Firchhurg Me 22 Newfane, Wells, Me.	Sept. 19 Keen	je je	Frank J. C. Betts				Harris	N N	1st Rv E H Newcomb
Leon R. Britton Keene 40 Truck driver Walpole Ida May Philbrick Marlow 47 George O. Gray Keene 72 Salesman Glover, Vt. Mary L. Reed Keene 71 Malcom E. Davis Keene 19 Shoe shop Keene Ina M. Heckler Harrisville 18 Ernest M. Codding Rockingham, Vt 25 Student Newfane, Vt. Bernice M. Dillant Keene 21 Mashington Keene 21 Lulia M. Holden Firchhurg Me 22 Winnoski Vt			Phyllis W. Martin			Richmond	Clifford W. Martin	о Д С	lst Keene
Ida May Philbrick Marlow 47 George O. Gray Keene 72 Salesman Glover, Vt. Mary L. Reed Keene 71 Malcom E. Davis Keene 19 Shoe shop Keene Ina M. Heckler Harrisville 18 Ernest M. Codding Rockingham, Vt. 25 Student Newfane, Vt. Bernice M. Dillant Keene 21 Mashington Keene 22 Minoseki Vt. Fitchhurg Me 22 Winoseki Vt.	Sept. 19 Keen	e	Leon R. Britton			Walpole	Myrtle A. Carpent r John W. Britton		2d Rv. C. W. Frye
George O. Gray Keene 72 Salesman Glover, Vt. Mary L. Reed 71 Malcom E. Davis Keene 19 Shoe shop Keene Ina M. Heckler Harrisville 18 Ernest M. Codding Rockingham, Vt. 25 Student Newfane, Vt. Bernice M. Dillant Keene 21 Reene 28 School teacher Wells, Me. Tulia M. Holden Firchhurg Me. 22 Winnowski Vt.			1da May Philbrick			Weare			2d Keene
Mary L. Reed Keene 71 Surry Malcom E. Davis Keene 19 Shoe shop Keene Ina M. Heckler Harrisville 18 Harrisville Ernest M. Codding Rockingham, Vt 25 Student Newfane, Vt. Bernice M. Dillant Keene 21 Washington Firchhurg Me 22 Nationality Me 22 Nationality Vt.	Sept. 19 Keen	e	George O. Gray			Glover, Vt.		Vt.	2d Rv. O. B. Hawes
Malcom E. Davis Keene 19 Shoe shop Keene Ina M. Heckler Harrisville 18 Harrisville Ernest M. Codding Rockingham, Vt 25 Student Newfane, Vt. Bernice M. Dillant Keene 21 Washington Firch Meden Firch Meden Firch Meden Websington Minoseki Vt			Mary L. Reed	Keene 7	1				2d Keene
ding Rockingham, Vt 25 Student Newfane, Vt. Ilant Keene 28 School teacher Wells, Me. Firchurg Ms 22 Winneski Vt	Apr. 6 Marll	boro	Malcom E. Davis				3		1st Rv. H. J. Foote
ding Rockingham, Vt 25 Student Newfane, Vt. Ilant Keene 21 Washington Keene 28 School teache; Wells, Me.			lna M. Heckler				Isaac Heckler		1st Mariboro
Hant Keene 21 Washington Keene 28 School teacher Wells, Me.	Aug. 19 Marll	boro		Rockingham, Vt 2		1.	Wm. H. Codding	Vt.	1st Rv. H. J. Foote
Keene 28 School teacher Wells, Me. Charles F. Spiller Charles F. Spiller Firchburg Me. 22 Wilnowski W. Thomas D. Holden			Bernice M. Dillant				Joseph E. Dillant		1st Marlboro
Fitchburg Ms 22	Sept. 13 West	Haven, Ct	Lee R. Spiller		School teacher		Charles F. Spiller		1st R T Humphr'y JP
, 10000111, 110000111, 110000111, 110000111, 110000111, 110000111, 110000111, 110000111, 110000111, 110000111,			Julia M. Holden	Fitchburg, Ms. 22		Winooski, Vt.	Emma Amshe Thomas D. Holden Mary Phelan		1st W. Haven Ct.

^{*}What marriage-whether 1st, 2d, etc.

1928	-
30,	
RRIAGES REGISTERED IN THE CITY OF KEENE, N. H., FOR THE YEAR ENDING NOVEMBER 30, 1928	the state of the s
ENDING	
YEAR	
THE	
FOR	
H.,	
NE, N.	
KEE	
TY OF	
THE C	
NIO	
REGISTERE	
MARRIAGES	

								-	
Date of Mar- riage.	Place of Marriage.	Name and Surname of Groom and Bride.	Residence of each at time of Marriage.	Occupation of Groom and Bride.	Place of Birth of each.	Names of Parents,	Birthplace of Parents,	Condition.*	Name, Residence and Official Sta- tion of person by whom mar- ried.
Sept. 22	Fitchburg, Ms.	Sept. 22 Fitchburg, Ms. Richard T. Barnes	Keene	27 Mgr Laundry Keene	Keene	Theron O. Barnes		lst R	lst Rv. An'ew Groop
		Miriam Haapaniemi	Valhalla, N Y 27	27	Fitchburg, Ms.	John O. Haapaniemi		lst	Fitchburg, Ms.
Oct. 7	7 Keene	Edgar A. Field	New Haven, Ct	New Haven, Ct 24 Tree surgeon	Milton, Mass.		.:	2d Ry	2d Rv C R Chappell
		Ella A. Skelley	Keene	26	Valhalla, N Y		Elmsford, N V	1st	Keene
Oct. 9	9 Keene	Charles Waite	Brattleboro, Vt 62 Farmer	62 Farmer	Hancock, Vt.		×	2d Rv	2d Rv. W. S. Gooch
		Ethel Lee Porter	Brattleboro, Vt 53	53	Barton, N. S.	G. Whitney Blaney Nova Scotia		 PZ	Keene
Oct. 10	Oct. 10 Keene	Vernon G. Bigelow	Venice, Fla.	22 Clerk	E Brookfield Vt	u ≱		1st R	1st Rv. W. S. Gooch
		Marcella M. Griswold Tampa, Fla.	Tampa, Fla.	21	Br'nardsv'e NY	Mary Goodrich Brookheld, Vt. Elmer E. Griswold Redwood, N V		lst	Keene
Oct. 10	Oct. 10 Marlboro	Wm. S. W. Martin	Everett, Ms.	46 Gas station	Keene	Wm. L. Martin Keene		1st Rv.	7. H. J. Foote
		Annie Louise Proctor Keene	Keene	40	Bath, Me.	Charles F. Trask Phippsburg, Me		_ 7	Marlboro
Oct. 12	Oct. 12 Keene	Elmer E. Russell	Keene	59 Highway	Keene	nt iell		3d Rv	3d Rv E H Newcomb
		Jessie M. Jarvis	Keene	61	Royalston, Ms.				Keene
Oct. 19	Oct. 15 Keene	Robert L. Mallat	Keene	25 Shoe cutter	Gloucester, Ms.		Nova Scotia	1st R	1st Rv H ABlanchard
		Margaret E. Sweeney Keene	Keene	26	Keene	>		lst	Keene
Oct. 15 Keene	S Keene	Theodore R. Patnode Swanzey	Swanzey	22 Weaver	Swanzey	an		lst R	1st Rv H ABlanchard
		Rita L. Gorman	Keene	19	Keene	Joseph F. Gorman Keéne Mary Degnan	Ms.	lst	Keene
		The state of the s						-	

Name, Residence and Official Sta. tion of person by whom maried by whom maried.	lst Rv. G. A. Demers	Manchester	2d Rv C R Chappell	Keene	1st Rv C R Chappell	Keene	v. W. S. Gooch	Keene	v H Blanchard	Keene	1st Rv. P. J. Clifford	Conway	1st Rv. A. H. Reed	Keene	1st Rv P Constanid's	Lowell, Mass.
Condition.*	st R	1st	d R	1st	st R	lst	1st Rv.	1st	lst Rv	lst	stR	lst	st R	2d	stR	1st
Eirthplace of Farents,	Sweden		z's		Hyannis, Ms.	Me.	n, Me.		't.	Cambridge, Ms.	Pr. Edw. Is.	ŕ	Moss			Grance
Names of Parents.	Frank Carlson	Omer Potvin	David LaVenture	Sidney E. Smith	Myron L. Hinckley	Albert R. Owens	Leston M. Barrett	Rosa A. Ingalls Keene Jesse L. R. Putnam Winchester	Lewis S. Rivers Sheldon, V	Alexanna Marlin Joseph L. Hope	Edward Gorges	John Banfill	Wm. B. Fowler	Clarence S. Fisher Nelson	John Bardis	Evantnia Kiaepas Elias Karanzalis Kam'o Geargopulus
Place of Birth ofeach.	Newbury, Vt.	Canada	Malone, N. Y.	Troy	Middleboro, Ms	Middleboro, Ms	Keene	Winchester	Marlboro	Boston, Ms.	Keene	Conway	Lewiston, Me.	Munsonville	Greece	Greece
Occupation of Groom and Bride.	27 Salesman		37 Machinist		Jeweler		21 Time keeper		20 Plumber		26 Printer		Police insp		39 Merchant	
	27	26	37	29	s 21	s 21	21	23	720	17	36	20	3.1	25	39	24
Residence of each at time of Marriage.	Keene	Manchester	Keene	Troy	Middleboro, Ms 21 Jeweler	Middleboro, Ms 21	Keene	Keene	Troy	Keene	Keene	Keene	Monmouth, Me. 31 Police insp	Keene	Keene	B. Falls, Vt.
Name and Surname or Groom and Bride.	Albin J. Carlson	Blanche Potvin	George D. LaVenture Keene	Lila Maude Smith	Richard G. Hinckley	Phyllis F. Owens	Morgan L. Barrett	Marion B. Putnam	Lewis E. Rivers	Marion E. Hope	Norman C. Gorges	Bessie M. Banfill	Burtis F. Fowler	Madalyn F. Hill	4 B. Falls, Vt. Demetrios J. Bardis	Alexterine Karanzalis B. Falls,
Place of Marriage	Oct. 17 Manchester				24 Keene				8 Keene	7	Aug. 23 Conway				B. Falls, Vt.	,
TaM to stad egan	Oct. 17		Oct. 21 Keene		Oct. 24		Oct. 25 Keene		Oct. 8		192/ Aug. 23	000	Oct. 29 Keene		Oct. 4	

								_	
Date of Mar riage.	Piace of Marriage.	Name and Surname of Groom and Bride.	Residence of the each at time of Marriage.	Occupation of Groom and Bride.	Place of Birth of each.	Names of Parents.	Birthplace of Parents	Nam Nam Condition.*	Name, Residence and Official Sta- tion of person by whom mar- ried.
Nov. 5	5 Keene	Paul M. O'Keefe	Hartford, Ct. 3	33 Store mgr	Hartford, Ct.	Daniel O'Keefe	Ireland New Hartf'd Ct	1st Rv. P.	P. J. Scott
		Edwina C. Loiselle	Keene 2	27 F	Keene	iselle	न	lst	Keene
Nov. 5	5 Keene	Walter F. Ross	W Rutland, Ms 21 Chauffeur		Allentown, Pa	Christian F. Ross	Sweden	lst Rv E	st Rv E H Newcomb
		Marjorie E. Viner	Rutland, Ms. 2	22	Rutland, Ms.		Srotia	1st	
Nov. 6	6 Keene	Edwin L. Hartwell	Troy 1	19 Mill 1	Troy		Ms	1st Rv. P.	P. J. Scott
		Margaret S. Durand	Keene 2	21	Brookline, Ms.	Moses P. Durand)	lst	Keene
Nov. 11 Nashua	Vashua	Raymond P. Coiley	Cambridge, Ms. 21 Salesman		Cambridge, Ms	Julia Powers John T. Coiley	Canada P. Edw. Is.	1st S L E	1st S L Hallinan J P
		Ann W. O'Hare	Cambridge, Ms. 18		Cambridge, Ms	re	Ns.	1st	Nashua
Nov. 12 Keene	eene	Aubrey Tucker	Keene 2	25 Mechanic	Allstown, Eng	ker	CIATO	1st Rv. A	A. H. Reed
		Cecelia Marrotte	Troy 1	18	Troy			1st	Keene
Nov. 13 Keene	Seene	Andrew J. White	Winchendon Ms 4	Winchendon Ms 44 Supt Foundry Rindge	Rindge			2d Rv. 0	O. B. Hawes
		Edythe M. Wade	Winchendon Ms 29		Fitzwilliam		n Ct	1st	Keene
Nov. 17 Keene	Seene	Harold R. Hardy	Keene 2	26 Shipper	Nashua	ardy	, ami	1st Rv C	R Chappell
		Edith E, Peace	Keene 2	22	Winslow, Me.	Ada M. Smith Herbert Peace		İst	Keene
Nov. 26 Keene	Keene	George F. Freihofer	B. Falls, Vt. 3	32 Machinist E	Everett, Mass.	nofer	Germany	1st C A 1	A Madden, J P
		Mathilda E. Giradin	B. Falls, Vt. 2	27	Switzerland	Giradin Mengisen	pun	1st	Keene

^{*}What marriage-whether 1st, 2d, etc.

Date of Mar Take. Mariage.	Name and Surame of Groom and Bride.		Residence of a Orcapation each at time portorom and of Marriage. H Bride.	Place of Birth of each	Names of Parents.	Birthpiace of Parents,	Birthplace of and Official Standard Official Stands.
Nov. 28 Keene	Norman A. Wilder	Keene	24 Mechanic	Sullivan	Charles C. Wilder Sullivan Grace S. Nims.	Sullivan	1st Rv. W. S. Gooch
	Marion I. Joubert	Keene	20	Watertown, Ms.	Harry H. Leonard	Chelsea, Ms.	2d Keene
Nov. 29 Keene	Raymond J. Peets	Keene	21 Shoe maker	Ellenburg, N Y	Sam'l H. Peets Ellenburg, N. V. Flizzhett Rondo Ellenburg N. V.	Ellenburg, N V	1st Rv H A Blanchard
	Fedora V. Dore	Keene	16	Skowhegan, Me	Elmer A. Dore Skowhegan Me Flossie M. Cowette Skøwhegan Me	Skowhegan Me	1st Keene

*What marriage-whether 1st, 2d, etc.

DEATHS REGISTERED IN THE CITY OF KEENE, N. H., FOT THE YEAR ENDING NOVEMBER 30, 1928.

Name and Surname of the Deceased. processed.	-प्रक		Ā	Age		Sex and Cond'n	u, p	Place o	Place of Birth.		
Harold E. Brooks 15 3 20 Vernon, Vt. M S. Vernon, Vt. W. Springfield, Ms John U. Brooks S. Keene Nova Scotia Leonard Lewis S. Keene Nova Scotia Leonard Lewis S. Keene Nova Scotia Leonard Lewis S. Keene Nova Scotia Leonard Lewis S. Keene Nova Scotia Leonard Lewis S. S. Purcell S. S. Marchador Mariboro Edmund Nims Edmund Nims Edmund Nims Edmund Nims Edmund Nims S. S. Marchador Marchado	Date of Des	Name and Surname of the Deceased.					*.W.,IV.,&	Father.	Mother.	Name of Father.	Maiden Name of Mother.
Sissan S. Purcell S. S. Black Sullyan Nova Scotia Lewis Lewis Sullyan Fermand Nims Fermand Nims Fit and Chesterfield Summer Black	~	Harold B Brooke		3 20	Vernon Vt		U.	Vernon Vt	W Springfield, Ms	John II. Brooks	Viona M. Fosburgh
Etta M. Thayer Figure State \$2 15 Wintheam Figure Market Figure State \$2 15 Wintheam Figure Market <th< td=""><td></td><td>1 Lewis</td><td></td><td>2 5</td><td>Keene</td><td>2</td><td>200</td><td>Keene</td><td>Nova Scotia</td><td>Leonard Lewis</td><td>Beatrice A. Beardsley</td></th<>		1 Lewis		2 5	Keene	2	200	Keene	Nova Scotia	Leonard Lewis	Beatrice A. Beardsley
Horatio S. Black 54 52 Keene M W Landaff Chesterfield Sumner Black Extranomia Stardard K. Cogswell Stayston, Vt. M M Chesterfield Chesterfield John R. Cogswell Stayston, Vt. M W W W W W W W W W	 2 m	Fitta M. Thaver	62	3 15	Winchendon, Mass.	ı, fi	: =	Sullivan Ireland	Ireland	Jim Desmond	Lysinda Belnap
Techward K. Cogswell St. 3 7 Franconia M. M. Landarf F. Cogswell St. 3 4 Franconia M. M. Landarf K. Cogswell St. 3 4 Franconia M. M. M. Cocsterfield Waterbury, V. George L. Smith S. M. M. Cochen, M. M. M. Danville, Vt. M. M. Danville, Vt. M. M. Caremont J. B. Westmoreland F. W. Westmoreland F. W. Westmoreland F. W. Westmoreland F. W. Westmoreland J. W. Stone J. B. Westmoreland F. W. Westmoreland J. M. M. Caremont J. B. Westmoreland J. M. M. Caremont J. B. Westmoreland J. M. M. M. M. M. M. M. M. M. M. M. M. M.	3	7 Horatio S. Black	84	5 25	Keene		≥;		Chesterfield	Summer Black	Mary S. Norcross
State Smith Smit	; ;	7 Edward K. Cogswell	58	2 9	Franconia Fauston Vt	ZZ	22	Landaff Chesterfield		John K. Cogswell	Rachel Johnson
24	3	Ralph D. Smith	28	3 19	Northboro, Mass.	Z	Z	Worcester, Ms.	Wrentham, Mass.	George L. Smith	Harriet Draper
12 John Andrew Breed 74 1 1. Westmoreland 74 1 2 Westmoreland 74 1 2 Westmoreland 74 1 2 Westmoreland 74 1 2 Westmoreland 74 1 2 Westmoreland 74 1 2 Westmoreland 75 3 Westmoreland 76 3 Westmoreland	12	Arthur P. Morse	71	5.	Needham, Mass.	Z	Z	Danville, Vt.		Oliver Morse	Clarissa Kingsbury
13 John Andrew Breed 76 7 3 Winchester 70 5 10 Waddington, N. Y. M M Ireland Ireland John A. Breed 14 Lewis A. Stone 70 5 10 Waddington, N. Y. M M Ireland Ireland John A. Brees 15 18 Ireland M M Ireland Swanzey Syanzey 15 Ireland Swanzey Syanzey 15 Ireland Swanzey Syanzey 15 Ireland Swanzey Syanzey Ireland M M Ireland Irel		Abbidale II. Willow	74	1 2	Westmoreland	T, IT	- - -	w estmoretand	w estmoreiand	Calvin Hall	Ruby R. Cole
14 Tewis A. Stone	" 13	John Andrew Breed	9/	7		M	M			John A. Breed	:
14 Samuel 1. Dickson 52 54 Streamed 1. Samuel 1. Michael 1. Mickson 55 54 Streamed 1. Mickson 55 54 Streamed 1. Mickson 55 54 Streamed 1. Mickson 55 54 Streamed 1. Mickson 56 Streamed 1. Mickson 57 Stream 1. Stream 1. Mickson 57 Stream 1. Mickson 57 Stream 58 Streamed	14	Lewis A. Stone	70	5 10	ton, N.	Z;	Z;	Claremont	Claremont	Alexander Stone	Sophia Russell
Hesther A. Daprey 57 Swalter A. Brage 1. Swalter A. Brage 1. Swalter A. Brage 1. Swalter A. Brage 2. Sidney, Me. 1. Swalter A. Brage 2. Sidney, Me. 1. Swalter A. Brage 2. Sidney, Me. 1. Swalter A. Brage 2. Sidney, Me. 1. Swalter A. Brage 2. Sidney, Me. 1. Swalter A. Brage 2. Sidney, Me. 1. Swalter A. Brage 2. Swalter A. Brage 2. Swalter A. Brage 2. Swalter A. Brage 3. Swa	14	Samuel J. Dickson	52	2 18	Ireland	22	Z Z	Ireland	Ireland	James Dickson Jonathan Jackson	Jane Harvey
Stretch Stre	** 14	Fether A Dunrey	57	2	Granby, Ca.	E I	TAT	Swanzey Canada		Freeman Abbott	Julia Carrier
15 William W. Nash 67 5 25 E. Pittston, Me. M. E. Pittston, Me. M. E. Pittston, Me. M. E. Pittston, Me. M. E. Pittston, Me. M. E. Pittston, Me. M. E. Pittston, Me. M. E. Pittston, Me. M. E. Pittston, Me. M. E. Pittston, Me. M. E. Pittston, Me. M. E. Pittston, Me. Phillipston Mass. Harry E. Wilson Oliver Hall Oliver Hal		John J. Murphy	67	_	Ireland	M	M		Ireland	Thomas Murphy	Anne Bump
15 Sarah A. Bragg		William W. Nash			_	Σı	Z;	ć	Whitefield, Me.	John Nash	Hannah J. Ware
10		Sarah A. Bragg	200	120	Sidney, Me.	F (1	≥ U	York, Me.	Phillinston Mass	Harry F. Wilson	Ruth K. Smith
19 Amos M. Hill 63 62 West Swanzey M M Swanzey P Hill 19 Freda S. Robbins 20 Fredericka S. Robbins 19 Fred Robbins 10 Fred Robbins 10 Fred Robbins 20 Fredericka A. Eklend 69 10 16 Sweden F M Sweden Sweden Sweden 21 Earl B. Symonds 6 11 25 Keene M S Keene England Bertrand G. Symonds 22 Robert W. Doak 76 6 11 (2anada M Canada James Doak 24 Frances M. Silsby 85 7 8 Bellows Falls, Vt. F W W Brattleboro, Vt Westmoreland William French 27 Matilda B. Gratto 74 Burlington, Vt. F W W Brattleboro, Vt Westmoreland		SEVELYH J. WILSON	72	2 12	Neene Walnole	i įr	2 🗎	Walpole	Walpole	Oliver Hall	Marietta Watkins
19 Freda S. Robbins 25 Peru, Vt. F M N Sweden Fred Robbins 20 Fredericka A. Exlemed 69 10 16 Sweden R Sweden R Sweden Sweden Sweden Sweden 21 Earl B. Symonds 6 11 Canada M Canada M Canada Berrand G. Symonds 22 Robert W. Doak 7 6 11 Canada M Canada James Doak James Doak 24 John C. Doads, 3rd 85 7 8 Eellows Falls, Vt. F W Brattleboro, Vt Keeme John C. Doads 27 Matilda B. Gratto 74 Ellows Falls, Vt. F W Brattleboro, Vt Westmoreland William French		Amos M. Hill	63	6 25	West Swanzey	M	Z	Swanzey		John P. Hill	Olive Lawrence
20 Fredericka A. Exlemed 61 10 58 weden Fredericka A. Sweden Sweden Sweden Sweden Sweden Sweden Sweden Swen Born 22 Robert W. Doak 76 6 11 Canada M M Canada Canada James Doak 24 John C. Dodds, 3rd 85 Feene M S Kenia, Ohio Keene John C. Dodds 27 Matilda B. Gratto 74 Burlington, Vt. F W Brattleboro, Vt Westmoreland William French		9 Freda S. Robbins	25		Peru, Vt.	Ĺ	Z			Fred Robbins	
21 Earl B. Symonds 6 11 25 Neene A. S. Neene Engrand Bertrand Canada 22 Robert W. Doads, 3rd 5 Neene M. S. Neene Canada James Doak 24 John C. Doads, 3rd 8 Ecllows Falls, Vt. F. W. Brattleboro, Vt. Westmoreland William French 74 Rutlington, Vt. F. W. Brattleboro, Vt. Westmoreland William French 74 Rutlington, Vt. F. W. Brattleboro, Vt. Westmoreland William French 74 Rutlington, Vt. F. W. Brattleboro, Vt. Westmoreland William French 74 Rutlington, Vt. F. W. Brattleboro, Vt. Westmoreland William French 75 Rutlington, Vt. F. W. Brattleboro, Vt. Westmoreland 76 Rutlington, Vt. F. W. Brattleboro, Vt. Westmoreland 77 Rutlington, Vt. Westmoreland 77 Rutlington, Vt. Westmoreland 77 Rutlington, Vt. Westmoreland 77 Rutlington, Vt. Westmoreland 77 Rutlington, Vt. Westmoreland 77 Rutlington, Vt. Westmoreland 77 Rutlington, Vt. Westmoreland 77 Rutlington, Vt. Westmoreland 77 Rutlington, Vt. Westmoreland 77 R		O Fredericka A. Eklemd	69	10 16	Sweden	(T)	<u>></u> °	Sweden	Sweden	,	Eline
85 7 8 Bellows Falls, Vt. F W Brattleboro, Vt Westmoreland William French		Earl B. Symonds	94	11 25	Keene	ZZ	υÞ	Keene	England		Eliza Spofford
85 7 8 Bellows Falls, Vt. F W Brattleboro, Vt Westmoreland William French 74 Burlington, Vt. F W	200	Tohn C Dodds 3rd	2	3	Keene	17	S.	Nenia. Ohio	Keene	John C. Dodds	Mary Robertson
/4 Surlington, Vt. F	::	Frances M. Silsby	821					Brattleboro, Vt	Westmoreland	William French	Relief Edson
		7 Matilda B. Gratto	4		Burlington, Vt.	ī.	2				

DEATHS REGISTERED IN THE CITY OF KEENE, N. H., FOT THE YEAR ENDING NOVEMBER 30, 1928.

'ų41			Age.	e e		Sex and Cond'n	pu u, l	Place	Place of Birth.		
Date of Dea	Name and Surname of the Deceased.	Years.	Months.	Days.	Place of Birth.	Male or Female,	*.W,.M,.2	Father.	Mother.	Name of Father.	Maiden Name of Mother.
Dec. 28	Dec. 28 Erford W. Stone 28 Alice S. H. Lewis 30 Leslie L. White	53 73 73	780	24 01 9	24 Mt. Holly, Vt. 19 Keene 9 Marlboro	MHM	<u> </u>	Gilsum Marlboro	Mt. Holly, Vt. Gilsum	George Stone George Mansfield Thomas White	Alta Davenport Eliza Griffith Lucretia Lewis
Jan. 2	Nellie A. Phillips	62	6		7 Oberlin, O.		M				
* * *	5 James E. Marsh 5 Henrietta F. Russell	79	200		11 Cambridgeport, Vt. 22 Worcester, Vt.				Swanzey Sharon, Vt.	James Marsh Joseph Batchelder	Candace Aldrich Harriet Corey
	8 Bertha D. Wilder 10 Syrena P. W. Upton	87	00		7 Rochester, Vt. 6 Winchendon, Mass.		<u>∺ ^</u> . }}	Rochester, Vt. Winc'ndon, Ms.	Rindge	Austin F. Gillett Elias Whitney	Rosetta Chamberlain Fannie Demary
13222	12 Lucy M. Raymond 12 Paul H. Newcomb 13 Tellisford Drogue	34 29	000-1	202	20 Gilsum 13 Westboro, Mass. St. Gregorie, Ca.	EEZZI	AMM KEG	Gilsum Hardwick, Ms Canada	Swanzey Boston, Mass. Canada	George W. Mansfield Edward H. Newcomb — Drogue	Eliza Reed Lena Weber
	21 Hazel E. Burns 22 Angeline J. Whittier			(4	6 Montreal, Ca. 27 Enfield					Harold Burns Sylvester Cross	Josephine Canpoutte Olive Lovejoy
	Lora M. Clark Alma Salminen William O'Brion		7		16 Swanzey 22 Finland	F F Z	SZ TH		Somerset, Vt. Finland	Henry C. Clark Eric Heinienen	Cornelia Marble Mary Nipelarnen
	Mary E. Patrick Sarah E. Sherman	744	20	17	St. Johnsbury, Vt.	2 F F		Canada	Lreland Canada Chesterfold	James U Brien Lewis Ballou Charles Cases	Mary Flanagan Laura Lamere
	Clarissa L. Bergeron		-	24	24 Lowell, Mass.		NO.	Canada	L'occo	Nelson LeBlanc	Seraphine Bouvier
Feb. 31	31 Albert W. Jackson 3 James Haggerty			29	29 Lynn, Mass. Ireland			Lynn, Mass. Ireland	Saco, Me. Ireland	Gale Holdfook Albert W. Jackson John Haggerty	nazei Sewaii Cora Flood
	4 Hannah M. Jefts 5 Lars J. Larson 6 Rosalie H. Webster	68	13	24	3 24 Sweden 11 22 Gilsum			Sweden Hartland, Vt.	Sweden Boylston, Mass.	Lars Larson David McA. Smith	Lucy B. Hemmenway
*Sin	*Single, married or widowed	- ved									

DEATHS REGISTERED IN THE CITY OF KEENE, N. H., FOT THE YEAR ENDING NOVEMBER 30, 1928.

Place of Birth. Place of Birth. Place of Birth. Place of Birth. Mother. Mother. Mother. Mother. Mother. Mother. Mass. F S Nelson Malone. N. Y. Surry Cambridge, Vt. Surry Socorge H. Follansbee Hearison Locins C. Thatther Locins C. Thatther Locins C. Thatther Locins C. Clark Canada Canada Canada Canada Canada Canada Soar Bally F M Canada C
F S Nelson Malone. N. Y. F M Holson Malone. N. Y. F N Weath's f'd, Vt. Sweden Man N Sweden F N Westmoreland Na Sweden F N Westmoreland Na Sweden F N Westmoreland Na Sweden F N Westmoreland Na Sweden Nanch
S Nelson Malone, N. Y.
Dover, Vt. Cambridge, N. Y. Cambridge, N. Y. Sweath St'd, Vt. Cambridge, Vt. Sweden N. Sweden Sweden Sweath N. Sweden N. Sweden Swanzey N. Sharzeneland Swanzey S. Lowell, Mass. Braintree, Mass. S. Lowell, Mass. Charlestown Canada Canada Chesterfield M. Marlboro Keene Ireland Canada Canada Canada Canada Canada Canada Canada Canada Canada Canada Canada Canada Canada Canada Canada M. Claremont Northfield, Mass. M. Phillipston, Ms. Hindale Lincoln, Eng. W. Heland M. M. Heland Lincoln, Eng. M. Heland M. Heland M. Germany Germany Germany
S. Weare Cambridge, N. Y. S. Weare Cambridge, N. Y. S. Rutland, Vt. Warwick, Mass. M. Sweden Keene N. Westmoreland Swanzey S. Lowell, Mass. S. Marley M. Canada S. Troad M. Canada Chesterfield M. Marlboro M. Westmoreland M. Caremont M. Claremont M. Claremont M. England M. M. Marly M. M. M. M. M. M. M. M. M. M. M. M. M. M
Rutland, V. Warwick, Mass. Sweden N. Sweden N. Keene N. Westmoreland S. Swanzey M. Walpole S. Swanzey M. Canada S. Troy N. Canada S. Marlboro N. Westmoreland M. Marlboro N. Westmoreland M. Caremont M. Caremont M. Caremont M. England M. Chesterfield M. Marlboro N. Westmoreland M. Caremont M. Charada M. Charada M. Charada Canada M. Claremont M. Charada M. Charada M. Charada M. Charada Canada M. Claremont M. Charada M. Marichanda M. Marichanda M. Marichanda M. Marichanda M. Marichanda M. Marichanda M. Marichanda M. Marichanda M. Marichanda M. Marichanda M. Marichanda M. Marichanda
M. Sweeten Keene Sweeten Keene S Swazeen Nashoele S Swazeen Swantes Swantes Mass. Stanface S I Lowell, Mass. Braintree, Mass. S Lowell, Mass. Chardestown Canada Charlestown Keene S Troy Westmoreland Narlboro Keene Canada Canada Canada Canada Canada M Caremont Northfield, Mass. I M England Lincoln, Eng. W Hinlipston, Ms Hinsdale Lincoln, Boston, Mass. M Germany Germany Germany
Westmoreland Walpole S Swanzey M Swanzey S Lowell, Mass. Braintree, Mass. S Lowell, Mass. Chardestown Canada S Troy M Clanda M Marlboro W Vestmoreland W Caremont M Caremont M Caremont W Phillipston, Ms Hinsdale W Phillipston, Ms Hinsdale W Haverhill, Ms. Boston, Mass. M Germany M Germany M Germany M Germany M Germany M Germany M Germany M Germany
S Lowell, Mass. Braintree, Mass. S Natick, Mass. Charlestown Canada Canada S Troy M Marlboro Keene W Ireland Canada Canada M Claremont Canada M Claremont Canada M England Lincoln, Eng. W Hellipston, Ms Hinsdale W Haverhill, Ms. Boston, Mass. C
S. Daveth, Mass. Charlestown R. Canada Canada S. Troy M. Canada M. Marlboro W. Freine M. Caramon M. Carada Canada M. Canada M. Claremont M. England M. Philipston, Ms. Hinsdale W. Hrebrill, Ms. Boston, Mass. M. Haverhill, Ms. Germany M. Germa
M. Canada Chanda A. Canada A. Marlboro Westnoreland W. Ireland Treland M. Claremont Canada M. Bagland Lincoln, Eng. W. Ireland M. Brajland Lincoln, Eng. W. Haverhill, Ms. Boston, Mass. M. Germany Germany M. Germany Germany
M Mariboro Westmoreland M Canada Canada M Claremont Northfield, Mass. M England Lincoln, Eng. W Phillipston, Ms Hinsdale W Haverhill, Ms. Boston, Mass. M Germany Germany
Marlboro Keene M Canada Canada M Caremont Canada M England Lincoln, Eng. W Phillipston, Ms Hinsdale W Ireland Ireland W Haverhill, Ms. Boston, Mass.
M Canada Canada M Claremont Northfield, Mass. M England Lincoln, Eng. W Phillipston, Ms Hinsdale M Ireland W Haverhill, Ms. Boston, Mass. M Germany M Germany
M Claremont Northfield, Mass. M England Lincoln, Eng. W Phillipston, Ms Hinsdale M Ireland W Haverhill, Ms. Boston, Mass. M Germany Germany
M. Dragiand M. Findoni, Dus. W. Philipston, Ms. Histoland W. Haverhill, Ms. Boston, Mass. M. Germany Germany
M Ireland W Haverhill, Ms. Boston, Mass. (M Germany Cermany
W Haverhill, Ms. Boston, Mass. (M. Igermany Germany
M Germany Germany

DEATHS REGISTERED IN THE CITY OF KEENE, N. H., FOT THE YEAR ENDING NOVEMBER 30, 1928.

•цэ:			Age.		Sex and Cond'n	pu u,	Place o	Place of Birth.		
Bed to Sizi	Name and Surname of the Deceased.	Years.	Months.	Place of Birth.	Male or Female.	*.W,.M,.8	Father.	Mothes.	Name of Father	Maiden Nam o Mother
Mar. 17	Mar. 17 Marguerite P. Poisson	- 6	1 20	20 Keene		_Ca_	Canada	Marlboro	O'Neil Poisson	Isabel Bean
	2) Christine D. Foster	75	5 5	5 Boston, Mass.		M Ra	Raymond	Stoddard	E. G. Dudley	Christiana Duncan
	24 Frank Simpson 27 Annie M. O'Connor	65	9 27 20 0	2 Biddeford, Me.		M S Ire	reland	Ireland	Francis Simpson James O'Connor	Catherine Otis Catherine Jordan
April 1	6 Maurice Hannafer 1 Bourassa, Infant	71	0	Brattleboro, Vt.			71		Edward Hannafer Trefley P. Bourassa	Bridget Moriarty Mamie E. Simonds
	4 Olive M. Scott 5 Ellen M. Fellows 5 Margariete F. Powers	33	23 23 82 82	28 Marlboro 23 Ashland Swanzey		W Br W Ire	Epsom Bridgew'er, Vt. Ireland	Portland, Me. Bridgewater, Vt. Ireland	Benjamin G. Hall Sam Tirell John F. Fitzgerald	Adeline M. Gelpatrick Nana Peasley Mary Loudragan
521	9 Fred M. Farr 12 John T. Powers	707	5 13	13 Burke, Vt. 15 Winchester			reland	Ireland	Larkin D. Farr Morris Powers	Mary V. Young Margaret Houlihan
	12 Charles Osgood 14 Henry G. Bulley	50	22.2	25 Wallingford, Vt.		_ <u>C</u> _ _⊠	Canada		George Bulley	
	14 Jennie Faimer 16 Francella E. Chaplin 17 Almon Cass 19 Roy R. Karr	23 67 2	4 2 2 2 30 1 29	30 Keene 29 Richmond 29 Gilsum		NEW RES	Natick, Mass. Richmond Newport	Charlestown Richmond Alstead	Nehemiah Hart Nahum Cass Ernest Karr	Miranda Miller Martha Aldrich Bertha Clarke
::::	19 Charles J. Leslie 21 Fred E. Lawrence 27 Luella S. Bill	43 60 71	4 9 30 5 27	30 Shirley, Mass. 27 South Berwick, Me.			Ms.	Harvard, Mass. York, Me.	Clarence Leslie Jennie Bell George Lawrence Anna Millard Edwin Lord Stackpole Mary J. Welch	Jennie Bell Anna Millard Mary J. Welch
	24 Frederick B. Pierce 25 Annie N. Jones 26 Lampros, Infant		10 8	Spofford 8 Saugus, Mass. Keene	ZZGG;	NM Ne Ne	eld, R I	Petersham, Mass. Saugus, Mass.	Benjamin Pierce Phineas Nurse Thomas Lampros	Caroline Gale Julia Jackson Mary Daley
	Emile N. Bibault	56	9 10	10 St. Francis, Canada			Canada	Canada	Octave Dumond Joseph Bibault	Ardill Laroy
*Si	Single, married or widowed	red.								

Single, married or widowed.

DEATHS REGISTERED IN THE CITY OF KEENE, N. H., FOT THE YEAR ENDING NOVEMBER 30, 1928.

						Sex and	Pud	1			
			۷	Age.		Cond'n	1,12	Place	Place of Birth.		
	Name and Surna.ne of the Deceased.	ance ed.	Years.	Months.	Place of Birth.	Male or Female.	*.WM8	Father.	Mother.	Name of Pather.	Maiden Name of Mother
20 28	28 Vigneau Infant 28 Morissette Infant 29 Wm. H. Turcotte		7		Keene Keene 12 Canada			Gilsum Canada	Baldwinsville, Ms. Marlboro	Charles Vigneau Gertrude Rumne Edward J. Morissette Mary Palazone	Gertrude Rumnell Mary Palazone
333	29 Thomas M. Aldrich 29 Fred O. Whipple 31 W. A. Clifford	ਚ	81	20 20 20 20 20 20 20 20 20 20 20 20 20 2	7 Keene 29 Richmond	ZZZ	ZZ	Westmoreland Narwick, Ms. 1	Nelson Richmond	Samuel B. Aldrich Orlen O. Whipple	Sophia G. Gurler Mary A. Amidon
00-64	30 Sarah A. L. Buger 1 Peter Pelech 3 Charles A. Towne 4 Ira A. Shaw		800	3 3 4 4 5 4	Edgartown, Mass. Hinsdale 12 Keene 4 Chesterfield	FEEE	≥«≥¤	France Poland Keene Mass.	Edgartown, Mass. Poland Keene New Salem, Ms.	Chas. F. Lecuyer Joseph V. Pelech Samuel A. Towne Marshall B. Shaw	Mary Dunham Laravzy Lydia H. Dickinson Leonora P. Russell
1087	4 Charles J. Eastman 7 Edith N. Reed 8 Lane Infant 10 Kent Infant	<u> </u>			19 Winchendon, Mass. Keene Keene	Zrrr,		Ms.	Waitsville, Vt. Worcester, Mass. Pepperell, Mass.	Gardner T. Howe Earl Lane Harry S. Kent	Stella A. Ellis Lily Lofgren Mandana M. Hodgkins
130	10 Lucius H. Bassett 10 Lucy M. Gilson 13 Seviah C. Flynn 14 Lewis E. Libby			111 13	3 Winchendon, Mass. 1 Surry	Z tr tr 2	> ∞ ≥ ≥	Eden, Vt. Templeton, Ms. Chesterfield Nason Hanover, V	ئږ	George Bassett Edgar D. Gilson Thomas Austin	Axey Adams Eva Tuney Lucy Kendrick
12	15 Fannie W. Bigelow 15 Mary E. Bowker 17 Ida P. Beckwith	*	31	8 11 4 18 8 23	11 Keene 18 Fitzwilliam 23 White River Junct, Vt.			Swanzey Fitzwilliam	Roxbury	Elbridge G. Whitcomb Salome Newcomb George E. Everett Marion E. Thor Elmer Chapman Ruth Manchester	Salome Newcomb Marion E. Thompson Ruth Manchester
18	John M. Hubbard Robert A. Lash		92	9 6	6 Sullivan 5 Northampton, Mass.	ZZZ;		Sullivan	Sullivan	George F. Hubbard Alfred Lash	Betsey Wardwell Blanche Bessonette
12222	Li Fred D. Conchester 22 Grace Mabel Hill 24 Starling F. Heath 26 Harriet A. Nims 1 John Davis		553		11 South Edgemont, Ms. 95 Swanzey 9 Bridgewater 6 Keene Nova Scotia	MFNFN 	ENZSO FEE	Keene Bridgewater Danvers, Ms.	Swanzey Bridgewater Dauvers, Mass.	Garrett Chichester Charles Marsh Charles H. Heath Daniel Thompson	Frances Turner Marriett Prentice Abigial Cross Sally Putnam
		-	-	_							

DEATHS REGISTERED IN THE CITY OF KEENE, N. H., FOT THE YEAR ENDING NOVEMBER 30, 1928.

Name and Surname of Father Mother		.d3s			Age.	ų.		Sex and Cond'n		Place of Birth.		
Alice Columbe 3 2 4 Keene R N Chesterfield Gilsum Alexander Columbe Oscar E. Sargent George W. Sargent infant 3 2 Walpole Alexander Columbe Oscar E. Sargent George A. Columbe 6 Lowell, Mass. M M Walpole Oscar E. Sargent George A. Columbe E. Balden J. LaBarre Oliver Hall George A. Columbe Elden J. LaBarre Oliver Hall Goscar Hall Goscar Diver Hall Goscar Diver Hall Goscar Diver Hall Goscar Diver Hall Goscar Diver Hall Goscar Diver Hall Goscar Diver Hall Goscar Diver Hall Goscar Diver Hall Goscar Diver Diver Diver Hall Goscar Diver Diver Diver Hall Goscar Diver Diver Diver Diver Diver Hall Goscar Diver	f	Date of Des	Name and Surnam of the Deceased.							Mother.	Name of Father.	Maiden Name of Mother.
Marion			Alice Columbe George W. Sargent LaBarre Infant Clara M. Jones George A. Columbe	66 66 76 51	20 813	10 K 23 K 9 C	eene eene eene alpole owell, Mass.			Gilsum Walpole	Alexander Columbe Oscar E, Sargent Elden J. LaBarre Oliver Hall Joseph Columbe	Fern Arvilla Wilson Mildred Evans Marrietta Watkins
We have been a continued by the contin			Ana Austin Ella M. Mason Wilhelmina Swanson Evangeline F. Goodal	-m w 610	1000	21 Z Z Z Z Z Z Z Z Z Z Z Z Z Z Z Z Z Z Z	y, Vt. finchendon, Mass. weden			Albany, Vt. Sweden Nova Scotia	Benjamin F. Place Luke Parks John Johnson Wm. H. Seaman	Laura Clough Christini Johnson Sarah A. Parker
10 10 10 10 10 10 10 10			Wyman Lawrence Wyman Lawrence Ellis L. Ring Wm. D. Buckminster Barbara N. Watts		V 60 10 10 10 10 10 10 10 10 10 10 10 10 10	208875 508875 5055	Iva, Scottand Tinchester Tilton cene eene			Scottand Vermont Wilton Keene Keene	Kobert Hall Luther Lawrence Philander P. Ring Harry F. Buckminster John W. Watts	
Maria F. Edits Gallow Ga			Jennie P. Ames Louis G. Litchfield Herschel J. Fowler	2504	20111	22126 2884	anada oyalton, Mass. eene lexandria			d, Mass.		Angeline Beech Ellen L. Woodward Mary M. Giles
20 Intan E. Lewis 72 9 18 Marlboro M M Sullivan 1 Geo. O. Wardwell 83 11 3 Sullivan R M Sullivan Brank E. Morton 81 6 0 Marlboro, Mass. F W Leominster, Ms Brattleboro, Vt. Luke Jones			Maria F. Guillow Maria F. Ellis Ellen F. King Seymour G. Makin Lucian D. Tinker	651 75 75 79	80400	18 T 2 4 E E C 8 M M M M M M M M M M M M M M M M M M	roy. Swanzey iddleboro, Mass. emmingsford, P. Q. arlow		Sullivan Swanzey E Taunton England Marlow	Brighton, Mass. Troy Middleboro, Mass. Malone, N. Y.	Crosby Mason Ebenezer Lane Nathan King Edward Makin Lauren Tinker	Emma Carter Hannah Lyman Ellen Thompson Eliza Hawkins Hannah Glidden
			Charles F. Buffum Geo. O. Wardwell Sarah E. Morton	83			_			Sullivan Brattleboro, Vt.	James Buffum George Wardwell Luke Jones	Harriett Hubbard Persis Seaver

DEATHS REGISTERED IN THE CITY OF KEENE, N. H., FOT THE YEAR ENDING NOVEMBER 30, 1928.

	Age.	ى ئ		Sex and Cond 'n		Place of Birth.		
Name and Surname of the Deceased.	Years. Months.	Days.	Place of Birth.	Male or Female, S., M., W.*	Father.	Mother.	Name of Father.	Maiden Name of Mother
3 James Redding 4 William Kelly 6 William S. Reed	70 6 58 9	22 7	8 22 Worcester, Mass. 2 Keene	NN	Ireland Boston, Mass.	Ireland W. Swanzey	James Kelly William J. Reed	Hannah Milan Charlotte J. Seaver
10 Charles H. Wright 10 James T. Bierne	48 9 66 10		16 24 Kene 0 Vere	ZZZ	Ireland	Ireland I mm Moss	James C. Bierne	Catherine Hogan
12 Alice M. Clark 17 Ellen M. Carroll 17 Etta E. Pearson	67 1 64 60 5		9 Keene Co. Cork, Ire 29 Newport			Boston, Mass. Ireland Newport	Alvah E. Metcalf Dennis Murphy Daniel Pike	Harriet M. Willis Johanna O'Mara Philenda Cutting
18 Albert F. Barrows 19 Lottie L. Barker 20 Frances P. Hoyt 24 John H. Vigneault 25 Charles W. Pierce	78 2 54 1 87 3 45 8	13 F	2 7 N. Andover, Mass. 1 13 Keene 3 18 Andover, Mass. 8 20 Marlboro 10 25 Woronoco, Mass.	MHTHM WMWM N	Lewiston, Me. Dalton Andover, Ms. Canada Plainfield	Surry Hudson St. Albans, Vt. Plainfield	—— Barrows James R. Livermore Moses Lovejoy John Vigneault George B. Pierce	Jane Bisbee Sarah Blake Charlotte Senter Techle Columb Nettie E. Thrasher
- Mayhock Ada Ward Alice M. Abbott Tank L. White	67 80 11 73 2	10h 127 I	10) Westmoreland 27 Potton, Ca. 11] New Brunswick		New Brunswick	Gilsum New Brunswick	Alfred Kingsbury Titus M. Merriman	Zeriah Child
1 Walter J. Manseau 4 Estella H. Morse 5 Eva A. Menter 6 Grace A. Little 0 Harriett M. Follansbee	562 80 11 80 11 13 11 11 11 11 11 11 11 11 11 11 11	2101	10 14 2 10 Nova Scotia 3 21 Swanzey 11 24 Alstead 1 7 Cambridge, N. V.	MERTE MEME	Nova Scotia Swanzey Gilsum	Roxbury Alstead	William Conrad Aaron Lebourveau Jesse B. 1sham Fowler	Lucy A. Temple
10 Emma F. Ellis 12 Michael Hanrahan 14 George E. Emerson 20 Charles Dubois, Jr.		2172	15 Danvers, Mass. 21 Walpole	ZZ ×	Alstead	Perkinsville, Vt.	Sanborn Howard Arthur Emerson Charles Dubois	Sarah Chandler Rose Smith
21 Sarah C. Truell 26 Shirley A. Hendr'kson	85 8	8 10 10 22 F	10 22 Keene	F F	Marlboro	Marlboro	Otto Hendrickson	Mary Mackey

DEATHS REGISTERED IN THE CITY OF KEENE, N. H., FOT THE YEAR ENDING NOVEMBER 30, 1928.

	Maiden name of Mother	Sarah J. Hillard Eliza Eaton Emma Harper Alice Quinn	Katherine Quaters Malvina Parks Malvina Parks Mary H. Chase Mora Domoughue Hannah Hastings Julia A. Fiske Ellen Lane Harriet Bissonette Phoche Perkins Elizabeth Earle Lucy Leonard	Catherine Oliver
	Name of Father.	Eugene Alexander James Low Gilbert Jefts Frederick Bushey Daniel Thompson John Roleau		George E. Cota
Place of Birth.	Mother	Rutland, Vt. Sullivan Keene Canada	Westmoreland Winchester Winchendon, Mass. Keene Ireland Marlow Vermont Chesterfield Chesterfield Boston, Mass. Malone, N. Y. Troy	Keene
	Father.	St. Albans, Vt. Stoddard Marlboro Gatestown, N B Canada		Vecine
Sex and Cond'n	Male or Female.	**************************************	ETTTEXTXTXTXXXXXXXXXXXXXXXXXXXXXXXXXXX	
3	Place of Birth.	2 18 Rutland, Vt. 10 17 Lewiston, Me. 2 22 Stoddard 7 21 Canada 8 St. Johns, N. B. 5 12 Canada 8 4 Alstead	endon, Mass. rifeld lliam rrt, Vt. rifeld impton, Mass. frey n, Wis.	Discour.
Age.	Months.	2 12 27 21 21 21 21 21 21 21 21 21 21 21 21 21	7 111 10 0 8 8 2 2 2 2 8 8 9 9 9 9 9 9 9 9 9 9 9 9	-
A	Years.	23 24 24 25 26 27 26 27 27 27 27 27 27 27 27 27 27 27 27 27		
	Name and Surname of the Deceased.	2 Frank E. Alexander 4 Mary S. Bradbury 8 Eliza A. Barrett 8 Eliza A. Barrett 10 Leonard J. Bushey 115 Thomas W. Thompson 116 Elia M. Washburn 116 Elia M. W	20 Mary M. Lougee 21 Eliza M. Foskett 22 Mary B. Corey 22 Herry J. Laford 25 James B. Cushing 26 Lizzie R. Barnes 27 William E. Young 28 William E. Young 28 William E. Young 29 Mary B. Dinsmore 30 Henry W. Hughes 30 Robert J. Patten 1 Wesley L. Lash 3 Frank Howe 3 Frank Howe 3 Nelie B. Mason 5 Eloise E. Jones 5 Susan W. Martin 7 Lucy A. Shelley 9 Jerry Karsin 9 Jerry Karsin	
тер.	Date of Dea	Sept. 2 (4 4 4 8 8 8 8 8 8 115 115 115 115 115 115 115	000	`

*Single, married or widowed.

DEATHS REGISTERED IN THE CITY OF KEENE, N. H., FOT THE YEAR ENDING NOVEMBER 30, 1928.

	Maiden Name of Mother.	Elizabeth Dorrison	Sophronia Allen	Alphreda Martin Louisa Wilson	dary F. Angier	Abbie Taylor Martha Chapin	Henrietta Tuttle		Rena M. Twitchell	Alice F. Keyes Elmira H. Warren	Agnes Coffield Sylvia S. Oliver	Johning Mashin	Synthia Clay	Sylvia Harrington	Alma Heincomen	Tittle
	M	Elizab	Sophr	Alphr	Mary	Abbie	Henri		Rena	Alice	Agnes	Cotho	Cynthi	Sylvia	Alma	Ellinia
	Name of Pather.	John E. Joslin	George W. Whitehouse Sophronia Allen	Emil Froperzio Luther Beal Franklin Jones	Lewis Lane	Benjamin Guillow	Nathaniel Naramore John L. Perry George W. Todd		George E. Kingsbury	Karl B. Smith Richard A. Brown	Charles Riley Francis I Roderick	Tohn I I conced	Lucius Taft	I. Iesse L. Sargent	Martin Salminen	Homas Cantum
Place of Birth.	Mother.	Lancaster, Mass. England	Nova Scotia Cornish	Richmond Stoddard	Walpole		Richmond Warwick, Mass.		Keene	Warner Hudson, Mass.	Ireland Kenna W Va	Eciator VA	Marlboro	Woonsocket, R. I.		Winchester
Place o	Father.	Leominster, Ms England	Nova Scotia Somersworth	Richmond Marlow	Walpole		Richmond Athol, Mass. Hinsdale		Westmoreland	Royalston, Ms. Brattleboro, Vt	Ireland	i orugai	Marlboro	Franklin	Finland	Winchester
Sex and Cond'n	*.W,.M,.2	MM_	M N	o≥≥0	n	S.	MMM		××	~ _~	≥ v	_ 	S	>×	S	ū
Sex	Male or Female,	MM	FN	ZZZ;	Z	(1,	MAR	ı [II, [II,	F	ZZ	ᅜ	Z	Ē.	ĽΣ	드	W
	Flace of Birth.	5 Leominster, Mass. 6 England	Cape Breton Island Keene	7 14 Richmond 4 19 Marlow	Waipole	21 Gilsum	7 Richmond 4 Warwick, Mass. 2 Concord Mass.		Walpole 0 Keene	6 Royalston, Mass. 5 Brattleboro, Vt.	5 7 Barnard, Vt.	55 Commod V.	8 Marlboro	11 16 17 Shirley. Mass.	22 Keene	10 Flymouth, Conn.
نو ا	Days.		-	19	/7	21		W	0	15	~ 0	63	000	11 16 10 17	22	
Age.	Years.	9 11	59 63 4	81 7		3 11	51 7 7 7 7 7 7 7 7 7 7 7 7 7 7 7 7 7 7 7		23	18 0 53 3		20	82			
	Name and Surname of the Deceased.	lin	9	18 John S. C. Beal 8		Sept. 9 Tressie J. Guillow	Frank E. Naramore 7 James L. Perry 5 Nellie T. Whitney 7	27 Sarah J. Barnard 6.	1 Catherine Armstrong 8	4 Raymond W. Smith 17 Frank H. Brown 5	٠.			nt		_
 'цаз	Date of Des				1889	Sept. 9 T	Oct. 23 F	27 S	Nov. 2 W			10 W	# 14 H		" 19 L	7

*Single, married or widowed.

DEATHS REGISTERED IN THE CITY OF KEENE, N. H., FOT THE YEAR ENDING NOVEMBER 30, 1928.

Name and Surname of the Deceased. of the Deceased. of the Deceased. of the Deceased. of the Deceased. of the Deceased. of the Deceased. of the Deceased. of the Deceased. of the Deceased. of the Deceased. of the Deceased. Name of Father. Mother. Mother. Mother. Mother. Mother. Mother. Mother. Mother. Mother. Mother. Mother. Mother. Mother. Mother. Mother.	.431			Age.			Sex and Cond'n	and d'n		Place of Birth.		
Harper 51 1 25 Keene M M Keene	Date of Des	i o	Years.	Months.	Days.		Male or Female.	*.W ,.M ,.8		Mother.	Name of Father.	Maiden Name of Mother.
	ec. 23	Harper Woods	51	11	25 26 F	Хеепе	MM	Z	 Keene		Charles We	

I hereby certify that the foregoing transcript of births, marriages and deaths is correct, according to the best of my knowledge and belief.

FRANK H. WHITCOMB,

City Clerk.

Keene, N. H., December 1, 1928.

INDEX

Abatements, 1927 Poll Tax	425
Abatements, 1927 Tax	430
Altitudes	33
Assessors, Report of	406
Board of Health, Report of	455
Bridges	35
Bridges, Map with Location ofop	
Building, Inspector's Report of	460
Business Section, Illustrated Development of	6 9
Cemeteries, Superintendent's Report of	472
City Auditor, Report of	510
City Clerk, Report of	432
City Government	17
City of Keene, Map ofopp.	title
City Messenger, Report of	433
City Physician, Report of	454
City Solicitor, Report of	469
City Treasurer, Report of	350
Dinsmoor Woods and Faulkner & Colony gift, Map ofop	p. 29
Drain Department, Superintendent's Report of	395
Electric Lights	48
Finance Committee, Report of	187
Assets	246
Estimated Expenses for 1929	347
Expenditures	241
City Indebtedness	243
Water Works Indebtedness	244
Liabilities	247
Polls, Valuation and Taxes	346
Property Belonging to Keene Taxed in Roxbury, Nelson	
and Harrisville	342
Property Belonging to City	341
Recapitulation	239
Schedule of Trust Funds	323
Trust Funds	249
Trustees of Trust Funds, Report of	338
Fire Alarm, Superintendent's Report of	491

Fire Alarm Telegraph, Box Numbers
Fire Department, Apparatus and Equipment of 494
Fire Department, Box and Still Alarms answered 498
Fire Department, Chief Engineer's Report of
Fire Department, Personnel of
Health Officer, Report of
Highways, Table of 4:
Highways, Superintendent's Report of
Librarian, Report of
Mayor's Address
Meter Department, Report of
Ordinances and Joint Resolutions
Organization of City Government
Overseer of Poor, Report of
Parks, City Lands and Cemeteries, Area of
Parks, Commissioners Report of
Police Commissioners, Report of
Public Library, Trustees' Report of
Public Playground Director, Report of
Roads 4
Sealer of Weights and Measures, Report of 500
Schoolhouses and Lands, Value of, Area of Lots
School Storm Signals
Sewer Department, Superintendent's Report of
Street lights, map ofopp. 46
Symond's Fund, Trustees' Report of
Tax Assessment, 1928
Tax Assessment, 1874-1928
Tax Collector, Report of
Union School District, Bonded Indebtedness of
Union School District, Property of
Union School District Clerk, Report of
Vital Statistics
Water Department, Superintendent's Report of



City Clerk's Office

City of Keene, N. H., January 1, 1929.

To all persons having claims against the City:

All persons furnishing materials or service for the city should be careful to take the name of the persons ordering such materials or service, should inquire against what department the charge should be made, and when there are charges belonging to different departments separate bills should be made, including only charges belonging to each department. All bills must be approved by the person or committee authorizing the charges. Persons furnishing materials or service for the city may call for claims, which have been properly approved, and allowed by the Auditor, on Saturday afternoon and evening at the City Clerk's office, No. 3, City Hall.

Thank Ho, Whitcomb

City Clerk.