





1

*,* 

.

.

·

.

.

.



.

•

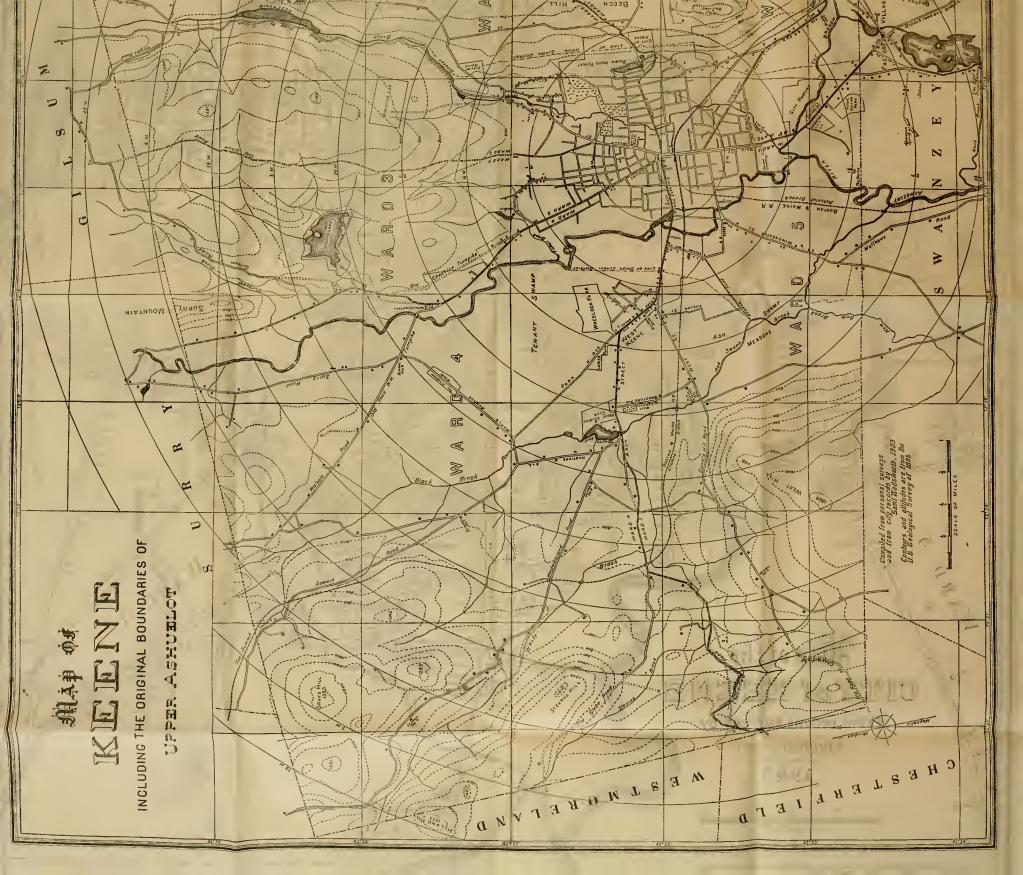


authing Roms.

MAYOR 1927









## FIFTY-FOURTH ANNUAL REPORT

OF THE

# CITY OF KEENE

CONTAINING

## INAUGURAL CEREMONIES

## ORDINANCES AND JOINT RESOLUTIONS

## PASSED BY THE CITY COUNCILS

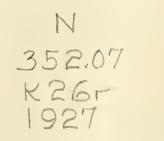
WITH

## REPORTS OF THE SEVERAL DEPARTMENTS

For 1927



KEENE, N. H. SENTINEL PRINTING COMPANY 1927



-

\*

·. •

## CITY GOVERNMENT

•

#### 04000

## ORGANIZATION OF CITY GOVERNMENT

Tuesday, January 4, 1927.

The members of the city government for the municipal year of 1927, having met for organization, agreeably to the provisions of the city charter, the convention was called to order by His Honor Mayor Jones at ten o'clock in the forenoon.

Hon. Philip H. Faulkner made the announcement that, Arthur R. Jones having been officially notified of his election to the office of mayor for the current municipal term, was present for the purpose of taking the oath of office. The oath of office was administered by Hon. Philip H. Faulkner, who introduced the Mayor to the aldermen and councilmen elect and to the citizens present.

After roll-call by the clerk, Mayor Jones administered the oath of office to the following named members of the board of aldermen and councilmen, to-wit:

#### BOARD OF ALDERMEN

Ward 1.—Forrest L. Carey.

Ward 2.—Verne C. Swan.

Ward 3.—Arthur T. Coogan.

- Ward 4.—Albert H. Chase.
- Ward 5.—Roger W. Goodnow.

#### BOARD OF COMMON COUNCIL

Ward 1.—Leon E. Beal. Charles R. Rodgers.

Calixte J. Chabott.

Ward 2.—Paul D. Minnick. Arthur E. Gorges. Walter L. Moore.

- Ward 3.—George F. Kingsbury. Charles H. Mason. William F. Barrett.
- Ward 4.—Frederick D. Mitchell. Joseph W. Neaves. Earl B. Spaulding.
- Ward 5.—Rupert E. Robinson. Joseph A. Barcomb. Joseph A. Dennis.

Prayer was offered by the Rev. Charles W. Frye.

Prayer offered by the Rev. Charles W. Frye at the inauguration of the City Government, 1927.

Almighty God, Everlasting Father of all mankind, and Supreme Ruler of the universe, we humbly bow as we stand in thy presence. We come before Thee with adoration and with praise and thanksgiving.

We thank Thee for this land of ours, with its civil and religious liberty. And we pray that Thou mayest give unto us a true sense of our privileges and responsibilities as a nation and a people.

We, also, thank Thee for this city of our love and our pride. We rejoice in her spacious beauty and in her busy ways of commerce: We thank Thee for her stores and shops where hand joins hand in toil. We thank Thee for her institutions where her men and women, her boys and girls learn to live aright, and to do aright. We thank Thee for her homes where heart joins heart for rest and love.

And now, we thank Thee for the privileges of our citizenship here. Help us to make good use of our franchise at all times. Grant that we may be law abiding men and women, and that we may give our support to those in office.

Now bless those who this hour are to take the oath of office. Be with them as they feel the burden of their offices; offices to which the people have elected them because of the trust they put in them. Grant unto them wisdom, patience, and courage. Grant them health that they may bring strength to their trusts. And may they be led to regard duty above ambition; integrity above office; and the good of all above personal advancement. May they be able to discern between good and evil, right and wrong, the true and the false, to the end that our city may be exalted in righteousness; and that the spirit of truth, liberty, and sacrifice may abound.

And now unto thee be given glory and honor forever.

Amen.

After the prayer Mayor Jones delivered his inaugural address. Frank H. Whitcomb was elected city clerk and Charles S. Wright city messenger, and the councils then adjourned until 7.30 o'clock.

At 7.30 o'clock in the evening the common council organized by the choice of Charles R. Rodgers as president and Harry E. Gale as clerk.

## THE MAYOR'S ADDRESS

Members of the City Councils and Fellow Citizens:

We are now to begin another year of the administration of our City Government.

It is not an easy task to do our whole duty. Each one of us engaged in his own business which constantly demands his attention, and finds it difficult and at times a sacrifice to give to the affairs the time and thought required; yet I want to commend you and all the departments of the city for the diligence displayed in the discharge of official duties and the manifest readiness with which these duties have been assumed.

I want to call your attention to the up-to-date, efficient manner in which the city records are kept and business transacted.

The method of the election of the City Treasurer is an excellent one, that is, by alternating with the election of the treasurer of the various banks. These men are rendering a service which is invaluable to their city.

#### FINANCE

During the past year the city has enjoyed a good, healthy growth: One hundred building permits for new homes were issued and in addition to this there has been a good number of smaller buildings erected for various purposes. We have had several substantial additions to our manufacturing plants.

This additional growth will increase the city valuation about one-half million dollars. With this new development, it does not seem as though it would be necessary for us to increase taxes for the coming year. We should be able to decrease either the valuations or the rate of taxes. However, we should not decrease to such a point that we would be unable to continue making permanent improvements such as have been made in the past. We should continue to develop highways and lay water and sewer mains in the newly developed sections of the city.

Owing to the fire at the Fire Station, it was necessary to increase the city's bonded indebtedness by a bond issue of \$25,000. With our small bonded indebtedness, we are in a very excellent financial condition and should remain so.

If we are eareful with our expenditures, we should be able to improve our city each year, and in the very near future continue building a certain amount of cement highway without increasing our taxes. It should not be necessary to issue bonds for this purpose.

I am convinced that with the amount of money the finance committee recommend raising, we can have our city compare very favorably with any city in the state, and make as fast progress as the tax payer desires.

During the past year we have increased our assets over liabilities about 15%. I urge you to continue this policy and if future city governments will continue this policy, it would be but a short time before we would not have to borrow money in anticipation of taxes and thereby save a large interest charge.

#### BUILDING INSPECTOR AND BUILDING CODE

There is manifest need of some re-adjustments in the ordinance relating to the duties of the building inspector and I think, some additional restriction.

His powers should be subject in cases of importance to the action of the City Councils. We cannot afford to take the necessary risk of fire and accident in having improper permits issued. The City Councils will not be free from just criticism when such permits are given and allowed to stand.

The ordinances relative to Fire Districts and Regulations

of Buildings should be taken up at once and carefully considered and such changes made as are found to be necessary in order to decrease the fire hazard and other dangers and so increase the protection to property and human life.

The ordinance should require among other things, that the building inspector should make three copies of his permit; one for the applicant, keeping one himself and leave one with the City Clerk for filing. The assessors need the information which these eopies in the City Clerk's office would furnish in ascertaining what new buildings or substantial additions constructed are subject to appraisal each year for the purpose of taxation.

#### HEALTH DEPARTMENT

The health of the entire population of the city during the past year has been good. The people are learning from year to year how to improve sanitary conditions and prevent disease. This is a field in which your moral support, as well as that of all our people can be of great help and I urge your interest.

There is a public demand for garbage disposal, and a publie comfort station. I urge you to give these serious thought.

### POLICE DEPARTMENT

This department particularly should have the whole-hearted ecoperation and support of every citizen in its effort to eliminate prevalent forms of crime among us.

We as citizens of Keene, have a greater responsibility than most eities as we have a State Normal School located here with more than five hundred young girls attending.

I especially urge, as a duty of every citizen of Keene, to assist in every reasonable way, our Police Department in their efforts to detect and punish the criminal and thereby make Keene freer from crime than any other city in the state.

#### ZONING

With the passing of the zoning ordinance, we have reached what might be called the third important step towards making

#### ANNUAL REPORT

our city the most attractive city in New England. The outstanding periods in the development of our city were when your forefathers with the vision of a beautiful city in 1736 widened Main Street to eight rods wide and planned our principal streets, there laying the foundation for what we have today. Then about 100 years ago the people set out elm trees that have grown to help in making this city the distinctive city that it is.

The people of Keene, like those of most other cities, have not had the vision of the early settlers when laying out new streets, just letting them become a network of streets, very narrow and often leading nowhere in particular.

With zoning and city planning, we have an opportunity to guide the future growth of the city, carrying out the ideals of the early settlers, making Keene a most ideal city.

As a city government, we should see that a reasonable number of young elm trees are planted each year in the newer parts of the city. But better still, the various civic organizations in the city could plant elm trees in the undeveloped districts and thereby pass on to their grandchildren a memorial that they always will be proud of, such a memorial as your forefathers gave you.

#### STREET DEPARTMENT

This department requires more thought and study than any other department in the city, as we expend about 60% of our income on the highways in one way or another.

We should continue the policy of the past year, that of improving the cross roads and side streets, particularly in the part of the city where there are so many new houses being built. I find that we have not been keeping pace with the growth of the city, having neglected to provide suitable walks and roads in these sections. We should adopt a policy of building highways and sidewalks as fast as these new sections of the city develope so as to encourage people to build and own their homes. 1.,

The services of an Engineer will be required in this department for the coming year as about 75% of the streets need surveying, bounds and grades established, so that the people in building will be able to grade their lawns and put walks at a grade that will be permanent. In the past we have neglected to do this and certain parts of our city have not developed as fast as they should. About 40% of the streets do not have established grades.

We have done considerable work the past year in the way of building new sidewalks and laying cement walks, having laid 3-4 mile of cement walks and used 50 carloads of trap rock dust for re-surfacing walks on more than 40 streets. There are five miles of walks needed on twenty different streets that do not have any walks at present. Also about six miles on thirty streets of present walks need a trap rock dust topping. We should plan to provide a portion of these this year. The finance committee have recommended a liberal sum for this purpose.

The Black Asphalt walks should be repaired by filling the depressions and re-surfacing.

I would not favor the construction of any further cement construction of highways until after we have improved the walks and side streets and cross roads.

The all the year use of the automobile, demands that we plow the snow from most of our highways.

We should continue with the oiling of our streets and extend this until we are oiling all of them.

#### FIRE DEPARTMENT

On March 14, 1926, we had the misfortune to have a fire at the Fire Station which damaged the building to such an extent that it was necessary to remodel the entire building. This has been done and a fireproof building is the result. It was possible, by utilizing waste space to make room for enough more pieces of apparatus to protect a city about double our population. With this new station, our modern equipment and the very efficient force under the able direction of the Chief and his assistants, we have a Fire Department that we can be justifiably proud of as their record as fire fighters will bear out.

#### WATER WORKS, DRAINS AND SEWER

This is one of the most important departments in the city as it has so much to do with the health and comfort of the entire population.

Our water system is one of the best. It should not be necessary to expend any large sums of money on improvements. The only development requiring a large amount of money will be laying water and sewer mains to Arlington in West Keene. I would recommend that this development extend over two or three years; then it can be paid from the income of this department and an issue of bonds thus be avoided. We should supply this section with water this year. This will take care of the sanitary condition. Then as soon as there are enough substantial houses built to warrant we should put in sewer mains.

During the past year this department laid 8,894 ft. of surface drains, mostly in sections of the city which have recently been built up. They also laid 7,904 ft. of sewer mains, a good part of this in sections of the city that have been neglected in the past. Sewers were laid in George and Sullivan Streets and 41 houses have been connected. The residents of these sections have been trying for the past 20 years to get sewers. This is a condition which the City Government should not allow to exist as it is in these congested and unsanitary parts of the city that epidemics start.

We should adopt a policy of extending water and sewer mains to sections of the city that are developing, that is, as soon as we are assured there will be building enough to warrant the expenditure.

#### COMMITTEES

Looking to the future development and advancement of our eity, I will recommend that committees be appointed to investigate and report at a joint meeting of the City Government on the advisability of adopting any or all of the following:

> Revision of Building Ordinance Garbage Collection Comfort Station Remodeling City Hall License and Fees for Busses Aviation Field Lot for New Cemetery

#### CONCLUSION

When we were elected to our various offices by the people of Keene, we were selected to look after their interests as a whole. In order to live up to our oath of office, our just duty is to serve all the people of the city; see that their money is spent in a way that they as a whole will derive the most benefit, forgetting our personal viewpoint, ever bearing in mind that we are servants of the people.

Our greatest satisfaction will not arise from any personal relation to the City Government, but in the consciousness that we have tried to serve all the inhabitants of our city with fidelity. Having done this, we can be measureably at peace with ourselves, and we trust with them.

ARTHUR R. JONES, Mayor.

## CITY GOVERNMENT KEENE, N. H.

#### 1927

#### MAYOR

#### ARTHUR R. JONES

#### CITY CLERK

#### FRANK H. WHITCOMB

#### BOARD OF ALDERMEN

Ward 1.—Forest L. Carey. Ward 2.—Verne C. Swan. Ward 3.—Arthur T. Coogan. Ward 4.—Albert H. Chase.

Wald 4.—Albert II. Chase.

Ward 5.-Roger W. Goodnow.

BOARD OF COMMON COUNCILMEN Ward 1.—Leon E. Beal. Charles R. Rodgers. (President) Calixte J. Chabott.

Ward 2.—Paul D. Minnick. Arthur E. Gorges. Walter L. Moore.

Ward 3.—George F. Kingsbury. Charles H. Mason. William F. Barrett. Ward 4.—Frederick D. Mitchell. Joseph W. Neaves. Earl B. Spaulding.

Ward 5.—Rupert E. Robinson. Joseph A. Barcomb. Joseph A. Dennis. Clerk—Harry E. Gale.

Persons furnishing materials or services for the city may call for claims, which have been properly approved, and allowed by the Auditor, on Saturday afternoon and evening, at the City Clerk's office, No. 3, City Hall.

#### JOINT STANDING COMMITTEES

Finance—Mayor Jones, Alderman Coogan. Councilmen Minnick and Neaves.

Schools—Alderman Carey, Councilmen Moore and Robinson.

Lands and Buildings—Alderman Swan, Councilmen Beal and Mitchell.

Bridges and Streets—Alderman Carey, Councilmen Mason and Dennis.

Burying Grounds—Alderman Swan, Councilmen Gorges and Neaves.

Fire Department—Alderman Chase, Councilmen Minnick and Chabott.

Street Lights—Alderman Goodnow, Councilmen Barrett and Spaulding.

Water Works, Sewers and Drains—Alderman Coogan, Councilmen Kingsbury and Barcomb.

Printing—Alderman Goodnow, Councilmen Moore and Mitchell.

Public Parks—Alderman Chase, Councilmen Gorges and Kingsbury.

#### ANNUAL REPORT

Engrossed Bills—Alderman Goodnow, Councilmen Chabbott and Barrett.

Police—Alderman Chase, Councilmen Spaulding and Robinson.

Public Library—Alderman Swan, Councilmen Beal and Barcomb.

## STANDING COMMITTEES BOARD OF ALDERMEN

Bills on Second Reading—Aldermen Chase, Swan and Carey.

Lieenses—Aldermen Swan, Carey and Chase.

Ladies Park Commissioners-Mayor Jones, Mrs. William H. Prentiss and Alderman Coogan.

Licensing Board-Mayor Jones, President Rodgers, Alderman Chase.

#### COMMON COUNCIL

City Hall—Mayor Jones, President Rodgers and City Messenger Wright.

Election and Returns—Councilmen Barrett, Spaulding and Moore.

Bills on Second Reading—Councilmen Minnick, Neaves and Robinson.

## CITY OFFICERS CITY AUDITOR WALTER M. HUBBARD

## CITY SOLICITOR ROY M. PICKARD

## CITY TREASURER WALTER R. PORTER

#### BOARD OF HEALTH

Paul F. Babbidge, John H. Simpson, Dr. Arthur A. Pratte.

CHIEF ENGINEER EUGENE B. RILEY

ASSISTANT ENGINEERS

John H. Simpson, Dennis J. Foley, Fred W. Towne.

SEALER OF WEIGHTS AND MEASURES EDWIN D. HAYWARD

> CITY MESSENGER CHARLES S. WRIGHT

JUSTICE OF MUNICIPAL COURT OF KEENE CHARLES A. MADDEN

CLERK OF THE MUNICIPAL COURT OF KEENE DON J. WILLIAMS

POLICE COMMISSIONERS

Wells R. Sargent, Chairman; Clarence A. Wright, Philip H. Faulkner, Clerk.

CHIEF OF POLICE WILLIAM H. PHILBRICK

CONSTABLES

William H. Philbrick, Walter A. Perry, Carl Swanstrom, Harry F. Buckminster, William J. Wheelock.

> CITY PHYSICIAN CHARLES S. WALKER

SEXTON CHARLES E. RODGERS\*

> OVERSEER OF POOR FRED C. NIMS

\*Died June 13, 1927.

#### ANNUAL REPORT

## SUPERINTENDENT OF CEMETERIES CHARLES E. RODGERS\*

## SUPERINTENDENT OF HIGHWAYS ARTHUR A. WALLACE

## SUPERINTENDENT OF WATER WORKS, SEWERS AND DRAINSPaul F. BabbidgeAssistant, John A. Denison

PARK COMMISSIONER ROBERT T. KINGSBURY

> LIBRARIAN MARY L. SAXTON

#### ASSISTANT LIBRARIANS

Maude H. Sherman, Lena C. Bishop, Theresa M. Proctor

TRUSTEES OF PUBLIC LIBRARY

Robert T. Kingsbury John J. Colony Herbert K. Faulkner Mary A. A. Prentiss Lucy J. Dickinson Carrie K. Hersey Fred E. Howe Ruth P. Huntress Augustus B. Palmer Kate L. Tilden Philip H. Faulkner Elizabeth S. Pressler

## HEALTH OFFICER FRED C. NIMS

BOARD OF EXAMINERS Clarence E. Stickney, City Physician Walker

ASSESSORS

Edwin D. Hayward, George H. Lesure, Ralph E. Proctor

## TAX COLLECTOR BERTRAM A. POWERS

\*Died June 13, 1927.

19

#### TRUSTEES OF TRUST FUNDS

Arthur L. Wright, 1927; Walter R. Porter, 1928; Wallace L. Mason, 1929.

#### POLICE OFFICERS

William H. Philbrick, Chief

Carl Swanstrom,

Harry F. Buckminster, William J. Wheelock, Walter A. Perry, Herbert J. Reed, William Cotter, Charles S. Wright, Frank C. Bishop, George C. Erwin, James M. Erwin, John H. Scripture, Charles W. Scripture, William J. Callahan, Everett N. Colby, Fred A. Ellis, B. L. Parkman, Harry B. Muchmore, John P. Flanagan, Guy F. Lombard,

Cornelius H. Donovan. George H. Seward, Elmer R. Ballou, Charles A. Spead, Walter M. Barnard, Arthur P. Dugan, Henry L. Barrett, Daniel M. Spaulding, Wilfred Croto, George S. Raymond, Humphrey O'Leary, Ormond D. Stone, Alfred R. Hebert, T. J. Locke, Fred H. Locke, Carl E. Randall, Fred S. Morse, William F. Barrett, Clarence E. Guillow.

RAILROAD POLICE HARRY B. MUCHMORE

#### SURVEYORS OF WOOD

John Rule, Henry L. Barrett, Fred S. Barker, Edward J. P. Olmstead, Adolphus M. Ross, Edmund H. Pitcher, James F. Cady, Leston M. Barrett, Alfred Kendall, George E. Newman, Jr., William J. Callahan, David H. Marcou, Frank D. Constine, Daniel M. Spaulding,

George W. Goodridge, Nathan A. Moultrop, Fred S. Rogers, Mark A. Mills,

1

Silas M. Spring, Edwin J. Chase, Otis W. Vose.

#### SURVEYORS OF LUMBER

Adolphus M. Ross, Milan H. Johnson, John Rule, Henry L. Barrett, Frank W. Smith, Fred S. Barker, Charles H. Mason, James F. Cady, Leston M. Barett, James P. Morse, Charles E. Rodgers, Angus E. Currie, Carl Ek, Harold A. Peart, Edward J. P. Olmstead, Alfred Kendall, George E. Newman, Jr., Herbert Warner, William J. Callahan, Ira White,

Elbridge H. Ingalls, Lewis T. Travis, Charles W. Boyd, George A. Ward, Fred A. Rogers, Frank D. Constine, Daniel M. Spaulding, George W. Goodridge, Max Thomas, Nathan A. Moultrop, Fred S. Rodgers, Mark A. Mills, Silas M. Spring, Edwin J. Chase, Otis W. Vose, Carl M. Lagerberg, Jr., Ralph W. Lane, John P. Sweeney, Antoine J. LaBounty, Burpee L. Hudson.

#### WEIGHERS

Herbert A. Woodward, Fred E. Lawrence, Everett N. Colby, Burtis L. Parkman, Edward H. Newell,

Wells R. Sargent, David H. Marcou, Eugene Desruisseau, Joseph Myers, George W. Rix.

#### FENCE VIEWERS

Edward H. Fletcher

Ralph E. Proctor

#### GAUGERS

Everett N. Colby

Edward H. Newell

## MUNICIPAL TELEPHONES

Keene, City of, City Clerk, 3 Washington50
Fire Station, Vernon23-22
Keene Public Library, 79 West
Police Station, 11 Washington
Supt. Streets, Office, Washington
Tax Collector, Office, 13 Washington
Water Works, P. F. Babbidge, Supt., Cen. Sq1053
Res. P. F. Babbidge, 70 Court
Res. Arthur A. Wallace, 81 Baker1442
Res. Charles S. Wright, 233 Roxbury1523-M
Res. Eugene B. Riley, 100 Blake1101-W
Res. Wm. H. Philbrick, 83 Elm
Res. F. H. Whitcomb, 171 West
Board of Health
Res. Fred C. Nims, 391 Court
Res. T. J. Locke
Incinerator

### WARD OFFICERS MODERATORS

- Ward 1.—Arthur A. Wallace.
- Ward 2.—Bertram A. Powers.
- Ward 3.-George F. Kingsbury.
- Ward 4.-Daniel M. Spaulding.
- Ward 5 .- John F. Shea.

### CLERKS

Ward 1.-William J. Callahan.

Ward 2.—Glen N. Rowell.

Ward 3. Leroy E. Fiske.

Ward 4.-Edwin D. Hayward.

Ward 5.—Joseph A. Barcomb.

SELECTMEN

- Ward 1.—Robert M. Clark. Albert C. Graves. Paul H. Joy.
- Ward 2.—Don J. Williams. Sidney J. Sawyer. Karl B. Greene.
- Ward 3.—Hervey J. Bemis. Orvis B. Fairbanks. William P. Baldwin.
- Ward 4.—Lewis H. Dean. Frank E. Chase. Wilder F. Gates.
- Ward 5.—Richard J. Keyes. Alexander S. Bruder. Paul L. Miner.

#### SUPERVISORS

- Ward 1.—Charles S. Wright.
- Ward 2.—Carlos L. Seavey.
- Ward 3.—Henry L. Barrett.
- Ward 4.—Charles A. Kingsbury.
- Ward 5.-Robert J. Patten.

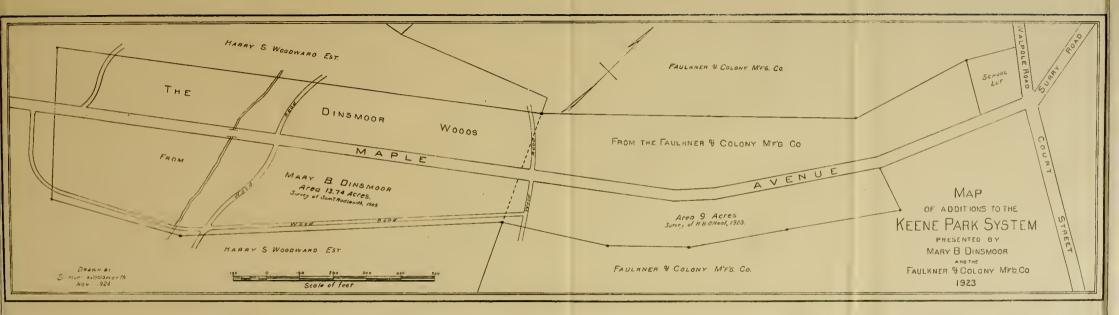
### BALLOT INSPECTORS

Appointed by the Board of Mayor and Aldermen

Ward 1.—Merrick S. Tibbetts.

Ethel B. Davis. Milan F. Jones. Joseph A. Ryan.

- Ward 2.—Theodore P. Barton. Verne C. Swan. George J. Bennett. Bernard J. Gilbo.
- Ward 3.—Mildred E. Kingsbury. John H. Fitzgerald. William T. Winn.
- Ward 4.—Daniel E. Hathorn. Thomas M. Aldrich. Edward J. Carr. William E. Sweeney.
- Ward 5.—Lula F. Lesure. Roger W. Goodnow. Thomas R. Pickett. Michael A. Holleran.





# AREA OF KEENE PUBLIC PARKS, CITY LANDS AND CEMETERIES

Ward 1,	2,810	acres
Ward 2,	5,275	6.6
Ward 3,	2,310	6 6
Ward 4,	8,780	6 6
Ward 5,	4,510	66
Total area of Keene, 37 sq. miles,	23,685	acres
PARKS AND CITY LANDS		
Wheelock Park, original gift, ward 4,	23.97	acres
Wheelock Park, addition, ward 4,	15.35	"
Ladies' Wildwood Park, ward 4,	12.25	"
Robin Hood Forest, ward 2,	83.	66
City Park, ward 2,	16.15	66
Children's Wood, ward 2,	12.	66
Minister Lot, ward 2,	55.50	66
Central Park, ward 3,	.40	66
Ashuelot Park, ward 5,	1.	66
Faulkner & Colony, ward 4,	7.50	66
Dinsmoor Woods, ward 4,	13.	66
Fuller Park, ward 2,	3.82	" "
Total parks,	243.94	acres
City Pasture, Richards & Woodward Lot, ward 1,	80.40	acres
Sylvan Lake Lot, ward 3,	73.97	" "
Stone Crusher Lot, ward 2,	14.37	66
Brooks Land, Beech Hill,	1.	66
Drummer Land, ward 3,	135.	66
Roux Gravel Bank, ward 3,	2.95	66

Lane Lot, ward 5, estimated,	30.00 acres
Merchant Gravel Bank, ward 2,	.90 ''
Fairfield Land, ward 1,	18.60 ''
Russell and Tucker Lands, Chesterfield road,	.50 ''
Total city lands,	357.69 acres
CEMETERIES	
Woodland, East, ward 2,	26.10 acres
Woodland, West, ward 2,	12.25 ''
Greenlawn, ward 2,	8. ''
Washington, ward 2,	1.68 ''
North, ward 4, estimated,	.75 ''
West Keene, ward 5,	2.63 ''
West Hill, ward 4, estimated,	.25 ''
Ash Swamp, ward 5, estimated,	.10 ''
Catholic, East of Main street, ward 1,	6.25 ''
Catholic, West of Main street, ward 5,	12.85 ''
Total cemeteries,	70.90 acres

## LENGTH AND WIDTH

Greatest length of Keene, east and west,	8.163	miles
Greatest width of Keene, north and south,	6.562	6 6

## AREA OF KEENE, N. H., BY WARDS, WITH AREA OF PARKS AND CEMETERIES

			-	Acreage
	Ward Total Area	Parks	Cemeteries	Remaining
-	1, 2,810 acres		6 acres	2,804
6	2, 5,275 acres	170.47 acres	48 acres	5,056.53
	3, 2,310 acres	.40 acres		$2,\!309.6$
4	4, 8,780 acres	51.57 acres	1 acre	8,727
ļ	5, 4,510 acres	1.	16 acres	$4,\!494$
-		·····		
	23,685 acres	223.44 acres	71 acres	$23,\!390.78$

 $\mathbf{26}$ 

## RELATIVE AREA OF LAND AND DATER IN THE CITY OF KEENE

Ward	Land	Water	Total
1,	2,773 acres	37 acres	2,810 acres
2,	5,208 acres	67 acres	5,275 acres
3,	2,255 acres	55 acres	2,310 acres
4,	8,693 acres	87 acres	8,780 acres
5,	4,471 acres	39 acres	4,510 acres
Total,	23,400 acres	285 acres	23,685 acres
	POPUL	ATION	
	1900	1910	1920
Ward 1		2,898	3,305
Ward 2		1,971	2,203
Ward 3		1,974	2,122
Ward 4		1,526	1,675
Ward 5		1,699	1,905
	9,165	10,068	11,210

## APPROXIMATE AREA OF LAND OF THE CITY OF KEENE IN NELSON AND ROXBURY

Land around Echo lake, including water, Nelson,	77	acres
Land around Echo lake, including water, Roxbury,	785	6.6
Cota farm,	160	6 6
Buckminster lot,	60	6 6
Munsell lot,	30	6 6
Sipson lot,	1	66
French land,	11	66
Mark land,	79	66
Story land,	<b>1</b> 40	66
Kirk land,	18	66

Woodward farm and lands,	118 acres
Cass quarry and other lands,	72 ''
Thayer land,	100 ''
Total,	1,651 acres

In addition to the above the city owns and controls the stone and quarry rights on about 125 acres of land.

Area of Echo lake,	140 acres
Area of Goose pond and lot,	74 ''
Area of Goose pond and islands,	521/2"
DISTRIBUTION OF THE POPULATION OF KEE	NE (CITY
PROPER) AS INDICATED BY DWELLINGS	

CORDING TO THE MAP OF KEENE, CORRECTED TO NOVEMBER, 1920

(Each tenement that has a separate number is counted as one dwelling.)

In the northeast quarter, north of Roxbury street and	
east of the center of Main street, produced north-	
erly,	637
Northwest quarter, north of West street and west of line	
as above,	562
Southeast quarter, south of Roxbury street and east of	
Main,	585
Southwest quarter, south of West street and west of	
Main,	371
Total number,	2,155
	1 100
North of the center line of West and Roxbury streets,	1,199
South of same,	956

East of the center line of Main street, produced as above, 1,122 West of the same, 933

Ward 1, to limits of the map,	585
Ward 2, to limits of the map,	473
Ward 3, to limits of the map,	447
Ward 4, to limits of the map,	279
Ward 5, to limits of the map,	371

The center of population as indicated above has moved southerly and is now near the northwest corner of the High School lot on Washington street.

# ALTITUDES, KEENE AND ROXBURY ABOVE SEA LEVEL

On line of Water Works:

Eeho lake,	1,321	feet
Upper dam, Roaring brook,	991	66
Lower dam,	738	66
Beech hill, over pipe,	866	66
Sylvan lake,	640	66
Oetagon reservoir,	640	66
Beech hill reservoir,	597	66
Railroad erossing, Main street,	483	66

High lands in Roxbury:

Bassett hill,	1,639 feet
Banks hill,	1,561 ''
Parker hill,	1,630 ''
Horse hill,	1,530 ''
Bald hill,	1,581 ''

High lands around Keene: Beech hill, at Horatian tower, Beech hill, north part, Floor of Horatian tower,

Hyland Hill, in Westmoreland, near town line,	1,525 feet
West hill, north peak,	1,168 ''
West hill, south peak,	1,366 ''
Stearns hill,	1,310 ''
Gray's hill,	1,385 ''
In north woods,	1,251 ''
Surry mountain, near town line,	1,000 ''
Surry summit, railroad,	830 ''

## LENGTH OF PAVEMENTS IN THE CITY OF KEENE

Granite bloek,	470 feet	.09 miles
Cement,	4,270 ''	.81 ''
Macadam,	35,450 ''	6.71 ''
Bituminous maeadam,	12,012 ''	2.28 ''
Brick,	3,300 ''	.64 ''
Total pavements,	55,502 feet	10.53 miles
Length of tar concrete sidewalks, Length of eement concrete	41,000 feet	7.78 miles
sidewalks,	23,759 ''	4.41 ''

## LENGTH OF ROADS IN KEENE

Including the roads in use at the present time, as well as the old main roads that are but little used, but not discontinued.

Total length of roads,	54.96 miles
Total length of streets,	44.37 ''
Total length of highways,	99.33 miles

For a brief history of the highways of Keene see City Report of 1919, page 47.



30	
Hyla	
Wes	
Wes	
Stea	
Gra	13 1 5
In n Sur:	
Sur.	
Ι	
Gra	See Let 1
Cen	
Mac Bitı	
Brie	
	1 0
Lan	
Len Len	
LUI	
the	
ued Tot	
Tot	
	and the second s
рот	
1.0.	

A LIST OF BRIDGES AND LARGE CULVERTS IN KEENE WITH LOCATION, METHOD AND DATE OF CONSTRUCTION

(Numbers refer to location on accompanying map.)

	1			
No.	Stream	Location	Method of Construction	Date
Ļ	The Branch	Main street	Stone arch, four arches About 1840	1840
2.	Beaver brook	Main street	Concrete, encased I beams	1914
e	Ashuelot river	Appleton street	Wood (Discontinued as a public	
		1	highway) About 1820	1820
4.	Ashuelot river	Winchester street	Steel truss and beams, concrete floor	1910
ы. О	Ashuelot river	Island street	Steel truss and beams, concrete floor	1921
6.	Ashuelot river	West street	Iron truss and beams, plank floor	1900
7.	City ditch	Pearl street	Concrete culvert	1921
8	Ash Swamp ditch	Winchester street	Reinforced concrete	1910
9.	Ash Swamp ditch	Winchester street	Steel tubes and concrete	1910
10.	Ash Swamp brook	Winchester street	Steel beams and arehes, concrete floor	1910
11.	Ditch	Winchester street	48-inch steel tube and concrete	1908
12.	Ash Swamp brook	Winehester, old road	Concrete, encased I beams	1915
13.	Ash Swamp brook	Meadow road	Wood	
14.	Ash Swamp brook	Old Meadow road	Wood	
15.	White brook	West street	Concrete, encased I beams	1915
16.	Small brook	West hill base road	Wood	
17.		West hill base road	Wood	

ANNUAL REPORT

			nare
Small brook	Old Chesterfield road Swanzey hill road	Wood	
White brook	Whiteomb's mills r'd	Concrete, encased I beams	1921
White brook	Arch street	Concrete, encased I beams	1915
Stearns brook	Pemberton road	Wood (discontinued)	
Stearns brook	Chesterfield road	Concrete, encased I beams	1915
Small brook	Chesterfield road	Concrete, encased I beams	1915
Stearns brook	Grimes road	Wood	
Small brook	Grimes road	Wood	
	Chesterfield road	Refers to six stone culverts	
Small brook	Stearns or Glebe road	Wood	
White brook	Old town farm road	Wood	
Over railroad	Westmoreland road	Wood truss, built and maintained by the	by the
		R. R. Co.	
Black brook	Arch street	Concrete, encased I beams	1915
Black brook	Arch street	Steel beam, concrete floor	1915
Black brook	Summit road	Reinforced concrete T. beam	1920
<b>Dickinson brook</b>	Summit road	Reinforced concrete slab	1918
Black brook	Wyman road	Reinforced concrete slab	1915
Dry bridge	Court street	Concrete, encased I beams	1915
Ashuelot river	Court street	Stone arch, two arches	About 1840
Darling brook	Surry west road	Stone culvert	

				* 1 1			U UIUI					00
Date.	1921	1915 1915	1915	1911				1911	1911	1922	1916	
Method of Construction.	Stone culvert Reinforeed conercte Wood	Concrete, encased I beams Concrete, encased I beams	Tile pipe and concrete Reinforced concrete slab	Double concrete culvert	ower Wood	mid-Wood	tpper Wood	West side road, FallReinforced concrete T. Beams hill	West side road, near Reinforced concrete T. Beams Concord road	Reinforced concrete slab	near Reinforced concrete slab	Wood
Location.	Darling road Surry east road Goose pond road	Surry east road Sullivan road	Sullivan road Sullivan road	West side road	Belvedere road, lower Wood bridge	Belvedere road, mid-Wood dle bridge	Belvedere road, upper Wood bridge	West side road, hill	West side road, 1 Concord road	Concord road	Concord road, <sup>1</sup> Nurse road	Sullivan road
Stream.	Darling brook Goose pond brook Goose pond brook	Sturtevant brook Beaver brook	Ditch Wilder brook	Wilder brook	Wilder brook	Wilder brook	Wilder brook	Beaver brook	Beaver brook	Beaver brook	Small brook	Ferry brook
No.	39. 40. 41.	42. 43.	44. 45.	46.	47.	48.	49.	50.	51.		53.	54.

.

ANNUAL REPORT

Date.	1916 1907	1908 1924 1916	1908	1908 1907 1907	1914	1900	1909 1915
Method of Construction.	Wood Concrete, encased I beams Steel truss and beams, wood floor Steel truss and beams, wood floor. Main-	tained by Keene and Roxbury jointly 3' x 6' concrete, reinforced H. Reinforced concrete slab	Steel truss and beams, plank floor Steel truss and beams, plank floor. Built and maintained by the town of Rox-	bury Steel truss and beams, wood floor near Reinforced concrete slab	South Concrete, encased I beams	Marlboro road, South Iron truss and beams, plank floor Keene	Steel beams and arches, concrete floor Stone. Maintained by D. R. & F. A. Cole Concrete, encased I beams
Location.	Ferry brook road Concord road Eveleth road Branch road	Concord road Branch road near H. W. Nims	Roxbury middle road Roxbury road	Branch road Marlboro road, near	town line Marlboro road, South Keene	Marlboro road, South Keene	Swanzey Factory r'd Swanzey Factory r'd Baker street
Stream.	Ferry brook Ferry brook North Branch North Branch	Estey brook Small brook	North branch North branch	East branch Small brook	Tail race	The Branch	Tail race Tail race Beaver brook
No.	55. 56. 57.	59. 60.	61. 62.	63. 64.	65.	66.	67. 68. 69.

34

CITY OF KEENE

Date.	1913	1914	1923	1922	1914	1922	1923	1922	1903		1901	1922		1915		1909		1902	
Method of Construction.	Concrete, encased I beams	w oou Reinforeed concrete slab	Reinforced concrete beams and slab	Reinforced concrete slab	Concrete, encased I beams	Reinforced concrete slab	Reinforced concrete beams and slab	Reinforced concrete slab	Steel beams, concrete floor		Steel beams, concrete floor	Reinforeed concrete slab	Stone	Concrete, encased I beams	Stone	30-inch steel pipe and concrete	Stone	48-inch iron pipe and earth fill	
Location.	eet	Victoria street	Water street	Ilarrison street	Church street (	Roxbury street	Spring street	Deaver street	Woodland cemetery S	foot bridge	Woodland eemetery S	George street	George street S	Giffin street (	Giffin street S	Elm street	Elm street S	Court street 4	
Stream.	Beaver brook	Reservoir brook	Beaver brook	Beaver brook	Beaver brook	Beaver brook	Beaver brook	Beaver brook	Beaver brook		Beaver brook	Beaver brook	Tail race	Beaver brook	Canal	Fisher b'k Branch	Same brook	Fisher brook	
No.	70.	72.	73.	74.	75.	76.	77.	78.	79.		80.	81.	89. 19	S3.	84.	85.	36.	87.	

## RECAPITULATION

Method of Construction.	No. of each
Stone arch,	2
Other stone bridges,	12
Steel truss, concrete floor,	2
Steel truss, plank floor,	6
Steel and tile pipes and concrete,	5
All concrete and steel,	44
All wood,	18
*Total,	89

\*Number 27 refers to 5 extra culverts.

## TOWN LINE PERAMBULATIONS, 1927 AND EACH SEVEN YEARS THEREAFTER.

Number of stone posts on the main roads,21Number of monuments, consisting of a stake with stones<br/>around it, that have to be found, renewed and marked, 126

# A TABLE OF THE LENGTHS OF THE STREETS AND ROADS OF KEENE

Taken from actual measurement, recorded lavouts and other available data, and including all public streets laid out, and all private ways used for public travel.

CITY STREETS.	
Name of Street	No. of Feet
Adams,	1,426
Allen court,	1,300
Appian Way,	1,048
Appleton, about,	1,900
Arch, to Westmoreland road,	4,570
Armory,	1,535
Ashuelot,	1,173
Ashuelot court,	360
Avon,	641
Baker,	2,530
Baldwin,	398
Barcomb,	431
Barker,	421
Beaver,	2,750
Beech,	745
Blake,	1,133
Blossom,	495
Boston place,	212
Bridge court,	278
Brook,	640
Bruder,	630
Butler court,	1,055
Carpenter,	1,089
Carroll,	2,058
Castle,	953
Cemetery,	208

Name of Street	No. of Feet
Central avenue,	317
Central square, about	650
Center,	378
Chestnut,	386
Church,	2,925
Colony Court,	431
Colorado,	1,032
Commercial,	510
Congress,	1,428
Coolidge,	454
Cottage,	570
Court, to Holbrook road,	10,573
Crescent,	847
Cross,	1,460
Crossfield,	183
Damon Court,	410
Dartmouth,	486
Davis,	1,581
Douglass,	1,093
Dover,	837
Duffy Court,	165
Dunbar,	995
Eastern avenue,	3,231
Edgewood avenue,	1,309
Edwards,	568
Elliot,	530
Ellis court,	490
Elm,	7,484
Emerald,	1,415
Fairfield court,	255
Fairmount,	359
Fairview,	996
Federal,	188
Forest,	1,390
Foster,	1,030

Name of Street	No. of Feet
Foundry, about	500
Fowler,	478
Franklin,	926
Gardner,	426
Gates,	552
George,	2,107
Giffin,	808
Gilsum, to house 252,	3,050
Grandview,	568
Grant,	957
Green,	412
Green court,	140
Greenlawn,	361
Greenwood avenue,	2,675
Greenwood court,	140
Grove,	905
Gurnsey,	495
Hardy Court,	456
Harrison,	740
Hart place,	300
High,	1,737
Hooper,	600
Howard,	1,897
Howard court,	340
Hyde,	741
Hyde Extension,	285
Island,	2,012
Jennison,	365
June street,	583
Kelleher,	879
Kenworth avenue,	1,100
Kingsbury,	487
Knight, about,	1,950
Lamson,	427
Laurel,	897

.

Name of Street	No. of Feet
Leverett,	753
Linden,	261
Lincoln, North,	3,344
Lincoln, South,	1,983
Lynwood avenue,	1,223
Madison,	1,010
Main, to Swanzey line,	9,720
Maple,	467
Marlboro, to house 702, South Keene,	11,150
Martin,	750
May,	325
McKinley,	1,215
Mechanic,	822
Middle,	398
Monadnock,	606
Monadnock court,	158
Myrtle,	826
Mystic place,	220
Nelson,	930
Ninety-third,	283
North,	2,236
Norway avenue,	330
Oak,	471
Page,	988
Park,	578
Park avenue, to Wheelock park,	2,405
Pearl,	4,038
Perham,	435
Pine,	620
Pine avenue,	1,770
Pitcher, to north line of railroad land,	780
Pleasant,	444
Portland,	577
Probate,	665
Proctor court,	485

ANNUAL REPORT	41
1 at second to Bring	· · · · ·
Name of Street	No. of Feet
Prospect,	850
Putnam,	298
Railroad,	1,289
Railroad square, to St. James street,	400
Ralston,	941
Reservoir,	990
Richardson court,	574
Ridgewood avenue,	407
River,	1,697
Riverton,	493
Roosevelt,	461
Roxbury, to junction with Water street,	4,600
Roxbury court,	302
Rule,	2,184
Russell,	1,893
School,	1,830
South,	766
Spring,	1,125
Spruce,	1,605
St. James,	268
Sullivan,	2,369
Summer,	706
Taylor,	520
Terrace,	1,135
Tiffin,	214
Towns,	228
Union,	1,133
Valley,	1,097
Vernon,	534
Victoria,	866
Walker,	260
Washington, to Beaver brook bridge,	6,872 660
Washington avenue, Waten to impetion with Barbury street	
Water, to junction with Roxbury street,	4,800
Wells,	165

Name of Street	No. of Feet
West, to Blossom street,	7,055
	1,245
Wheelock,	,
Wilber,	1,342
Wilcox,	352
Wilder, about,	900
Wilford,	421
Willow,	827
Willow Court,	206
Wilson,	1,217
Winchester,	8,900
Winchester court,	545
Winter,	894
Woodburn,	1,190
Woodbury,	1,663
Wright,	561
Wyman Way,	1,007
Total length 234 309 feet or 44 37 miles	

Total length, 234,309 feet, or 44.37 miles.

## LENGTH OF ROADS IN KEENE

Including the roads in use at the present time, as well as the old main roads that are but little used, but have not been discontinued.

Roads	Length in Rods
Bradford avenue,	210
Branch, length of road in Keene,	475
Chapman,	560
Chesterfield,	1,020
Concord,	1,105
Daniels hill,	124
Darling,	85
Dort,	147
Eveleth,	53
Felt,	141
Gilsum, hill road,	530
Gilsum, old road,	1,006
Gilsum, brook road,	<b>1,</b> 090
Goose pond,	51

ANNUAL REPORT	43
Roads Length i	n Rods
Graves,	130
Hastings avenue,	206
Maple avenue,	353
Marlboro, from South Keene,	416
Matthews,	77
Meadow roads, including Pitcher street from the rail-	
road and the road leading from Pearl street,	433
Nims,	450
Nurse,	456
Roxbury, south road from the junction of Water street,	460
Roxbury, middle road,	460
Silent Way, to end of layout,	19
South Keene Depot,	37
Sullivan, from Concord road,	321
Sullivan, west branch,	175
Sullivan, Sawyer road,	21
Sullivan, brook road,	244
Surry, east road,	690
Surry, west road,	525
Swanzey, from Main street,	23
Swanzey Factory, to town line,	145
Thompson, Aaron road,	100
Towns, Samuel road,	68
Town farm,	140
Walpole, from Court street,	983
West hill, base,	425
Westmoreland, Grimes to the D. B. Stearns place,	265
Westmoreland, old or Hurricane,	1,333
Westmoreland, summit,	1,200
Whitcomb's mills,	210
Wilder,	164
Wyman,	462
Total length of roads, 17,588 rods, or 54.96 miles	
Total length of streets, 44.37 miles	
Total length of highways, 99.33 miles	

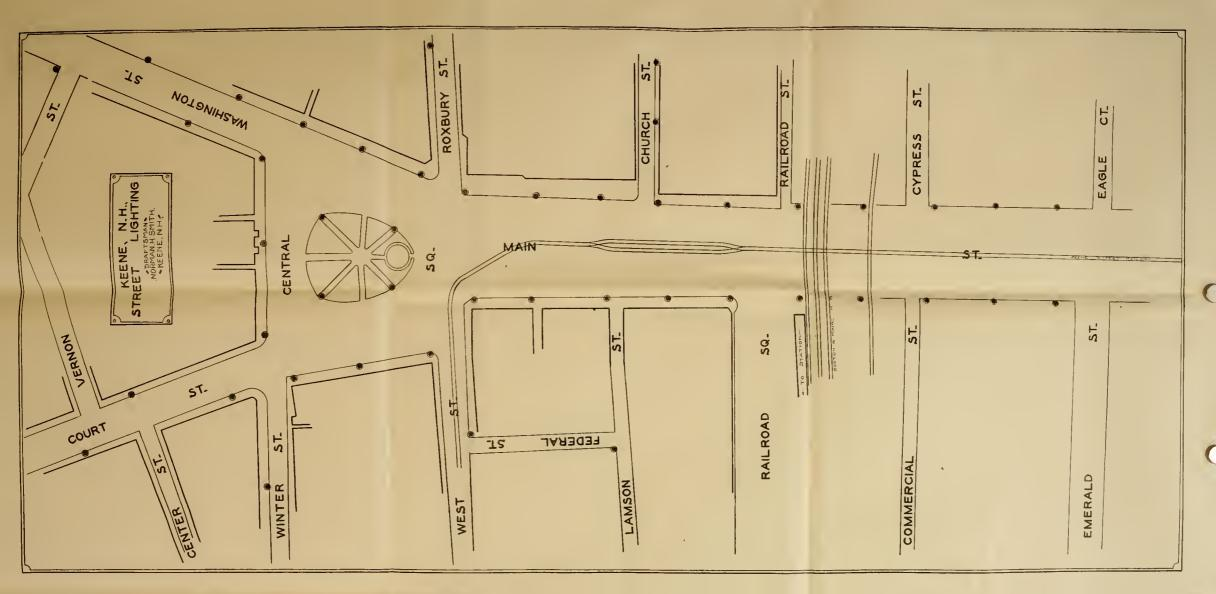
## ELECTRIC LIGHTS

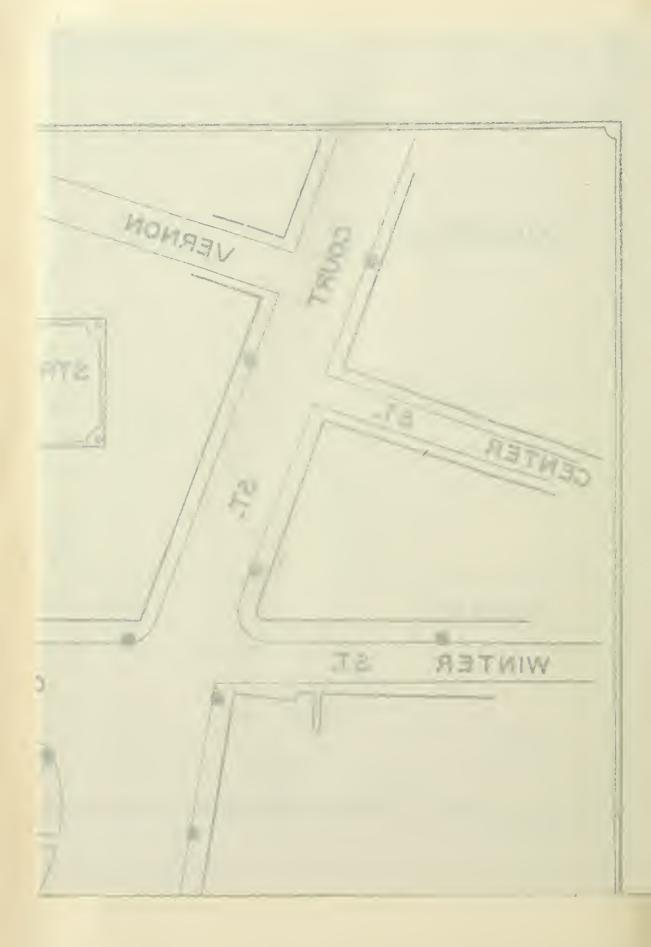
The Keene Gas and Electric Company, now has 605 incandescent, and 45 ornamental lights located in the City of Keene.

LOCATIONS OF 60 CANDLEPOWER LIGHTS

December 1, 1927

Adams St. opposite 31 Adams, cor. Elliot-W-267. Adams St. opposite No. 61-W-266. Adams St. opposite No. 79, cor. Gates-W-264. Adams St. opposite No. 111, cor. Monadnock-W-263. Allen Ct. opposite No. 15-W-152. Allen Court opposite No. 30. Appleton St. opposite No. 26-W-239. Appian Way opposite No. 72-W-220. Appian Way opposite No. 30-W-221. Arch St. opposite No. 8-W-67. Arch St. opposite No. 18-W-68. Arch St. opposite No. 34-W-69. Arch St., opposite No. 42. Arch St., opposite No. 49-W-70. Arch St. opposite No. 62, cor. Bradford-W-71. Arch St. opposite No. 77-W-72. Arch St. opposite No. 91-W-73. Armory St. opposite No. 137-W-165. Armory St. opposite No. 43, cor. Spruce-W-160. Armory St. opposite No. 93, cor. North-W-164. Ashuelot St. opposite No. 99, cor. Park-W-96. Ashuelot St. opposite No. 30-W-94. Ashuelot St. opposite No. 51-W-95. Avon St. 1st light—W-356. Avon St. 2nd light-W-355.





Baker and Dartmouth—W-360. Baker St. opposite No. 153-W-359. Baker St. opposite No. 57, cor. Adams-W-262. Baker St. opposite No. 217, cor. Congress-W-282. Baker St. opposite No. 28-W-261. Baker St. opposite No. 114, cor. Kelleher-W-278. Baldwin St. eorner Armory St. Barker and Putnam St.—W-357. Beaver St. opposite No. 13-E-116. Beaver St. opposite No. 38, cor. Page-E-115. Beaver St. opposite No. 59, cor. Brook-E-114. Beaver St. opposite No. 77, cor. Damon ct.-E-112. Beaver St. opposite No. 98, cor. Franklin-E-110. Beaver St. opposite No. 120, eor. Dover-E-109. Beaver St. opposite No. 149, cor. Beech-E-106. Beaver St. opposite No. 181, cor. Douglass-E-104. Beaver St. opposite No. 205, cor. Grant-E-101. Beaver St. opposite No. 235, cor. N. Lineoln-E-99. Beaver St. opposite No. 264, cor. Oak-E-100. Beech St. opposite No. 51-E-107. Beech St. opposite No. 18-E-108. Blake St. opposite No. 37-W-217. Blake St. opposite No. 96. Blossom St. eor. Ridgwood ave. Boston Place opposite No. 14-W-368. Brook St. opposite No. 21-E-119. Brook St. opposite No. 46-E-118. Bruder Ct. opposite No. 19. Butler Ct. opposite No. 60-W-8. Butler Ct. opposite No. 39-W-7. Butler Ct. opposite No. 96-W-365. Carroll St. opposite No. 22-E-191. Carroll St. opposite No. 47, cor. High-E-185. Carroll St. opposite No. 74-E-186. Carroll St. opposite No. 112-E-187.

Carroll St. opposite No. 155, cor. Spruce-W-162.

- Carroll St., corner North.
- Carpenter St. opposite No. 48, cor. Kingsbury-E-24.
- Carpenter St. opposite No. 78, cor. Fowler-E-23.
- Castle St. opposite No. 43, cor. River-W-99.
- Castle St. opposite No. 77, cor. Barker-W-97.
- Castle St. opposite Colorado St.
- Centre St. opposite No. 23-W-180.
- Chestnut St. opposite No. 26.
- Church St. opposite No. 41, cor. Wells-E-60.
- Church St., opposite No. 56.
- Church St. opposite No. 71-E-61.
- Church St. opposite No. 97, cor. Norway Ave.-E-63.
- Church St. opposite No. 121-E-50.
- Church St. opposite No. 135, cor. Harrison-E-49.
- Church St. opposite No. 170, cor. Gurnsey-E-48.
- (hurch St. opposite No. 202, cor. Edwards-E-47.
- Church St. opposite No. 226-E-46.
- (hurch St. opposite No. 263, cor. Valley-E-41.
- Church St. opposite No. 245, cor. Probate-E-45.
- Church St. opposite No. 289-E-40.
- Coolidge St. opposite No. 21-E-193.
- Colorado St. opposite No. 17-W-104.
- Colorado St. opposite No. 39-W-103.
- Colorado St. opposite No. 64-W-102.
- Colorado St. opposite No. 88, cor. Park-W-101.
- Colony Court opposite No. 28-E-262.
- Congress St. Narrow Web-W-361.
- Congress St. Morgan Mfg. Co.-W-362.
- Congress St. opposite No. 33-W-281.
- Congress St. opposite No. 71-W-280.
- Cottage St. opposite No. 22-E-149.
- Cottage St. opposite No. 51-E-150.
- Court St. opposite No. 49-W-178.
- Court St. opposite No. 65-W-176.
- Court St. opposite No. 81-W-175.
- Court St. opposite No. 91-W-174.

Court St. opposite No. 110-W-173. Court St. opposite No. 122-W-171. Court St. opposite No. 137-W-123. Court St. opposite No. 151-W-124. Court St. opposite No. 161-W-125. Court St. opposite No. 180-W-126. Court St. opposite No. 197-W-127. Court St. opposite No. 209-W-128. Court St. opposite No. 234--W-129. Court St. opposite No. 248-W-130. Court St. opposite No. 272-W-131. Court St. opposite No. 289-W-363. Court St. at Watering trough-W-343. Court St. opposite No. 306-W-136. Court St. opposite No. 327-W-137. Court St. opposite No. 350-W-138. Court St. opposite No. 374-W-140. Court St. opposite No. 622-W-154. Court St. opposite No. 644-W-155. Court St. opposite No. 600-W-153. Court St. opposite No. 394-W-143. Court St. opposite No. 416-W-144. Court St. opposite No. 454-W-145. Court St. opposite No. 480-W-146. Court St. opposite No. 504-W-147. Court St. opposite No. 533-W-148. Court St. opposite No. 555-W-149. Court St. opposite No. 572-W-150. Court St. opposite No. 583-W-151. Crescent St. opposite No. 8-W-31. Crescent St. opposite No. 43-W-370. Cross St. opposite No. 124-E-200. Cross St. opposite No. 82-E-197. Cross St. opposite No. 57—E-196. Cross St. opposite No. 40-E-194. Cross St. opposite No. 21-E-136.

- Damon Ct. opposite No. 27-E-113.
- Dartmouth St. opposite No. 11-W-283.
- Dartmouth St. opposite No. 23-W-351.
- Davis St. at B. & M. Crossing-W-344.
- Davis St. opposite No. 83, cor. Blake-W-213.
- Davis St. opposite No. 53, cor. Wilson-W-214.
- Davis St. opposite No. 29-W-215.
- Davis St. near Main—E-2.
- Davis St. opposite No. 107, cor. Wilcox Terrace-W-212.
- Douglass St. opposite No. 15-E-88.
- Douglass St., opposite No. 41-E-89.
- Douglass St. opposite No. 89-E-105.
- Dover St. opposite No. 25-E-82.
- Dover St. opposite No. 62-E-83.
- Dunbar St. opposite No. 144 Main St.-E-15.
- Dunbar St. opposite No. 18-E-14.
- Dunbar St. opposite No. 40-E-13.
- Dunbar St. opposite No. 52-E-12.
- Dunbar St. opposite No. 78, cor. Crossfield-E-11.
- Dunbar St. opposite No. 94-E-10.
- Eastern Ave. opposite No. 31.
- Eastern Ave. opposite No. 57-E-32.
- Eastern Ave. opposite No. 90-E-33.
- Eastern Ave. opposite No. 129-E-264.
- Eastern Ave. opposite No. 143-E-265.
- Eastern Ave. opposite No. 152-E-266.
- Eastern Ave. opposite No. 170-E-267.
- Eastern Ave. opposite No. 182-W-309.
- Edgewood Ave. opposite No. 14-W-256.
- Edwards St. opposite No. 36.
- Elliot St. opposite No. 11-W-223.
- Elliot St. opposite No. 31-W-268.
- Ellis Ct. opposite No. 29-E-253.
- Elm St. opposite No. 29-E-208.
- Elm St. opposite No. 74-E-201.
- Elm St. opposite No. 99-E-198.

Elm St. opposite No. 147, cor. High-E-190. Elm St. opposite No. 126-E-199. Elm St. opposite No. 172. Elm St. opposite No. 193—E-189. Elm St. opposite No. 347-W-167. Elm St. opposite No. 309, cor. North-W-166. Elm St. opposite No. 257, cor. Spruce-W-161. Elm St. opposite No. 443—W-170. Elm St. opposite No. 429-W-169. Elm St. opposite No. 414---W-168. Elm St. opposite No. 225-E-188. Elm St. opposite No. 468-W-374. Elm St. opposite No. 535-W-375. Elm St. opposite No. 583-W-376. Emerald St .opposite No. 7-W-203. Emerald St. opposite No. 32-W-206. Emerald St. opposite No. 53, cor. Wilson-W-207. Emerald St. opposite No. 74-W-209. Emerald St. opposite No. 105-W-210. Emerald St. opposite No. 125-W-211. Emerald St. opposite No. 142-W-2. Fairfield Ct. opposite No. 17. Fairview St. opposite No. 22-W-82. Forest St. opposite No. 58, cor. Chestnut-W-157. Forest St. corner Baldwin. Forest St. opposite No. 97-W-159. Forest St. opposite No. 29-W-156. Foster St. opposite No. 28-W-312. Foster St., opposite No. 71. Franklin St. opposite No. 60-E-78. Franklin St. opposite No. 28, cor. Spring-E-97. Gardner St. opposite No. 20-W-311. Gates St. opposite No. 21-W-265. George St. opposite No. 44-E-156. George St. opposite No. 92, cor. Knight-E-157.

George St. opposite No. 134, eor. Sullivan-E-158.

George St. opposite North Lineoln-E-159. Giffin St. opposite No. 21, cor. Knight-E-160. Gilsum St. opposite No. 12-E-143. Gilsum St. opposite No. 46-E-144. Gilsum St. opposite No. 74-E-174. Gilsum St. opposite No. 108-E-175. Gilsum St. opposite No. 154-E-176. Gilsum St. opposite No. 202-E-177. Gilsum St. Corner Woodbury St.-E-251. Grant St. opposite No. 21-E-103. Grant St. opposite No. 45-E-102. Green St. opposite No. 18-E-204. Greenlawn St. opposite No. 33-E-139. Greenlawn St., between School Buildings. Grove St. opposite No. 76-W-313. Grove St., at No. 51. Grove St. opposite No. 39-W-314. Gurnsey St. opposite No. 20. Hardy Court opposite No. 28. Harrison St. opposite No. 21-E-77. High St. opposite No. 21-E-135. High St. opposite No. 47, eor. Howard-E-183. High St. opposite No. 73-E-184. High St. opposite No. 152-W-187. Hooper St. cor. Cady St.-W-372. Howard St. opposite No. 19-E-192. Howard St. opposite No. 82, eor. Maple-E-180. Howard St. opposite No. 160, eor. Spruee-E-178. Howard St. opposite No. 124-E-179. Hyde St. opposite No. 47, eor. Wyman way. Island St. at Bridge opposite No. 171-W-32. Island St. opposite No. 136-W-33. Island St. opposite No. 116-W-34. Island St. opposite No. 25-W-37. Island St. opposite No. 84-W-35. Island St. opposite W-36 at B. & M. R. R. crossing.

Jennison St. opposite Gardner-W-312. Keene City Clock No. 1—E-230. Keene City Clock No. 2-E-231. Keene City Clock No. 3-E-232. Keene City Clock No. 4-E-233. Kelleher St. opposite No. 34-W-276. Kelleher St. opposite No. 58, cor. Monadnock-W-277. Knight St. opposite No. 28. Laurel St. opposite No. 65-W-358. Leverett St. opposite No. 42-W-100. Leverett St. opposite No. 16-W-352. Madison St. opposite No. 50, cor. Appian way-W-219. Madison St. opposite No. 29-W-218. Main St. by Catholic cemetery--W-251. Main St. pole No. 106-W-250. Main St. pole No. 109-W-249. Main St. pole No. 112-W-248. Main St. by Branch bridge-W-247. Main St. opposite No. 549-W-252. Main St. opposite No. 609-W-253. Main St. opposite No. 540-W-246. Main St. opposite No. 576-W-254. Main St. opposite No. 643, cor. Edgewood Ave.—W-255. Main St. opposite No. 679-W-259. Main St. opposite No. 695-W-260. Main St. opposite No. 522-W-245. Main St. by Beaver Brook bridge No. 495-W-244. Main St. opposite No. 459-W-243. Main St. opposite No. 441-W-242. Main St. opposite No. 419-W-241. Main St. opposite No. 410-W-240. Main St. opposite No. 400, cor. Appleton-W-238. Main St. opposite No. 392, cor. Baker-W-237. Main St. opposite No. 383-W-236. Main St. opposite No. 380-W-235. Main St. opposite No. 365-W-234.

- Main St. opposite No. 358-W-233.
- Main St. opposite No. 349, cor. Bruder Ct.-W-232.
- Main St. opposite No. 340-W-231.
- Main St. opposite No. 331, cor. Gates-W-230.
- Main St. opposite No. 324-W-228.
- Main St. opposite No. 305-W-227.
- Main St. opposite No. 298, opp. Hospital-W-226.
- Main St. opposite No. 284, cor. Elliot-W-224.
- Main St. opposite No. 273-W-222.
- Main St. opposite No. 266, cor. Proctor Ct.-W-332.
- Main St. opposite No. 260-W-331.
- Main St. opposite No. 246-W-330.
- Main St. opposite No. 238-W-329.
- Main St. opposite No. 232-W-328.
- Main St. opposite No. 222-W-326.
- Main St. opposite No. 174-E-242.
- Main St. opposite No. 161, cor. Water-E-241.
- Main St. opposite No. 156, cor. Davis-E-240.
- Main St. opposite No. 143, cor. Dunbar-E-239.
- Main St. opposite No. 134-E-238.
- Main St. opposite No. 121, cor. Emerald-W-201.
- Marlboro St. opposite No. 551-W-301.
- Marlboro St. opposite No. 543-W-300.
- Marlboro St. opposite No. 531-W-299.
- Marlboro St. opposite No. 511-W-298.
- Marlboro St. opposite No. 505-W-297.
- Marlboro St. opposite No. 497-W-296.
- Marlboro St. opposite No. 483-W-295.
- Marlboro St. opposite No. 472-W-294.
- Marlboro St. opposite No. 456-W-293.
- Marlboro St. opposite No. 444, cor. Eastern Ave.-W-292.
- Marlboro St. opposite No. 434-W-291.
- Marlboro St. opposite No. 425-W-290.
- Marlboro St. opposite No. 398-W-289.
- Marlboro St. opposite No. 364, cor. Martin-W-288.
- Marlboro St. opposite No. 340, cor. Prescott-W-287.

Marlboro St. opposite No. 296-W-286. Marlboro St. opposite No. 275-W-285. Marlboro St. opposite No. 249, cor. Laurel-W-284. Marlboro St. opposite No. 216, at Bridge-W-279. Marlboro St. opposite No. 187, cor. Kelleher-W-275. Marlboro St. opposite No. 160, cor. Jennison-W-274. Marlboro St. opposite No. 142-W-270. Marlboro St. opposite No. 120-W-269. Marlboro St. opposite No. 95, cor. Adams & Grove-W-317. Marlboro St. opposite No. 80, cor. Willow-W-318. Marlboro St. opposite No. 59-W-319. Marlboro St. opposite No. 47-W-320. Marlboro St. opposite No. 20-W-321. Marlboro St. opposite No. 12-W-322. Marlboro St. opposite No. 569-W-302. Marlboro St. opposite No. 601-W-303. Marlboro St. opposite No. 637-W-304. Marlboro St. near Branch bridge-W-305. Marlboro St. opposite No. 666-W-306. Marlboro St. opposite No. 678-W-307. Marlboro St. opposite No. 698-W-308. Martin St. opposite No. 29-W-371. Maple St. opposite No. 11-E-181. McKinley St. opposite No. 28, cor. Fairview-W-83. McKinley St. opposite No. 20-W-84. Mechanic St. opposite No. 67-W-177. Mechanic St. opposite No. 51-E-207. Mechanic St. opposite No. 29-E-206. Mechanic St. opposite No. 10-E-209. Middle St. opposite No. 17, cor. Centre-W-181. Monadnock St., cor. South. Myrtle St. opposite No. 37-W-315. Myrtle St. at Foster St.-W-316. North Lincoln St. opposite No. 24-E-98. North Lincoln St. opposite No. 115-E-243. North St. opposite No. 186-W-141.

- North St. opposite No. 168-W-142.
- Norway Ave. opposite Overall Shop—E-213.
- Page St. opposite No. 29-E-117.
- Page St. opposite No. 58-E-140.
- Park Ave. opposite No. 5, eor. West-W-54.
- Park Ave. opposite No. 10, cor. Burr Ave.-W-55.
- Park Ave. opposite No. 20-W-56.
- Park Ave. opposite No. 25-W-57.
- Park Ave. opposite No. 35, eor. Russell-W-58.
- Park Ave. opposite No. 42-W-59.
- Park Ave. opposite No. 49, eor. Pine Ave.-W-60.
- Park Ave. opposite No. 63-W-61.
- Park Ave. opposite No. 74-W-62.
- Park Ave. opposite No. 84, eor. Areh-W-63.
- Park Ave. at Wheeloek Park—W-64.
- Park Ave. at Ladies' Park-W-65.
- Park Ave. beyond Ladies' Park-W-66.
- Park Ave., beyond W-66.
- Park Ave., eor Arlington.
- Park Ave., eor Stanhope St.
- Park St. opposite No. 26, cor. Wilder-W-93.
- Pearl St. opposite No. 30-W-113.
- Pearl St. opposite No. 78, at R. R.-W-114.
- Pearl St. opposite No. 113-W-115.
- Pearl St. opposite No. 162-W-116.
- Pearl St. near No. 210-W-30.
- Pearl St. opposite No. 235-W-29.
- Pearl St. opposite No. 266, cor. Creseent-W-28.
- Pearl St. opposite No. 315, eor. Wood—W-27.
- Pearl St. opposite No. 339, eor. Wagner-W-364.
- Pearl St. opposite No. 351-W-26.
- Pearl St. corner Island.
- Pine St. opposite No. 33-E-195.
- Pine Ave. opposite No. 16, eor. Wheeloek-W-75.
- Pine Ave. opposite No. 17—W-76.

Pine Ave. opposite No. 29-W-77. Pine Ave. opposite No. 45-W-78. Pleasant St. opposite No. 28-E-205. Portland St., corner Woodburn. Portland St. corner River. Probate St. opposite No. 32-E-260. Proctor Ct. opposite No. 29-W-333. Prospect St. opposite No. 25-W-139. Prospect St. opposite No. 39-W-369. Prospect St. opposite No. 65, cor. Forest-W-163. Ralston St. opposite No. 57-W-4. Ralston St. opposite No. 29, cor. Davis-W-3 Railroad St. opposite No. 110 yard, cor. Harrison-E-54. Railroad St. opposite No. 110 office-E-53. Railroad St. opposite No. 92, cor. 93d-E-52. Railroad St. opposite No. 61-E-57. Railroad St. opposite No. 48-E-58. Railroad Sq. Abbott Grocery-W-194. Rear city hall—E-212. Rear Water Works Office-E-214. Richardson Ct. opposite No. 29-W-117. River and Leverett Sts. opposite No. 49-W-98. River and Putnam Sts.-W-354. River St. opposite No. 65-W-378. Riverton St. opposite No. 1-W-257. Riverton St. opposite No. 15, cor. Kenworth Ave.-W-258. Roosevelt St., cor. Fairview St. Roxbury Court opposite No. 27. Roxbury St. opposite No. 324, cor. Oak-E-94. Roxbury St. opposite No. 299, cor. N. Lincoln-E-91. Roxbury St. opposite No. 270, cor. Grant-E-90. Roxbury St. opposite No. 248, cor. Douglass-E-87. Roxbury St. opposite No. 229, cor. Probate-E-86. Roxbury St. opposite No. 212, cor. Beech-E-85. Roxbury St. opposite No. 200, cor. Edwards-E-84.

- Roxbury St. opposite No. 179, cor. Dover-E-81.
- Roxbury St. opposite No. 163, eor. Gurnsey-E-80.
- Roxbury St. opposite No. 147, eor. Franklin-E-79.
- Roxbury St. opposite No. 130, cor. Harrison-E-76.
- Roxbury St. opposite No. 87, cor. Norway Ave. & Roxbury Ct. ---E-74.
- Roxbury St. opposite No. 337, cor. Terraee-E-258.
- Roxbury St. opposite No. 369, eor. Reservoir-E-95.
- Roxbury St. opposite No. 403-E-96.
- Roxbury St. opposite No. 115-E-75.
- Roxbury St. opposite No. 65-E-73.
- Roxbury St. opposite No. 43-E-72.
- Rule St. opposite No. 11--E-254.
- Rule St. opposite No. 37-E-255.
- Russell St. opposite No. 58, eor. Roosevelt—W-80.
- Russell St. opposite No. 41-W-79.
- Russell St. opposite No. 17, cor. McKinley-W-74.
- School St. opposite No. 155-W-122.
- School St. opposite No. 142, cor. Leverett-W-121.
- School St. opposite No. 128-W-120.
- School St. opposite No. 102, cor. Castle-W-119.
- School St. opposite No. 73, eor. Summer-W-111.
- School St. opposite No. 54-W-110.
- School St. opposite No. 27, cor. Winter-W-108.
- South St. opposite No. 23-W-271.
- South St. opposite No. 45-W-272.
- So. Lineoln St. opposite No. 25-E-92.
- So. Lincoln St. opposite No. 60-E-93.
- So. Lincoln St. opposite No. 82, eor. Church-E-39.
- So. Lineoln St. opposite No. 103-E-37.
- So. Lineoln St. opposite No. 139-E-35.
- So. Lincoln St. opposite No. 171-E-34.
- St. James St. opposite No. 25, at R. R. (siding)-E-225.
- Sullivan and Giffin Sts.—E-161.
- Sullivan St. opposite No. 31-E-244.

Sullivan St. opposite No. 54-E-162. Sullivan St. opposite No. 77-E-163. Sullivan corner Concord Road-E-256. Summer St. opposite No. 21. Summer St. opposite No. 33, cor. Middle-W-182. Summer St. opposite No. 53-W-112. Spring St. opposite No. 47, cor. Town-E-121. Spring St. opposite No. 26-E-124. Spring St. opposite No. 77-E-120. Spruce St. opposite No. 153-W-348. Taylor St. opposite No. 26-E-123. Taylor St. opposite No. 42, cor. Town-E-122. Terrace St. opposite No. 53-E-182. Union St. opposite No. 29-E-135. Union St. opposite No. 54-E-203. Union St. opposite No. 79, cor. Elm-E-202. Union St. opposite No. 95-W-172. Valley St. opposite No. 76, cor. Fowler-E-44. Valley St. opposite No. 48, cor. Kingsbury-E-43. Valley St. opposite No. 19-E-42. Vernon St. opposite No. 12-E-215. Vernon St. opposite No. 23, cor. Elm-E-216. Vernon St. rear Fire Station-E-218. Vernon St. opposite No. 39-E-219. Washington Ave. opposite No. 41-E-173. Washington St. opposite No. 573, cor. Concord-E-164. Washington St. opposite No. 562-E-165. Washington St. opposite No. 546-E-166. Washington St. opposite No. 531-E-167. Washington St. opposite No. 519-E-168. Washington St. opposite No. 503-E-169. Washington St. opposite No. 490-E-170. Washington St. opposite No. 469, cor. Giffin-E-171. Washington St. opposite No. 443-E-172. Washington St. opposite No. 421, cor. George-E-155.

Washington St. opposite No. 391, cor. Wright-E-154.

Washington St. opposite No. 385-E-153.

Washington St. opposite No. 348, cor. Washington Ave.-E-152.

Washington St. opposite No. 323-E-148.

Washington St. opposite No. 301-E-147.

Washington St. opposite No. 281-E-146.

Washington St. opposite No. 273, cor. Maple & Cottage-E-145.

Washington St. opposite No. 257-E-142.

Washington St. opposite No. 242-E-141.

Washington St. opposite No. 224, cor. High & Greenlawn— E-138.

Washington St. opposite No. 203-E-137.

Washington St. opposite No. 190, eor. Cross-E-134.

Washington St. opposite No. 168-E-133.

Washington St. opposite No. 155, eor. Pine-E-132.

Washington St. opposite No. 140, eor. Union-E-131.

Washington St. opposite No. 124, cor. Beaver-E-130.

Washington St. opposite No. 106-E-129.

Washington St. opposite No. 90, eor. Mechanic-E-128.

Washington St. opposite No. 79, cor. Taylor-E-127.

Washington St. opposite No. 64-E-126.

Washington St. opposite No. 54, cor. Spring-E-125.

Water St. opposite No. 331, cor. Eastern Ave.-E-29.

Water St. opposite No. 309, cor. S. Lineoln-E-28.

Water St. opposite No. 284, eor. Fairfield Ct.-E-27.

Water St. opposite No. 256, cor. Valley-E-26.

Water St. opposite No. 224-E-25.

Water St. opposite No. 206, eor. Carpenter-E-22.

Water St. opposite No. 181-E-21.

Water St. opposite No. 151, at R. R.-E-20.

Water St. opposite No. 141, at R. R. erossing-E-19.

Water St. opposite No. 131, at R. R.-E-18.

Water St. opposite No. 109, cor. Grove-E-17.

Water St. opposite No. 87-E-16.

Water St. opposite No. 63, eor. Willow-E-7.

- Water St. opposite No. 32-E-5.
- Water St. opposite No. 21-E-4.
- Water St. opposite No. 7, cor. Main-E-6.
- Water St. opposite No. 354, cor. Wilber-E-30.
- West St. opposite No. 37-E-226.
- West St. opposite No. 52, eor. St. James-E-223.
- West St. opposite No. 63—E-222.
- West St. opposite No. 78-E-221.
- West St. opposite No. 86-E-220.
- West St. opposite No. 100-W-190.
- West St. opposite No. 111, cor. School-W-107.
- West St. opposite No. 129-W-345.
- West St. opposite No. 136, cor. Colorado-W-106.
- West St. opposite No. 151-W-105.
- West St. opposite No. 159, eor. Wilder-W-89.
- West St. opposite No. 171-W-88.
- West St. opposite No. 191-W-87.
- West St. opposite No. 194-W-118.
- West St. opposite No. 209, eor. Ashuelot-W-86.
- West St. opposite No. 219, opposite (F. & C.) Woolen Mill-W-85.
- West St. opposite No. 254, cor. Island-W-90.
- West St. opposite No. 281-W-38.
- West St. opposite No. 293-W-39.
- West St. opposite No. 322-W-40.
- West St. opposite No. 335, eor. Riehardson Ct.-W-41.
- West St. opposite No. 366, eor. Pearl-W-42.
- West St. opposite No. 382-W-43.
- West St. opposite No. 424, cor. Avon-W-44.
- West St. opposite No. 465-W-45.
- West St. opposite No. 481-W-46.
- West St. opposite No. 507, cor. Fenway Rd.-W-47.
- West St. opposite No. 539-W-49.
- West St. opposite No. 532-W-48.
- West St. opposite No. 545, cor. McKinley-W-50.

- West St. opposite No. 563-W-51.
- West St. opposite No. 569-W-52.
- West St. opposite No. 586, cor. May & Pitcher-W-53.
- West St. opposite No. 600, cor. Blossom-W-373.
- Wilcox Terrace opposite No. 24-W-367.
- Wilder St. opposite No. 32-W-91.
- Wilder St. opposite No. 64-W-92.
- Wilford St. opposite No. 22-E-151.
- Wilford St. opposite No. 40, cor. Greenwood-E-252.
- Willow St. opposite No. 38-E-9.
- Willow St. opposite No. 19, cor. Willow Ct.-E-8.
- Willow St. opposite No. 58-E-257.
- Willow Court opposite No. 19.
- Wilson St. opposite No. 6-W-208.
- Wilson St. opposite No. 91-W-216.
- Winchester St. opposite No. 9-W-334.
- Winchester St. opposite No. 27-W-335.
- Winchester St. opposite No. 51, cor. Wilson-W-336.
- Winchester St. opposite No. 81, cor. Blake-W-337.
- Winchester St. opposite No. 107, cor. Madison-W-338.
- Winchester St. opposite No. 136, cor. Ralston-W-5.
- Winchester St. opposite No. 153, cor. Butler Ct.-W-6.
- Winchester St. opposite No. 176, at R. R.-W-9.
- Winchester St. opposite No. 204, cor. Winchester Ct.-W-12.
- Winchester St. opposite No. 232-W-13.
- Winchester St. opposite No. 332-W-16.
- Winchester St. opposite No. 343-W-17.
- Winchester St. opposite No. 275-W-14.
- Winchester St. opposite No. 297-W-15.
- Winchester St. opposite No. 363-W-18.
- Winchester St. opposite No. 391-W-19.
- Winchester St. opposite No. 411-W-20.
- Winchester St. opposite No. 429-W-21.
- Winchester St. opposite No. 451-W-22.
- Winchester St. opposite No. 471-W-23.

Winchester St. opposite No. 489-W-24. Winchester St. opposite No. 513-W-25. Winchester Ct. opposite No. 20-W-10. Winchester St. opposite No. 42-W-11. Wilber St. opposite No. 18. Wilber St. opposite No. 31-E-38. Wilber St. opposite No. 53-E-263. Wilber St. opposite No. 97-E-31. Winter St. opposite No. 67-W-184. Winter St. opposite No. 45, cor. Middle-W-183. Woodburn St. opposite No. 21. Woodburn St. opposite No. 75-W-134. Woodburn St., corner Linden-W-133. Woodburn St. corner Perham St.-W-353. Woodbury St. opposite No. 22-E-246 1st. Woodbury St. opposite No. 36-E-250 2nd. Wright St. opposite No. 26. Wyman Way opposite No. 28.

Total number 609.

## LOCATION OF 250 CANDLEPOWER LIGHTS

Railroad St. opposite No. 18.

Main St. opposite No. 289 (Hospital Entrance).

Total number 2.

## LOCATION OF 600 CANDLEPOWER LIGHTS

1 Man in

Federal St. corner Lamson. Main St. north corner Marlboro St. Main St. south corner Marlboro St. Main St. near Catholic Church.

Total number 4.

## LOCATION OF 1000 CANDLEPOWER LIGHTS

Court St., 3 posts. Washington St., 4 posts. West St., corner Federal, 1 post. Church St., 2 brackets. Roxbury St., 1 bracket. Winter St., 1 bracket.

Total number, 8 posts, 4 brackets.

## LOCATION OF 1500 CANDLEPOWER LIGHTS

Central Square, 9 posts. Common, 4 posts. Main St., 20 posts.

Total number, 33.

Total number of lights-all sizes-660.

.

ANNUAL REPORT

# ORDINANCES and JOINT RESOLUTIONS

.

.

۰ .

•

.

## ORDINANCES AND JOINT RESOLUTIONS

## CITY OF KEENE

In the year of our Lord one thousand nine hundred and twenty-seven

Keene, N. H., Nov. 30, 1926. To the City Councils of the City of Keene N. H.

We the undersigned desire to present to the City of Keene, N. H., in trust forever the sum of one hundred dollars (\$100), the income to be used annually for the care of our eemetery lot in Woodland Cemetery. Section 13th, where Mr. and Mrs. Charles Davis, Herbert Davis, and others are buried. We would respectfully ask the acceptance of this sum by the City.

We are prepared to pay this sum upon notice of acceptance by the City Councils.

> ETHEL B. DAVIS, Admx. Est. Herbert A. Davis and Alvin W. Davis.

## A JOINT RESOLUTION relating to the Herbert A. Davis Cemetery Fund.

Resolved by the City Councils of the City of Keene, as follows:

That the City of Keene, by its councils, hereby accepts the Herbert A. Davis Cemetery Fund of one hundred dollars, in trust, however, the income only to be used in the care of the Davis Cemetery lot in Woodland Cemetery. The city clerk shall receipt for the fund and it shall be invested by the Trustees of Trust Funds, according to law.

Passed Dec. 2, 1926.

A JOINT RESOLUTION relating to Street Lights.

Resolved by the City Councils of Keene, as follows:

That a street light be installed on Castle Street and a street light on Wyman Way as recommended by the committee. Passed Dec. 16, 1926.

A JOINT RESOLUTION relating to Regular Meetings.

Resolved by the City Councils of the City of Keene, as follows:

That the City Councils meet on the first and third Thursdays of each month, at 7.30 o'clock, p. m., for the transaction of general business.

Passed Jan. 4, 1927.

Keene, N. H., January 4, 1927.

To the City Councils:

The undersigned desires to give to the City of Keene, in trust, however, the sum of Two Hundred Dollars (\$200.00), to be known as the Albert W. Green Cemetery Fund, the income only to be used in the care of Lot No. 190, South Avenue, Greenlawn Cemetery.

I am ready to pay over said fund, when notified of its acceptanee on the part of the City of Keene.

NINA G. BEVERSTOCK.

A JOINT RESOLUTION relating to the Albert W. Green Cemetery Fund.

Resolved by the City Councils of the City of Keene, as follows:

That the City of Keene, by its councils, hereby accepts the Albert W. Green Cemetery Fund of two hundred dollars, in trust, however, the income only to be used in the care of Lot No. 190, South Avenue Greenlawn Cemetery. The City Clerk shall receipt for said fund, which shall be invested by the Trustees of Trust Funds according to law.

Passed Jan. 6, 1927.

Keene, N. H., Jan. 3, 1927.

To the City Counils:

The undersigned desires in behalf of Mrs. Addie E. Thomas to offer the City of Keene, in trust. however, the sum of one hundred dollars, the income only to be used in the care of the Lot numbered Twenty Seven in Greenlawn Cemetery.

FRED D. HEMENWAY,

Agent.

A JOINT RESOLUTION relating to the Addie E. Thomas Cemetery Fund.

Resolved by the City Councils of the City of Keene, as follows:

That the City of Keene, by its councils, hereby accepts the Addie E. Thomas Cemetery Fund of one hundred dollars in trust, however, the income only to be used in the care of Lot No. 27, Greenlawn Cemetery. The City Clerk shall receipt for said fund, which shall be invested by the Trustees of Trust Funds, according to law.

Passed Jan. 6, 1927.

AN ORDINANCE amending Chapter VIII, City Ordinances.

Be it ordained by the City Councils of the City of Keene, as follows:

Section 9. The limits of the fire precinct hereby constituted shall be as follows:

1. Beginning at the eorner of Main and Water; thence on Water to Grove; thence on Grove to Myrtle; thence on Myrtle to Beaver Brook; thenee to a small brook near the southerly line of the Kingsbury Manufacturing Company land; thenee easterly across the Boston & Maine Railroad to Victoria

Street; thence northerly on Victoria Street to Water Street; thence westerly on Water to Carpenter; thence northerly on Carpenter to Church; thence westerly on Church to Beaver Brook; thence northerly on Beaver Brook to Roxbury Street; thence westerly on Roxbury to Roxbury Court; thence northerly on Roxbury Court and in a continuation thereof to Spring; thence westerly on Spring to Washington; thence northerly on Washington to Mechanic; thence on Mechanic to Pleasant; thence northerly on Pleasant Street to the north boundary line of the Impervious Package Company; thence westerly to Elm; thence southerly on Elm to Mechanic; thence westerly on Mcchanie; thence westerly on Mechanic to Court; thence southerly on Court to Summer; thence westerly on Summer to Middle; thence southerly on Middle and on the west line of land of F. A. Carpenter to West Street; thence across West Street to a stone post about S0 feet westerly of the west line of St. James Street; thence southerly from this post to the north line of the right of way of the Boston & Maine Railroad; thence westerly thereon to the canal; thence southerly thereon to Winchester Street; thence easterly thereon to Ralston Street; thence northerly thereon to Davis Street; thence easterly thereon to Main Street and to the point of beginning.

2. All ordinances or parts of ordinances inconsistent herewith shall be repealed.

Passed Jan. 20, 1927.

AN ORDINANCE amending Chapter XXVII, City Ordinances.

Be it ordained by the City Councils of the City of Keene, as follows:

That the last paragraph of Section 2, Chapter XXVII of the revised City Ordinances of November 20, 1924 be changed to read as follows:

"Said sealer of weights and measures shall receive in full for his services, and all duties connected with his office, the

68

sum of five hundred dollars per year, to be paid in equal quarterly payments."

Passed Jan. 20, 1927.

## Copy

"13. To the association or corporation owning or having the management of the cemetery known as Green Lawn Cemetery in Keene, New Hampshire, in which the cemetery lot known as the Pike and Sawyer lot is located, I give two hundred (200) dollars, the income of the same to be used for the perpetual care of said Pike and Sawyer lot."

(Will of Emma F. Low).

## A JOINT RESOLUTION relating to the Emma F. Low Cemetery Fund.

Resolved by the City Councils of the City of Keene, as follows:

That the City of Keene, by its councils, hereby accepts the Emma F. Low Cemetery Fund of Two Hundred Dollars, in trust, however, the income only to be used in the care of the Pike and Sawyer Lot in Greenlawn Cemetery. The city clerk shall receipt for said fund, which shall be invested by the Trustees of Trust Funds according to law.

Passed Jan. 20, 1927.

A JOINT RESOLUTION relating to a Temporary Loan.

Resolved by the City Councils of the City of Keene, as follows:

That for the purpose of paying such claims against the City of Keene as may fall due during the current municipal term, The Joint Standing Committee on Finance and the City Treasurer of said city be and hereby are authorized and empowered to make such temporary loans, from time to time, for the use of said city of sums not exceeding in the aggregate the amount of One Hundred Thousand Dollars; said loans being

in anticipation of taxes of the present year and hereby expressly made payable therefrom; said treasurer giving for said loans the notes of said city, bearing interest and signed by said treasurer and the mayor of said city of Keene and payable within one year from their respective dates; and be it further resolved that the above resolution shall take effect upon its passage.

Passed Feb. 17, 1927.

CHARLES R. RODGERS, President Common Council. ARTHUR R. JONES, Mayor.

## STATE OF NEW HAMPSHIRE HIGHWAY DEPARTMENT

February 3, 1927.

Highway appropriation required in City of Keene:

- For general repair of highways and bridges \$ 5,207 50 (Chapter 80, Section 1. Revised Statutes)
- If the town does not vote to accept State Aid, it must set aside as a Permanent Improvement Fund 4,742 75 (Chapter 85, Section 18. Revised Statutes)
- 1f Trunk Line Aid is desired, there must be raised<br/>and set aside the sum of<br/>(Chapter 84, Setion 5. Revised Statutes)5,000 00
- If Trunk Line Aid is accepted and voted. the Statewill appropriate5,000 00(Chapter 84 Section 5. Revised Statutes)

## MAINTENANCE

Under the provisions of Chapter 84, Section 11. Revised Statutes, the State is able to assist in the maintenane of the

roads. The estimate for Trunk Line Maintenance in your town for the year 1927 is \$13,800 00 The town will appropriate for such maintenance the

6,900 00 6,900 00

The State will appropriate

sum of

Yours very truly,

F. E. EVERETT,

Commissioner.

A JOINT RESOLUTION relating to Trunk Line Maintenance.

Resolved by the City Councils of the City of Keene, as follows:

That the sum of Six Thousand Nine Hundred Dollars be and hereby is appropriated from any money in the treasury not otherwise appropriated, for the maintenance of trunk lines within the limits of the City of Keene, the State to give a like sum for that purpose.

Passed Feb. 17, 1927.

A JOINT RESOLUTION relative to the purchase of safes for certain departments of the City of Keene.

Resolved by the City Councils of the City of Keene, as follows:

That the sum of Fifteen Hundred Thirty-Five Dollars (\$1,535) be and hereby is appropriated from funds not otherwise appropriated for the purchase of four (4) safes, one for each of the following departments:

Highway Department's office Tax Collector's office Assessor's office

Water Work's office

all of the City of Keene. Passed Feb. 17, 1927.

A JOINT RESOLUTION relating to Annual Appropiations. Resolved by the City Councils of the City of Keene, as follows:

That in accordance with the recommendations of the Joint Standing Committee on Finance the following named sums be and hereby are appropriated:

Ordinary city charges,

\$18,000.00

Highway department		
General maintenance,	\$35,000.00	
Permanent improvement,		
Concord road,	\$5,000.00	
Oil and tar treatment,	20,000.00	
Patrol maintenance,	8,000.00	
Permanent improvement of bridges	s, 2,000.00	
Cement sidewalks.	6,000.00	
New equipment,	5,000.00	
Street cleaning,	3,300.00	
Snow removal,	3,000.00	
Street signs,	250.00	
Zone painting,	600.00	
Care of trees,	3,000.00	
Rubbish collection,	500.00	
Incinerator,	2,000.00	
New sidewalks,	3,000.00	
Grading new and old streets,	10,000.00	
Engineering,	1,000.00	
	<del></del>	\$107,650.00
Fire department		
Maintenance	\$18,500.00	
Inspection	100.00	
		\$18,600.00
Police department		13,000.00
Street lighting,		18,120.00
Public library		
Maintenance,	6,000.00	
Books,	1,000.00	
-		- \$7,000.00

 $\mathbf{72}$ 

Drain department		
Maintenance,	4,000.00	
Construction,	6,000.00	
		\$10,000.00
Health activities and recreation		
Health department,	1,500.00	
Aid to Elliot Community Hospital, Aid to Keene District or Visiting	3,000.00	
Nurse Association,	1,500.00	
Publie parks,	500.00	
Publie play grounds,	800.00	
		\$7,300.00
Overseer of poor		
City paupers,	4,000.00	
Aid to soldiers and their families,	1,000.00	
		\$5,000.00
Cemetery department,		2,500.00
Patriotic observances		
Memorial day,	200.00	
Fourth of July,	300.00	
		\$500.00
Reforesting watershed,		400.00
Payments on indebtedness		
Highway construction loan, of 1922,	2,500.00	
County property note of 1925,	2,000.00	
Fire Station, loan of 1926,	2,500.00	
Water improvement, notes loan		
of 1924,	14,000.00	
Memorial annuity,	450.00	
		\$21,450.00
Interest on indebtedness		
Highway construction, loan of 1922,	637.50	
County property, note of 1925,	630.00	
Fire station, loan of 1926,	1,125.00	

Water improvement, notes of 1924, 5.355.00

\$7,747.50

\$237,267.50

And that the sum of \$200,000.00 be raised by taxation the present year.

Passed Mar. 3, 1927.

Keene, N. H., Mareh 1, 1927.

To the Honorable City Government of Keene, N. H.

His Honor the Mayor and members of the Board of Aldermen and Common Council.

Gentlemen, in behalf of the comrades of John Sedgwick Post 4, G. A. R., I respectfully request that we be given the use of Keene City Hall during the day and evening of Memorial day, May 30, 1927, and one night for rehearsal.

Yours truly,

OLIVER P. MURDICK,

Commander of Post 4, G. A. R.

A JOINT RESOLUTION relating to City Hall.

Resolved by the City Councils of the City of Keene, as follows:

That the free use of City Hall be granted to John Sedgwick Post, No. 4, G. A. R., on Monday, May 30, 1927.

Passed Mar. 3, 1927.

Keene, N. H., February 23, 1927. Honorable Board of Mayor and Aldermen,

Keene, N. H.

Gentlemen:

I wish to earry out the bequest of Jennie L. Ellis, which reads as follows:

"I give and bequeath one hundred dollars (\$100.00) to the City of Keene, the income to be used for the eare and main-

74

#### ANNUAL REPORT

tenance of the cemetery lot on the westerly side of Bradford Street in West Keene, known as the "Gurler Lot" in which my late husband Myron Clinton Ellis is buried."

CLIFFORD L. STURTEVANT,

Administrator D. B. N. w. w. a.

Jennie L. Ellis Estate.

A JOINT RESOLUTION relating to the Jennie L. Ellis Cemetery Fund.

Resolved by the City Councils of the City of Keene, as follows:

That the city councils accept for the city of Keene, the Jennie L. Ellis Cemetery Fund of one hundred dollars, in trust, however, the income only to be used in the care of the "Gurler Lot," in which Myron Clinton Ellis is buried in the West Cemetery. The City Clerk shall receipt for said fund, which shall be invested by the Trustees of Trust funds according to law.

Passed Mar. 3, 1927.

To the City Councils of the City of Keene, New Hampshire:

I desire to give to the City of Keene, in trust, the sum of one hundred dollars, to be held by the City and the income used annually in the care, improvement and maintenance of the lot in Greenlawn Cemetery in which my late husband, Willie A. Dodge, is buried.

I enclose my check to the order of the City of Keene for one hundred dollars, and request its acceptance on the terms stated.

February 23, 1927.

MRS. W. A. DODGE.

A JOINT RESOLUTION relating to the Willie A. Dodge Cemetery Fund.

Resolved by the City Councils of the City of Keene, as follows:

That the city of Keene, by its councils, hereby accepts the Willie A. Dodge cemetery fund of one hundred dollars, in trust, however, the income only to be used in the care of the Dodge lot in Greenlawn Cemetery. Said fund shall be invested by the Trustees of Trust Funds according to law.

Passed Mar. 3, 1927.

Kcene, New Hampshire, February 25, 1927.

To the City of Keene:

As Executrix of the Will of Alice M. Hart, I am ready to pay over to the City the sum of One Hundred Dollars (\$100.00) in payment of the following legacy:

"Item 1. I give and bequeath to the City of Keene the sum of One Hundred Dollars (\$100), the same to be held by said City in trust and the income only therefrom to be used for the care and maintenance of my lot in Greenlawn Cemetery in said Keene."

## GERTRUDE M. SWEENEY.

A JOINT RESOLUTION relating to the Alice M. Hart Cemetery Fund.

Resolved by the City Councils of the City of Keene, as follows:

That the city of Keene. by its councils hereby accepts the Alice M. Hart Cemetery Fund of One Hundred Dollars, in trust, however, the income only to be used in the care of the Hart lot in Greenlawn Cemetery. The city clerk shall receipt for said fund, which shall be invested by the Trustees of Trust Funds according to law.

Passed Mar. 3, 1927.

AN ORDINANCE amending Section 22, Chapter XXXIV, City Ordinances.

Be it ordained by the City Councils of the City of Keene, as follows:

Amend Chapter XXXIV, Section 22 of the City Ordinances by striking out the figures \$250 and inserting in place thereof the following: \$400 that the said section shall read as follows:

"Section 22. The clerk of the Keene Municipal court, established by an act of the state of New Hampshire, approved March 4, 1915, shall receive a salary of \$400 per annum, in full payment for his services, or at that rate for such time as he shall hold office."

Passed Mar. 17 1927.

A JOINT RESOLUTION relating to a Water Extension Park Avenue, Royal Avenue, Pinehurst Avenue, Stanhope Avenue and Arlington Avenue.

Resolved by the City Councils of the City of Keene, as follows:

That for the purpose of constructing the above-named water extensions, the Joint Standing Committee on Finance be and it is hereby authorized to pledge the credit of the City of Keene to the extent of Ten Thousand Dollars, by issuing and selling notes of the said City of Keene for the said sum. Said notes shall be drawn so that Two Thousand Five Hundred Dollars of said issue shall mature on November 29, 1927; and the same amount shall be payable on the 29th day of November, 1928, 1929 and 1930. They shall be issued in conformity with the provisions of Chapter 59, Public Laws of New Hampshire (1926) shall be payable to bearer or to the registered holder thereof of name and if issued to bearer the coupons shall bear the facsimile signature of the treasurer and mayor of Keene, shall bear interest at a rate not to exceed four and one half percent per annum to be fixed by the City Treasurer, shall be in such denominations and payable at such place as the city Treasurer may determine, and the proceeds of said notes shall be paid into the city treasury, as an appropriation for the extensions of water mains, to wit: in Park Avenue, from the end of the main now laid, thence in Park Avenue 3,000 feet; west-

erly in Royal Avenue 1,455 feet; in Pinehurst Avenue 1,200 feet; in Stanhope Avenue 536 feet and in Arlington Avenue 1,320 feet, at an estimated eost of \$13,200.

CHARLES R. RODGERS,

President Common Couneil.

ARTHUR R. JONES,

Mayor.

Passed March 17, 1927.

A JOINT RESOLUTION relating to Fire Station.

Resolved by the City Councils of the City of Keene, as follows:

That in addition to the proceeds of the Fire Station notes and the amount received for insurance on the old station, the further sum of \$2,657.76 be and hereby is appropriated from any money in the treasury, not otherwise appropriated, for the completion of the New Fire Station.

Passed Mar. 17, 1927.

A JOINT RESOLUTION relating to the Grand Army of the Republie.

Resolved by the City Councils of the City of Keene, as follows:

That the sum of One Hundred Dollars (\$100) be appropriated for Memorial Day in addition to the sum already allowed.

Passed Mar. 17, 1927.

A JOINT RESOLUTION relating to Exchange of Truck.

Resolved by the City Councils of the City of Keene, as follows:

That the Joint Standing Committee on Water Works, Sewers and Drains be empowered to exchange the old Reo Speed Wagon for a new Reo Speed Wagon with dumping body and hydraulic hoist at an expense not to exceed fourteen hundred and fifty dollars (\$1,450.00).

Passed Mar. 17 1927.

To the City Councils of the City of Keene:

The undersigned, Administratrix of the estate of Gustaf Walstrom, desires to give to the City of Keene, in trust, however, the sum of One Hundred Dollars, the income only to be used in the care of Lot No. 410 in North Eastern Division of Woodland Cemetery, the fund to be known as the Gustaf Walstrom Cemetery Fund. I am now ready to pay over the money, whenever the city accepts the same and designates the officer who is anthorized to receipt for the fund.

CHRISTINE A. WALSTROM.

Keene, N. H., Mar. 10, 1927.

A JOINT RESOLUTION relating to the Gustaf Walstrom Cemetery Fund.

Resolved by the City Councils of the City of Keene, as follows:

That the City of Keene, by its eouneils, hereby accepts the Gustaf Walstrom Cemetery Fund of One Hundred Dollars, in trust, however, the income only to be used in the care of Lot No. 410 in North East Division of Woodland Cemetery. The City Clerk shall receipt for said fund, which shall be invested by the Trustees of Trust Funds, according to law.

Passed Mar. 17, 1927.

Keene, N. H., March.

The undersigned desires to give to the City of Keene, in trust, however, the sum of Two Hundred Dollars, to be known as the Murray J. Bliss Cemetery Fund, the income only to be used in the care of Lot No. 652 in Woodland Cemetery, Northeast division.

ANNA L. BLISS.

A JOINT RESOLUTION realting to the Murray J. Bliss Cemetery Fund.

Resolved by the City Councils of the City of Keene, as follows:

That the City of Keene, by its Councils, hereby accepts the Murray J. Bliss Cemetery Fund of Two Hundred Dollars, in trust, however, the income only to be used in the care of Lot No. 652 in Woodland Cemetery. The city clerk shall receipt for said fund, which shall be invested by the Trustees of Trust Funds, according to law.

Passed Mar. 17, 1927.

Estimated Cost of New Drains as Recommended by the Highway Dept. March 16, 1927 and Committee on Water Works, Sewers and Drains.

Adams St.,	\$111.95
Ashuelot St.,	76.50
Blake St.,	24.58
Chestnut St. cor. Elm St.,	30.70
Court St. opp. High St.,	49.10
Court St. North of Forest St.,	302.85
Elliot St. opp. No. 42,	63.25
Emerald St. W end of Lynnwood Heel Co.,	87.80
Emerald St. E of coal office,	49.80
Franklin St. near No. 74,	56.90
High St. opp. A. & P. store,	77.00
Park Avenue East of Pine Avenue and	
one 150 feet east of Pine Avenue,	74.35
Wyman Way	664.20
Washington St. south corner High St.,	57.85
West St. to McKinley St.,	195.50
McKinley St. to 100 feet north of Fair	
view St.,	854.20
Russell St.,	838.80
Roosevelt St. at Russell St.,	87.65

Pine Avenue,	247.45
Sullivan St.,	107.20
Winchester Court,	504.55
Ralston St.,	127.40
Carpenter St.,	517.05
	\$5,206.63

A JOINT RESOLUTION relating to New Drains.

Resolved by the City Councils of the City of Keene, as follows:

That the sum of \$5,206.63 heretofore appropriated for new drains, be used for work reported by the Highway Department and the Committee on Water Works, Sewers and Drains, as per schedule attached hereto.

Passed April 7, 1927.

Keene, N. H., Feb., 1927.

To the City Councils:

The Undersigned desires to give to the city of Keene, in trust, however, the sum of one hundred dollars, to be known as the George L. and Susan C. Ellis Cemetery Fund, the income only to be used in the are of the Ellis Lot, numbered 80 in Washington Cemetery, Keene, N. H.

LEWIS ELLIS,

Cora E. Swan, Conservator.

A JOINT RESOLUTION realting to the George L. and Susan C. Ellis Cemetery Fund.

Resolved by the City Councils of the City of Keene, as follows:

That the City of Keene, by its councils, hereby accepts the George L. and Susan C. Ellis Cemetery Fund of one hundred dollars, in trust, however, the income only to be used in the care of the Ellis lot numbered 80 in Washington Cemetery. The city clerk shall receipt for said fund, which shall be invested by the Trustees of Trust Funds according to law.

Passed April 7, 1927.

Keene, N. H., April 21, 1924.

To the City Councils, Keene, N. H. Gentlemen:

Mr. Theron Hayward of Redlands, Calif., desires to give to the City of Keene the sum of One Hundred Dollars to be held in trust, the income of same to be used for the perpetual care of Lot No. 82 in Greenlawn Cemetery, in which his two children are buried. I am ready to turn over to the City the said sum when notified that it is accepted by the City Councils.

Respectfully,

## E. D. HAYWARD.

A JOINT RESOLUTION relating to the Theron Hayward Cemetery Fund.

Resolved by the City Councils of the City of Keene, as follows:

That the City of Keene, by its councils, hereby accepts the Theron Hayward Cemetery Fund of one hundred dollars, in trust, however, the income only to be used in the care of his lot No. 82 in Greenlawn Cemetery. The city clerk shall receipt for said fund which shall be invested by the Trustees of Trust Funds according to law.

Passed April 21, 1927.

Keene, N. H., April 21, 1927.

To the City Councils:

The undersigned desires to give to the City of Keene, in trust, however, the sum of one hundred dollars, the income only to be used in carc of Lot No. 510, Greenlawn Cemetery, to be known as the Phoebe Liscord Cemetery Fund.

GERTRUDE LEE, by H. Marie Cass.

82

A JOINT RESOLUTION relating to the Phoebe Lisord Cemctery Fund.

Resolved by the City Councils of the City of Keene, as follows:

That the City of Keene, by its councils, hereby accepts the Phoebe Liscord Cemetery Fund of One Hundred Dollars, in trust, however, the income only to be used in the care of Lot No. 510 in Greenlawn Cemetery. The city clerk shall receipt for said fund, which shall be invested by the Trustees of Trust Funds, according to law.

Passed April 21, 1927.

A JOINT RESOLUTION relating to Sewer.

Resolved by the City Councils of the City of Keene, as follows:

That the sewer main be extended beginning at Norton Street; then northerly in Avon Street about one hundred and fifty feet at an estimated cost of one hundred and thirty one dollars and twenty cents (\$131.20).

Passed April 21, 1927.

Worcester, Mass., April 20, 1927.

Mr. Chas. E. Rodgers,

Superintendent of Cemeteries,

Keene, N. H.

Dear Sir:

Inclosed I hand you check for three hundred dollars the amount of a bequest from the estate of Henry C. Smith, late of Worcester, Mass. This is to provide perpetual care of his lot in Woodland Cemetery. Kindly sign the enclosed release before a witness and return at once.

Sincerely,

GEO. E. EMERY.

A JOINT RESOLUTION relating to the Howland-Smith Cemetery Fund.

Resolved by the City Councils of the City of Keene, as follows:

That the City of Keene, by its councils, hereby accepts the Howland-Smith Cemetery Fund of Three Hundred Dollars, in trust, however, the income only to be used in the care of Lot No. 87 in Section No. 3, Woodland Cemetery. The city clerk shall receipt for said fund, which shall be invested by the Trustees of Trust Funds, according to law.

Passed May 5, 1927.

t

April 26, 1927.

City of Keene,

Gentlemen :

The will of Martha R. Faulkner leaves a bequest to the City for the eare of the cemetery lot belonging to the estate of Francis C. Faulkner, situated in Greenlawn Cemetery.

Upon the passage of the proper vote accepting this legacy, I should be pleased to send you check for it.

Yours very truly,

PHILIP H. FAULKNER,

Executor.

A JOINT RESOLUTION relating to the Martha R. Faulkner Cemetery Fund.

Resolved by the City Councils of the City of Keene, as follows:

That the City of Keene, by it councils, hereby accepts the Martha R. Faulkner Cemetery Fund of Two Hundred Fifty Dollars, in trust, however, the income only to be used in the eare of the Francis C. Faulkner lot in Greenlawn Cemetery. The city clerk shall receipt for said fund, which shall be invested by the Trustees of Trust Funds, according to law.

Passed May 5, 1927.

To the Mayor and City Councils, Keene, New Hampshire.

Harriet R. Emmons, late of Surry provided under clause second of her will as follows:

SECOND I give and bequeath to the City of Keene the sum of Two Hundred Dollars to have and to hold the same in trust for the following purposes: the income of one-half of said fund to be used annually for the care and maintenance of the Luther P. Alden lot in said Keene, and the income of the other one-half of said fund is to be used annually for the eare and maintenance of the cemetery lot in said Keene in which my deceased husband Joseph F. Emmons is buried.

The undersigned is Executor of the will and is ready to pay over to the City of Keene the amount designated when the city has accepted the fund and is ready to give a receipt therefor.

Given at Keene, New Hampshire, this twenty-seventh day of April, 1927.

FRANK B. KINGSBURY, Executor.

## A JOINT RESOLUTION relating to the Harriet R. Emmons Cemetery Fund.

Resolved by the City Councils of the City of Keene, as follows:

That the city of Keene, by its councils, hereby accepts the Harriet R. Emmons cemetery fund of Two Hundred Dollars, in trust, however, the income only to be used in the care of the Luther P. Alden and Joseph F. Emmons lots in Woodland Cemetery. The eity clerk shall receipt for said fund, which shall be invested by the trustees of trust funds, according to law.

Passed May 5, 1927.

AN ORDINANCE amending Chapter 5, City Ordinances.

Be it ordained by the City Councils of the City of Keene, as follows:

That the City Ordinances shall be amended as follows:

Add to Section 5, Chapter 5, City Ordinances, as given on page 27 of the 1924 revision of City Ordinances, the following sentence:

"The Mayor and Board of Aldermen shall examine and approve all abatements of \$25 or more of water assessments before said abatements shall become effetive."

Passed May 5, 1927.

A JOINT RESOLUTION relating to New Drains.

Resolved by the City Conneils of the City of Keene, as follows:

That the drain main be extended beginning at the end of the pipe now laid in Dunbar Street then easterly in Dunbar Street one hundred and seventy five feet (175) at an estimated cost of two hundred and twenty two dollars (\$222.00).

Passed May 19, 1927.

A JOINT RESOLUTION relating to New Drains.

Resolved by the City Councils of the City of Keene, as follows:

That the drain main be extended beginning at Wells Street then easterly in Church Street about seventy five (75) feet to the premises of the Keene Steam Laundry at an estimated cost of ninety four dollars (\$94.00).

Passed May 19, 1927.

A JOINT RESOLUTION relating to Sewer.

Resolved by the City Councils of the City of Keene, as follows:

That the sewer main be extended beginning at the end of the pipe now laid in Kenworth Avenue then in Kenworth Avenue one hundred and fifty feet (150) at an estimated cost of one hundred and two dollars (\$102.00).

Passed May 19, 1927.

A JOINT RESOLUTION relating to Library Appropriations.

Resolved by the City Councils of the City of Keene, as follows:

That in addition to the sums heretofore appropriated, the following named sums be and hereby are appropriated from any money in the treasury not otherwise appropriated, for the Keene Public Library:

For general expenses, One Thousand Dollars; For the purchase of books, Two Hundred Dollars. Passed May 19, 1927.

A JOINT RESOLUTION relating to the Clara E. Cole Cemetery Fund.

Resolved by the City Councils of the City of Keene, as follows:

That the City of Keene, by its councils, hereby accepts the Clara E. Cole Cemetery Fund of One Hundred Dollars, in trust, however, the income only to be used in the care of Lot No. 22 in Section No. 8, Woodland Cemetery. The city clerk shall receipt for said fund, which shall be invested by the Trustees of Trust Funds, according to law.

Passed May 19, 1927.

Needham, Mass., May 17, 1927.

To the City Councils, City of Keene, N. H.

The undersigned desires to give to the City of Keene, in trust, however, the sum of One Hundred Dollars, to be called the Whitney-Russell Cemetery Fund, the income only to be used in the care of Lot F. Seciton 10, in Woodland Cemetery. J am ready to pay over said fund, when notified of its acceptance on the part of the City of Keene.

NELLIE A. WHITNEY.

# A JOINT RESOLUTION relating to Whitney-Russell Cemetery Fund.

Resolved by the City Councils of the City of Keene, as follows:

That the City of Keene, by its councils, hereby accepts the Whitney-Russell Cemetery Fund of One Hundred Dollars, in trust, however, the income only to be used in the care of Lot F, Section 10, in Woodland Cemetery. The city clerk shall receipt for said fund, which shall be invested by the Trustees of Trust Funds, according to law.

Passed May 19, 1927.

# A JOINT RESOLUTION relating to Water and Sewer.

Resolved by the City Councils of the City of Keene, as follows:

That the water main and sewer main be extended from end of pipe now laid in Hardy Court then in Hardy Court one hundred feet at an estimated cost of one hundred and sixty two dollars (\$162.00) for water and eighty two dollars (\$82.00) for sewer.

Passed June 2, 1927.

To the City Government of Keene, N. H.:

We the undersigned respectfully petition that the sum of one hundred dollars be accepted for the perpetual care fund for the Read lot No. 453 in Woodland extension.

> ROSE WIGGETT, ARTHUR READ, ALICE ALLAN.

A JOINT RESOLUTION relating to the Wiggett, Read and Allan Cemetery fund.

Resolved by the City Councils of the City of Keene, as follows:

That the City of Keene, by its councils, hereby accepts the Wiggett-Read-Allan Cemetery fund of One Hundred Dollars, in trust, however, the income only to be used in the care of Lot No. 453 in Woodland Cemetery.

The City Clerk shall receipt for said fund, which shall be invested by the Trustees of Trust Funds according to law.

Passed June 2, 1927.

Executor's Notice to Legatees State of New Hampshire

County of Cheshire:

To the City of Keene in the County of Cheshire and State of New Hampshire:

You are hereby notified that the subscriber has been appointed Excentrix of the will of Luella M. Sawyer late of Keene in the County of Cheshire and State of New Hampshire.

That in and by said will, you the said City of Keene appear to be interested as a legatee (in the sum of \$100 for the care of Wm. P. Sawyer cemetery lot No. 164 in Woodland Extension).

Dated at Keene this day of A. D., 1927. CARRIE E. WHITCOMB,

Executrix.

P. O. address 133 School Street, Keene, N. H.

A JOINT RESOLUTION relating to the Luella M. Sawyer Cemetery Fund.

Resolved by the City Councils of the City of Keene, as follows:

That the city of Keene, by its councils, hereby accepts the Luella M. Sawyer Cemetery Fund of One Hundred Dollars, in trust, however, the income only to be used in the care of the William P. Sawyer cemetery lot, numbered 164 in Woodland Cemetery. The City Clerk shall receipt for said fund, which shall be invested by the Trustees of Trust Funds, according to law. Passed June 2, 1927.

Keene, N. H., June 9, 1927.

To the City Councils:

The undersigned desires to give to the City of Keene, in trust, however, the sum of one hundred dollars, the income only to be used in the care of the Fred G. Waldo Lot No. 59 in Sect. 12, Woodland Cemetery.

## NETTIE M. WALDO.

A JOINT RESOLUTION relating to the Nettie M. Waldo Cemetery Fund.

Resolved by the City Councils of the City of Keene, as follows:

That the City of Keene by its councils, hereby accepts the Nettie M. Waldo cemetery fund of one hundred dollars, in trust, however, the income only to be used in the care of the Fred G. Waldo Lot No. 59 in Section 12, Woodland Cemetery. The City Clerk shall receipt for said fund, which shall be invested by the Trustees of Trust Funds according to law.

Passed June 16, 1927.

A JOINT RESOLUTION relating to Collections and Discounts on Taxes.

Resolved by the City Councils of the City of Keene, as follows:

That the tax collector be and he is hereby authorized and instructed to allow a discount of two per centum on all taxes assessed the present year, which shall be paid on or before August 1st, 1927, except poll taxes, which are due and payable April first, 1927.

That the tax collector is hereby authorized to give notice in writing to persons whose taxes shall be unpaid, after the

### ANNUAL REPORT

same have been due and payable for a period of two weeks and if the said taxes are not paid within fourteen days after the said notice, then the said collector may charge twenty cents for said notice and may distrain for the same.

That the tax collector is hereby authorized to appoint such deputies as he may see fit, which said deputies shall be sworn, give bond to the satisfaction of the city, and have the powers of Collectors, and who may be removed at the pleasure of the collector.

Passed June 16, 1927.

A JOINT RESOLUTION relating to adjournment.

Resolved by the city Councils of the City of Keene, as follows:

That when these bodies adjourn, it be to meet on the first Thursday of September, 1927, at 7.30 o'clock in the evening.

Passed June 16, 1927.

A JOINT RESOLUTION relating to a street light.

Resolved by the City Councils of the City of Keene, as follows:

That a street light be installed on Wilber Street, under the direction of the Joint Standing Committee.

Passed June 16, 1927.

Keene, N. H., Aug. 8, 1927.

To the City Councils:

The undersigned desires to give to the City of Keene, in trust, however, the sum of One Hundred Dollars, to be known as the Mareus V. Damon Cemetery Fund, the income only to be used in the eare of the Damon lot, numbered 375 in Woodland Cemetery.

MARCUS V. DAMON.

A JOINT RESOLUTION relating to the Marcus V. Damon Cemetery Fund.

Resolved by the City Councils of the City of Keene, as follows:

That the City of Keene, by its councils, hereby accepts the Mareus V. Damon Cemetery fund of one hundred dollars, in trust, however, the income only to be used in the care of Lot No. 375, in Woodland Cemetery.

The City Clerk shall receipt for said fund, which shall be invested by the Trustees of Trust Funds, according to law.

Passed Aug. 8, 1927.

Kecne, N. H., July 19, 1927.

To the City Councils:

Whereas the bodies of Franklin D. and Gratia S. Reed, heretofore buried in the Chase Cemetery, have been removed to a part of the Frank A. Rugg lot in Woodland Cemetery, it is my desire that the income from the Gratia S. Reed Cemetery Fund shall be used in the care of the aforesaid lot in Woodland Cemetery and that the Councils direct that the income shall be so applied.

MRS. FLORENCE REED JOHNSON.

A JOINT RESOLUTION relating to the Gratia S. Reed Cemetery Fund.

Resolved by the City Councils of the City of Keene, as follows:

That the income from the Gratia S. Reed cemetery fund, shall be used hereafter for the earc of the Rrank A. Rugg lot in Woodland cemetery, where the bodies of Franklin D. Reed and Gratia S. Reed are now buried.

Passed Aug. 8, 1927.

To the City of Keene, New Hampshire:

Dear Sirs:

I enclose check for \$300, the amount bequeathed to the City in trust by the late Mrs. Carrie H. Hill, the income to be used for the care of the B. D. Hutchins lot in Woodland Cemetery.

Also check for \$200 in trust, the income to be used for the care of the Jason French lot in Woodland Cemetery.

Kindly sign the enclosed receipts and return in stamped envelope provided.

Yours truly,

# ELIZABETH D. HUTCHINS,

Admx. Estate Carrie H. Hill.

July 16, 1927.

A JOINT RESOLUTION relating to the Carrie R. Hutchins Hill Cemetery Funds.

Resolved by the City Councils of the City of Keene, as follows:

That the eity of Keene, by its councils hereby accepts the Carrie R. Hutchins Hill cemetery funds amounting to the sum of Five Hundred Dollars, in trust, thowever, the income only on three hundred dollars to be used in the eare of the Benjamin D. Hutchins lot in Woodland eemetery; and the income only on two hundred dollars to used in the eare of the Jason French lot in said Woodland Cemetery. The funds shall be invested by the Trustees of Trust Funds according to law.

Passed Aug. 8, 1927.

A JOINT RESOLUTION relating to Water.

Resolved by the City Councils of the City of Keene, as follows:

That the water main be extended beginning at 526 Washington then westerly in June Street about three hundred and

fifty feet to house owned by Mrs. Lora Wheeler at an estimated cost of seven hundred dollars (\$700.00). Provided, however, that a guarantee of seven and one half per eent on cost of constructing said water main be paid annually.

Passed Aug. 8, 1927.

# A JOINT RESOLUTION relating to Water.

Resolved by the City Councils of the City of Keene, as follows:

That the water main be extended beginning at Main St. then in Greenwood Avenue about two hundred feet at an estimated cost of three hundred and fifty six dollars and thirty cents (\$356.30). Provided, however, that a guarantee of seven and one half per cent on cost of constructing said water main be paid annually.

Passed Aug. 8, 1927.

## CATCH BASINS NEEDED

Railroad St. North side; opposite Spauldings.

Railroad St. Forfty feet west of hydrant; opposite garage.

Railroad St. South side; opposite seales.

Railroad St. East side Studebaker garage large door.

Railroad St. West side Studebaker garage large door.

Railroad St. North side; west of Harrison St.

Emerald St. North side; east of Andy's battery station.

Emerald St. North side; opposite No. 60.

Emerald St. South side; opposite No. 60.

Emerald St. North side; opposite No. 80.

Main St. West side; north of O'Neil's driveway.

Winchester St. North side; east of driveway to No. 67. Island St. East side; on line of north line of house No. 158.

Island St. East side; opposite No. 147.

Island St. East side; opposite No. 109.

Marlboro St. South side: east of Beauregard's driveway.

River St. East side; opposite No. 42. Leverett St. North side; opposite No. 41-43.

A JOINT RESOLUTION relating to New Drains.

Resolved by the City Councils of the City of Keene, as follows:

That catch basins be constructed in the following streets; six on Railroad Street; four on Emerald Street; one on Main Street; one on Winchester Street; three on Island Street; one on Marlboro Street; one on River Street and one on Leverett Street, at an estimated cost of four hundred and seventy five dollars (\$475.00).

Passed Aug. 8, 1927.

A JOINT RESOLUTION relating to Street Lights.

Resolved by the City Councils of the City of Keene, as follows:

That the joint standing committee on street lights cause 3-600 c. p. lights to be placed near the junction of Main and Marlboro Streets, to replace 2-60 c. p. lights now in nearly the same locations; and to be placed a 250 c. p. light at the Elliot Community Hospital to replace the present 60 c. p. light.

Passed Aug. 8, 1927.

AN ORDINANCE relating to the Collection of Garbage.

Be it ordained by the City Councils of the City of Keene, as follows:

Sec. 1. The collection of garbage shall be under the direction of the Board of Health.

SEC. 2. EVERY HOUSE-HOLDER SERVED SHALL PROVIDE A METAL WATER-TIGHT COVERED CONTAIN-ER FOR THE RECEPTION OF GARBAGE. This container shall be KEPT COVERED AT ALL TIMES EXCEPT WHEN GARBAGE IS BEING DEPOSITED OR REMOVED. It shall be kept on the ground floor and be convenient of access.

Sec. 3. No person shall deposit in the garbage to be removed by the authorized collector any tin cans, water, ashes, glass, sweepings, oyster or clam shells, sawdust, dead animals, lawn clippings, rags or any medicinal or poisonous substances. Any garbage containing foreign matter as mentioned above must be cared for at the owner's expense.

Sec. 4. No person shall go about, in or through the streets of the city collecting or removing swill, offal, butcher's waste, soap grease, or slaughter house refuse unless duly authorized by the Board of Health.

Sec. 5. All such refuse collected and carried through the streets, squares or highways shall be put and carried in a close covered vehicle, box, or other tight container from which no odors can escape and which shall at all times, when not necessarily open for the purpose of depositing the material collected therein, be kept securely covered. If any of the contents is spilled or falls upon the street, walk or premises it shall be the duty of the collector to remove the same immediately as also all traces thereof.

Sec. 6. Whoever violates any of the provisions of this ordinance shall be fined not more than twenty dollars.

Sec. 7. This ordinance shall take effect upon its passage. Passed Aug. 8, 1927.

# A JOINT RESOLUTION relating to Funds for Garbage Collection.

Resolved by the City Councils of the City of Keene, as follows:

That the sum of Three Thousand Dollars (3,000) be and hereby is appropriated from any money in the treasury not otherwise appropriated, to provide for the collection of garbage in the City of Keene for one year from date of contract.

Passed Sept. 1, 1927.

## North Brookfield, Mass., Aug. 23, 1927.

City of Keene:

The undersigned desires to give to the City of Keene, in trust, however, the sum of \$200.00 (the Frank E. Baker Fund) the income only to be used in the care of Lot No. 152 in Greenlawn Cemetery.

I am ready to pay the same to the one authorized to receipt for the fund.

Yours very truly,

FRANK E. BAKER.

A JOINT RESOLUTION relating to the Frank E. Baker Cemetery Fund.

Resolved by the City Councils of the City of Keene. as follows:

That the City of Keene, by its councils, hereby accepts the Frank E. Baker cemetery fund of Two Hundred Dollars, in trust, however, the income only to be used in the care of Lot No. 152 in Greenlawn Cemetery.

The above named fund shall be invested by the Trustees of Trust Funds, according to law.

Passed Sept. 1, 1927.

Keene, N. H., Aug. 10, 1927.

To the City Councils:

The undersigned has delivered to the City Clerk the sum of one hundred dollars, and requests that the Councils accept the same, in trust, however, to be added to the Henry Griffith Cemetery Fund, the income together with said Henry Griffith fund to be used in the care of our lot in Woodland Cemetery, Section 1, Lot No. 40.

## JOSEPH E. GRIFFITH.

A JOINT RESOLUTION relating to an addition to the Henry Griffith Cemetery Fund.

Resolved by the City Councils of the City of Keene, as tollows.

That the City of Keene, by its councils, hereby accepts from Joseph E. Griffith, the sum of one hundred dollars, in trust, however, the income only to be used in connection with the income from the Henry Griffith Cemetery Fund, for the care of Lot No. 40 in Woodland Cemetery.

Passed Sept. 1, 1927.

A JOINT RESOLUTION relating to an appropriation for the Patriotic observance of Armistice Day.

Resolved by the City Councils of the City of Keene, as follows:

That the sum of three hundred dollars is hereby appropriated for the patriotic observance of Armistice Day. Said appropriation to be under the direction of The Gordon-Bissell Post Committee and City Government Committee.

Passed Sept. 1, 1927.

To the City Councils:

The undersigned desires to give to the City of Keene, in trust, however, the sum of one hundred dollars, to be known as the Knapp-Peters Cemetery Fund, the income only to be used in the care of Lot No. 258 in Woodland Cemetery.

I am ready to pay over the above named sum on notice of acceptance by the city councils.

M. C. KNAPP, Executor.

A JOINT RESOLUTION relating to the Knapp-Peters Cemetery Fund.

Resolved by the City Councils of the City of Keene, as follows:

That the City of Keene, by its councils, hereby accepts the Knapp-Peters Cemetery Fund of One Hundred Dollars, in trust, however, the income only to be used in the care of Lot No. 258 in Woodland Cemetery. The city clerk shall receipt for said fund, which shall be invested by the Trustees of Trust Funds according to law.

Passed Sept. 15, 1927.

AN ORDINANCE amending Chapter 3, City Ordinances.

Be it ordained by the City Councils of the City of Keene, as follows:

Amend Chapter 3 of the City Ordinances of Keene as revised and passed November 20, 1924, by striking out all of Section 9 of said Chapter 3 and inserting in place thereof the following:

Sect. 9. The management of the incinerating plant for destruction of rubbish, garbage and other waste, shall be under the direction of the superintendant of highways.

All material brought to the incinerating plant for disposal shall be classified as follows:

A—Dead animals weighing 200 pounds, or less.

B—Ashes and like material.

C-Rubbish and garbage.

Dead animals, weighing 200 pounds, or less, can be easily cared for and will be accepted for destruction.

Ashes and like material that would smother the fire shall be kept separate from rubbish and garbage.

A place will be provided for their disposal at the plant.

Rubbish and garbage will include all waste material not covered by the first two classifications. Tin cans, glass bottles, broken crockery and like articles cannot be destroyed in the incinerator. These articles will be disposed of at the plant only if brought there in separate containers. All combustible materials must be kept clear of salt, water and other substances that prevent combustion.

Swill, offal, fish heads and other putrid, decaying and offensive matter, brought in receptacles other than metal, must be destroyed with the container.

No waste shall be brought to the plant before eight o'clock a. m. or after 4.30 p. m., without special arrangement with the attendant.

No person shall dump or cause to be dumped, any rubbish, garbage or other material on or about the premises of the incinerating plant, except under the supervision and direction of attendant.

All trucks or other vehicles used to convey materials to the plant shall be eovered so as to prevent papers or other articles from blowing or falling from said trucks or vehicles. No materials brought from other towns shall be accepted at the plant.

Any violation of this section shall be subject to a fine not exceeding twenty dollars.

Passed Sept. 15, 1927.

CHARLES R. RODGERS, President of Common Council. ARTHUR R. JONES, Mayor.

To the City Councils:

The undersigned desires to give to the City of Keene the sum of One Hundred Dollars, in trust, however, the income only to be used in the care of Lot No. 49 in Woodland Cemetery. I am ready to pay over the fund when the City Councils shall accept the same.

# FLORA A. WOODBURY.

# A JOINT RESOLUTION relating to the Henry A. Woodbury Cemetery Fund.

Resolved by the City Councils of the City of Keene, as follows:

That the City of Keene by its councils, hereby accepts the Henry A. Woodbury Cemetery Fund of One Hundred Dollars, in trust, however, the income only to be used in the care of Lot No. 49 in Woodland Cemetery. The city clerk shall receipt for said fund, which shall be invested by the Trustees of Trust Funds, according to law.

Passed Oct. 6, 1927.

September 16, 1927.

To the City of Keene, Keene, N. H. Gentlemen:

Paragraph Three, of the will of Carrie M. Nims, late of Keene, New Hampshire, provides as follows:

"I give and bequeath the sum of Two Hundred Dollars to the City of Keene, in addition to what I have given it during my lifetime, the same to be held forever in trust and the income thereof to be used for the care and preservation of the cemetery lot in Greenlawn Cemetery in said Keene in which my father, George H. Nims, is buried."

I enclose herewith the executor's check for that amount, for which I wish you would issue the proper receipt when the legacy has been accepted.

> Yours very truly, DONALD S. CUMMINGS, Executor.

A JOINT RESOLUTION relating to the Carrie M. Nims Cemetery Fund.

Resolved by the City Councils of the City of Keene, as follows:

That the City of Keene, by its councils, hereby accepts the Carrie M. Nims Cemetery Fund of Two Hundred Dollars, in trust, however, the income only to be used in the care of Lot No. 36, in Greenlawn Cemetery. The city clerk shall receipt for

said fund, which shall be invested by the Trustees of Trust Funds, according to law.

Passed Oct. 6, 1927.

A JOINT RESOLUTION relating to Sewer.

Resolved by the City Councils of the City of Keene, as follows:

That the sewer main be extended beginning at 453 Main St.; then southerly in Main Street about two hundred and fifty feet. Estimated cost is three hundred dollars (\$300.00).

Passed Oct. 6, 1927.

A JOINT RESOLUTION relating to New Drains.

Resolved by the City Councils, of the City of Keene, as follows:

That the drain main be extended beginning at Church Street then southerly in Valley Street about three hundred feet and that the sum of three hundred dollars (\$300.00) be appropriated therefor.

Passed Oct. 20, 1927.

A JOINT RESOLUTION relating to the Discontinuance of Wheelock Street.

Resolved by the City Councils of the City of Keene, as follows:

That Wheelock Street be and hereby is discontinued from a point at the Easterly line of land of the Union School District, a distance of 500.97 feet, as measured on the Southerly line of said street to the Westerly end of said street.

Passed Oct. 20, 1927.

A JOINT RESOLUTION relating to an electric light on Forest Street.

Resolved by the City Councils of the City of Keene, as follows:

That a street light be installed on Forest Street at the corner of Baldwin Street.

Passed Oct. 20, 1927.

AN ORDINANCE relating to the Use of Firearms.

Be it ordained by the City Councils of the City of Keene, as follows:

Section 1. No person shall discharge firearms in the public parks of the City of Keene.

Section 2. Whoever shall violate any provision of section 1 shall be fined not to exceed Ten Dollars (\$10) for each offense.

Section 3. This ordinance shall become effective upon November 15, 1927.

Passed Oct. 20, 1927.

A JOINT RESOLUTION relating to an electric light on Chestnut St.

Resolved by the City Councils of the City of Keene, as follows:

That a street light be installed at a convenient location on Chestnut Street.

Passed Oct. 20, 1927.

Baldwinsville, Mass., Oct. 17th, 1927.

To the City Councils:

The undersigned desire to give to the City of Keene, one hundred dollars, to be known as the Warren Abbott Cemetery Fund, in trust, however, the income only to be used in the care of Lot No. 195 Greelawn Cemetery. We are ready to pay over such fund, when the City Councils shall accept the same by its customary joint resolution.

> SUSIE C. BRONSDON, ALLEN A. BRONSDON.

A JOINT RESOLUTION relating to the Warren Abbott Cemetery Fund.

Resolved by the City Councils of the City of Keene, as follows:

That the City of Keene, by its councils, hereby accepts the Warren Abbott Cemetery Fund of One Hundred Dollars, in trust, however, the income only to be used in the care of Lot No. 195 Greenlawn Cemetery. The city clerk shall receipt for said fund, which shall be invested by the Trustees of Trust Funds, according to law.

Passed Oct. 20, 1927.

Keene, N. H., October 17, 1927.

Frank H. Whitcomb, Esq.,

City Clerk,

Keene, N. H.

Dear Mr. Whitcomb:

The will of the late James W. Dodge contains the following legacy:

To the City of Keene the sum of Five Hundred Dollars in trust: said sum to be invested and so much of the income derived therefrom as is necessary to be used in properly caring for my cemetery lot and also the lot where my father and mother are buried, and the balance of said income for the general improvement and adornment of said cemetery.

Mrs. Dodge having died, the legacy is now payable as soon as the City Councils have passed a vote to accept it.

Yours very truly,

JOHN E. ALLEN, Executor.

# A JOINT RESOLUTION relating to the James W. Dodge Cemetery Fund.

Resolved by the City Councils of the City of Keene, as follows:

That the City of Keene, by its councils, hereby accepts the

#### ANNUAL REPORT

James W. Dodge Cemetery Fund of Five Hundred Dollars, in trust, however, the income only to be used in the care of Lot No. 46, Section 1 and Lot No. 29, Section 5 in Woodland Cemetery and the balance, if any, to be used in the general improvement and adornment of said cemetery. The city clerk shall receipt for said fund, which shall be invested by the Trustees of Trust Funds, according to law.

Passed Oct. 20, 1927.

A JOINT RESOLUTION relating to City Reports.

Resolved by the City Councils of the City of Keene, as follows:

That the Joint Standing Committee on Printing be and it is hereby authorized and instructed to cause a sufficient number of annual reports to be printed, which shall contain a likeness of the mayor of Keene the proceedings of the inauguration of the eity government in January last, with the joint resolutions and ordinances passed during the current term; the report to the Zoning Commission made by Arthur A. Shurtleff, eity planner, relating to the future development of the City of Keene; together with the reports of the finance committee, trustees of trust funds, city officers who are required to report, and such other matter as may hereafter be ordered inserted by the board of mayor and aldermen; and that they shall be issued in such form and number as said committee may deem expedient; and that a sufficient number be bound in cloth for the use of city officers, and in leather for exchange.

Passed Oct. 20, 1927.

A JOINT RESOLUTION relating to alterations in City Hall Building.

Resolved by the City Councils of the City of Keene, as follows:

That the joint standing committees on Lands and Buildings and on comfort station, obtain plans, specifications and estimates for certain alterations in city hall building and report recommendations to the City Councils at a future meeting.

Passed Nov. 3, 1927.

A JOINT RESOLUTION relating to New Drains.

Resolved by the City Councils of the City of Keene, as follows:

That a catch basin be constructed on the west side of Court Street in front of the Court House and that the sum of ninety dollars (\$90.00) be appropriated for that purpose.

Passed Nov. 3, 1927.

24 Charles St., Belmont, Mass., November 3, 1927.

Supt. of Cemeteries,

Kcene, N. H.

Dear Sir:

I am inclosing a check for \$200.00 to be used for "perpetual care" for the cemetery lot owned by Mr. Flavel Beal of Springfield, Mass., in Greenlawn Cemetery.

Very truly yours,

MRS. SARAH BEAL WRIGHT.

A JOINT RESOLUTION relating to the Flavel Beal Cemetry Fund.

Resolved by the City Councils, of the City of Keene, as follows:

That the city of Keene, by its councils, hereby accepts the Flavel Beal Cemetery Fund of two hundred dollars, in trust, however, the income only to be used in the care of the Flavel Beal lot in Greenlawn Cemetery. The city clerk shall receipt for said fund, which shall be invested by the Trustees of Trust Funds, according to law.

Passed Nov. 17, 1927.

 $\mathbf{106}$ 

November 15, 1927.

Mr. Frank H. Whitcomb, City Clerk, Keene, N. H. Dear Sir:

As administrator of the estate of Kate Lanmon Nims Benton, late of Keene, I desire to pay to the City of Keene, if it will receive the same, the sum of \$100, to be held upon the following trust:

The City of Keene, as trustee, shall invest the same, and shall use the acccumulated income thereof only, from time to time, for any cleaning, straightening, resetting, or other care or maintenance of monuments on lot No. 25, in Section No. 1, in Woodland Cemetery in said Keene, where the ashes of said intestate are buried, or for regrading said lot, or for any other necessary care of said lot or monuments, not included in such ordinary care as has heretofore been provided for through the Elizabeth Hosking Nims fund. Except only as there shall be neessity for the expenditure thereof for some such use, the income of said fund shall be allowed to accumulate, and shall be reinvested with the principal; provided, however, that when, if it ever shall so happen, the accumulated income shall amount to One Hundred Fifty Dollars (\$150.00), the income thereafter, in the discretion of the trustee, may be used in the general care of said lot, or of other lots in said cemetery, while such accumulated income continues to equal the aforesaid sum. The purpose of the trust is to provide for the accumulation of money which may be available for extraordinary uses of the character indicated, when there may be necessity therefor in years to come, in order that said lot and the monuments thereon may be always properly kept up.

Said fund shall be known as the "Kate Lanmon Nims Benton fund."

Will you please present this matter to the City Government, and advise me if the City will accept the fund, upon the trust indicated?

> Yours very truly, JOHN E. BENTON.

A JOINT RESOLUTION relating to the Kate Lanmon Nims Benton Fund.

Resolved by the City Councils of the City of Keene, as follows:

That the City of Keene, by its councils, hereby accepts the Kate Lanmon Nims Benton Cemetery Fund of One Hundred Dollars from John E. Benton, administrator, upon the terms of the trust created and in accordance with the express terms in said Benton's communication of November 15, 1927. The city clerk shall receipt for said fund, which shall be invested by the Trustees of Trust Funds, according to law.

Passed Dec. 1, 1927.

A JOINT RESOLUTION relating to additional appropriations. Resolved by the City Councils of the City of Keene, as follows:

That the following named sums be appropriated for the departments specified, viz:

City Paupers,	\$1,550.00
Dependent Soldiers,	200.00
Play Grounds,	27.69
Passed Dec. 1, 1927.	

Keene, N. H., Sept. 30, 1927.

To the Honorable Board of Mayor and Aldermen:

We the undersigned respectfully petition for the installation of four Catch Basins to be placed on High Street between Howard and Washington Street, the loation to be left to the descretion of the committee on Sewers and Drains. COSTER E. BRITTON, MANSON L. FOWLER, FRED E. VERMOUTH, NELLIE E. HEALD, GEORGE K. BRINTON, CLEON E. HEALD, GEO. S. JONES, IDA M. FISH, JOSEPHINE R. KINGSBURY, GEORGE H. STAPLES.

A JOINT RESOLUTION relating to drains.

Resolved by the City Councils of the City of Keene, as follows:

That a drain be constructed in High St. and that the sum of four hundred and ten (\$410) dollars be appropriated for that purpose.

Passed Dec. 1, 1927.

## CITY OF KEENE

To the City Councils: Gentlemen:

The Joint Standing Committee on Building Code to whom was referred the drafting of Building Ordinanees for City of Keene beg leave to report they have attended to the duty assigned them and submit, herewith, a copy of the proposed Building Ordinances. Messrs. Harding and Seaver, Architects, of Pittsfield, Mass. and Mr. Glenroy Scott, Builder and Engineer, of Keene, N. II. were engaged to assist the committee in this work. The proposed Ordinances will be presented to the City Government for consideration and action, and its passage is recommended by the committee.

> ARTHUR T. COOGAN, ARTHUR E. GORGES, Committee on Building Code

Keene, N. H., Dec. 1, 1927.

## CITY OF KEENE, N. H.

In the Year of Our Lord one thousand nine hundred and twenty-seven.

An ordinance relative to the construction, alteration, maintenance, and use of buildings in the City of Kcene.

Be it ordained by the City Councils of the City of Keene as follows:

# FIRE DISTRICT

Section 1. Fire district referred to in this Ordinance is the one discribed in the Ordinance passed by the City Councils January 20, 1927.

## DEFINITIONS

Section 1. In this chapter the following terms shall have the meanings respectively assigned them.

"Alteration"—Any change in or addition to a building which materially affects its strength or increases the fire risk or changes it use.

"Basement"—That portion of a building, the floor of which is below the curb level at the center of the front of the building, and having one-half at least of the height of said portion, measuring from the floor to the ceiling, above the enrb.

"Building"—All structures more than Eight Feet in length or breadth and Seven Feet in height.

"Building of the first class"—A building of fireproof construction throughout.

"Building of the second class"—Any building not of the first class, the outside structural walls of which are of brick, stone, iron, cement, concrete, or other equally substantial and non-combustible material.

"Building of the third class"-Any building not of the first or second class.

#### ANNUAL REPORT

"Cellar"—The lowest portion of a building, the floor of which is below the curb level at the center of the front of the building, and having more than one-half of the height of said portion, measuring from the floor to the ceiling below the curb.

"External Wall"—Every outer wall or vertical enclosure of a building other than a party wall.

"First Story"—The next story above the basement or above the cellar if the building has no basement story.

"Foundation Wall"—That portion of a wall below the level of the street or curb; and when the wall is not on a street, that portion of the wall below the level of the highest ground next to the wall; but if under party or partition walls, may be construed by the inspector to mean that portion below the cellar floor.

"Height of a building"—The perpendicular distance of the highest point of the roof above the average grade of principal front.

"Height of a wall"—The height from the mean grade of the sidewalk or adjoining ground to the highest point of the wall.

"Lodging House"—A building in which persons are accommodated with sleeping apartments, including hotels and apartment houses where cooking is not done in the several apartments.

"Partition"—Any dividing wall other than a masonry wall.

"Partition Wall"—Any interior wall of masonry in a building.

"Party Wall"—Every wall used or built in order to be used as a separation of two or more buildings, irrespective of question of single or joint ownership or interest.

"Repairs"—The reconstruction or renewal of any existing part of a building or of its fixtures or appurtenances, by which the fire risk is not affected or modified, and not made in the opinion of the inspector, for the purpose of converting the building in whole or in part to a new one and not made to provide for a new use for the building.

"Rubble"—Stones of irregular size and shape.

"Tenement house" or "Apartment house"—A building which, or any portion of which, is occupied, or intended to be occupied as a dwelling by three or more families living independently of one another, or by more than two families above the second floor so living.

"Thickness of a wall"—The minimum thickness of such wall, not including air spaces built between courses.

# INSPECTOR OF BUILDINGS

Section 1. The Inspector of Buildings shall be appointed annually by the Mayor in the month of January subject to the advice and consent of the Board of Aldermen. The Inspector of Buildings shall hold said office for the term of one year from the first Monday of February next ensuing or until his successor is appointed and qualified. He shall receive such compensation as the City Councils may by ordinance determine.

Section 2. The Inspector of Buildings shall have supervision of the construction and inspection of all buildings and electrical installations. He shall be an experienced architect, builder, contractor, or eivil engineer. The Inspector of Buildings shall not be engaged in or interested in any contract for building or for furnishing any materials for any building which he is to inspect under the provisions of this Ordinance. Section 3. The Inspector of Buildings shall have general supervision of the construction of all buildings erected by the City, and all repairs upon all the City buildings, and see that the conditions of contracts and plans and specifications, if any, are faithfully carried out. The Inspector of Buildings shall be ex-officio clerk and agent of the Lands and Buildings Committee.

Section 4. It shall be the duty of said Inspector to keep a record of all permits issued, which shall be regularly numbered in the order of their issue, also a record showing the number and size of every new building erected in the City, of what material constructed, the number, kind, and cost of all buildings, and a record of all transactions of his office.

Section 5. It shall be the duty of the Inspector to sign all permits and notices required to be issued under this ordinance, and to institute proceedings for all violations thereof.

Section 6. The Inspector shall have full power to pass upon any questions arising under the provisions of this chapter relative to the manner of construction or materials to be used in the erection, alteration or repair of any building. The Inspector shall examine or cause to be examined all buildings upon which work is being done under the provisions of this chapter as often as practicable and make a record of all violations of the several provisions of this chapter, together with the street and number where such violations are found, the name of the owner, lessee, occupant, architect, and builder, and all other matters relative thereto. He shall examine all buildings under application to be moved, raised, enlarged, altered, restored, or built upon, and make a record of the same.

Section 7. The Inspector shall, so far as may be necessary for the performance of his dutics, have the right to enter any building or premises, and to examine and inspect such building in process of construction, and to direct the suspension of any

such building operations as shall not conform to the requirements contained in this chapter.

Section 8. The Inspector shall have full power to revoke and cancel any permit or certificate or approval granted, in case the person to whom the same is issued fails to comply with the provisions of this chapter.

# GENERAL PROVISIONS

Section 1. No person shall construct, alter, restore, or repair, raise or move, any building or structure of any kind within the City of Keene, except in conformity with the provisions of this chapter, except buildings built or altered by the United States of America or the State of New Hampshire.

Section 2. The provisions of this ordinance shall apply to all structures of every sort or description which are more than eight feet in length or breadth and seven feet in height.

Section 3. Permits must be secured before the work is commenced and shall become void if work is not begun in six months from the date of the permit and substantially continued to completion.

Section 4. Before the repair, erection, construction or material alteration of any building in this city, the owner, architect, or builder thereof shall make to the Inspector a statement giving the intended location of such building, its dimensions, materials, manner of construction, and estimated cost. If such building is to be repaired, erected, or materially altered within the fire district of the city, or any building outside the fire district, costing \$5,000.00 or more, such owner, architect or builder shall, in addition to the statement aforesaid submit for examination full specifications and plans of the proposed repairs, buildings or alterations; the owner or duly authorized person shall also sign an agreement that the proposed work shall be done in accordance with the description set forth in such plans and specifications and statement, and all such matters and things connected with such work shall be done in strict

#### ANNUAL REPORT

compliance with this chapter. If it appears from said statement, plans and specifications that the building to be erected, altered or repaired will conform to the provisions of this chapter, so far as applicable thereto and to other eity laws, then the Inspector shall issue a permit as herein provided. No person shall repair, construct or alter any such building without such permit. If material changes in plans are contemplated, a permit shall be obtained for such changes.

Section 5. Any alterations in or additions to any building already erected or hereafter to be erected, except necessary repairs not affecting the construction of the external walls, roof, chimneys, or stairways shall to the extent of such work be subject to the regulations of this chapter. No building already ereted or hereafter built shall be raised or built upon in such manner that were such building wholly built or constructed after the passage of this chapter, it would be in violation thereof. When, however, one or more stories shall be added to the height of good and substantial buildings, the Inspector, shall first carefully examine the same, and such deviation from this chapter may be allowed as in his judgment may be necessary, considering the strength and solidity of the walls already built, and in no case shall any deviation be allowed which will be likely to detract from the safety of such building when so added to.

Section 6. No person shall lath, plaster or otherwise cover or conceal the space between studs, joists or framework of any building or part thereof without first notifying the Inspector of Buildings that such part or parts are ready to eover or eonceal, and the Inspector when so notified shall inspect such building or part thereof, and if upon inspection it is found that suitable firestops are in place and the building properly framed and braced, then, and not till then, shall he issue a supplementary permit allowing the work to proceed, and no person shall lath, plaster or otherwise cover or conceal the spaces above

enumerated until such supplementary permit has been duly granted.

Section 7. All buildings or parts of buildings hereafter erected and not hereinafter specifically described, shall be of sound material, abundantly strong for the purpose intended, and the sizes of material used therein shall be such as have been determined by the best authorities and demonstrated to be proper for structural purposes.

Section 8. No building, except of the first or second class, shall hereafter be erected within the fire district. Buildings seventy feet or more high in any part of the city shall be first class.

Section 9. No wooden addition or alteration to any building now existing within such fire district shall be made, except upon lieense therefor first obtained from the Mayor and Board of Aldermen upon recommendation of the Inspector of Buildings, who may prescribe such terms, conditions, limitations and restrictions as he deems wise. Before any such license is granted, a notice of the application therefor shall be published three days successively in some one daily newspaper printed in the City of Keene. Such wooden structure or addition shall be made in accordance with the requirements of this chapter.

Section 10. No wooden building shall be moved from one lot to another in the fire district, nor from without said district into the same and no wooden building shall be moved from place to place on the same lot within the fire district without a special license being first obtained therefor from the Mayor and Board of Aldermen upon the recommendation of the Inspector of Buildings.

Section 11. No third-elass building within the fire district which shall hereafter sustain a fire loss or be damaged to the extent of 50% or more of its sound value at time of destruction shall be rebuilt except in accordance with the provisions of this act applying to said fire district.

Section 12. No building with a superstructure of more than three wood framed stories in height shall hereafter be erected, nor shall a wooden three-story building be occupied by more than six families, except where the substructure makes it possible to accommodate an additional family or families; but in no case shall the height of the entire building exceed fortyfive feet as established in this chapter. Nor shall any wood framed building already erected be altered to more than three stories in height or the superstructures to be occupied by more than six families, or otherwise contrary to the foregoing.

Section 13. No timber shall be used to support a wall of masonry in any building.

Section 14. No wooden posts shall be used to support a wall of masonry or any masonry pier or chimney.

Section 15. No Bay Window or other structure shall be placed upon any building so as to project over any public way or square.

Section 16. No observation or reviewing stand shall be constructed or maintained unless same is built in accordance with plans approved by the Inspector of Buildings, or as directed by him as to strength and arrangement.

Section 17. All windows opening into light shafts shall have metal frames and sash and wire glass.

Section 18. The distance from the underside of the highest point of the beams of a flat roof having a ceiling under this flat roof shall be not more than four feet to the underside of such ceiling.

Section 19. Every compartment containing one or more water closets shall be provided with adequate ventilation to the outer air either by a window, or by suitable vent shaft, or by mechanical ventilation.

Section 20. All buildings except houses of less than 2,000 square feet area on the first floor shall have two sufficient egresses from the second and upper floors.

Section 21. All rooms used for living purposes, except toilets and bathrooms, shall have at least 10 square feet of direct light and air in all rooms hereafter built.

Section 22. In every apartment house two or more stories high, a proper light shall be kept burning by the owner in the public hall ways near each stair case, upon each floor, every night and sun set to sunrise throughout the year.

# EXTERIOR, PARTY AND FIRE WALLS

Section 1. All exterior, and division or party walls over one story high, shall extend the full thickness of top story wall to at least two feet above the roof surfacing of a building as a parapet and be properly coped, excepting walls which face on a street and are finished with incombustible cornices, gutters or erown mouldings; excepting also the walls of detached dwellings with peaked or hipped roofs. The parapet walls of warehouses and all manufacturing or commercial buildings shall extend three feet above the roof.

Section 2. Fire walls shall be continuous from foundation to three feet above roof level and shall be coped.

# EGRESSES FOR PUBLIC BUILDINGS, ETC.

Section 1. Every public building, office building, factory, which is designed to employ or accommodate more than ten employees and every building more than two stories high used above the second story as an office building, dormitory, hotel, apartment house, boarding or lodging house, tenement house, club house, hospital or asylum, having eight or more rooms above the first story, or in which ten or more persons are lodged or reside, shall have at least two properly located and built egresses from each story for use in escape from fire, one of which may be an exterior fire escape. The two egress stair ANNUAL REPORT

ways shall not lead from the same open hall way but shall be separated by swinging doors with springs to act as a smoke stop or in other ways be separated to accomplish the same result. Egress doors from such buildings shall open outward and shall be equipped with approved hardware so that they may be opened at all times from the inside.

Section 2. Every audience hall and each gallery of such building shall have at least two independent exits. Such exits shall have an aggregate width of at least twenty inches for every one hundred persons which such hall or gallery from which it leads is capable of seating. None of the exits from such hall or gallery shall be less than three feet wide.

Section 3. Every building or part of a building used as a public or private school, academy, seminary or college, affording instruction to more than ten pupils at one time shall have at least two independent stair cases from the second story and two exits from the first story which shall have doors opening out with suitable hardware which shall allow both parts of a double door to be opened from the inside by means of T handle lever bolts or some device equally good. Stair ways of such buildings shall have steps with rise not less than six nor more than seven and five-eighths inches and a run not less than ten inches, with not more than fifteen nor less than three rises between landings. Such stair ways shall be not less than four feet wide. No winding steps shall be used. No closets shall be placed under any stairs.

Section 4. Exits shall aggregate two feet for every 100 pupils the building will accommodate, including the audience hall, if the hall may be used during the time class rooms are occupied.

# USE OF STREETS AND SIDEWALKS

Section 1. Special permits must be obtained from the Mayor and Board of Aldermen, where building operations will necessitate the use of sidewalk or highway.

# EXCAVATIONS

Section 1. All excavations shall be properly guarded and protected in such manner as may be approved by the Inspector, by the person causing the excavations to be made, so as to prevent the same from becoming dangerous to life or limb, or adjoining property.

Section 2. Every structure in process of construction, alteration, rapair or removal, and every neighboring structure or portion thereof, affected by such process or by any excavation, shall be sufficiently supported and protected during such process so that the same shall not become dangerous to life, limb or adjoining property.

## REMOVAL OF OLD MATERIAL

Section 1. In demolishing any building, or part thereof, story after story shall be completely removed. No material shall be stored upon a floor of any building in the course of demolition, but old material shall be lowered to the ground immediately upon displacement. Chutes for debris, extending over sidewalk or public ways, shall be tightly closed.

# FOOTINGS

Section 1. Except for third class buildings which the Inspector shall so designate, all buildings shall have suitable concrete or stone footings under all masonry walls, piers and columns, placed not less than five feet below grade when exposed to frost.

# STRUCTURAL USE OF CONCRETE

Section 1. Concrete construction shall consist of a medium wet mixture of one part of Portland cement to not more than six parts of aggregate, fine and coarse, in such proportions as to produce the greatest density. The quality of the materials, the design, and the construction, shall be in accordance with the best engineering practice. Clean water is to be added to form a mixture which will just flow from a mixer and no

excessive water is to be used. Mixing shall be thoroughly done and in placing the concrete it is to be spaded to insure all voids being filled.

The cement shall be first class Portland cement of a brand that shall pass in all respects the standard specifications of the American Society for Testing Materials.

## FORMS

Section 1. Forms shall be thoroughly constructed, braced and tied together so that the pressure of concrete shall not move them as the concrete is poured. Forms shall be left in **place until the concrete has set sufficiently to resist accidental** blows and permanent strains which may come upon it.

# REINFORCED CONCRETE

Section 1. Reinforced concrete shall be of cement, sand and broken stone mixed in proportions according to the best practice and with reinforced steel designed and placed according to the best practice and specifications of the American Society for Testing Materials.

# FREEZING OF CONCRETE

Section 1. In freezing weather concrete shall be mixed with heated ingredients or have a compound added to prevent freezing and shall be properly protected from damage from frost. Forms shall not be removed until it is known that the concrete is properly set.

# FOUNDATIONS

Section 1. Every building, except buildings erected upon solid rock, shall have foundations of brick, stone, iron, steel or concrete, laid on the solid ground below frost or level surface of the rock, or upon piles or ranging timbers when solid earth or rock is not found. Foundation walls of rubble stone shall not be used in buildings over forty feet in height, except in third-class buildings outside of the fire limits. Where rubble

is used, one-third of the bulk of the wall shall be built of through stone thoroughly bonded. No round or boulder stones shall be used. If the foundation is on piles, the lower course shall be of block stone or first class concrete girders not under sixteen inches high.

Section 2. Foundations of first-class rubble shall be eight inches thicker than brick walls next above.

Section 3. Foundations of block granite shall be at least four inches thicker than the walls next above them.

Section 4. Foundations of brick shall be at least twelve inches thick and at least four inches thicker than the walls next above them to a depth of twelve feet below the street grade, and for every additional ten feet or part thereof deeper, they shall be increased in thickness, to resist any lateral pressure, and the Inspector may order all increase for that purpose.

Section 5. The footings shall be of stone or concrete or both, or of concrete and stepped-up brick-work of sufficient thickness to safely bear the weight to be imposed thereon, and to properly distribute such weight upon the surface on which it rests. If of stone, they shall be not less than twelve inches thick, and at least twelve inches wider than the bottom width of the foundation walls, and at least twelve inches wider on all sides than the bottom width of any pier, column or post resting upon them. All footing stone shall be well bedded and laid erosswise, edge to edge.

Section 6. All foundations of brick or stone shall be laid in cement mortar composed of not less than one part of eement to four parts of clean sharp sand.

Section 7. For Foundations of Concrete refer to Section 1 under Structural use of Concrete.

#### BRICKWORK

Section 1. All brick work shall be of marketable, wellshaped brick, well laid and bedded with joints well filled with mortar, as required, hereinafter, and well flushed up at every course with mortar. Bricks, when laid, shall be wet, except in freezing weather, unless otherwise directed by the Inspector. All walls of brick or stone, or other similar material, shall be well built, properly bonded and tied, and laid in mortar, as hereinafter described. The inside four inches of any wall may be built of hard-burned hollow elay bricks of good quality and dimensions and thoroughly tied and bonded into the wall. Every sixth course, at least, of a brick wall shall be a header course, except where walls are faced with face brick, in which case bricks shall be bonded where possible to the backing by cutting the corners of the face brick and putting in diagonal headers behind the same, or an approved galvanized iron wall tie.

#### TERRA COTTA BACKING BLOCKS

Section 1. In place of solid brickwork, brick walls may be made, with the exception of the outer four inch course, with terra cotta backing blocks. Blocks carrying floors shall be of the load bearing variety. Walls carrying girders or steel beams shall be built solid of brickwork extending each side of the bearing point to a sufficient width to properly carry the concentrated load.

Section 2. Stone walls may be backed in the same manner with terra cotta blocks.

Section 3. All terra cotta backing blocks shall be tied to brick or stone courses with at least one galvanized or tarred wall tie to each two square feet of wall.

#### TERRA COTTA WALLS

Section 1. Walls may be made of terra cotta building blocks properly laid in mortar, such walls to be not over three stories high and of the same thickness required for brick walls.

#### MORTAR FOR WALLS, ETC.

Section 1. All brick work and terra cotta shall be laid in cement mortar or cement and lime mortar. Stone ashlar and stone trimmings shall be laid in cement mortar.

#### COMPOSITION OF MORTARS

Section 1. Cement mortar shall be composed of one part of fresh Portland cement to not more than four parts of clean sharp sand, mixed in small quantities and used at once before the initial set. In freezing weather the ingredients shall be warmed or some material added to prevent freezing.

Section 2. Cement and lime mortar shall be composed of one part of fresh Portland cement, one part of freshly burned thoroughly slaked lime to not more than six parts of clean sharp sand.

#### RECESSES IN WALLS

Section 1. Recesses may be made in external walls, provided the thickness of the backs of such recesses be not less than eight inches. No recesses three feet or more wide shall be nearer to each other than eight feet, and no continuous vertical recess more than six inches in depth shall be made in any twelve inch wall, and no recess of any kind shall be made in any eight inch wall. No horrizontal recess shall be made over eighteen inches long unless supported by steel lintel.

#### ASHLAR

Section 1. Ashlar shall be at least four inches thick and properly held by metal clamps to the backing, or properly boned to same.

#### IRON OR STEEL EXTERNAL WALLS

Section 1. External walls may be built of iron or steel, and when so built may be of less thickness than is required for external walls, provided such walls meet the requirements as to strength, and provided that all constructional parts are wholly protected from heat by brick or terra cotta, or by plastering three-quarters of an inch thick, with iron furring and wiring.

#### TRUSSES, COLUMNS AND GIRDERS

Section 1. First and second class buildings hereafter shall have floor bearing supports not over thirty feet apart. These supports may be brick walls, trusses, or columns and girders. Such briek walls may be four inches less in thickness than is required by this chapter for external and party walls of the same height, provided they comply with the provisions of this chapter as to strength of materials, but in no case less than eight inches thick. Where trusses and girders are use, the walls upon which they rest shall be at least four inches thicker than is otherwise required for every addition of twenty-five feet or part thereof to the length of the truss over thirty feet.

#### CORNICES

Section 1. When a wall has a stone belt course or a stone cornice, the greatest weight of material of such belt or cornice shall be on the inside of the face of the wall. All cornices hereafter built or replaced on first or second class buildings shall be of brick or other incombustible material, and the walls shall be carried up to the boarding of the roof, and where the cornice projects above the roof, masonry shall be carried up to the top of the cornice and be covered with metal, concrete or tile as required for parapet walls. All metal cornices shall be supported on metal lookouts.

#### THICKNESS OF BRICK, STONE AND CONCRETE WALLS

Section 1. Wooden houses not over three stories high shall have foundations at least ten inches thick without footings unless the soil requires footings in the opinion of the Inspector.

Section 2. Walls for buildings of the Warehouse Class shall be taken to mean and include all buildings except those in the dwelling house class mentioned below. The minimum

thickness for all outside, party, and division walls in this class shall not be less than the number of inches shown in the following table:

	Basement				2	Stor	ies		
Height	Stone	Concrete	Brick	1	2	3	4	5	6
1 story	20	12	16	12					
2 stories	20	12	16	12	12				
3 stories	24	16	20	16	12	12			
4 stories	24	20	20	16	16	12	12		
5 stories	24	20	20	16	16	16	12	12	
6 stories	28	24	24	20	16	16	16	12	12

Section 4. Dwelling House Class includes the following buildings: Apartment Houses, Apartment Hotels, Asylums, Club Houses, Dormitories, Dwellings, Hospitals, Hotels, Lodging Houses, Parish Buildings, Studios, Tenements.

The minimum thickness for all outside division and party walls of this class shall be not less than the number of inches shown in the following table:

	Basement				ŝ	Stor	ies		
Height	Stone	Concrete	Brick	1	2	3	4	5	6
1 story	16	10	12	8					
2 stories	20	12	12	12	12				
3 stories	20	12	16	12	12	12			
4 stories	20	16	16	12	12	12	12		
5 stories	24	20	20	16	12	12	12	12	
6 stories	24	20	20	16	16	12	12	12	12

Section 5. Two story brick dwellings except in the fire district not exceeding twenty-five feet in height, may be built with eight inch walls in the first and second stories.

Section 6. The height of stories for all given thickness of walls shall not exceed

1st Story	 16 feet
2nd Story	 14 feet
3rd Story	 12 feet

and for any story exceeding the foregoing heights, the walls of any such story and all walls below that story shall be increased four inches in thickness.

The height of a story shall be the perpendicular distance from the top of the finished floor in one story to the top of the finished floor in the next story.

Section 7. All party or division walls of a less thickness than twelve inches shall be corbelled, not less than three inches on sides, to receive the floor joists.

Said corbelling shall not be done in a less height than six courses of brick, which shall be well bonded into the wall.

#### HOLLOW WALLS

Section 1. Hollow walls for dwellings may be built with the approval of the Inspector, and shall have a base of not less than twelve inches, and brick withes of eight inches in thickness against all door and window frames and for the support of all floor beams or trusses, and be properly tied to outside courses in the most approved manner. The remainder of the walls shall be tied to outer walls as often as once in every thirty-two inches with brick thoroughly bonded to outer and inner walls, or approved tie irons thoroughly eoated with coal tar or other approved coating.

Section 2. Hollow walls for other buildings may be built, provided the same amount of masonry or brick is used as if the walls were solid, and provided they are properly tied and bonded, the outer to the inner wall.

#### PIERS AID WALLS

Section 1. Piers and walls shall have caps or plates, where needed, sufficient to properly distribute the load, and shall be built of good hard-burned brick of uniform size, laid in cement and sand mortar, and of sufficient size to carry safely the load for which they are intended; joints not to exceed five-eighths of an inch. One whole course over the surface of the pier shall be

laid and joints slushed full of mortar before the next shall be laid.

#### CHIMNEYS

Section 1. All chimneys shall be built of brick or other non-combustible material. Walls of brick chimneys may be four inches thick and have terra-cotta flue linings full height of chimney, but if built of brick, without terra-cotta lining, shall be not less than eight inches thick, with struck joints on the inside. All boiler chimneys except in dwelling houses, shall have walls at least eight inches thick.

No smoke flue shall be built of a less area than eight inches by eight inches.

No woodwork is to be supported by any chimney.

No nails are to be driven into any chimney.

No woodwork is to be nearer than one inch to any chimney.

Section 2. All chimney thimbles shall be of non-combustible material and so constructed that no woodwork shall be allowed within six inches of the pipe hole. All shall be thoroughly built into the chimney.

#### HEARTHS AND ARCHES

Section 1. All hearths shall be supported by trimmer arches of brick or other fireproof material. The brick jambs of every fireplace or range opening shall be at least eight inches wide each, and the backs of such openings at least eight inches thick. All hearth and trimmer arches shall be at least twelve inches longer on either side than the width of such finished openings, and at least eighteen inches wide in front of the facing. Brickwork over fireplace openings shall be supported by proper iron bars or brick arches.

#### FLOORS

Section 1. Dead loads in all buildings shall consist of the actual weight of walls, floors, roofs, partitions, and all permanent construction.

Live loads shall consist of all loads other than dead loads.

Every floor shall be of sufficient strength to bear safely the weight to be imposed thereon in addition to the weight of the materials of which the floor is composed.

If to be used in a dwelling house, apartment house, apartment hotel, tenement house, hotel or lodging house, hospital, asylum, club house, dormitory, or parish buildings, each floor shall be of sufficient strength in all its parts to bear safely upon every square foot of its surface not less than fifty pounds, live load.

If to be used in a school or place of instruction, not less than one hundred pounds upon every square foot for assembly halls and eighty pounds in class rooms.

If to be used for garages, stables and carriage house purposes, not less than seventy-five pounds upon every square foot.

If to be used for stores, light manufacturing and light storage, not less than one hundred and twenty-five pounds upon every square foot.

If to be used in a place of public assembly, not less than one hundred pounds upon every square foot in rooms with movable seats and eighty pounds with fixed seats.

If to be used in a store where heavy materials are kept or stored, warehouse, factory, or for other manufacturing or commercial purpose, not less than two hundred pounds upon every square foot.

The strength of factory floors intended to carry running machinery shall be increased above the minimum given in this section as may be required by the Inspector of Buildings.

For sidewalks between the curb and building lines, the live load shall be taken at not less than three hundred pounds upon every square foot.

Cutting for piping or other purposes shall not be done so as to reduce the strength of the supporting parts below that required by the provisions of this ordinance. No part of any floor timber shall be within one and one-half inches of any chimney.

Section 2. Every column, post or other vertical support shall be of sufficient strength to bear safely the weight of the portion of each and every floor depending upon it for support, in addition to the weight required, as before stated, to be supported safely upon said portions of said floors.

Section 3. Every column shall rest on a base or plate sufficient to properly distribute the load. Columns set one above another shall have proper connections. All bearing parts of columns or plates shall be true surfaces. The Inspector may require columns to be drilled for inspection.

For the purpose of determining the carrying capacity of columns in dwellings, office buildings, stores, stables and public buildings, when over five stories in height a reduction of live loads shall be permissible as follows.

Section 4. For the roof and top floor, the full live loads shall be used. For each succeeding lower floor, it shall be permissible to reduce the live load by five per cent, until fifty per cent of the live loads fixed by this section is reached, when such reduced loads shall be used for all remaining floors.

#### ROOFS

Section 1. All new or renewed roofs having a pitch of less than twenty degrees shall be proportioned to bear safely forty-five pounds upon every square foot of their surface, in addition to the weight of the materials composing the same. If the pitch be more than twenty degrees, the live load shall be assumed at twenty-five pounds upon every square foot.

All thin glass skylights upon roofs shall be covered with wire netting.

Section 2. The roof of every second-class building hereinafter built shall be covered with tin, iron, slate, gravel, composition or like substantial roof material not readily inflamable. All buildings over forty-five feet high shall have suitable water tight, metallic leaders, and all buildings shall have leaders sufficient to carry all water to the street, gutter or sewer in such manner as not to flow upon the sidewalk or to cause dampness in any wall. All buildings over twenty feet high, except dwelling houses, shall have permanent means of access to the roof from the inside; the opening shall not be less than twenty by thirty inches.

Section 3. The roofs of third class buildings may be covered with wooden shingles.

#### PROTECTION FOR SNOW-SLIDES

Section 1. It shall be the duty of the Building Inspector, and he is hereby empowered to cause to be erected a balustrade or other protection (for security against snow slides) upon the roofs of all buildings now standing, or which may be hereafter erected, on or near the line of any street or sidewalk in said city, when it shall be made to appear to him that the public safety requires such balustrade or protection upon the roof of any such building so standing or erected in accordance with the following sections.

Section 2. Whenever in the judgment of the Building Inspector the public safety requires that a balustrade or other protection (for security against snow slides) upon any building mentioned in the preceding section, be erected, he shall give notice thereof in writing, requiring the erection of such balustrade or protection, to the owners of such building or

buildings, or the authorized agent of such owner, if either reside in this city, and if not, then a copy of such notice shall be posted on the premises. Such notice shall contain a copy of Section 1 under Protection for Snow-Slides, requiring such protection to be made by the owner thereof, and specifying the time within which said protection must be completed. Said notice shall be served in the manner providing for serving civil process, returned, filed, and preserved in the Building Inspector's office.

Section 3. Whenever the owner of any building aforesaid is served with notice mentioned in Section 2 under Protection for Snow-Slides, as therein specified, he shall cause said balustrade or protection to be erected in the manner and within the time mentioned in said order and notice.

Section 4. If such order shall not be complied with to the acceptance of said Building Inspector within the time that shall be therein limited, he shall proceed immediately to cause such erection to be constructed and completed, and at the expense of said owner or owners.

Section 5. It shall be the duty of the Building Inspector to keep an accurate account of the expenses incurred in carrying into effect any of the provisions of Section 1 to 4 inclusive, under Protection for Snow-Slides, and report the same to the Tax Collector, which amount shall become a lien upon the property and collectable the same as other City Taxes and Assessments.

Section 6. Any person who shall offend against or fail to comply with the provisions of sections 1 to 5, Under Protection for Snow-Slides, shall be punished by a fine of not less than ten or more than twenty dollars.

#### FIRE DOORS

Section 1. Openings or doorways in party walls of first or second-class buildings shall not exceed two in number for each

floor, and the combined area of such openings on each floor shall not exceed one hundred twenty-eight square feet.

Section 2. Each opening must be provided with one set of metal covered doors, separated by the thickness of the wall, and provided with automatic closing device, approved by Fire Underwriters.

#### FIRE STOPS

Section 1. Metal strips shall be laid and turned up against all ehimneys hereafter built, so as to form an effectual firestop at each floor. No studding or furring shall be within one inch of any chimney.

Section 2. In all second class buildings and third class apartment houses hereafter erected, any stair halls may be inclosed with wooden stud partitions if such partitions are covered on both sides with metal lath and plaster, and provided that the space between the studs is filled in with brick and mortar or other incombustible material to the height of five inches above floor and five inches below floor timbers; otherwise they shall be of briek or fireproof construction. In such

buildings the stairs may be of wood, provided that the soffits and underside of landings are covered with metal lath and plastered with two coats of mortar, and provided that such stairs are protected by two fire stops to each flight.

#### HOT AIR AND SMOKE PIPES

Section 1. No smoke pipe shall project through any external wall or window. No smoke pipe shall pass through any wooden partition without a ring of some hard non-combustible material of the thickness of the partition, and extending four inches from the pipe, or a double metal collar of the thickness of the partition, with a ventilated air space of not less than four inches around the pipe, and shall not be placed within eight inches of any wood unless the same is protected with a metal shield two inches distant from the wood. The tops of all

heating furnaces set in brick shall be covered with brick supported by iron bars and so constructed as to be perfectly tight; said covering to be in addition to and not less than six inches from the ordinary covering of the hot-air chamber.

#### SETTING BOILERS, FURNACES, ETC.

Section 1. No boiler which is to be used for steam heat or motive power and no furnace or hot-water heater shall be placed on any floor above the cellar floor, unless the same is set on non-combustible beams and arches, and in no case without a permit from the Inspector.

Section 2. Every steam boiler in a building to be used for office, mercantile or manufacturing purposes, or in a building used or intended to be used as a lodging-house or hotel, with ten or more rooms above the second story, shall be enclosed in a fireproof room in brick, iron or other non-combustible material, with openings closed with metal-covered doors hung to metal covered or iron frames or to hinges in brick. This shall not apply to fireproof buildings.

Section 3. The tops of all heating furnaces not set in brick shall be at least eight inches below the nearest wooden beams or ceiling, with a shield of tin plate, galvanized iron or asbestos made tight suspended not less than two inches below such beams or ceiling, and extending one foot beyond the top of the furnace on all sides. All hot air register boxes hereafter placed in floors or partitions of buildings shall be set in soapstone or equally non-combustible boarders, not less than two inches in width, and shall be made of tin plate and have pipes and boxes properly fitted to borders. Hot-air pipes and register boxes shall be at least one inch from wood work, and register boxes fifteen inches by twenty-five inches, or larger, and their connecting pipes shall be two inches from any woodwork. The requirements of this section may be modified or dispensed with by the Inspector in first-class buildings. No woodwork shall

be placed within one inch of any metal pipe to be used to convey heated air or within one-half inch of any metal pipe to be used to convey steam.

#### METAL WINDOWS

Section 1. In all first or second class mercantile or manufacturing buildings hereafter built over thirty feet in height, or increased above that height, outside openings in party walls or in any rear or side wall within twenty feet of an opposite wall or building, shall have metal frames and sashes and shall be glazed with wire glass or shall be protected by shutters. Such shutters shall be wood covered both sides with tin, or shall be made of other substantial, fire-proof material, and hung on the outside, either upon independent metal frame or upon metal hinges attached to the masonry, and shall be made to be handled from both inside and outside.

#### FIRST-CLASS BUILDINGS

Section 1. A first-class building shall consist of noninflamable material throughout, with floors and roof constructed of iron or steel or re-inforced concrete beams, filled in between with terra-cotta or other fireproof material, except that wood may be used for under and upper floors, windows. door frames, sashes, doors, standing finish, handrails for stairs, necessary sleepers bedded in concrete, and for isolated furring blocks bedded in mortar. There shall be no air-space between the top of any fireproof floor construction and the floor boarding and no air-spaces behind any woodwork. Every building hereafter erected over seventy feet high shall be a first-class building, and this provision shall apply to all buildings hereafter increased in height to over seventy feet.

Section 2. All partitions in first-class buildings shall be constructed of non-inflammable studding, brick, or hollow blocks of cement, plaster or terra-cotta. The plaster is to be applied direct to partitions or metal lath used.

Section 3. Buildings of steel or reinforced concrete shall be designed and built according to the Standard Specifications of the American Institute of Steel Construction for steel work and of the American Society for Testing Materials for concrete work. Masonry walls of such buildings supported by horizontal beams in each story need not follow the table of thickness of outside walls and such walls shall be not less than twelve inches thick of masonry, the twelve inches including the outside stone or other masonry facing.

Section 4. All structural steel is to be covered with approved fire proofing except that concrete filled columns and metal lumber and open form trussed joists may not be so covered.

#### SECOND-CLASS BUILDINGS

Section 1. A second-class building shall include any building not of the first-class whose external and party walls are constructed of brick, stone, iron, steel, reinforced concrete, concrete blocks or other equally substantial and fire-proof material.

Section 2. Every second-class building, except as hereinafter provided, shall have sufficient fire-stops at each floor. Every air duct, except those expressly sanctioned, shall be effectually fire stopped between the floor and the duct at each story.

Section 3. The spaces between and behind all studding or furring on walls shall be filled solid with bricks and mortar or other fire-proof material for a space of five (5) inches in height above the floor timbers. Spaces between the strap furring or brick walls shall be filled with mortar for five (5) inches below the bottom of the floor timbers. The spaces between the stringers of stairs and joints of landings, unless unceiled or of fire-proof construction, shall be stopped solid with wood two, (2) inches thick, brick or terra-cotta or other approved materials, as often as twice in each flight.

 $\mathbf{136}$ 

The spaces between floor timbers on bearing partitions shall be stopped in similar manner and all partitions must be fire-stopped in like manner, once in the height of the partition.

#### FLOOR TIMBERS SECOND-CLASS BUILDINGS

Section 1. The ends of all wooden floor or roof beams in second-class buildings shall enter the wall to a depth of at least four inches, unless the wall is properly eorbelled, so as to gave a bearing of at least four inches, and the ends of all such beams shall be so shaped that in ease of fire they may fall without injury to the wall.

Section 2. Each floor shall have its beams so tied to the walls with anchors fastened to joists or girders, with ends turned down in the wall, and tied to each other with wrought iron straps or anchors, at least three-eights of an inch thick by one and one-half inches wide, so as to form continuous ties across the building not more than ten feet apart.

Section 3. Walls running parallel, or nearly parallel, with floor beams shall be properly tied once in ten feet to the floor beams by iron straps or anchors of the size above specified, fastened to the second joist from the wall. Every wooden header or trimmer more than four feet long, carrying a floor load of more than seventy pounds per square foot, shall at all connection with other beams be hung in stirrup iron securely spiked.

#### CONCRETE BLOCK BUILDINGS

Section 1. Portland element artificial stone may be used after proper tests have been made by the owner or manufacturer, if the inspector is satisfied that the use of such material will in no way affect the stability or durability of the wall in which it is used.

Section 2. Portland cement blocks not more than nine (9) inches high, nor less than eight (8) inch beds, with hollow spaces not exceeding one-third (1-3) the area of the block, and

having an annulus of uniform size, may be substituted for brick or stone in any building not more than three (3) stories or forty (40) feet high.

Whenever such blocks are used the thickness of the wall shall not be less than the required thickness for brick walls.

No hollow blocks shall be used in any party or fire wall.

All Portland building blocks, before being used in any building, must have attained the age of at least thirty (30) days.

Section 3. Whenever girders or beams rest upon hollow concrete block walls so that there is a concentrated load of over two (2) tons, the blocks must be made solid on each side and below such beams or girders, to the satisfaction of the building inspector.

Section 4. Whenever walls are decreased in thickness, the top course of the thicker wall shall be made solid.

Section 5. Concrete lintels spanning openings more than four (4) feet in width shall be reinforced with iron or steel satisfactory to the inspector, and shall rest on solid concrete blocks.

Section 6. No concrete blocks shall be used in the construction of any public building, or part thereof, within the City of Keene, until they have been inspected and average samples of the lot tested, approved and accepted by the Inspector of Buildings.

#### THIRD-CLASS BUILDINGS

Section 1. A third-class building includes every building of any sort or description not included within the first or second-class heretofore described.

#### FRAME BUILDINGS

Section 1. Outside the fire district, buildings of frames of wood may be erected, but no frame building to be occupied

or used as a workshop or manufactory shall be built more than two stories or thirty feet in height. No wooden tower or spire shall be built or rebuilt to a greater height than sixty feet without a license first obtained from the Mayor and Board of Aldermen; nor without a license from said Board shall any building to be used as a barn or stable be built or rebuilt more than two stories or thirty feet in height.

Section 2. No frame or wooden dwelling-house hereafter erected shall exceed three stories, or more than forty-five fect in height, nor shall any rooms be finished in attics or fourth floors of such three story dwelling-houses to be used as tencments or chambers.

Section 3. When three or more frame buildings intended for one family each are built contiguous, the party or division wall studding shall not be less than four inches thick, and shall be properly fire stopped twice in each floor and shall extend to the under side of the roof boards, and this party or division studding shall begin at the top of the first tier of joists.

Below and supporting the division studding shall be a continuous concrete or brick wall or walls, at least eight inches thick; and over the entire surface of both faces of such studded party or division walls shall be applied metal lath and suitable plaster or plaster board carried to the roof boards.

Section 4. All the provisions heretofore provided as to chimneys in second-class buildings shall apply to third-class buildings. The walls of light, vent, or dumb-waited shafts, whether exterior or interior in frame buildings may be constructed of frame provided same are properly fire-stopped at each floor and also provided same are covered with metal lath and plaster.

Section 5. Posts of hard wood and wood girders of sufficient size may be used instead of fore and aft partitions in

cellars of frame buildings, except as otherwise provided for in this section.

Section 6. Floor beams shall not be less than two inches in thickness. The covering of the roof may be of wood shingles.

Section 7. In all frame buildings which are to be lathed and plastered or otherwise sheathed on the inside, the spaces between such parts of the floor joists or beams that rest on partition heads shall be entirely blocked off to prevent air currents, with blockings not less than two inches thick the full height of floor joists. Directly on top of this blocking there shall be an additional blocking set flatwise, of the same dimensions as studs.

Section S. Fire-stops for enclosing walls shall be as follows: In walls, at each tier of floor joists, above the first tier, to be two continuous rows of blocks of the same dimensions as the studding, cut in between the studding one row upon top of floor joists and one row below or back of ledger board. Wherever the eeiling joists are placed below the plate, fire blocking must be placed below or back of ledger board supporting them. When the floor joists are placed against the studding and parallel to the plane of the wall, one row of blocks will be accepted. Where eeiling joists do not rest upon the plate, one row of blocks must be put in. Fire blocking at first floor joists shall consist of wood blocking two inches thick, or four inches of brickwork extending from sill to underside of floor board, either against or between studding, and must extend entirely around the building.

Section 9. All basement walls of frame or wooden buildings shall not be less than ten inches thick if of concrete, and twelve inches thick of other masonry and need not have footings unless the nature of the earth requires them. When such wall is eight feet or more above the surface of the ground, it shall not be less than twelve inches thick.

#### SIZES AND SPACES OF FLOOR JOISTS

Section 1. Buildings of the dwelling house class may have floors of the sizes and spacing as in the following table, provided the sizes are sufficient for the loads imposed on them according to the requirements in this chapter.

Section 2. Attic floors and ceiling joists 12 foot span, joists 2x6, 16 inches o. c., 15 foot span, 2x8 joists, 16 inches o. c.

Section 3. Other floors, 12 foot span, 2x8 joists, 16 inches o. c.

14 foot span, 2x8 joists, 16 inches o. c. 16 foot span, 2x10 joists, 16 inches o. c. 18 foot span, 2x12 joists, 16 inches o. c.

These sizes are based on the use of spruce or fir lumber. Larger spans would have joists properly computed. All floor joists shall be doubled under all partitions and spiked together.

#### BRIDGING

Section 1. Floor joists shall have diagonal bridging of not less than 1x2 pieces cut to fit with two nails in each end of each piece. No bridging shall be more than 8 feet from the end of the joist with which it is used.

#### STUD WALLS AND PARTITIONS

Section 1. The studding in outside walls of wooden buildings shall be at least 2x4 set not more than 16 inches o.e. Sills of wooden buildings shall be at least 4x6 either solid or made up of two 2x6 pieces spiked together, or the western method of framing may be employed by which two joists spiked together are used upright as a sill. Plates for outside walls shall be at least 4x4 or solid or made of two 2x4 spiked together. Joists shall be held on the outer walls by 1x6 ledger boards let into the studs, or plates not less than 4x4. Outside walls shall be sheathed with 7-8 inch sheathing securely nailed or with some other building material sufficiently strong in the opinion of the Inspector.

Section 2. Partitions shall be made of 2x4 studs not over 16 inches o.c. or of 2x6 where specially required, with 2x4 or 2x6 partition caps. These are to rest on 2x4 or 2x6 sole pieces or are to be carried through to the partition cap below. Partitions, not bearing, may be of 2x3 stude 16 inches o.c. or 2x4 flatwise, 16 inches o.c.

Double studs at all door and window openings.

All partitions shall have at least one row of bridging the full width of the studs.

Sizes of dimension lumber given in inches.

Section 3. All openings in outside wall and in bearing partitions shall be properly trussed.

#### MILL CONSTRUCTION

Section 1. Floors and roofs may be constructed in the socalled mill construction using wooden girders, posts and tongued and grooved plank, the various parts being put together and of sufficient sizes according to the best recognized practice with regard to such construction.

#### STAIRWAY, AIR, AND LIGHT SHAFTS

Section 1. Every second class building more than three stories high, and every first class building hereafter erected and used above the first story as a warehouse or store for the storage or sale of merchandise, shall have all shafts for stairways, air, or light, inclosed with fireproof construction, except that an independent, monumental stairway extending from basement to second story may be constructed without inclosures. Such inclosures shall be supported on footings, or fireproof supports and framing, and shall, if inclosing stairs, have approved self-closing or automatic fire doors, and all openings in said inclosures shall have metal frames and sashes, and be glazed with wire glass.

#### ELEVATOR SHAFTS

Section 1. Elevators serving more than one story shall be inclosed. All shafts for elevators shall be inclosed with brick walls or with fireproof partitions which do not depend on wooden beams or floors for support. When an elevator shaft extends down into a basement, such portion of the shaft including the space occupied by the machinery shall be constructed of brick or concrete and be fitted with automatic fize doors not less than one and three quarter (1 3-4) inches thick. When such shafts are not placed next to an outside wall with window openings therein, and serve more than one story, they shall be carried at least three (3) feet above the roof of the bnilding and be covered with a skylight.

Section 2. Doors opening into shafts must be solid sliding or hinged doors, of metal or covered with metal, and if glazed to have wire glass.

#### DRY ROOMS

Section 1. No combustible material shall be permitted in the construction of any dry room hereafter erected, in which a temperature of 125 degrees Fahrenheit or over may exist. If a temperature under 125 degrees Fahrenheit is to be used, the dry room may be constructed of wood, but it shall be lined throughout with 1-8 inch asbestos covered with sheet metal.

Section 2. If windows are placed in wall or ceilings of dry rooms they shall be of wired glass set in fixed incombustible sash and frames.

### ELECTRICAL INSTALLATIONS

Section 1. No alterations or additions shall be made in the existing wiring of any building, nor shall any building be wired for the placing of any electric lights, motors, heating devices, or any apparatus requiring the use of electrical current, nor shall any alterations be made in the wiring in any building after inspection, without first notifying the Inspector

and securing a permit therefor, except minor repair work, such as repairing flush and snap switches, replacing fuses, changing lamp soekets and receptacles, taping bare joints and repairing drop cords. Application for such permit, describing such work, shall be made by the person, firm or corporation installing same and permit when issued shall be to such applicant.

Section 2. Upon the completion of the wiring of any building, it shall be the duty of the person, firm or corporation installing the same to notify the Inspector, who shall inspect the installation and if it is found to be fully in compliance with this ordinance, he shall issue to such person, firm or corporation for delivery to the owner, a certificate of inspection granting his approval for the connection to the electrical service. All wires which are to be hidden from view shall be inspected before concealment and any person, firm or corporation installing such wires shall notify the Inspector that such work is ready for inspection.

Section 3. The Inspector shall make periodically a thorough reinspection of the installation in buildings of all electric wiring, electric devices and electric material now installed or that may hereafter be installed, within the City of Keene, and when the installation of any such wiring, devices or material is found to be in a dangerous or unsafe condition the person, firm or corporation owning, using or operating the same shall be notified and shall make the necessary repairs or changes required to place such wiring, devices and material in a safe condition and have such work completed within fifteen days, or any longer period specified by the Inspector in said notice. The Inspector is hereby empowered to disconnect or order the discontinuance of electrical service to such wiring, devices or material so found to be defectively installed until the installation of such wiring, devices and material has been made safe as directed by the Inspector.

Section 4. All electrical installations shall be in accordance with the National Electrical Code, except the wiring methods described under article five (5), Sections 501 and 502, of the National Electrical Code shall not be permitted.

All electrical installations shall be made in rigid conduit, armored cable, or metal molding, approved by the Underwriter's Laboratories.

Section 5. The inspector shall keep a record of all electrical permits issued and inspections made.

#### SAFETY OF DESIGN

Section 1. All parts of every building shall be designed to safely carry the loads to be imposed thereon, and shall in all other respects conform to good engineering practice.

#### SIGN BOARDS

Section 1. No sign board or bill board for advertising purposes or purposes of display shall be erected without a permit from the Inspector of Buildings. If the petition prays for the erection of a sign board of greater size than 36 square feet, same shall be granted only after seven days' notice in writing has been given by the Inspector to the owners of dwelling houses located within 200 feet of the proposed site, provided that this section shall not apply to signs or other devices erected and maintained in conformity with the law and shall advertise or indicate either the person occupying the premises in question, or the business transacted thereon, or advertise the property itself or any part thereof for sale or to let, and shall contain no other advertising matter.

#### NUMBERING OF BUILDINGS

Section 1. Every owner, occupant, or person having control of any dwelling house or other building within the City of Keene, except the sparsely settled portions thereof, shall, at his own expense, cause said building to be numbered with

figures at least two inches in height, and conspicuously placed according to the directions of the Inspector.

Section 2. Said numbers shall, in the business portions of the city, eover a frontage of ten feet more or less, and in the resident portions of the city, a frontage of twenty-five feet more or less, at the discretion of the Inspector and be measured continuously from end to end of the street lane, alley, or court. The odd numbers shall be on the right hand side of the street going from the principal street from which it leads, and the even numbers opposite the smaller odd numbers.

Section 3. The Inspector shall assign a new number wherever he finds that the number in use is incorrect, but he shall not have the authority to renumber a street unless so ordered by the Mayor and the Board of Aldermen.

Section 4. Any owner, occupant, or person, having control of any dwelling house or other building, who shall refuse or neglect to comply with the provisions of this ordinance within ten days after a notice in writing is delivered to such owner, occupant, or person, of the number or numbers assigned said building by the Inspector, shall for each and every offense forfeit and pay a penalty of not less than two (2) or more than twenty (20) dollars.

#### BOARD OF APPEAL

Section 1. If any party or person is aggrieved by the decision of the Inspector, he may take an appeal therefrom by filing a petition with the Mayor, stating his grounds for said appeal, and depositing at the same time the sum of five (5) dollars. The Mayor shall then appoint three disinterested parties to hear the questions at issue and to pass on the work or material in question, or render their finding on the question at issue. If the appeal is sustained, no charge shall be made therefor. But if the Inspector is sustained, the petitioner shall pay the cost of said appeal.

The members of said Board shall be paid fair compensation for each case referred to them by the Mayor, the minimum charge being one (1) dollar for each appeal.

#### PENALTY FOR VIOLATIONS

Section 1. Any and all persons who shall violate any of the provisions of this ordinance or fail to comply therewith, or who shall violate or fail to comply with any order or regulation made thereunder or who shall build in violation of any detailed statement of specifications or plans submitted and approved thereunder, or any certificate or permit issued thereunder, shall severally for each and every such violation and non-compliance respectively, forfeit and pay a penalty in the sum of twenty-five (25) dollars. The imposition of one penalty for any violation of this ordinance shall not excuse the violation, or permit to continue; and all such persons shall be required to correct or remedy such violations or defects within a reasonable length of time; and when not otherwise specified, each ten days that prohibited conditions are maintained shall constitute a separate affense.

Section 2. The application of the above penalty shall not be held to prevent the enforced removal of prohibited conditions.

#### CONFLICTING ORDINANCES REPEALED

Section 1. All ordinances and parts of ordinances inconsistent herewith are hereby repealed.

#### INVALIDITY

Section 1. The invalidity of any section of this ordinance shall not affect the validity of any other section or provisions of this ordinance.

#### DATE OF EFFECT

Section 1. This ordinance shall take effect and be in force from and after its passage, and legal publication. Passed December 15, 1927.

#### TO THE CITY OF KEENE: KEENE, N. H.

Clement J. Woodward, late of Keene, New Hampshire, under the Second Paragraph of his will left to the City of Keene the sum of \$300 to be held in trust and the income expended for the care and maintenance of his cemetery lot in Woodland Cemetery.

I enclose herewith a copy of the Second Paragraph of his Will.

I am ready to pay this money to the city upon its acceptance of the legacy.

> Yours very truly, PHILIP H. FAULKNER, Executor of will Clement J. Woodward.

#### SECOND PARAGRAPH OF THE WILL OF CLEMENT J. WOODWARD, LATE OF KEENE, N. H.

"I give and bequeath to the City of Keene the sum of Three Hundred Dollars, (\$300.00), to have and to hold the same in trust as a perpetual fund, to keep the same suitably and safely invested and to spend the annual income thereof for the care and maintenance of my cemetery lot in Woodland Cemetery in said Keene."

# A JOINT RESOLUTION relating to the Clement J. Woodward

Cemetery Fund.

Resolved by the City Councils of the City of Keene, as follows:

That the city of Keene, by its councils, hereby accepts the Clement J. Woodward Cemetery Fund of Three Hundred Dollars, in trust, however, the income only to be used in the care of his cemetery lot in Woodland Cemetery. The city clerk shall receipt for said fund, which shall be invested by the Trustees of Trust Funds according to law.

Passed December 15, 1927.

A JOINT RESOLUTION relating to two street lights.

Resolved by the City Councils of the City of Keene, as follows:

That two street lights be installed in Edgewood at the following locations:

(1) At the corner of Kenworth Ave. and Edgewood Ave.

(2) At the corner of Kenworth Ave. and Walker St.

Passed December 15, 1927.

A JOINT RESOLUTION of thanks to the Zoning Commission.

Resolved by the City Councils of the City of Keene, as follows:

That, whereas we are impressed by the untiring energy and public spirit of the Zoning Commission, in securing for the City of Keene its Zoning Ordinances and its maps and plans, suggesting future municipal development.

Resolved, That the City of Keene, by its councils, hereby expresses to the individual members of the Zoning Commission its appreciation of their long continued and gratuitous labor in this behalf; and especially to Philip H. Faulkner, Esq., for the use of his office for a meeting place; and to Samuel Wadsworth Esq., for the free use of his maps and plans and the benefits of his long experience as the city's Consulting Engineer.

Passed December 15, 1927.

. . • 

.

•

.

.

.

•

۰.

## REPORT OF FINANCE COMMITTEE

The Joint Standing Committee on Finance lay before the City Councils the following statement of all receipts and expenditures from December 1, 1926, to December 1, 1927, together with a schedule of the property, real and personal, belonging to the city, and the value thereof, and the amount of the city debt.

#### **EXPENDITURES**

#### ORDINARY CITY CHARGES

Balance from last year, Appropriation. Arthur Olson, rent collected, Rent of City Hall, collected by Messenger Wright. Rent of store,	\$2,015 18,000 117 1,714 600	00 50 00		
Telephone tolls collected,	3	38		
House numbers sold and discount,	2	29		
-			\$2,252 2	21
Paid Arthur R. Jones, salary, mayor,	\$500	00		
Arthur Olson, salary, solicitor,	250	00		
Roy M. Pickard, salary, solicitor,	250	00		
Walter M. Hubbard, salary, auditor,	350	00		
Frank H. Whitcomb, salary, city clerk,	2,000	00		
Charles S. Wright, salary, city messenger,	1,200	00		
Arthur L. Wright, salary, treasurer,	25	00		
Walter R. Porter, salary, treasurer,	75	00		
Harry E. Gale. salary, clerk of common				
council,	100	00		
Bertram A. Powers, salary, tax collector,	2,000	00		

C. B. Perry & Sons, bond of tax collector,	60	00
Florence H. Frary, assisting tax collector,	936	00
Edwin D. Hayward, salary, sealer of		
weights and measures,	450	00
Edwin D. Hayward, salary, assessor,	500	00
Edwin D. Hayward, for unusual and		
extraordinary services,	150	00
Ralph E. Proctor, salary, assessor,	500	00
George H. Lesure, salary, assessor,	500	00
Clarence A. Chase, assisting assessors,	29	17
Clesson Blaisdell, assisting assessors,	29	17
Frank H. Brown, assisting assessors,	29	17
Andrew N. Hinds, assisting assessors,	31	26
Frank B. Kingsbury, assisting assessors,	29	17
Bertram A. Powers, expenses, Manchester,	12	00
Association of New Hampshire Asses-		
sors, dues,	2	00
Walter T. Nims, inventory cards, etc.,	67	50
A. E. Martell Co. record sheets,	147	75
J. A. Wright & Co., folding and printing		
inventories,	63	00
Mary E. Stapleton, assisting assessors,	250	50
Maud B. Russell, assisting assessors,	167	50
Keene Police department, city hall officer,	119	50
C. C. Beedle Piano Co., rent of piano,	50	00
John H. Pender, taxi service. assessors,	<b>4</b> 3	25
Leon M. Fitch, teams, assessors,	13	50
Lucian Brassard, truck hire, sealer,	13	00
Winfield M. Chaplin, transfers, recording		
tax sales, etc.,	81	00
Charles S. Wright, supervisor,		00
Carlos L. Seavey, supervisor,	152	
Henry L. Barrett, supervisor,	112	
Charles A. Kingsbury, supervisor,	122	
Robert J. Patten, supervisor,	122	
tioner o. ration, supervisor,	144	00

154

.

.

	450	0.0
Manley W. Jones, services, city hall,	473	
Manley W. Jones, preparing polling places,	11	
George Sharkey, moving booths,	10	
Milan W. Fitch, use of ward room,	26	50
Robertson Motor Company, use of ward		
room,	30	
Charles S. Wright, preparing polling places,	20	00
Pike & Whipple, use of furniture,	12	50
F. J. Bennett Co., use of ward room,	75	00
Michael E. Drogue, work, city hall,	137	40
Albert W. Drogue, work, city hall,	21	25
Roy S. Drogue, work, city hall,	32	50
Elwin F. Sprague, work, city hall,	82	50
Gordon Ayer, work, city hall,		50
John H. Adams, work, city hall,	1	00
Martin Powers, work, city hall,	5	00
Ralph Huse, work, city hall,	1	00
Frederick E. Farrar, work, city hall,		50
Harold Hill, work, city hall,		50
Frederick DeLude, work, city hall,	7	00
Norman Wright, work, city hall,	2	00
Raymond A. Bleau, work, city hall,	13	00
John E. Pickett, work, city hall,	6	00
Lewis H. Dean, work, city hall,		75
Edward Small, work, city hall,		50
Mary J. Calkins, work, city hall,	196	
Richard Gay, work, city hall,		00
Howard Wheelock, work, city hall,		00
Glenroy W. Scott, services, city hall,		00
· · · · · · · · · · · · · · · · · · ·		57
Spalter's Book Store, goods,		
Keene Water Works, water rates,	101	43
New England Telephone & Telegraph Co.,		
instruments and tolls,	147	57
Public Service Company of New Hampshire,		
gas and electric lighting,	549	07

G. H. Tilden & Company, goods,	152	
Clergymen and others, reporting marriages,	37	
Physicians, reporting births and deaths,	124	75
Frank H. Whitcomb, recording vital		
statistics, etc.,	198	70
Mabel W. Phelps, copying,	166	95
Public Service Company of New Hamp-		
shire, goods,	51	43
G. H. Aldrich & Sons, insurance,	33	85
Cheshire County Insurance Agency,		
insurance,	2	00
Mason Insurance Agency, insurance,	58	00
A. Burt Palmer, insurance,	58	25
The Bullard & Shedd Co., goods,	15	00
W. & L. E. Gurley, goods, sealer,	10	80
Arthur A. Wallace, salary, moderator,	15	00
Bertram A. Powers, salary, moderator,	15	00
George F. Kingsbury, salary, moderator,	15	00
Daniel M. Spaulding, salary, moderator,	15	00
Eugene M. Keyes, salary, moderator,	15	00
William J. Callahan, salary, clerk, etc.,	19	50
Glenn N. Rowell, salary, clerk, etc.,	19	50
Leroy E. Fiske, salary, clerk, etc.,	19	50
Edwin D. Hayward, salary, clerk, etc.,	19	50
Joseph A. Barcomb, salary, clerk, etc.,	20	00
Albert C. Graves, salary, selectman, etc.,	16	50
Robert M. Clark, salary, selectman, etc.,	16	00
Ernest W. Cronk, salary, selectman, etc.,		50
Don J. Williams, salary, selectman, etc.,	16	50
	16	50
Louis B. Seavey, salary, selectman, etc.,		
Sidney J. Sawyer, salary, selectman. etc.,	16	00
William F. Barrett, salary, selectman, etc.,	15	
Hervey J. Bemis, salary, selectman, etc.,	16	
Orvis B. Fairbanks, salary, selectman, etc.,	16	00
Wilder F. Gates, salary, selectman, etc.,	16	50

Lewis H. Dean, salary, selectman, etc.,	16	00
Frank E. Chase, salary. selectman, etc.,	16	50
Joseph A. Dennis, salary, selectman, etc.,	17	00
Richard J. Keyes, salary, selectman, etc.,	17	50
Albert K. Proell, salary, selectman, etc.,	17	00
Keene New Hampshire Post Office, re-		
quest envelopes,	258	23
C. F. Woreester, repairs,	240	20
Sentinel Printing Company, reports, etc.,	3.593	24
Knowlton & Stone Co., goods,	43	04
Nils A. Hanson, repairs,	1	00
W. P. Chamberlain Co., repairing flag, etc.,	6	85
The George T. Johnson Co., paper,	* 3	75
The Price & Lee Co directories,	12	00
American Railway Express Co., express,	1	50
Trimount Press, tickets.	54	57
Nims Plumbing Co., goods and labor,	40	52
Charles S. Wright, book rack,	9	50
Fordyce J. Thomas, repairs, curtain, etc.,	163	14
The Fuller Brush Co., brushes,	7	90
Clarence E. Stickney, goods and labor,	20	59
The Merchants National Bank of Boston,		
legal opinion and certification,	85	00
Cheshire Coal Company, coal,	584	30
Leon M. Willard, goods and labor,	301	41
Elliot Fisher Corporation, inspection and		
repairs.	1	50
Bloomer & Haselton, steps for stage,	7	50
Homer L. Trask, copy of Latchis petition,	39	00
Shea & Culliton, goods,		70
Remington Typewriter Co., repairing		
tax office machine,	20	00
Pearson Bros., paint for flag pole,	1	10
Roy J. Wilder, painting flag pole,	13	90
W. V. Toomey & Co., repairing boiler,	18	
, in a contract of the contrac	~~~	

ø

Gordon-Bissell Post, flags and sockets,	10	00
Frank J. Guyette, painting, etc., city hall,	315	73
Burroughs Adding Machine Co., repair-		
ing tax office machine,	4	15
Eva B. Rule, refund tax of 1925,	17	15
Arthur Olson, services in Country Club case,	75	00
Highway department, labor, etc.,	11	50
Stewart, Warren Co., treasurer's receipts,	23	42
Central Market Co., goods,	2	25
A. E. Martell Co., transfer unit,	7	35
Enterprise Plating Company, house numbers,	23	22
John H. Smith, refund on tax assessment,	48	85
Carter Coal Company, coal,	24	06
Charles O. Blake, examining land,	14	96
Henry Nims, examining land,	14	24

\$21,143 01

\$1,309 20

Balan	ce	to	new	aecor	int,
-------	----	----	-----	-------	------

# BALLOT INSPECTORS

Balance of appropriation,		\$100 00
Paid Ethel B. Davis, inspector,	$$5 \ 00$	
Milan F. Jones, inspector,	5 00	
Joseph A. Ryan, inspector,	5 00	
Theodore P. Barton, inspector,	$5 \ 00$	
Verne C. Swan, inspector,	$5 \ 00$	
George J. Bennett, inspector,	5 00	
Bernard J. Gilbo, inspector,	$5 \ 00$	
Arthur E. Gunn, inspector,	$5 \ 00$	
Mildred E. Kingsbury, inspector,	$5 \ 00$	
John H. Fitzgerald, inspector,	$5 \ 00$	
William T. Winn, inspector,	$5 \ 00$	
Daniel E. Hathorn, inspector,	$5 \ 00$	
William E. Sweeney, inspector	5 00	
Lula F. Lesure, inspector,	$5 \ 00$	

ANNUAL REPORT				<b>1</b> 59
Roger W. Goodnow, inspector, Thomas R. Pickett, inspector, Michael A. Holleran,	5	00 00 00		
-			\$85	00
Balance unexpended,		_	\$15	00
BOUNTY ON HEDGEH	OGS			
Received from the State of New Hampshi	ire,		\$7	00
Paid account overdrawn,	\$6	20		
Paid Clarence F. Worcester, bounty,		20		
Fred S. Wyman, bounty,		40		
Arthur DeBell, bounty,		20		
Robert E. Cota, bounty,		60		
Charles E. Vigneau, bounty,	1	40		
Harry Phillipson, bounty,	6	00		
Fred E. Bedau, bounty,		20		
Frank B. Kingsbury, bounty,		20		
Perley E. Howard, bounty,	17	40		
E. G. Mizo, bounty,		80		
Paul Shrepla, bounty,		20		
Lawrence W. Mark, bounty,		60		
Ernest Hudson, bounty,		80		
Hollis W. Wilber, bounty,		80		
Lawrence Gourley, bounty,		40		
Gordon Neaves, bounty,		20		
-			\$30	
			\$36	60
Account avandraum			¢90	60

Account overdrawn,

# CITY PAUPERS

Balanee from last year,	\$141 78
Appropriation,	4,000 00
Additional appropriation,	$1,550\ 00$

			\$5,691	78
	± 100	0.0	φυ,υστ	10
Paid Fred C. Nims, salary, overseer,	\$400	00		
Cheshire County Savings Bank, rent, Mrs.		~ ~		
Wellington,	192			
Robert F. Carroll, rent, Mrs. Hulslander,	172			
Laura Darby, support of self,	300			
Ellen Horrigan, support of self,	180	00		
New Hampshire Orphans' Home, Kenneth				
Locke,	182	75		
George E. Mason, support of self,	150	00		
Wilfred C. Rivers, wood,	237	25		
W. L. Goodnow Co., goods, Purrier and				
Besaw,	42	65		
Golden Rule Farm Homes Association,				
G. and S. Beauregard,	253	62		
Eugenie Wheeler, rent, William Young,	132	00		
Melvin I. Pishon, Ella Stone,	100	00		
John Tasoulas, goods, Grover Gee,	20	34		
Mrs. Henry Voudren, Mrs. Wm. Foley,	180	00		
Shea & Culliton, goods, Punt,	29	80		
John M. Duffy, rent, Mrs. Hubbard,	35	00		
Charles S. Walker, services,	26	00		
County of Cheshire, care of poor,	2,162	38		
Amsden's Shoe Store, goods, Mrs. Foley,	10	98		
A. J. Cloutier, taxi service,	5	00		
The Bullard & Shedd Co., goods, Foley				
and Boyle,	10	00		
Charles L. Smith, wood, Laura Darby,		00		
John H. Pender, taxi service, Ellen Weeks,				
Laconia,	35	00		

Grace A. Richardson, Ellen Weeks, Lacon	ia, 14	00
Minetta Estey, Mary E. Breed,	180	00
O. J. Howard & Co., transporting an un-		
known man,	50	00
Gordon Conboy, dentistry, Harry Kelley,	3	00
Cemetery Department, burial, Parkhurst,	12	00
Elliot Community Hospital, Mrs. Bruder,	50	00
The Aldrich Company, burial of Mr.		
Parkhurst,	50	00
O. H. Hubbard, services, Mrs. Foley,	3	00
Frank Huntress, rent, Jennie Nichols,	16	00
Mildred Bruder, support of self,	60	00
Gladys Piper, support of self,	30	00
Jennie Nichols, support of self,	24	00
Peter Cota, rent, Hulslander,	7	50
Kazanas Bros., goods, Jean Lecuyer,	5	04

# \$5,376 79

Balance to new account,

## COUNTY PAUPERS

Paid Cheshire County Savings Bank, rent,		
Annie Larkin,	108	00
Mrs. Edward Coffey, support of self,	120	00
Johanna Curran, support of self,	144	00
Ervin J. Davis, wood, Geo. W. Davis,	38	64
William Emery, rent, Mrs. Roy Sprague,	216	00
Joseph Fish, care of F. & L. Hall,	144	00
Emma Flibotte, support of self,	120	00
James Magner, support of self,	120	00
Mrs. Charles F. McCann, support of self,	30	00
Ida M. Petts, support of self,	120	00
Mary E. Sparrow, rent, Mrs. C. Farnum,	144	00
John H. Smith, rent, Anna Johnson,	144	00
Mrs. Roy Sprague, support of self,	220	00

\$314 99

		~ ~
Frank Trubiano, support of self,	60	
Arthur A. Wallace, rent, Mrs. McCan,	120	00
Mrs. William T. Winn, care of Nellie		
Mahar,	120	
Wilfred C. Rivers, wood,	313	
W. L. Goodnow Co., goods,	117	98
Giffin Coal Co., coal, Puppalo,	63	36
Geo. E. Holbrook & Co., goods, Puppalo,	25	00
Grace A. Richardson, food, Puppalo,	8	00
Mattio Massiello, goods, Croteau and		
Barcomb,	35	00
Fred C. Nims, railroad fares paid,	23	57
Charles S. Walker, services,	81	00
Milton Fisher, support of self,	12	00
Amsden's Shoe Store, goods,	20	65
Michael Lis, goods, Secore,	89	98
W. H. Philbrick, expenses N. H. Hos-		
pital for Pierce,	88	00
White Front Market, goods, Henry		
Duplease,	20	40
John H. Woodbury, moving shack, Davis,	10	
George D. Bowker, rent, Milton Fisher,	36	
Vera Wilmot, support of self,	45	
Elliot Community Hospital, care of poor,	264	
Grace E. Turner, Lester A. Turner,	100	
Charlotte Robideau, support of self,		00
Frank Occhipinti, goods, Walter F. Hayden,		00
Joseph E. Davis, wood, Geo W. Davis,		56
		50
Beatrice Swatzer, rent, Gunnerson,		
Walter H. Lacey, scrvices,	19	
Mrs. Henry Croteau, support of self,		00
Carl Johnson, milk, Mrs. Henry Croteau,		55
Maud R. Putney, rent, Mrs. Henry Croteau,		50
John J. Brosnahan, examination,	10	00
Mrs. Israel Cotu, support of self,	20	00

Mrs. George Rockwell, support of self, 30 00

# \$3,652 16

# HIGHWAY DEPARTMENT

Balance from last year, Appropriation, general highway main-	\$7,920	81		
tenance,	35,000	00		
Permanent improvement of bridges,	2,000			
New equipment,	5,000			
Street cleaning,	3,300			
Snow removal,	3,000			
Street signs,	250			
Zone painting,	600	00		
Rubbish collection,	500	00		
New sidewalks,	3,000	00		
Grading new and old streets,	10,000			
Engineering,	1,000	00		
Deposited by superintendent,	7,935	55		
		\$	\$79,506	36
Paid Arthur A. Wallace, salary, super-	40.000		379,506	36
intendent.	\$3.000	00	379,506	36
intendent, Frank H. Whiteomb, weekly pay-rolls,	33,135	$\begin{array}{c} 00\\ 31 \end{array}$	379,506	36
intendent, Frank H. Whiteomb, weekly pay-rolls, Carter Coal Company, coal,	33,135 141	00 31 49	379,506	36
intendent. Frank H. Whiteomb, weekly pay-rolls, Carter Coal Company, coal, Keene Woodenware Company, lumber,	33,135 141 385	00 31 49 33	379,506	36
intendent. Frank H. Whiteomb, weekly pay-rolls, Carter Coal Company, coal, Keene Woodenware Company, lumber, Conant Machine Co., sprocket chain,	33,135 141 385	00 31 49	379,506	36
intendent. Frank H. Whiteomb, weekly pay-rolls, Carter Coal Company, coal, Keene Woodenware Company, lumber, Conant Machine Co., sprocket chain, Standard Oil Company of New York,	33,135 141 385 2	00 31 49 33 85	379,506	36
intendent. Frank H. Whiteomb, weekly pay-rolls, Carter Coal Company, coal, Keene Woodenware Company, lumber, Conant Machine Co., sprocket chain, Standard Oil Company of New York, gasoline,	33,135 141 385 2 2,788	00 31 49 33 85 12	379,506	36
intendent. Frank H. Whiteomb, weekly pay-rolls, Carter Coal Company, coal, Keene Woodenware Company, lumber, Conant Machine Co., sprocket chain, Standard Oil Company of New York, gasoline, Davis & Harris Oil Co., oil,	33,135 141 385 2 2,788 96	00 31 49 33 85 12 75	379,506	36
intendent. Frank H. Whiteomb, weekly pay-rolls, Carter Coal Company, coal, Keene Woodenware Company, lumber, Conant Machine Co., sprocket chain, Standard Oil Company of New York, gasoline, Davis & Harris Oil Co., oil, Sibley Oil Co., oil,	33,135 141 385 2 2,788 96 207	00 31 49 33 85 12 75 09	379,506	36
intendent, Frank H. Whiteomb, weekly pay-rolls, Carter Coal Company, coal, Keene Woodenware Company, lumber, Conant Machine Co., sprocket chain, Standard Oil Company of New York, gasoline, Davis & Harris Oil Co., oil, Sibley Oil Co., oil, Keene Oil Co., Inc., oil,	33,135 141 385 2 2,788 96 207 94	00 31 49 33 85 12 75 09 55	\$79,506	36
intendent. Frank H. Whiteomb, weekly pay-rolls, Carter Coal Company, coal, Keene Woodenware Company, lumber, Conant Machine Co., sprocket chain, Standard Oil Company of New York, gasoline, Davis & Harris Oil Co., oil, Sibley Oil Co., oil, Keene Oil Co., Inc., oil, Henry G. Neugebauer, goods,	33,135 141 385 2 2,788 96 207 94 7	00 31 49 33 85 12 75 09 55 72	\$79,506	36
intendent, Frank H. Whiteomb, weekly pay-rolls, Carter Coal Company, coal, Keene Woodenware Company, lumber, Conant Machine Co., sprocket chain, Standard Oil Company of New York, gasoline, Davis & Harris Oil Co., oil, Sibley Oil Co., oil, Keene Oil Co., Inc., oil,	33,135 141 385 2 2,788 96 207 94 7	00 31 49 33 85 12 75 09 55 72 72 72	\$79,506	36

Robertson Motor Co., goods, etc.,	823	75
	1,332	
Leon M. Fitch, roadster, etc.,	513	
Louis E. Roundy, goods,		50
Elwin H. Applin, goods and repairs,	429	
Auto Supply Co., goods,		25
F. J. Bennett Co., goods.	359	90
Wilson's Ignition Shop, goods, etc.,		01
Clarence E. Stickney, iron,		73
Knowlton & Stone Co., goods,	752	00
Pearson Bros., goods,	69	65
Spencer Hardware Co., goods,	243	91
Joseph E. Saunders, shoeing, etc.,	101	55
Frank J. Avery, shoeing, etc.,	299	49
M. S. Perkins Machine Co., goods, etc.,	61	31
Nils A. Hansson, goods, etc.,	772	90
Keene Water Works, water rates,	6	00
Keene Water Works, use of compressor, etc.,	22	16
New England Telephone & Telegraph Co.,		
use of instruments and tolls,	111	10
Public Service Company of New Hamp-		
shire, lighting,	41	88
Public Service Co. of New Hampshire, goods	,	98
American Railway Express Company, ex-		
press,	42	59
Boston & Maine Railroad, freight,	2,190	20
Stover Mfg. Co., rod, etc.,	2	48
William T. Vaughn, repairs, etc.,	11	60
Keene Coal Company, coal,	96	17
Archie C. Gillis, services,	39	00
First Congregational Society, land rent,	12	00
Winfield M. Chaplin, recording deeds,	2	00
Good Roads Machinery Company, Inc.,		
snow plow, etc.,	298	26
A. E. Fish & Company, shavings,	12	80

Eastern Tractors Company, goods,	232	39
Holbrook Grocery Co., salt,	8	91
Abbott Grocery Co., salt,	8	42
A. E. Fish & Co., goods and labor,	83	52
Mason Insurance Agency, insurance,	364	19
A. Burt Palmer, insurance,	122	60
Cheshire County Insurance Agy. insurance,	229	47
Abbott-McKay Corporation, goods,	14	96
Spaulding-Moss Co., guides and pens,	15	22
G. H. Tilden & Co., goods,	3	98
Spalter's Book Store, goods,	32	40
Franklin H. Ingalls, goods and repairs,	5	75
J. Cushing Co., oats, etc.,	247	94
Geo. H. Eames & Son, oats, etc.,	147	05
Robert C. Jones Estate, repairs, etc.,	220	67
Arthur G. Myers, gasoline,	2	70
W. V. Toomey & Co., pipe, labor, etc.,	84	64
Central Market Co., goods,	3	94
Carter Coal Co., coal,	72	10
Gale E. Hill, brazing, etc.,	42	05
Leon M. Willard, goods,		00
Dyar Sales & Machinery Co., blade,		75
The Price & Lee Co., directory,		00
Herman C. Rice, lettering and painting,	12	
Amsden's Shoe Store, boots,	20	
W. H. Brooks, repairs, etc.,	12	
Buff & Buff, repairing transit,	58	
G. H. Aldrich & Sons, insurance,	143	
Beaver Mills, lumber,		46
Kinney Manufacturing Co., broom wire, etc		
Contract Waterproofing Co., pea stone,	10	00
Springfield Waste Company, waste,		50
American Tar Company, tarite special,	2,064	
Walter T. Nims, signs, blanks, etc.,	46	
The Fuller Brush Company, push brooms,	10	44

.

•

American Steel & Wire Co., concreter		
reinforcem'ent,	107	60
John J. Brosnahan, services, C. H. Dodge,	25	00
The Conneaut Shovel Co., shovels,	9	00
Headley Good Roads Co., viafalt,	52	48
Flora M. Russell, water trough,	3	00
The Continental Products Co.,	95	55
Fordyce J. Thomas, carpenter work,	7	40
Wamblu Corporation, stripping,	124	67
North East Metal Culvery Co., culverts,	413	61
John B. Varick Co., goods,	3	60
Dominion Signal Company, danger signals,	157	29
Acme White Lead and Color Works, red		
and white paint,	19	)4 80
Massachusetts Broken Stone Co., stone,	660	67
John L. Barrett, labor,	26	
Bean & Symonds Co., lumber,	837	70
Buffalo Steam Roller Co., packing,		25
Charles S. Walker, services, Clifton Carey,		00
Joseph P. Pratte, drawing,		00
Clarence E. Stickey, goods and labor,		30
Army & Navy Store, canvas cover,		25
Oliver J. Champagne, repairs, etc.,		36
Carey Chair Co., pins and sawdust,		20
DuPont DeHemours Co., white traffic paint,	11	
Bert Hood, slabs,		87
W. P. Chamberlain Co., goods,		00
The Bond Company, barrows and picks,	37	
River Plate Steel Co., steel for picks,	70	70
James C. Austin, gravel,		70
Alice Barnard, gravel,	20	60
Robert B. Chase, gravel,		40
Keene Country Club, gravel,		25
George H. Davis, gravel,		20
Leon Ellis, gravel,	T	20

Donloss Fillia anastal	1	90
Perley Ellis, gravel, Russell Ellis, gravel,	37	20
Irving Estey, gravel,		30
Wilder F. Gates, gravel,	184	
Byrd G. Hamilton, gravel,	2	90
Eldridge J. Haywood, gravel,	5	80
Carl Johnson, gravel,	1	60
Charles A. Kingsbury, gravel,	3	30
D. Arthur Mosher, gravel,	1	00
Henry M. Nims. gravel,	23	70
Henry W. Nims, gravel,	11	00
Elmer E. Russell, gravel,	7	80
Harry A. Speckman, gravel,	1	50
Mrs. Fred G. Waldo, gravel,		40
F. Morris Wheeler, gravel,	14	90
Fred W. Knight, work and gravel,	168	85
Walter L. Moore, gravel, work with team,	40	00
Fred O. Hamblet, work,	63	10
Dean S. Russell, work,	78	37
Andrew E. Towne, plowing walks,	152	55
Edward H. Fletcher, plowing walks,	31	50
Clarence N. Holman, plowing walks,	40	00
Merchants Motor Delivery Co., plowing		
roads,	200	00
Dean S. Russell, hay,	105	61
Edward H. Fletcher, hay,	225	
Kurt F. Hornig, breaking roads,	13	
Harry Phillipson, ploughing,		70
G. M. Towns, removing snow,		00
John E. Martwell, work on road,		90
John H. Woodbury, work,	25	
Chase Handle Co., pick handles,	11	
North Bros. Manufacturing Co., gears,		12
W. L. Mason Co., pens,		00
Waldo Bros. & Bond Co., drive chain, etc.,		73
n and Dros. & Dona Oo., arrive chain, etc.,	U	10

L. A. Davis, breaking roads, Fitch Motor Co., Inc., repairs, valves, etc Frank Naramore, work on bearings,		80 10 50		
Andrew E. Towne, hay,	95	80		
The Smith Green Co., canvas cover,	37	00		
Hildreth Granite Co., posts,	60	00		
John M. Duffy, goods,	10	70		
Keene Glass Co., goods,	9	50		
W. F. Brockway, school signs,	17	00		
Engineering News Record, publication,	5	00		
New England Road Machinery Co., blade	s, 39	00		
Shea & Culliton, goods,	1	00		
Central Market Co., goods,		43		
Hedge & Mattheis Co., goods,	9	80		
Nims Plumbing Co., goods,		12		
Charles S. Wright, filing saws,	9	60		
Archie C. Gillis, services,	7	00		
			\$58,907	40
Balance unexpended,			\$20,598	96
INCINERATOR				
Balance from last year,	\$1,257	09		
Deposited by superintendent,	36			
Appropriation,	2,000			

Paid Frank H. Whitcomb, pay-rolls, Sentinel Printing Company, slips, Mason Insurance Agency, insurance,

## \$1,381 67

\$3,293 09

\$1,359 92

 $1 \,\, 75$ 

20 00

Balance to new account,

\$1,911 42

.

CEMENT CONCRETE SIDEW.	ALKS		
Balance from last year,	\$719 6	0	
Appropriation, 6	,000 0	0	
Assessments deposited by Superintendent			
Wallace, 3	,239 8	4	
		\$9,959	44
Paid Frank H. Whitcomb, weekly pay-			
rolls, \$4	,611 8	3	
The Philip Carey Co., expansion joints,	144 0	6	
Boston & Maine Railroad, freight,	5 8	6	
	,570 9	9	
A. E. Fish & Company, goods and labor,	48 5	6	
Robinson-Brett Company, lumber,	84 8	7	
Pearson Bros., goods,	82	7	
Spencer Hardware Co., goods,	12 6	0	
American Wire & Steel Co., reinforcement,	147 3	0	
		\$8,634	34
Balance to new account,		\$8,634 	
HIGHWAYS	ce		
HIGHWAYS Patrol System Of Maintenan		\$1,325	
HIGHWAYS Patrol System Of Maintenan Balance to new account,	\$4 1	\$1,325	
HIGHWAYS Patrol System Of Maintenan Balance to new account,		\$1,325	
HIGHWAYS Patrol System Of Maintenan Balance to new account,	\$4 1	\$1,325	10
HIGHWAYS Patrol System Of Maintenan Balance to new account, Appropriation, 8	\$4 1	\$1,325 9 0	10
HIGHWAYS Patrol System Of Maintenan Balance to new account, Appropriation, 8 Paid Frank H. Whitcomb, weekly pay-	<b>\$4 1</b> 9,000 0	\$1,325 9 0 \$8,004	10
HIGHWAYS Patrol System Of Maintenan Balance to new account, Appropriation, 8 Paid Frank H. Whitcomb, weekly pay- rolls, \$7,	\$4 1 ,000 0 959 7	\$1,325 9 0 \$8,004 1	10
HIGHWAYS Patrol System Of Maintenan Balance to new account, Appropriation, 8 Paid Frank H. Whitcomb, weekly pay- rolls, \$7,	<b>\$4 1</b> 9,000 0	\$1,325 9 0 \$8,004 1	10
HIGHWAYS Patrol System Of Maintenan Balance to new account, Appropriation, 8 Paid Frank H. Whitcomb, weekly pay- rolls, \$7,	\$4 1 ,000 0 959 7	\$1,325 9 0 \$8,004 1	10
HIGHWAYS Patrol System Of Maintenan Balance to new account, Appropriation, 8 Paid Frank H. Whitcomb, weekly pay- rolls, \$7,	\$4 1 ,000 0 959 7	\$1,325 9 0 \$8,004 1 0	10

# HIGHWAY MAINTENANCE

Treatment of Highways with Appropriation,	Oil and \$20,000		r	
Deposited by Superintendent Wallace,	437			
			\$20,437	51
Paid Solvay Sales Corporation, calcium	n		φ20,407	θT
chloride,	\$559	90		
Joseph P. Pratte, unloading cars,	13	00		
Frank H. Whitcomb, weekly pay-rolls,	4,632	86		
Boston & Maine Railroad, freight,	192	58		
Carter Coal Company, coal,	34	91		
The Barrett Company, tarvia, applied,	9,275	23		
Standard Oil Company of New York, as	8-			
phalt binder,	4,220	19	•	
American Tar Company, tarite,	556	00		
			\$19,484	67
Balance to new account,			\$952	84
FORESTRY WORK, CARE	OF TRE	ES		
Appropriation,	\$3,000	00		
Deposited by Superintendent Wallace.	42	00		
			\$3,042	00
Paid Frank H. Whitcomb, weekly pay			40 <b>,</b> 0 <b>1</b>	00
raid Frank II. Whiteomb, weekly pay	-			~ ~
rolls,			\$701	99
rolls, Balance unexpended,			\$701 \$2,340	
	IK LINE	S		
Balance unexpended,	NK LINE \$6,900			

Paid by State of New Hampshire for snow removal,	310	25		
Paid account overdrawn, Paid Perley L. Hale, patrolman,	\$1,620		\$8,527 \$614	
Clarence N. Holman, patrolman, Fred G. Huntley, patrolman, James T. Menter, patrolman,	1,352 3,017 1,854	27 60		
Arthur A. Wallace, patrol work, Sidney O. Davis, patrolman, William C. Hadley, patrolman,	$     108 \\     2,072 \\     182   $	90		
<ul><li>Keene Water Department, stock and labo Monadnock road,</li><li>R. E. Bull, posts and fittings,</li></ul>	r, 1,019 218			
Snow removal (see below),	620	51	\$12,066	23
Account overdrawn,			\$12,681 \$4,153	
SNOW REMOVAL				
Paid Fred G. Huntley, snow removal, Arthur A. Wallace, snow removal,	\$267 353			
MAINTENANCE OF STATE A	ID ROA	AD8	3	
Paid by State of New Hampshire, Paid account overdrawn, Paid William C. Hadley, patrolman,	\$30 <b>1</b> 65	60 27	\$301	60
			\$366	87
Account overdrawn,			\$49	70

•

ELECTRIC STREET LIGH Balance from last year, Appropriation,	ITING \$1,779 18,120			
-Paid Public Service Company of New	····		\$19,899	39
Hampshire, street lighting,			\$18,367	03
Balance to new account,			\$1,532	36
FIRE DEPARTMENT				
Balance from last year,	\$2,459	14		
Appropriation,	18,600			
State of New Hampshire, Forest Fire bill,	191	60		
Fire service for other towns,	170	00		
Deposited by Chief Engineer,	74	00		
Paid Eugene B. Riley, salary, chief			\$21,494	74
engineer,	\$2,000	00		
John H. Simpson, salary, assistant and	175	00		
clerk, Dennis J. Foley, assistant engineer,	150			
Fred W. Towne, associate engineer,	150			
Lyman O. Cass, chauffeur,	1,664			
Fred S. Morse, chauffeur,	1,664			
Philip A. Barrett, chauffeur,	1,664			
Frank M. Reid, chauffeur,	1,576	00		
Melvin I. Pishon, extra driver,	260	00		
Frank H. Whitcomb, still alarms pay-roll,	485	50		
Frank H. Whitcomb, out of town pay-rolls	-			
Frank II. Whiteomb, brush fires, pay-rolls John F. Griffin, commissioner, driver's	, 498	00		
licenses,	8	00		
Thomas R. Pickett, extra services,	2	50		

.

Bertrand G. Symonds, extra services,	2	50
The Bullard & Shedd Co., acid,	48	68
C. F. Worcester, transporting hose,	3	00
W. L. Goodnow Co., clothing, etc.,	206	57
Keene Oil Company, Inc., gasoline and oil,	454	55
Jonas Damon, labor,	50	45
Fordyce J. Thomas, goods and labor,	42	63
Nils A. Hansson, goods and labor,	20	96
New England Telephone & Telegraph		
Co., use of instruments and tolls,	98	39
Public Service Company of New Hamp-		
shire, gas and electric lighting,	268	04
Public Service Company of New Hamp-		
shire. goods,	238	62
Fairfields Garage, goods,	16	75
F. J. Bennett Co., goods,	90	50
Elwin H. Applin, goods, etc.,	120	50
Abbott Grocery Co., soda,		20
Holbrook Grocery Co., soda,		07
Keene Water Works, water rates,		92
Leon M. Willard, goods, etc.,	212	51
Cheshire Laundry, laundry work,	12	45
J. Fred Whitcomb. clothing, etc.,	40	75
Nims Plumbing Co., goods, etc.,	114	95
Pearson Bros., goods,		56
Spencer Hardware Co., goods,		70
Knowlton & Stone Co., goods,	142	51
Sentinel Printing Company, printing and		
advertising,		25
A. E. Fish & Company, goods and labor,		10
Arthur H. Blanchard, canister,		09
The Price & Lee Co., directory,		00
Spalter's Book Store, goods,		27
W. P. Chamberlain Co., goods,	25	
Pike & Whipple, dressers,	24	00

.

Keystone Lamp Co., goods,		18
Harry E. Grower, goods, chairs,	25	00
American Railway Express Company,		
express,	2	98
Cheshire Coal Co., coal,	447	34
Davis & Harris Oil Co., gasoline,	1	25
George O. Platts & Co., labor, etc.,	21	60
American LaFrance Fire Engine Co.,		
goods,	27	20
Keene Screen Co., screens, etc.,	65	15
Earl C. Carpenter, Oldsmobile,	860	00
Wetmore-Savage A. E. Co., goods,	22	34
Walter M. Barnard, uniform coat,	10	00
J. M. Hardy, fire hose,	902	50
Samuel Eastman Co., nozzle, and stand,	35	00
Earl C. Carpenter, polish,	3	25
Mason Insurance Agency, insurance,	45	00
Eugene B. Riley, convention expenses,	18	00
Ahrens-Fox Fire Engine Company, pick po	int, 5	50
W. V. Toomey & Co., gauge repaired,		17
Keene Steam Fire Engine and Hose Com-		
pany, pay-roll,	1,745	00
Deluge Hose Company, pay-roll,	1,520	
Washington Hook & Ladder Company,	,	
pay-roll,	1,445	00
Clarence W. Brooks, tube,	· ·	50
Fordyce J. Thomas, salary, engineer of		
steamer,	60	00
Bertrand G. Harvey, assistant engineer		
of steamer,	25	00
Charles E. Witham, fireman of steamer,	10	00
The Gamewell Company, goods, etc.,		02
Foamite-Childs Corporation, recharges,		07
Bertrand G. Harvey, services,		00
Fordyce J. Thomas, services,		00

ANNUAL REPORT				175
Charles E. Witham, services,	3	00		
William T. Winn, services,	1	50		
George C. Symonds, services,	1	50		
			\$20,207	97
Balance to new account,		-	\$1,286	77
NEW FIRE STATIO	N			
Balance from last year,	\$9,863	19		
Additional appropriation,	2,657	76		
			\$12,520	95
Paid Glenroy W. Scott, on contract,	\$10,061			
Highway department, work,		80		
The Carey Chair Co., painting chairs, etc		00		
Glenroy W. Scott, extra work,	853			
Herman C. Rice, lettering, etc.,		70		
W. P. Chamberlain Co., goods,		07		
Nims Plumbing Co., goods and labor,	38	34		
Fred W. Towne, goods and labor,	76	75		
Leon M. Willard, wire, labor, etc.,	420	71		
M. S. Perkins Machine Co., welding, etc.,		00		
Frank G. Redfield, rent,	60	00		
Jonas Damon, installing door opener,	76	41		
Public Service Co. of New Hampshire,				
goods, etc.,		87		
Frank G. Redfield, rent,	255	00		
C. F. Worcester, repairs,	140	00		
Public Service Co. of N. H., wiring, etc.,	125	94		
Bloomer & Haselton, shades and labor,	40	55		
Leon M. Willard, storage,	48	00		

\$12,520 95

+

# POLICE DEPARTMENT

Balance from last year,	\$1,492	45
Appropriation,	13,000	00
Deposited by chief of police,	680	00
Deposited by clerk of Municipal Court,	2,996	12

\$18,168 57

Paid William H. Philbrick, salary, chief		
of police,	\$2,200	00
Wells R. Sargent, salary, commissioner,	25	00
Clarence A. Wright, commissioner,	25	00
Philip H. Faulkner, commissioner and cler	k, 50	00
Charles A. Madden, salary, judge,	1,061	09
Chester B. Jordan, special justice,	14	00
Arthur Olson, special justice,	8	00
William II. Watson, counsel fees,	5	00
Don J. Williams, salary, clerk,	355	64
Charles R. Dresser, salary, probation		
officer,	100	00
Harry F. Buckminster, police duty,	1,820	00
Carl Swanstrom, police duty,	1,820	00
William J. Wheelock, police duty,	1,820	00
Walter A. Perry, police duty,	1,820	00
Louis Eno, police duty,	1,820	00
T. Dwight Comstock, police duty,	1,210	00
Clarence E. Guillow, police duty,	1,667	50
William Cotter, police duty,	215	50
Charles S. Wright, police duty,	153	00
Walter M. Barnard, police duty,	163	00
Cornelius H. Donovan,	445	00
Henry L. Barrett, police duty,	7	50
William F. Barrett, police duty,	9	00
John P. Flanagan, police duty,	7	50
George W. Flint, police duty,	12	50
George C. Erwin, police duty,	32	50

James M. Erwin, police duty,	15	00
Charles W. Scripture, police duty,	7	50
Daniel M. Spaulding, police duty,	7	50
William H. Philbrick, expenses,	37	00
T. J. Donahue, meals,	306	10
	1,262	35
Bartholomew's Transfer, services,		50
Walter H. Royle, taxi service,		75
Brassard Transfer, services,	11	50
Ken-Grey Garage, taxi service,	4	00
F. S. Field, taxi service,	1	75
Clinton W. Hill, witness fee,	2	12
Harry C. Marden, witness fee,	2	24
Mary A. Marden, witness fee,	2	24
Nils Johnson, witness fce,	2	36
Philip M. Thrasher, witness fee,		36
Frank Leslie, witness fee,		12
Leon Sharkey, witness fee,		12
William Van Ness, witness fee,		12
Leonard Sears, witness fee,		12
Harry Furgerson, witness fee,		12
Florence Griggs, witness fee,		72
Warren Jennison, witness fee,		12
Rose Lecuyer, witness fee,		12
Jean Lecuyer, witness fee,		12
Arthur W. Pope, search,		50
Ralph W. Caswell, investigation,	127 300	
Wells R. Sargent, expenses of investigation, Charden Detective Agency investigation	200	00
Chardon Detective Agency, investigation and expenses,	339	70
Batchelor's Service Station, tire and tube,	000	15
investigation,	18	95
O. H. Hubbard, analysis of alcohol,		00
Charles S. Walker, services,		50
Sanford Crowell Co., Inc., signs,		00
, , ,		

	0.50	0.0
Maynard & Child, talking lamp,	259	
Batchelor's Service Station, taxi service,	3	00
The Turner Helfrich Co., stretcher,	34	03
Cheshire County Insurance Agency, in-		
surance,	8	70
Herrick Foote, tear gas grenade,	53	00
Clarence E. Stickney, goods and labor,	6	50
Knowlton & Stone Co., goods,	39	68
Spencer Hardware Co., goods,	8	90
Shea & Culliton, goods,	31	30
Frederick V. D. Dederick, services,	<del>4</del> 8	50
Monadnock Laundry, laundry work,	21	44
Spalter's Book Store, goods,	20	10
G. H. Tilden & Co., goods,	2	25
Zimmerman's Garage, goods, etc.,	242	12
F. J. Bennett Co., goods, etc.,		25
Leon M. Willard, goods,	145	85
Public Service Company of New Hamp-		
shire, lighting,	312	84
Public Service Company of New Hamp-		
shire, goods,	152	39
New England Telephone & Telegraph		
Company, instruments and tolls,	212	49
Bloomer & Haselton, chairs,	74	70
Ray E. Newman, washing windows,	33	00
Keene Water Works, water rates,	82	62
Sentinel Printing Company, printing and		
advertising,	83	95
H. E. Cutler, photographs,	37	00
Traffic Sign & Signal Co., silent policeman,	68	00
Central Pharmacy, goods,	22	00
Boston & Maine Railroad, freight,	7	65
American Railway Express Co., express,	9	04
Chemo Company, germ destroyer,	61	05
The Geo. T. Johnson Co., paper,	7	50

ъ.

<ul> <li>The Prinee &amp; Lee Co., directory,</li> <li>C. B. Dolge Co., goods,</li> <li>M. Linsky &amp; Bros., uniform,</li> <li>Miller BrosNewton, gloves,</li> <li>Niles Machine Company, no parking dise</li> <li>Herbert Moore, map of New England,</li> <li>Clifton Smith. auto hired,</li> <li>W. P. Chamberlain Co., goods and labor,</li> <li>Ben O. Aldrich, request envelopes,</li> <li>Arehie C. Gillis, services,</li> </ul>	10 94 5 s, 32 3 1	00 00 95 00 00 86		
Aecount overdrawn,			\$21,633 \$3,465	
WATER WORKS AND SI	EWERS			
Balance from last year,	\$184	09		
Appropriation for water improvement notes, loan of 1924,	14,000	00		
<ul><li>Appropriation, interest on water improve ment notes, loan of 1924,</li><li>Water rates collected by Collector Pow-</li></ul>	5,355	00		
ers,	46,929	<u>+</u> +		
Rent of land, rear of City Hall,	100	00		
Department receipts, deposited by super- intendent,	6,616	32		
Proeeeds of Water Loan Notes, 1927,			\$73,184 \$10,011	
Doil Davel D. Dahl'l .			\$83,196	46
<ul> <li>Paid Paul F. Babbidge, salary, super- intendent,</li> <li>Town of Nelson, taxes, 1927,</li> <li>Town of Harrisville, taxes, 1927,</li> </ul>		$   \begin{array}{c}     00 \\     46 \\     50   \end{array} $		
Town of Roxbury, taxes, 1927,	285	82		

.

Water supply and protection notes, loan of 1924,	14,000	00
Interest on water supply and protection	11,000	00
notes, loan of 1924,	5,355	00
Frank H. Whitcomb, weekly pay-rolls,	22,277	
National Meter Co., goods, etc.,	348	
Sumner & Dunbar, stop, waste, etc.,	965	
W. L. Goodnow Co., goods,	159	
Ray T. Watkins, goods and labor,	135 $145$	
Keene Fire Department, hose,	25	
John F. Avery, repairing tools,	$\frac{29}{130}$	
Public Service Company of New Hamp-	100	00
shire, lighting,	139	79
Public Service Company of New Hamp-	100	
shire, goods,	71	57
Harry H. Burley, goods,		00
New England Telephone & Telegraph		
Co., instruments and tolls,	75	88
Knowlton & Stone Co., goods,	380	57
Pearson Bros., goods,	377	84
Spencer Hardware Co., goods,	29	02
Nims Plumbing Co., goods, etc.,	1	71
Clarence E. Stickney, goods, etc.,	31	37
Spalter's Book Store, goods,	12	33
G. H. Tilden & Co., goods,	3	15
Sentinel Printing Company, printing, etc.,	171	25
The Price and Lee Co., directory,	6	00
Robertson Motor Co., goods, etc.,	32	50
F. J. Bennett Co., goods, etc.,	1,081	30
Perley F. Safford, goods, etc.,	83	39
O. J. Champagne, goods, etc.,	48	
George O. Platts & Co., goods, etc.,		81
Davis & Harris Oil Co., gasoline,	735	00
American Railway Express Company,		
express,	30	96

Boston & Maine Railroad, freight,	2,091	60
John F. Griffin, commissioner, chauf-		
feur's licenses,	10	00
Wilson's Ignition Shop, goods, etc.,	62	90
Standard Oil Company of New York, oil,	37	19
Weston & Sampson, operation fee, filters,	62	50
M. O. Spaulding, lumber and labor,	78	92
Keene Woodenware Co., lumber,	60	52
O. D. Beverstock Co., stakes,	3	00
Beaver Mills, lumber,	7	68
A. E. Fish & Company, filing saw,	2	40
Carter Coal Co., coal,	103	56
Vernon G. Pratt, bulbs,	9	60
Geo. H. Sampson Co., steels,	6	67
M. S. Perkins Machine Co., goods and labor,	51	88
Franklin H. Ingalls, goods,	3	65
William T. Vaughn, repairs, etc.,		75
The Geo. T. Johnson Co., paper,	3	75
Central Pharmacy, goods,	2	25
William F. Muchmore, postage, tickets, etc.,	3	48
Central Market Co., goods,	1	23
Neptune Meter Co., meters, etc.,	885	99
Cheshire County Insurance Agency, in-		
surance,	243	33
G. H. Aldrich & Sons, insurance,	84	13
Mason Insurance Agency, insurance,	36	10
Gamon Meter Co., goods,	1	58
Pittsburgh Meter Co., goods,	3	41
Pittsburgh Equitable Meter Co., goods,	12	20
Union Water Meter Co., goods,	354	06
Gale E. Hill, repairing, etc.,	31	00
Sullivan Machinery Company, valves,		
gaskets, retainer, etc.,	30	74
Pike & Whipple, stove and freight,	28	94
Joyce & Dedo, repairing boots,		50

Winfield M. Chaplin, recording deed,		85
N. C. Catabish, discs, etc.,	21	64
Mueller Co., Inc., pipe, gaskets, etc.,	111	42
Auto Supply Co., wrench,		64
Chadwick-Boston Lead Co., pipe, etc.,	94	05
Washburn-Garfield Co., nippers, pipe,		
plugs, etc.,	179	88
Nils A. Hansson, goods and labor,	48	98
The Chapman Valve Manufacturing Co.,		
spindle, etc.,	3	57
Wolverine Brass Works, rotary heads,	6	22
Keene Fire Department, electric tire inflator,	20	00
Keene & Boston Express, express,	6	65
Cheshire Oil Co., oil,	84	90
Walter T. Nims, pay-roll blanks,	8	50
Hersey Manufacturing Co., goods,	44	54
A. W. Chesterton Co., wrenches,	39	25
W. S. Darley & Co., repairing dipping		
needle,	5	84
Ben O. Aldrich, request envelopes,	40	00
Grant M. Hall, goods and labor,	69	45
Geo. H. Eames & Son, sacks,		84
Johnson-Barker Co., brass pipe, etc.,	332	53
Ware Coupling and Nipple Co., goods,	4	65
The Ludlow Valve Manufacturing Co.,		
valves and gaskets,	63	46
Paradine Manufacturing Co., boxes, etc.,	68	15
Walworth Manufacturing Co., auto washer,	9	38
Burr Foundry Co., boxes, bases, grates, etc.,	363	37
The Central Foundry Co., pipe and fit-		
	7,222	31
Darling Valve Manufacturing Co., gate		
	L,098	97
Waldo Bros. & Bond Co., diaphragms and		
jute,	23	02

Charles Millar & Son Co., pigs lead, etc.,	206	89
A. E. Martell Co., goods,	26	72
J. Cushing & Co., sacks,	1	80
City of Fitchburg, tee,	17	44
The Bond Company, lanterns,	18	42
The Merchants National Bank of Boston,		
notes and opinion,	54	00
Palmer Clay products Co., goods,	332	46
The Ladies' Dry Goods Exchange, goods,	1	89
Pierce-Perry Co., goods,	28	01
Robert M. Lawrence, team,	2	00
Fordyce J. Thomas, repairs,	5	85
Builders Iron Foundry, increasers, tees,	132	05
G. A. Caldwell Co., cutter, etc.,	5	47
Boston & Maine Railroad, land rent,	6	25
Vigneault's Melody Shop, signs,	15	00
Boston Pipe & Fittings Co., die stock, etc.,	4	75
Ralph W. Payne, drawing pipe,	10	00
Boston & Maine Railroad, pipe privilege,	5	00
Reed Manufacturing Co., dies,	2	45
Rundle-Spence Manufacturing Co., china		
bowl,	5	93
Keene Screen Co., screens,	7	90
Frank J. Avery, repairs, etc.,	2	25
Burrows Adding Machine Co., repairs, etc.,	3	38
The A. P. Smith Manufacturing Company,		
goods,	75	00
Fred A. Houdett & Son, pipe, etc.,	288	00
Holdridge & Hilton, goods and labor,	6	51
Elwin H. Applin, goods,		75
Harry E. Grower, boots,	5	62
John M. Duffy, boots,	5	50
The Bristol Co., charts,	8	54
R. D. Wood & Co., goods,	155	52
The Ladies' Dry Goods Exchange, goods,	2	27

<ul> <li>Rensselaer Valve Co., goods,</li> <li>Leon M. Willard, goods,</li> <li>Hayes Manufacturing Co., curb boxes,</li> <li>Zimmerman Garage, Firestone cord,</li> <li>W. P. Chamberlain Co., goods, Kingsbury</li> <li>Wayland D. Boyee, damages,</li> <li>Hedge &amp; Mattheis Company, shovels,</li> <li>Domestic Engine and Pump Co., goods,</li> <li>Highway Department, goods and labor,</li> <li>Alfred L. Ripley, Trustee, note and interest,</li> <li>George B. Bacon, interest on water note, loan of 1927,</li> </ul>	$   \begin{array}{c}     46 \\     32 \\     28 \\     50 \\     14   \end{array} $	<ul> <li>95</li> <li>25</li> <li>00</li> <li>46</li> <li>97</li> <li>02</li> <li>36</li> </ul>		
-			\$67,698	06
Balance unexpended, DRAINS			\$15,498	40
Appropriation,	\$4,000	00		
Deposited by Superintendent Babbidge	2,009	04		
			\$6,009	04
Paid account overdrawn,			\$260	50
Paid Paul F. Babbidge, salary, super-	<b>ቀር</b> በበ	00		
intendent, Frank H. Whitcomb, weekly pay-rolls,	$$600 \\ 2,305$			
Keene Fire Department, hose,	2,305			
Boston & Maine Railroad, land rent,		50		
Harry H. Burley, rubber mittens,	6	00	l	
Knowlton & Stone Co., goods,	8,9	85		
Pearson Bros., goods,		28		
Speneer Hardware Co.,		60		
Frank J. Avery, goods and labor,		15		
John F. Avery, labor, etc., W. L. Goodnow Co., rain coats, etc.,		$05 \\ 37$		
n. L. Goodhow Oo., rain coats, etc.,	14	01		

Carter Coal Company, coal,	6	85		
F. J. Bennett Co., Reo truck,	500	00		
Ben O. Aldrich, request envelopes,	4	16		
Waldo Bros. & Bond Co., jute, spoons, etc	e., 25	49		
Burr Foundry Co., boxes, etc.,	329	00		
Standard Oil Company of New York, oil,	22	25		
A. E. Martell Co., goods,	2	96		
George O. Platts & Co., repairing Reo				
truck, No. 2,	82	70		
The Bond Co., lanterns,	-	00		
A. W. Chesterton Co., hose,		40		
North East Metal Culvert Co., culvert,		56		
Wilder F. Gates, sand and use of team,		15		
Boston & Maine Railroad, freight,		11		
Wilson's Ignition Shop, goods and labor,		$\frac{11}{22}$		
		00		
Beaver Mills, plank,		00		
Davis-Harris Oil Co., gas books,				
Highway Department, goods, etc.,	91	60		
		-		
			\$4,579	45
		-		<u> </u>
			\$4,839	
Balance to new account,			\$1,169	54
NEW DRAINS				
Balance from last year,	\$1,180	01		
Appropriation,	6,000			
Additional appropriations,	390	00		
Deposited by Superintendent Babbidge,	996			
		<u>-</u>		
			\$8,566	53
Paid Frank H. Whitcomb, weekly pay-			, - ,	
rolls,	\$2,911	65		
Boston & Maine Railroad, freight,	366			
Palmer Clay Products Co., sewer brick,	000	01		
	1,147	51		
etc.,	1,141	91		

•

Knowlton & Stone Co., goods,	111	25
Keene Water Works, stock and labor,	1,995	84
Summer & Dunbar, goods,	79	58
Pierce-Perry Co., goods,	65	20
O. D. Beverstock Co., stakes,	15	00
Pearson Bros., goods,	17	00
Burr Foundry Co., rims. grates, etc.,	518	00
Waldo Bros. & Bond Co., jute,	23	94
Standard Oil Co. of New York, oil,	7	50

\$7,259 01

Balance to new account,			\$1,307	52
SUPPORT OF SCHOO	$\mathbf{LS}$			
Union School Distric	et			
Balance due Union School District, on	,			
1926 appropriation,	\$60,000	00		
Dog License fees in treasury, April 1,				
1927,	$1,\!493$	94		
Appropriation, as per district warrant,				
1927,	209,270	25		
		\$2	270,764	19

Paid Harold I. Chandler, treasurer,		
balance on 1926 appropriation,	\$60,000	00
Paid Harold I. Chandler, treasurer, dog		
license fees,	$1,\!493$	94
Paid Harold I. Chandler, treasurer, on		
1927 appropriation,	$145,\!270$	25

# \$206,764 19

Balance due Union School District,

\$64,000 00

# PUBLIC LIBRARY BOOKS

Appropriation,	\$1,000	00
Additional appropriation,	200	00
Deposited by librarian,	769	12
Thayer & Chapin fund interest,	200	00
Ingersoll fund interest,	40	62
Maria W. Osborne fund interest,	4	54
Mary R. Hall fund interest,	22	74

\$2,237 02 \$33 91

Paid account overdrawn,		
Paid Mary L. Saxton, freight, express, etc.,	\$32	37
G. H. Tilden & Co., books, 1	,003	71
The H. R. Huntting Co., Inc., books,	196	97
Carol Cox Book Company, books,	308	93
American Library Association, books,	10	85
Library of Congress, books,	6	29
Arthur R. Womrath, Inc., books,	31	08
The Price & Lee Co., directory,	6	00
The Brown Book, book,	1	00
Good Housekeeping, books,	6	99
The F. W. Faxon Company, books,	243	70
The H. W. Wilson Company, books,	48	35
Library Bureau, cards,	3	15
National Library Bindery Co., books,	117	70
Standard Book Co., Inc., books,	1	33
Chamber of Commerce of the U.S.A., books,	3	00
Wilhelmina F. Farrar, book,	1	00
Hermes Library Service, books,	19	88
Charles W. Clark Co., books,	29	55
Peterboro Town Library, book,	1	00
The Reagil Company, Inc., books,	7	91
F. J. Barnard & Co., Inc., books,	196	<b>6</b> 0
The Henry M. Meek Publishing Co., books,	6	00
DeWolfe & Fiske Co., books,	4	50

Porter Sargent, books,	2	50
D. C. Heath & Co., books,	4	47
Dura Bindery Co., books,	58	40
Dodd, Mead & Co., books,	5	80
Joseph Silver, selectman, history of Ipswitch	, 4	35
Gaylord Bros., books,	1	80
Damon Publishing Co., books,	35	08
Himebaugh & Browne, books,	7	00
F. A. Virkus & Company, books,	6	84
Joseph C. Rice, book,	1	13
F. A. Owen Publishing Co., books,	6	21
National Geographic Society, books,	3	50
A. W. Shaw Company, books,	12	60
Ginn & Company, books,	5	74
Harlem Book Company, books,	3	95
Rand McNally & Co., books,		35
R. R. Bowker Co., books,	6	42
Yale University Press, books,	119	25
W. F. Quarrie & Co., books,	55	00
Silver, Burdett & Co., books,	1	67

\$2,629 92

\$2,663 83

Account overdrawn,

\$426 81

## PUBLIC LIBRARY EXPENSE

Balance from last year,	$$245 \ 26$
Appropriation,	6,000 00
Additional appropriation,	1,000 00
Henry O. Coolidge fund interest,	$842\ 50$

\$8,087 76

Paid Mary L. Saxton, salary, librarian,	\$1,800 00
Maude H. Sherman, salary, assistant,	1,020 81

Lena C. Bishop, salary, assistant,	1,020	81
Theresa M. Greene, salary, assistant,	566	
Carolyn H. Wellman, salary, assistant,	320	
Bessie M. McGregor, services,	153	
Bernece Wilson, services,	142	
Theodore J. Locke, salary, janitor,	900	
Keene Water Works, water rates,		19
New England Telephone & Telegraph		
Co., instruments and tolls,	54	80
Public Service Company of New Hamp-		
shire, gas and electric lighting,	242	62
G. H. Tilden & Co., goods,	9	00
Pearson Bros., goods and labor,	53	05
W. P. Chamberlain Co., goods,	3	22
Knowlton & Stone Co., goods,	7	25
Gaylord Bros., goods,	5	10
A. E. Fish & Company, goods, etc.,	55	60
Herbert L. White, moving leaves,	32	25
Cheshire Laundry, laundry work,	12	25
Bert G. Magnuson. waxing floors, etc.,	370	38
Leon M. Willard, goods,	3	27
Leslie Woman S. Com., Inc., transportation		15
H. E. C. Spencer, cut paper,		29
M. O. Spaulding, goods and labor,		17
The H. R. Huntting Co., Inc., goods,		15
Keystone Lamp Company, goods,		08
Library Bureau. goods.		35
Carlos L. Seavey, goods,		80
The Gustave Fischer Co., goods,		40
Mason Insurance Agency, insurance,	17	
Emergency Supply Company, goods,		64 50
The Shino Mitten Duster, goods,	2	
A. Burt Palmer, insurance,		68 15
Spalter's Book Store, goods, Filia Prog. & Co., hulha		15
Ellis Bros. & Co., bulbs,	6	00

Giffin Coal Company, coal, Arch Street Nurseries, goods,	$74 \\ 4$	50 50		
			\$7,010	31
Balance to new account,			\$1,077	45
CITY AID TO SOLDIERS AND TH	EIR FA	MI	LIES	
Appropriation,	\$1,000	00		
Additional appropriation,	200	00		
State of New Hampshire, for burial of a soldier,	100	00		
			<b>\$1</b> ,300	00
Paid account overdrawn,		-	\$7	50
Paid Mrs. Henry Bradbury, support,	\$300	00		
Richard M. Barry, rent, Mrs. Bradbury,	240	00		
Support of a soldier,	100	00		
Wilfred C. Rivers, wood,	184	00		
Wheeler & Taylor, milk, Mrs. Bradbury,	176	80		
Fred W. Knight, wood,	7	50		
Central Market Co., goods, Mrs. Bradbur	y, 7	61		
Charles S. Walker, services,	22	00		
Public Service Company of New Hamp-				
shire, lighting,		87		
Arthur A. Pratte, services,	8	00		
W. L. Goodnow Co., goods, Mrs. Wm. Foley,	4	49		
The Bullard & Shedd Co., goods, Mrs. Wm. Foley,	6	10		

190

ð

Charles S. Walker, agent, burial of a soldier,	100	00		
			\$1,168	37
Balance to new account,			\$1,175 \$124	
COUNTY AID TO SOLDIERS AND T	HEIR I	TAN	IILIES	
Paid Sarah Moultrop, support, Wilfred C. Rivers, wood, Central Market Co., goods, Shea & Culliton, goods,	. \$144 39	$00 \\ 50 \\ 74$		
-			\$209	24
PARKS				
Balance from last year,	\$714	40		
Appropriation.	500			
Wheelock Forestry Fund interest,	309	10		
Deposited by Commissioner Kingsbury,	23	75		
-			\$1,547	25
Paid Robert T. Kingsbury, commissioner,			φ1,011	20
salary,	\$25	00		
Edwin W. Morse, work,	162	00		
Sentinel Printing Co., printing,	26	00		
G. H. Aldrich & Sons, insurance,		00		
Pearson Bros., goods,		20		
Orrin R. Stearns, work,	250			
A. Burt Palmer, insurance,	33			
Bert E. Gates, work,	25	39		
Keene Highway Department, plan of	10	50		
Fuller Park, David Fish, work, Fuller Park		50 00		
David Fish, work, Fuller Park, Earl Smith, work, Ashuelot Park,		00		
Lan Millin, Work, Ashuciot I ark,	21	00		

Water & Sewer Department, pipe and		
labor,	24	77
Harry B. O'Neil, lines and grade,	9	00
Knowlton & Stone Co., goods,	3	50
Charles P. Russell, work,	15	50
Ober H. White, work, Fuller Park,	349	70
Geo. H. Eames & Son, lawn seed,	28	50

\$1,028 02

\$519 23

Balance to new account,

.

## CEMETERIES

Balance from last year,	\$2,310	45
Appropriation,	2,500	00
Deposited by Superintendent Rodgers,	$3,\!544$	00
Deposited by Bessie H. White, agent,	2,565	65
Income from cemetery funds,	2,630	51
Error on voucher paid,	16	00

\$13,566 61

Paid Charles E. Rodgers, salary, super-	
intendent,	\$762 52
Elizabeth White, copying records,	4 50
Frank H. Whitcomb, weekly pay-rolls,	6,794 59
New England Telephone & Telegraph	
Company, instrument and tolls,	$13\ 51$
Frank H. Whitcomb, recording deeds,	
etc.,	$9 \ 10$
etc., Boston & Maine Railroad freight,	$\begin{array}{c}9 & 10\\31 & 67\end{array}$
· ·	
Boston & Maine Railroad freight,	$31 \ 67$
Boston & Maine Railroad freight, Marcus Bowles, filing saws,	$\begin{array}{ccc} 31 & 67 \\ 1 & 50 \end{array}$
Boston & Maine Railroad freight, Marcus Bowles, filing saws, F. J. Bennett Co., grease, etc.,	$\begin{array}{ccc} 31 & 67 \\ 1 & 50 \\ 58 & 88 \end{array}$

Pearson Bros., goods,	38	04
Sentinel Printing Co., printing, etc.,	59	65
Spencer Hardware Co., goods,	354	14
Keene Oil Co., Inc., oil,	1	00
John F. Avery, repairing tools,	17	15
Robert C. Jones Estate, goods and labor,	1	55
J. Cushing Co., lime, seed, etc.,	94	80
Knowlton & Stone Co., goods,	184	73
Beaver Mills, lumber,	9	33
The Price & Lee Co., directory,	6	00
Robert F. Carroll, mason work,	60	50
Spalter's Book Store, goods,	16	15
G. H. Tilden & Co., goods,		22
Amos Blanchard, stone work,	35	00
Grant M. Hall, filing saws,	3	50
Fordyce J. Thomas, lumber & labor,	76	86
Walter T. Nims, blanks,	3	00
Keene Chair Co., sawing plank,	5	01
Stumpp & Walter Co., seed,	20	20
Nils A. Hansson, goods and labor,	9	69
C. B. Dolge Co., week killer, etc.,	119	83
Arch Street Nurseries, privet set out,	<b>1</b> 60	71
C. B. Martin, lumber,	10	12
A. Hart, truck,	108	45
Fred W. Knight, loam,	133	50
Keene Business Institute, copies,	12	00
Leon O. Bardwell, gravel,	34	50
Highway Department, gasoline,	181	37
George Cota, work with team,	16	00
Mason Insurance Agency, insurance,	82	01
Geo. H. Eames & Son, meal, etc.,	79	07
American Fence Construction Co., fence		
erected,	759	52
H. A. Lower, freight,	7	50
American Railway Express Co., express,		43

A. E. Fish & Company, lumber and labor,	9	97
George Cota, plowing, etc.,	16	00
Harry B. O'Neil, plans and prints,	89	00
Nims Plumbing Co., goods,		75
E. George & Son, resetting stones,	261	50
Northway Floral, plants and labor,	17	00
Geo. E. Emery, overpayment on care of lot,	4	00
Ellis Bros. & Company, filling vases, etc.,	72	75
James E. Bergen, concrete roller,	60	00
Highway Department, gravel,	31	75
Jesse Sweency, balance on labor,	25	00
Franklin H. Ingalls, repairs,	1	50
Gus Wetmore, loam,	70	80
Elwin II. Applin, goods,	161	48
A. Burt Palmer, insurance,	15	00
C. B. Martin, dynamite, etc.,	2	61
Wassookeag Woolen Co., cinders.	2	75
George K. Brinton, loam,	6	50
North East Metal Culvert Co., culvert,	85	00
Wassookeag Woolen Co., cinders,	1	75
Robert F. Carroll, loam,	14	00

\$11,412 10

Balance to new account,

\$2,154 51

PAYMENT OF BONDS

Highway Construction Bonds, loan of	
1922, appropriation,	\$2,500 00
Paid City Treasurer, loan of 1922,	\$2,500 00
Fire Station Notes, loan of 1925, appro-	
priation,	\$2,500 00
Paid City Treasurer, on loan of 1925,	\$2,500 00
County Property Note, loan of 1925, ap-	
propriation,	\$2,000 00
Paid on loan of 1925,	\$2,000 00

# INTEREST ON BONDS

Highway Construction Bonds, loan of 1922, appropriation, Paid City Treasurer, interest, loan of	\$690		
1922,	690	62	
County Property Notes, loan of 1925, appropriation, Paid Estate of John E. Colony, interest	\$637	50	
to Aug. 1, 1927,	\$637	50	
Fire Station Notes, loan of 1926, appro-	4001	00	
priation,	\$1,125	00	
Paid City Treasurer, interest on loan of	φ1,120	00	
1926.	\$1,062	50	
GORDON-BISSELL POST,			
		?	
AMERICAN LEGIO			
Appropriation for annuity,	\$450		
Paid Treasurer, Gordon-Bissell Post,	\$450	00	
AID TO ELLIOT COMMUNITY	HOSPI	[TA	L
Appropriation,	\$3,000	00	
	75	46	
maria A. Ghim fund mierest,	10	TU	
Maria A. Giffin fund interest,			
- Maria A. Girrin fund interest,			\$3,075 46
-			\$3,075 46
Paid Treasurer, Elliot Community Hos-			
- Paid Treasurer, Elliot Community Hos- pital, aid to hospital and interest,			\$3,075 46
Paid Treasurer, Elliot Community Hos- pital, aid to hospital and interest, KEENE VISITING OR DISTRICT NUM	RSE AS		\$3,075 46
Paid Treasurer, Elliot Community Hos- pital, aid to hospital and interest, KEENE VISITING OR DISTRICT NUL Appropriation,			\$3,075 46
Paid Treasurer, Elliot Community Hos- pital, aid to hospital and interest, KEENE VISITING OR DISTRICT NUI Appropriation, Paid Treasurer, Keene Visiting or Dis-	RSE AS \$1,500	SO( 00	\$3,075 46 CIATION
<ul> <li>Paid Treasurer, Elliot Community Hospital, aid to hospital and interest,</li> <li>KEENE VISITING OR DISTRICT NUL</li> <li>Appropriation,</li> <li>Paid Treasurer, Keene Visiting or District Nurse Association,</li> </ul>	RSE AS \$1,500 \$1,500	SO( 00	\$3,075 46 CIATION
Paid Treasurer, Elliot Community Hos- pital, aid to hospital and interest, KEENE VISITING OR DISTRICT NUI Appropriation, Paid Treasurer, Keene Visiting or Dis- trict Nurse Association, HEALTH DEPARTME	RSE AS \$1,500 \$1,500 ENT	00 00	\$3,075 46 CIATION
Paid Treasurer, Elliot Community Hos- pital, aid to hospital and interest, KEENE VISITING OR DISTRICT NUI Appropriation, Paid Treasurer, Keene Visiting or Dis- trict Nurse Association, HEALTH DEPARTME Balanee from last year,	RSE AS \$1,500 \$1,500 \$1,500 ENT \$2,350	SO( 00 00 47	\$3,075 46 CIATION
<ul> <li>Paid Treasurer, Elliot Community Hospital, aid to hospital and interest,</li> <li>KEENE VISITING OR DISTRICT NURAppropriation,</li> <li>Paid Treasurer, Keene Visiting or District Nurse Association,</li> <li>HEALTH DEPARTME</li> <li>Balanee from last year,</li> <li>Appropriation,</li> </ul>	RSE AS \$1,500 \$1,500 2NT \$2,350 1,500	SO( 00 00 47 00	\$3,075 46 CIATION
Paid Treasurer, Elliot Community Hos- pital, aid to hospital and interest, KEENE VISITING OR DISTRICT NUI Appropriation, Paid Treasurer, Keene Visiting or Dis- trict Nurse Association, HEALTH DEPARTME Balanee from last year,	RSE AS \$1,500 \$1,500 2NT \$2,350 1,500	SO( 00 00 47	\$3,075 46 CIATION

\$3,892 32

Paid Fred C. Nims, salary, health officer, \$1,	600	00
New England Telephone and Telegraph	107	45
company, morraneiros and cousy		
Keene Water Works, water rates,		50
Spalter's Book Store, goods,	6	68
Sentinel Printing Co., printing and ad-		
vertising,	56	
Elliot Community Hospital, care of patients,	20	85
Knowlton & Stone Company, goods,	11	52
John H. Pender, taxi hire,	29	50
Walter Royle, taxi hire,	3	50
Jennie B. Powers, service for cats,	25	00
Holdridge & Hilton, painting,	50	00
The Price & Lee Co., directory,	6	00
American Railway Express Company, express,	3	15
Bullard & Shedd Co., goods,	18	75
Cheshire County, care of patients,	98	00
Jeremiah Keating, goods, Elizabeth Willard,	16	12
Arthur H. Maynard, rent,	30	00
Frank M. Dinsmoor, care of Mrs. Maynard,	34	00
Osmon H. Hubbard, services,	37	50
Walter T. Nims, printing,	34	
H. G. Williams, services,	50	

\$2,243 26

Balance to new account,

# GARBAGE COLLECTION

Appropriation,	\$3,000	00
Paid Waldemar Christopherson on	contract, 500	00
Balance to new account,	2.500	00

# BORROWED MONEY

Appropriation,\$100,00000Paid A. L. Wright, city treasurer, borrowed money, \$100,00000

196

\$1,649 06

ippropriation,	\$20,066	66
Paid A. L. Wright, city treasurer, borrowed money	690 066	66
	\$20,066 \$40,125	
Appropriation, Paid Cheshire National Bank, borrowed money and	p=0,120	00
	\$40,125	00
	\$40,305	
Paid Cheshire National Bank, borrowed money and		
	\$40,305	56
Appropriation, \$	\$20,069	45
Paid Cheshire National Bank, borrowed money and		
interest, \$	\$20,069	45
PUBLIC PLAY GROUNDS		
Balance from last year, \$181 56		
Appropriation, 800 00		
Additional appropriation, 27 69		
	<b>41 000</b>	95
Deil Clauser WY Coatt tobegroup slide de d	\$1,009	25
Paid Glenroy W. Scott, toboggan slide, \$101 41 Highway Department, cleaning ice and slide, 51 20		
Highway Department, cleaning ice and slide,5120Harold F. Drew, salary, director,30000		
Mrs. Harold F. Drew, salary, assistant, 120 00		
Robert C. Greene, salary, assistant, 120 00 120 00		
William Connor, salary, assistant, 120 00		
Keene Electric Railway, transportation, 68 75		
Thayer Portable House Co., bath house, 120 00		
Parker's Pines, refreshments, 1 49		
Clarence A. Moore, ice cream, 6 40		
	\$1,009	25
STATE TAX, 1926		
,	\$43,320	00

Paid State Treasurer, State tax, 1926, \$43,320 00

197

# COUNTY TAX, 1927

	\$27,801	89
Paid Wallace L. Mason, County Treasurer, County	\$2 <b>7,801</b> \$	80
tax, 1927, ZONING	21,001 (	00
Balance from last year,	\$1,645	45
Paid Sentinel Printing Company, printing	+=,0=0	
and advertising, \$511 52		
Philip H. Faulkner, draft of Ordinance,		
etc., 18 24		
Arthur A. Shurtleff, services, 750 00		
G. H. Tilden & Co., record book, 3 45		
	<b>41 000</b>	01
	\$1,283	21
Balance to new account,	\$362	<u> </u>
Dalance to new account,	φ002	41
DOMESTIC ANIMALS KILLED BY DOG	S	
Dog license fees collected,	\$1,755	98
Paid C. D. Reese, license tags,\$30 29		
Peter W. Bullough, fee returned, 2 00		
Mrs. Lawrence Nissenen, hens killed by dogs, 12 50		
Mrs. Sophia Merchant, hens killed by dogs, 8 00		
Mrs. Adelina Coppo, hens killed by dogs, 21 00		
	\$73	70
	ф10 	19
Balance in city treasury, Dec. 1, 1927,	\$1,682	19
PURCHASE OF SAFES		
Appropriation,	\$1,535	00
Paid Highway Department, moving safes, \$20 00		
Boston & Maine Railroad, freight, 70 49		
Spalter's Book Store, safes,1,44451		
	\$1,535	00

# MEMORIAL DAY OBSERVANCES

Appropria	tion,							\$300	00
Paid John	Sedgwick	Post,	No.	4,	G.	Α.	R.,	\$300	00

# ARMISTICE DAY OBSERVANCES

Appropriation for patriotic exercises,	\$300	00
Paid Charles S. Walker, agent,	\$300	00

# CEMETERY FUNDS FOR INVESTMENT

Paid Trustees of Trust Funds:

H. A. & A. Davis fund,	<b>\$1</b> 00 00
Albert W. Green fund,	$200 \ 00$
Addie E. Thomas fund,	$100 \ 00$
Emma F. Low fund,	$200 \ 00$
Willie A. Dodge fund,	100 00
Gustaf Walstrom fund,	$100 \ 00$
Murray J. Bliss fund,	$200 \ 00$
James F. Dodge fund,	100 00
Susan C. & George L. Ellis fund,	100 00
Jennie L. Ellis fund,	100 00
Phoebe Liscord fund,	100 00
Theron Hayward fund,	100 00
Howland-Smith fund,	300 00
James A. Toof fund,	200 00
Martha R. Faulkner fund,	$250 \ 00$
Clara E. Cole fund,	100 00
Whitney-Russell fund,	100 00
Wiggett-Reed-Allan fund,	100 00
Nettie M. Waldo fund,	100 00
Luella M. Sawyer fund,	100 00
Harriet R. Emmons fund,	$200 \ 00$
Hill cemetery funds,	500 00
Alice M. Hart fund,	100 00
Marcus V. Damon fund,	100 00
	200 00

Joseph G. Griffith additional fund, (Henry	
Griffith),	$100 \ 00$
Frank E. Baker fund,	200 00
Knapp-Peters fund,	$100 \ 00$
Carrie M. Nims fund,	$200 \ 00$
Henry A. Woodbury fund,	$100 \ 00$
Warren Abbott fund,	$100 \ 00$
James W. Dodge fund,	$500 \ 00$
Flavel Beal fund,	$200 \ 00$

\$5,150 00

# MINISTER FUND

Proceeds of right of way,	\$1,000	00
Paid Trustees of Trust Funds for investment,	\$1,000	00
MARIA A. GIFFIN HOSPITAL FUND		
Proceeds of Bonds,	\$1,000	00
Paid Trustees of Trust Funds for investment,	\$1,000	00
FOURTH OF JULY OBSERVANCES		
Balance from last year, \$15 56		
Appropriation, 300 00		
	\$315	56
Paid C. C. Beedle Piano Co., piano and		
removal, \$12 00		
C. M. Kline, orchestra, 50 00		
Holbrook Fireworks Co., fireworks, 225 00		
Highway Department, band stand and labor, 11 50		
G. H. Tilden & Company, flags, 3 00		
Brassard's Transfer, labor, 2 50		

Account overdrawn,

\$404 00

\$88 44

200

# FEDERAL AID PROJECT

Concord Road

Appropriation, Paid by State, Jan. 3, 1927,	$$5,000 \\ 4,522$			
			\$9,522	92
Paid Account overdrawn,			\$2,917	58
Paid Arthur A. Wallace, foreman, pay- rolls,	\$14,951	78		
,				
			\$14,951	78
			\$17,869	36
Account overdrawn,			\$8,346	44
Due from State of New Hampshire,			\$7,613	35
MINISTER FUND	)			
Income on Minister fund,			\$189	47
Paid Edward H. Newcomb,	\$23	69		
Austin H. Reed,	23	69		
Patrick J. Scott,	23	69		
William S. Gooch,	23	68		
C. Raymond Chappell,	23	68		
Charles W. Frye,	23	68		
James W. Shirton,	23	68		
Oscar B. Hawes,	23	68		
			\$189	47
SIMMONS AND EASTBURN, MORSE	AND H	AL	L FUN	DS
Income on Charitable funds,			\$212	58
Paid Emily F. Hemphill,	\$15	19		
Harriet E. Caldwell,	15	19		
Emma C. Sprague,	15	19		

May A. Joslin,	15	19
Lucretia Cummings,	15	19
Jerome E. Wright, agent,	15	19
Sarah Moultrop,	15	18
Mary L. Wight,	15	18
Mary Wellington,	15	18
Abbie Barrus,	15	18
Stella J. Gibbs,	15	18
Flora Lettenmayer,	15	18
Geneva Young,	15	18
Ida M. Petts,	15	18

ø

\$212 58

202

# RECAPITULATION

# RECEIPTS

Cash in City Treasury, Dec. 1, 1926, \$	100,501	63
B. A. Powers, collector, taxes, 1918, 1919,		
1920,	17	91
B. A. Powers, collector, taxes, 1921,	74	27
B. A. Powers, collector, taxes, 1922,	97	57
B. A. Powers, collector, taxes, 1923,	88	50
B. A. Powers, collector, taxes, 1924,	613	27
B. A. Powers, collector, taxes, 1925,	1,344	45
B. A. Powers, collector, taxes, 1926,	77,389	08
B. A. Powers, collector, taxes, 1927,	391,965	06
B. A. Powers, automobile assessments,	25,616	36
B. A. Powers, water assessments,	46,929	44
Frank H. Whitcomb, city clerk, collec-		
tions,	9,611	10
Charles S. Wright, messenger, collec-		
tions,	1,714	00
Arthur Olson, city hall rent,	117	50
Mary L. Saxton, librarian, collections,	769	12
Charles E. Rodgers, superintendent, col-		
lections,	3,544	00
Bessie H. White, agent, collections,	2,565	65
Paul F. Babbidge, superintendent, water		
collections,	6,616	32
Paul F. Babbidge, superintendent, drains	s, 2,009	01
Paul F. Babbidge, superintendent, new		
drains,	996	52
Don J. Williams, clerk, municipal court		
collections,	2,996	12
William H. Philbrick, chief of police,		
collections.	680	00

Philip H. Faulkner, commissioner, col-	105	
lections,	105	00
Robert T. Kingsbury, park commissioner, collections, Fred C. Nims, Overseer and Health Of-	23	75
ficer, collections,	3,896	74
Eugene B. Riley, chief engineer, collec		
tions,	74	00
A. A. Wallace, superintendent, collec-		
tions,	12,676	
Insurance tax,	2,079	
Railroad tax,	13,266	
Building and Loan Association, tax,		24
Savings Bank tax,	7,378	
Tax, interest and dividends,	22,098	
Additional interest and dividends,	119	
State, trunk line construction,	4,522	92
State, state aid roads maintenance,	317	17
State, trunk lines maintenance,	1,317	16
Interest, Thayer & Chapin fund,	200	00
Interest, Coolidge fund,	842	50
Interest, George A. Wheelock fund,	309	10
Interest, Cemetery funds,	2,630	51
Borrowed in anticipation of taxes,	97,206	92
Borrowed money,	120,000	00
Peddler's licenses,	36	00
Interest, Hall charitable fund,	127	50
Interest, Giffin Hospital fund,	75	46
Out of town fire service,	50	00
State, forest fires, and protection,	191	60
Interest, Simmons, Eastburn and Morse		
funds,	212	58
Interest, Minister fund,	189	47
Interest, Ingersoll library fund,	40	62
Interest, Ingersoll Ladies' Park fund,	40	62

204

.

Interest, Hall library fund,	22	74
Interest, Osborne library fund,	4	54
Balance of distribution of railroad tax,	1,382	09
Proceeds of Water loan notes,	10,011	61
State of N. H., snow removal,	310	25
Giffin fund for reinvestment,	1,000	00

# \$979,054 02

# EXPENDITURES

City orders outstanding, Dec. 1, 1926,	\$3,364 37	
Ordinary city charges,	$21,\!143$ 01	
City Paupers,	5,376 79	
County Paupers,	$3,652\ 16$	
Highways,	58,907 40	
Fire department,	20,207 97	
Police department,	21,633 68	
Water works and sewers,	67,698 06	
Bounty,	30 40	
Minister fund investment,	1,000 00	
Incinerator,	1,381 67	
Fire station,	12,520 95	
Drains,	4,579 45	
Cemetery funds invested,	5,150 00	
New drains,	7,259 01	
Schools,	206,764 19	
Street lighting,	18,367 03	
Ballot inspectors,	85 00	
Public library books,	2,629 92	
Public library expense,	7,010 31	
Cement concrete walks,	8,634 34	
Patrol system maintenance of highways,	· ·	
City aid to soldiers,		
County aid to soldiers,	1,168 37	
· ,	209 24	
Public parks,	1,028 02	

,

.

Cemeteries,	11,412	10
Payment of Highway bonds, 1922,	2,500	
Payment fire station notes, 1925,	2,500	
County property notes, 1925,	2,000	
Interest highway bonds. 1922,	690	
Interest County notes, 1925,	637	
Interest fire station notes,	1,062	
Gordon-Bissell Post, annuity,	450	
Elliot Community Hospital, aid, and		
interest,	3,075	46
Keene District or Visiting Nurse associa-		
tion,	1,500	00
Maintenance trunk line and snow re-		
moval,	12.066	23
State aid maintenance of roads,	65	27
Health department,	2,243	26
Borrowed money,	220.566	67
Play grounds,	1,009	25
State tax,	43.320	00
County tax,	27,801	89
Zoning,	1,283	21
Domestic animals, killed by dogs,	73	79
Forestry work,	701	99
Purchase of safes,	1,535	00
Memorial Day observances,	300	00
Treatment with oil and tar,	$19,\!484$	67
Maria Giffin Hospital fund reinvested,	1,000	00
Fourth of July observances,	404	00
Concord road, State project,	14,951	78
Garbage collection,	500	00
Minister fund disbursed,	189	47
Simmons, Eastburn and Morse funds dis-		
bursed,	212	58

206

Armistice Day observances,	300 00
- Cash on hand, Dec. 1, 1927,	\$861.637 69 \$119,780 69
Less city orders outstanding, Dec. 1, 1927	\$981,418 38 2,364 36
	\$979.054 02

207

# **CITY INDEBTEDNESS**

HIGHWAY CONSTRUCTION BONDS, LOAN OF 1922

	Due	Rate of Interest	Amount Due
1928,	March 31,	$4\frac{1}{4}$ per cent,	\$2,500 00
1929,	6.6	6.6	2,500 00
1930,	6 6	6.6	2,500 00
1931,	6 6	6.6	2,500 00
1932,	٠، ۲	6.6	2,500 00
1933,	66	6 6	2,500 00

\$15,000 00

CHESHIRE COUNTY JAIL PROPERTY, NOTES OF 1925 (FULLER PARK)

	Due	Rate of Interest	Amount Due
1928,	August 1,	$4\frac{1}{2}$ per cent,	\$2,000 00
1929,	6 6	6.6	2,000 00
1930,	6.6	6.6	2,000 00
1931,	٤ د	6.6	2,000 00
1932,	" "	6.6	2,000 00
1933,	6.6	66	2,000 00

\$12,000 00

# FIRE STATION NOTES, LOAN OF 1926

	Due	Rate of Interest	Amount Due
1928,	September 1	$4\frac{1}{4}$ per cent,	\$2,500 00
1929,	6 6	6.6	2,500 00
1930,	6 6	66	2,500 00
1931,	6 6	6.6	2,500 00
1932,	66	66	2,500 00

1933,	September	1	$41/_4$ per cent	\$2,500 00
1934,	6.6		6 6	2,500 00
1935,	6.6		6.6	2,500 00
1936,	66		6 6	2,500 00

\$22,500 00

# WATER WORKS INDEBTEDNESS

6

WATER SUPPLY AND PROTECTION NOTES, LOAN OF 1924

	Due	Rate of Interest	Amount Due
1928,	September	1 $4\frac{1}{4}$ per cent,	\$14,000 00
1929,	6 6	66	14,000 00
1930,	6 6	6.6	14,000 00
1931,	6 6	6.6	14,000 00
1932,	6.6	66	14,000 00
1933,	6.6	66	14,000 00
1934,	6 6	66	14,000 00
1935,	66	6 6	14,000 00

\$112,000 00

\$119,500 00 49,500 00

\$169,000 00

# WATER EXTENSION NOTES Loan of 1927

:	Due		Rate of Interest	Amount Due
1928,	November	29,	$4\frac{1}{4}$ per cent,	$$2,500\ 00$
1929,	6 6		6.6	2,500 00
1930,	66		6 6	2,500 00

.

Total Water Works debt,

Total bonded city debt,

Total,

\$7,500 00

# ASSETS

----

Uncollected taxes, 1924,	\$3,085	40		
Uncollected taxes, 1925,	432	04		
Uncollected taxes, 1926,	4,966	92		
Uncollected taxes, 1927,	91,673	11		
Uncollected water assessments,	2,525	65		
Water department bills receivable,	$2,\!200$	00		
Highway department bills receivable,	2,768	00		
Cemetery department bills receivable,	$1,\!125$	00		
Balance due on Keene Electric Railway as-				
sessments, 1924,	842	98		
Due from Town of Roxbury, tax case,	1,000	00		
Due from State of New Hampshire, Concord				
road project,	7,613	35		
Due from State of New Hampshire, trunk				
lines maintenance,	3,062	78		
Due from State of New Hampshire, Stat	te			
Aid roads maintenance,	29	71		
Cash in city treasury, Dec. 1, 1927,	119,780	69		

•

\$241,105 63

•

# LIABILITIES

Due for loan in anticipation of taxes,			
1927, \$	100,000	00	
Due Union School District, assessments,			
1927,	64,000	00	
Due State of New Hampshire, balance of			
State tax, 1927,	$22,\!289$	05	
City orders outstanding, Dec. 1, 1927,	$2,\!364$	36	
-			

Balance of assets over liabilities,

\$188,653 41

 $52,\!452$  22

\$241,105 63

1

\_\_\_\_\_

# TRUST FUNDS IN CARE OF TRUSTEES OF TRUST FUNDS

### HIBBARD LEGACY, \$1,000.

Income used in taking care of Salma Hale lot in cemetery, balance for schools.

Deposited in Cheshire County Savings

Bank, Book No. 10504,

# CHAS. S. FAULKNER LEGACY, \$2,500.

Income used in improving and ornamenting Woodland cemetery.

Cheshire County Savings Bank, Book

No. 3540,

SIMMONS AND EASTBURN FUND, \$1,980.35.

Given by David Simmons and Susan Eastburn. Interest for the relief and comfort of aged and infirm poor of Keene. Addition given by Julius N. Morse in 1896.

Cheshire County Savings Bank, Book

No. 3539,		\$1,000	00
Keene Savings Bank,	Book No. 2053,	980	35

#### \$1,980 35

# MINISTER FUND, \$4,698.11.

Derived from sale of wood on "minister" lot and right of way, Connecticut River Power Co. Interest divided annually among the clergymen of Keene.

Cheshire County Savings Bank, Book

No. 3538,	\$1,276-38	
Keene Savings Bank, Book No. 2008,	3,421 73	
See 26th Annual Report, pages 132	2, 133, and	
Fifty-third Annual Report, page 98		\$4,698 11

 $\mathbf{212}$ 

\$2,500 00

\$1,000 00

### RUSSELL FUND, \$268.05.

Interest used in taking care of Lucinda Russell lot in cemetery, balance for improving and ornamenting Woodland cemetery,

Deposited in Cheshire County Savings

Bank, Book No. 1452,

FIREMEN'S RELIEF FUND, \$921.51. CALVIN H. ELLIS MEMORIAL ADDITION, \$500.00.

Interest to be used under direction of officers of fire department for relief of firemen injured in discharge of duty. Keene Savings Bank, Book No. 1951, \$1,620 81

# GATES FUND, \$89.35.

Interest to be used in taking care of the "Rufus Gates lot," and balance in improving Woodland cemetery. Deposited in Cheshire County Savings

Bank, Book No. 1456,

# COOLIDGE FUND, \$23,556.63.

Income to be used for maintenance of Keene Public library.

 Invested in Hudson County, N. J., park bonds, 4 per cent, Nos. 2347, 2348, 2707, 2708, due May 1, 1959,
 \$4,000 00

 Keene Savings Bank, book No. 6621,
 56 63

 Note of Union School district, 3½ per cent,
 19,500 00

# WHITNEY FUND, \$89.35.

Interest to be used annually in improving Lot No. 266 in Greenlawn cemetery.

Deposited in Cheshire County Savings

Bank, Book No. 1459,

\$89 35

\$23,556 63

\$89 35

213

\$268 05

#### NIMS FUND, \$75.41.

Interest to be used in taking care of the "Dauphin W. Nims lot," and balance in improving Greenlawn cemetery. Keene Savings Bank, Book No. 13041, \$75 41

### L. J. COLONY LEGACY, \$754.12.

Interest to be used annually in taking care of the lots of Lewis J. Colony and Joshua D. Colony, in Woodland Cemetery, and balance for the general improvement of said cemetery. Keene Savings Bank, Book No. 2054, \$754 12

# BALL FUND, \$200.00.

# MRS. HELEN ANN TAFT ADDITION, \$200

Interest to be used in taking care of the "George W. Ball lot" in Woodland cemetery and the "John Grimes and Mary Grimes Stearns lot," in West Keene cemetery and balance in improving Woodland and West Keene cemeteries.

Deposited in Cheshire County Savings

Bank, Book No. 11370,

# JONES FUND, \$150.00.

Interest to be used in taking care of the "Ashley Jones lot," in Woodland cemetery, and the balance for such repairs and improvements as the city councils may direct.

Deposited in Cheshire County Savings

Bank, Book No. 8895,

\$150 00

#### TOWNS FUND, \$89.35.

Interest to be used, so far as needed, for the care of the "John Towns lot," in Woodland cemetery, and balance for repairs and improvements of said cemetery.

Deposited in Cheshire County Savings

Bank, Book No. 1453,

**\$89 35** 

 $\mathbf{214}$ 

\$400 00

### **KEYES FUND, \$89.00**

Interest to be used, so much as is needed, for the care of the "Zebadiah Keyes lot," in Washington street cemetery, and the "Harvey A. Bill lot," in Woodland cemetery, and balance for repairs and improvements in said cemeteries. Keene Savings Bank, Book No. 13042, \$89 00

# INGERSOLL LEGACIES

# PUBLIC LIBRARY FUND, \$893.52.

Interest to be used annually in the purchase of books for the public library, said books to be labeled "From the Ingersoll Donation."

Deposited in Cheshire County Savings

Bank, Book No. 1451,

# LADIES' PARK FUND, \$893.52.

Interest to be used annually for the care of the Ladies' park, under the direction of Ladies' Park Commissioners.

Deposited in Cheshire County Savings

Bank, Book No. 1455,

(See 26th Annual Report, page 131.)

#### CEMETERY FUNDS. \$446.76.

Interest to be used annually in the care of the "Ingersoll burial lots," in the old cemetery on Washington street.

Deposited in Cheshire County Savings

Bank, Book No. 1457,

\$446 76

#### FLETCHER FUND, \$267.00.

Interest to be used, as far as needed, for the care and adorning of the "Fletcher lot," in Greenlawn cemetery and balance for the improvement of said cemetery. Keene Savings Bank, Book No. 2055, \$267 00

\$893 52

**\$893 52** 

#### BOWKER FUND, \$268.05.

Interest to be used in taking care of the "Bowker lot," in Woodland cemetery and the monument erected on the said lot. Deposited in Cheshire County Savings

Bank, Book No. 1454,

# PACKARD FUND, \$267.50.

Interest to be used in care of the "Packard lot," in Woodland cemetery, and "Vose lot" in Washington street cemetery and purchase flowers for the same, and the balance, if any, may be paid to the G. A. R. for the decoration of soldiers' graves, or expended as the city may direct.

Deposited in Cheshire County Savings

Bank, Book No. 3542,

# FOSTER FUND, \$100.00.

Interest to be used in taking care of the lot in Woodland cemetery in which Jemina F. Foster and her husband are buried.

Keene Savings Bank, Book No. 9648,

# WOODBURY FUND, \$300.00.

Deposited in the Keene Savings Bank. Interest to be used in taking care of his cometery lot in Greenlawn cemetery. Keene Savings Bank, Book No. 2057, \$300 00

### SEARLE FUND, \$100.00.

Interest to be used in taking care of his cemetery lot in Washington street cemetery.

Kcene Savings Bank, Book No. 9649, \$100 00

# THURSTON-STOWELL FUND, \$150.00.

Interest to be used in taking care of cemetery lot in Greenlawn cemetery.

Keene Savings Bank, Book No. 2056, \$150 00

\$268 05

\$100 00

\$267 50

# THAYER AND CHAPIN FUND, \$5,000.00.

Interest to be used for the purchase of books for the Keene public library, by the trustees.

One \$5,000 city of New Bedford, Mass., bond, \$5,000 00

# BINGHAM HEIRS FUND, \$100.00.

Interest to be used in taking care of Warren and Charles W. Bingham lot in Woodland cemetery. Keene Savings Bank, Book No. 9650, \$100 00

# JOHN M. BLAKE FUND, \$100.00.

Income to be used in taking care of lot in Woodland cemetery.

Keene Savings Bank, Book No. 9651, \$100 00

#### AUSTIN E. HOWARD FUND, \$100.00.

Income to be used in taking care of the Austin E. Howard lot in Woodland cemetery. Keene Savings Bank, Book No. 9652, \$100 00

### ALBERT GODFREY FUND, \$100.00.

Income to be used in taking care of the Albert Godfrey lot in Woodland cemetery. Keene Savings Bank, Book No. 9653, \$100 00

# HOLBROOK FUND, \$400.00.

Income to be used in taking care of the Samuel Robinson lot in Woodland cemetery, and the lot of George W. Holbrook in Greenlawn cemetery.

Keene Savings Bank, Book No. 9654, \$400 00

# POLICE BENEVOLENT FUND, \$1,183.17 CALVIN H. ELLIS MEMORIAL ADDITION, \$500.00

Income to be used for the relief of the police of Keene, injurcd in discharge of duty.

Keene Savings Bank, Book No. 1872,

\$1,751 15

#### GRATIA S. REED FUND, \$100.00.

Income to be used for care of lot in North cemetery. Keene Savings Bank, Book No. 10189, \$100 00

#### RALPH J. HOLT FUND, \$100.00.

Income to be used for care of lot in Woodland cemetery. Keene Savings Bank, Book No. 10190, \$100 00

### EDWARD JOSLIN FUND, \$500.00.

Income to be used for care of lot in Greenlawn Cemetery and surplus, if any, in general care of said cemetery. Keene Savings Bank, Book No. 10682, \$500 00

REBECCA T. WILDER FUND, \$100.00.

Income to be used in care of family lot in West cemetery. Keene Savings Bank, Book No. 10191, \$100 00

### JOHN SYMONDS FUND, \$500.00.

Income to be used for care of lot in Woodland cemetery. Keene Savings Bank, Book No. 10683, \$500 00

### L. S. LORD FUND, \$200.00.

Income to be used for the care of lot in Woodland Cemetery.

On September 9, 1911, lot No. 24 in section 2, Woodland cemetery, was conveyed to Mary Cheever and her heirs and assigns, together with the gravestone and all rights and privileges to the said lot belonging, by Susan F. L. Bailey Lord, executrix of and residuary legatee under the will of Luther S. Lord.

Keene Savings Bank, Book No. 10192,

\$200 00

# F. S. WHEELER FUND, \$100.00.

Income to be used for the care and repair of the Wheeler lot in Woodland cemetery.

Cheshire County Savings Bank, Book No. 13687, \$100 00

# LORA STRATTON FUND, \$100.00.

Income to be used for the care of the Clark Dodge lot in Woodland cemetery.

Cheshire County Savings Bank, Book No. 13688, \$100 00

# HENRY GRIFFITH FUND AND JOSEPH E. GRIFFITH ADDITION, \$200.00.

Income to be used for the care of lot in Woodland cemetery where Henry Griffith is buried.

Cheshire County Savings Bank, Book No. 13689, \$200 00

# SEMIRA STEARNS COLE FUND, \$100.00.

Income to be used for the care of lot No. 22, in section 8. Woodland cemetery.

Cheshire County Savings Bank, Book No. 13690, \$100 00

### EDWARD COLE ALDRICH FUND, \$100.00.

Income to be used for the care of lot No. 34 in Greenlawn cemetery.

Cheshire County Savings Bank, Book No. 13691, \$100 00

# JENNIE E. BALL FUND, \$250.00.

Income to be used for the care of lot in Woodland cemetery.

Cheshire County Savings Bank, Book No. 15404, \$250 00

# WALTER J. WHEELER FUND, \$100.00.

Income to be used in keeping in repair lot No. 19, section 2, Woodland cemetery.

Cheshire County Savings Bank, Book No. 15405, \$100 00

# GEORGE BURNAP FUND, \$100.00

Income to be used in keeping in repair the Burnap lot in Woodland cemetery.

Cheshire County Savings Bank, Book No. 15406, \$100 00

# MARY E. WATKINS FUND, \$100.00.

Income to be used in the care and adornment of the Stillman French lot in Woodland cemetery.

Cheshire County Savings Bank, Book No. 15407, \$100 00

### ASAHEL NIMS FUND, \$100.00.

Income to be used in the care of the Nims lot, No. 17, section 4, Woodland cemetery.

Cheshire County Savings Bank, Book No. 15408, \$100 00

# C. S. BLODGETT FUND, \$100.00.

Income to be used in the care of lot No. 22, in section No. 1, Woodland cemetery.

Cheshire County Savings Bank, Book No. 15409, \$100 00

# ADDISON L. PARKER FUND, \$100.00.

Income to be used in the care of the Addison L. Parker lot in Woodland cemetery.

Cheshire County Savings Bank, Book No. 15410, \$100 00

# MORTIMER W. BOND FUND, \$100.00.

Income to be used in care of lot No. 199, Greenlawn cemetery.

Cheshire County Savings Bank, Book No. 15411, \$100 00

#### ELLEN M. LANG FUND, \$200.00.

Income to be used in care of lot No. 18, section 1, Woodland cemetery.

Cheshire County Savings Bank, Book No. 16452, \$200 00

# RACHAEL C. WOODWARD FUND, \$100.00.

Income to be used in the care of her lot in Woodland cemetery.

\$100 00 Cheshire County Savings Bank, Book No. 15412,

## HARVEY PHILLIPS FUND, \$100.00.

Interest to be used in care of the Harvey Phillips lot in Woodland cemetery.

\$100 00 Keene Savings Bank, Book No. 11821,

### ANN C. NIMS FUND, \$100.00.

Income to be used in care of the Ann C. Nims lot in Woodland cemetery. \$100 00

Cheshire County Savings Bank, Book No. 17452,

# TRYPHENA R. GUSTINE FUND, \$200.00.

Interest to be used in care of Thomas and Matthews lot, No. 22, in section No. 3, Woodland cemetery.

\$200 00 Keene Savings Bank, Book No. 11822,

# GORDIS D. HARRIS FUND, \$200.00.

Income to be used in care of the Gordis D. Harris lot in Woodland cemetery.

\$200 00 Keene Savings Bank, Book No. 11823,

#### TAFT AND TYLER FUND, \$100.00.

Income to be used in care of lot No. 334, in Greenlawn cemetery.

Keene Savings Bank, Book No. 12392, \$100 00

# ADAMS, PERKINS AND HAYWARD FUND, \$300.00.

Income to be used in care of the Charles G. Adams lot, the Richard S. Perkins lot, and the Lemuel Hayward lot, num-

bered 31, 32 and 33, respectively, in section No. 10, Woodland cemetery. Cheshire County Savings Bank, Book No. 16453, \$300 00

# BIAL W. WILLARD FUND, \$200.00.

Income to be used in the care of the Henry Willard and the William R. Marsh lots, in Woodland cemetery. Cheshire County Savings Bank, Book No. 17451, \$200 00

# ELISHA W. WILLARD FUND, \$100.00.

Income to be used in care of the grave of his sister, Mary Willard, who was buried in 1827. Keene Savings Bank, Book No. 12393, \$100 00

#### JUSTUS PERRY FUND, \$100.00.

Income to be used in care of lot No. 45, in section No. 5, Woodland cemetery.

Deposited in Keene Savings Bank, Book No. 3744, \$100 00

#### ELIZABETH E. KEYES FUND, \$100.00.

Income to be used in care of lot in section 65, Washington street cemetery.

Deposited in Cheshire County Savings

Bank, Book No. 4745, \$100 00

## HORATIO KIMBALL FUND, \$200.00.

Interest to be used in care of lot No. 17, section No. 6, in Woodland cemetery.

Deposited in Cheshire County Savings Bank, Book

No. 17610,

\$200 00

222

# MARY R. HALL CHARITABLE FUND, \$3,000.

Income to be used for worthy and poor women of Keene. Invested in three 4th Liberty bonds \$3,000 00 No. 434636—A 630251—E 609075.

# MARY R. HALL LIBRARY FUND, \$500.

Income to be used in the purchase of books for the Keene Public library.

Deposited in Cheshire County Savings Bank,

Book No. 15631,

\$500 00

# JOHN A. WRIGHT FUND, \$200.00.

Income to be used in the care of lot No. 282, Greenlawn cemetery, where John A. Wright is buried, and for the carc of the lot where John Lawrence is buried in section 76, Washington street cemetery.

Deposited in Keene Savings Bank, Book No. 3867, \$200 00

# ELIZABETH HOSKING NIMS FUND, \$100.00.

Income to be used in the eare of lot No. 25, in section No. 1, Woodland cemetery.

Deposited in Cheshire County Savings Bank,

Book No. 4860,

#### JANE ALEXANDER FUND, \$100.00.

Income to be used for the eare of lot No. 17, in section No. 9, Woodland cemetery.

Deposited in Cheshire County Savings Bank, Book No. 4859,

# JULIA A. COBURN FUND, \$300.00.

Income to be used in the care of her lot in Woodland cemetery. (See joint resolution passed Feb. 21, 1907.) Deposited in Cheshire County Savings Bank, Book

No. 4865,

\$300 00

\$100 00

\$100 00

223

#### HARRIET M. PHILLIPS FUND, \$150.00.

Income to be used in the care of the Bullard lot, No. 425, in Greenlawn cemetery.

Deposited in Cheshire County Savings Bank, Book

No. 4902,

\$150 00

### LYDIA C. NICHOLS FUND, \$100.00.

Income to be used in the care of lot No. 174, in Woodland cemetery.

Deposited in Keene Savings Bank, Book No. 3954, \$100 00

### ANN D. HEALD FUND, \$100.00.

Income to be used in the care of lot No. 76, in Greenlawn cemetery.

Deposited in Keene Savings Bank, Book No. 3953, \$100 00

#### MARY I. BUFFUM FUND, \$200.00.

Income to be used in the care of her family lot in Woodland cemetery, and any surplus may be used for the general care of said cemetery.

Deposited in Cheshire County Savings Bank, Book

No. 4946,

\$200 00

#### GEORGE F. SANBORN FUND, \$100.00.

Income to be used in the care of lot No. 9, in section No. 7, Woodland cemetery.

Deposited in Keene Savings Bank, Book No. 4019, \$100 00

# WILLIAM E. JAQUITH FUND, \$100.00.

Income to be used in the care of lot in Woodland cemetery where Samuel F. Fisher and family and William E. Jaquith and wife are buried, known as lot No. 10, in section No. 3.

# Deposited in Cheshire County Savings Bank, Book

No. 5064,

\$100 00

# GEORGE ALEXANDER WHEELOCK FORESTRY FUND, \$5,000.00.

Income to be used for forestry work in the city parks (including the Minister lot, so-called).

Re-invested \$5,000 Northern Pacific Railway Co.,

five \$1,000.00 6% bonds, due 2047, \$4,800 00 Cheshire County Savings Bank, Book No. 14199, 200 00

# CHRISTIAN PRESSLER FUND, \$200.00.

Income to be used in care of lot No. 333, Hillside avenue, Greenlawn cemetery.

Deposited in Cheshire County Savings Bank, Book No. 5088, \$200 00

# STEPHEN K. STONE FUND, \$100.00.

Income to be used in care of the Stephen K. Stone lot in Woodland cemetery.

Deposited in Keene Savings Bank, Book No. 4157, \$100 00

### JOSEPH B. ABBOTT FUND, \$100.00.

Income to be used in care of lot No. 258, in Greenlawn cemetery.

Deposited in Keene Savings Bank, Book No. 5447, \$100 00

# EMILY S. KINGSBURY FUND, \$100.00.

Income to be used in care of the George Kingsbury lot, numbered 5, in section 6, Woodland cemetery.

Deposited in Cheshire County Savings Bank, Book

No. 5206,

\$100 00

# LUCRETIA J. TILTON FUND, \$1,000.00.

Income to be used in the eare of lawn and structures on Crescent avenue in Woodland cemetery, numbered 43 in section 5.

Invested in Charleston, W. Va., 4½ per cent funding and improvement bonds, \$1,000 00 Two \$500.00 bonds.

### ANNA M. C. MORSE FUND, \$500.00.

Income to be used in the eare of the lot and the stones thereon in Woodland eemetery, No. 71, in section 3.

Invested in Charleston, W. Va., 41/2 per eent fund-

ing and improvement bond,

\$500 00

### MADISON FAIRBANKS FUND, \$100.00.

Income to be used in the eare of lot numbered 5, in section 3, Woodland eemetery.

Deposited in Keene Savings Bank, Book No. 5465, \$100 00

# CHESTER ALLEN FUND, \$100.00.

Income to be used in the care of lot numbered 86, in section 3, Woodland cemetery.

Deposited in Keene Savings Bank, Book No. 5473, \$100 00

### WARREN J. LOVEJOY FUND, \$100.00.

Income to be used in the care of lot numbered 435, in Greenlawn cemetery.

Deposited in Keene Savings Bank, Book No. 5474, \$100 00

#### J. LOUISA WYMAN FUND, \$100.00.

Income to be used in the care of lot No. 15, in section No. 9, Woodland cemetery.

Deposited in Cheshire County Savings Bank, Book No. 5393,

\$100 00

#### OBED G. DORT CEMETERY FUND, \$200.00.

Income to be used in the care of lot No. A, in section No. 10, Woodland cemetery.

Invested in Keene Savings Bank, Book No. 5509, \$200 00

### MARIA WAKEFIELD OSBORNE LIBRARY FUND, \$100.

Income to be used for the purchase of magazines for the ladies' reading room of the Keene Public library.

Invested in Cheshire County Savings Bank, Book No. 5488, \$100 00

# STELLA ELIZA LEACH CEMETERY FUND, \$100.00.

Income to be used in the care of the Ranney lot, No. 1, in eastern division of Woodland cemetery.

Invested in Keene Savings Bank, Book No. 5605, \$100 00

### MRS. EDWIN M. WHITE CEMETERY FUND, \$100.00.

Income to be used in the care of the Chapman lot, No. 43 in section No. 2, Woodland cemetery.

Invested in Keene Savings Bank, Book No. 5650, \$100 00

# MARY HARRIET ADAMS HURD CEMETERY FUND, \$100.

Income to be used in the care of lot No. 518, in eastern division of Woodland cemetery.

Invested in Keene Savings Bank, Book No. 5714, \$100 00

# WARREN B. FITCH CEMETERY FUND, \$100.00.

Income to be used in the care of lot No. 326, in Greenlawn cemetery.

Invested in Cheshire County Savings Bank, Book No. 5666, \$100 00

#### MARY E. STARKEY CEMETERY FUND, \$100.00.

Income to be used in the care of her lot in Washington street cemetery, and in care of the burial lot of her father, Oren Shelley, in Woodland cemetery.

Invested in Keene Savings Bank, Book No. 5781, \$100 00

# CORA WALSH CEMETERY FUND, \$100.00.

Income to be used in the care of lot No. 92, in section No. 12, in Woodland cemetery.

Invested in Keene Savings Bank, Book No. 5783, \$100 00

# DON H. WOODWARD CEMETERY FUND, \$100.00.

Income to be used in the care of lot No.534, in the eastern division of Woodland cemetery.

Invested in Cheshire County Savings Bank, Book No. 5694,

# CHARLES L. RUSSELL CEMETERY FUND, \$300.00.

Income to be used in the care of lot No. 265, in Greenlawn cemetery.

Invested in Keene Savings Bank, Book No. 5790, \$300 00

#### PHINEAS HANDERSON CEMETERY FUND, \$250.00.

Income to be used in the care of lot No. 18, in section No. 7, in Woodland cemetery.

Invested in Cheshire County Savings Bank, Book No. 5700,

\$250 00

\$100 00

#### WEALTHY A. PARKER CEMETERY FUND, \$100.00.

Income to be used in the care of the lot in Woodland cemetery where her father, William Parker is buried. Invested in Keene Savings Bank, Book No. 5813, \$100 00

#### ELLIOT CEMETERY FUND, \$200.00.

Income to be used in the care of the Elliot burial enclosure in Woodland cemetery, called the Campo Santo.

Invested in Cheshire County Savings Bank, Book No. 5760, \$200 00

### FRENCH, WILLARD AND JONES CEMETERY FUND, \$200.

Income to be used in the care of lot No. 50, section No. 3, in Woodland cemetery.

Invested in Keene Savings Bank, Book No. 5922, \$200 00

WILLIAM WILLARD CEMETERY FUND, \$100.00.

Income to be used in the carc of lot No. 111, section No. 4, in Woodland cemetery.

Invested in Keene Savings Bank, Book No. 5923, \$100 00

ESTHER D. PERRY CEMETERY FUND, \$100.00.

Income to be used in the care of lot No. 35, section 8, in Woodland cemetery.

Invested in Cheshire County Savings Bank, Book No. 5843, \$100 00

OSMORE A. BINGHAM CEMETERY FUND, \$100.00.

Income to be used in the care of lot No. 99, section 12, in Woodland cemetery.

Invested in Keene Savings Bank, Book No. 6005, \$100 00

#### THATCHER AND HUNT CEMETERY FUND, \$150.00.

Income to be used in the care of lot No. 148, in Greenlawn Cemetery.

Invested in Keene Savings Bank, Book No. 6006, \$150 00

HATTIE M. HODSKINS CEMETERY FUND, \$100.00.

Income to be used in the care of lot No. 33, section 5, in Woodland cemetery.

Invested in Keene Savings Bank, Book No. 5967, \$100 00

RHOBE M. TOTTINGHAM CEMETERY FUND, \$100.00.

Income to be used in the care of lot No. 42, in Greenlawn cemetery.

Invested in Cheshire County Savings Bank, Book

\$100 00

EMMA A. JOHNSON CEMETERY FUND, \$100.00.

Income to be used in the care of lot No. 256, in Greenlawn cemetery.

Invested in Cheshire County Savings Bank, Book

\$100 00

WILLIAM H. H. BEAL CEMETERY FUND, \$100.00.

Income to be used in care of lot No. 7, in section 4, Woodland cemetery.

Deposited in Keene Savings Bank, Book No. 6197, \$100 00

WEALTHEA T. WILLIAMS CEMETERY FUND, \$100.00.

Income to be used in care of lot No. 42 and lot 43, in section 4, Woodland cemetery.

Deposited in Cheshire County Savings Bank, Book No. 6254, \$100 00

MRS. JOSEPH F. PERRY CEMETERY FUND, \$100.00.

Income to be used in care of lot No. 38, in section 2, Woodland cemetery.

Deposited in Keene Savings Bank, Book No. 6266, \$100 00

No. 6081,

No. 6097,

EUGENE F. WOOD CEMETERY FUND, \$100.00.

Income to be used in care of lot No. 27, in section 8, Woodland cemetery.

Deposited in Cheshire County Savings Bank, Book No. 6350,

NORRIS G. GURNSEY CEMETERY FUND, \$200.00.

Income to be used in care of lot No. 44 and lot 45, section 11, in Woodland cemetery.

Deposited in Keene Savings Bank, Book No. 6306, \$200 00

ROYAL H. PORTER CEMETERY FUND, \$100.00.

Income to be used in care of lot No. 17, in section No. 2, in Woodland cemetery.

Deposited in Cheshire County Savings Bank, Book No. 6481,

AURELIA A. WILLARD CEMETERY FUND, \$100.00.

Income to be used in care of lot No. 32, in section No. 2, in Woodland cemetery.

Deposited in Cheshire County Savings Bank, Book No. 6480, \$100 00

GEORGE H. MEAD CEMETERY FUND, \$100.00.

Income to be used in care of lot No. 28, in section No. 12, Woodland cemetery.

Deposited in Keene Savings Bank, Book No. 6396, \$100 00

KATHARINE FISKE LEVERETT CEMETERY FUND, \$100.

Income to be used in care of lot No. 29, in section No. 10, Woodland cemetery.

Deposited in Keene Savings Bank, Book No. 6419, \$100 00

**\$100 00** 

MARY M. COOK CEMETERY FUND, \$100.00.

Income to be used in care of lot No. 37, in section No. 8, Woodland cemetery.

Deposited in Cheshire County Savings Bank, Book

No. 6526,

\$100 00

ELMEDA L. PUTNAM CEMETERY FUND, \$100.00.

Income to be used in the care of lot No. 18, in Greenlawn cemetery.

Deposited in Cheshire County Savings Bank, Book

No. 6591,

\$100 00

FANNY M. CLARK CEMETERY FUND, \$100.00.

Income to be used in care of her lot in Greenlawn cemetery.

Deposited in Keene Savings Bank, Book No. 6508, \$100 00

JEANETTE D. ROBERTS CEMETERY FUND, \$100.00.

Income to be used in the care of the Hirsch lot, numbered 40, in section No. 2, Woodland cemetery.

Deposited in Cheshire County Savings Bank, Book No. 6676, \$100 00

HORACE L. GOODNOW CEMETERY FUND, \$150.00.

Income to be used in the care of lot No. 96 in section No. 12, Woodland cemetery.

Deposited in Keene Savings Bank, Book No. 6579, \$150 00

MIRANDA M. WELLS CEMETERY FUND, \$100.00.

Income to be used in the care of lot No. 506 in Greenlawn cemetery.

Deposited in Cheshire County Savings Bank, Book No. 6806,

ANNE M. BROWN CEMETERY FUND, \$100.00.

Income to be used in the care of lot No. 8, in section No. 5, Woodland cemetery.

Deposited in Keene Savings Bank, Book No. 6619, \$100 00

ANN LOUISA BURT CEMETERY FUND, \$1,500.00.

Income to be used in the care of lot No. 2, in section No. 11, and all its appointments, in Woodland cemetery.

Invested in two per cent United States Consols of 1930, \$1,500 00

# LUCY ANNETTE THATCHER CEMETERY FUND, \$100.00.

Income to be used in the care of lot No. 73, in section No. 12, in Woodland cemetery.

Deposited in Cheshire County Savings Bank, Book No. 6875, \$100 00

# ANSIL A. MORSE CEMETERY FUND, \$100.00.

Income to be used in the care of lot No. 5, Eastern avenue, in Woodland cemetery.

Deposited in Keene Savings Bank, Book No. 6655, \$100 00

JUSTUS FISHER CEMETERY FUND, \$100.00.

Income to be used in the care of lot No. 84, section No. 12, in Woodland cemetery.

Deposited in Keene Savings Bank, Book No. 6752, \$100 00

ARETUS F. GARDNER CEMETERY FUND, \$100.00.

Income to be used in the care of his lot in Greenlawn cemetery.

Deposited in Cheshire County Savings Bank, Book

No. 6979,

WILLARD I. BISHOP CEMETERY FUND, \$100.00.

Income to be used in the care of lot No. 456, in Woodland cemetery.

Deposited in Keene Savings Bank, Book No. 6798, \$100 00

HARRIET S. GIFFIN CEMETERY FUND, \$100.00.

Income to be used in the care of lot No. 59, in Greenlawn cemetery.

Deposited in Keene Savings Bank, Book No. 6945, \$100 00

BENJAMIN F. SAWYER CEMETERY FUND, \$100.00.

Income to be used in the care of lot No. 330, in Greenlawn cemetery.

Deposited in Keene Savings Bank, Book No. 6953, \$100 00

# ABBIE TOWNE CEMETERY FUND, \$100.00.

Income to be used in care of lot No. 16, section No. 4, in Woodland cemetery.

Deposited in Keene Savings Bank, Book No. 7072, \$100 00

RUFUS S. GRAVES CEMETERY FUND, \$200.00.

Income to be used in the care of the Joshua Graves lot in Woodland cemetery; and the Rufus S. Graves lot in Greenlawn cemetery.

Deposited in Cheshire County Savings Bank, Book

No. 7341,

\$200 00

\$100 00

EDWIN S. FOSTER CEMETERY FUND, \$100.00.

Income to be used in the care of lot No. 523 in East Woodland cemetery.

Deposited in Cheshire County Savings Bank, Book No. 7399,

# N. MARIETTA CHAPMAN CEMETERY FUND, \$100.00.

Income to be used in the care of the Henry Chapman lot in Woodland cemetery.

Deposited in Keene Savings Bank, Book No. 7170, \$100 00

JOSEPH WRIGHT CEMETERY FUND, \$100.00.

Income to be used in the care of lot No. 81, in Greenlawn cemetery.

Deposited in Cheshire County Savings Bank, Book

No. 7555,

\$100 00

# GEORGE W. PORTER CEMETERY FUND, \$200.00.

Income to be used in the care of the two lots of the late George W. Porter, in Woodland cemetery.

Invested in Keene Savings Bank, Book No. 7290, \$200 00

# CHARLES A. AND WARREN P. CHAPIN CEMETERY FUND, \$100.00.

Income to be used in the care of lot No. 12, in Greenlawn cemetery.

Invested in Cheshire County Savings Bank, Book

No. 7601,

\$100 00

# MARIA A. GIFFIN FUNDS. ELLIOT CITY HOSPITAL FUND, \$1,000.00.

Interest to be used for the benefit of the Elliot City Hospital.

Deposited in Keene Savings Bank, Book No. 7409, Deposited in Cheshire County Savings Bank, Book No. 20603, 1,000 00

\$1,011 94

# CEMETERY FUND, \$500.00.

Interest to be used for the care of the lot in Woodland cemetery, where Allen Giffin is buried, and balance for the general care and improvement of said cemetery.

# Deposited in Cheshire County Savings Bank, Book

No. 7766,

\$500 00

# JENNIE E. BURKE CEMETERY FUND, \$100.00.

Income to be used in the care of lot No. 356, Greenlawn cemetery.

Invested in Keene Savings Bank, Book No. 7472, \$100 00

# JOHN D. PROCTOR CEMETERY FUND, \$100.

Income to be used in the care of the lot in Woodland cemetery, where Theresa L. Proctor and Annie Holmes are buried. Invested in Keene Savings Bank, Book No. 7475, \$100 00

# JULIA A. CROSIER CEMETERY FUND, \$100.00.

Income to be used in the care of lot No. 399, in Greenlawn cometery.

Invested in Keene Savings Bank, Book No. 7484, \$100 00

# MUNRO AND FRASER CEMETERY FUND, \$100.

Income to be used in the care of lot No. 467, in Woodland cemetery.

Invested in Keene Savings Bank, Book No. 7490, \$100 00

# MARIA A. HOWES CEMETERY FUND, \$100.

Income to be used in the care of the Benjamin T. Howes lot, in Woodland cemetery.

Invested in Keene Savings Bank, Book No. 7523, \$100 00

### GEROULD CEMETERY FUND, \$200.

Income to be used in the care of lot No. 9, in section No. 11, in Woodland cemetery.

Invested in Keene Savings Bank, Book No. 7522, \$200 00

WILLARD M. BROWN CEMETERY FUND, \$100.

Income to be used in the care of lot No. 150 in Greenlawn cemetery.

Invested in Cheshire County Savings Bank, Book

No. 8090,

\$100 00

# GEORGE L. BURDETT CEMETERY FUND, \$200.

Income to be used in care of lot No. 47, in Greenlawn cemetery.

Deposited in Keene Savings Bank, Book No. 7684, \$200 00

# NANCY A. FADISH CEMETERY FUND, \$100.

Income to be used in care of lot No. 60, section No. 3, Woodland cemetery.

Deposited in Keene Savings Bank, Book No. 7717, \$100 00

# BOYD CEMETERY FUND, \$100.

Income to be used in care of lot No. 47, in Greenlawn cemetery.

Deposited in Keene Savings Bank, Book No. 7795, \$100 00

# ELIZABETH RANDALL McCOLLESTER CEMETERY FUND, \$100.

Income to be used in care of lot No. 91 in Greenlawn cemetery.

Deposited in Keene Savings Bank, Book No. 7816, \$100 00

# MARY E. CHAMBERLAIN CEMETERY FUND, \$100 00

Income to be used in care of lot No. 15, Sect. No. 2, Woodland cemetery.

Deposited in Cheshire County Savings Bank, Book

No. 8833,

\$100 00

# CAMILE GONYOU CEMETERY FUND, \$400.

Income to be used in care of lot No. 61 in Greenlawn cemetery.

Deposited in Keene Savings Bank, Book No. 7881, \$400 00

# GARDNER C. IIILL CEMETERY FUND, \$300.

Income to be used in care of lot No. 60, Greenlawn cemetery.

Deposited in Keene Savings Bank, Book No. 7890, \$300 00

# THE GLAZIER CEMETERY FUND, \$100.

Income to be used in eare of lot No. 309 in Greenlawn cemetery.

Deposited in Keene Savings Bank, Book No. 7902, \$100 00

HOSEA FOSTER CEMETERY FUND, \$100.

Income to be used in care of lot No. 25, Sect. No. 4, Woodland cemetery.

Deposited in Keene Savings Bank, Book No. 7924, \$100 00

# J. W. BARSTOW CEMETERY FUND, \$150.

Income to be used in the care of the J. W. Barstow lot, numbered section 10, Washington Street cemetery. Deposited in Keene Savings Bank, Book No. 7923, \$150 00

### MARTIIA A. NEWCOMB CEMETERY FUND, \$100.

Income to be used in care of the Reuben H. Newcomb lot E. Woodland cemetery.

Deposited in Keene Savings Bank, Book No. 7952, \$100 00

ZEBINA & REBECCA NEWELL CEMETERY FUND, \$100.

Income to be used in care of lot No. 48, Sect. No. 5, Woodland cemetery.

Deposited in Keene Savings Bank, Book No. 8150, \$100 00

# JOHN BIXBY CEMETERY FUND, \$100.

Income to be used in care of Lot No. 1, Sect. No. 2, Woodland cemetery.

Deposited in Keene Savings Bank, Book No. 8151, \$100 00

### HERBERT B. VIALL CEMETERY FUND, \$200.

Income to be used in care of Lot No. 263, Greenlawn cemetery.

Deposited in Cheshire County Savings Bank, Book

No. 9755,

\$200 00

# EKLUND CEMETERY FUND, \$100.

Income to be used in care of Lot No. 207, Greenlawn cemetery.

Deposited in Cheshire County Savings Bank, Book

No. 9756,

\$100 00

# ELIZABETII HARVEY BLAKE CEMETERY FUND, \$190. Income to be used in care of lot where her father, John T. Harvey, and her mother, Sarah P. Gurler Harvey, are buried. Deposited in Keene Savings Bank, Book No. 8153, \$190 00

# CHARLES G. WILDER CEMETERY FUND, \$100.

Income to be used in care of Lot No. 138, Greenlawn cemetery.

Deposited in Keene Savings Bank, Book No. 8149, \$100 00

FRANCES A. SHELDON CEMETERY FUND, \$100.

Income to be used in care of lot No. 622, Woodland cemetery.

### GERTRUDE E. COWLES CEMETERY FUND, \$100.

Income to be used in care of the Charles S. Fisher lot, No. 58, Section 12, Woodland cemetery.

Deposited in Keene Savings Bank, Book No. 8152, \$100 00

JOHN E. KENNEY CEMETERY FUND, \$135.

Income to be used in care of the Balch lot, Sect. 69, Washington St. cemetery.

Deposited in Cheshire County Savings Bank, Book No. 9759, \$135 00

JOHN R. WRIGHT CEMETERY FUND, \$100.

Income to be used in care of Lot No. 450, Woodland cemetery.

Deposited in Cheshire County Savings Bank, Book

No. 9758,

\$100 00

### ROY CEMETERY FUND, \$100.

Income to be used in the care of Lot No. 136 in Greenlawn cemetery.

Deposited in Cheshire County Savings Bank, Book

No. 10056,

\$

WILBUR F. CHANDLER CEMETERY FUND, \$100.

Income to be used in the care of Lot No. 25, in Woodland cemetery.

Deposited in Cheshire County Savings Bank, Book

No. 10055,

BENJAMIN F. WHEELER CEMETERY FUND, \$100.

Income to be used in the care of the Benjamin F. Wheeler lot in Ash Swamp cemetery.

Deposited in Keene Savings Bank, Book No. 8259, \$100 00

ALMA W. FISHER CEMETERY FUND, \$400.

Income to be used in the care of Lot No. 65 in Greenlawn

# cemetery.

Deposited in Keene Savings Bank, Book No. 8258, \$200 00 Deposited in Cheshire County Savings Bank, Book No. 12314, 200 00

\$400 00

\$100 00

FREDERICK A. BOWEN CEMETERY FUND, \$100.

Income to be used in the care of Lot No. 336 in Woodland cemetery.

Deposited in Cheshire County Savings Bank,

Book No. 10057,

# ELISHA AYER CEMETERY FUND, \$100.

Income to be used in the care of Lot No. 12 in Sect. 2, in Woodland cemetery.

Deposited in Cheshire County Savings Bank,

Book No. 10075,

\$100 00

# IRVIN C. WHITE CEMETERY FUND, \$200.

Income to be used in the care of Lot No. 314 in Greenlawn cemetery.

Deposited in Keene Savings Bank, Book No. 8430, \$200 00

# EVERETTA C. TAFT CEMETERY FUND, \$100.

Income to be used in the care of the Hosea Foster lot in Central Avenue, Woodland cemetery.

Deposited in Keene Savings Bank, Book No. 8431, \$100 00

# PETER CONNOR CEMETERY FUND, \$200.

Income to be used in the care of Lot No. 615 in Woodland cemetery.

Deposited in Keene Savings Bank, Book No. 8428, \$200 00

# LAURETTA M. BOIES CEMETERY FUND, \$200.

Income to be used in the care of Lot No. 18, Section 10, in Woodland cemetery.

Deposited in Keene Savings Bank, Book No. 8429, \$200 00

SARAH HALE THAYER JOSLIN CEMETERY FUND, \$100.

Income to be used in the care of the Thayer lot in West cemetery.

Deposited in Keene Savings Bank, Book No. 8476, \$100 00

# FRANKLIN H. FAY CEMETERY FUND, \$100.

Income to be used in the care of Lot No. 156 in Greenlawn cemetery.

Deposited in Cheshire County Savings Bank,

Book No. 10627,

### MARY E. AUSTIN CEMETERY FUND, \$200.

Income to be used in the care of the Samuel Woodward lot in Woodland cemetery, No. 10 in Sect. 5. \$200 00

Invested in Liberty bonds, 1917,

### BEVERSTOCK CEMETERY FUND, \$200.

Income to be used in the care of Lot No. 119, N.	E. D	iv.,
Woodland cemetery.		
Invested in Liberty bonds, 1917,	\$100	00
Invested in Cheshire County Savings Bank,		
Book No. 11636,	100	00
· · · · · · · · · · · · · · · · · · ·		
	\$200	00

AARON HALL DONATION CEMETERY FUND, \$100.

Income to be used in the care of the Aaron Hall lot, No. 4 in Sect. 5. Invested in Liberty bonds, 1917,

# FRANKLIN WADSWORTH CEMETERY FUND, \$100.

Income to be used in the care of Lot No. 41, Sect. 1, Woodland cemetery. Invested in Liberty bonds, 1917, \$100 00

RALPH E. WHITNEY CEMETERY FUND, \$100.

Income to be used in the care of the George E. Whitney 10t, No. 50 in Greenlawn cemetery. Invested in Liberty bonds, 1917, \$100 00

EMMA E. P. HOLLAND CEMETERY FUND, \$200.

Income to be used in the care of grave lots marked Nos. 1, 2, 3, 4, 5, 6, 7, and 8, in the Washington cemetery Sect. 1; and tomb No. 3, in Sect. No. 2.

\$200 00 Invested in Keene Savings Bank, Book No. 8675,

WILLIAM H. PRECKLE CEMETERY FUND, \$100.

Income to be used in the care of Lot No. 14, Sect. 1, Woodland cemetery.

Invested in Keene Savings Bank, Book No. 8674, \$100 00

BENJAMIN F. ALLEN CEMETERY FUND, \$300.

Income to be used in the care of his family lot in Greenlawn cemetery.

Deposited in Cheshire County Savings Bank,

Book No. 10883,

JOSIAH L. SEWARD CEMETERY FUND, \$100.

Income to be used in the care of the David Seward lot in Woodland cemetery.

Deposited in Cheshire County Savings Bank,

Book No. 10884,

\$100 00

\$300 00

# LINN E. DRUMMER CEMETERY FUND, \$100.

Income to be used in the care of Lot No. 25, Sect. 5, Woodland cemetery.

Deposited in Keene Savings Bank, Book No. 8710, \$100 00

# LURETTA A. BEDAW CEMETERY FUND, \$100.

Income to be used in the care of Lot No. 29, easterly part of Woodland cemetery.

Deposited in Keene Savings Bank, Book No. 8709, \$100 00

### HOLLIS TAFT CEMETERY FUND, \$100.

Income to be used in the care of Lot No. 9, Sect. 2, Woodland cemetery.

Deposited in Keene Savings Bank, Book No. 8872, \$100 00

# ASA COLE CEMETERY FUND, \$200.

Income to be used in the care of Lot No. 17, Sect. 12; and Lot No. 641, Woodland cemetery.

Deposited in Keene Savings Bank, Book No. 8873, \$200 00

ALBERT KINGSBURY CEMETERY FUND, \$100.

Income to be used in the care of the Albert Kingsbury lot in Greenlawn cemetery.

Deposited in Keene Savings Bank, Book No. 8993, \$100 00

# GEORGE H. TILDEN CEMETERY FUND, \$100.

Income to be used in the care of the George H. Tilden lot in Greenlawn cemetery.

Deposited in Cheshire County Savings Bank,

Book No. 11371,

\$100 00

JUDE S. SARGENT CEMETERY FUND, \$100.

Income to be used in the care of Lot No. 200 in Woodland cemetery.

Deposited in Cheshire County Savings Bank, Book No. 11498,

\$100 00

# JOHN AND FLORA PORTER RUFFLE CEMETERY FUND, \$100.

Income to be used in the care of Lot No. 426 in Woodland cemetery.

Deposited in Keene Savings Bank, Book No. 9099, \$100 00

CHARLES W. HEATON CEMETERY FUND, \$200.

Income to be used in the care of Lot No. 3, Section No. 7 in Woodland cemetery.

Deposited in Keene Savings Bank, Book No. 9100, \$200 00

245

CHARLES H. NYE CEMETERY FUND, \$100.

Income to be used in the care of Lot No. 37 in Section No. 5 in Woodland cemetery.

Deposited in Cheshire County Savings Bank,

Book No. 11618,

\$100 00

\$100 00

JAMES HAROLD BISSELL CEMETERY FUND, \$100.

Income to be used in the care of Lot No. 600 in Woodland cemetery.

Deposited in Keenc Savings Bank, Book No. 9122, \$100 00

KENDALL C. SCOTT CEMETERY FUND, \$100.

Income to be used in the care of Lot No. 1, Section No. 11 in Woodland cemetery.

Deposited in Keene Savings Bank, Book No. 9121, \$100 00

CHARLES H. STONE CEMETERY FUND, \$200.

Income to be used in the care of Lot No. 12 in Section 11 in Woodland cemetery.

Deposited in Cheshire County Savings Bank, Book No. 11617, \$200 00

MARY J. WILLSON CEMETERY FUND, \$100.

Income to be used in the care of Lot No. 30, Sect. 10, in Woodland cemetery.

Deposited in Cheshire County Savings Bank, Book No. 11627,

J. WHITNEY BUCKMINSTER CEMETERY FUND, \$200.

Income to be used in the care of Lot No. 255 in Greenlawn cemetery.

Deposited in Keene Savings Bank, Book No. 9186, \$200 00

GRAVES AND JACKSON CEMETERY FUND, \$100.

Income to be used in the care of Lots numbered 146 and 155, now included in one lot in Woodland cemetery.

Deposited in Keene Savings Bank, Book No. 9184, \$100 00

CHARLES P. PITCHER CEMETERY FUND, \$100.

Income to be used in the care of Lot No. 338 in Greenlawn cemetery.

Deposited in Keene Savings Bank, Book No. 9185, \$100 00

ISABELLA B. MERRILL CEMETERY FUND, \$100.

Income to be used in the care of Lot No. 315 in Greenlawn cemetery.

Deposited in Cheshire County Savings Bank,

Book No. 16257,

\$100 00

ALBERT W. SPAULDING CEMETERY FUND, \$100.

Income to be used in the care of Lot A, Sect. 5 in Woodland cemetery.

Deposited in Cheshire County Savings Bank, Book No. 16258, \$100 00

ANNA J. WHITNEY MARSH CEMETERY FUND, \$200.

· Income to be used in the care of Lot No. 525 in Woodland cemetery.

Invested in Cheshire County Savings Bank,

Book No. 16259.

GRACE I. DARLING CEMETERY FUND, \$100.

Income to be used in the care of the LaForest C. Darling lot numbered 126 in Greenlawn cemetery.

Invested in Cheshire County Savings Bank,

Book No. 16260,

\$100 00

\$200 **00** 

DANIEL W. BROOKS CEMETERY FUND, \$100.

Income to be used in the care of Lot No. C in Sect. No. 5, Woodland cemetery.

Invested in Cheshire County Savings Bank,

Book No. 12146,

\$100 00

# GEROULD E. FAY CEMETERY FUND, \$100.

Income to be used in the care of Lot No. 659 in Woodland cemetery.

Invested in Cheshire County Savings Bank,

Book No. 12145,

\$100 00

# FREDERIC S. CROSSFIELD CEMETERY FUND, \$100.

Income to be used in the care of Lot No. 29-30 in Sect. 11, Woodland cemetery.

Invested in Keene Savings Bank, Book No. 9494, \$100 00

# SARAH GORDON CEMETERY FUND, \$200.

Income to be used as follows: One-half in the care of the George A. Gordon lot in Greenlawn cemetery; and onehalf in the care of the Samuel Gordon burial lot in Woodland cemetery.

Deposited in Keene Savings Bank, Book No. 9400, \$200 00

# GRACE W. PATCH CEMETERY FUND, \$200.

Income to be used in the care of the William Rahn Lot No. 84 in Sect. No. 3, Woodland cemetery.

Deposited in Keene Savings Bank, Book No. 9495, \$200 00

# JOSEPH S. DACOTA CEMETERY FUND, \$50.

Income to be used in the care of the lot where Joseph S. Dacota is buried in Woodland cemetery.

Invested in Cheshire County Savings Bank,

Book No. 15632,

\$50 00

ROBERTSON-BEVERSTOCK CEMETERY FUND, \$100

Income to be used in the care of the Robertson-Beverstock Lot No. 380 in Greenlawn cemetery.

Invested in Cheshire County Savings Bank,

Book No. 16261,

\$100 00

FLORA M. PITCHER CEMETERY FUND, \$200.

Income to be used in the care of Lot No. 87 in Greenlawn cemetery.

Invested in Keene Savings Bank, Book No. 11689, \$200 00

# MARTIN-RIX CEMETERY FUND, \$100.

Income to be used in the care of Lot No. 667 in Woodland cemetery.

Invested in Keene Savings Bank, Book No. 11690, \$100 00 GEORGE W. BARNES CEMETERY FUND, \$100.

Income to be used in the care of Lot No. 5, in Sect. No. 2, Woodland cemetery.

Invested in Keene Savings Bank, Book No. 11691, \$100 00

MADELLA BYAM FOWLER CEMETERY FUND, \$100.

Income to be used in the care of Lot No. 184 in Woodland cemetery.

Invested in Keene Savings Bank, Book No. 11692, \$100 00

FRANKLIN D. KNAPP CEMETERY FUND, \$100.

Income to be used in the care of the Knapp-Titus lot in Greenlawn cemetery.

Invested in Keene Savings Bank, Book No. 11693, \$100 00

MANLEY MCCLURE CEMETERY FUND, \$100.

Income to be used in the care of Lot No. 6 in Sect. No. 1, Woodland cemetery.

Deposited in Cheshire County Savings Bank, Book No. 12313,

CALVIN H. ELLIS CEMETERY FUND, \$200.

Income to be used in the care of his lot in Woodland cemetery.

Deposited in Cheshire County Savings Bank,

Book No. 12372,

ESTELLA R. BELLIVEAU CEMETERY FUND, \$100.

Income to be used in the care of the Gates family Lot No. 78 in Greenlawn cemetery.

Deposited in Keene Savings Bank, Book No. 9575, \$100 00

SILAS M. DINSMOOR CEMETERY FUND, \$100.

Income to be used in the care of Lot No. 381 in Greenlawn cemetery.

Deposited in Cheshire County Savings Bank,

Book No. 12577.

**\$100 00** 

GERTRUDE E. R. GATES CEMETERY FUND, \$100.

Income to be used in the care of Lot No. 35 in Section No. 2, Woodland cemetery.

Deposited in Cheshire County Savings Bank,

Book No. 12578,

\$100 00

MARY ELIZABETH ELLIS CEMETERY FUND, \$100.

Income to be used in the care of Lot No. 347 in Greenlawn cemetery.

Deposited in Cheshire County Savings Bank,

Book No. 12755,

\$100 00

\$100 00

\$200 00

SARAH J. DRUMMER CEMETERY FUND, \$100.

Income to be used in the care of Lot No. 73 in Section No. 3. Woodland cemetery.

Deposited in Cheshire County Savings Bank,

Book No. 12756,

MARY J. FLINT CEMETERY FUND, \$200.

Income to be used in the care of Lot No. 61 in Section No. 4, Woodland cemetery.

Deposited in Cheshire County Savings Bank,

Book No. 13001,

ROSETTA P. HUDSON CEMETERY FUND, \$100.

Income to be used in the care of Lot No. 48 in Section No. 1, Woodland cemetery.

Deposited in Keene Savings Bank, Book No. 9825, \$100 00

FRANCIS H. DEVINE, JR., CEMETERY FUND, \$100.

Income to be used in the care of Lot No. 646 in Woodland cemetery.

Invested in bond of the United States,

No. 3147136,

LUCRETIA O. FISHER CEMETERY FUND, \$200.

Income to be used in the care of Lot No. 132, Greenlawn cemetery.

Deposited in Cheshire County Savings Bank,

Book No. 13040,

GEORGE H. NIMS CEMETERY FUND, \$200.

Income to be used in the care of Lot No. 36 in Greenlawn cemetery.

Deposited in Cheshire County Savings Bank,

Book No. 13086,

\$200 00

\$200 00

\$100 00

251

\$100 00

\$200 00

# WELLMAN-IRISH CEMETERY FUND, \$100.

Income to be used in the care of Lot No. 51 in Greenlawn cemetery, where Eli Dort is buried.

Deposited in Cheshire County Savings Bank,

Book No. 13156,

HARRIET I. BUCKMINSTER CEMETERY FUND, \$100.

Income to be used in the care of Lot 14-15, Sect. 11, in Woodland cemetery.

Deposited in Cheshire County Savings Bank,

Book No. 13189,

BUNTING CEMETERY FUND, \$100.

Income to be used in the care of Lot No. 54, Section No. 5, in Woodland cemetery.

Deposited in Keene Savings Bank, Book No. 9942, \$100 00

MARY E. SCOTT CEMETERY FUND, \$100.

Income to be used in the care of Lot No. 53, Section No. 4, Woodland cemetery.

Deposited in Cheshire County Savings Bank,

Book No. 13260,

\$100 00

FRANK K. JEWETT CEMETERY FUND, \$100.

Income to be used in the care of Lot No. 643, in Woodland cemetery.

Deposited in Keene Savings Bank, Book No. 9968, \$100 00

ELBRIDGE KINGSBURY CEMETERY FUND, \$100.

Income to be used in the care of Lot No. 657 in Woodland cemetery.

Deposited in Keene Savings Bank, Book No. 9973, \$100 00

\$100 00

# WITHAM CEMETERY FUND, \$100.

Income to be used in the care of Lot No.  $436\frac{1}{2}$  in Woodland cemetery.

Invested in bond of the United States,

No. E00416560,

ALBERT A. WOODWARD CEMETERY FUND, \$100.

Income to be used in the care of Lot No. 2, Section No. 4, Woodland cemetery.

Invested in bond of the United States,

No. 558444,

AUGUSTA BIDWELL CEMETERY FUND, \$100.

Income to be used in the care of Lot No. 66, Section No. 3, Woodland cemetery.

Deposited in Cheshire County Savings Bank,

Book No. 13434,

GEORGE L. WHITNEY CEMETERY FUND, \$100.

Income to be used in the care of Lot No. 658 in Woodland cemetery.

Deposited in Cheshire County Savings Bank,

Book No. 13435,

FREDERIC I. MOORE CEMETERY FUND, \$100.

Income to be used in the care of Lot No. 110 in West cemetery.

Deposited in Keene Savings Bank, Book No. 10074, \$100 00

ELLERY E. RUGG CEMETERY FUND, \$100.

Income to be used in the care of Lot No. 122 in Greenlawn cemetery.

Deposited in Cheshire County Savings Bank,

Book No. 13486,

\$100 00

\$100 00

\$100 00

\$100 00

FRANK A. RUGG CEMETERY FUND, \$100.

Income to be used in the care of Lot No. 13, in Section No. 10, Woodland cemetery.

Deposited in Keene Savings Bank, Book No. 10117, \$100 00

CHARLES O. BRIGGS CEMETERY FUND, \$100.

Income to be used in the care of Lot No. 35 in Woodland cemetery.

Invested in bond of the United States,

No. 3577827,

# JOEL HOWE CEMETERY FUND, \$100.

Income to be used in the care of Lot No. 11, in Section No. 12, Woodland cemetery.

Deposited in Cheshire County Savings Bank,

Book No. 13612,

SPALTER CEMETERY FUND, \$200.

Income to be used in the care of Lots numbered 37 and 39 in Greenlawn cemetery.

Deposited in Keene Savings Bank, Book No. 10164, \$200 00

JOHN E. HOLMAN CEMETERY FUND, \$100.

Income to be used in the care of Lot No. 520 in Woodland cemetery.

Invested in bond of United States,

No. 1933477,

# WARDEN CEMETERY FUND, \$100.

Income to be used in the care of Lot No. 508, in Greenlawn cemetery.

Deposited in Keene Savings Bank, Book No. 10182, \$100 00

\$100 00

\$100 00

### ISRAEL A. LOVELAND CEMETERY FUND, \$100

Income to be used in the care of Lot No. 617 in Woodland cemetery. \$100 00 Deposited in Keene Savings Bank, Book No. 10206,

ERNEST L. STANFORD CEMETERY FUND, \$200.

Income to be used in the care of Lot No. 653 in Woodland cemetery.

Invested in United States bonds, Nos.

\$200 00 D01012979 and D01012980, 1927-42,

# MILAN H. JOHNSON CEMETERY FUND, \$100.

Income to be used in the care of Lot No. 71 in Greenlawn cemetery.

Invested in bond of the United States,

No. B00686667,

ELMER A. UNDERWOOD CEMETERY FUND, \$100.

Income to be used in the care of the G. L. Greenwood lot, No. 38, in Sect. 8, Woodland cemetery.

Invested in bonds of the United States,

No. BE00849665,

### STARKWEATHER THE GERTRUDE **M**. CEMETERY FUND, \$100

Income to be used in the care fo Lot No. 11, in Section 10, Woodland cemetery.

Deposited in Keene Savings Bank, Book No. 10371, \$100 00

# THE BECKLEY-COREY CEMETERY FUND, \$100.

Income to be used in the care of the D. W. Beckley lot, No. 6, in Sect. No. 4, Woodland cemetery.

Deposited in Cheshire County Savings Bank,

Book No. 14041,

\$100 00

255

\$100 00

THE CARTER-JONES CEMETERY FUND, \$100.

Income to be used in the care of Lot No. 3, in Sect 1, Woodland cemetery.

Deposited in Cheshire County Savings Bank,

Book No. 14007,

\$100 00

JAMES G. HARVEY CEMETERY FUND, \$100.

Income to be used in the care of Lot No. 404 in Woodland cemetery.

Deposited in Keene Savings Bank, Book No. 10412, \$100 00

HARRIET C. CONE CEMETERY FUND, \$100.

Income to be used in the care of Lot No. 279 in Greenlawn cemetery.

Deposited in Cheshire County Savings Bank,

Book No. 14126,

\$100 00

HENRY W. HALL CEMETERY FUND, \$100.

Income to be used in the care of Lot No. 16, in Sect. No. 11, Woodland cemetery.

Deposited in Cheshire County Savings Bank, Book No. 14127,

\$100 00

\$100 00

EBENEZER S. STEARNS CEMETERY FUND, \$100.

Income to be used in the care of Lot No. 7, in Section 2, Woodland cemetery.

Invested in bond of the United States,

No. B00654912,

FRANCIS READ CEMETERY FUND, \$100.

Income to be used in the care of Lot No. 107 in Greenlawn cemetery.

Deposited in Keene Savings Bank, Book No. 10461, \$100 00

WILLIAM H. HURD CEMETERY FUND, \$100.

Income to be used in the care of Lot No. 331 in Greenlawn cemetery.

Deposited in Keene Savings Bank, Book No. 10460,

FRANK C. AİKEN CEMETERY FUND, \$100.

Income to be used in the care of Lot No. 13, in Sect. No. 11, Woodland cemetery.

Deposited in Keene Savings Bank, Book No. 10524, \$100 00

# HERBERT POND CEMETERY FUND, \$1,000.

Income to be used in the care of Lots 14-16, Section 7, Woodland cemetery; Lots Nos. 309-194 and Lot No. 37, in Woodland cemetery, preference being given to Lots 14-16. Deposited in Cheshire County Savings Bank,

Book No. 14364,

\$1,000 00

CHARLES KINGSBURY CEMETERY FUND, \$100.

Income to be used in the care of Lot No. 37, in Sect. No. 2, Woodland cemetery.

Deposited in Keene Savings Bank, Book No. 10603, \$100 00

# AUSTIN A. ELLIS CEMETERY FUND, \$100.

Income to be used in the care of lot in Woodland cemetery. Deposited in Keene Savings Bank, Book No. 10681, \$100 00

# NIMS-HOUGHTON CEMETERY FUND, \$100.

Income to be used in the care of Lot No. 48 in Greenlawn cemetery.

Invested in United States Bond, 4th, J00635209, \$100 00

THOMAS B. FISH CEMETERY FUND, \$100.

Income to be used in the care of lot in Greenlawn cemetery.

Deposited in Cheshire County Savings Bank,

Book No. 14752,

WILLIAM P. CARLETON CEMETERY FUND, \$100.

Income to be used in the care of Lot No. 48 in Greenlawn cemetery.

Deposited in Cheshire County Savings Bank,

Book No. 14753,

SYLVANUS A. MORSE CEMETERY FUND, \$100.

Income to be used in the care of Lot No. 342 in Greenlawn cemetery.

Deposited in Cheshire County Savings Bank,

Book No. 14754.

\$100 00

\$100 00

\$100 00

TENNEY AND BAKER CEMETERY FUND, \$100.

Income to be used in the care of Lot No. 332 in Greenlawn cemetery.

Deposited in Keene Savings Bank, Book No. 10785, \$100 00

AMOS BANCROFT CEMETERY FUND, \$100.

Income to be used in the care of Lot No. 23, Sect. 6, Woodland cemetery.

Deposited in Keene Savings Bank, Book No. 10842, \$100 00

MRS. HENRY E. WRIGHT CEMETERY FUND, \$100.

Income to be used in the care of the Henry E. Wright lot in Woodland cemetery.

Invested in Third Liberty Loan Bond, No. 165319, \$100 00

WILLIAM A. CLIFFORD CEMETERY FUND, \$100.

Income to be used in the care of the Wesley H. Wheeler lot, No. 55, Sect. 4, Woodland cemetery.

Invested in Second Liberty Loan, Bond D00088764, \$100 00

ELWIN E. GILBERT CEMETERY FUND, \$200.

Income to be used in the care of Lot No. 500, in N. E. Div. Woodland cemetery.

Deposited in Keene Savings Bank, Book No. 11014, \$200 00

CYRUS PIPER CEMETERY FUND, \$100.

Income to be used in the care of Lot No. 41, Sect. 12, Woodland cemetery.

Deposited in Cheshire County Savings Bank,

Book No. 15148,

\$100 00

COOK-HARRINGTON CEMETERY FUND, \$200.

Income to be used in the care of the Cook-Harrington lot in Washington Cemetery.

Deposited in Cheshire County Savings Bank, Book No. 15147, \$200 00

# C. A. HYLAND CEMETERY FUND, \$200.

Income of said fund to be used in the care of the Reuben Hyland lot number 18, Sect. 2, Woodland cemetery and the Jesse B. Hyland lot numbered 213 Greenlawn cemetery.

Deposited in Cheshire County Savings Bank, Book No. 15166, \$100 00 Deposited in Keene Savings Bank, Book No. 11056, 100 00

\$200 00

CALISTA PHILLIPS CEMETERY FUND, \$100.

fncome to be used in the care of the Charles Phillips lot in Woodland cemetery.

Deposited in Cheshire County Savings Bank,

Book No. 15195,

OLIN N. WARDWELL CEMETERY FUND, \$100.

Income to be used in the care of Lot No. 75, Section 4, Woodland cemetery.

Deposited in Cheshire County Savings Bank,

Book No. 15243,

LEON E. WARDWELL CEMETERY FUND, \$100.

Income to be used in the care of Lot No. 8, Section 3, Woodland Cemetery.

Deposited in Cheshire County Savings Bank,

Book No. 15244,

THE DANIEL WEBSTER BARKER CEMETERY FUND, \$100.

Income to be used in the care of Lot No. 111 in West Cemetery.

Deposited in Cheshire County Savings Bank,

Book No. 15245,

\$100 00

MARTHA C. HOWES CEMETERY FUND, \$100.

Income to be used in the care of Lot No. 16, Sect. 8, Woodland Cemetery.

Deposited in Cheshire County Savings Bank,

Book No. 15248,

\$100 00

00

\$100 00

\$100 00

JAMES H. SPENCER CEMETERY FUND, \$100.

Income to be used in the care of Lot No. 5, Sect. 21, Woodland Cemetery.

Deposited in Cheshire County Savings Bank,

Book No. 15237,

MARY ELIZABETH SKINNER BECKWITH CEMETERY FUND, \$100.

Income to be used in the care of Lot No. 1, Section 3, Woodland cemetery.

Deposited in Cheshire County Savings Bank, Back No. 15292

Book No. 15323,

CHARLES H. WHITE CEMETERY FUND, \$100.

Income to be used in the care of Lot No. 34, Section 5, Woodland cemetery.

Deposited in Cheshire County Savings Bank, Book No. 15324,

CHARLES H. HOLTON CEMETERY FUND, \$100.

Income to be used in the care of Lot No. 31, Section 2, Woodland cemetery.

Deposited in Cheshire County Savings Bank, Book No. 15433,

L. IRENE TURNER CEMETERY FUND, \$100.

Income to be used in the care of Lot No. 439½, Greenlawn cemetery.

Invested in Fourth Liberty Bond, No. 0.	1987258, \$50	)	00
Deposited in Cheshire County Savings	Bank,		
Book No. 16262,	50	) (	00

\$100 00

\$100 00

\$100 00

\$100 00

# ABRAM AND DAVID GOOZEY CEMETERY FUND, \$100.

Income to be used in the care of Lot No. 51, Woodland cemetery.

Deposited in Cheshire County Savings Bank,

Book No. 15525,

LOUIS M. RICHARDS CEMETERY FUND, \$100.

Income to be used in the care of Lot No. 154, Greenlawn cemetery.

Deposited in Cheshire County Savings Bank,

Book No. 15526,

WILLIAM H. COY CEMETERY FUND, \$100.

Income to be used in the care of Lot No. 208, Greenlawn cemetery.

Deposited in Cheshire County Savings Bank,

Book No. 15527,

# HALL-JOSLIN CEMETERY FUND, \$100.

Income to be used in the care of Lot No. 7, Section 8, Woodland cemetery.

Deposited in Cheshire County Savings Bank,

Book No. 15528,

\$100 00

ALBERT WEBSTER HOWE CEMETERY FUND, \$500.

Income to be used in the care of Lots Nos. 38 and 40, in Greenlawn cemetery.

Deposited in Cheshire County Savings Bank,

Book No. 15633,

\$500 00

NETTIE E. DAVIS CEMETERY FUND, \$100.

Income to be used in the care of Lot No. 47, Woodland cemetery.

Deposited in Keene Savings Bank, Book No. 11363, \$100 00

\$100 00

\$100 00

MARY E. ELLIS CEMETERY FUND, \$200.

Income to be used in the care of the Mary E. Ellis lot in Woodland cemetery.

Deposited in Cheshire County Savings Bank,

Book No. 15753,

ELLEN S. HEATON CEMETERY FUND, \$100.

Income to be used in the care of Lot No. 79, Section 3, Woodland cemetery.

Deposited in Keene Savings Bank, Book No. 11365, \$100 00

AUGUSTA WEBSTER CEMETERY FUND, \$100.

Income to be used in the care of Lot No. 92, Section 12, Woodland cemetery.

Deposited in Keene Savings Bank, Book No. 11377, \$100 00

# STEPHEN GRANT CEMETERY FUND, \$100.

Income to be used in the care of Lot No. 113, Woodland cemetery.

Deposited in Cheshire County Savings Bank, Book No. 15889, \$100 00

# ELIJAH BLAKE CEMETERY FUND, \$100.

Income to be used in the care of the Elijah Blake lot in Woodland cemetery.

Deposited in Cheshire County Savings Bank,

Book No. 15720,

CHARLES C. BUFFUM CEMETERY FUND, \$100.

Income to be used in the care of Lot No. 39, Section 10, Woodland cemetery.

Deposited in Cheshire County Savings Bank, Book No. 15718,

\$200 00

\$100 00

WILLIAM H. PRENTISS CEMETERY FUND, \$500.

Income to be used in the care of the John W. Prentiss and William H. Prentiss lots in Woodland cemetery, and the John Prentiss lot in Washington Street cemetery.

Deposited in Cheshire County Savings Bank,

Book No. 15719,

\$500 00

ROBERT B. MUNSELL CEMETERY FUND, \$100.

Income to be used in the care of Lot No. 23, Section 3, Woodland cemetery.

Deposited in Keene Savings Bank, Book No. 11364, \$100 00

CHRISTINA L. FRED CEMETERY FUND, \$100.

Income to be used in the care of Lot No. 512 in Greenlawn cemetery.

Deposited in Keene Savings Bank, Book No. 11469, \$100 00

WILLARD R. HALE CEMETERY FUND, \$100.

Income to be used in the care of Lot No. 30, Section 1, Woodland cemetery.

Deposited in Keene Savings Bank, Book No. 11468, \$100 00

MAYNARD-HEATH CEMETERY FUND, \$100.

Income to be used in the care of Lot No. 46, Section 2, Woodland cemetery.

Deposited in Cheshire County Savings Bank,

Book No. 15898,

\$100 00

HATTIE A. BOYCE CEMETERY FUND, \$200.

Income to be used in the care of Lot No. 35, Section 4, Woodland cemetery.

Deposited in Cheshire County Savings Bank,

Book No. 15990,

\$200 00

OLIVE N. MARTIN CEMETERY FUND, \$200.

Income to be used in the care of Lot No. 79, Section 4, Woodland cemetery.

Deposited in Keene Savings Bank, Book No. 11589, \$200 00

SUSAN E. WRIGHT CEMETERY FUND, \$100.

Income to be used in the care of Lot No. 64, Section 3, Woodland cemetery.

Deposited in Cheshire County Savings Bank,

Book No. 16100,

MARY J. BARLOW CEMETERY FUND, \$100.

Income to be used in the care of Lot No. 216 in Greenlawn cemetery.

Deposited in Keene Savings Bank, Book No. 11651, \$100 00

WALTER C. FASSETT CEMETERY FUND, \$100.

Income to be used in the care of Lot No. 96 in Greenlawn cemetery.

Deposited in Cheshire County Savings Bank.

Book No. 16191,

CHARLES H. WHITE CEMETERY FUND, \$100.

Income to be used in the care of Lot No. 3 in Section 9, Woodland cemetery.

Deposited in Cheshire County Savings Bank,

Book No. 16230,

GEORGE O. AND FRANK E. SHELLEY CEMETERY FUND, \$100.

Income to be used in the care of Lot No. 3, Section 13, in Woodland cemetery.

Deposited in Cheshire County Savings Bank,

Book No. 16309,

\$100 00

\$100 00

\$100 00

ABBIE TOWNE CEMETERY FUND, \$100.00.

Income to be used in the care of Lot No. 16, Section 4, Woodland Cemetery.

Deposited in Keene Savings Bank, Book No. 11824, \$100 00

ANNIE H. WALLACE CEMETERY FUND, \$100.00.

Income to be used in the care of the one-half of the Hubbard lot in Greenlawn Cemetery, where Mrs. Wallace is buried.

Deposited in Cheshire County Savings Bank, Book

No. 16350,

\$100 00

\$200 00

# LUTHER M. PARKER CEMETERY FUND, \$100.00

Income to be used in the care of Lot No. 10, Section 2, Woodland cemetery.

Deposited in Cheshire County Savings Bank, Book No. 16509, \$100 00

LAURA B. BEAL CEMETERY FUND, \$150.00.

Income to be used in the care of the Burnap-Batcheller Lot No. 7-8, Section 12, Woodland Cemetery.

Deposited in Keene Savings Bank, Book No. 11848, \$150 00

MARY ELIZABETH NIMS CEMETERY FUND, \$100.00.

Income to be used in the care of the Chester Nims lot in Woodland Cemetery.

Deposited in Keene Savings Bank, Book No. 11930, \$100 00

FRANCES WHITNEY FISHER CEMETERY FUND, \$200.00.

Income to be used in the care of Lot No. 67 in Greenlawn Cemetery.

Deposited in Cheshire County Savings Bank, Book No. 16760, FRANK C. PIKE CEMETERY FUND, \$200.00.

Income to be used in the care of the Pike-Pearson-Favor lot in Woodland Cemetery.

Deposited in Cheshire County Savings Bank, Book No. 16785, \$200 00

CAROLINE C. BOLSTER CEMETERY FUND, \$100.00.

Income to be used in the care of the Almon Bolster Lot No. 166 in Greenlawn Cemetery.

Deposited in Keene Savings Bank, Book No. 12019, \$100 00

JEROME E. WRIGHT CEMETERY FUND, \$100.00.

Income to be used in the care of Lot No. 377 in Greenlawn Cemetery.

Deposited in Keene Savings Bank, Book No. 12038, \$100 00

SARAH L. WOOD CEMETERY FUND, \$150.00.

Income to be used in the care of the lot in Woodland Cemetery where she is buried.

Deposited in Keene Savings Bank, Book No. 12082, \$150 00

EMMA C. BAILEY CEMETERY FUND, \$100.00.

Income to be used in the care of the Stillman French lot in Woodland Cemetery.

Deposited in Cheshire County Savings Bank, Book

No. 16944,

\$100 00

MARGARET CURRIER CEMETERY FUND, \$200.00.

Income to be used in the care of Lot No. 455 in Greenlawn cemetery.

Deposited in Cheshire County Savings Bank, Book

No. 16985,

\$200 **0**0

LUCIUS L. ALLEN CEMETERY FUND, \$100.00.

Income to be used in the care of Lot No. 11, Greenlawn Cemetery.

Deposited in Cheshire County Savings Bank, Book

No. 17016,

MARIA H. KNIGHT CEMETERY FUND, \$150.00.

\$100 00

\$150 00

Income to be used in the care of Lot No. 7, Section 15, Woodland Cemetery.

Deposited in Cheshire County Savings Bank, Book No. 17017,

DORR & FROST CEMETERY FUND, \$100.00.

Income to be used in the care of Lot No. 30, Section 10, Woodland Cemetery.

Deposited in Keene Savings Bank, Book No. 12138, \$100 00

PRISCILLA B. JONES CEMETERY FUND, \$200.00.

Income to be used in the care of Lot No. 4, Section 8, Woodland Cemetery.

Deposited in Keene Savings Bank, Book No. 12141, \$200 00

SEWALL F. RUGG CEMETERY FUND, \$100.00.

Income to be used in the care of the Webster Lot No. 39, Section 12, Woodland Cemetery.

Deposited in Cheshire County Savings Bank, Book No. 17182, \$100 00

LOUIS A. NIMS CEMETERY FUND, \$150.00.

Income to be used in the care of his lot in Greenlawn Cemetery.

Deposited in Keene Savings Bank, Book No. 12235, \$150 00

JOHN C. FAIRBROTHER CEMETERY FUND, \$100.00

Income to be used in the care of the John and Martha Bennett cemetery lot in Greenlawn cemetery.

Deposited in Cheshire County Savings Bank, Book

No. 17250,

No. 17423,

# \$100 00

\$200 00

### ALICE WHEELER CEMETERY FUND, \$200.00.

Income to be used in the care of the William P. Wheeler cemetery lot in Woodland Cemetery.

Deposited in Cheshire County Savings Bank, Book No. 17306,

FLORENCE REED JOHNSON CEMETERY FUND, \$100.00.

Income to be used in the care of Lot No. 40, Section 4, Woodland Cemetery.

Deposited in Keene Savings Bank, Book No. 12349, \$100 00

## BAKER CEMETERY FUND, \$100.00.

Income to be used in the care of Lot No. 137 in Greenlawn Cemetery.

Deposited in Keene Savings Bank, Book No. 12350, \$100 00

GEORGE H. EAMES CEMETERY FUND, \$200.00.

Income to be used in the care of the Eames Lot D in Sect. 11, Woodland ceemtery.

Deposited in Cheshire County Savings Bank, Book

\$200 00

#### **ROBERT LEVERONI CEMETERY FUND, \$200.00**

Income to be used in the care of Lot No. 505, Woodland cemetery.

Deposited in Keene Savings Bank, Book No. 12397, \$200 00

## FRANK A. RUSSELL CEMETERY FUND, \$100.00

Income to be used in the care of Lot No. 384, Greenlawn eemetery.

Deposited in Keene Savings Bank, Book No. 12510, \$100 00

#### EVERARD C. WILLARD CEMETERY FUND, \$100.00.

Income to be used in the care of the Atwood-Willard Cemetery lot in Woodland cemetery.

Deposited in Keene Savings Bank, Book No. 12511, \$100 00

#### LIZZIE M. PIERCE CEMETERY FUND, \$100.00.

Income to be used in the care of her cemetery lot.

Deposited in Keene Savings Bank, Book No. 12580, \$100 00

ELLA M. NEWELL CEMETERY FUND, \$100.00.

Income to be used in the care of the Cressy-Johnson Lot No. 316, Greenlawn eemetery.

Deposited in Cheshire County Savings Bank, Book No. 17722, \$\$100 00

#### JAMES ANTHONY OLIVER CEMETERY FUND, \$100.00.

Income to be used in the care of the lot in Greenlawn cemetery where James Anthony Oliver is buried.

Deposited in Keene Savings Bank, Book No. 12582, \$100 00

### DAVID CASS CEMETERY FUND, \$150.00.

Income to be used in the care of Lot No. 126, N. E. Div., Woodland cemetery.

Deposited in Cheshire County Savings Bank, Book No. 17810, \$150 00

## EMILY I. STEARNS CEMETERY FUND, \$100.00.

Income to be used in the care of the Arba T. Stearns lot in West cemetery.

Deposited in Keene Savings Bank, Book No. 12662, \$100 00

#### LOVE C. JONES CEMETERY FUND, \$200.00.

Income to be used in the care of the Petts and Baker Lot No. 34, Section 4, Woodland cemetery.

Deposited in Keene Savings Bank, Book No. 12674, \$200 00

SARAH L. MANN CEMETERY FUND, \$100.00.

Income to be used in the care of the Mann lot in Greenlawn cemetery.

Deposited in Keene Savings Bank, Book No. 12671, \$100.00

WILLIAM L. COGGINS CEMETERY FUND, \$100.00.

Income to be used in the care of the north half of Lot No. 370 in Greenlawn cemetery.

Deposited in Keene Savings Bank, Book No. 12672, \$100 00

HARRY S. WOODWARD CEMETERY FUND, \$150.00.

Income to be used in the care of Lot No. 8, Sect. 6, Woodland cemetery.

Deposited in Cheshire County Savings Bank, Book No. 17930,

ELLEN A. WOODWARD CEMETERYY FUNDS, \$250.

Income of \$150, for the care of the David Wilson Lot Sect. 16, Washington cemetery.

Deposited in Cheshire County Savings Bank,

Book No. 17929,

\$150 00

\$150 00

Income of \$100.00 for the care of the Solomon Woodward Lot Sect. 8, West cemetery.

Deposited in Cheshire County Savings Bank, Book No. 17929, - \$\$100 00

## CHARLES L. AND WILLIAM L. GRIFFIN CEMETERY FUND, \$200.00.

Income to be used in the care of lot in Woodland cemetery, where General and Mrs. S. G. Griffin are buried.

Deposited in Keene Savings Bank, Book No. 12824, \$200 00

CASWELL I. HALE CEMETERY FUND, \$100 00.

Income to be used in the care of Lot No. 107, Sect. 4, Woodland cemetery.

Deposited in Cheshire County Savings Bank, Book No. 18170,

GILMAN CAREY CEMETERY FUND, \$100.00.

Income to be used in the care of Lot No. 52, Sect. 12, Woodland cemetery.

Deposited in Cheshire County Savings Bank, Book

No. 18201,

\$100 00

\$100 00

MARY FOLLANSBEE CEMETERY FUND, \$100.00.

Income to be used in the care of Lot No. 1050, Woodland cemetery.

Deposited in Keene Savings Bank, Book No. 12843, \$100 00

### ROSSIER CEMETERY FUND, \$100.00.

Income to be used in the care of Lot No. 1040, Woodland cemetery.

Deposited in Keene Savings Bank, Book No. 12842, \$100 00

PRENTICE W. CARLTON CEMETERY FUND, \$100.00.

Income to be used in the care of Lot No. 1034, Woodland cemetery.

Deposited in Cheshire County Savings Bank, Book No. 18258, \$100 00

FREDERIC A. FAULKNER CEMETERY FUND, \$200.00.

Income to be used in the care of Lot No. 529, Woodland cemetery.

Deposited in Cheshire County Savings Bank, Book No. 18285, \$200 00

GEORGE H. BRIDGMAN CEMETERY FUND, \$200.00.

Income to be used in the care of Lot No. 273, Greenlawn eemetery.

Deposited in Keene Savings Bank, Book No. 12883, \$200 00

### MARIA CUMMINGS CEMETERY FUND, \$200.00.

Income to be used in the care of Lot No. 12, Sect. 12, Woodland cemetery.

Deposited in Keene Savings Bank, Book No. 12884, \$200 00

ALICE J. DAVIS CEMETERY FUND, \$100.00.

Income to be used in the care of Lot No. 374, Greenlawn cemetery.

Deposited in Keene Savings Bank, Book No. 12890, \$100 00

JOSIAH H. CARTER CEMETERY FUND, \$100.00.

Income to be used in the care of Lot No. 29, Sect. 4, Woodland cemetery.

Deposited in Keene Savings Bank, Book No. 12907, \$100 00

## ASA S. AND CASSIUS M. WHITE CEMETERY FUND, \$100.00.

Income to be used in the care of Lot No. 83, Sect. 3, Woodland cemetery.

Deposited in Keene Savings Bank, Book No. 12908, \$100 00

MARY J. HENSHAW CEMETERY FUND, \$100.00.

Income to be used in the care of the Henshaw-Morse Lot in Greenlawn cemetery.

Invested in Keene Savings Bank, Book No. 12939, \$100 00

LAURA E. MASON MEMORIAL CEMETERY FUND

The income thereof to be used in the improvement of the cemeteries of Keene.

Cheshire County Savings Bank, Book No. 19012, \$5,312 36 1 \$50 Second Liberty Loan Conv. 4¼% Bond No.

C01109323,

50 00

\$5,362 36

JULIA FAY HYLAND CEMETERY FUND, \$100.00.

Income to be used in the care of the Joseph M. Hyland lot in Woodland cemetery.

Deposited in Keene Savings Bank, Book No. 12996,

\$100 00

ELLEN M. KNOWLTON CEMETERY FUND, \$100.00.

Income to be used in the care of Lot No. 14, Section 4, Woodland cemetery.

Deposited	in Cheshire County	Savings	
Bank,	Book No. 18486,	\$100 0	0

LILLIAN COIT BURR CEMETERY FUND, \$100.00.

Income to be used in the care of her lot in Greenlawn cemetery.

Deposited in Keene Savings Bank, Book

No. 13039,

LAURA E. MASON CEMETERY FUND, \$200.00.

Income to be used in the care of the Mason lot on Central Avenue, Greenlawn cemetery.

Deposited in Keene Savings Bank, Book

No. 13069,

LITTLE-ISHAM CEMETERY FUND, \$100.00.

Income to be used in the care of Lot No. 281 Central Avenue, Greenlawn cemetery.

Deposited in Cheshire County Savings

Bank, Book No. 18801,

LEWIS ELLIS CEMETERY FUND, \$100.00.

Income to be used in the care of the Lewis Ellis lot, No. 48 Pine Avenue, Woodland cemetery.

Deposited in Keene Savings Bank, Book

No. 13154,

JOSEPH S. DOOLITTLE CEMETERY FUND, \$200.00.

Income to be used in the care of Lot No. 414 in Woodland cemetery.

Deposited in Keene Savings Bank, Book

No. 13211,

NEHEMIAH HART CEMETERY FUND, \$100.00.

Income to be used in the eare of the Nehemiah Hart lot No. 7, West cemetery.

Deposited in Cheshire County Savings

Bank, Book No. 19082,

\$100 00

\$100 00

\$100 00

\$200 00

\$200 00

CHANDLER W. CRESSEY CEMETERY FUND, \$100.00. Income to be used in the care of Lot No. 18, Section 11, Woodland cemetery. Deposited in Keene Savings Bank, Book \$100 00 No. 13244, DANIEL THOMPSON CEMETERY FUND, \$100.00. Income to be used in the care of Lot No. 4A, Woodland (W) cemetery. Deposited in Cheshire County Savings Bank, Book No. 19133, \$100 00 JOHN P. GAY CEMETERY FUND, \$100.00. Income to be used in the care of the John P. Gay lot in Greenlawn cemetery. Deposited in Keene Savings Bank, Book No. 13369, \$100 00 HARRY L. HOUGHTON CEMETERY FUND, \$100.00. Income to be used in the care of the Henry D. Houghton lot in West cemetery. Deposited in Cheshire County Savings

Bank, Book No. 19343, \$100 00

CHARLES L. GOODWIN CEMETERY FUND, \$100.00.

Income to be used in the care of the part owned by C. L. Goodwin in a Woodland cemetery lot.

Deposited in Keene Savings Bank, Book No. 13414,

\$100 00

CHARLES E. THOMAS CEMETERY FUND, \$100.00.

Income to be used in the care of Lot No. 46, Woodland (E.) cemetery.

Deposited	in Cheshire	County	Savings		
Bank,	Book No. 193	344,		\$100	00

EMMA J. WAKEFIELD CEMETERY FUND, \$100.00.

Income to be used in the care of Lot No. 65, Section 3, Woodland cemetery.

Deposited in Keene Savings Bank, Book

No. 13481,

CAROLINE A. CARR CEMETERY FUND, \$100.00.

Income to be used in the care of Lot No. 23, Section 1, Woodland cemetery.

Deposited in Keene Savings Bank, Book

No. 13496,

HERBERT A. AND ALVIN W. DAVIS CEMETERY FUND, \$100.00.

Income to be used in the care of the Davis Lot, Sect. 13, Woodland Cemetery.

Deposited in Keene Savings Bank, Book No. 13580, \$100 00

#### ALBERT W. GREEN CEMETERY FUND, \$200.

Income to be used in the care of Lot. No. 190, South Avenue, Greenlawn Cemetery.

Deposited in Keene Savings Bank, Book No. 13693, \$200 00

#### ADDIE E. THOMAS CEMETERY FUND, \$100.

Income to be used in the care of Lot No. 27, Greenlawn Cemetery.

Deposited in Keene Savings Bank, Book No. 13694, \$100 00

## EMMA F. LOW CEMETERY FUND, \$200.

Income to be used in the care of the Pike and Sawyer lot in Greenlawn Cemetery.

Deposited in Keene Savings Bank, Book No. 13692, \$200 00

\$100 00

WILLIE A. DODGE CEMETERY FUND, \$100.

Income to be used in the care of the Dodge Lot in Greenlawn Cemetery.

Deposited in Cheshire County Savings Bank, Book No. 19983,

GUSTAF WALSTROM CEMETERY FUND, \$100.

Income to be used in the care of Lot No. 410, N. E. Div., Woodland Cemetery.

Deposited in Cheshire County Savings Bank, Book No. 19982,

MURRAY J. BLISS CEMETERY FUND, \$200.

Income to be used in the care of Lot No. 652 in Woodland Cemetery.

Deposited in Keene Savings Bank, Book No. 13797, \$200 00

JAMES F. DODGE CEMETERY FUND, \$100.

Income to be used in the care of the Dodge lot in Woodland Cemetery.

Deposited in Cheshire County Savings Bank, Book

No. 19981,

\$100 00

\$100 00

\$100 00

JENNIE L. ELLIS CEMETERY FUND, \$100.

Income to be used in the care of Gurler lot in West Cemetery.

Deposited in Cheshire County Savings Bank, Book

No. 20040,

### PHOEBE LISCORD CEMETERY FUND, \$100.

Income to be used in the care of Lot No. 510, Greenlawn Cemetery.

Deposited in Cheshire County Savings Bank, Book

No. 20041,

\$100 00

THERON HAYWARD CEMETERY FUND, \$100.

Income to be used in the care of Lot No. 82, Greenlawn Cemetery.

Deposited in Keene Savings Bank, Book No. 13843, \$100 00

HOWLAND-SMITH CEMETERY FUND, \$300.00.

Income to be used in the care of Lot No. 87, Sect. 3, Woodland Cemetery.

Deposited in Cheshire County Savings Bank, Book No. 20160,

WHITNEY-RUSSELL CEMETERY FUND, \$100.

Income to be used in the care of Lot F, Sect. 10, Woodland Cemetery.

Deposited in Cheshire County Savings Bank, Book No. 20161,

JAMES A. TOOF CEMETERY FUND, \$200.

Income to be used in the care of Lot No. 1051, Woodland Cemetery.

Deposited in Keene Savings Bank, Book No. 13891, \$200 00

MARTHA R. FAULKNER CEMETERY FUND, \$250.

Income to be used in the care of Lot in Greenlawn Cemetery, where Francis Child Faulkner is buried.

Deposited in Keene Savings Bank, Book No. 13892, \$250 00

CLARA E. COLE CEMETERY FUND, \$100.

Income to be used in the care of Lot No. 22, Sect. 8, Woodland Cemetery.

Deposited in Cheshire County Savings Bank, Book No. 20162, \$100 00

\$300 00

GEORGE L. AND SUSAN C. ELLIS CEMETERY FUND, \$100.

Income to be used in the care of Lot No. 80, Washington Cemetery.

Deposited in Cheshire County Savings Bank, Book No. 20019, \$100 00

WIGGETT-READ-ALLEN CEMETERY FUND, \$100.

Income to be used in the care of Lot No. 453, Woodland Cemetery.

Deposited in Cheshire County Savings Bank, Book No. 20263,

NETTIE M. WALDO CEMETERY FUND, \$100.

Income to be used in the care of Lot No. 59, Sect. 12, Woodland Cemetery.

Deposited in Cheshire County Savings Bank, Book

No. 20265,

LUELLA M. SAWYER CEMETERY FUND, \$100.

Income to be used in the care of Lot No. 164, Woodland Cemetery.

Deposited in Cheshire County Savings Bank, Book No. 20266,

\$100 00

\$200 00

\$100 00

\$100 00

HARRIET R. EMMONS CEMETERY FUND, \$200.

Income to be used in the care of the Luther P. Alden and the Mrs. Joseph F. Emmons Cemetery Lots, Woodland Cemetery.

Deposited in Cheshire County Savings Bank, Book No. 20264, CARRIE R. HUTCHINS HILL CEMETERY FUNDS, \$500. Income on three hundred dollars to be used in the care of the Benjamin Dorr Hutchins lot in Woodland Cemetery.

Deposited in Keene Savings Bank, Book No. 13975, \$300 00 Income on two hundred dollars to be used in the care of the Jason French lot in Woodland Cemetery.

Deposited in Keene Savings Bank, Book No. 13976, \$200 00

\$500 00

#### ALICE M. HART CEMETERY FUND, \$100.

Income to be used in the care of the Hart lot in Greenlawn Cemetery.

Deposited in Cheshire County Savings Bank, Book

No. 20354,

\$100 00

\$200 00

MARCUS V. DAMON CEMETERY FUND, \$100.

Income to be used in the care of Lot No. 375, Woodland Cemetery.

Deposited in Cheshire County Savings Bank, Book No. 20431, \$100 00

FRANK E. BAKER CEMETERY FUND, \$200.

Income to be used in the care of Lot No. 152, Greenlawn Cemetery.

Deposited in Cheshire County Savings Bank, Book

No. 20432,

#### KNAPP-PETERS CEMETERY FUND, \$100.

Income to be used in the care of Lot No. 258, Woodland Cemetery.

Deposited in Keene Savings Bank, Book No. 14055, \$100 00

#### CARRIE M. NIMS CEMETERY FUND, \$200.

Income to be used in the care of Lot No. 36, Greenlawn Cemetery.

Deposited in Keene Savings Bank, Book No. 14054, \$200 00

HENRY A. WOODBURY CEMETERY FUND, \$100.

Income to be used in the care of Lot No. 49, Woodland Cemetery.

Deposited in Keene Savings Bank, Book No. 14092, \$100 00

WARREN ABBOTT CEMETERY FUND, \$100.

Income to be used in the care of Lot No. 195, Greenlawn Cemetery.

Deposited in Keene Savings Bank, Book No. 14091, \$100 00

JAMES W. DODGE CEMETERY FUND, \$500.

Income to be used in the care of Lot No. 46, Sect. 1; and Lot No. 29, Sect. 5, Woodland Cemetery.

The balance, if any, to be used for general improvement and adornment of said cemetery. Deposited in Keene Savings Bank Book No. 14099, \$500 00

FLAVEL BEAL CEMETERY FUND, \$200.

Income to be used in the care of the Flavel Beal lot in Greenlawn Cemetery.

Deposited in Keene Savings Bank, Book No. 14118, \$200 00

# SCHEDULE OF TRUST FUNDS

CEMETERY TRUST FUNDS	INVESTED BY	THE CITY
Hibbard legacy,	\$1,000	00
Charles S. Faulkner legacy,	2,500	00
Russell fund,	268	05
Gates fund,	89	35
Whitney fund,	89	35
Lewis J. Colony fund,	754	12
Towns fund,	89	35
Ingersoll fund,	446	76
Fletcher fund,	267	00
Bowker fund,	268	05
Keyes fund,		00
Nims fund,		41
Packard fund,	267	
Woodbury fund,	300	
Thurston-Stowell fund,	150	
Justus Perry fund,	100	
Elizabeth E. Keyes fund,	100	
Horatio Kimball fund,	200	
Ann D. Heald fund,	100	
Lydia C. Nichols fund,	100	
John A. Wright fund,	200	
Elizabeth Hosking Nims fund,	100	
Foster fund,	100	
Searle fund,	100	
Bingham heirs fund,	100	
John M. Blake fund,	100	
Austin E. Howard fund,	100	
Albert Godfrey fund,	100	
Holbrook fund,	400	
Silas M. Dinsmoor fund,	100	00

.

Gertrude E. R. Gates fund,	100 00
Mary Elizabeth Ellis fund,	100 00
Sarah J. Drummer fund,	100 00
Mary J. Flint fund,	200 00
Ball fund,	400 00
Rosetta P. Hudson fund,	100 00
Francis H. Devine fund,	100 00
Lucretia O. Fisher fund,	200 00
George H. Nims fund,	200 00
Wellman-Irish fund,	100 00
Harriet I. Buckminster fund,	100 00
Bunting fund,	100 00
Mary E. Scott fund,	100 00
Frank K. Jewett fund,	100 00
Elbridge Kingsbury fund,	100 00
Augusta Bidwell fund,	100 00
George L. Whitney fund,	100 00
Witham fund,	100 00
Albert A. Woodward fund,	100 00
Frederic I. Moore fund,	100 00
Ellery E. Rugg fund,	$100 \ 00$
Frank A. Rugg fund,	100 00
Charles O. Briggs fund,	100 00
Joel Howe fund,	100 00
Spalter fund,	200 00
John E. Holman fund,	<b>1</b> 00 0 <b>0</b>
Jane Alexander fund,	100 00
Harriet M. Phillips fund,	150  00
Julia A. Colburn fund,	300 00
Mary I. Buffum fund,	200 00
George F. Sanborn fund,	100 00
William E. Jaquith fund,	100 00
Christian Pressler fund,	200 00
Stephen K. Stone fund,	100 00
Joseph B. Abbott fund,	100 00
Emily S. Kingsbury fund,	100 00

Lucretia J. Tilton fund. Anna M. C. Morse fund, Madison Fairbanks fund, Chester Allen fund, Warren J. Lovejoy fund, J. Louisa Wyman fund, Obed G. Dort fund, Stella E. Leach fund, Mrs. Edwin M. White fund, Mary H. A. Hurd fund, Elmeda L. Putnam fund, Fanny M. Clark fund, Jeanette D. Roberts fund, Horace L. Goodnow fund. Miranda M. Wells fund, Anne M. Brown fund. Ann Louisa Burt fund, Lucy A. Thatcher fund, Ansil A. Morse fund, Justus Fisher fund, Aretus F. Gardner fund, Willard I. Bishop fund, Warren B. Fitch fund, Mary E. Starkey fund, Cora Walsh fund, Don H. Woodward fund, Charles L. Russell fund, Phineas Handerson fund, Wealthy A. Parker fund, Elliot fund. French, Willard and Jones fund, William Willard fund, Esther D. Perry fund, Osmore A. Bingham fund, Thatcher and Hunt fund, Hattie M. Hodskins fund,

1,000 00 500 00

100 00

100 00

100 00

 $100 \ 00$ 

200 00

 $100 \ 00$ 

100 00

100 00

100 00

100 00

 $100 \ 00$ 

150 00

100 00

100 00

 $100 \ 00$ 

100 00

100 00

100 00

100 00

100 00

100 00

100 00

100 00

300 00

250 00

100 00

200 00

200 00

100 00

100 00

100 00

150 00

100 00

1,500 00

Rhobe M. Tottingham fund, 100 00 Emma A. Johnson fund, 100 00 William H. H. Beal fund, 100 00 Wealthea T. Williams fund. 100 00Mrs. Joseph F. Perry fund, 100 00 Eugene F. Wood fund, 100 00 Norris G. Gurnsey fund, 200 00Royal H. Porter fund, 100 00Aurelia A. Willard fund,  $100 \ 00$ George H. Mead fund,  $100 \ 00$ Katharine Fiske Leverett fund,  $100 \ 00$ Mary M. Cooke fund, 100 00 Harriet S. Giffin fund, 100 00 Benjamin F. Sawyer fund, 100 00 Charles A. and Warren P. Chapin fund, 100 00 Maria A. Giffin fund, 500 00 George W. Porter fund, 200 00Jennie E. Burke fund,  $100 \ 00$ John D. Proetor fund, 100 00 Julia A. Crosier fund, 100 00 Munro and Fraser fund,  $100 \ 00$ Maria A. Howes fund, 100 00 200 00 Gerould fund, Willard M. Brown fund, 100 00 Abbie Towne fund, 100 00 Rufus S. Graves fund, 200 00 Edwin S. Foster fund, 100 00 N. Marietta Chapman fund,  $100 \ 00$ Joseph Wright fund, 100 00 Jones fund, 150 00 George L. Burdett fund, 200 00Nancy S. Fadish fund,  $100 \ 00$ Boyd fund, 100 00 Elizabeth R. McCollester fund, 100 00 Mary E. Chamberlain fund,  $100 \ 00$ Camille Gonyou fund, 400 00

Gardner C. Hill fund,	300 00
Glazier fund,	100 00
Hosea Foster fund,	100 00
J. W. Barstow fund,	150 00
Martha A. Newcomb fund,	100 00
Zebina and Rebecca Newell fund,	100 00
John Bixby fund,	100 00
Herbert B. Viall fund,	200 00
Eklund fund,	100 00
Elizabeth Harvey Blake fund,	190 00
Charles G. Wilder fund,	100 00
Frances A. Sheldon fund,	100 00
Gertrude E. Cowles fund,	100 00
John E. Kenney fund,	135 00
John R. Wright fund,	100 00
C. L. Roy fund,	100 00
Benjamin F. Wheeler fund,	100 00
Wilbur F. Chandler fund,	100 00
Alma W. Fisher fund,	400 00
Frederick A. Bowen fund,	100 00
Elisha Ayer fund,	100 00
Irvin C. White fund,	200 00
Everetta C. Taft fund,	100 00
Peter Connor fund,	200 00
Lauretta M. Boies fund,	200 00
Sarah H. T. Joslin fund,	100 00
Franklin II. Fay fund,	100 00
Mary E. Austin fund,	200 00
Elizabeth M. Beverstoek fund,	200 00
Aaron Hall fund,	100 00
Franklin Wadsworth fund,	100 00
Ralph E. Whitney fund,	100 00
Emma E. P. Holland fund,	200 00
William H. Preckle fund,	100 00
Benjamin F. Allen fund,	300 00
Josiah L. Seward fund,	100 00

Linn E. Drummer fund,	100 00
Luretta M. Bedaw fund,	100 00
Hollis Taft fund,	100 00
Asa Cole fund,	200 00
Albert Kingsbury fund,	100 00
George H. Tilden fund,	100 00
Jude S. Sargent fund,	100 00
John and Flora P. Ruffle fund,	100 00
Charles W. Heaton fund,	200 00
Charles H. Nye fund,	100 00
James H. Bissell fund,	100 00
Kendall C. Scott fund,	100 00
Charles H. Stone fund,	200 00
Mary J. Willson fund,	100 00
J. Whitney Buckminister fund,	200 00
Graves and Jackson fund,	100 00
Charles P. Pitcher fund,	100 00
Isabella B. Merrill fund,	$100 \ 00$
Albert W. Spaulding fund,	100 00
Anna J. Whitney Marsh fund,	$200 \ 00$
Grace I. Darling fund,	100 00
Joseph S. Dacota fund,	50 00
Robertson-Beverstock fund,	$100 \ 00$
Flora M. Pitcher fund,	$200 \ 00$
Martin-Rix fund,	$100 \ 00$
George W. Barnes fund,	$100 \ 00$
Madella Byam Fowler fund,	$100 \ 00$
Franklin D. Knapp fund,	$100 \ 00$
Daniel W. Brooks fund,	$100 \ 00$
Gerould E. Fay fund,	100 00
Frederic S. Crossfield fund,	$100 \ 00$
Sarah Gordon fund,	200 00
Grace W. Patch fund,	200 00
Manley McClure fund,	$100 \ 00$
Calvin H. Ellis fund,	200  00
Estella R. Belliveau fund,	100 00

.

Gratia S. Reed fund,	$100 \ 00$
Ralph J. Holt fund,	100 00
Rebecca T. Wilder fund,	$100 \ 00$
L. S. Lord fund,	200 00
F. S. Wheeler fund,	100 00
Lora Stratton fund,	$100 \ 00$
Henry Griffith fund,	100 00
Semira S. Cole fund,	100 00
Edward Cole Aldrich fund,	100 00
Warden fund,	100 00
Israel A. Loveland fund,	$100 \ 00$
Gertrude M. Starkweather fund,	$100 \ 00$
Carter-Jones fund,	$100 \ 00$
Beckley-Corey fund,	100 00
James G. Harvey fund,	100 00
Harriet C. Cone fund,	100 00
Henry W. Hall fund,	$100 \ 00$
Francis Read fund,	100 00
William H. Hurd fund,	100 00
Ernest L. Stanford fund,	200 00
Milan H. Johnson fund,	100 00
Elmer A. Underwood fund,	100 00
Ebenezer S. Stearns fund,	100 00
Frank C. Aiken fund,	100 00
Herbert Pond fund,	1,000 00
Charles Kingsbury fund,	$100 \ 00$
Edward Joslin fund,	500 00
John Symonds fund,	500 <b>00</b>
Austin A. Ellis fund,	100 00
Thomas B. Fish fund,	100 00
Sylvanus A. Morse fund,	100 00
William P. Carleton fund,	100 00
Nims-Houghton fund,	100 00
Tenney & Baker fund,	100 00
Amos Bancroft fund,	100 00
Mrs. Henry E. Wright fund,	100 00

100 00 William A. Clifford fund, Elwin E. Gilbert fund, 200 00 Cyrus-Piper fund,  $100 \ 00$ Cook-Harrington fund, 200 00 C. A. Hyland fund, 200 00 Calista Phillips fund,  $100 \ 00$ D. W. Barker fund,  $100 \ 00$ J. H. Spencer fund,  $100 \ 00$ Olin N. Wardwell fund,  $100 \ 00$ Leon E. Wardwell fund,  $100 \ 00$ Martha C. Howes fund, 100 00 L. Irene Turner fund,  $100 \ 00$ G. O. and F. E. Shelley fund, 100 00 Jennie E. Ball fund, 250 00Walter J. Wheeler fund, 100 00 George Burnap fund,  $100 \ 00$ Mary E. Watkins fund,  $100 \ 00$ Asahel Nims fund,  $100 \ 00$ C. S. Blodgett fund, 100 00 Addison L. Parker fund, 100 00 Mortimer W. Bond fund, 100 00 Rachel C. Woodward fund, 100 00 Mary E. S. Beckwith fund, 100 00 Charles H. White fund, 100 00 Charles H. Holton fund, 100 00 Abram and David Goozey fund, 100 00 Louis M. Richards fund, 100 00William H. Coy fund, 100 00 Hall-Joslin fund, 100 00 Albert Webster Howe fund, 500 00 Nettie E. Davis fund, 100 00 Mary E. Ellis fund, 200 00 Ellen S. Heaton fund, 100 00 Augusta J. Webster fund, 100 00 100 00 Stephen Grant fund, Elijah Blake fund, 100 00

Charles C. Buffum fund,	100 <b>00</b>
Mary R. Hall Library fund,	500 00
Mary R. Hall Charitable fund,	3,000 00
William H. Prentiss fund,	500 00
Robert B. Munsell fund,	100 00
Christina L. Fred fund,	100 00
Willard R. Hale fund,	100 00
Maynard-Heath fund,	100 00
Hattie A. Boyce fund,	200 00
Olive N. Martin'fund,	200 00
Susan E. Wright fund,	100 00
Mary J. Barlow fund,	100 00
Walter C. Fassett fund,	100 00
Charles H. White fund,	100 00
Abbie Towne fund,	100 00
Annie H. Wallace fund,	100 00
Luther M. Parker fund,	100 00
Laura B. Beal fund,	150 00
Mary Elizabeth Nims fund,	100 00
Frances Whitney Fisher fund,	200 00
Frank C. Pike fund,	200 00
Caroline C. Bolster fund,	100 00
Jerome E. Wright fund,	100 00
Sarah L. Wood fund,	150 00
Emma C. Bailey fund,	100 00
Margaret Currier fund,	$200 \ 00$
Lucius L. Allen fund,	$100 \ 00$
Maria H. Knight fund,	150 00
Dorr and Frost fund,	100 00
Priscilla B. Jones fund,	$200 \ 00$
Sewall F. Rugg fund,	100 00
Louis A. Nims fund,	<b>1</b> 50 <b>00</b>
John C. Fairbrother fund,	100 00
Alice Wheeler fund,	$200 \ 00$
Florence R. Johnson fund,	100 00
Baker fund,	$100 \ 00$

υ

Harvey Phillips fund,	100	00
Ellen Lang fund,	200	00
Tryphena R. Gustine fund,	200	00
Gordis D. Harris fund,	200	00
Adams, Perkins and Hayward fund,	300	00
Taft and Tyler fund,	100	00
Biall W. Willard fund,	200	00
Elisha W. Willard fund,	100	00
Ann C. Nims fund,	100	00
George H. Eames fund,	200	00
Robert Leveroni fund,	200	00
Frank A. Russell fund,	100	00
Everard C. Willard fund,	100	00
Lizzie M. Pierce fund,	100	00
Ella M. Newell fund,	100	00
James Anthony Oliver fund,	100	00
David Cass fund,	150	00
Emily I. Stearns fund,	100	00
Love C. Jones fund,	200	00
Sarah L. Mann fund,	100	00
William L. Coggins fund,	100	00
Harry S. Woodward fund,	150	00
Ellen A. Woodward funds,	250	00
Griffin fund,	200	00
Caswell I. Hale fund,	100	00
Gilman Carey fund,	100	00
Mary Follansbee fund,	100	00
Rossier fund,	100	00
Prentice W. Carlton fund,	100	00
Frederie A. Faulkner fund,	200	00
George H. Bridgman fund,	200	00
Maria Cummings fund,	200	00
Alice J. Davis fund,	100	00
Josiah H. Carter fund,	100	00
Asa S. & C. M. White fund,	100	00
Mary J. Henshaw fund,	100	00

	100 00
Julia Fay Hyland fund,	100 00
Ellen M. Knowlton fund,	100 00
Lillian Coit Burr fund,	100 00
Laura E .Mason fund,	200 00
Little-Isham fund,	100 00
Lewis Ellis fund,	$100 \ 00$
Joseph S. Doolittle fund,	200 00
Nehemiah Hart fund,	100 00
Chandler W. Cressey fund,	100 00
Daniel Thompson fund,	100 00
John P. Gay fund,	100 00
Harry L. Houghton fund,	100 00
Charles L. Goodwin fund,	100 00
Charles E. Thomas fund,	100 00
Emma J. Wakefield fund,	100 00
Caroline A. Carr fund,	100 00
Laura E. Mason Memorial fund,	5,362 36
Harriet S. Giffin fund,	100 00
Herbert A. and Alvin W. Davis fund,	100 00
Albert W. Green fund,	200 00
Addie E. Thomas fund,	$100 \ 00$
Emma F. Low fund,	$200 \ 00$
Willie A. Dodge fund,	$100 \ 00$
Gustaf Walstrom fund,	$100 \ 00$
Murray J. Bliss fund,	200 00
James F. Dodge fund,	$100 \ 00$
Jennie L. Ellis fund,	100 00
Phoebe Liscord fund,	$100 \ 00$
Theron Hayward fund,	$100 \ 00$
Howland-Smith fund,	$300 \ 00$
Whitney-Russell fund,	$100 \ 00$
James A. Toof fund,	$200 \ 00$
Martha Faulkner fund,	250 00
Clara E. Cole fund,	$100 \ 00$
George L. & Susan C. Ellis fund,	100 00

Wiggett-Read-Allan fund,	100	00
Nettie M. Waldo fund,	100	00
Luella M. Sawyer fund,	100	00
Harriet R. Emmons fund,	200	00
Carrie R. Hill funds,	500	00
Aliee M. Hart fund,	100	00
Mareus V. Damon fund,	100	00
Joseph E. Griffith addition to Henry		
Griffith fund,	100	00
Frank E. Baker fund,	200	00
Knapp-Peters fund,	100	00
Carrie M. Nims fund,	200	00
James W. Dodge fund,	500	00
Flavel Beal fund,	200	00

## OTHER TRUST FUNDS INVESTED BY THE CITY

Simmons, Eastburn and Morse Funds,	
(Charitable),	\$1,980 35
Minister fund,	4,698 11
Firemen's Relief Fund,	<b>1,620</b> 81
Ingersoll Library Fund,	893 52
Ladies Park fund,	893 52
Thayer and Chapin fund (Library),	5,000 00
Police Benevolent fund,	1,821 89
George A. Wheelock Forestry Fund,	5,000 00
Mary R. Hall Charitable fund,	3,000 00
Mary R. Hall Library Fund,	$500 \ 00$
Maria Wakefield Osborne fund (Library),	100 00
Maria A. Giffin, hospital,	1,000 00

\$26,508 20

## TRUST FUNDS INVESTED BY THE TRUSTEES OF KEENE PUBLIC LIBRARY

Julia B. Thayer fund,

#### EXTRACT FROM WILL OF JULIA B. THAYER

"I give and bequeath to the trustees of the Thayer Library building at Keene, New Hampshire, the sum of ten thousand dollars, the income thereof to be used by said trustees for the maintenance of said library or for the care and maintenance of said library building as said trustees shall in their discretion deem best."

## TRUST FUNDS IN HANDS OF THE CITY OF KEENE FOR A PUBLIC LIBRARY BUILDING OR FOR FURNISHING THE SAME

Henry O. Coolidge fund,\$23,55663John Symonds fund, (see further<br/>trustee's report),11,19859

\$34,755 22

See 17th Annual Report, pages 28-31; and 29th Annual Report, pages 59, 60. See also Chapter 292, Laws of 1909.

## JOHN A. DRUMMER BEQUEST

The John A. Drummer Charitable fund comprises 135 acres of pasture and woodland, accepted in trust by the city councils, April 1, 1920, the income to be divided among the poor of Keene the same as the income from the Simmons, Eastburn and Morse funds are divided. Under the care and direction of the Park Commissioner and Board of Mayor and Aldermen.

**2**95

\$10,000 00

# SECURITIES IN WHICH TRUST FUNDS ARE INVESTED LIBRARY BOOK FUNDS

Thayer and Chapin fund, city of New Bedford,		
Mass., bond,	\$5,000	
Mary R. Hall fund, Victory Loan bonds,	500	00
Ingersoll fund, Cheshire County Savings Bank, book		
No. 1451,	893	52
Maria Wakefield Osborne fund, Cheshire County		
Savings Bank, book No. 5488,	100	00
CHARITABLE AND IMPROVEMENT FUNDS		
Simmons, Eastburn and Morse fund, Keene Savings		
Bank, book No. 2053,	<b>\$980</b>	35
Simmons, Eastburn and Morse fund, Cheshire Coun-		
ty Savings Bank, book No. 3539,	1,000	00
Minister fund, Keene Savings Bank, book No. 2008,	3,421	73
Minister fund, Cheshire County Savings Bank, book		
No. 3538,	1,276	38
Firemen's Relief fund, Keene Savings Bank, book	•	
No. 1951,	1,620	<b>81</b>
Police Benevolent fund, Keene Savings Bank, book	ŕ	
No. 1872,	1,821	89
Ingersoll Ladies' Wildwood Park fund, Cheshire	ŕ	
County Savings Bank, book No. 1455,	893	52
Mary R. Hall Charitable fund, town of Amesbury,		
Mass., bond,	3,000	00
George Alexander Wheelock Forestry fund, Chica-	, i	
go, Burlington and Quincy, and Northern Pa-		
cific Great Northern bonds, 4 per cent,	5,000	00
Marie A. Giffin Elliot City Hospital fund,		
Cheshire County Savings Bank, Book No.		
20603, \$1,000 00		
Keene Savings Bank, book No. 7409, 11 94		

\$1,011 94

## TRUST FUNDS IN HANDS OF TRUSTEES

Total Cemetery Funds,	\$67,041 30
Other Funds,	26,508 20
Coolidge Fund,	23,556 63
Total December 1, 1927,	\$117,106 13
John Symonds Fund, City Treasurer, Trustee,	13,184 40
Total Trust Funds, under municipal care,	\$130,290 53

# REPORT OF TRUSTEES OF TRUST FUNDS

To the Auditor of the City of Keene:

The Board of Trustees of Trust Funds submit the following report of the receipts and expenditures for the year ending December 1st, 1927.

A detailed statement of the securities held by them on December 1st, 1927 and the particular Trust to which they belong, appears on other pages of this report.

> Respectfully submitted, W. R. PORTER, WALLACE L. MASON,

Trustees.

RECEIPTS	
Herbert A. and Alvin W. Davis Fund,	\$100 00
Albert W. Green Fund,	$200 \ 00$
Addie E. Thomas Fund,	$100 \ 00$
Emma F. Low Fund,	200 00
Willie A. Dodge Fund,	$100 \ 00$
Gustaf Walstrom Fund,	100 00
Murray J. Bliss Fund,	200  00
James F. Dodge Fund,	$100 \ 00$
Jennie L. Ellis Fund,	$100 \ 00$
Phoebe Liscord Fund,	$100 \ 00$
Theron Hayward Fund,	$100 \ 00$
Howland-Smith Fund,	300 00
Whitney-Russell Fund,	$100 \ 00$
James A. Toof Fund,	200 00
Martha A. Faulkner Fund,	250 00
Clara E. Cole Fund,	$100 \ 00$
George L. and Susan C. Ellis Fund,	100 00

Wiggett-Read-Allan Fund,	100	00
Nettie M. Waldo Fund,	100	00
Luella M. Sawyer Fund,	100	00
Harriet R. Emmons Fund,	200	00
Carrie R. Hutchins Hill Funds,	500	00
Alice M. Hart Fund,	100	00
Mareus V. Damon Fund,	100	
Frank E. Baker Fund,	200	
Knapp-Peters Fund,	100	
Carrie M. Nims Fund,	200	00
Henry A. Woodbury Fund,	100	00
Warren Abbott Fund,	100	00
James W. Dodge Fund,	500	00
Flavel Beal Fund,	200	00
Interest Ann L. Burt Cemetery Fund,	22	50
Interest Simmons & Eastburn Charitable		
Fund,	85	08
Maria A. Giffin Hospital Fund,		46
Interest Ingersoll Ladies Park,	40	62
Interest Ingersoll Library Fund,	40	62
Interest Mary R. Hall Library Fund,	22	74
Interest Mary R. Hall Charitable Fund,	127	50
Interest George A. Wheelock Forestry Fun	<b>d, 3</b> 09	10
Interest Maria W. Osborn Library Fund,	4	54
Interest H. O. Coolidge Library Fund,	162	26
Interest Lucretia Tilton Cemetery Fund,	45	00
Interest Anna C. Morse Cemetery Fund,	22	50
Interest Ministers Fund,	189	47
Interest Keene Savings Bank, various		
Cemetery Funds,	1,023	33
Interest Cheshire County Savings Bank		
various Cemetery Funds,	<b>1,</b> 550	66

e

.

Interest	Liberty	Bonds,	various	Ceme-		
tery	Funds,				82	87

\$8,779 25

## DISBURSEMENTS

Cemetery Funds deposited in Keene Sav-		
ings Bank,	\$3,050	00
Cemetery funds Deposited in Cheshire		
County Savings Bank,	2,000	00
Paid City Treasurer for distribution in		
accordance with the provisions of		
Trust Funds,	3,729	25
-		

\$8,779 25

# PROPERTY BELONGING TO THE CITY

City water works, including water mains pipe lines, permanent equipment and		
lands at Eeho Lake, Beech Hill and		
Sylvan Lake, \$	648,000	00
Water Works, stock, tools, trucks, etc.,	6,000	00
City hall building and lot,	65,000	00
Buildings and Elliot land, rear of city		
hall,	17,000	00
Thayer Library building and lot,	30,000	00
Fire department property,	14,000	00
Fire station, land and buildings,	36,000	00
Highway department property,	29,021	51
City pasture and incinerator,	6,635	00
Stone quarry and land,	1,000	00
Merchant gravel bank,	600	00
Wheelock park,	12,000	00
Robin Hood forest,	2,800	00
Children's wood,	300	00
Minister wood lot,	600	00
Ladies' park,	4,000	00
Thayer lot,	1,500	00
Gravel bank, off Main Street,	100	00
Gravel bank, lower Main Street,	2,500	00
Dinsmoor Woods, Five-Mile Square		
Drive,	2,500	00
Faulkner & Colony Mfg. Co., gift,		
Five-Mile Drive,	2,000	00
Fuller Park,	10,000	00
-		

Total,

\$891,556 51

## PROPERTY BELONGING TO THE CITY OF KEENE IN ROXBURY, NELSON AND HARRISVILLE

Description	Value
S. A. Nason and R. S. Frost,	\$8,125 00
Aqueducts and reservoirs,	17,500 00
Part of Brown farm,	$875 \ 00$
Wadsworth and Banks land,	10,000 00
Edward Cota farm,	$2,500\ 00$
Sipson land,	$125 \ 00$
Buckminster land,	750 00
Munsell land,	$188 \ 00$
Mark and Dakin land,	875 00
Kirk land,	$500 \ 00$
Dakin land and building,	$250 \ 00$
Clark land, Nason stone ledge,	$1,625\ 00$
Almon Woodward farm,	1,300 00
Flint land,	550 00
Clark and Nason land,	100 00
Bridge and Carpenter stone ledge,	$2,050\ 00$
Thayer lot,	1,500 00
Davis lot,	750 00
Rolf lot,	750 00
Rolf lot,	1,500 00

\$51,813 00

# PROPERTY BELONGING TO UNION SCHOOL DISTRICT

The area of lots and valuation of lands and school houses in the City of Keene, belonging to Union School District, is as follows:

	Area of Lot	Va	luation
	Square Feet	Land	Buildings
High school,	73,500	\$19,500.00	\$250,000.00
Junior High school,	$28,\!400$	6,100.00	60,000.00
filden school,	19,850	625.00	36,000.00
Fuller school,	14,850	300.00	4,000.00
North Washington school,	$22,\!675$	470.00	3,000.00
Roosevelt school,	64,500	3,000.00	50,000.00
Washington school,	61,235	7,275.00	20,000.00
Franklin school,			20,000 00
Lincoln school,	32,080	900.00	40,000.00
Wheelock school,	59,020	1,500.00	40,000.00
Cleveland school,	2,100	525.00	5,000.00
Surburban school building	5,		15,300.00
	378,210	\$40,195.00	\$543,300.00

Total area, 378,210 square feet or 8.7 acres.

Total valuation: Lands, Buildings,

\$40,195.00 543,300.00

Total valuation,

\$583,495.00

# BONDED INDEBTEDNESS OF UNION SCHOOL DISTRICT

### ROOSEVELT SCHOOL BUILDING BONDS, LOAN OF 1921

Due	Rate of Interest	Amount Due
1928	5 per cent	\$5,000 00
1929	6.6	5,000 00
1930	6 6	5,000 00
1931	• 6	5,000 00

\$20,000 00

UNION SCHOOL DISTRICT, KEENE, N. H., HIGH SCHOOL BONDS, LOAN OF 1924

Due	Rate of Interest	Amount Due
1928	41/4 per cent	\$10,000 00
1929	6.6	10,000 00
1930	6.6	10,000 00
1931	6.6	10,000 00
1932	6.6	10,000 00
1933	6.6	10,000 00
1934	6 6	10,000 00

\$70,00 00

# UNION SCHOOL DISTRICT, KEENE, N. H., LINCOLN SCHOOL BONDS, LOAN OF 1925

Due	Rate of Interest	Amount Due
1928	$4\frac{1}{2}$ per cent	\$5,000 00
1929	6 6	5,000 00

\$10,000 00

# UNION SCHOOL DISTRICT, KEENE, N. H., TILDEN SCHOOL ADDITION AND WEST KEENE SCHOOL LOAN OF 1927

Due	Rate Of Interest	Amount Due
1928	4¼ per cent	\$13,000 00
1929	6.6	13,000 00
1930	6.6	13,000 00
1931	6.6	13,000 00
1932	6.6	13,000 00
1933	6.6	13,000 00
1934	6.6	13,000 00

\$91,000 00

Total bonded indebtedness of Union School District,

\$191,000 00

# COOLIDGE LOT NOTE, \$19,500.00.

In favor of City of Keene, dated October 2, 1911, due October 1, 1961, interest at 3½ per cent, payable April 1st and October 1st.

# TAX ASSESSMENT FOR 1927

Valuation of the city, real estate, etc.,	\$18,988,300.00
Exemption except as to state and county tax	725,430.00
Value of polls	14,292.00
Tax assessed for the year (rate of taxation \$2.45 per \$100)	488,347.23
State tax	46,662.10
County tax	27,801.89
City tax	200,000.00
Union School District tax	209,270.25
Increase in valuation	763,460.00

Polls, Valuation and Taxes Assessed from 1874 to 1927 Inclusive

Year	No. Polls	Valuation	Rate of taxation per \$100	Additional in U. S. D. per \$100	Additional in C. S. D. per \$100.	Taxes
1874 1875 1876 1877 1878 1879 1880 1881 1882 1883 1884 1885 1886 1887 1886 1887 1886 1897 1896 1897 1896 1897 1896 1897 1898 1897 1898 1897 1900 1901 1902 1903 1904 1905 1906 1907 1908 1909 1911 1912 1913 1914 1915 1917 1918 1922 1923 1924 1925 1926	$\begin{array}{c} 1919\\ 1789\\ 1813\\ 1842\\ 1815\\ 1717\\ 1802\\ 1842\\ 1900\\ 1908\\ 1795\\ 1869\\ 1845\\ 1961\\ 1999\\ 2075\\ 2046\\ 2126\\ 2027\\ 2051\\ 2032\\ 2090\\ 2173\\ 2173\\ 2173\\ 2274\\ 2276\\ 2051\\ 2032\\ 2090\\ 2173\\ 2173\\ 2274\\ 2505\\ 2415\\ 2505\\ 2471\\ 2454\\ 2505\\ 2471\\ 2454\\ 2505\\ 2471\\ 2565\\ 2584\\ 2679\\ 2721\\ 2565\\ 2584\\ 2679\\ 2721\\ 2751\\ 2859\\ 2929\\ 2847\\ 2802\\ 2776\\ 2912\\ 2963\\ 2772\\ 2997\\ 6313\\ 6632\\ 6632\\ 6636\\ 6457\\ 6591\\ 6728\\ \end{array}$	\$4,298,386,00 4,676,117,00 5,737,350,00 5,737,350,00 5,081,876,00 5,081,876,00 5,757,752,00 5,671,628,00 5,922,043,00 5,922,043,00 5,922,043,00 5,950,922,00 6,099,996,00 6,096,732,00 6,117,404,00 6,259,608,00 6,263,468,00 6,223,142,00 6,293,686,000 6,280,468,00 6,283,854,000 6,283,854,000 6,283,854,000 6,305,182,000 6,305,182,000 6,305,182,000 6,337,616,000 6,337,616,000 6,337,616,000 7,020,671,000 7,020,671,000 7,390,288,000 9,160,925,000 10,017,694,000 10,037,630,000 11,000,150,000 12,262,025,000 12,262,025,000 12,262,025,000 11,000,150,000 12,262,025,000 13,24,840,000 14,293,526,000 14,293,526,000 14,293,526,000 15,294,840,000 15,295,074,000 15,295,0	\$1.36 1.12 1.00 1.08 1.10 .83 1.00 1.09 1.05 1.15 1.15 1.15 1.15 1.20 1.20 1.20 1.20 1.20 1.25 1.25 1.25 1.25 1.25 1.25 1.35 1.35 1.35 1.35 1.35 1.35 1.40 1.45 1.55 1.55 1.55 1.55 1.55 1.55 1.75 1.70 1.70 1.70 1.70 1.70 1.70 1.80 1.90 1.90 1.90 1.70 1.70 1.80 1.90 1.20 1.70 1.65 1.75 1.75 1.75 1.75 1.70 1.80 1.90 1.20 2.05 2.30 2.25 2.50	44 44 44	** ** ** \$3.00 ** 5.00 ** 5.00 ** 5.00 ** 5.00	$\begin{array}{c} \$61,065.27\\ 67,354.78\\ 72.341.30\\ 75,961.25\\ 75,639.77\\ 62,521.84\\ 60,758.18\\ 70,601.40\\ 67,430.85\\ 73,909.11\\ 72,281.96\\ 72,910.08\\ 77,764.66\\ 70,894.03\\ 80,105.80\\ 81,688.24\\ 91,870.91\\ 84,153.70\\ 86,895.93\\ 89,400.98\\ 82,235.04\\ 83,393.75\\ 99,341.97\\ 96,434.73\\ 96,699.49\\ 95,775.89\\ 102,363.28\\ 103,314.97\\ 109,777.23\\ 110,731.56\\ 107,722.86\\ 108,820.40\\ 114,659.36\\ 122,564.59\\ 124,392.35\\ 147,805.76\\ 130,763.21\\ 136,482.27\\ 151,155.28\\ 176,871.18\\ 176,874\\ 404,658.39\\ 464,738.98\\ 478,125.65\\ 100,882.12\\ 100$
1920	7146	18,988,300.00	2.30	~~ ~~ ~~	\$2.00	488,347.23

# ESTIMATED EXPENSES FOR 1928

To the City Councils:

The Joint Standing Committee on Finance presents the following estimates of the amounts necessary to be raised the ensuing year.

Ordinary city charges,			\$18,000 00
Highway Department			
General maintenance,	\$32,000	00	
Permanent improvement,	20,000	00	
Oil and Tar treatment,	18,000	00	
Patrol maintenanee,	8,000	00	
Permanent improvement of bridges,	2,000	00	
Cement sidewalks,	3,000	00	
New equipment,	10,000	00	
Street eleaning,	3,300	00	
Snow removal,	3,000	00	
Street signs,	250	00	
Zone painting,	600	00	
Care of trees,	1,500	00	
Rubbish collection,	500	00	
Incinerator,	1,000	00	
New sidewalks,	3,000	00	
Engineering,	1,000	00	
			3107,150 00
Fire Department			
Maintenance,	\$18,500	00	
Inspection,	100	00	
			18,600 00

			14.000	0.0
Police Department,			14,000	
Street lighting,			18,120	00
Public Library		<u> </u>		
Maintenance,	\$7,000 (			
Books,	1,100 (	00		
			8,100	00
Drain Department				
Maintenance,	\$3,000 (			
Construction,	5,000 (	00		
			8,000	00
Health activities and recreation		~ ~		
Health department,	\$1,500 (			
Aid to Elliot Community Hospital,	3,000 (	00		
Aid to Keene District or Visiting Nurse Association,	1,500 (	00		
Public parks,	500 (			
Public play grounds,	800 (			
r corre pray grounds,				
			7,300	00
Overseer of poor			1,000	00
City paupers,	\$4,000 (	00		
Aid to soldiers and their families,	1,000 (			
			5,000	00
Cemetery Department,			1,500	00
Patriotic observances				
Memorial Day,	\$300 (			
Fourth of July,	300 (	00		
		_		
			600	
Reforesting watershed,			400	00

Payments on indebtedness				
Arlington water notes,	\$2,500	00		
Highway construction, loan of 1922,	2,500	00		
County property note of 1925,	2,000	00		
Fire Station, loan of 1926,	2,500	00		
Water improvement, notes loan of				
1924,	14,000	00		
Memorial annuity,	450	00		
-				
			23,950	00
Interest on indebtedness				
Arlington water notes,	\$318	75		
Highway construction, loan of 1922,	531	25		
County property, note of 1925,	540	00		
Fire Station, loan of 1926,	1,012	50		
Water improvement, notes of 1924,	4,760	00		
-				
			7,162	50
			1,104	50

\$237,882 50

And respectfully recommends that the sum of \$200,000.00 be raised by taxation.

ARTHUR R. JONES, Mayor. ARTHUR T. COOGAN, Alderman. PAUL D. MINNICK, Councilman. JOSEPH W. NEAVES, Councilman. Joint Standing Committee on Finance.

December 5, 1927.

# REPORT OF CITY TREASURER

January 8th, 1927.

To the Honorable Board of Mayor and Aldermen:---

I hand you herewith my report as Treasurer of the City of Keene for the term beginning December 1st, 1926, and ending January 8th, 1927.

#### RECEIPTS

Balance on hand December 1st, 1926,	\$100,501	63
B. A. Powers Collector, taxes 1926,	35,768	48
B. A. Powers, Collector, taxes 1925,	180	20
B. A. Powers, Collector, taxes 1924,	42	87
B. A. Powers, Collector, taxes 1923,	20	16
B. A. Powers, Collector, taxes 1922,	22	36
B. A. Powers, Collector, taxes 1921,	42	62
B. A. Powers, Collector, auto permits,	8,317	85
B. A. Powers, Collector, water,	10,391	<b>7</b> 6
F. H. Whitcomb, City Clerk,	238	58
C. S. Wright, City Messenger,	114	00
M. L. Saxton, Librarian,	115	37
C. E. Rodgers, Supt. Cemeteries,	843	00
P. F. Babbidge, Supt. Water Works,	766	18
A. A. Wallace, Supt. Highways,	436	13
A. L. Wright, City Treasurer,	71,125	56
E. B. Riley, Chief,	50	00
Arthur Olson,	117	50

\$229,094 25

## DISBURSEMENTS

City Orders Paid, Balances on hand January 8th, 1927, \$204,534 82 24,559 43

\$229,094 25

A. L. WRIGHT, Treasurer.

# REPORT OF CITY TREASURER

December 1st, 1927

To the Honorable Board of Alderman:-

I hand you herewith my report as Treasurer of the City of Keene for the term beginning January 8th, 1927, and ending December 1st, 1927.

#### RECEIPTS

Balance on hand January 8th, 1927,	\$24,559 43
B. A. Powers, Collector, taxes 1927,	391,965 06
B. A. Powers Collector, taxes 1926,	41,620 60
B. A. Powers, Collector, taxes 1925,	1,164 25
B. A. Powers, Collector, taxes 1924,	570 40
B. A. Powers, Collector, taxes 1923,	$68 \ 34$
B. A. Powers, Collector, taxes 1922,	75 21
B. A. Powers, Collector, taxes 1921,	31  65
B. A. Powers, Collector, taxes 1920,	8 65
B. A. Powers, Collector, taxes 1919,	$5 \ 43$
B. A. Powers, Collector, taxes 1918,	3 83
B. A. Powers, Collector, water,	36,537 68
B. A. Powers, Collector, auto permits,	17,298 51
F. H. Whitcomb, City Clerk,	9,456 52
C. E. Rodgers, Supt. Cemeteries,	2,701 00
Bessie White, Agent,	2,481 65
Arthur A. Wallace, Supt. Highways,	12,240 80
P. F. Babbidge, Supt. Water Works,	8,855 70
C. S. Wright, City Messenger,	1,600 00
M. L. Saxton, Librarian,	653 75
Fred C. Nims, Health Officer,	3,896 74
E. B. Riley, Chief Fire Dept.,	24 00
P. H. Faulkner, Clerk,	105 00
	200 00

ANNUAL REPORT		313
W. H. Philbrick, Police Dept.,	680	00
Don J. Williams, Clerk,	2,996	12
W. R. Porter, City Treasurer,	214,895	13
R. T. Kingsbury, Wood Sold,	23	75
	\$774,519	20
DISBURSEMENTS		
City Orders Paid,	\$654,738	51
Balances on hand December 1st, 1927,	119,780	69
	\$774,519	20
W. R.	PORTER,	
	Treasur	er.

•

a.

# REPORT OF TRUSTEES OF JOHN SYMONDS FUND

To the Honorable Mayor and City Councils:---

I herewith submit a list of the securities and investments and receipts and disbursements of the John Symonds Fund as of December 1st, 1927.

#### ASSETS

Cash on hand December 1st, 1927,	\$184	50
Cheshire County Savings Bank,	$2,\!150$	00
Keene Savings Bank,	4,030	31
\$1,000 Boston & Albany R. R. Co.,	1,000	00
\$1,000 Second Liberty Loan Bond,	938	20
\$2,400 Third Liberty Loan Bond, \$973 68		
1,407 71		
	2,381	39
J. P. Rust, mortgage note,	2,500	00

### \$13,184 40

#### RECEIPTS

Cash on hand December 1st,			
1926,	\$1,664 56	5	
Interest on J. P. Rust note,	$125 \ 00$		
		-	
		\$1,789	56
Laconia Gas & Electric Bonds	Paid,	2,150	00
Interest Liberty Loan Bonds,		. 144	50
Interest Boston & Albany R. R.	Co., bonds	s, 40	00

\$4,124 06

# LESS DISBURSEMENTS

Deposited

Keene Savings Bank,\$1,78956Cheshire County Savings Bank,2,15000

\$3,939 56

BALANCE DECEMBER 1, 1927,

\$184 50

W. R. PORTER,

Trustee.

# REPORT OF TRUSTEE OF JOHN SYMONDS FUND

January 8th, 1927

To the Honorable Mayor and City Councils:-

I herewith submit a list of the securities and investments of the John Symonds Fund as of January 8th, 1927.

#### ASSETS

\$2,000 Laconia Gas & Electric Co., bonds,	\$1,976 11
1,000 Boston & Albany R. R. Co., bonds,	1,000 00
1,000 U. S. Second Liberty Loan Coupon Bond,	938 20
1,000 U.S. Third Liberty Loan Coupon Bond,	$973\ 68$
J. P. Rust Mortgage note,	2,500 00
Keene Savings Bank, Book No. 7410,	2,190 98
\$1,400 U. S. Third Liberty Loan Coupon Bond,	1,407 71
Cash on hand January 8th, 1927,	1,789 56

\$12,776 24

#### RECEIPTS

Balance on hand December 1st, 1926,\$1,66456Interest John P. Rust Mortgage Note to July 1st, 1926,6250Interest John P. Rust Mortgage Note to Jan. 1st, 1927,6250

\$1,789 56

A. L. WRIGHT, Trustee.

# CITY OF KEENE, NEW HAMPSHIRE PLANNING BOARD REPORT OF ARTHUR A. SHURTLEFF OCTOBER, 1927

October 1, 1927.

Philip H. Faulkner, Esq., Chairman, Keene Zoning Commission, Keene, New Hampshire.

Dear Sir:

At the request of your Board and in conference with its members, I have prepared the following plans and report relating to the future development of the City of Keene. During the course of this work, which has occupied nearly two years, I have studied the City and surrounding country in detail. I have conferred with officials of the City Departments, the Chamber of Commerce, Societies, and with individuals interested in the growth of the City to learn facts with regard to the problem of growth and to gather suggestions for guiding that growth. I am indebted to Samuel Wadsworth for maps and topographical data.

#### THE GOOD POINTS OF KEENE

The good points of Keene are many. With some of these points travelers are immediately impressed. Although to the residents of Keene many good points of the City are clearly seen also, these do not always include the things which impress the traveler. To see Keene at its full worth, one must be familiar with other cities of New England and with the small rapidly growing cities of the West which are said to be "up to date" or "booming."

Familiarity with these towns and cities explains the interest and the wonder with which the long-distance tourist sees Keene. To him Keene is delightful because ''it is different.'' He talks about Keene to his friends because this ''difference'' has made a lasting impression. Trade of the store-keepers of Keene and much of the general business of the City gain enormously by this genuine interest with which the stranger and the occasional visitor greet the sight of this ''different'' place. Keene does not need to be dolled-up or to be labeled with enticing signboards to attract the visitors or to urge them to return. To the short-distance tourist Keene is also ''different.'' In seeing town after town of New England, Keene finally holds his attention. He becomes aware that he is seeing something new. He remembers Keene and describes it to others

### WHY DWELL ON THIS POINT?

Why dwell upon this single point of "difference" in physical appearance? I dwell upon it because I have found that many citizens are unaware either of the fact that "the difference" of Keene is one of the most important assets in the prosperity of the City, or that this distinguishing difference is in danger of being lost. The risk which Keene runs in this respect as time makes inevitable changes in the structure of the City is not that the tourist or the occasional visitor may fail in appreciation. Appreciation of "different" cities is becoming greater year by year as the standardization of cities and the structures within them continue to make the world more monotonous. The real risk lies with the everyday resident, who through constant familiarity with Keene is in danger of losing sight of the relative values of the good points of the City, and may consequently fail to protect those things which are essento this distinguishing "difference."

Growth and change are greatly to be desired. Towns become dead when change stops. Keene is growing and changing. Growth and change must be guided intelligently, however, to make the newer Keene structurally better and more attraetive than the older. If Keene grows and changes without safeguarding all its good points and at the same time without preventing its present "difference" from sinking to the commonplace, there is no certainty either that the prestige of the City will hold its own or that the money invested in its private and public holdings will keep their security.

Of the good things which form "the difference" of Keene some are indestructible and will remain as long as the City stands, others are perishable and will be lost if they are not protected.

# A LIST OF KEENE'S GOOD POINTS

- A. First on the list of Keene's good points is that "difference" which makes so great and so lasting an impression upon visitors who know New England well and who are familiar with the 'booming' cities and towns of the West. To define this impression in a word or in a sentence is impossible because many appearances of the City combine to make this one telling effect. From conversations with many travelers, and from an analysis of the effect which the sight of Keene always awakens in myself, I make the following list of thoughts which flash through the mind again and again and make indelible impressions.
  - 1. Keene is sizable but it has not lost the charm of the best New England towns. The City has not spoiled the good things of the town.
  - 2. Keene's Main Street is as wide and as long as the chief thoroughfare of many a Western eity but it does not look raw, bare, and monotonous. It's trees are old, very tall, well arched, and in good condition.

- 3. Keene's stores on the main street look busy and up to date but the buildings are either old or have been deliberately designed to look old and well established, like some of the most recent architecture of the great cities which frankly attempts to copy old shops and stores.
- 4. Keene Square is unusually large but it is more symmetrical in shape than most squares and has not been spoiled by ugly monuments, useless fountains and clumsy fences.
- 5. The skyline of the buildings of Keene Square is unusually interesting on account of the large sloping roofs, hardly ever seen nowadays except where efforts are made to reproduce the effect of old American or old European buildings in order to secure distinction or to attract trade.
- 6. The centrally placed tall white steeple and white front of the large church on the north side of the square flanked by buildings of brick makes a delightful architectural composition with the simple black iron fence, the not too large monument, the tall tree trunks, and the lofty foliage of the elms. This composition cannot be surpassed in charm and historic interest in New England and cannot be found anywhere in the West.
- 7. Individual old houses, stores, the City Hall, the old hotels, all modernized and well kept and forming a part of the active life of Keene, contribute unusual interest to the City by their interesting and quaint appearance.
- 8. Large elm trees over-arch many residence streets but they also make a notable effect in the heart of the shopping district.
- 9. The large well-equipped school houses are not too

ornate, not too plain, and they do not as a rule contrast unfavorably with the 'colonial' design of most of the old buildings of the City.

- 10. The attractive ancient dwellings of the outskirts of the City are kept in good repair and are surrounded by well-kept lawns and fine elm trees.
- 11. Industrial plants are placed as a rule near the railroad or near water-power and are not scattered in the residence districts.
- 12. Stores and shops are grouped at one end of Main Street and not scattered in a confused way through the residence areas.
- 13. Large churches of not unpleasant designs are frequently seen with some examples of excellent architecture.
- 14. Streets and sidewalks and street lights are as a rule in good condition.
- 15. No very glaringly ugly buildings are conspicuously placed and no buildings of great height tending to draw undue attention to themselves on account of height have been erected.
- 16. Fire engine houses, police stations, and other City buildings have not been placed on conspicuous sites and glaringly conspicuous designs have not been used.
- 17. There are fine groves of unusually large pine trees in the parks. Fancy exotic trees and flowers, "ornamental" fountains and buildings, and unnecessary roads are not seen in the parks.
- B. Among other good points in Keene are the following which are found in well arranged towns and cities:
  - 1. Attractive new dwellings in all quarters of the City, well placed and having pleasant lawns and planting.

- 2. An attractive railway station and neat looking adjacent sidewalks and road surfaces.
- 3. Building lines on Main Street and other wide streets well set back and showing few objectionable structures placed too near the street.
- 4. Few objectionable signboards, light poles, and telegraph poles.
- 5. Few streets of dangerous steeepness or in bad state of repair .
- 6. Outlying farm lands, fields and woodlands in good condition.
- 7. Hospitals and Society buildings are well placed and well cared for.
- 8. The cemeteries are well kept.
- 9. As a rule the buildings of the industrial plants are substantially built, well maintained, and have yards and grounds in good order.
- 10. The City has a good water supply, good local sewers, good fire and police protection.
- 11. The City appears to be prosperous and forward looking and on the threshold of many changes.

# THE BAD POINTS OF KEENE

If Keene were not a wide awake City or if it lacked unusual attractiveness, a critic might be tempted to speak only of its good points and to remain silent regarding its physical faults. Among New Hampshire Cities, Keene is in fact so thriving industrially and so attractive in general appearance that a frank discussion of its faults need not be feared. A spirited effort to eliminate some of the serious structural faults of the City and to prevent new faults from creeping in is already being made by the Mayor and the City Government, and is evidenced by the activities of the Planning Board backed by the Chamber of Commerce, the Women's Club, the churches, and

by many individuals and organizations. Keene is worth all the care and skill which its citizens are willing and able to devote to the wise guidance of its future growth. If wise guidance is applied to the natural expansion of the City, it cannot fail to hold its economic gains unless a general depression should overtake the country as a whole, a contingency which seems improbable. Similarly, Keene cannot fail to hold its high place in New England as a "Garden City," a "City of beautiful homes," the "City with the finest main street." the "City with the fewest ugly buildings," the "City which has been helped and not hurt in appearance by the growth of industrial plants." if wise guidance is applied to the changes which are bound to take place as new buildings and new streets are added to the structures and to the highways of past decades.

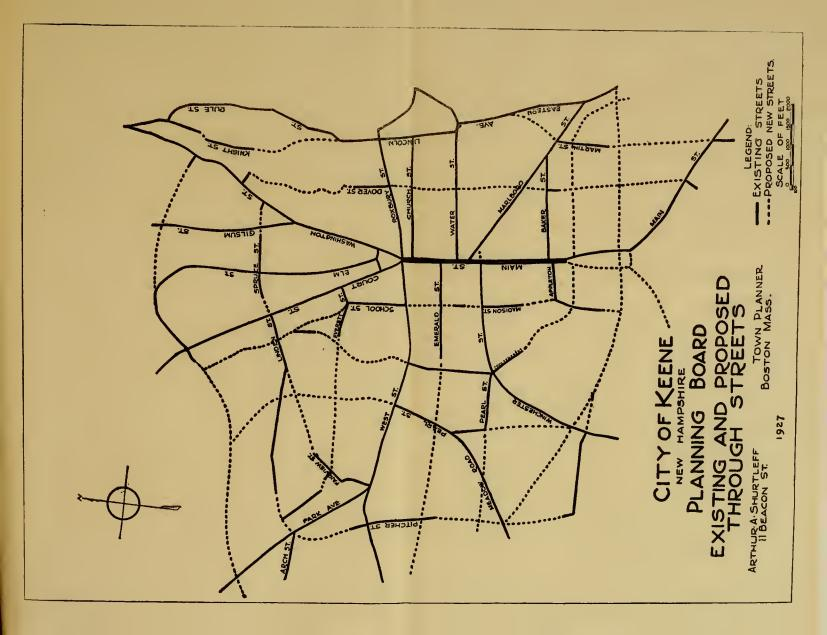
The "bad points" of Keene are sufficient in number to justify reasonable anxiety for the future of the City if the larger present faults are repeated or if the smaller and more glaring ones are not corrected. Anxiety of this constructive kind does not imply that money must be spent on a large scale for public improvements. It means that money must be saved on a large scale. That can be accomplished by looking ahead to see where possible losses of invested value may take place as a result of haphazard growth of streets and structures and to see where the expense of correcting future costly mistakes can be saved by avoiding such mistakes altogether.

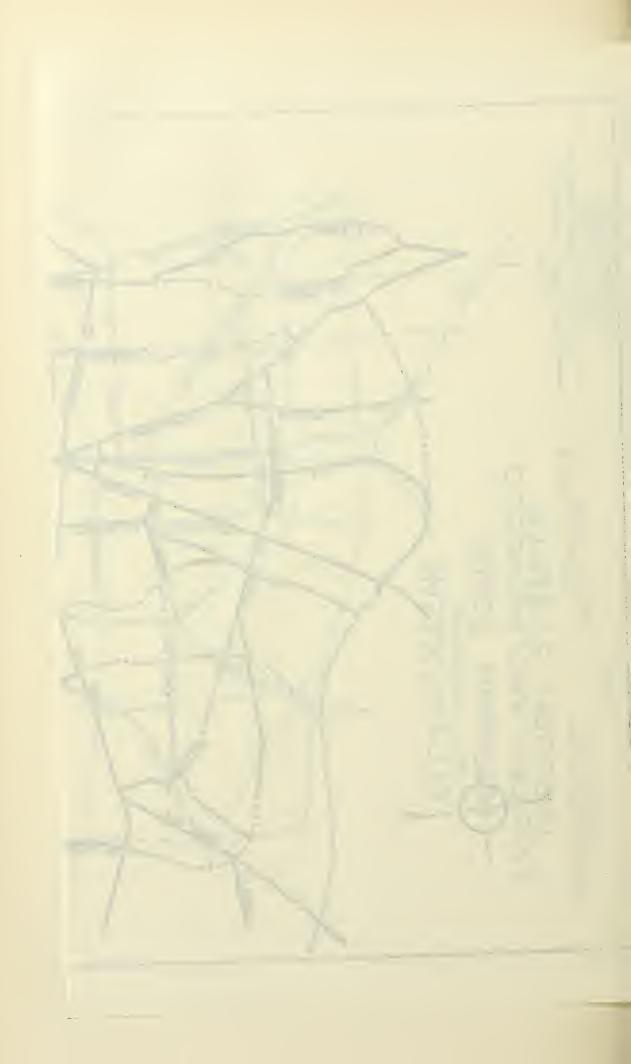
The following list includes the most obvious physical faults of the City and some of those which are brought to light by study of the City plan both as it appears on the map and as it has been revealed upon careful study with the Planning Board with officials of the City, and with citizens who are interested.

- 1. The exceedingly dangerous shabby looking and unguarded railroad grade crossing at the southeast entrance to Keene on Eastern Avenue. (See page 337).
- 2. The local outcrop of temporary looking stores and garages on Main Street south of the railway tracks,

being more or less makeshift alterations or extensions of former residences.

- 3. The unpleasant, if not unsanitary, appearance of dwellings and premises which back (rather than face) upon streams which flow through the City near Winchester Court, Island Street, Wood Street, Bridge Street, Harrison Street, and elsewhere. (See pages 328, 345 and 346).
- 4. The discharge of sewage into the river at points too near the built-up area.
- 5. The lack of a satisfactory street plan and of desirable building restrictions in the narrow streets and crowded houses south of Cross Street near Carroll Street, south of Coolidge Street, and elsewhere where private land has been cut into lots without consideration of the effect upon the City plan as a whole.
- 6. The seemingly unnecessary bareness of some of the school grounds.
- 7. The disagreeable-looking and somewhat dangerous, beeause narrow, underpass of Marlboro Street beneath the railroad tracks on the road to South Keene.
- 8. The absence of marginal streets along portions of the larger eemeteries which consequently back in an unsatisfactory manner upon the rear premises of adjacent private land. (See page 350).
- 9. The shapeless bend and the undesirable shrinkage of width of Main Street where it "runs up a tree" south of Appleton Street. (See page 334).
- 10. The narrowness of the old Branch bridge on Main Street and the injury to the appearance of this attractive structure wrought by the former trolley bridge.
- 11. The considerable height of the river, and consequently of the groundwater in relation to ground upon which houses are destined to be built in the neighborhood of Beaver Brook and in the vicinity of





the great Tenant Swamp. (See page 345).

- 12. The railroad grade crossing on Main Street. (See page 351).
- 13. The eclipsing of Keene Square by automobiles which "park" against the iron fence and hide agreeable views of the central parts of the Square.
- 14. The exceedingly ragged appearance of automobile parking on Main Street which results from the lack of a curb or other barrier against which motors can back to a definite line of stop. (See page 344).
- 15. The haphazard growth of streets in the large area bounded by The Branch, Congress Street, Baker Street and Main Street, where a series of well placed streets is needed to connect with the present and future streets north of Baker Street. See proposed plan opposite this page.
- 16. The lack of more north-south through streets in the large area of street fragments east and west of Main Street.
- 17. The lack of useful east-west through streets about on the line of Appleton-Baker Street, Marlborough-Winchester Street, Leverett-Union-Beaver Streets, Washington Avenue-Spruce Street-Linden Street to West Keene and other east-west streets needed to unite the fragments of existing east-west streets both to secure the best development of local property and to assist a satisfactory and economical growth of the City as a whole with regard to the installation of utilities as well as the accommodation of vehicles and pedestrians.
- 18. The lack of extensive public reservations of land in or near Tenant Swamp and along some of the borders of Beaver Brook, The Branch, and Ashuelot River to prevent the unsanitary and therefore wasteful and costly occupation of lo wwet grounds by dwellings.

19. The lack of a useful street plan to guide the future development of streets on the great fields southwest and west of Keene and West Keene along the best lines of which this unspoiled territory of great attractiveness is capable.

# THE VALUATION OF KEENE AND THE COST OF OLD AND NEW MISTAKES

Not all of the treasure represented by the valuation of Keene would be at stake if the city should continue to grow without constant watchfulness to see that all the good points of the City are protected and that new good points are achieved as changes take place. This investment doubtless would make some return in dollars and in satisfaction even if the City as a structure were allowed to grow without adherence to a carefully thought-out plan because Keene has developed thus far without following a plan (except in regard to its noteworthy main street) and the results of haphazard growth have been in general satisfactory. During this haphazard growth however, much devoted attention has been given by city officers and others to construction details and to the installation and upkeep of public utilities, not to mention the vast amount of painstaking planning which has guided development of private properties and institutions. Keene's returns from its invested value will be more at stake in the coming years without a plan of growth than it has been in past years because the cost of correcting errors in the structure of the City is increasing enormously as temporary wooden buildings are replaced by permanent work of stone and concrete, as more buildings are erected upon given areas of ground, as the cost of utilities and their number both increase, and as the cost of street construction with modern equipments and capacities become a much heavier burden.

Most of the more serious mistakes which have been made in the physical plan of Keene during the past century for lack of adherence to a carefully thought-out plan of growth can be

corrected at moderate cost if they are taken in hand soon. Mistakes made now or during the next few decades, if such mistakes occur, may be too costly to remedy, first because of the greater size or permanent construction methods which modern work usually entails, and second because of the mere newness of the structures and the active service which they may be expected to perform in the community. Unsatisfactory old things can be changed in the process of modernizing, but new things which are unsatisfactory are hard to change until time makes them old.

### WHO BUILT AND PAID FOR KEENE?

The generations of men and women who have lived in Keene since about 1730 built the physical City as we see it today. They cleared the ground and made farms. They built the streets, the houses, the stores, churches, libraries, schools, City Departments and bridges. They planted street trees, provided water supply, and built sewers. They did not, it is true, build the railroad, the telegraph and telephone lines, or all the mills and factories, but without confidence that the people of Keene would ultimately pay their share for all these things, however, none of these improvements and industries would have come into existence.

# HOW MUCH IS KEENE WORTH IN DOLLARS TO-DAY?

The money invested in Keene and represented by homes, factories, stores, water supply, sewage disposal, lighting, fine depot, schools, parks, the cost of which has been paid for out of the pocketbooks of the citizens of this City or which represents the value which is tied up in these things as they stand on the books of the City, amounts to approximately nineteen million dollars, being the assessed value of land and buildings. Vastly more than this has been invested since the City was settled, but as things are reckoned, Keene is represented today by the sum of about nineteen million dollars.

### IS ANY PART OF THAT \$19,000,000 WASTE?

Yes, there is waste at Eastern Avenue at the grade crossing where lack of good planning places human life constantly in danger, consequently work must be done over again here. This doing-things-over-again means waste. There is waste at Main Street where Winchester and Marlborough Streets fail to connect and where a house of two must be torn down to afford convenient unification of these important thoroughfares. At both ends of Spruce Street waste is inevitable if houses are allowed to block the east and west extension of Spruce Street. There is waste south of Appleton Street of Main Street where this notable thoroughfare 'runs up a tree' and becomes a secondrate crooked street without distinction and where to correct this error one or more house lots must be purchased. Along parts of the Ashuelot River there is waste where houses have been allowed to injure the appearance of the Ashuelot River by being built too near the river bank, by backing upon the river instead of facing it, thus creating squalid-appearing conditions where great attractiveness was possible at less ultimate cost. On the banks of Beaver Brook and The Branch similar waste has occurred which can only be corrected by the expenditure of money for doing-things-over-again or for doing things less well than would have been possible if the best and cheapest method of developing the borders of these streams had been planned beforehand.

For other examples of waste of these kinds which results from want of a plan for guiding the growth of Keene, see "The Bad Points of Keene," page 322.

### IN THE BEGINNING DID KEENE FOLLOW A PLAN?

Yes, Main Street and Keene Square with its two branching streets, Washington Street and Court Street, were planned by the Town almost at the start.

## DID KEENE PROFIT BY FOLLOWING THIS FIRST PLAN?

Yes, the first road and building work was done without

confusion and led to the gradual creation of one of the most convenient and attractive main streets and squares in New England, if not in the East. Money was saved and the Town gained in prestige and in the satisfaction of daily use by following this predetermined plan until its final accomplishment became a fact.

# WHY WASN'T A PLAN MADE FOR KEENE'S SUBSEQUENT GROWTH?

The first plan was sufficient for a long time. Gradually it was outgrown, new streets were needed, and these were added as branches of the main streets. The Town was properous and the residents forgot the practical advantages of making plans for extensive and costly new public works and went ahead building streets without a well though-out plan.

# ARE CITY OFFICIALS TO BLAME?

No, city officials of Keene are not to blame because to none of them has ever been delegated the work of creating or following a general plan for the future growth of the whole City and the not less important work of keeping such a plan constantly up-to-date as the City grows. For many years city officials and individuals have fully realized the need of a well considered plan, but not until recently have these hopes been realized by the appointment of a planning board charged with the duty of preparing such a plan to prevent the waste involved in haphazard growth.

### ARE THERE ANY ADVANTAGES IN THIS WASTE?

No, the disadvantages of this kind of waste have become so great all over the United States that Planning Boards are being created in the most enlightened communities to put a stop to it by careful systematic planning. Planning means thinking ahead to devise the best possible way to avoid future expense, waste, delay, danger, and loss of value.

#### CAN ALL THIS WASTE BE RECKONED IN DOLLARS?

No, you cannot reckon the losses that would be brought about if the appearance of Keene were hurt and the present faults were not corrected during the future growth of the City. If Keene became ugly in part or whole, if it lost that "different appearance," if its present structural faults were not corrected and if similar faults should ereep into the newer growing parts of the City, the loss would be very great. You could not estimate the loss in dollars in the beginning. At first you would hear fewer local praises of the attractiveness of Keene. You would learn of fewer tourists who had praised Keene in their distant home towns. Later you would hear complaints from some of the more "fussy" residents of Keene. In the long run this loss of the favorable comment would begin to show itself in a shrinkage of tourist trade, in a reduced demand for 'private places' for factory sites and for stores. Keene would then begin to feel the loss in dollars. Just how far that loss would go in thousands or in hundreds of thousands of dollars as the prestige of Keene and its convenience as a place for manufacturing and business might wane, no one can say. Certainly the loss would be great enough to justify the most careful forethought on the part of the City at the present day to prevent such an unfortunate possibility.

## WHO PAYS FOR WASTE OF THIS KIND?

The men and women of Keene pay for the waste. They pay for all construction work which is done by the City and they pay twice when that work is done over again for want of careful planning. They also pay for the inconvenience, danger, and the loss of income, which result when poorly planned things are not corrected. The men and women of Keene would pay for waste if the City should lose prestige through the creepingin of ugliness and the loss of that "different appearance" which today gives Keene distinction.

# HOW CAN KEENE STOP THESE THREE KINDS OF WASTE?

Keene can stop the three kinds of waste of doing-thingsover-again, doing things badly, and the waste incident to the loss of present attractiveness, by backing up the work of the Planning Board. The Planning Board was established for these purposes. By applying modern methods of planning to guide the general physical growth of cities and towns, many of the most enlightened communities of this country are stopping these three kinds of waste.

### HOW TOWN PLANNING SAVES COST

Planning Boards were established in New England and throughout the country to secure economy in the growth of towns and cities. Previously most communities had grown without sufficient guidance with the result that confusion of street arrangement was almost universal, unsanitary occupation of wet land was frequent, lack of playground space was common, and the deterioration of residence districts by the unwise location of factories and garages was taking place to an alarming extent. Planning Boards were created to study the present and probable future needs of such communities and to prepare plans to guide all these developments to secure order, convenience and economy. The following is a list of some of the activities of Planning Boards in cities like Keene and the kinds of costs which may be saved by planning.

1. The prevention of the formation of dead-end streets where through streets are needed. Such through streets save the cost of laying and maintaining dead-end water mains and dead-end sewers with expensive connections and detours. The costs of roundabout connections for street lighting service, and the cost of detours for street delivery, collection and cleaning service are saved. By increasing the effective operation radius of fire apparatus, police patrol, and other equipments, such through streets tend to reduce the number and the size of or-

ganizations or equipments of these kinds, and to that extent reduce cost.

2. The prevention of the formation of jogged or off-set street connections where straight connections are needed. Straight street connections simplify and therefore reduce the cost of all the utility installations and services mentioned above in paragraph No. 1.

3. The prevention of the construction of narrow streets where wide ones will be needed. The whole or a large part of the costs of future widenings of narrow streets are thus saved.

4. The prevention of the construction of wide streets where narrow ones will be satisfactory. The waste of land and the cost of construction of streets unnecessarily wide are saved.

5. The prevention of excessively steep gradients on important through streets through faulty location. The cost of special road surfacing, special gutters, special crossings and catch basins, the cost of special policing or fire protection, and the subsequent costs for regrading and for the entailed costs of grade damages are saved by finding locations for such streets on ground of gentle slope.

6. The prevention of the wasteful and costly delays imposed upon all forms of street traffic by the presence of jogged, narrow, or excessively steep streets.

7. The prevention of railroad grade-crossing separation problems of great magnitude and cost. Often the occurrence of such problems can be prevented and the costs saved in whole or in part by placing the location of future crossings on ground whose contour will assist the solution of such problems.

8. The prevention of the following:—location of important street junctions at points of dangerous steepness; the bringing together of many streets at a single junction point of probable congestion; the creation of street junctions at dangerous angles or curves. The cost of the whole or a large part of

special traffic policing at such junctions can be saved if these requirements are met. The large sources of accidents arising from these faults are eliminated.

9. The prevention of too long postponement of playground and park takings in residential districts where such recreation grounds will be needed. The extra cost of purchasing land at a late date when land values are high and when the removal of buildings becomes necessary, is saved.

10. The prevention of unnecessary playground and park acquisitions in regions, as for example in business or in manufacturing districts, where the need for such open spaces will not justify the cost of land and the withdrawal of taxable property from assessment.

11. The prevention of the use of land (including height and area of structures which may be built on it) for purposes or in a manner at variance with the most desirable development of a community. The costs of property depreciation and loss of development costs are saved by applying in time adequate protective zoning restrictions.

12. The prevention of the unsanitary occupation of stream or pond borders by buildings where proper sewer connections and ground water outfalls cannot be secured. The cost of the subsequent acquisition by the City of developed property to abate sanitary nuisances of the kind which almost inevitably follow the above conditions may be saved or the alternate expense of installing costly sewers and drains is saved.

13. The prevention of scattered arrangements or confused groupings of public and semi-public buildings, where compact or symmetrically arranged groups of such buildinigs would be:—more convenient of access by the public, more economical to administer and to police, more easily provided with public utilities, more readily assured good light and air, more readily protected in case of fire, and more attractive in appearance. 14. The prevention of monotonous arrangements of streets which would repeat the same block patterns, the same street alignments, cross sections and street junctions over large areas at the cost of unnecessary dreariness and lack of variety both in the general plan of the town and in the appearance of buildings which in spite of architectural variations would be handicapped by an initial sameness of site, exposure, and approach.

15. The prevention of the following through publicity and by cooperation with art commissions or with other responsible public or private organizations :---

A. The erection of ugly buildings, monuments, or other structures which would injure the appearance of the city.

B. A loss of attractiveness to the city by the unnecessary removal of distinguished structures or monuments or by a change from old and excellent types of architecture where adhere to such old types would preserve desirable unity and interest.

#### SOUTH GREEN

By South Green is meant the proposed shapely area of open ground at the southerly end of Main Street beginning about 500 feet south of Baker Street and extending across The Branch. The existence of the shapely Central Square in the heart of Keene, and the noteworthy straight section of Main Street south of this Square, require the development of an equally attractive center or terminal point at the southerly end of Main Street where, at the present time, there is much low, wet ground, and where the development of unsatisfactory housing conditions and a confused system of local streets seems iminent.

Briefly the scheme for South Green is to retain as an easterly boundary road the present narrow section of Main Street and to arrange west of it in a symmetrical way, a new street which would form the westerly margin of South Green and



involve the straightening of The Branch and the construction of a new bridge, as indicated. This new bridge should form an exceedingly attractive feature of the park, and would obviate the necessity and the cost of replacing the present bridge. The proposed South Green should also serve to give distinction to the development of the neighboring property between Manchester Street and Baker Street, and should form an attractive and convenient approach to the whole territory west of Silent Way, where the construction of dwellings is probably to take place on a large scale during the next fifty to seventy-five years when available high ground lying to the east has been developed.

The relation of South Green to the proposed parkways along Beaver Brook and Ashuelot River is shown also on the plan of South Green, page 335, and the general street plan page 325. Briefly, the immediate shores of these streams should be reserved against building operations and provided with roadways upon which abutting private lots will face in an orderly way. The streams will be protected against defacement and will become the central features of attractive parkways with double roadways and tree planting spaces. A development of this kind although directed primarily to prevent the creation of unsanitary and ugly conditions along these streams like those near Wood Street and Island Street, would create a pleasure way of unusual attractiveness.

### BRIDGE OVER THE BRANCH

This old stone bridge is an asset to Keene because it is an interesting and historic structure. It should be preserved after the elimination of the temporary iron trolley trestle on its westerly side. To widen the bridge would be out of the question, but by using it as one of two bridges as shown on the plan, page 335, it is sufficiently wide for one-way traffic. See general description of South Park.

# KEENE A ONE STREET CITY

An examination of the plan of Keene shows the existence of only one north-south thoroughfare,-Main Street. It is unthinkable that the City during the next century or more can thrive with only one link between the north and south other than the improvements already mentioned for Eastern Avenue and the development elsewhere described of School Street and Island on the west. Certainly in the half mile space between Eastern Avenue and Main street at least one additional north-south thoroughfare should be provided for local use. At the moment such a thoroughfare can be created, as shown on the plan, by the utilization of Dover Street, the nearly vacant land south of Dover Street, and the brook valley lying between Water Street and Marlboro Street. In a northerly direction Dover Street can also be extended as shown, following the brook valley to Knight Street, and on the south it can be connected with Belmont Avenue and thence to Main Street at a point east of St. Joseph's Cemetery. Not to arrange for a useful modern thoroughfare through this section of the City means to throw away much of the future value of property in this entire section and to place a premium upon the continued development of a confused and illogical development of narrow, erooked and dead-end streets where a fine arterial line is both necessary and thoroughly feasible.

#### EASTERN AVENUE

If Keene had deliberately attempted to create an exceedingly dangerous and badly connected north-south main thoroughfare on the easterly side of the City, it could hardly have exceeded the present faults of Eastern Avenue. At its southerly end this important artery runs the gauntlet of a railway grade crossing which is probably one of the most hazardous in New England and bears a record of serious accidents and fatalities. At its northerly end Eastern Avenue connects with a dangerous and inconvenient jog with South Lincoln Street.

The correction of both faults should be undertaken by the City at the earliest moment.

The correction of the dangerous grade crossing can be brought about by a separation of grades under both railway branches by the method shown on the plan, which would provide good headroom and a minimum of cost for an under-pass with satisfactory gradients. A right of way for this improvement should be secured over the intervening vacant land before this property is occupied with structures, and before an extension with Martin Street is not rendered impossible by the erection of houses opposite the corner of Marlborough and Martin Streets, as shown on the plan.

A satisfactory connection between the easterly section of Keene and the rapidly growing southeasterly section requires a proper development of Eastern Avenue and an extension of it toward the south by way of Martin Street, with a branch connection with Baker Street—Appleton Street as shown on the plan.

#### WEST STREET—ROXBURY STREET

These two streets form the great east-west cross street and might be appropriately described as the Forty-Second Street of Keene. As time goes on these streets will gain vastly in importance, and to permit them to remain narrow would be a serious error of judgment. Unless Keene's development lags, these streets will need width sufficient to accommodate four lines of vehicles with wide sidewalks. The methods by which this can be accomplished without destruction of present buildings or without injury to trees and private dooryards is discussed at length on page 342.

The street trees of these two streets are at the present time a great asset to Keene, and no construction work should be carried on which will endanger them, until a time has arrived when the requirements of traffic may require a substantial increase in width of traveled way.

The present construction of Roxbury Street near Main Street is the beginning of the kind of undesirable strangulation of thoroughfares which one sees in many of the growing cities of New England and which, in the long run, entails heavy expense for widening. Now is the time to arrange for future widenings before buildings of a permanent kind have made future widenings impracticable. Consideration of the large sums of money invested in the properties along Roxbury Street and West Street, and consideration of the future probable greatly increased valuation of these properties, necessitates provision for future street widths. If street widenings are not arranged for, so they can be carried out economically during the next fifty years or earlier, much depreciation of property values on both streets may be anticipated and a transfer of potential development to other streets of greater capacity.

# NORTH STREET—WASHINGTON AVENUE— PERHAM STREET

As shown on the diagram, page 325, these fragmentary streets if united would form a useful east-west line across the City. Not to arrange now for connection of these streets means to throw away the substantial promise to be expected from the future development of all the land in the neighborhood of these streets. If connection between these streets is not arranged for, each little street fragment is destined to become the center of a cluster of cramped lots and ill-developed property not yielding the returns which are expectable from proper development.

#### APPLETON STREET—BAKER STREET

Here again at Main Street occurs a jog almost equal in its drawbacks to that at Winchester Street—Marlboro Street. Steps should be taken to eliminate this interruption to the best

uses of the property on the east and west sides of Main Street and to the best development of Keene as a whole.

## WINCHESTER STREET-MARLBORO STREET

The future relations between the southwesterly portion of Keene, including West Keene itself, and the southeasterly portions of the City will be embarrassed if the present jogged connection between these important thoroughfares at Main Street is not removed. This rudimentary jog was satisfactory in the village days of Keene for the use of chaises, and even for eoaches and other larger vehicles. To force modern vchicular traffic around this jog and to entail the unnecessary cost of maintaining public utilities on a zigzag course like this, is wholly out of keeping with the future development of Keene. At the moment only two dwellings interfere with the elimination of the jog. This primitive disturbance in the development of an exceedingly valuable east-west thoroughfare should be corrected.

#### CITY IMPROVEMENTS IN KEENE WITHOUT COST

In parts of Keene where vacant lots or large areas of vacant land exist in the path of growth, streets and structures will inevitably be built upon and under such ground and much money will be spent for them whether a wise plan is followed or not. A wise plan means one which is more convenient, more frugal of ground and opportunity than a program which proceeds haphazard without thought of all alternatives, all uses and all future practical needs. A wise plan should therefore cost less to execute than a guess-work program. On the other hand, a wise plan requires painstaking forethought, consultation with all the City Department and with all interested parties, and consideration of the long-time interest of all owners. Such a plan also requires patient pursuit over long terms of years. Its economies, its obstacles, and its ultimate use must be kept always before the public and constantly in the minds of the local owners of property. A good plan of this kind eon-

#### ANNUAL REPORT

sequently requires a degree of energy and persistency for its inception and its progress which is wholly absent in the case of a care-free course of city growth whose haphazard start requires no forethought, no patient conferences, and affords no anxiety until its mistakes and costly blunders become apparent.

When I say city improvement in Keene can be accomplished without cost, I mean without cost for the correction of the mistakes which have resulted already in Keene for want of planning and without cost greater than that which would be required in any ease to build the streets and structures which are involved.

In the case of desirable street extensions in open land free from structures, these extensions should be worked out in conference with all the owners whose proprtis ar involved and in consultation with the City Departments whose relations with such extensions will become intimate in years to come. If necessary, public hearings should be held. If this co-operative planning is earefully done it should result ultimately in increased value to all the land over and above the value which it would possess without such combined study. If an owner has a real grievance that grievance will be made apparent by the conferences and such an owner may have recourse if necessary to law, but grievances of this kind are less in the long run in case of a plan made by co-operation than in ease of a project carried through single-handed without regard to neighboring interests or the interests of the whole City.

In the case of desirable street extensions in districts already occupied with structures, consultation regarding the most satisfactory solution of such a problem carried forward by the planning board in conference with the property owners and if necessary made a matter of public hearing should result in finding the least costly and most desirable solution of the project. If the work is to be done at once land could immediately be taken for the purpose without uncertainty regarding the relation of the changes to the development of the whole

City. If the work is to be done ultimately after a long term of years the project is shown on plans which can be referred to by the owners of adjacent property to aid the development of land and to take fullest advantage of the improvement when it is carried out. If unprincipled persons wish to take advantage of a needed public improvement by building in the bed of such a project in the hope of securing eventual damages, their ehances of success under existing laws are perhaps greater than would be the case if no rational plan for the future were prepared and made public. But this opportunity for gain is small in comparison with the legitimate gains which accrue to the City as a whole and to private property when a rational plan is prepared and followed in a businesslike way.

In the case of street widening operations, co-operative planning work is needed through the planning board with the street department, the assessors, the city engineer, property owners, and all others interested. Such work usually becomes the subject of public hearings. Preparation of careful plans indicate the costs which are involved, the damages if any may be involved, the betterments which may be expected, whether a levy for such betterments is made or not. No chance can exist for wasteful expense.

The fact must be borne in mind that works of the kind described are for city improvement,—they assist communication, they reduce the cost of installing public utilities, they tend to reduce taxes, and they enhance the value of land. It is with an eye to improvement and to the enhancement of values that improvements of this kind are considered and executed. Under these circumstances if carefully considered plans are earried out, the ehance of working an injustice to property owners is reduced to the lowest possible terms and at the same time the opportunities for redress of a reasonable kind to owners really aggrieved is increased.

#### KEENE SQUARE

Central Square as it exists to-day, combined with Main Street, is one of the finest Civic Centers in the land. The task is to preserve it from injury and to mend its few sears.

To protect the Square :---

1. No buildings should be erected farther forward than the fronts of the present buildings.

2. The height of buildings should not exceed the present general heights.

3. The Elm trees should be preserved and when a tree dies it should be replaced promptly with a sizable new tree of the same kind.

4. No additional monuments, fountains, statues, flag poles or other structures should be erected. No public toilets, even if installed below ground, should be placed here.

5. New buildings erected on the Square should conform to the present rather plain old style architecture of the Square. When old buildings are remodelled within, the present fronts might be retained in order to preserve to that extent the distinction of the Square and consequently to attract trade. Citizens of Keene should be kept informed by photographs and by description of the extraordinary extent to which old fashionedlooking stores, offices, banks and hotels are being built in our largest cities to attract favorable notice and to foster trade and business.

6. Special permits for the construction of exceptionally tall buildings or towers in the Square should not be granted.

7. The use, height, and area restrictions of the Zoning Ordinance should be maintained to safeguard the present value, the future earning power, and the distinguished appearance of the Square.

8. The materials of sidewalks, paths, curb stones, fences, and the design of lights, poles and other street fixtures should harmonize as far as practicable with the old fashioned style of buildings of the Square.

9. The appointments of all buildings should be thoroughly up to date as regards accessibility, good natural and artificial light, ventilation, cleanliness, fire safety, convenience for occupants and for patrons, and attractiveness. To the merchants, hotel keepers and real estate men of Keene who are already abreast of the times, this need hardly be said, but on the other hand there is a lack of appreciation of the fact that a preservation for business reasons of the old fashioned architecture of the Square is also a modern requirement and a real and important financial asset.

To mend the few scars of the Square the following things should be done:—

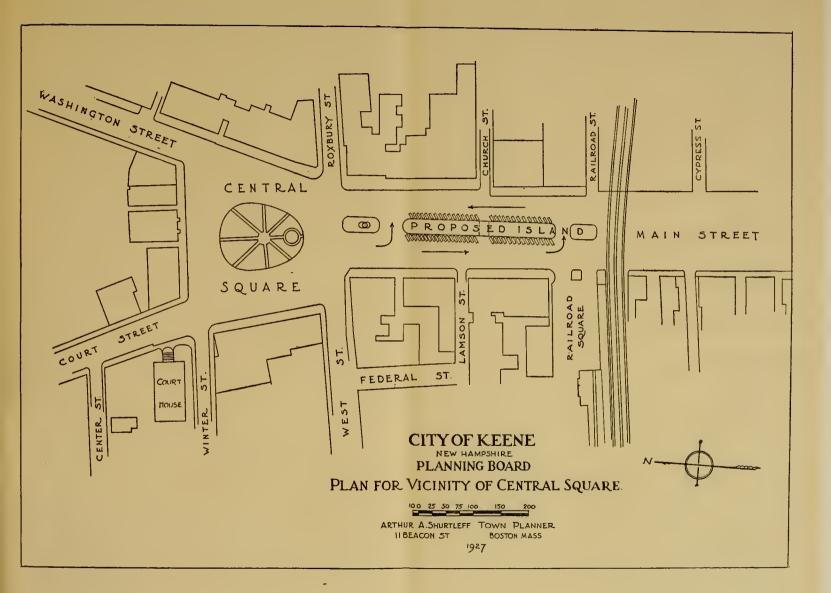
A. Motor vehicles should not be allowed to park against the fence of the Square, thus hiding the attractive central portion of the Square and interfering with good general views of the nearby buildings to those making a circuit of the Square in vehicles or on foot.

B. The broken or bent portions of the present attractive and appropriate fence should be replaced or repaired.

C. An enlargement should be made in the granolithic platform on which the memorial flagstaff stands in order to include the crossing used by pedestrians. See plan opposite this page.

D. Definite parking line curbs for vehicles should be arranged in the center of Main Street between the Square and the Boston & Maine crossing. Such curbs should be set about 20 feet apart to leave an uninterrupted central vista to the Square even when vehicles are parked in great numbers, and to give a raised walk space for pedestrians. This space should be paved preferably with brick and provided with lights on its edges (not along the center). The design of light standards chosen should barmonize with the colonial architecture of the Square.

E. An island of safety should be installed at the throat of the Boston & Maine Railroad parking space to provide a con-



#### ANNUAL REPORT

venient and safe crossing for pedestrians and to make possible a right and left routing for vehicles using this parking space.

## AREA OF LEVEL UPLAND OF KEENE

Because there is a limited amount of high and dry and at the same time comparatively level land in Keene, care should be taken to see that the streets laid out upon it are well placed. This is the land which will be utilized first as the City expands. If the streets upon this ground are not placed with good judgment they will hamper the future development of the City. They should be placed to protect the borders of the river, streams and swamps against unsanitary and unsightly use. They should be placed with consideration of satisfactory approach to the valleys and ridges of the adjacent hills upon which the City will be doubtless forced to climb in distant time when the available level and dry ground area is exhausted.

#### THE LOW RIVER BANKS AND SWAMPS OF KEENE

Streams and swamps are an asset to a city if they are protected against unsanitary and unsightly use. In Boston, to quote a near example, the system of useful and attractive City and Metropolitan parkways is based almost wholly upon the protection of such water and swamp areas. In most American cities the parkway and park systems depend upon the presence of waterways, swamps and marshes which required protection. Keene must take steps soon to realize her assets in Tenant Swamp, Ashuelot River, Beaver Brook and the Branch, or else pay the penalty of costly remedial measures at a later day. The steps which should be taken are these:—

1. Plan a system of useful streets for gradual future construction when needed on the upland between the banks and the growing parts of the City.

2. Adopt this plan through the Planning Board powers and then protect it from violation by a Board of Survey.

3. This plan should permit no future streets to dead-end at the river. It should provide future marginal roadways on

the banks at a level which will ensure the accommodation of suitable sewers which may be needed for dwellings or industrial plants built on the upland side of such future roadways. It should ensure good lot frontages upon such marginal roadways and these roadways should receive the ends of all streets leading toward the low ground.

4. Acquire for park purposes, for sanitary reasons, for reasons of policing, all the narrow (or wide) strips of bank between the edge of the marginal roadway and the water. Under no circumstances should use be made of these banks for dwellings. Encourage the growth of native trees and wild shrubbery on the acquired park-like land.

5. If possible lower the normal level of the stream or pond, thus lowering the ground water adjacent to the landward side of the marginal roadways to render the ground drier for cellars and for the best operation of sewers.

6. Determine the probable future location of bridges on ground most favorable for construction and at points where connections will be needed with the street systems of both sides of the stream.

Programs like the above are being inaugurated and carried out all over the civilized world where streams, rivers and swamps exist near cities and towns. There is nothing singular in the application of such measures to Keene. If such measures are adopted, land near these banks will become much more valuable, land more distant from the banks will gain in value, useful and pleasant roadways will be created gradually, and finally the dangers and the costs ineident to unsanitary and unsightly stream border conditions will be extinguished.

# SET-BACK LINES FOR STREETS OF KEENE

A set-back line along a street represents an agreement on the part of the owners of property and of the eity that the fu-

ture light and air conditions of the street shall not be jeopardized by the act of any abutter who may wish to erect a building nearer the sidewalk than the buildings of his neighbors. Such a set-back line if properly placed, guarantees adequate roadway and sidewalk width in the future for all abutting property.

Property on too-narrow streets gains enormously by the application of set-back lines unless the lot depth are too shallow to accommodate buildings after the restrictions have been put in force.

Set-back lines are most easily applied and most eagerly sought by owners when dwellings or other structures have been set back already with yard or lawn spaces in front, for example Roxbury Street, West Street, and indeed most of the residential streets of Keene. In such cases the advantages to be secured by the restrictions are so great that no difficulty is experienced in securing permanent set-back agreements unless very shallow lots are encountered. In these unusual instances the owners may rightfully ask for damages. In Winchester, Massachusetts, over thirteen miles of highway have been provided with set-back lines without a single instance in which recourse to law has become necessary.

### PARKS

Keene's parks and all other public lands are shown on the map of the city. In general the park areas are well distributed. They will eventually become indispensable to the City for recreative use. At present the small size of the City and the presence near the heart of the City of large areas of vacant land which serve in many respects for public recreation, reduces the intensive and general use which the public parks will supply eventually when the built-up areas are consolidated. Now, however, is the time to secure parks of adequate size while ample unoccupied land of good contour and excellent ground-cover is available for a choice.

I recommend the acquisition for park purposes of a larger acreage of land adjacent to Wheelock and The Ladies Park. These notable forests require more ample ground around them both as a buffer space to separate the pine forests from adjacent private land which is being rapidly developed for residence purposes and also to provide opportunity for kinds of recreation which cannot be enjoyed in the woodlands without destruction of the trees, and without intrusion upon the sylvan quict. Space for baseball and football fields and ample ground for all other outdoor sports should be secured both to protect the woodlands and to supply a want which will become greater as the districts which surround these parks are built up. These parks should be surrounded on all sides by marginal streets which will encourage adjacent private land to develop with houses facing rather than backing upon the park.

Substantial acquisition of land should be made in Tenant Swamp and along the borders of the Ashuelot River, Beaver Brook and the Branch for the strategic reasons given at length on page 345 and 347 and for park and parkway use. The presence of these extensive swamps and water course areas really forces Keene either to become possessed of a system of exceedingly picturesque and useful water parkways and parks, or to pay the heavy toll of cost in dollars and ugliness which a failure to meet these typographical conditions rightly will entail in coming years. In brief the streams and swamps which surround Keene can be regarded both as an unusual civic opportunity and an equally unusual menace to the prosperity of the City. The outcome will be determined by the promptness and by the workmanlike manner with which these low grounds are taken in hand by the City.

I recommended the acquisition of the swamp and stream borders for the above reasons and to provide a notable addition to the attractiveness of Keene as a place of residence, a place of work, and a resort for tourists.

#### LAYOUT OF PARKS

General plans for the internal layout of the larger parks of the City ought to be determined in the near future. This is true of Wheelock Park where a simple system of through roads would be useful and would display the attractiveness of these woodlands to visitors. The present winding roads with their sharp curvatures need modification as they were laid out to accommodate horse-drawn vehicles. When the lines of future roads have been established, the planting of additional trees in this Park and in the other large parks can be arranged without chance of interference from future roadways. I have spoken at length elsewhere in the report about the importance of marginal roads for all these parks, the purpose of such publie ways being to cause adjacent private property to be developed in an orderly way with buildings which face upon the park, thus avoiding the drawbacks incident to rear premises exposed to public land of this kind.

#### TREE PLANTING

Much of the attractiveness of Keene depends upon its large fine trees. Most of the central portion of the City is well planted with street trees but here and there there are notable exceptions. For example, on the south side of West Street from the Colony property westward, no trees have been planted inside the fence lines. If trees were planted here they would increase the pleasantness of the street and the value of adjacent property. An examination of other streets of the City shows the need of similar attention both on the edges of the street and within the margins of private property.

#### SCHOOLS

In general the locations of the schools in Keene are well planned in distribution, but the adjacent playgrounds are usually too small for the use of the great number

of pupils during school hours. After-school-hour-use of these playgrounds will increase as neighboring land is built up more closely with houses. Moreover as time goes on more land will be required for extension of the school buildings. For both reasons the area of these playgrounds should be increased while unoccupied adjacent land still remains available for acquisition. These extensions should be generous if they are to be in keeping with the general modern tendency in this country toward exceeding ample open spaces surrounding schools.

## CEMETERIES

If excellence of upkeep, pleasantness of site and attractiveness of embellishment were the only elements which constitute the excellence of cemeteries, Keene would possess the best. Unfortunately the side and rear boundary lines of the cemeteries of Keene are not satisfactory. In general these boundaries back upon the back premises of dwellings or upon land which is detined to become the rear of private house lots. This relationship is unfortunate for the cemeteries. The incongruity of the proximity of consecrated ground to the most commonplace and private aspect of domestic life is manifest. Moreover under these mutually embarrassing relations the marginal lots of the cemetery are forced to back upon the adjacent private land. Petty trespass is also encouraged.

For these reasons a cemetery, like a park, requires marginal roads for all its boundaries. Such roads automatically lead the dwellings of adjacent lots to face rather than to back upon the consecrated ground. Similarly, the marginal lots of a cemetery under these mutually accommodated relations, present their most attractive aspects towards the adjacent private land. Petty trespass is also restrained and can be met by the customary policing of the City streets.

#### LOT SIZES

A glance at the map of Keene shows an extraordinary variety of lot sizes for the accommodation of dwellings. Very small lots, probably too small, may be seen in the vicinity of Dover Street, and very large deep lots between Carroll Street and Howard Street and elsewhere. As time goes on, unless a useful system of subdividing streets is arranged for the large areas between thoroughfares, the intervening land cannot be utilized for dwelling purposes without running the risk of developing lots in the rears of lots. Lots in the rears of lots are one of the evils which all growing cities are obliged to combat. The evil can be met by an adequate system of subdividing streets.

When a general plan of main thoroughfares has been adopted by the City, the owners of large plots of ground (too small for single lots) should be encouraged to submit plans showing proposed land subdivision. This will enable the City and private owners to ecooperate both with regard to the installation of public utilities and to see that every opportunity is given private land to develop its very best opportunities. In the course of time a plan showing all subdividing streets in the central portion of the City should be provided by cooperation between the Planning Board and the Board of Survey and made a matter of record so that no mutilation of a wisely arranged scheme of streets can take place.

## RAILROAD GRADE CROSSINGS

Obviously in the layout of future streets consideration should be given to the abolishment of grade crossings, either at once or as a gradual program. The planning of local subdividing streets should be arranged to accommodate itself to

the main thoroughfare crossings so that an unnecessary number of costly grade separations will not become necessary. Sites for grade separation should be chosen where the tracks are higher or lower than adjacent land to reduce the cost of bridges or underpasses.

> Respectfully submitted, ARTHUR A. SHURTLEFF.

# WATER WORKS, SEWERS AND DRAINS

#### SUPERINTENDENT

PAUL F. BABBIDGE

Residence, 70 Court St. Office, City Hall Telephone call, 225 Telephone call, 1053

Assistant Superintendent, John A. Denison Residence, Warren Block, Telephone call, 1239-Y

#### ANNUAL REPORT

# ITEMS OF INTEREST

The Keene Water Works were established and have been extended from time to time by authority of a charter from the legislature of New Hampshire, granted July 3, 1861, and amendments thereto dated June 24, 1868.

The first contract was made with the Patent Water and Gas Pipe Co., of New Jersey, September 3, 1868.

Water was let into the system November, 1869.

#### 1872.

Beech Hill reservoir was built and connected with the system.

#### 1882.

The Waring system of sewers was adopted and turned over to the city in 1883.

#### 1886.

The Roxbury supply was brought into the city via Beech Hill.

#### 1890.

The first meters were installed.

#### 1891.

Ten and one-half miles of cement lined pipe were replaced with cast iron. There remains in service (1916) 7,047 feet in Court Street, 400 in Roxbury Street, and 186 in West Street.

#### 1902.

Additional water from Roxbury was brought into the city via South Keene.

#### 1908.

The Board of Water Commissioners was abolished by the City Councils.

#### 1910.

The dam at Echo Lake was rebuilt, raising the water in the lake six feet.

#### 1914.

The meter system was adopted and all services ordered metered.

#### 1917.

Guards maintained at Echo Lake for three months.

#### 1924.

By vote of the City Councils two filters and a storage reservoir were authorized. One filter and reservoir on Beech Hill and one filter at the stone dam.

#### 1925.

The Beech Hill filter and reservoir was completed and water turned into City October 7, increasing the pressure about twenty-five pounds.

An Altitude Valve was placed in the Court Street main thereby eliminating all waste and reducing the pressure in the old cement lined pipe.

The stone dam filter was completed and water turned on December 9th.

#### 1927.

The 12 inch main pipe from the Stone dam to Eastern Avenue was cleaned, about 14,500 ft. and 3,000 ft. of 8 inch, increasing the capacity 700,000 to 800,000 gals. daily.

#### ANNUAL REPORT

# ALTITUDES OF THE LAKES, DAMS AND PIPE LINES OF THE KEENE WATER WORKS

	Feet
Railroad crossing at Main Street,	483
Gauge in water office,	499
West Keene,	505
South Keene,	560
North Keene,	557
Stone dam,	738
Quarry dam,	1,017
Pipe top of Beech Hill,	86 <b>6</b>
Echo Lake,	1,327
Sylvan Lake,	640
Beech Hill reservoir,	597
New reservoir,	698

# SUPERINTENDENT'S REPORT

To His Honor, the Mayor, and City Councils:

Gentlemen:-I herewith submit the fifty-eighth annual report of the Water Department, the forty-fourth annual report of the Sewer Department; the thirtieth annual report of the Drain Department and the thirteenth annual report of the Meter Department for the year ending December 1, 1927.

#### WATER DEPARTMENT SERVICE PIPES 2,740 Reported December 1, 1926, Additions to December 1, 1927, 2,844 Whole number December 1, 1927, FINANCIAL \$184 09 Balance brought forward, 46,929 44 Assessments, 29,366 61 Appropriated, 100 00 Rent. 567 50 Town of Roxbury, Cash, labor and stock, 6,616 32

\$83,763 96

104

#### WATER

Paid out,	\$67,698 06
Office, shop and general repairs,	\$4,160 05
Extensions,	15,499 21
Sewers,	4,741 40
Meters,	5,280 27
Services,	3,705 89

Quarr Stone Stone Beech Beech Pump Hydr Clean Boiler Taxes	xs, ge, Lake, y dam road dam filter, dam road, hill filter, hill road, os, ants and Ga ing pipe, r,	brid	lge and loa	m,	44 190 2,575 1,308 1,123 397 80 1,366 239	<ul> <li>87</li> <li>76</li> <li>55</li> <li>50</li> <li>23</li> <li>35</li> <li>18</li> <li>20</li> <li>45</li> <li>70</li> <li>13</li> <li>77</li> <li>82</li> </ul>		
		,					<b>\$67,6</b> 98	06
	ce in City		asury,				\$16,065	
	sment unpa	id,					2,525	
DIIIS	receivable,	Ţ	WATER L	OAN 192	24		2,188	19
			TERS AND					
1928	September	1,	$41/_4\%$ ,	٠	\$14,000	00		
1929	6.6	"	6.6		14,000	00		
1930	6.6	"	66		14,000	00		
1931	6.6	"	66		14,000	00		
1932	6.6	" "	66		14,000			
1933	- 66	" "	66		14,000	00		
1934	6.6	66	6.6		14,000	00		
1935	6.6	66	6.6		14,000	00		
						\$	3 <b>11</b> 2,000	<b>0</b> 0
						:		

Total bonded Water Works debt,

\$112,000 00

WATER PIPE LAID IN 1927 COURT STREET (BLOW OFF) Stock, \$149 40 Labor, 26 00 \$175 40 PARK AVENUE Stock, \$4,350 60 Labor, 1,365 73 \$5,716 33 STANHOPE STREET Stock, \$621 80 Labor, 213 37 \$835 17 PINEHURST AVENUE Stock, \$1,300 30 Labor, 437 83 \$1,738 13 ARLINGTON AVENUE Stock, \$1,459 40 Labor, . 466 06 \$1,925 46 **ROYAL AVENUE** Stock, \$1,516 00 Labor, 602 15 \$2,118 15 BEECH STREET (ARLINGTON) Stock, \$512 12 Labor, 286 15

\$798 27

ANNUAL REPORT

Stock, Labor,	HARDY COURT	\$98 94	80 50		
				\$193	30
Stock and lab	PERHAM STREET			\$218	30
Stoon and ras	MAIN STREET		*	ψ <b>2</b> 10	00
Stock,		\$243	49		
Labor,		84	00		
				\$327	49
Stock,	JUNE STREET	\$402	28		
Labor,		319			
·		. <u> </u>			
				\$722	03
Steely	GREENWOOD AVENU		90		
Stock, Labor,		\$226 172			
<b>1</b> 40001,					
				\$398	73
~	COURT STREET (E. SURRY				
Stock,		\$228			
Labor,		104	29		
		·		\$332	45
Cost of extens	sion, 1927,	\$15,499	21		
Reported Dec.	. 1, 1926,	387,566	47		
Total cost of	extensions Dec. 1, 1927,		\$	403,065	68
	struction Dec. 1, 1927,			98,148	
Cost of filters	Dec. 1, 1927,			147,372	25
Total cost of	works Dec. 1, 1927,		\$	648,586	33

361

÷

Street	Hyd.	Gate	6″	8″
Court	1		242	
Park Avenue	2	3	24	3000
Stanhope	1	1	566	
Pinehurst Ave	2	2	1200	
Arlington Ave	3	2	1320	
Royal Ave.	2	2	1450	
Beech, Arlington.			490	
Main	*1	1	75	
Hardy Court			100	
June		1	380	
Greenwood Ave.		1	206	
Totals	12	13	6053	3000

# WATER PIPE LAID IN 1927

\*Three way.

# METER DEPARTMENT

Bills paid,		\$5,280 27
Office,	\$400 00	
Reading and billing,	$714 \ 60$	
Shop,	$810 \ 40$	,
General repairs,	876 00	
New Meters,	1,764 34	
Truck,	$714 \ 93$	
		\$5,280 27
Cost of new meters, 1927,	\$1,764 34	
Reported Dec. 1, 1926,	35,079 56	
Cost of meters Dec. 1, 1927,		\$36,843 90
Meters in service Dec. 1, 1927,		2,618

KEENE WATER WORKS

Main and Distribution Pipes in Use December 1, 1927.

	•s	ə	WROUGHT			CAST IRON		PIPE.				0	CEMENT	LINED.	
STREETS.	tantı	loH	IRON.				 °t	•ť	•t	•0	•0		•u	·u	۰۵
	b₹H	nsM	.ni S	4 in.	.ni 0	.ni 8	1 01	ri ST	1i 41	ıi 91	1 42 i	ni 4	isi		19I
Arlington, Ave.	60				1320		:								:
Avon	H				656				•						
Avon to Hart Place	-						:	-							
Adams	60		-	404	-										••••••
Allen Court				437											
Armory	2			1144	340										*******
Appian Way	4			1236											• • • • • • •
Appleton			1614		616								********		
Ashuelot	1			24	1180										
Ashuelot Court	_		200												
Arch	က		1710	34	3260				:						
Bruder	1		• • • • • • • • • • • • • • • • • • •		660										
Bradford	F				2792										
Blake	2			330	888			•							
Barker				524											•
Baker	21		•		1242	1420									
Beaver	4			84	170	2400	:	-							
Brook	1				690										
Beech			- - - - - - - - - - - - -	780						:			•	:	
Beech, Arlington			- - - - - - - - - - - - - - - - - - -		490	:					-			:	
Butler Court				601								-			
Baldwin			•	289			:								
Boston Place	-		4 - - - - - - - - - - - - - - - - - - -												
Blossom					_										
Congress	4			36	541	932				:	-				
Castle			****		715									*****	

ANNUAL REPORT

364								С	IT	Y	C	F	K	E	EI	١E	3												
		.ni 91			490	*													8		•			•			•		
	LINED.	.ni 41			520																								
	CEMENT	.ni 21			6037	•																					•		
ed		.ai ‡																											;
tinu		.ni 42																										:	
-Con		.ni ðl															_												
72		.ni 41															_			-									
1, 192	PIPE.	.ni 21			8407	350																			-				
ber	IRON	.ai 01				120							-																
)ecem	CAST	.ni 8				300										1485									3310	•		2700	
Use December 1, 1927Continued		.ni d	1158		266	52		500	3088	910	249			350	1080			1505		1400			212			625	5665		200
es in		.ni ‡	,	450	452	241	420		60	12	1562	684	575			36	865	24	689	20	400	372		630	80		410		482
istribution Pipes in	WROUGHT	LRON.		_	969													280	225								4		
ribu		loH nsM				-	-1		-	-										F				 				-	<u>.</u>
l Dist	*s	Hydrant	က		18	3			4	1	3	1	-	F	1	679	2	8	Ħ	<b>~</b>					4		6	8	F
Main and D		STREETS.	Carpenter	Chestnut	Court Chase Court	Central Square	Center	Colony Court	Church	Colorado	Carroll	Cottage	Coolidge	City Hall	Crescent	Cross	Dover	Davis	Douglas	Dunbar	Damon Court	Dartmouth	Duffy Court	Edwards	Eastern Avenue	Elliot	Elm	Emerald	Ellis

: 1, 1927Continued
-i
Jecember
e S
- É
1 U
ir
ution Pipes in Use L
d'a
stribution
)is
P
I ain and I
Main

			WROUGHT			CAST	CAST IRON	Ричв.				C	CEMENT	LINED.	
STREETS.	tue	10H	IRON.			·									•
		ue	.αj	.ui	.ui	îu j	ui	ui	ai	ni	ui	.ni	ui S	ui l	ui è
	-	W	7	+	9	8	01	21	÷1	91	54	+	21	-1	)I
Edgewood Avenue					320	640									
Federal	F	Ħ		_	235										
Fairview				1013											
Forest				412	1180		•								
Foster	21					1068									
Fairfield Court		_		225		-							•••••		
Franklin				12	960										
Fowler	-	 		530											
Foundry			392												
Gardner				338											
Greenwood Avenue					306										•
George	4			460	1645										
Gilsum	n.			54	1358										
Greenlawn			540	36											
Grant				630											
Green				460											
Grove	21				50	960									
Gates			695		ł				:						
GIIIID Gurnsev				510	204			••••••							
Greenwood Court			· · · · · ·		145		-	•••••	-						
Hardy Place	-1				495										• •
Harrison	10			24		1138									
High	÷			1820					-						
	en i			09	1880										
			337	24				:	-						• • • • • • • •
Howard Place			190												
Hyde					099	•••••••									

.

ANNUAL REPORT

· 1, 1927Continued
କ୍ରା ।
G
-
December
n Use
11
tion Pipes in U
_
I Distribution
N.
0
D
ain and
Main

								CI	T.	Y	0	H,	K.	EF	SIN	E													
e.	.ni ð1					••••••													•••••		• • • • • • •			* * * * * * * *	******		••••••	••••••	
r Lined.	.ni 41																												
CEMENT	.ni 21							•						• • • • • • • • •					• • • • • • • •						*******			••••••	
	.ni f																												
	.ni +2															•					•								
	.ni di							-							-			:		:		-							
	.ni 41					:			:								:	:		-				3209 4600				2	
PIPE.	.ni 21					:							:					1738						3209					
T IRON	.ni 01													_	916	960		156			:					:	:		•••••
CAST	.ni 8													09				4034						3456					
	.ni d		609	300	2070	425	380	220	924	260	896	850		445		12		3441	327			736		4389	1100		1318	370	QT /
	.ni f				120	1		12				36	36				516	6155		358	140	524	560	116	48	450	36		
WROUGHT	IRON.	1000			:																						230	• • • • • • • • •	
	oloH nsN	a –	:								:			H			-	-	:					4					
	sinsityH	-   I -		7	<u> </u>	1			67		67	1				<b></b>		24						20	5		01		
	Streets.	Hastings Avenue		Hart Place	Island	Jennison	June	Kenworth Avenue	Kelleher	Kingsbury	Knight	Leverett	Linden	Lanison	Laurel	Laurel to Water	Madison	Main	Off Main	Monadnock	Monadnock Court	McKinley	Maple	Niarlboro	Mechanic	Middle	Myrtle	May	Martin

366

#### CITY OF KEENE

Main and Distribution Pipes in Use December 1, 1927.—Continued

								4	Ar	11	U	<b>A</b> .		RI	<u>S</u> F	0	R'	T.											36	7
		.ni 81						•				•			•												•			
11	TINED.	.ni 41		*					•	*		-	-				-	-												
	CEMENT	.ni Sl	-	•					•	* * * * * *	•	-	8 6 7 7 8 8 8 8 8 8 8 8 8 8 8 8 8 8 8 8			•			-	-			-				•	-		
		.ni ł	/	•						•			•				-	-												
		.ni 42		-					•	-		-	-				-	-												
		.ni 81								-						•	-												:	
	-	.ni 41	-	<u>.</u>					_			-	-									:						-		
Drow		.ni 21	-										-								:									
CACT IPON	NONI I	.ni 01		-																			-			-				
C ve	-   2	.ai 8				560							1462	3000											•	1517		1000		
	-	.ai d	400	252	325		1988	462		337	120	60		2487			4000					320		1200	1450		515		490	
	-	.ni 4				1390			384		290	674	48	48	634	805	72		24	320	610	349	415			120	100	24	314	-
WPOUCHT	IRON.	.ni 2				-												450	520	120		• • • • • • • • • • • • • • • • • • •								
-		H neW																									<b>T</b> -1			
	.str	IFIDATA			F	2	-				2	_	60	9	-		9							07	2	6	2	-		
		STRBETS.	Norway Avenue		Ninety-Third	North Lincoln	North	Norton	Oak	Prescott	Page	Pine	Pine Avenue	Park Avenue	Park	Proctor Court	Pearl	Pitcher	Pleasant	Portland	Prospect	Probate	Perham	Pinehurst Ave.	Royal Ave.	Railroad	Railroad Square		Riverton Avenue Roxburv Court	

ANNUAL REPORT

Main and Distribution Pipes in Use December 1, 1927.—(	L, 1927Continued
<b>Distribution Pipes in Use Dec</b>	-
<u> </u>	Dec
<u> </u>	ക
<u> </u>	Us(
<u> </u>	in
<u> </u>	Pipes
<u> </u>	d
<u> </u>	ibutio
<u> </u>	str
Main and L	
Main and	Н
Main	and
M	ain
	A

	.ai	91		200		•						•	•••••	•															
LINED	.u	 ! †•1		190								-																	
CEMENT	.ui	15		400											•••••		•												
Ce		ni ł															•												
	.u	• •?		129																									
	•••	91	-	392												•				•									
	·u	<b>†</b> ]		564																									
PIPE.	.ui	121		2960													:					•••••							
I RON	•ni	01																			-								
CAST	t	1i 8	-										860	1990															
	•	ui c	960	3071	490	1008			362	2296	566	162	066		136	1244	500	2036	255	396			178					890	340
	•	-	9	80	20		595	50	12			:	56		10	36	131	1		424		0	- :	0	0	: : : : : : : : : : : : : : : : : : : :	5		1691
	{	ai 1		H			ഫ	2	• •					60	9	673 T T	÷.			4		470		50	800	4	1255		2
VROUGHT		ni 5	-	<b>H</b>		500		-							152 6		- 669				190	47		20		263 4	125		20
<u> </u>	1	ai 2		-				2					1		_		:					47		50		_	125		
9	Iron.	ns17. ni 2	1 1							60			4 1		_		:					1 47				_	1 125		1 7

368

CITY OF KEENE

nued
ontir
5
Ĭ
~
N)
92
, 1927.
-
er
00
-9
3
0
000
õ
ρ
0
Ĵ.
5
s in
0
ö
Pipe
Pi
H
Ц
0
÷
1
Q,
1
نيه
· 🗖
0
g
Ĥ
3
[ain and
1.
ĩ
R

							A.	NI	JI	JA	L	R	E	PC	R	T												36	9
	•ni ði	0																•		******									49r
LINED.	.ai 41																												520
CEMENT	.ai 21																									-			6437
Ü	.ni ł																	186		-								-	186
	•ui +7																								-				129
	.ai 81					-												:								264		 	656
	.ni †i																		:					-		351		-	5545
PIPE.	<b>.</b> ai 21		*			m .											-			:		•				325	11892	:	28879
r Iron	.ni 01																		:	;		:	:		-	891	252	_	3961
CAST	.ni 8			3696		270	_				2550							5840					-			14255			59700
	•ni (	144	235	3487		3611		260	470	280	30051	639	550	532				1943		340	365	527	181	400	1880	420	24		15097
-	•ui +	12		260	1002	101	408	12	356	690	4524		12	430	-	260			1202	6	654			12	12	684	36		54174 115097 59700  3961 28879 5545
WROUGHT	ιαι ζ					307	-			_					329		923											675	12803
	loH asl			4		T					-		- <u>-</u> :	-	-		:	ົ້າດ				:			-		-		34
*S	Hydrant	10	1	16	-	8		-	01	01	14	T		H				14	2	-	F	27			0		60		381
	Streets.	Off Vernon Wilder Court	Off Woodbury	Washington	Washington Avenue	Water	Wilford	Walker Avenue	Willow	Wilson	Winchester	Wright	Winchester Court	Winter	Wagner	Wells	Wood	West	Woodburn	Wilcox Terrace	Wilber	Wyman Way	Wyman Way Court	Wheelock	Woodbury	Roxbury Main No. 1	Roxbury Main No. 2	Branch Road	Totals

# RECAPITULATION

Wrought iron pipe	12,803 ft.
Cast iron pipe	270,217 ft.
Cement lined pipe	7,428 ft.

290,448 ft.

55 miles, 48 ft. Manholes, 34. Hydrants, 354 public, 28 private.

## NO. AND LOCATION OF FIRE HYDRANTS

No.	Post Flush	n Street	Location
348	D .	Arlingt'n A	ve.North side, near Park ave.
349		4.4	South side, near Linden St.
350	D	6.6	South side, near Beech st.
282	$L^*$	Avon	East side, cor. Norton st.
1	$\mathbf{L}$	Arch	South side, near Dr. Russell's.
221	$\mathbf{L}$	66	South side, opposite Spaulding's.
235	Cn*	66	South side, 200 ft. east of Bradford st.
2	$\mathbf{L}$	Adams	West side, cor. Elliot st.
3	$\mathbf{L}$	66	West side, cor. Gate st.
4	$\mathbf{L}$		West side, cor. Baker st.
5	L	Armory	West side, cor. North st.
246	L		East side, 100 ft. north of Baldwin st.
$\frac{247}{6}$	${f L}{{ m M}*}$	Appleton	North side at brick yard.
0	IVI ·	Appian Way	y South side, between Main and Madi- son sts.
7	L	6.6	South side, opposite Madison st.
8	L	Ashuelot	West side, south of Park st.
308	Ĺ	Bradford	West side, south of H. H. Colony's.
292	Ĺ	Baker	North side, cor. Dartmouth st.
293	Ĩ	"	South side, 400 ft. east of Kelleher st.
9	$\mathbf{L}$	Beaver	South side, opposite Page st.
10	$\mathbf{L}$	66	South side, west of Beaver brook.
12	$\mathbf{L}$	66	North side, east of Beech st.
-13	$\mathbf{L}$	66	North side, west of Grant st.
<b>1</b> 4	L	Beech	East side between Beaver and Rox- bury sts.
15	$\mathbf{M}$	Butler Cour	
242	L	Blake	West side, near no 29.
339	D	66	East side, opposite No. 83.
340	D	Bruder	South side, opposite No. 33.
303	$\mathbf{L}$	Brook	East side, near No. 33.
271	$\mathbf{L}$	Congress	East side, cor. Baker st.
272	$\mathbf{L}$	46	East side, cor. Second st.
273	$\mathbf{L}$	66	East side, cor. Tiffin st.
296	D*	"	East side, cor. Fourth st.
258	L	Crescent	West side, near No. —
	M 4-way	Central Sq.	South side of Park.
17	L L 3-way	66	Northeast side of Park. Northwest side of Park.
$\frac{245}{248}$	L 5-way L	City Hall	Rear of City Hall.
18	L	Church	North side, west cor. Norway ave.
19	L	"	North side, opposite Wells st.
$\frac{10}{20}$	L	4.	South side, east of Gurnsey st.
$\overline{21}$	Ĺ	6.6	South side, opposite Probate st.
22	$\mathbf{L}$	Colorado	West side, north of West st.
23	$\mathbf{L}$	Cottage	North side, east end of street.
	M 3-way	Court	West side, front of Court House.
25	$\mathbf{M}$	66	West side, opposite Vernon st.
	*L-Ludlow.	Cn-Coffin.	M—Matthews. D—Darling.

.

371

,

### NO. AND LOCATION OF FIRE HYDRANTS—Continued

No.	Post	Flush Street	Location					
26	$\mathbf{M}$	66	West side, opposite Mechanic st.					
27	M	66	West side, south cor. School st.					
28	M	66	West side, opposite Cross st.					
$\overline{29}$	L	Court	East side, north cor. High st.					
$\overline{30}$	Ē	"	West side, opposite Forest st.					
31	L	66	West side, north cor. Portland st.					
32	$\overline{\mathbf{L}}$	66	West side, south of Linden st.					
33	L	68	West side, opposite North st.					
34	$\overline{\mathbf{L}}$	66	East side, north of North st.					
35	L	6.6	West side, at glue works.					
36	M	66	West side, at glue works.					
37	L	6.6	West side, near Elm st.					
38	M	< 6	West side, near H. M. Darling's.					
39	L	66	East side, near Levi Allen's.					
234	L	66	West side, near Holman's.					
354	D	66	East side, near Donnelly's.					
40	$\tilde{\mathbf{L}}$	Carpenter	West side, opposite Fowler st.					
278	D	"	West side, near Kingsbury st.					
279	D	6.6	West side, near Church st.					
41	L	Cross	North side, east of Howard st.					
42	$\mathbf{L}$	<i>44</i>	North side, opposite Green st.					
43	L	66	South side, west cor. of Elm st.					
44	$\mathbf{L}$	Castle	North side, opposite Ashuelot st.					
333	D	Carroll	East side, cor. of North st.					
45	$\mathbf{L}$	Carroll	East side, north of High st.					
274	$\mathbf{M}$	66	East side, near Spruce st.					
46	L	Davis	North side, east, cor. of Wilson st.					
253	$\mathbf{M}$	66	North side, at foundry.					
301	$\mathbf{L}$	66	North side, near No. 87.					
47	$\mathbf{L}$	Douglass	West side, north of Roxbury st.					
48	$\mathbf{D}$	Dunbar	North side, west side of shoe shop.					
49	$\mathbf{L}$	6 C	North side, opposite Crossfield st.					
50	$\mathbf{L}$	66	South side, east of Main st.					
<b>239</b>	$\mathbf{M}$	Dover	East side, south of No. 25.					
11	$\mathbf{L}$	66	East side, cor. Beaver st.					
325	$\mathbf{L}$	Ellis	East side, near No. 45.					
51	$\mathbf{L}$	Elm	East side, north of Mechanic st.					
52	$\mathbf{L}$	66	East side, near Union st.					
53	$\mathbf{L}$	66	East side, north cor. of High st.					
54	$\mathbf{L}$	66	East side, opposite Baldwin st.					
55	$\mathbf{L}$	66	East side, south cor. of Spruce st.					
56	$\mathbf{L}$	"	West side, north cor. of North st.					
57	$\mathbf{L}$	66	East side, north of North st.					
215	$\mathbf{L}$	66	North side, opposite ice house.					
266	L	"	East side, near No. 454.					
58	M	Emerald	South side, east cor. of Wilson st.					
59	$\mathbf{M}$	• •	North side, opposite Dunn & Salis-					
	-	44	bury's.					
60	D	"	North side, opposite Ralston st.					
61	$\mathbf{M}$		North side, west of Ralston st.					

.

## NO. AND LOCATION OF FIRE HYDRANTS-Continued

No.	Post F	lush Street	Location
62	D	66	South side, west of Railroad.
63	Ľ	66	East side, in gas works yard.
288		66	South side, near canal.
<u>64</u>	LI J-way	H* Emerald	North side, near master mechanic's.
224	$\mathbf{L}$	Eastern Ave.	East side, north of railroad crossing.
$\frac{224}{225}$	L	eastern Ave.	East side, near house No. 152.
$\frac{225}{226}$	L	6.6	West side, north of house No. 127.
$\frac{220}{227}$	L	66	West side, south of Water st.
$\frac{221}{261}$	L	Edgewood	At the end of line A.
		Federal	West side, south of West st.
	L 3-way	Forest	West side, south of Baldwin st.
$\begin{array}{c} 65\\ 66\end{array}$	L	Franklin	West side, north of Spring st.
326	${}^{ m M}_{ m L}$		West side, near No. 22.
$341 \\ 341$	D	Fairview Foste <b>r</b>	South side near No. 29.
		r oster 44	West side, opposite No. 77.
$\frac{342}{67}$	D L	-	South side, opposite Sullivan st.
68	L	George	North side, west of Beaver brook.
254	Ľ	66	North side, cor. Knight st.
255	L	66	South side, west of N. Lincoln st.
69	L	Gilsum	West side, south cor. North st.
70	L	GIISIIII	West side, north of Washington.
312	Ľ	66	West side, at No. 160.
313	Ľ	66	West side, at No. 202.
314	Ľ	66	West side, opposite Woodbury st.
71	Ĺ	Grove	West side, opposite Myrtle st.
280		"	West side, near Water st.
72	L	Grant	West side, north of Roxbury st.
327	$\overline{L}$	Hardy Pl.	East side, north end of court.
73	M	Harrison	East side, north cor. Church st.
	M 3-way		East side, south of Beaver brook.
75	L	High	South side, east cor. of Carroll st.
76	$\mathbf{L}$	Howard	West side, north cor. High st.
77	$\overline{\mathbf{L}}$	~~~~~~~~~~~~~~~~~~~~~~~~~~~~~~~~~~~~~~~	East side, north of Maple st.
78	$\mathbf{L}$	66	East side, opposite Spruce st.
132	$\overline{\mathbf{L}}$	Hart Pl.	North side, end of place.
79	Ĺ	Island	West side, south of Railroad.
233	$\mathbf{M}$	66	West side, opposite No. 130.
289		6 6	East side, near No. 84.
214	L	Jennison	East side, cor. of Foster st.
80	$\mathbf{L}$	Kelleher	East side, opposite house No. 45.
209	$\mathbf{L}$	66	West side, cor. of Baker st.
264	$\mathbf{L}$	Knight	East side, cor. of Giffin st.
334	D	• 6	West side, north of Giffin st.
267	$\mathbf{L}$	Kenworth Av	e.North side, cor. of Riverton ave.
315	$\mathbf{L}$	Laurel	East side, north of No. 71.
335	D	66	To Water st., west of Carey Factory.
82	$\mathbf{L}$	Lincoln	West side, south of Church st.
83	$\mathbf{L}$	66	West side, south of Church st.

•

\*H—Humphrey

### NO. AND LOCATION OF FIRE HYDRANTS-Continued

No.	Post Fl	ush Street	Location
84	$\mathbf{L}$	66	West side, north cor. of Water st.
85	L	6.6	West side, south of Roxbury st.
86	$\mathbf{L}$	4	East side, south cor. of Beaver st.
146	M	Lincoln	East side, north cor. of Roxbury st.
87	M	Main	West side, south cor. of West st.
	L 3-way	44	East side, south cor. of Church st.
	L 3-way	66	West side, north of Lamson st.
	L 3-way	66	East side, north of Church st.
307	L 3-way	6.6	East side, south of Roxbury st.
89	M	66	West side, north cor. of Railroad sq.
90	M	66	West side, south of railroad.
	D 3-way	66	East side, south cor. of Cypress st.
91	M	66	West side, south cor. of Emerald st.
294		66	East side, cor. Eagle ct.
92	L	66	West side, south cor. Davis st.
93	$\tilde{\mathbf{L}}$	66	East side, south cor. of Marlboro st.
94	Ĺ	66	West side, south cor. Winchester st.
95	M	14	West side, north cor. Appian way.
96	M	44	West side, front of City Hospital.
97	M	66	West side, south of Gates st.
98	M	44	West side, opposite Baker st.
99	M	64	West side, front of E. F. Lane's.
336	D	68	300 ft., near Lane barn.
100		66	West side at Pottery.
101	L	66	East side, opposite No. 621.
102	Ĺ	44	East side, opposite Edgewood.
231	$\cdot \tilde{\mathbf{L}}$	66	
262	Ĺ	66	East side, near No. 661.
263	Ĺ	66	East side, near No. 685. East side, near Swanzey line.
103	Ĺ	Marlboro	South side, east of Main st.
104	Ĺ	44 MIAIIDUIU	
105	Ĺ	**	South side, opposite Grove st. South side, west of Kelleher st.
106	14	н "	South side, east of Beaver brook.
107		H "	South side, west of Baker st.
304	$\mathbf{L}$	££	
108	14	Н "	North side, west of Baker st.
109		H "	North side, east of Baker st. South side, east of Baker st.
210	L	"	East side, at Eastern ave.
277	Ľ	66	East side, near Cole's.
211	$\tilde{\mathbf{L}}$	66	East side, opposite No. 505.
212	Ĺ	66	East side, south of No. 534.
213	Ċ	66	East side, near schoolhouse.
318	$\overset{\circ}{\mathrm{D}}$	66	North side, west of No. 50.
319	D	44	North side, west or No. 50. North side, west corner of Willow st.
320	D	66	North side, west corner of whow st. North side, opposite South st.
321	D	68	South side, west of Dartmouth st.
322	D	**	South side, east of No. 271.
323	D	46	South side, west of Martin st.
$323 \\ 324$	D	61	South side west of No. 419.
110	L	McKinley	South side, east of Park ave.
TIO	Ц	merculey	South Slue, east of Falk ave.

### NO. AND LOCATION OF FIRE HYDRANTS—Continued

No.	Post	Flush Street	Location
111	$\mathbf{L}$	66	West side, south of Russell st.
195	$\mathbf{L}$	66	West side, cor. West st.
112	$\mathbf{M}$	Mechanic	North side, east cor. Pleasant st.
113	м	66	North side, west cor. Elm st.
114	M	Middle	West side, opposite Centre st.
115	M	Myrtle	North side, opposite Foster st.
$110 \\ 116$	M	66	West side, east of Beaver brook.
308	L	Martin	West side, 400 feet south of Marlboro.
286	L L	North	South side, east of No. 186.
$\frac{280}{317}$	L	Ninety-third	East side, south of Church st.
	L	Prescott	West side, south of Marlboro st.
309	L		North gide wort of Colorado st
117		Park Dork Area	North side, west of Colorado st.
118	L	Park Ave.	East side, north of West st.
119	$\mathbf{L}$	66	East side, cor. of Russell st.
120	L	66	East side, north of Russell st.
121	L	66	East side, opposite Arch st.
343	D	66	East side, near cor. of Pinebank St.
344	D		East side, near cor. of Stanhope ave.
122	L	Pearl	West side, north of railroad.
123	L	65	West side, south of Hart place.
124	L	56	West side, at Ash Swamp road.
125	$\mathbf{L}$	66	West side, near turn of road.
$\frac{126}{127}$	L	66	North side, 600 ft. west of schoolhouse.
			South side, west of schoolhouse.
128	Η	Prospect	North side, west of Forest st., near top
000	т	Dago	of hill.
$\frac{236}{285}$	L	Page	West side, near house No. 40.
$\frac{239}{222}$	f L	Dino Arro	East side, near Greenlawn st.
$\frac{222}{223}$		Pine Ave.	East side, near house No. 17.
$\frac{223}{284}$	L D	**	East side, near house No. 45.
$\frac{264}{346}$	D	Dinchungt Ar	East side, north of Park ave.
$340 \\ 347$		rinenurst Av	South side, near Linden St.
351	D	Dovel Ave	South side, near Beech st.
$351 \\ 352$	D	Royal Ave.	South side, 300 ft. west of Park ave.
330	D D	Dulo	South side, 200 ft. west of Linden st.
331	D	Rule	West side, opposite No. 24.
332	L	66	East side, opposite No. 54.
$\frac{354}{260}$	L		East side, south of No. 73.
$200 \\ 291$	L	Ridgew'd Av.	
$\frac{291}{228}$		Russell	West side, near Roosevelt st.
$\frac{228}{129}$	${f L}$	Roosevelt Railroad	West side, cor. of Fairview st.
$125 \\ 130$	D	Kanroau "	North side, west cor. Wells st.
$130 \\ 131$		66	South side, near Wright's meat house.
$131 \\ 133$	$\mathbf{M}$ $\mathbf{M}$	66	South side, east of 93rd st.
$\frac{133}{134}$	· H	66	North side, at Beaver Mills office. Southwest cor. Cheshire chair shop.
134 135	L H	66	West of Cheshire chair shop.
130 $136$		<b>6 6</b>	East of furniture shop.
$130 \\ 137$	H	66	South side of furniture shop.
137 138	L H	Railroad Sq.	South side of furniture shop. South side, west of passenger depot.
190	11	Rambau Sy.	South side, west of passenger deput.

### NO. AND LOCATION OF FIRE HYDRANTS-Continued

No.	Post	Flush	Street	Location
139	$\mathbf{L}$		66	North side, opposite freight depot.
$\hat{1}40$	Ĺ		Ralston	East side, north cor. of Davis st.
141	M		Roxbury	South side, near livery stable.
142	M		66 CE	North side, front of No. 28.
143	M		66	North side, opposite Norway ave.
144	M		66	South side, opposite Franklin st.
145	M		66	North side, east cor. of Beech st.
147	A14	H	6.6	West side, opposite Terrace st.
283	L		66	North side, at No. 394.
243	$\overline{\mathbf{L}}$		Rich'dson Ct.	West side, opposite No. 24.
81	$\mathbf{L}$		River	West side, opposite Leverett st.
256	$\mathbf{L}$		Sullivan	West side, cor. Giffin st.
257	L		66	West side, at Barcomb st.
281	$\mathbf{L}$		66	West side, north of No. 70.
329	$\mathbf{L}$		66	West side, opposite Rule.
148	$\mathbf{L}$		School	East side, north of Winter st.
149	$\mathbf{L}$		66	East side, south of Castle st.
150	$\mathbf{L}$		66	East side, cor. of West st.
151	$\mathbf{L}$		66	East side, opposite Leverett st.
152	$\mathbf{L}$		Spring	North side, west cor. of Towns st.
153	$\mathbf{L}$			North side, east cor. of Brook st.
269	$\mathbf{L}$		6.6	South side, east of Washington st.
154	$\mathbf{L}$		Spruce	North side, east cor. of Forest st.
155	${ m M}$		South	West side, south of Marlboro st.
156	$\mathbf{L}$		Summer	North side, opposite Middle st.
218	$\mathbf{L}$		South Keene	East of iron bridge.
219	$\mathbf{L}$		66	At railroad crossing.
220	$\mathbf{L}$		66	South side, top of hill.
<b>240</b>		У	Swan'y F. Rd.	South side, near Cole's mill.
345	D		Stanhope Av.	South side, 550 ft. from Park ave.
244	$\mathbf{L}$		Terrace	West side, near No. 61.
157	M		Tannery	West side.
158	$\mathbf{L}$		Taylor	North side, east of Towns st.
159	$\mathbf{L}$		Union	North side, east cor. of Green st.
160	$\mathbf{L}$		Valley	West side, south of Church st.
161	D		Vernon	North side, west cor. of Elm st.
337	D		66	North side, cor. Washington st.
338	D		66	North side, cor. Court st.
295	L		off Vernon	Rear Baptist Church.
	L 3-way	y	Victoria	At end of street.
162	M		Washington	East side, north of City Hall.
163	M		66	East side, north cor. of Spring st.
	L		**	West side, north cor. of Mechanic st.
165	L		66 66	East side, north cor. of Beaver st.
166	$\cdot L$		66 66	West side, north cor. of Pine st.
251	L		66	East side, near No. 555.
259	L		44	East side, north of Burdett chair shop.
$252 \\ 167$	L		66	East side, at Concord road.
$\frac{167}{168}$	L		4.6	East side, south of Greenlawn st.
100	$\mathbf{L}$			East side, south cor. of Cottage st.

### NO. AND LOCATION OF FIRE HYDRANTS—Continued

169L"East side, south of Wilford st.170L"East side, south of George st.171L"East side, north of George st.172L"East side, north of George st.173L"East side, north of No. 541.174LWash'g'n Ay.North side, east of Main st.175LWaterSouth side, east of Main st.176L"South side, east of Rains st.177L"South side, east of railroad.179L"South side, east of railroad.180L"South side, cast of railroad.181L"South side, cor, of Russell's factory.179L"South side, cor, of Russell's factory.181L"South side, cor, of Russell's factory.182LWilfordNorth side, near Green's shop.171LWheelockEast side, cor, of Russell st.183LWillowEast side, south of Water st.184MWinterSouth side, opposite Valley st.185LWoodburnEast side, south cor, Linden st.186LWestNorth side, east cor, of Colorado st.187D"North side, east cor, of Ashuelot st.188M"North side, east cor, of Ashuelot st.189M"North side, copposite Tannery place.184MWinterNorth side, east of realiroad.185	No.	Post	Flush	Street	Location
170L"East side, south of Washington ave.171L"East side, north of George st.172L"East side, north of George st.173L"East side, north of No. 541.174LWash'gt'n Av. North side, west cor. of Ellis ct.175L"South side, west cor. of Willow st.176L"South side, west of Grove st.177L"South side, west of railroad.178L3-wayWaterNorth side, east of railroad.179L"South side, top oposite Valley st.180L"South side, opposite Valley st.181L"South side, near Green's shop.177LWhifordNorth side, and of thallroad.179L"South side, opposite Valley st.181L"South side, near Green's shop.171LWhifordNorth side, opposite Valley st.182LWilfordNorth side, opposite Middle st.183LWilfordNorth side, opposite Middle st.184MWinterSouth side, opposite Parham st.185LWeedburnEast side, outh cor. Linden st.185LWeedburnEast side, opposite Parham st.186LWestNorth side, east cor. of Colorado st.187L"North side, west of Parl st.188M"North side, opposite Parl st.189M	169	L		66	East side, south of Wilford st.
171L"East side, north of George st.172L"East side, north of George st.173L"East side, near Morse's.238L"East side, near Morse's.238L"East side, near Morse's.238L"East side, near Morse's.238L"South side, vest cor. of Ellis ct.174LWash'gt'n Av. North side, vest of Grove st.175L"South side, east of railroad.176L"South side, east of railroad.177L"South side, east of railroad.179L"South side, opposite Valley st.181L"South side, cor. of Russell's factory.179L"South side, cor. of Russell st.181L"South side, cor. of Russell st.182LWilfordNorth side, and of the st.183LWillowEast side, south of Water st.184MWinterSouth side, opposite Middle st.185LWoodburnEast side, south cor. Linden st.186L"North side, east cor. of Colorado st.187L"North side, east cor. of Ashuelot st.188M"North side, cor. Wilder st.189M"North side, east cor. of Ashuelot st.184MWinterNorth side, cor. St. James st.185LWoodburnEast side, neat cor. of Ashuelot st				66	East side, south of Washington ave.
172L"East side, north of George st.173L"East side, north of No. 541.174LWash'gt'n Av. North side, west cor. of Ellis ct.175LWater176L"177L"178L3way179L"171L"172L"173L3way174L"175LWater176L"177L"178L3way179L"171South side, east of Russell's factory.172LSouth side, cast of railroad.179L"180L"181L"182LWilford North side, cast of railroad.183LWilford North side, opposite Valley st.184124"185LWillow185LWoodburn185LWoodburn186LWest187L"188M"189M"180L"181L"182LWoodburn183LWilhoh184M185LWoodburn185LWoodburn186LWest187L"188M" <td></td> <td></td> <td></td> <td>66</td> <td></td>				66	
173L"East side, near Morse's.238L"East side, north of No. 541.174LWash'gt'n Av. North side, west cor. of Ellis ct.175LWaterSouth side, west of Main st.176L"South side, west of Grove st.177L"South side, east of railroad.178L3.way"287L3.wayWater179L"South side, east of railroad.180L"South side, coposite Valley st.181L"South side, cop of nill.182LWilfordNorth side, near Green's shop.217LWheelockEast side. south of Water st.230LWillowEast side. South of Water st.231L"WillowEast side, south or. Linden st.232L"East side, opposite Middle st.233LWoodburnEast side, south cor. Linden st.234L"North side.235D3-way"236LWestNorth side.237L"North side.238M"North side.239L""230LWillow231WestSouth side, cor. St. James st.232L""234L"235D3-way236LWest237D" <tr< td=""><td></td><td></td><td></td><td>66</td><td></td></tr<>				66	
238L"East side, north of No. 541.174LWaterNorth side, west cor. of Ellis ct.175LWaterSouth side, east of Main st.176L"South side, west cor. of Willow st.177L"South side, east of Russell's factory.178L3-way"South side, east of railroad.179L"South side, east of railroad.179L"South side, cast of railroad.180L"South side, opposite Valley st.181L"South side, cor. of Russell's factory.182LWilfordNorth side, near Green's shop.171LWheelockEast side. cor. of Russell st.183LWillowEast side. 300 ft. north of Mather st.294L"West side, 300 ft. north of Water st.205LWoodburnEast side, cor. St. James st.185LWoodburnEast side, cor. Of Clorado st.275D3-way"South side, east cor. of Colorado st.276P"North side, east cor. of Ashuelot st.188M"North side, opposite Perham st.189M"North side, opposite Pearl st.189M"North side, opposite Pearl st.180L"North side, opposite Pearl st.181L"North side, opposite Pearl st.182L"North side, opposite Pearl st.<				66	
174LWash'gt'n Av. North side, west cor. of Ellis ct.175LWaterSouth side, east of Main st.176L"South side, west cor. of Willow st.177L"South side, west of Grove st.178L 3-way"South side, east of railroad.179L"South side, east of railroad.179L"South side, east of railroad.180L"South side, opposite Valley st.181L"South side, opposite Valley st.182LWilford183LWillow183LWillow183LWillow184M185LWoodburn185LWoodburn186LWest187L"South side, opposite Perham st.188M"North side, east cor. of Clorado st.276P"North side, east cor. of Clorado st.277D3-way"South side, opposite Perham st.186LWestNorth side, east cor. of Island st.187L"North side, east cor. of Island st.188M"North side, east cor. of Island st.190L"North side, opposite Parl st.191L"North side, opposite Tamery place.192"North side, opposite Tamery place.193L"North side, opposite Madison st.194L"North side, opposite Madison st.195L"North side, opposite Madison st.194L <td></td> <td></td> <td></td> <td>66</td> <td></td>				66	
175LWaterSouth side, east of Main st.176L"South side, west of Grove st.177L"South side, west of Grove st.178L3-way"South side, east of railroad.179L"South side, east of railroad.180L"South side, east of railroad.180L"South side, east of railroad.181L"South side, east of railroad.182LWilfordNorth side, near Green's shop.217LWheelockEast side, cor. of Russell st.183LWillowEast side, south of Water st.229L"West side, 300 ft. north of Marlboro st.230LWillerWest side, opposite Midle st.184MWinterSouth side, cor. St. James st.185LWeodburnEast side, cor. Of Lolorado st.275D3-way"South side, west of St. James st.187L"North side, west of bridge.190L"North side, opposite Pearl st.190L"North side, opposite Pearl st.191L"North side, opposite Parl st.193L"North side, opposite Parl st.194L"North side, opposite Parl st.193L"North side, opposite Mailson st.194L"North side, opposite Mailson st.195L"North sid				Wash'gt'n Av.	
176L"South side, west cor. of Willow st.177L"South side, east of Grove st.178L3-wayWaterNorth side, east of Russell's factory.287L3-wayWaterNorth side, east of railroad.179L"South side, opposite Valley st.180L"South side, opposite Valley st.181L"South side, cor. of Russell st.182LWilfordNorth side, near Green's shop.171LWheelockEast side, cor. of Russell st.183LWillowEast side, south of Water st.290L"West side, 300 ft. north of Marlboro st.291L"West side, opposite Middle st.184MWinterSouth side, opposite Perham st.185LWoodburnEast side, south cor. Linden st.292L"South side, cor. St. James st.186LWestNorth side, east cor. of Colorado st.187L"North side, west of Pearl st.188M"North side, west of Pearl st.190L"South side, opposite Parl st.191L"North side, opposite C. P. Pitcher's.193M"North side, opposite Parl st.194L"North side, opposite Maison st.195M"North side, opposite Maison st.196M"North side, opposite Maison st.1					
177L"South side, west of Grove st.178L3-wayWaterNorth side, east of railroad.179L"South side, east of railroad.179L"South side, east of railroad.180L"South side, cor. of railroad.181L"South side, cor. of Russell st.182LWilfordNorth side, and Green's shop.171LWheelockEast side, cor. of Russell st.183LWillowEast side, 200 ft. north of Marlboro st.203L"West side, 300 ft. north of Water st.184MWinterSouth side, opposite Middle st.185LWoodburnEast side, cor. St. James st.186LWestNorth side.275D3-way"188M"North side, cor. St. James st.187L"North side, cor. Of Colorado st.276P"North side, west of Pearl st.190L"North side, west of Pearl st.191L"North side, opposite Tannery place.193L"North side, opposite Tannery place.194L"North side, opposite Tannery place.195L"North side, opposite Tannery place.196"North side, opposite Tannery place.197D"North side, opposite Midison st.198MWinchesterNorth side, opposite Midison st.					
178 L 3-way"South side, east of Russell's factory.287 L 3-wayWaterNorth side, east of railroad.179L"179L"180L"181L"182LWilford183LWilford184M185LWilford186L"187LWheelock188LWilford189LWilford181L"182Wilford183LWilford184M184M185L185L186L186L187West186L187West188M189M180"181North side, cor. St. James st.182North side, cor. St. James st.183M184M185M186L187L188M189M190L191L192Youth side, west of St. James st.193M194L195North side, opposite Pearl st.196M197North side, opposite C. P. Pitcher's.198M199M199M199M199M <tr< td=""><td></td><td></td><td></td><td>66</td><td>South side, west of Grove st.</td></tr<>				66	South side, west of Grove st.
287L3-wayWaterNorth side, east of railroad.179L"South side, east of railroad.180L"South side, opposite Valley st.181L"South side, opposite Valley st.181L"South side, near Green's shop.217LWilfordNorth side, opposite Valley st.183LWillowEast side, cor. of Russell st.183LWillowEast side, south of Water st.290L"West side, 200 ft. north of Marlboro st.230LWillowEast side, south cor. Linden st.184MWinterSouth side, opposite Middle st.185LWoodburnEast side, south cor. Linden st.186LWestNorth side, cor. St. James st.187L"North side, east cor. of Colorado st.188M"North side, east cor. of Island st.198M"North side, west of bridge.199L"North side, opposite Pearl st.191L"North side, opposite Tannery place.192L"North side, opposite Tannery place.193M"North side, opposite Tannery place.194L"North side, opposite Tannery place.195M"North side, opposite Winchester ct.196M"North side, opposite Winchester ct.197D"North side, opposite Winchester ct.			v	66	
179L"South side, east of railroad.180L"South side, opposite Valley st.181L"South side, opposite Valley st.181L"South side, near Green's shop.217LWheelockEast side, cor. of Russell st.183LWillowEast side, 200 ft. north of Marlboro st.230L"West side, 200 ft. north of Marlboro st.231LWilberWest side, 200 ft. north of Water st.184MWinterSouth side, opposite Middle st.185LWoodburnEast side, south cor. Linden st.232L"East side, opposite Perham st.185LWestNorth side.275D3-way"187L"North side, cor. St. James st.187L"North side, cor. St. James st.188M"North side, cor. of Ashuelot st.199M"North side, west cor. of Ashuelot st.190L"North side, opposite Pearl st.191L"North side, opposite Tamery place.192L"North side, opposite Foster's house.193M"North side, opposite Foster's house.194L"North side, opposite Tamery place.195M"North side, opposite Tamery place.196M"North side, opposite Tamery place.197D"North side, opposite				Water	
180L"South side, opposite Valley st.181L"South side, top of hill.182LWilfordNorth side, near Green's shop.217LWheelockEast side, cor. of Russell st.183LWillowEast side, south of Water st.229L"West side, 200 ft. north of Marlboro st.230LWilberWest side, 300 ft. north of Water st.184MWinterSouth side, opposite Middle st.185LWoodburnEast side, cor. St. James st.186LWestNorth side.275D3-way"187L"North side, cor. St. James st.188M"North side, cor. Of Colorado st.276P"North side, west of St. James st.189M"North side, west cor. of Island st.190L"North side, opposite Pearl st.191L"North side, opposite Tannery place.192L"North side, opposite Tannery place.193M"North side, opposite Madison st.194L"North side, opposite Madison st.195M"North side, opposite Madison st.196M"North side, opposite Madison st.197D"North side, opposite Madison st.198M"North side, opposite Madison st.199M"North side, opposite Madison st. <td></td> <td></td> <td>J.,</td> <td></td> <td></td>			J.,		
181L"South side, top of hill.182LWilfordNorth side, near Green's shop.217LWheelockEast side, cor. of Russell st.183LWillowEast side, south of Water st.229L"West side, 200 ft. north of Marlboro st.230LWilberWest side, 300 ft. north of Marlboro st.231LWilberWest side, 300 ft. north of Marlboro st.232L"West side, opposite Middle st.184MWinterSouth side, opposite Perham st.185LWoodburnEast side, opposite Perham st.232L"South side, cor. St. James st.185LWestNorth side, cor. of Colorado st.275D3-way"South side, cor. of Island st.186L"North side, east cor. of Colorado st.187L"North side, west of St. James st.188M"North side, west of Pearl st.190L"North side, opposite Pearl st.191L"North side, opposite C. P. Pitcher's.192L"North side, opposite Tannery place.193L"North side, opposite Madison st.194L"North side, opposite Winchester ct.195D""196M"North side, opposite Winchester ct.197D"North side, opposite Winchester ct.198M <td></td> <td></td> <td></td> <td>66</td> <td></td>				66	
182LWilfordNorth side, near Green's shop.217LWheelockEast side, cor. of Russell st.183LWillowEast side, cor. of Russell st.183LWillowEast side, cor. of Russell st.229L"West side, 200 ft. north of Marlboro st.230LWillerWest side, 300 ft. north of Marlboro st.184MWinterSouth side, opposite Middle st.185LWoodburnEast side, south cor. Linden st.232L"East side, cor. St. James st.186LWest275D3-way275D3-way187L"North side, cor. St. James st.188M"North side, cor. Of Colorado st.276P"North side, east cor. of Colorado st.276P"North side, east cor. of Ashuelot st.190L"North side, west cor. of Island st.191L"North side, west of bridge.192L"North side, opposite C. P. Pitcher's.193L"North side, opposite Tannery place.194L"North side, opposite Madison st.195M"North side, west of railroad.206M"North side, west of railroad.207H"West side, at brick house.208H"West side, at williams farm.209L"West side, south of schoolhouse.203H"West side, near No. 363.204H"West side, near No. 363.				66	
217LWheelock WillowEast side, cor. of Russell st.183LWillowEast side, south of Water st.299L"West side, 200 ft. north of Marlboro st.230LWilberWest side, 200 ft. north of Marlboro st.231LWilberWest side, 300 ft. north of Water st.184MWinterSouth side, opposite Middle st.185LWoodburnEast side, south cor. Linden st.232L"East side, cor. St. James st.186LWestNorth side.275D3-way"188M"North side, east cor. of Colorado st.276P"North side, cor. Wilder st.189M"North side, east cor. of Island st.190L"North side, west of bridge.191L"North side, opposite Pearl st.193L"North side, opposite Tannery place.194L"North side, opposite Tannery place.195M"North side, opposite Madison st.196M"North side, opposite Madison st.197D"North side, opposite Winchester ct.202H"West side, acut of schoolhouse.203H"Worth side, opposite Winchester ct.204H"East side, at williams farm.205L""206H"East side, at williams farm.				Wilford	
183LWillowEast side, south of Water st.230L"West side, 200 ft. north of Marlboro st.230LWilberWest side, 300 ft. north of Marlboro st.231LWilberWest side, 300 ft. north of Water st.184MWinterSouth side, opposite Middle st.185LWoodburnEast side, south cor. Linden st.232L"East side, opposite Perham st.186LWestNorth side.275D3-way"South side, cor. St. James st.187L"North side, west of St. James st.188M"North side, cor. Wilder st.189M"North side, east cor. of Colorado st.276P"North side, west of bridge.190L"North side, west cor. of Island st.191L"North side, west of bridge.192L"North side, opposite C. P. Pitcher's.193L"North side, opposite Tannery place.194L"North side, opposite Madison st.195M"North side, opposite Madison st.196M"North side, opposite Madison st.197D"North side, opposite Winchester ct.202H"West side, near No. 460.204H"East side, near No. 460.205L"West side, at brick house.206H"East side, at brick house.207L"West side, near No. 335.208L"West side, near No. 363.300 <td></td> <td></td> <td></td> <td></td> <td></td>					
229L"West side, 200 ft. north of Marlboro st.230LWilberWest side, 300 ft. north of Water st.184MWinterSouth side, opposite Middle st.185LWoodburnEast side, south cor. Linden st.232L"East side, opposite Perham st.186LWestNorth side.275D3-way"South side, cor. St. James st.187L"North side, east cor. of Colorado st.276P"North side, cor. Wilder st.189M"North side, east cor. of Ashuelot st.190L"South side, west of bridge.191L"North side, opposite Pearl st.193L"North side, opposite C. P. Pitcher's.194L"North side, opposite Tannery place.197D"North side, opposite Malison st.198M"North side, opposite Winchester st.199M"North side, opposite Winchester ct.202H"West side, south of schoolhouse.203H"West side, at brick house.204H"East side, at williams farm.205L""206H"East side, near No. 335.208L"West side, near No. 363.300L"West side, near No. 391.					East side, south of Water st.
230LWilberWest side, 300 ft. north of Water st.184MWinterSouth side, opposite Middle st.185LWoodburnEast side, south cor. Linden st.232L"East side, opposite Perham st.233LWestNorth side.234LWestNorth side.235D3-way"South side, cor. St. James st.186LWestNorth side, east cor. of Colorado st.275D3-way"North side, cor. Wilder st.187L"North side, cor. Wilder st.188M"North side, cor. of Ashuelot st.190L"South side, west of bridge.191L"North side, opposite Pearl st.193L"North side, opposite C. P. Pitcher's.194L"North side, opposite Foster's house.195M"North side, opposite Madison st.196M"North side, opposite Madison st.197D"North side, opposite Winchester ct.198MWinchesterNorth side, west of railroad.200M"North side, at brick house.203H"West side, at brick house.204H"East side, at brick house.205L"West side, at brick house.206H"East side, at brick house.207L"West side, near No. 353. <t< td=""><td></td><td></td><td></td><td></td><td></td></t<>					
184MWinterSouth side, opposite Middle st.185LWoodburnEast side, south cor. Linden st.232L"East side, opposite Perham st.186LWestNorth side.275D3-way"South side, cor. St. James st.187L"North side, east cor. of Colorado st.276P"North side, cor. Wilder st.188M"North side, cor. of Colorado st.276P"North side, cor. of Ashuelot st.189M"North side, cor. of Island st.190L"South side, west of bridge.191L"North side, opposite Pearl st.193L"North side, opposite Tannery place.194L"North side, opposite Foster's house.195M"North side, opposite Foster's house.196M"North side, opposite Kadison st.197D"North side, opposite Kadison st.198MWinchesterNorth side, west cor. Wilson st.199M"North side, opposite Winchester ct.202H"West side, at brick house.203H"West side, at brick house.204H"East side, at williams farm.205L"West side, near No. 335.206H"East side, near No. 335.207L"West side, near No. 335.20				Wilher	
185LWoodburnEast side, south cor. Linden st.232L"East side, opposite Perham st.186LWestNorth side.275D3-way"South side, cor. St. James st.187L"North side, west of St. James st.188M"North side, cor. Wilder st.189M"North side, cor. Wilder st.189M"North side, west cor. of Island st.190L"South side, west of bridge.191L"North side, opposite Pearl st.193L"North side, opposite Pearl st.194L"North side, opposite Tannery place.197D"North side, opposite Madison st.198MWinchesterNorth side, opposite Madison st.199M"North side, opposite Madison st.199M"North side, opposite Winchester ct.202H"West side, south of schoolhouse.203H"West side, at brick house.204H"East side, at brick house.205L"West side, anear No. 460.205L"West side, near No. 335.298L"West side, near No. 335.299L"West side, near No. 363.300L"West side, near No. 391.					South side, opposite Middle st.
232L""East side, opposite Perham st.186LWestNorth side.275D3-way"South side, cor. St. James st.187L"North side, west of St. James st.188M"North side, cor. Wilder st.189M"North side, cor. Wilder st.190L"South side, west cor. of Ashuelot st.191L"North side, west of bridge.192L"North side, opposite Pearl st.193L"North side, opposite Tannery place.194L"North side, opposite Tannery place.197D"North side, west of railroad.198MWinchesterNorth side, opposite Winchester ct.199M"North side, opposite Winchester ct.202H"West side, opposite Winchester ct.203H"West side, at brick house.204H"East side, at brick house.205L"West side, at brick house.206H"East side, near No. 365.207L"West side, near No. 335.208L"West side, near No. 363.300L"West side, near No. 391.					
186LWestNorth side.275D3-way"South side, cor. St. James st.187L"North side, west of St. James st.188M"North side, west of St. James st.188M"North side, east cor. of Colorado st.276P"North side, cor. Wilder st.189M"North side, east cor. of Ashuelot st.190L"South side, west cor. of Island st.191L"North side, west of bridge.192L"North side, opposite Pearl st.193L"North side, opposite C. P. Pitcher's.194L"North side, opposite Tannery place.197D"North side, opposite Foster's house.198MWinchesterNorth side, west of railroad.200M"North side, opposite Winchester ct.202H"West side, poposite Winchester ct.203H"West side, at brick house.204H"East side, at brick house.205L"West side, at brick house.206H"East side, at brick house.207L"West side, near No. 335.209L"West side, near No. 363.300L"West side, near No. 391.					
275D3-way"South side, cor. St. James st.187L"North side, west of St. James st.188M"North side, east cor. of Colorado st.276P"North side, cor. Wilder st.189M"North side, cor. Of Ashuelot st.190L"South side, west cor. of Island st.191L"North side, west of bridge.192L"North side, opposite Pearl st.193L"North side, opposite C. P. Pitcher's.194L"North side, opposite Tannery place.197D"North side, opposite Foster's house.198MWinchesterNorth side, west of railroad.200M"North side, south of schoolhouse.203H"West side, at brick house.204H"West side, at brick house.205L"West side, at brick house.206H"West side, south of schoolhouse.207L"West side, near No. 363.208L"West side, near No. 363.209L"West side, near No. 391.				West	
187L"North side, west of St. James st.188M"North side, east cor. of Colorado st.276P"North side, cor. Wilder st.189M"North side, cor. Of Ashuelot st.190L"South side, west cor. of Island st.191L"North side, west of bridge.192L"North side, opposite Pearl st.193L"North side, opposite Pearl st.194L"North side, opposite C. P. Pitcher's.196M"North side, opposite Foster's house.197D"North side, opposite Foster's house.198MWinchesterNorth side, west of railroad.199M"North side, south of schoolhouse.200M"North side, opposite Whitcomb farm.204H"West side, at brick house.205L"West side, at brick house.206H"East side, at Williams farm.297L"West side, near No. 363.299L"West side, near No. 363.300L"West side, near No. 391.			3-way		
188M"North side, east cor. of Colorado st.276P"North side, cor. Wilder st.189M"North side, cor. Wilder st.189M"North side, east cor. of Ashuelot st.190L"South side, west cor. of Island st.191L"North side, opposite Pearl st.192L"North side, opposite Pearl st.193L"North side, opposite C. P. Pitcher's.194L"North side, opposite Tannery place.197D"North side, opposite Foster's house.198MWinchesterNorth side, west of railroad.199M"North side, opposite Winchester ct.200M"North side, opposite Winchester ct.202H"West side, at brick house.203H"West side, at brick house.204H"East side, at Williams farm.205L"West side, south of schoolhouse.206H"East side, near No. 335.299L"West side, near No. 363.300L"West side, near No. 391.			0 11005		
276P"North side, cor. Wilder st.189M"North side, east cor. of Ashuelot st.190L"South side, west cor. of Island st.191L"North side, west of bridge.192L"North side, opposite Pearl st.193L"North side, opposite C. P. Pitcher's.194L"North side, opposite C. P. Pitcher's.196M"North side, opposite Foster's house.197D"North side, opposite Foster's house.198MWinchesterNorth side, west of railroad.199M"North side, west of railroad.200M"North side, opposite Winchester ct.202H"West side, opposite Whitcomb farm.204H"East side, at brick house.205L"West side, at Williams farm.297L"West side, near No. 335.298L"West side, near No. 363.300L"West side, near No. 391.				66	
189M"North side, east cor. of Ashuelot st.190L"South side, west cor. of Island st.191L"North side, west of bridge.192L"North side, opposite Pearl st.193L"North side, opposite C. P. Pitcher's.194L"North side, opposite Tannery place.197D"North side, opposite Foster's house.198MWinchesterNorth side, opposite Madison st.199M"North side, west of railroad.200M"North side, opposite Winchester ct.202H"West side, south of schoolhouse.203H"West side, at brick house.204H"East side, at brick house.205L"West side, south of schoolhouse.206H"East side, at Williams farm.297L"West side, near No. 335.298L"West side, near No. 363.300L"West side, near No. 391.				66	
190L"South side, west cor. of Island st.191L"North side, west of bridge.192L"North side, opposite Pearl st.193L"North side, opposite Pearl st.194L"North side, opposite C. P. Pitcher's.196M"North side, opposite Tannery place.197D"North side, opposite Foster's house.198MWinchesterNorth side, opposite Madison st.199M"North side, west of railroad.200M"North side, opposite Winchester ct.202H"West side, south of schoolhouse.203H"West side, at brick house.204H"East side, at brick house.205L"West side, south of schoolhouse.206H"East side, at Williams farm.297L"West side, near No. 335.298L"West side, near No. 363.300L"West side, near No. 391.				66	
191L"North side, west of bridge.192L"North side, opposite Pearl st.193L"North side, west of Pearl st.194L"North side, opposite C. P. Pitcher's.196M"North side, opposite Tannery place.197D"North side, opposite Foster's house.198MWinchesterNorth side, opposite Madison st.199M"North side, west of railroad.200M"North side, opposite Winchester ct.202H"West side, south of schoolhouse.203H"West side, near No. 460.205L"West side, at brick house.206H"East side, at williams farm.297L"West side, near No. 335.298L"West side, near No. 363.300L"West side, near No. 391.				""	
192L"North side, opposite Pearl st.193L"North side, west of Pearl st.194L"North side, opposite C. P. Pitcher's.196M"North side, opposite Tannery place.197D"North side, opposite Foster's house.198MWinchesterNorth side, opposite Madison st.245L"North side, west cor. Wilson st.199M"North side, west of railroad.200M"North side, opposite Winchester ct.202H"West side, south of schoolhouse.203H"West side, at brick house.204H"East side, at brick house.205L"West side, at brick house.206H"East side, south of schoolhouse.297L"West side, near No. 335.299L"West side, near No. 363.300L"West side, near No. 391.				66	
193L"North side, west of Pearl st.194L"North side, opposite C. P. Pitcher's.196M"North side, opposite Tannery place.197D"North side, opposite Foster's house.198MWinchesterNorth side, opposite Madison st.198M"North side, west cor. Wilson st.199M"North side, west of railroad.200M"North side, opposite Winchester ct.202H"West side, south of schoolhouse.203H"West side, near No. 460.204H"East side, at brick house.205L"West side, south of schoolhouse.206H"East side, at Williams farm.297L"West side, near No. 335.298L"West side, near No. 363.300L"West side, near No. 391.	192			66	
194L"North side, opposite C. P. Pitcher's.196M"North side, opposite Tannery place.197D"North side, opposite Foster's house.198MWinchesterNorth side, opposite Madison st.245L"North side, west cor. Wilson st.199M"North side, west of railroad.200M"North side, opposite Winchester ct.202H"West side, south of schoolhouse.203H"West side, near No. 460.205L"West side, at brick house.206H"East side, at williams farm.297L"West side, south of schoolhouse.298L"West side, near No. 335.299L"West side, near No. 363.300L"West side, near No. 391.	193			66	
196M"North side, opposite Tannery place.197D"North side, opposite Foster's house.198MWinchesterNorth side, opposite Madison st.245L"North side, west cor. Wilson st.199M"North side, west of railroad.200M"North side, opposite Winchester ct.202H"West side, south of schoolhouse.203H"West side, near No. 460.205L"West side, at brick house.206H"East side, at williams farm.297L"West side, south of schoolhouse.298L"West side, near No. 335.299L"West side, near No. 363.300L"West side, near No. 391.	194			"	
197D"North side, opposite Foster's house.198MWinchesterNorth side, opposite Madison st.245L"North side, west cor. Wilson st.199M"North side, west of railroad.200M"North side, opposite Winchester ct.202H"West side, south of schoolhouse.203H"West side, near No. 460.205L"West side, at brick house.206H"East side, at williams farm.297L"West side, south of schoolhouse.298L"West side, near No. 335.299L"West side, near No. 363.300L"West side, near No. 391.	196	$\mathbf{M}$		66	
198MWinchesterNorth side, opposite Madison st.245L"North side, west cor. Wilson st.199M"North side, west of railroad.200M"North side, opposite Winchester ct.202H"West side, south of schoolhouse.203H"West side, near No. 460.204H"East side, at brick house.205L"West side, at williams farm.206H"East side, at williams farm.297L"West side, near No. 335.298L"West side, near No. 363.300L"West side, near No. 391.	197	D		66	
245L"North side, west cor. Wilson st.199M"North side, west of railroad.200M"North side, opposite Winchester ct.202H"West side, south of schoolhouse.203H"West side, opposite Whitcomb farm.204H"East side, near No. 460.205L"West side, at brick house.206H"East side, at Williams farm.297L"West side, south of schoolhouse.298L"West side, near No. 335.299L"West side, near No. 363.300L"West side, near No. 391.		Μ		Winchester	
199M"North side, west of railroad.200M"North side, opposite Winchester ct.202H"West side, south of schoolhouse.203H"West side, opposite Whitcomb farm.204H"East side, near No. 460.205L"West side, at brick house.206H"East side, at Williams farm.297L"West side, south of schoolhouse.298L"West side, near No. 335.299L"West side, near No. 363.300L"West side, near No. 391.		$\mathbf{L}$			
200M"North side, opposite Winchester ct.202H"West side, south of schoolhouse.203H"West side, opposite Whitcomb farm.204H"East side, near No. 460.205L"West side, at brick house.206H"East side, at Williams farm.297L"West side, south of schoolhouse.298L"West side, near No. 335.299L"West side, near No. 363.300L"West side, near No. 391.		M		6 <b>6</b>	
202H"West side, south of schoolhouse.203H"West side, opposite Whitcomb farm.204H"East side, near No. 460.205L"West side, at brick house.206H"East side, at williams farm.297L"West side, south of schoolhouse.298L"West side, near No. 335.299L"West side, near No. 363.300L"West side, near No. 391.		Μ			North side, opposite Winchester ct.
203H"West side, opposite Whitcomb farm.204H"East side, near No. 460.205L"West side, at brick house.206H"East side, at Williams farm.297L"West side, south of schoolhouse.298L"West side, near No. 335.299L"West side, near No. 363.300L"West side, near No. 391.	202		H	66	West side, south of schoolhouse.
205L"West side, at brick house.206H"East side, at Williams farm.297L"West side, south of schoolhouse.298L"West side, near No. 335.299L"West side, near No. 363.300L"West side, near No. 391.			$\mathbf{H}$	66	
206H"East side, at Williams farm.297L"West side, south of schoolhouse.298L"West side, near No. 335.299L"West side, near No. 363.300L"West side, near No. 391.			H		
297L"West side, south of schoolhouse.298L"West side, near No. 335.299L"West side, near No. 363.300L"West side, near No. 391.		$\mathbf{L}$			
298       L       "       West side, near No. 335.         299       L       "       West side, near No. 363.         300       L       "       West side, near No. 391.			H		
299         L         "         West side, near No. 363.           300         L         "         West side, near No. 391.					
300 L " West side, near No. 391.					
·					
207 <b>H</b> " East side, Hamblett old place.		$\mathbf{L}$			
	207		H	**	East side, Hamblett old place.

.

	NO. A	ND LOCATION OF	F FIRE HYDRANTS—Continued.
No.	Post 1	Flush Street	Location
208	$\mathbf{L}$	Wilson	West side, south of Davis st.
237	$\mathbf{L}$	66	East side, near Commercial st.
<b>216</b>	$\mathbf{L}$	Wyman Way	North side, east cor. of Hyde st.
311	L 3-way	66	North side, opposite No. 28.
241	$\mathbf{L}$	Wilder	East side, north of M. O. Spaulding's.
268	$\mathbf{L}$	Walker Ave.	West side, cor. Greenwood ave.
270	$\mathbf{L}$	Winch't'r Ct.	At south end of court.
290	$\mathbf{L}$	Woodbury	North side, opposite No. 22.
310	$\mathbf{L}$	66	North side, opposite No. 46.
302	$\mathbf{E}^{*}$	Wilcox Ter.	East side at end of street.
328	L	Wright	North side.

\*Eddy

PRIVATE HYDRANTS IN USE DECEMBER 4, 1927

- 1 L Faulkner & Colony, northeast corner of mill.
- 2 L Faulkner & Colony, southeast corner of mill.
- 3 L Faulkner & Colony, southwest corner of office.
- 10 C Faulkner & Colony, south of dye house.
- 4 L Faulkner & Colony, northwest corner of mill.
- 11 C Faulkner & Colony, northwest corner of boiler house.
- 13 C Faulkner & Colony, west of coal shed.
- 5 L J. P. Rust, south side Water street, east of mill.
- 6 L J. P. Rust, east side of mill, half-way of mill.
- 7 L J. P. Rust, southeast corner of dry house.
- 8 L J. P. Rust, west side of mill, half way of mill.
- 9 L Fowler's Mill, south side of mill, east of boiler house.
- 12 L Keene Gas & Electric Co., Ralston St., S. E. corner of lot.
- 14 L B. & M. R. R., N. of main line R. R., near machine shop.
- 15 L B. & M. R. R., near turntable, B. & M. R. R.
- 16 L F. B. Pierce Co., at mill.
- 17 L Burdett Chair Co., rear of mill.
- 18 L Impervious Package Co., at sawmill, Pearl street.
- 19 L Beaver Mills, in yard south of mills.
- 20 L Beaver Mills, in yard, south of mills.
- 21 H B. & M. R. R., near office.
- 22 L B. & M. R. R., south of blacksmith shop.
- 23 L Keene Mica Co., west side Ralston St., south of shop.
- 24 L B. & M. R. R., north of main office.
- 25 K 3-way, McElwain, north end of shop.
- 26 K 3-way, McElwain, south of shop.
- 27 L 3-way, Sprague & Carleton, east of shop.
- 28 D 2-way, Rear of high school.

## RECAPITULATION OF HYDRANTS, 1927

Matthews post, 4-way	1
Matthews post, 3-way	<b>2</b>
Matthews post, 2-way	50
Ludlow post, 3-way	15
Ludlow post, 2-way	229
Darling post, 3-way	4
Darling post, 2-way	41
Eddy post, 2-way	1
Humphrey flush, 2-way	8
Coffin post, 2-way	1
Humphrey post, 2-way	2
Total public hydrants	354
Total private hydrants	28
Total number of hydrants in use December 1	382

Ţ

### SEWER DEPARTMENT

Reported Dec. 1, 1926,	2,	329		
Additions to Dec. 1, 1927,		41		
Whole number Dec. 1, 1927,			2,	370
PAID OUT				
Bills paid,			\$4,741	40
Office,	\$600	00		
Services,	1,282			
Yard,	150			
General repairs,	1,393			
Trucks,	400			
New sewers,	915	88	+ 1 = 1 =	4.0
			\$4,741	40
SEWER PIPE LAID IN	N 1927			
HIGH STREET		~ .		
Stock,	\$18			
Labor,	25	00		
			ቀ49	0.4
HARDY COURT			\$43	04
Stock,	\$24	38		
Labor,	43	35		
	<u></u>	<u> </u>		
			\$67	73
JUNE STREET Stock,	\$85	70		
Labor,	φο <i>3</i> 144			
Labor,		40		
			\$230	23
GREENWOOD AVENU	JE		4200	
Stock,	\$25			
Labor,	47	05		
			1	0.0
			\$72	89

381

\$72 89

.

382	CITY OF KEENE				
64 - 1	MAIN STREET				
Stock,		\$114	20		
Labor,		210	00		
				\$324	20
Stool	CHARLES STREET		= 0		
<i>'</i>		\$32	50		
Labor,		49	85		
				1.0.0	_
	NODTHI STUDIAT			\$82	35
Stock,	NORTH SIREET	\$27	94		
Labor,			70		
7		00	10	\$94	64
			-	\$915	88
Cost of new sew	ers, 1927,	\$915	88	1.1.0	20
Reported Dec, 1,	1926,	141,985			
Total cost of new	MAIN STREET oek, oek, abor, NORTH STREET oek,				63

#### SEWER PIPE LAID IN 1927 8'' 6'' Street M. H. $10^{\prime\prime}$ High ..... 50Hardy Ct. 100 June 364Greenwood Ave. .. 115 Main ..... 1 200 Charles ..... 98 North ..... 106833 1 200.

383

## KEENE SEWERS

# Mains and Laterals in Use December 1, 1927

	13.6									
STREET	<b>M</b> .	н.	Tank	6 in.		8 in.	10 in.	12 in.	15 in.	18 in.
Adams				152	28		1	1	1	
Adams Court				21	14		1	1		
Appian Way			1	13:	25		1			
Armory				170						
Appleton					58					
Ashuelot		3		1			1741			•••••
Ashuelot Court		0			14	•••••••••••				
Appleton						400		1	 	
Blossom			•••••		35	1 100	1			
Barker	[ ]			_L.c. 	טנ	512		1		
Daldwin				  0	50			1	1	
Baldwin		4		1			1005			
Baker	1	_					1	1	1	
Beaver			3	21						
Beech					60					
Brook		2		6	05			750		
Butler Court		4							1085	
Blake					31					
Boston Place					00					
Bruder					35					
Charles	]		]		98		.]	]	]	
Chase Place	Į			1	28					
Congress	1	4		4	50	525	608			
Crescent	ł			6	00					
Castle				21	72		1	1		
Colorado			1	93			514			
Carpenter					95					
Carroll	1	1	1	19			1			
Central Square	{	- 3			80					
Centre		0	1		70		1 -00			
Church		3				850	)			
Chestnut	1			1	65					
City Hall	 	•••••	1		12		1			
			1 4		40					
Coolidge		2					err			
Court	l,						1	1	1	
Cross	····	••••								
Clark's block	1		1		85					
Crossfield	1	• • • • •		1	06		. <b>j</b>		ļ	
Cottage	<b>[</b>	••••		-	60					
Dartmouth	J				50	· · · · · · · · · · · ·	. <b>J</b>	]	]	
Duffy Court	<b>[</b>	•••••		20			1			
Damon Court					00		J			
Davis		3		18				[ 1400		
Douglass	}		1	108						
Dover					80					
Dunbar	1	1	1	11	12	]				
Edgewood, Main	ľ	7		ľ			200	2250		
Eastern Avenue	1			8	11		1	1		

.

	136	11	The start	6 1 1	0 1	10 -	10 1-	115 -	110 :
STREET	M.	н.	Tank	6 in. ]	8 in.	10 in.	12 in.	15 in.	18 m.
Edwards				441		[	[		[
Elliot			1		1	1		.]	
Ellis Court				300				[	[
Elm	1	2		3600		135	]	]	]
Emerald		1		1089		]	]	]	
Edgewood Avenue		1		275	]	650			
Federal	İ			85	İ	İ	į	İ	İ
Foundry	1			585					
Fairview	Í			534	516	Í	1		
Fairfield Court	1			220	1			1	
Forest				1354					
Franklin			1	960	1			1	1
Fowler			_	262		1		1	1
Foster	1	••••		600				1	1
George		5		1465				1	
George to Giffin		Ŭ		94					1
Gardner.		- 1		194					1
Gates				185	1		1	1	
Gilsum	1			2297	]		1		1
Grant		····	1	842			}	<u></u>	1
Grant	•••••	····	-	450		• • • • • • • • • • • •			{
Green									
Greenlawn	i i			350					
Grove		••••	1	895	[	[	[	[·····	[
Gurnsey	J			452		0.50			
Greenwood Avenue		1		195	350	250			
Greenwood Court				130					
Hardy Place		····]		464		]	]	]	]
Hooper				548					
Hart Place				300					
Harrison		4						560	
High			3	1588					
Howard		1		<b>1</b> 199		314			
Howard Court		]		218					
Howard Place		]		200					
Hyde		[	(	430					
Island		3	İ	1506	1000				
Jennison	, 			188					
June				364					
Kenworth Avenue		1		50		180		1040	
Kelleher		3							
Kingsbury			ĺ	416					
Lamson		1		285					••••
Lincoln			2	1990				•••••	
Leverett			-	286	360				
Laurel		5		-00		1150			
May		1		370		1100	•••••	•••••	• • • • • • • • • •
Main	-	10	5	7360	1619	440	1022		
Marlboro		201	1	4654	2953	110	1022		
Off Marlboro	4		-	200	2000			•••••	
		••••]•		2001		••••••	•••••	•••••	******* **

,

STREET	M.	H.	Tank	6	in.	8	in.	10 in.	12 in.	15 in.	18 in.
Maple					426			<u> </u>			
Mechanic		1	1	1	450		320				
Middle	1		1		325	;		1	1		
Monadnock				ť –	570	Í		1			
Monadnock Court				1	142	1		1	1		
Myrtle				İ –	620	İ.,			İ		
Mystic				1	200	1		1			
McKinley		1		1	356	5) -	750	1			
Martin					720			1			
Norway Avenue				i	-317	1					
Ninety-third					170	1					
North	]		]	.)	1741	1.					
North Lincoln	Í	1	1	1	815	5 <u>].</u> .				[	1
Norton	İ	2				ĺ.,		500			
Nelson					250	1					
Oak			1		505				.]		
					330			. [	.[	[	[
Proctor Court	]			.]	494	1		.]	.]	]	
Park					672						
Page	<b>[.</b>		1		<b>1</b> 232	1			. [		
Pine					510	1.0.0					
Pine Avenue		••••			1024		600	l			
Pleasant	j		]		480		· · · · · · · ·	.]	.]	]	
Probate	[				726		• • • • • • • •	. [	. [	[	[
Prospect		••••	] 1	Ľ	710						
Portland	1				168		350				
Park Avenue		2			1072	2	454	1506	5[	0.000	
Pearl	Į	8								3838	
Reservoir	.[				425		69(	. [	. [		
Russell		1			873		630 <b>1230</b>		. <b>]</b>	. [	·]
River	Ļ	T	 1	- I	445		1230	′	. <b> </b>	<b> </b>	1
Richardson Court		• • • • •			800		<b></b> .	•   • • • • • • • • •			•   • • • • • • • • • • •
Railroad	•   • • • • •	• • • • •	] ]	4	<b>1160</b>	1.1.1	• • • • • • • •	•			
Railroad Square	.	2		·	350			•   • • • • • • • • •	680		
Ralston	Į –	4			3029		800		· {	1	1
Roxbury	-	4	4	-	42		000	יןייי	.	. [	
Roosevelt				1	300	- 1	• • • • • • • •				•   • • • • • • • • • • • •
Roxbury Court		1		4	490		•••••	48'	·   · · · · · · · · · · · · · · · · · ·	. [	
Riverton Avenue		1 1	•	•	362			. 10	•	•	
Ridgewood Avenue		1	•		170						•
Speaker Sullivan				· {	2100			•			
Sturtevant			. [	··	206			•   • • • • • • • • • •		1	1
School			1	i	1720		•••••	•	}		
South	5 - C		1 -		506					1	
Spring			1	i	745						
Spruce		3		1	483	1.1.1	917	7		1	
Summer				1	69(						
St. James	1		1 1	Lİ –	270						.j
	1		1						•		

Mains and Laterals in Use December 1, 1927.—Continued.

STREET	M. H.	Tank	6 in.	8 in.	10 in.	12 in.	15 in.	18 in.		
Taylor		1	500							
Tiffin			178							
Terrace		1	825		[					
Towns			<b>1</b> 90]							
Union		2	740							
Valley		1	1050							
Vernon	2	1	133		387					
Victoria	2		782	190						
Wilford			500							
Washington	5	1	6600							
Washington Avenue		Í	520		Íí					
Water	2	2	3343	665						
West	17	1	3015	· 	775	1120	1506			
Willow		1	820							
Wagner			190							
Woodburu	3		275	1355						
Wells	′		70		í (		1			
Wilson		2	724							
Woodbury			685							
Off Woodbury			250							
Winchester	3		2234	950			200			
Winchester Court			550							
Wilbur			880							
Wilcox Terrace			350							
Winter		1		1						
Wyman Way			1288							
Wyman Way Court			180		1					
Whitcomb Farm								116		
Wheelock	1			364				1		
Wilder			850		1					
Beaver main	17				{	5	0	}		
December wille		1	315			/				
North End main	13		010		1457					
		· [								
Totals	191	   <u>.</u>	133731	20399	13299	10083	14409	116		
	REC	APIT	ULAT	ION						
RECAPITULATION 122 721 ft										

## Mains and Laterals in Use December 1, 1927.-Continued.

6-inch pipe	· · · · · · · · · · · · · · · · · · ·	133,731	ft.
8-inch pipe		20,399	ft.
10-inch pipe		$13,\!299$	ft.
12-inch pipe		10,083	ft.
15-inch pipe		14,409	ft.
18-inch pipe		1,162	ft.

193,083 ft.

l

Or 36 miles, 3003 feet.

## DRAIN DEPARTMENT

Balance forward, Appropriations, Cash for labor and stock,	\$919 10,390 3,005	00		
Bills paid,			\$14,315 \$11,838	
Office,	\$600			
General repairs,	2,177			
Yard stock,	250			
Thawing drains,	751			
Truck,	800			
New drains,	7,259			
			\$11,838	46
Balance in city treasury,			\$2,477	
DRAIN PIPE LAID IN	1097			
EASTERN AVENUE				
Stock,	\$95	10		
Labor,	112	95		
			\$208	05
ROXBURY COURT Stock,	\$280	28		
Labor,	φ200 153			
	100			
			\$433	98
COURT STREET	1100	0 -		
Stock,	\$198			
Labor,	235	20		1 1
CARPENTER STREE	т		\$434	11
Stock,	\$290	95		
Labor,	185			
				0.5

\$476 65

3	ANNUAL REPORT			389
	BLAKE STREET			
Stock,		\$13	45	
Labor,		5	00	
		<del></del>		
				\$18 45
	SULLIVAN STREE			
Stock,		<b>\$</b> 86		
Labor,		23	00	
				¢100_10
		71		\$109 10
Stock,	KINGSBURY STREE	г \$13	55	
Labor,			00	
Labor,				
				<b>\$1</b> 8 55
	DUNBAR STRE	ET		)4
Stock,		\$124	83	
Labor,		113		
				\$237 93
	CHANGING 10 C. B. PARK A	VENUE		
Stock,		\$218	00	
Labor,		93	00	
	•			4011 00
	,			\$311 00
Stool	PARK AVENUE	4111	<b>5</b> 9	
Stock, Labor,		<b>\$111</b> 98		
Labor,		90	10	
				\$209 63
	RUSSELL STREET			1
Stock,		\$349	77	
Labor,		146		
				\$496 42

\$496 42

390	CITY OF KEENE		
Stock, Labor,		7 38 7 00	
Stock, Labor,		1 70 7 15	\$24 38
	 WYMAN WAY		<b>\$40</b> 8 85
Stock, Labor,		5 95 5 37	
Stock,		94 $205$	\$221 32
Labor,	RIVER STREET	2 00	\$331 99
Stock, Labor,		1 93 3 00	
Stock, Labor,		1 64 0 00	\$34 93
Stock, Labor,		7 30 2 50	\$61 64
Lator,			

\$49 80

1

	FOREST STREET		
Stock,	\$29-30		
Labor,	16 50		
		\$45 80	)
	CHESTNUT STREET		
Stock,	\$18 90		
Labor,	12 50		
		\$31 40	)
	ISLAND STREET		
Stock,	\$61 91		
Labor,	35 50		
		\$97 41	L
	HIGH STREET		
Stock,	\$41 69		
Labor,	34 30		
			_
		\$75 99	J
	WASHINGTON STREET		
Stock,	\$26 85		
Labor,	26 95		
		1 2 2 2	~
		\$53 80	0
	WILSON STREET		
Stock,	\$16 85		
Labor,	12 00	)	
			_
		\$28 8	õ
	MAIN STREET		
Stock,	\$478 57		
Labor,	558 42		
		- #1 026 00	4

\$1,036 99

.

392

	ELM STREET				
Stock,			80		
Labor,		5	50		
	-				
				\$11	30
	McKINLEY STREET				
Stock,		\$485			
Labor,		322	50		
	-				
				\$808	07
	PINE AVENUE				
Stock,		\$236			
Labor,		169	15		
	-				
				\$406	05
	RALSTON STREET				
Stock,		\$80			
Labor,		54	00		
				<b>ተ1</b> 94	00
		_		\$134	80
Stock,	WINCHESTER STREET	r \$53	97		
Labor,			00		
140001,		10	00	\$71	37
	PLEASANT STREET				
Stock,		\$24	62		
Labor,		-	50		
	-				
				\$32	12
Q4 1	MARLBORO STREET	44.0	10		
Stock,		\$13			
Labor,		4	50		

\$17 60

\$13 45 Stock, Labor, Stock, Stock, Labor, Stock, Stock, Stock, Labor, Stock,	Stock, Labor,	HOWARD STREET		95 50		
Stock,       GREEN STREET       \$21 60         Labor,       \$34 60         Stock,       \$135 50         Labor,       \$135 50         Stock,       \$135 50         Labor,       \$204 00         Stock,       \$199 67         Labor,       168 35         Stock,       \$14 25         Labor,       \$368 02         Stock,       \$14 25         Labor,       \$21 75         Stock,       \$10 25         Labor,       \$10 25         Stock,       \$10 25         Labor,       7 00	•	CARROLL STREET			\$13	45
Stock, Labor,       *135 50 (68 50)         Stock, Labor,       *135 50 (8204 00)         Stock, Labor,       *199 67 168 35         Stock, Labor,       *14 25 7 50         Stock, Labor,       *14 25 7 50         Stock, Labor,       *14 25 7 50         Stock, Labor,       *14 25 7 50         Stock, Labor,       *10 25 7 00	-	GREEN STREET			\$21	25
Stock, Labor,       YALLEY STREET \$199 67 168 35         Stock, Labor,       \$368 02         CHURCH STREET \$14 25 7 50         \$21 75         CARROLL STREET Labor,         \$10 25 7 00		RAILROAD STREET	\$135		<b>\$</b> 34	60
Stock, Labor,       \$14 25 7 50         \$21 75         CARROLL STREET         \$10 25         \$10 25         7 00		VALLEY STREET			\$204	00
CARROLL STREET Stock, \$10 25 Labor, 7 00		CHURCH STREET			\$368	02
\$17 25		CARROLL STREET			\$21	75
					\$17	25

\$7,518 65

•

Cost of new Drains 1927, Reported Dec. 1, 1926,

## \$7,518 65 98,962 10

Total cost of drains Dec. 1, 1927,

\$106,480 75

Street	C.	B.M	. H.	6"	8" 1	10" []	12"   1	15"	18"	24"
Eastern Ave.		4			20		92	<u>·</u>	1	
Roxbury Ct.		6		1	62	'	276		1	1
Court		3			87	513				
Carpenter		6	1	ľ I	62	325				
Blake		1			ĺ		ʻ I	1	ľ	ľ
Sullivan		1	1	, '	1 '		'		1	28
Kingsbury		1			6					
Dunbar	[	3		12	-	200				
Park Ave.		2		1	34		156	1.		(
Russell	Í	4		Í	-23	116	530			[
Winchester Ct.		6		i i	60	450				
Wyman Way	[	4			38	200			1	
Emerald	]	10		8		100				
Main	[	-10[			260		622			
River		1]			26					
Leverett	[	2[			28				[	l
Franklin		1			23					
Railroad	]	10		6	64					
Kelleher	]	1		6					1	
Marlboro		$\begin{vmatrix} 1 \\ 2 \end{vmatrix}$		2						1
Pleasant		2		4	1					
Ralston		$\begin{array}{c} 4\\ 2\\ 6 \end{array}$			60		1			
Winchester	]	2			28	0.0 -				
Pine Ave.					92	385				
Forest		3								
Chestnut		$\begin{vmatrix} 1 \\ 3 \end{vmatrix}$			$20 \\ 70$					
Island		ು 1			$  72 \\ 93$					
High Weshington					$  93 \\ 40$					
Washington		1 2		1	40					
Wilson Elm	- 1°	1		{	ļ		ļ ,	1	ł	ł
Elm McKinley		7			40	125	710	1	Ļ	1
Valley		7			$\begin{vmatrix} 40\\26 \end{vmatrix}$	251	54			
Church		1			20	201	01			
Carroll		1								
	·····   -									
Totals		118	1	36	1336	2665	2440			28

## DRAINS LAID IN 1927

APPROXIMATE TABLE OF SURFACE DRAINS IN USE DEC. 1, 1927.

							Al	٨N	IU	Α	L	R	EI	PC	)R	Т											3	95
	មុខ	ti <b>U n</b> əqO						· · · · · · · · · · · · · · · · · · ·			-		4 . 4 . 4 . 4 . 4 . 4 . 4 . 4 .										-					
	S	Manhole		2		_	2			2	-		-				-		01				:			• •	~	-
		Grates		•	60						101	673	7-1	-			07		-	07		3	6		-		53	
	suis	1 Gatch-ba	13	ריד כ 	-		Ţ	4	9		31	2	9	14	<u></u>	-	4	60	10	18	22	4	23	07	6	-	27	T
_		.ni 95								• • • •	-		•	*					-							•	*	
		.ai 05									-			-					574									
-		.ai 42								930	)					600												
		.ni 22																	-									
		.ai 02					193											-	•									
		.ni 81	470														-						40		150			
	PIPE.	.ni čl			100					130	1200								20		154		530				540	
		.ni 21	368		100					400	482		40		-				288	500[	320		598	220			1390	
		.ni 01	26					726	296	50	543		224	600	425			415	325	806	600	94	562		208		1466	
		<b>.</b> ai 8	235 40			55	8			[09]	303	254	148	80	15	30	200		62	198	490	220	625	20	470		1481	INCT
		<b>.ni</b> 8	32	30							_	40	110	280					16	288			26		26	50	200	54
		STREETS.	Adams Appian Way	Appleton	Arch	Armory	Ashuelot	Allen Ct.	Barker	Baker	Beaver	Brook	Beech	Blake	Baldwin	Congress	City Hall	Chestnut	Carpenter	Carroll	Central Square	Center	Church	Crossfield	Colorado	Coolidge	Court	Sector Sector

ANNUAL REPORT

l, 1927Continued.
1,
USE DEC. 1
IN USI
S I
N
DRA
ACE
SURF
OF
TABLE OF SURFACE DRAINS IN U
_
MIXC
APPROXIMATE

						(	CI	T	Y	0	F	K	EI	GN	IE													
ll 112	Open Dite		* * * * * * * * * *	* * * * * * * * *	* * * * * * * * *						:		•		* * * * * * * * * *		• • • • • •	*			* * * * * * * * *	•	*	•	*	· · · · · · · · · · · · · · · · · · ·	* * * * * * * * * *	•••••••••••••••••••••••••••••••••••••••
1	29lodnsM	-			 :					:							- 	:	_		<u>.</u>	-	:	:	<u>.</u>			:
	Grates	-	•	*	1				-	131	13				-	0	ന			_	<u> </u>	2						•
suis	esed-doteO	2	10	7	9	15	2	9	T	27	18	10	4	4	6	010	8	9	2	1	2	10		4	10	5 C	6	T
	.ai 98		•							*					•							-			*			••••••
	.ni 05			*	*																							
	24 in.			*	· · · · · · · · · · · · · · · · · · ·																	150						•••••••••••••••••••••••••••••••••••••••
								-																				
	.ni 02									380									- - - - - - - - - - - - - - - - - - -									
4	.ni 81	85								18																		
PIPE.	.ni čl		632								315																	
4	.ai SI	126	800			550		230		_	545		92							74			415	-				•
	.ni 01	30				550					420					388			140			500				242		
	.ai 8	32	46	20		68	16	50	550	208	262		20	36	330	20	480	980			40	80	12	200	570	170	106	07
	.ai d				12	178		130	=	218	226						20	40				~		40	112	30		
	STREETS.	Castle	Davis	Douglass	Dover	Dunbar	Duffy Court	Edwards	Elliot	Elm	Emerald	Edgewood	Eastern Ave.	Fowler	Forest	Fairview	Franklin	Foster	Federal	George	Grant	Gilsum	Green	Greenlawn	Grove	Gurnsey	Hardy Place	Hyde

APPROXIMATE TABLE OF SURFACE DRAINS IN USE DEC. 1, 1927.—Continued.

		ANNUAL REPORT 39	97
ч	open Dite		
	Nanholes		-
	Grates		
su	issd-dotsO	1 2 2 3 3 8 H 3 2 2 4 4 7 5 4 7 5 7 5 7 6 1 8 7 5 7 5 7 5 7 6 1 8 7 5 7 5 7 5 7 6 7 7 8 7 5 7 5 7 5 7 6 7 7 8 7 5 7 5 7 5 7 5 7 5 7 5 7 5 7 5 7	22
	.ni 95		• • • • • • • • •
	<b>.</b> ni 08		
	i ‡2	24	
	.ni 22	220	
	.ni 02		
	.ni 81	<b>210</b> 230	
PIPE.	.ni čľ	630 577 728 275 275	1010T
	.ni 21	250 250 512 612 612 1394 140 140 140 260 260 630 630 630	TOR
	.ni 01	1295 438 70 70 704 104 104 1277 714 68 68 68 812 812 812	
	.ni 8	$\begin{array}{c} 501 \\ 501 \\ 533 \\ 68 \\ 68 \\ 68 \\ 55 \\ 55 \\ 55 \\ 55 \\ 55$	110
	·ui 9	240 146 166 166 173 212 212 212 80 50	••••••
	Streets.	Harrison High Howard Island Jennison Kelleher Leverett Leverett Lamson Man Marlboro Marlboro Marlboro Mechanic Madison Middle Middle Middle Mroway Avenue Oak North Lincoln North North Lincoln Page Pine Probate Probate	DITATE WITH T

APPROXIMATE TABLE OF SURFACE DRAINS IN USE DEC. 1, 1927.—Continued.

						(	CI	T	Y	0	F	K	EI	ΞN	IE												
yə:	ti <b>U</b> nəqO																			*	*					•••••••••••••••••••••••••••••••••••••••	
s	Manhole			~					-			: :						:		:	÷	<u>.</u>	:		07		
	Grates			- <u> </u>	13	01	22					1	8	0	27	-	_		Ţ	_		6	1 00	4			22
suis	Eatch-ba	2	16	12	18	2	32	9	10	-		11	1-	4		07	10	23		200	<u></u> _	11	1 00	4	2	10	47
	.ni 96			-		:	920		- - - - - - - - - - - - - - - - - - -									-									
	.ni 05					-		:						-	-							•	•				
	.ni 42			-			128				28												•				319
	.ni 22				:	:		:		-					:				•				· · · · · · · · · · · · · · · · · · ·				:
	.ni 02	:				628															2.1	8					60
	.ni 81				1290									250				:	:			• • • •			626		[09]
PtpE.	.ni čl		564	· ·		300		:	220															_			336
	.ni SI	220	828	1330	:	:	1080	276		:		100		42	342			775					94				2353
	.ni 01	260	385	116	288		839	:	200			12	250	44		86		950		101	101		376	_	180	518	636
	.ni 8	22	200	22	162	60		62	40	26		80	603	147	112	106	465	380	G	124	 		164	335	72	570	202
	.ai ð	18	:		168		592		:			60	10	56	76	18	180	26	T	01			9	24		24	485
	Streets.	Portland	Pine Avenue	Russell	Railroad	Ralston	Roxbury	Roxbury Ct.	Richardson Court	River	Sullivan	School	Spring	Spruce	St. James	South	Summer	South Lincoln	Terrace	TOWNS.	Taylor Tvlar Ravine	Thion	Vallev	Vernon	Wilder	Willow	Washington

APPROXIMATE TABLE OF SURFACE DRAINS IN USE DEC. 1, 1927.—Continued.

.

						A	N	N	U.	AI		RI	ΞP	0	R'	Г										3
цэ	, Open Dit		•	•			•	•	*			•	•	•	•	•	1520		4 4 4 4 4 4 4 4 4 4 4 4 4 4 4 4 4 4 4	10602	1536	1088	2560	2214		18595
	Manhole	-					7		•	<u> </u>	<u>-</u>				:		•				07	-				
	Grates		14	00	18		1		*	9		4		*	•	4										248 44
suis	ed-iloteD	2	151	2	61		22	9	4	16		2	4			7-1		2								1098
	.ni 95						-																			921
	.ni 08		-	_																						574
	.ni 42				310				4		 : :	:	 :	:	85							1263				4473
	.ni 22	-						-	-		-	-								-		_				550
	.ni 02						324	_			-		 : :	-				-			307					2133
	.ni 81				250	300									360			2400			613			246		8884
PIPE.	.ni čł	-			1413		610		_			*			_	1052	180		50		214		1400			13832
	.ni 21		1830		2326		1112										140		340							32064
	.ni 01	78	-	448	104		278	450	200	550	80	)	200					340	451							31535 27089 32064 13832
	.ni 8		548	470	970		428	09	30	182		:	60		_				240						240	1535 2
	.ni 0		234	30	450					392								350								7082 3
	STREETS.	Washington Avenue	Water	Wilson	West	Wells	Winchester	Winchester Ct.	Wyman Way	Winter	Wilbur	Woodburn	Wilcox Terrace	Private Land	Town Brook	St. James to River	Roxbury to Water	Railroad Land	Elliot to hrook	Beaver Brook	Portland to West	Washington to Carroll	Tannery Ditch	Arch to West	Beech Hill Filter	Total

### RECAPITULATION

Manholes	44
Catch basins	1098
Grates	248

Pipe drains, 129.116 ft. equals 24 miles, 2,396 ft. Stone drains, 710 ft.

Open drains, 18,595 or 3 miles, 2,755 ft.

The filters continue to give good results, the late heavy rain with its attendant wash made no difference with the water in the city.

Pipe has been laid in Arlington.

A few streets have had sewers extended.

The drains have been extended in several streets. New catch basins built and several cat-heads ehanged to catch basins.

The 12" main from the Stone dam to Eastern Avenue was cleaned by the National Water Main Cleaning Co., with good results which increased the carrying capacity 700,000 to 800,-000 gals. per 24 hours.

### RECOMMENDATIONS

I respectfully recommend:

That the pipe be cleaned in the following streets:

Eastern Ave. from Marlboro St. to Water St. to Lincoln St.

Lincoln St. from Water St. to Beaver St.

Beaver St. from Lincoln St. to Washington St.

Appian Way, from Main St. through Madison St. to Winchester St.

Court St. from West St. to the Altitude Valve.

Park Ave., from West St. to Arch St.

Emerald St., from Main St. to Ralston St.

Ralston St., from Emerald St. to Winchester St.

Winchester St., from Madison to Pearl St.

Pearl St., from Winchester St. to West St.

That \$10,000 be appropriated for the maintenance of drains and the construction of new drains.

Respectfully submitted,

PAUL F. BABBIDGE,

Superintendent.

## REPORT OF ASSESSORS

To the Honorable Board of Mayor and Aldermen of the City of Keene:

The Board of Assessors of the City of Keene respectfully submit the following report as provided by the terms of the ordinance under which said board was created.

Total appraised valuation of all the real estate in the eity assessed				
for taxation for the year 1927.	L			
•	314,730,721	00		
Mills and machinery,	1,259,425			
		\$1	5,990,146	00
Total appraised valuation of all the personal estate in the city as				
sessed for taxation for the year				
1927,		\$	32,998,154	00
Matal valuation not including out				
Total valuation, not including auto- mobiles,	-	\$1	8,988,300	00
moones,		kΨ	.0,000,000	00
Tax rate, \$2.45.				
Taxes on real estate and personal,	\$465,213	31		
Taxes from polls, 7146,	14,292	00		
State and county taxes, on exempted	ł			
properties,	2,792	92		
National Bank tax,	6,049	00		
Amount to be collected by tax col	•			
lector for the year 1927,			\$488,347	23

## THE REAL ESTATE WITHIN THE CITY LIMITS OWNED BY THE CITY AND THE VALUE OF THE SAME

Ward	
4. Wheelock park, 23.97 acres; addition, 15.35	
2. Robin Hood forest, 83 acres,	2,800 00
2. *City Park, 16.15 acres.	
2. Children's Wood park, 12 acres,	300 00
2. Minister lot, 55.50 acres,	600 00
3. Central Park, 0.40 acres.	
1. City pasture, 68.70 acres, and buildings,	6,635 00
3. *Sylvan Lake, 73.97 acres.	
2. Stone crusher lot, 14.37 acres.	
1. Fairfield land, 18.60 acres,	2,500 00
Brooks land, 1 acre,	$50 \ 00$
4. Ladies' Wildwood park, 12.25 acres,	4,000 00
2. City Hall block,	65,000 00
3. City fire station,	25,000 00
2. Land and buildings in rear of City Hall,	17,000 00
Sand bank, Lower Main Street,	3,000 00
Dinsmoor Woods,	2,500 00
Faulkner & Colony,	2,000 00
Fuller Park,	10,000 00
,	

\*See property Keene Water Works.

EXEMPTIONS BY VOTE OF CITY GOVERNMENT EXEMPTED PROPERTIES PAYING CITY AND COUNTY TAXES Carey Manufacturing Co., machinery, \$5,000; stock in trade, \$17,000; lands and buildings, \$32,000, expires February

19, 1930.

- Keene Silk Fibre Mills, Emcrald Street, land and buildings, \$45,000; machinery, \$33,000; stock in trade, \$30,000; expires October 2, 1929.
- Morgan Manufacturing Co., factory and machinery, \$105,500; stock in trade, \$32,000, expires Sept. 20, 1927.
- McElwain Co., new brick building, \$100,000; stock in trade, \$40,780; machinery, \$62,000; expires February 19, 1930.

$\operatorname{Spr}$	ague & Carleton, off West Street, machinery, \$ in trade, \$61,000; land and buildings, \$65,00 March 30, 1930.		
Wa	ssookeag Woolen Mill, machinery, \$40,000; sto \$47,500; expires June 6, 1928.	ek in trac	de,
A	PPRAISED VALUE OF REAL ESTATE IN H DISTRICT	BUSINES	S
Wai			
5.	Abbott Grocery Co., buildings and land.	0.000	00
	Buildings, Railroad Square,	8,000	
	9,380 square feet land,	12,000	00
4.	Ashuelot-Citizens Bank, area of land, 2,135 square feet.		
	Value of land,	15,000	00
	Value of buildings,	55,000	00
5.	Baldwin, C. C., 4,518 square feet of land and		
	Commercial Garage,	17,000	00
3.	Ball's Block, area of land, 8,312 feet.		
	Value of land,	45,500	00
	Value of buildings,	14,500	00
3.	Bennett, Frank J.		
	House, Washington St.,		
	and Block,	65,000	00
	Land, 12,715 sq. ft.,	30,000	00
4.	Bloomer Carl F., Armory.		
	Land, 10,300 sq. ft.,	10,000	00
	Building,	7,000	00
1.	Borafsky, Isadore, Railroad St., 4,950 sq. ft.		
	Land and buildings,	10,000	00
1.	Barry, Richard M., area of land, 5,200 feet.		
	Value of land, R. R. Street,	4,440	00
	Value of buildings,	2,560	
5.	Boston & Maine Railroad, land and garage		
	and round house,	7,000	00

.

-

Wa 1.	Eagle Hotel land,	27,500	00
1.	Eagle Hotel buildings,	10,000	
1.	Merriam House and land,	15,000	
т.	Aldrich house and land,	12,000	
1.	American Express building,	5,500	
$\frac{1}{2}$ .	Bridgman, Chas. Estate, area of land, 3,780 feet.	0,000	00
ind a	Value of land,	15,200	00
	Value of buildings,	23,300	
5.	Bruder, Alexander S., area of land, 2,770 feet.	_0,000	00
	Value of land,	12,500	00
	Value of buildings,	22,500	
4.	Chamberlain, W. P. Co., area of land, 10,320	,	
	feet.		
	Value of land,	45,000	00
	Value of buildings,	70,000	00
2.	Cheshire County Bank, area of land, 5,763 feet.	,	
	Value of land,	28,800	00
	Value of buildings,	71,200	00
5.	Cheshire National Bank, area of land, 1,975 feet.		
	Value of land,	7,000	00
	Value of buildings,	38,000	00
2.	Colony, George H. Estate, area of land, 5,118		
	square feet.		
	Value of buildings,	41,700	00
	Value of land,	21,000	00
3.	Corey, Mrs. Francis, area of land, 6,180 square		
	feet.		
5.	Doukas Bros.		
	Land,	12,000	00
	Building,	8,000	00
3.	Carroll & Gurnsey, area of land, 6,180 sq. ft.		
	Value of land,	5,000	00
	Value of buildings,	12,500	00
5.	Cushing, J. Estate, buildings,	5,000	
	8,397 square feet, land,	11,500	00

Wa	rd		
1.	Duffy, John, Railroad Street, area of land, 5,885 feet.		
	Value of land,	4,200	00
	Value of buildings,	9,800	00
1.	Duffy Mary A., Church Street, area of land, 3.385 square feet.	5 000	~ ~
	Value of land and building, French block,	5,000	
	Value of buildings and land,	6,000	00
5.	Elliot, W. H. & J. W., area of land, 11,235 square feet.		
	Value of land,	51,000	00
	Value of buildings,	49,000	00
	Elliot, W. H. Est. and J. W.,		
	4,530 sq. ft. land,	18,000	00
	Value of buildings,	42,000	00
1.	Ellis, Mrs. Bertram, area of land, 61,880 square feet.		
	Value of land,	124,000	00
	Value of buildings,	36,000	00
1.	Fairfield's Garage.		
	Value of building,	20,000	00
	Fitch and Sturtevant, Church and R. R. St.	,	
	16,300 sq. ft. land, value of land,	17,000	00
	Value of buildings,	23,000	00
5.	Georges, Max W., area of land, 14,070 square feet.		
	Value of land,	20,000	00
	Value of buildings,	25,000	00
1.	Gurnsey R. E. & Mrs. Grace Callahan, Estate, area of land, 9,430 square feet.		
	Value of land,	28,500	00
	Value of buildings,	65,000	00

Wa	urd		
5.	Holbrook Grocery Co., area of land, 3,830 square feet.		
	St. James Street. Value of land,	9,000	00
	Value of buildings,	24,000	00
	Howe, Reginald, West St.,		
	3,006 sq. ft. land,	18,000	00
4.	Keene Savings Bank, 1,320 square feet.		
	Value of land,	6,000	00
	Value of buildings,	19,000	00
5.	Keene Washing Products Co., Railroad St.,		
	7,348 feet land and building,	4,000	00
1.	Lane, Elisha F., E. F. L. Block, area of land,		
	10,250 square feet.		
	Value of land,	$31,\!000$	00
	Value of buildings,	90,000	00
1.	Lane block, area of land, 28,880 square feet.		
	Value of land,	48,000	00
	Value of buildings,	78,500	00
3.	Keene National Bank.	1	
	Area of land about 5,350 sq. ft.	35,000	00
	Value building unfinished,	61,000	00
5.	Lane, E. F., Exchange block, area of land,		
	Value of land,	20,000	00
	Value of buildings,	50,000	00
5.	Latchis, Demetrios, total area of land, 28,905		
	square feet,	73,000	00
	Lamson block and theatre,	62,000	00
5.	Latchis, Demetrios, Main and Commercial St.,		
	Value of land,	25,000	
	Value of buildings,	140,000	00
3.	Libbares, George and Fred, area of land,		
	2,485 square feet.		
	Value of land,	3,500	
	Value of buildings,	13,000	00

Wa		
2.	Medvidofsky, Morris, Est., Roxbury St.,	
	7,200 sq. feet.	14 000 00
0	Land and buildings,	14,000 00
2.	Melvin, James T., area of land, 7,800 square feet.	
	Value of land,	6,000 00
	Value of buildings,	7,000 00
3.	Museum Block, Inc.,	
	5,670 sq. ft. of land,	12,000 00
	Value of building,	37,500 00
5.	Nims, Arthur B., block, Lamson and Federal	
	Street, area of land, 3,504 square feet.	
	Value of land,	4,000 00
_	Value of building, unfinished,	18,000 00
5.	Nims, Fred C. and Martha, area of land, 1,800	
	square feet.	0.000.00
	Value of land,	9,000 00
4	Value of buildings,	23,000 00
1.	Nims, Mrs. Sidney A., Church Street, area of	
	land, 3,537 square feet. Value of land	5,000 00
	Value of land, Value of buildings,	10,000 00
	Public Service Co. of N. H.,	10,000 00
	24,150 sq. ft. land,	55,000 00
	Buildings,	15,000 00
1.	Petts, Ferdinand, area of land, 10,000 square	
	feet.	
	Value of land,	11,000 00
	Value of buildings,	5,000 00
1.	Paquet, Marie, Proctor Court.	ŕ
	Laundry and machinery and cement	
	building,	6,500 00
1.	Saunders, Joseph F., area of land, 5,788 square feet.	
	Land and buildings,	2,500 00

Wa	rd.		
5.	Sentinel Printing Co., area of land, 4,815 square		
	feet.		
	Value of land,	25,000	00
	Value of buildings,	45,000	00
	Machinery,	15,000	00
	Shedd, Chas. G., cor Winter St.		
	Value of land, 1,800 sq. ft.,	9,000	00
	Value building,	16,000	00
1.	Spencer Hardware Co., area of land, 9,690		
	square feet.		
	Value of land and buildings,	23,000	00
2.	Stone, Charles H. Estate, area of land, 2,025		
	square feet.		
	Value of land,	8,100	00
	Value of buildings,	16,900	
1.	Swift & Co., area of land, 2,370 square feet.	*	
	Value of land and buildings,	5,700	00
5.	Tierney, John C., area of land, 1,465 square fee	í.	
0.	Value of land,	4,400	00
	Value of buildings,	12,100	
5.	Whitney, Roy V.	12,100	00
υ.	Value of land,	11,300	00
	Value of buildings,	8,700	
5		0,100	00
5.	Whipple, Fred O., area of land, 4,182 square feet.		
	Value of land,	10,500	00
	Value of buildings,	17,000	
4.	Whitcomb, Elbridge G. Estate, area of land,	11,000	00
τ.	5,676 square feet.		
	Value of land,	28,000	00
	Value of buildings,	5,000	
1.	Wright, Mrs. J. H., area of land, 9,200 square	0,000	00
~.	feet.		
	Value of land and buildings,	18,000	00

### APPRAISED VALUE OF ALL MANUFACTURING PLANTS IN CITY FOR 1927

Ashuelot Shoe Co., machinery,	7,000	00
Beaver Mills, land and buildings,	160,000	00
Machinery,	5,000	00
Beverstoek, C. D. Co., machinery,	6,850	00
Burr Foundry Co., land and buildings (O. E. Cain),	14,500	00
Crescent Shoe Co.,	6,000	00
Daly Bros. Shoe Co.,	21,800	00
Demerette, Fisher & Co., land, Emerald Street,	5,000	00
Buildings,	17,000	
Dodds Granite Co., land and buildings,		
Machinery and stock,	15,000	00
Eastern Dairies Exchange, machinery,	1,000	00
Faulkner & Colony Mfg. Co., land and buildings,	210,000	00
Machinery,	50,000	00
Fish, A. E. & Co., shops, land and machinery,	23,500	00
Golding-Keene Co., land and buildings,	<b>1</b> 1,000	00
Machinery,	$25,\!000$	00
Goodnow, W. L. Co., machinery,	2,000	00
Gurnsey Bros. Co., machinery,	500	00
Gurnsey, R. F., machinery,	500	00
Hop Lee Laundry, machinery,	500	
Hampshire Pottery Co., Morton land and buildings,	5,000	
Machinery (L. G. Litchfield, C. B. Jordan),	800	
Impervious Paekage Co., land and buildings,	18,000	
Machinery,	4,000	
Pearl Street, land and buildings,	20,000	
International Narrow Fabric Co., land and building,		
Machinery,	40,000	
Jones, Robert C., land, shop,	3,500	
Machinery,	300	
Jones, William E., shop,	1,800	
Joyee & Dedo, machinery,	800	
Kafelt Mfg. Co., machinery,	4,000	00

.

Keene Artistic Narrow Web Co.,		
Factory No. 1 and 2,	40,000	00
Machinery,	45,000	00
Keene Chair Co., land and buildings,	20,000	00
Machinery,	3,300	00
Keene Glue Co., land, buildings and machinery,	$12,\!500$	00
Keene Mica Co., land and buildings,	16,100	00
Machinery,	4,000	00
Keene Washing Products Co., land and buildings,	4,000	00
Machinery,	500	00
Keene Woodenware Co., land and buildings,	62,700	00
Machinery,	10,000	00
Kibbee, Irving L., shop and machinery,	1,800	00
Kingsbury Mfg. Co., buildings and land,	120,000	00
Machinery,	30,000	00
Kirk, W. L., shop and machinery, and land,	7,700	00
Latchis, Demetrois, machinery,	4,000	00
Lane, Elisha F. Estate, brick buildings,	15,000	00
Lane, Fred E., land and storehouse and building,	$12,\!200$	00
Lombard Auto Co., shops and machinery,	1,200	00
Lynnwood Heel Co., machinery,	15,000	00
Lynwood Heel Co., land and buildings,	35,000	00
Markem Machine Co., machinery,	5,500	00
Martell, A. E. Co., shop and land,	50,000	00
Machinery,	40,000	00
Nordman, A. C., shop and machinery,	700	00
N. E. Box Co., land and buildings,	25,500	00
Machinery,	9,500	00
N. H. Mica & Mining Co.,		
Land,	1,350	00
Buildings,	7,300	00
Machinery,	1,350	00
N. E. Power Construction Co.,	3,350	00
Norwood, Calef Co., machinery,	20,000	00
Paquette, Marie, laundry and machinery,	5,000	00

Derling M.S. Machine Co. machinery	5 000 00
Perkins, M. S., Machine Co., machinery,	5,000 00
Perkins Machine Co., new factory (unfinished),	8,000 00
Pitcher & Coogan, land, 3,000 square feet, and	
buildings (Keene Screen Co.),	3,500 00
Machinery,	900* 00
Pittsburg Plate Glass Co., land and mill,	15,000 00
Machinery,	19,805 00
Public Service Co. of N. H., block,	20,000 00
24,150 sq. ft. land,	50,000 00
Putnam, Fred A., land and buildings,	15,000 00
Machinery,	4,500 00
Putney, C. G., machinery,	2,000 00
Laundry building and land,	9,000 00
Rosseau, Octave, shop and machinery,	2,300 00
Russell, C. L. and Sons, land and buildings,	35,000 00
Machinery,	4,000 00
Scenic Theatre, machinery,	1,500 00
Sentinel Printing Co., land and buildings,	70,000 00
Machinery,	15,000 00
Swan & Whitcomb, land and building,	13,500 00
Thayer Portable House Co., mill and machinery,	5,000 00
Warner Box Co., machinery,	2,000 00
Wassookcag Woolen Mfg. Co., land and buildings,	40,000 00
Watch The Wear Overall Co., factory and land,	26,000 00
Watch the Wear Overall Co., machinery,	750 00
· · · · ·	60,000 00
Wilcox Comb Co., factory and land,	'
Machinery,	15,000 00
Wright, John A. & Co., land and buildings,	19,000 00
Machinery,	9,000 00

### STOCK IN TRADE OF MANUFACTURERS AND BUSINESS CONCERNS OF \$500 OR MORE

Abbott Groeery Co.,	\$118,420 00
Adams, Mrs. Charles E.,	700 00
Aldrich Co.,	3,500 00
Amsden, Harry A., Mrs.,	11,700 00
Applin, E. H.,	3,500 00
Army and Navy Store,	9,000 00
Ashuelot Shoe Co.,	23,000 00
Auto Supply Co.,	2,450 00
Balch Bros.,	6,200 00
Bisbee, Kenneth D.,	1,150 00
Berkley Textile Co.,	8,200 00
Boston & Maine R. R. Co., logs,	2,000 00
Brault, Silver,	2,000 00
Browe, David E.,	600 00
Bullard, Ervin M.,	700 00
Butler, O. B.,	500 00
Bay State Tea & Butter Co.,	2,500 00
Beaver Mills,	45,000 00
Bullard & Shedd Co.,	18,000 00
Bardis, M. and J.,	11,000 00
Beedle, C. C. & Co.,	6,800 00
Bennett, F. J. & Co.,	14,000 00
Bent, J. II.,	3,000 00
Beverstock, O. D., Co.,	7,074 00
Bergeron, Arthur,	14,000 00
Bon Ton Restaurant,	1,000 00
Burley, Harry H.,	22,000 00
Bareomb, Fred M.,	1,200 00
Batchelder Tire Service Co.,	1,500 00
Bloomer & Haselton,	$15,160\ 00$
Brooks, Clarence W.,	2,000 00
Burr Foundry Co., O. E. Cain,	2,300 00
Boufford, Nora,	500 00

Brisk, Joseph L.,	800 00
Boufford Bros.,	3,000-00
Brown, W. M.,	$750 \ 00$
Boston Cash Store,	1,000 00
Butterfield, Andrew,	950 00
Carpenter, F. A. & Co.,	4,000 00
Central Market,	6,000 00
Cheshire Clothing Co.,	18,500 00
Chabbott, Eli,	7,200 00
Chamberlain, Wm. P. Co.,	124,582 00
Cheshire Beef Co.,	7,486 00
Cummings, Fred J., ice and lumber,	4,000 00
Cushing, J. & Co.,	15,000 00
Carter Coal Co.,	7,000 00
Cheshire Oil Co.,	2,500 00
Chilton, Thomas,	650 00
Crescent Shoe Co.,	20,000 00
Crocker, Harry, 2 places,	2,000 00
Cloverdale Co.,	2,350 00
Carpenter, Earl C.,	4,000 00
Cohen, Louis (Market),	1,200 00
Canton Restaurant,	1,000 00
Cheshire Coal Co.,	4,000 00
Cook, George L.,	2,000 00
Cheshire Motor Car Exchange,	10,000 00
Carkins, Chas. S.,	500 00
Cutler, II. E.,	500 00
Daly Bros. Shoe Co.,	29,380 00
Danglo, Anthony,	500 00
Davis & Harris,	10,000 00
Damon, Jonas,	600 00
Davis, Arehie,	7,000 00
Doukas Bros.,	3,000 00
Duffy, John M.,	14,500 00
Dee, E. P.,	1,500 00

Demerette Fisher & Co., 5,000 00 Duchesneau, Thos. J., 1,000 00 Davis, J. Earl, 1,400 00 D'Intino Pasquale, 500 00 Douglas Shoe Co., 4.900 00 \* Ellis Bros., Co., 1,000 00 Eames, George H. & Son, 8,000 00 Eastern Dairy Exchange, 500 00 Fairbanks, O. K. & Son, 12,000 00Fairfield, Guy, 12,000 00 Fitch Motor Co., 2,000 00 20,000 00 Fish, A. E. & Co., Farr, Norman H., 6,000 00 Faulkner & Colony Mfg. Co., 150,700 00 Finkelstein, Julia, 3,500 00 Fiteh, Milan, 1,800 00 Gem City Electric Co., 2,000 00 Grower, Harry C., 8,000 00 Giffin Coal Co., 12,000 00 Giffin, John, 500 00 Ginter Co., 3 stores, 4,782 00 Goodell Art Store, 500 00Gorges, Howard H., 1,200 00 Goodnow, W. L. Co., 115,000 00 Gurnsey Bro. & Co., 16,000 00 Gurnsey, N. G. & Co., 9,000 00 Gurnsey, Robert F., 8,000 00 Golding-Keene Co., 4,150 00 Gorges, Edward & Son, 1,000 00 Hansson, Nils, 1,650 00 Harvey, Clarence E., 1,300 00 Heaton, Albert S., 500 00

Hewett, C. B. & Bro., at Glue Co.,	4,000 00
Holton, Fanny M.,	600 00
Howard, O. J. & Co.,	2,000 00
Houran, D. F., Inc., 2 stores,	4,750 00
Houpis, Nick J.,	1,000 00
Holbrook Grocery Co.,	142,395 00
IImiliko, Jacko,	500 00
Holbrook, Geo. E. & Co.,	9,150 00
Holdredge & Hilton,	3,100 00
Howe, Fred E.,	1,000 00
Howes, Jean P. & Co.,	4,500 00
Howe & Hayward,	6,000 00
Howe, Reginald F.,	970-00
Herdman, Walter S.,	800 00
Hutchins, W. O.,	500 00
Impervious Package Co.,	22,000 00
International Narrow Fabric Co.,	16,000 00
Jaquith, Forrest L.,	800 00
Johnson, Ernest A.,	5,000 00
Joyce & Dedo,	600 00
Kafelt Mfg. Co.,	1,350 00
Kazanas Bros., 2 stores,	3,700 00
Keating, Jeremiah and James,	675 00
Keene Cash Market,	2,000 00
Kirk, Walter and Herbert,	500 00
Katheryn Gown Shop,	800 00
Keene Glue Co.,	22,000 00
Keene Woodenw <b>are Co.,</b>	100,000 00
Kingsbury Mfg. Co.,	91,640 00
Knowlton & Stone Co.,	50,000 00
Keene Chair Co.,	25,000 00
Keene Mica Co.,	4,333 00
Keene Screen Co.,	5,600 00
Ken-Gray Garage,	7,920 00
Kimball, Edw. L.,	2,350 00

Keene Coal Co., 10,000 00 Keene Washing Products Co., 3,830 00 King, Lewis S., 1,500 00 Knight, Oscar A., 700 00 Keene Artistic N. W. Co., 30,000 00 Keene Oil Co., 2,000 00Knowlton, Geo. F., 1,000 00 Kidder & Whitehouse, 1,850 00 Lane, Fred E., 5,000 00 Leveroni, R. P., 2,000 00 Lesure, George H., 1,500 00 Litehman, Hyman, 1,500 00 Ladies' Dry Goods Exchange, 10,230 00 Lombard Auto Co., Inc., 1,200 00 Levine, Harris, 2,500 00 Libbares Bros., 1,500 00 Lineoln, G. L., Furniture Co., 14,000 00 Lis, Michael, 1,700 00 Lynn Wood Heel, 20,000 00 Main St. Grocery, 1,000 00 Melvin, James T., 2,300 00 Messer, Edward L., 4,750 00 Markem Maehine Co., 7,700 00 Miller Bros.-Newton, 20,500 00 Medvidofsky, M., Estate, 2,500 00 Martell, A. E. Co., 89,500 00 Martin, Clifford, 1,500 00 Masiello, Mettio V., 800 00 Molly's Shop, 500 00 Morin, Fred J., 700 00Naramore, Frank J., 600 00 Nolin's, Inc., 12,000 00 N. E. Box Co., 25,900 00 Nims, Arthur B., 9,600 00 Nims, Walter T., 1,000 00

Neugebauer, Henry G.,	3,500 00
Norwood, Calef & Co.,	95,000 00
N. H. Mica & Mining Co.,	14,000 00
O'Neil, Daniel,	1,000 00
Outlet Stores,	10,000 00
	500 00
Occhipinti, Frank,	1,000 00
Parker, Calvert,	28,500 00
Pearson Bros.,	33,460 00
Pearson, Wm.,	,
Perry, James L. & Co.,	6,000 00
Perkins & Griffin,	5,015 00
Perkins Machine Co.,	4,000 00
Pollard, Helen S.,	1,000 00
Phelps Piano Co.,	1,990 00 1,500 00
Pike & Whipple,	1,500 00
Pittsburg Plate Glass Co.	17,450 00
Proulx, M. E.,	500 00
Public Service Co.,	63,942 00
Putnam Mfg. Co.,	2,650 00
Putney, Charles G.,	500 00
Papile Alesia,	500 00
Perry, Frank W.,	500 00
Platts, Geo. O. & Co.	500 00
Quint, Abraham,	9,500 00
Quinn, Arthur W. Estate,	1,500 00
Rivers, W. C.,	500 00
Rice, Herman C.,	3,220 00
Robinson-Brett Lumber Co.,	30,000 00
Roundy, Louis E.,	26,000 00
Reynolds, Judson A.,	1,000 00
Robertson Motor Co.,	<b>35,000 00</b>
Russell, C. L. & Sons,	47,000 00
Roche, Carl,	500 00
Roche, M. G.,	2,000 00
Rowell, A. N.,	900 00

Sallie Wellman Book Shop,	1,600	00
Scott, Averell May Tag Co.,	1,400	
Scott, Glenroy W.,	500	
Sibley Oil Co.,	3,200	
Sands, Taylor and Woods, at O. K. Fairbanks & S		
Sawyer, Walter A.,	7,000	
Sawyer, Wm. W. Estate,	4,120	
Sentinel Printing Co.,	6,000	
Service Wood Heel Co.,	2,500	
Shea & Culliton,	2,250	
Smyth Specialty Store,	1,000	
Spalter's Book Store,	5,800	
Spencer Hardware Co.,	122,628	
Springfield Towel Supply Co.,	500	
Standard Oil Co.,	23,535	
Safford, Perley F.,	15,000	
Spaulding, M. O.,	4,000	
Stearns, Frank F.,	8,000	
Stearns, Harry E.,	500	00
Steele, George W.,	4,500	00
Stickney, Clarence E.,	4,500	00
Stone, Geo. F., Est.,	2,000	00
Stone, John M.,	500	00
Swift & Co.,	4,100	00
Spaulding, Harry,	1,000	00
Surprise Store,	600	00
Sweeney, Edwin C.,	750	00
Singer Sewing Machine Co.,	575	
Tacy, Frank,	500	
Towne, Geo. E.,	680	
Trumbull Ice Cream Co.,	500	
Toomey, W. V. & Co., Tatelman, Louis,	2,500	
Thayer Portable House Co.,	<b>3,</b> 500	
The Great A. & P. Tea Co., 4 stores,	9,500	
The creat H. W.L. Fea CO., E Stores,	7,981	00

Tilden, George H. & Co.,	15,830 00
Tasivlas, John,	1,000 00
Vigneault, Henry J.,	3,200 00
Woods, D. E.,	500 00
Warner Box Co.,	1,900 00
Watch the Wear Overall Co.,	30,000 00
Whitcomb, J. Fred,	17,500 00
Willard, Leon M.,	5,150 00
Wilcox Comb Co.,	94,000 00
Woodbury, John H.,	600 00
Woods, Frank,	3,525 00
Woolworth, F. W. & Co.,	9,650 00
Wright, Charlotte E.,	500 00
Wright, William E.,	7,000 00
Wright, J. A. & Co.,	6,000 00
Watkins, Karl,	2,000 00
Waling, Donald,	750 00
Wyman, D. H. and D.,	2,000 00
Yettaw, Louis W.,	1,900 00
Zimmerman, Geo. W., Jr.,	1,500 00
Zimmerman Bros., Garage,	2,500 00

ų

# REPORT OF CITY CLERK

To His Honor the Mayor and Gentlemen of the City Councils :

I herewith submit a report of my receipts and deposits from December 1, 1926, to December 1, 1927.

Rent of store,600 00Keene Electric Railway, assessment and interest,400 95Dog license fees,1,755 95Miscellaneous licenses,397 00Billiard and pool table and alley licenses,320 00Histories of Keene,16 00Vital Statistics of the Town of Keene,3 50
Dog license fees,1,75598Miscellaneous licenses,39700Billiard and pool table and alley licenses,32000Histories of Keene,1600
Miscellaneous licenses,397 00Billiard and pool table and alley licenses,320 00Histories of Keene,16 00
Billiard and pool table and alley licenses,320 00Histories of Keene,16 00
Histories of Keene, 16 00
Vital Statistics of the Town of Keene, 3 50
State of New Hampshire, bounty on hedgehogs, 7 00
Telephone tolls, 4 88
Cemetery funds for investment, 5,150 00
Out of town fire service, 170 00
Bill paid twice, Cemetery dep't., 16 00
Town of Roxbury on Court award, 567 50
House numbers, 1 20
Discount on bill, 1 09
Burial of a soldier, 100 00

\$9,611 10

Respectfully,

### FRANK H. WHITCOMB,

City Clerk.

Dec. 1, 1927.

e

### REPORT OF CITY MESSENGER

To His Honor the Mayor and the City Councils:

In accordance with the City Ordinance, I submit my tenth annual report as City Messenger.

All moneys received for the rental of City Hall from societics, organizations and individuals have been deposited with the City Treasurer and vouchers returned to the City Clerk.

Statements of monthly receipts as follows:

December, 1926,		\$74	00
January, 1927,		314	00
February, 1927,		85	00
March, 1927,	•	179	00
April, 1927,		290	00
May, 1927,		206	00
June, 1927,		48	00
August, 1927,		37	00
September, 1927,		42	00
October, 1927,		72	00
November, 1927,		367	00

\$1,714 00

### City Hall rent, collected by City Solicitor Arthur Olson,

117 50

\$1,831 50

The condition of the hall interior is satisfactory. The stage curtain is in good running order due to the addition of an electric motor.

I wish to thank the Mayor and the City Committees for advice and courtesies extended to me this year. Respectfully submitted,

CHARLES S. WRIGHT,

December 1, 1927.

.

City Messenger.

## REPORT OF SUPERINTENDENT OF HIGHWAYS

To His Honor the Mayor and Gentlemen of the City Councils: I beg leave to submit my report for the year 1927.

The policy of last year has been continued in the construction of as many streets as possible with a permanent stone base, gravel top, and a surfacing of oil or tar.

Carpenter St. subjected to heavy traffic and in very bad condition, has been improved in this manner at a cost of \$1,341.92 for the roadway, and \$116.81 for grading up the entire length of the East sidewalk. Aside from above expense, suitable drains have been provided.

In connection with this improvement the West end of Kingsbury St. was repaired in the same manner at a cost of \$303.46.

Upper Elm St., the construction of which was begun last year is being continued and about \$500 expended up to the end of this fiscal year.

Eastern Ave., the direct route between the Eastern part of the City and Marlboro St., sustains an increasing traffic each year and its surfacing with gravel, begun last year, has been completed. This year's expense being \$744.31.

The improvement of Kelleher St. was begun early this season and on the Southern end a stone base was laid. This part of the street has usually been closed in the early Spring as it has been impassible on account of the mud, the entire length of the street being resurfaced with gravel and good drainage provided, cost of the work on this street \$853.23.

Pine Ave., one of the newer streets in West Keene, never having been graded, needed a considerable amount of work. Its whole length being surfaced with gravel, graded and rolled at an expense of \$1,559.44 including grading of sidewalks. The application of stone dust on walks cost \$164.33.

There being no drains previously, a suitable drainage was established the cost not included in above figures.

All the above streets received a treatment of oil and tar at an expense additional to that given.

The hard rains and high water the first week in November caused more or less damage by washing, to nearly all of the roads and streets cared for by the City. \$2,000 would be an approximate estimate of these repairs.

#### STATE AID

A portion of the Concord road extending Southerly three fourths of a mile from Keene Roxbury line has been completed, with a stone base, under supervision of the State Highway Dept. An extension of drains with concrete headers and an extension of a concrete culvert was necessary to obtain sufficient width of roadway.

State expenditures for engineering and Culvert pipe, \$560–48 City expenditures for labor and materials, 14,951–78

Total,

\$15,572 26

#### SNOW REMOVAL

Under present day travel the removal of snow is a considerable expense, formerly with team travel no difficulty was experienced if snow was levelled and worn smooth by teams, now however, automobiles with chains on wheels dig ruts so deep that turning out of them is impossible.

This condition necessitates the absolute removal of all snow down to within a few inches of the pavement.

#### SIDEWALKS

The eement concrete walks constructed this year include the entire length of Leverett St. on the South side, west side of Court St., from Linden St., south to the north line of No. 248, east side of Court St., between Vernon and High Streets, Winehester St., north side from Main St. to No. 91, both sides of Dunbar St. on East end, north side of Central Sq. from Washington St. to the Church, the westerly 227 feet of Bruder St. on the north side, the westerly 350 feet of the easterly side of Gurnsey St., and the southerly side of Beaver St. between Washington and Franklin Sts., making a total of 4,550 sq. yds. and a length of 1.2 miles.

The new cement mixer purchased for this work helped to reduce costs somewhat, although more curbings than usual were built at street intersections and more than the average amount of grading and loaming was necessary. The average cost of the walks including curbings and grading with loam being \$2.35 per sq. yd.

Plans have been prepared and accepted for the construction of cement walks on the following streets:

Middle St., west side, Summer to Winter St.

High St., south side, Court to Carroll St.

Wilson St., west side, Emerald to Winehester St.

Church St., north side, Beaver Brook Bridge westerly to Duffy block.

Court St., east side, High to Forest St.

Winchester St., on north side from No. 91 to Ralston St. Gurnsey St., entire length on west side.

Barker St., entire length on east side.

The approximate cost of these walks will be \$6,600, and as the abutting property owners will return one third of the cost to the City or \$2,200, the sum of \$4,400 will be the City's share for this work.

#### GRAVEL WALKS

The building of gravel walks has been continued this year, some streets have received attention for the first time including Wilber St., lower Main St., Pine Ave., Blake St., Gurnsey and Marlboro streets.

Lower Main St. and Wilber St. especially receiving a large amount of work, about three fourths of a mile on the westerly side of lower Main St. between Beaver Brook and Edgewood being brought up to a permanent grade with gravel and finished with trap rock dust.

Wilber St. on the westerly side between No. 53 and Water St. has been suitably graded and rock dust applied, a large quantity of filling was required at this place as the hill slopes very steeply.

The walks on many other streets have been lined up and given a good application of trap rock dust which makes a good wearing surface.

At the Beaver Brook Bridge on Main St., wing walls of concrete were constructed to hold sidewalks in place and a uitable railing erected.

The steel bridge on Main St. over the Branch, formerly used by the electric railroad has been acquired by the City and remodeled into a foot bridge, adequate railing provided across bridge and also on both ends where necessary to connect with the new Main Street gravel walk.

#### SOUTH KEENE BRIDGE

Early this spring the woodwork of the steel bridge crossing the Branch was entirely removed, including the supports for the electric railroad track, and the rails of same.

Several steel stringers under the railroad track were replaced by others cut to fit from material on hand.

After a thorough cleaning of the steelwork it was given a coat of red lead and oil and a new floor of chestnut lumber was laid.

#### CARE OF TREES

Last Spring we discovered the egg elusters of the Brown Tail Moth on the elms in certain parts of the eity, on recommendation of the State Entomologist as to the eradication of this pest, the trees of the entire eity were examined and a great number of these egg clusters were destroyed by the use of ereosote.

No general program of trimming has been attempted this year, but several dead trees have been removed and others that had started to split, through the effect of recent wind storms have been chained or bolted together. Others that were a menace to the public through age or location were taken down. One large elm standing in Marlboro Street near the home of Frank Cole, and another in the High School yard have been removed by the regular employees of this Department.

This year a considerable number of young elms taken from City land have been set out in order to beautify some of the newer streets, and also to replace some of those that were blown down during last years severe storm.

#### CLEAN UP WEEK

Last spring the usual program of rubbish collection was followed, and also an extra collection was made during Fire Prevention Week by this department.

#### OIL AND TAR TREATMENT

The oiling of streets has been done about as usual this year, the following figures refer to this work.

The Barrett Co.,

η

	7 tank cars of Tarvia B applied, including freight,	\$9,275	23
The	Standard Oil Co.,	<b>v</b> - <b>y</b>	
	1 car binder A, applied,	1,204	76
		9.015	40

3 cars asphalt No. 6, applied, 3,015 43 Amerean Tar Co.,

1 car Tarite special,	-635 00
4 cars Tarite K. P.,	2,403 $62$
The Solvay Co.,	
1 car calcium chloride,	724 29
Labor of sanding for oil,	3,794 $43$
T 11''' / /1'' / / 1 111	1 1 1 1 1 1 0

In addition to this amount, should be added the cost of heating and mixing sand for cold patch and the actual cost of patching streets which took the labor of two patrolmen, and one Ford Dump Truck and two men.

#### ARTHUR A. WALLACE,

Supt. of Highways

Keene, N. H., Dec. 10, 1927.

#### 1927

### PROPERTY USED BY THE HIGHWAY DEPARTMENT

Office, work room and garage in rear of City Hall.

Stable and shed at Fire Station.

City Pasture, barn, storehouse and shed.

Old Quarry Lot.

Main St. gravel bank.

Merchants gravel bank.

Incinerator and equipment.

4	Horses,	\$400	00
7	Harnesses,	150	00
	Hay, grain, stable equipment,	200	00
3	Street sprinklers,	300	00
16	Sidewalk plows,	400	00
1	Heavy wagon,	50	00
3	Two horse sleds,	75	00
1	Phosphate spreader,	50	00
1	Horse drawn sweeper,	50	00
2	Pony graders,	200	00
3	Two horse dump carts,	150	00

1	One horse dump cart,	50	00 (
	Climax road grader,	100	
	Adams road grader,		) 00
	Sand sleds,		) 00
	Sargent Snow Plow,		
	Snow roller,		) 00
	Wooden scrapers, snow,	10	
	Sidewalk rollers,		00
	Road roller,		00
	Road drags,		00
	Harrow,		00
			00
	Steam roller,	1,500	
	Scarifier,		00
	Spraying machine,		00
	Loader,		00
	Cellar scrapers, Stone boats,		00
	Wheel boat,		00
	Stump puller,	100	
	Stone crushing plant,		00
	Screening plant,	100	
7	Hand screens,	500	
	Street cleaning cans,		00
	Neckyokes,		00
	Chains,		00
	Dirt plows,		00
	Rooter plows,		00
	Steel tripod,		$\frac{00}{25}$
3	Hydrant wrenches,		$\frac{25}{25}$
	Ford dump trucks,	800	
	Truck body,	20	
1	Ford jitney,	10	
	Chevrolet roadster,	400	
	Graham trucks,	4,000	
1		3,000	
		0,000	00

1	Caterpillar tractor,	3,500	00
2	Cold patch mixers,	400	00
1	Forge,	3	00
1	Forge and blacksmith tools,	50	00
10	Wooden rakes,	10	00
1	Chain falls,	10	00
2	Jaek screws,	7	00
	Garage tools, oil grease, gas,	200	00
1	Cement mixer,	50	00
1	Cement mixer and tools,	1,000	00
3	Asphalt kettles and tools,	200	00
	Five gal. eans,		00
5	Bbls. eold patch,	50	00
15	Bbls. Tarvia,	150	00
6	Bbls. Asphalt binder B,	60	00
20	Lanters,	10	00
5	Rubber hats,	2	50
14	Pairs rubber boots,	42	00
10	Rubber raineoats,	25	00
3	Tool boxes,	50	00
10	Stone pieks,	7	00
4	Gravel hooks,	2	00
	Track tongs,	4	00
	Iron rakes,	5	00
	Shovels,	20	00
	Axes,	12	00
	Tamping bars,	4	00
5	Tampers,		00
	Pieks and handles,	38	
8	Maitoeks,		00
10	Stone forks,	10	
	Crowbars,	10	
	Pineh bar,		00
1	Bush Hammer,		00
	Carpenter tools,	100	00

	tr the second second second second second second second second second second second second second second second		
20	) Hoes,	10	00
4	Forks,	4	00
5	Ice chisels,	10	00
9	Grate bars,	6	00
10	Bush hooks,	10	00
5	Cross cut saws,	17	00
2	One man saws,	10	00
10	Hand saws,	10	00
j U	Seythes and snaths,	5	00
1	Blasting battery and stone tools,	50	
1		1	
3	Ladders,	40	00
1	Sewer pump,		00
10	Wheel barrows,		00
1	Hand sled,	10	00
	Set platform scales,	20	00
	Grind stone,	10	00
	Pr. tree climbers,	15	00
	Step ladder,	3	00
200	Feet garden hose,	25	00
	Ropes and blocks,	100	00
	Engineering equipment,	250	00
	Office furnishings,	500	
	Paving bricks, 9,000,	180	
	Lumber, 10,500 bd. ft.,	400	
	Water pipe, 300 ft.,	50	
	Metal culvert, Nails, 50 lbs.,	100	
	Tile pipe, Mise.,		00
100	Stone boundary posts,	25	
1.00	Expansion joint material,	100	
	Steel reinforcing,	35	
	Tarvia barrels, 200,	70	
	Paint,	$100 \\ 10$	
	Zone paint,	$\frac{10}{10}$	
	T. 101-101	TU	00

Total,

\$24,542 75

Cash received by the Highway Department of the City of Keene, N. H., for the fiscal year beginning December 1st, 1926 and ending Dec. 1st, 1927.

December 1, George W. Sargent, cement walk,	\$61	73
December 4, Mabel B. Proctor, care of trees,	•	00
December 4, Mrs. Charles A. Fadish, cement walk,		25
December 7, Don Marshal,		00
December 8, Nepoleon Paquet,		00
December 11, Town of Marlboro,		00
Mrs. Josephine B. Mann, cement walk,		76
December 15, Ben O. Aldrich, P. M., mail box post,		00
December 16, Annie F. Elwell,		00
December 23, Leland F. Smith, cement walk,		65
December 24, Fred Rice,		50
December 27, Robert F. Carroll, cement walks,	151	74
December 31, Charles S. Wright, gravel,	1	68
1927		
January 8, Land and buildings, com. or Fire Dept.,	61	80
January 15, Keene Normal School activities,	5	00
January 21, Arthur A. Wallace, joint fund from State,	93	00
January 22, Keene Winter Sports,	36	20
January 25, Kingsbury Mfg. Co., oil and tar treatment,	30	00
January 29, A. A. Taft, cement walk,	86	33
January 29, Arthur A. Wallace, joint fund from State,	95	01
January 31, Mrs. Mary F. Elliot, cement walk,	242	87
February 1, John White,	19	08
February 10, Public Service Co. of N. H.,	101	00
February 11, Annie & M. E. Catlin, cement walk,	.20	00
February 12, Ray Sibley,	2	00
February 14, Henry C. Vigneau, gravel,	25	00
Bernice Sterling, cement walk,	<b>39</b>	95

433

William Hannine, gravel,	5	00
February 15, Harry Lord,		46
February 24, Keene Woodenware Co.,	3	72
February 26, Arthur A. Wallace, joint fund from State,	83	00
March 5, Arthur A. Wallace, joint fund from State,	82	50
March 14, Annie & M. E. Cantlin, cement walk,	23	48
March 26, Cheshire County, sand,	3	00
April 1, Fred E. McIntire, cement walk,	55	25
April 2, Sterling, sand,		25
April 7, William F. Barrett,		50
Frank E. French, cement walk,	30	00
April 12, Clarence A. Moore,		75
City of Keene, moving safes,	20	00
April 18, Elgin A. Jones,		50
April 19, Charles L. Smith, ashes,	36	00
April 20, Clarence A. Moore,		25
Clarence A. Moore, sharp drills,		50
April 22, Ervin J. Davis,	2	45
George W. Clyde,	19	10
April 23, Ora V. Norcross,	1	00
May 4, Arthur A. Wallace, telephone,		20
May 11, Frank N. Barker, snow plowing,		00
May 13, Harry A. Pierce, cement walk,		67
Albert Constine, snow plowing,		00
May 14, Keene Chamber of Commerce,		00
May 16, Mrs. Jeanette G. Bartholomew, snow plowing,		00
John E. Lamphrey, snow plowing,		00
May 17, Mrs. Fanny C. Barrett, cement walk,		75
Earl Baldwin,		21
Oscar J. Bouford, cement walk,	_	61
May 20, W. H. McElwain Co.,	6	00 00
May 23, Gordon Bissell Post No. 4,		50
May 24, Robert Clark, May 24, State Highway Dept., removing tree Marl-	T	50
boro St.,	108	65
, , , , , , , , , , , , , , , , , , ,	100	00

ANNUAL	REPORT
--------	--------

May 27, Frank E. French, cement walks,	<b>23</b>	32
May 31, cementery dept., City of Keene, N. H.,	67	15
June 1, James Beauregard,	1	68
Carl Velonen,		70
June 4, Union School District,	200	00
June 10, Fred O. Hamblett, use of scales,	5	00
June 20, Publie Service Co. of N. H.,	77	50
June 21, Joseph F. Sevigney,	7	00
June 23, Aaron Aliber,	2	00
June 24, Wm. Suuronen, tel. Manehester,		40
A. A. Wallace, tel. Medford,		75
Fred O. Hamblett, use of seraper,	5	00
June 30, H. D. Greenwood, use of low down boat,	1	00
July 5, Charles Morin, ealeium ehloride,	6	00
Knowlton & Stone Co., cement bags,	75	60
July 6, Mason Ins. Agency, rebate bill of April 30,	2	11
July 8, Verne Swan, stone dust,	15	00
July 11, M. E. Proulx,	1	00
July 12, Fred B. Naramore,	6	00
July 14, Joseph L. Brisk, junk,	2	25
Knowlton & Stone, eement bags,	46	71
July 15, Henry Swan, dust,		75
July 16, Publie Service Co. of N. H.,	100	
July 18, Lawrenee D. Colony, dust,		25
July 20, George Loveley, use of boat,		00
July 23, Country Club, ealeium ehloride,		00
July 25, Publie Parks Comm.,		50
Roger Goodnow,		50
July 26, Frank II. Whiteomb,		00
July 27, Frank A. Cole, oiling,		00
Mrs. Emoretta Robertson, labor on tree,		00
July 29, Arthur A. Wallace, state road, August 1, Knowlton & Stone Co., eement bags,	210	29
August 5, Martha Faulkner Est., cement walk,		29 40
Arthur A. Wallace, state road,	300	
all that any there of bourde to dury	000	00

.

August 6, Wm. H. Sumner, D. V. M., (calcium chloride)	, 6	50
August 10, Leander Page, use of boat,	1	00
August 12, Arthur A. Wallace, state road,	336	00
August 15, Robert T. Kingsbury, oil and tar (calcium),	6	00
Knowlton & Stone Co., cement walks (bags),	74	25
John II. Smith, cement walks,	23	96
August 19, Arthur A. Wallace, highways state road,	300	00
F. E. Cutler, highways,	5	00
August 20, The Barrett Co., oil and tar,	108	91
Philippe Bousvert, dust, highways,	8	00
Wm. Suuronen, dust, highways,	4	00
August 24, Guy Fairfield, oil and tar,	50	00
August 25, Publie Service Co. of N. H.,	<b>1</b> 40	00
August 26, Arthur A. Wallace, state road highways,	276	00
Land and buildings, comm., highways,	11	50
August 31, Jerry Keating, dust, highways,	8	00
Philip Carroll, dust, highways,	5	00
September 1, Town of Swanzey,	8	00
September 1, Knowlton & Stone Co., bags, cement walks	s, 72	99
September 2, Arthur A. Wallace, state road highways,	370	00
September 6, F. J. Thomas, plank,		00
September 7, Wm. David, dust,		84
September 8, Howard W. Kirk, dust,		49
September 9, Walter S. Herdman, highways,		85
Arthur A. Wallace, highways, state road,	400	
Fred P. Beedle, dust,		00
September 10, Robertson Motor Co., oil and tar,		00
H. R. Crain, highways,		50
John B. Harkins, cement walk,	10	
Philip Pregent, cement walk,	68	
September 13, Richard W. Barry, cement walk,		67
September 15, Bessie Garfield Page, eement walk,		91 75
September 16, Cemetery Department, highways,	$\frac{31}{246}$	75
Arthur A. Wallace, state road, highways,		
September 19, Leon Lewis, dust, highways,	10	00

Keene Oil Co., oil and tar,	63	10
September 20, Ernest I. Snow, cement walk,	42	76
Eugene Callahan, cement walk,	78	93
September 23, Arthur A. Wallace, state road highways,	276	00
September 23, Jerry Keating, Jr., highways,		00
September 26, George E. Newman, concrete walk,	14	00
September 29, Fred O. Hamblett, highway coll.,	19	25
September 29, Antone B. Alstrom Est., concrete walk,	40	02
September 30, Arthur A. Wallace, highway coll.,	276	00
September 30, Knowlton & Stone (cement bags), con-		
crete walks,	89	10
October 4, James F. Dodge, highway coll.,	11	40
October 5, George W. Avery, concrete walk,	29	62
October 7, Charles H. Vigneau, highway coll.,	5	00
October 7, Arthur A. Wallace, highway coll.,	<b>3</b> 52	00
October 7, Myron A. Nims, forestry, care of trees,	27	00
October 8, Arthur A. Laurent, highway coll.,	3	00
October 10, Fred P. Beedle, highway coll.,	2	00
October 13, Public Parks, highway coll.,	8	00
Public Play Grounds, highway coll.,	15	00
Fred P. Beedle, highway coll.,	3	00
October 14, Public Service Co. of N. H., highway coll.,	145	00
October 14, Herbert C. Beard, cement walk,	44	37
October 21, Arthur A. Wallace, highway coll.,	540	00
October 26, Town of Temple, oil and tar (calcium ch.),	6	00
October 27, Standard Oil Co., highway coll.,	3	52
October 28, Arthur A. Wallace, highway coll.,	<b>3</b> 60	00
October 29, Robert P. Hayward, highway coll.,	14	20
October 31, Cheshire Beef Co., oil and tar treatment,	20	00
October 14, Arthur A. Wallace, highway coll.,	558	00
November 1, Henry S. Kerbaugh, highway coll.,	5	00
November 2, Edwin D. Hayward, concrete walk,	71	84
November 3, L. J. Martell, oil and tar (cal. chlo),	6	00
November 4, John E. Allen, concrete walk,	87	43
Arthur A. Wallace, highway coll.,	306	00

437

.

Samuel Wadsworth, concrete walk,	55	15
Dr. Ira J. Prouty, highway coll.,		00
Keene Unitarian Society, highway coll.,	10	
November 7, Albert Chase, concrete walk,	38	
John H. Smith, concrete walk,	38	
November 8, Frank Cole, highway coll.,	10	
November 10, Allison N. Piper, concrete walk,	86	
November 10, A. Elizabeth Harper, concrete walk,	90	
November 10, A. Enzabeth Harper, concrete walk, November 11, Arthur A. Wallacc, highway coll.,	90	
November 11, Mrthur A. Wallace, highway coll., November 11, Wm. C. Coughlin, concrete walk,	50 79	
November 12, Robert P. Hayward, concrete walk,	64	
Harry T. Kingsbury, concrete walk,	$\frac{04}{22}$	
Frank H. Blanchard, concrete walk,	$\frac{22}{34}$	
Mrs. Josephine Dunham, concrete walk,	66	
Michael J. Hannon, concrete walk,		14
November 14, Mrs. Carrie E. Pike, concrete walk,		73
A. Belle Carpenter, concrete walk,		37
George F. Witt, concrete walk,	32	
November 15, Chester L. Kingsbury, concrete walk,	74	91
George J. Bennett, concrete walk,	86	13
November 15, Mrs. Emma W. Viall, concrete walk,	49	42
Daniel J. Sweeney, concrete walk,	44	19
November 16, Frederick C. Wilcox, concrete walk,	147	67
November 16, Mrs. Josephine E. Herrick, concrete walk	:, 21	26
November 16, Miss Jennie E. Burke, concrete walk,	168	09
November 16, Mrs. Clara II. Holbrook, concrete walk,	283	54
November 17, Keene National Bank, concrete walk,	65	27
November 18, Armistice Day committee, highway coll.,	19	50
November 18, Arthur A. Wallace highway coll.,		00
November 21, Kingsbury Mfg. Co., oil and tar,		00
November 21, Frank Huntress, concrete walk,	102	
November 21, Forest J. Hall, highway coll.,		85
Howard W. Kirk, highway coll.,		45
November 22, Public Service Co. of N. H., concrete walk		
November 22, Sprague & Carleton, oil and tar,	15	00

.

November 23, Keene, N. H., Normal School, concrete		
walk,	94	72
November 25, Public Service Co. of N. H., highways,	36	40
November 25, Clyde E. Perkins, concrete walks,	33	87
November 25, Ona W. Baker, concrete walks,	<b>27</b>	24
November 26, Keene Water, Sewer & Drain Dept.,	•	
highways,	173	62
November 26, Woodland, Greenlawn and Washing-		
ton St., cemetery dept.,	114	
November 26, Charles S. Wright, highways,	11	
November 28, James F. Dodge, highways,		00
November 28, Frank W. Stone, concrete walk,	35	
November 30, W. M. Chaplin, concrete walk,	50	66
\$	12,685	93
NOVEMBER 30. FUNDS COLLECTED AND DEE WITH THE CITY TREASURER	OSITI	бD
Forestry, Care of Trees,	\$42	00
Oil and Tar treatment,	482	51
Incinerator,	36	00
Concrete Walks,	4,180	87
Highway coll.,	7,935	55
\$.	12,676	93

Cash for postage stamps,

\$12,685 93

9 00

### EXPENDED FOR NEW EQUIPMENT FOR 1927 1926 December 9, One Champion Snow Plow with Outfit, \$269 50

March 15, One New Ford Truck, Cab, Dump Body—Transmission, Brakes

and Side Extension, \$803 00

Less Allowance on old Ford Dump,	164	00		-
			\$639	00
March 15, one Ford Truck with cab, D	ump Bo	dy	·	
and Side extension,			655	00
May 5, one Chevrolet Roadster,	\$598			
Less allowance on old Buick,	85	00		
-			<b>F10</b>	~ 0
Note 1 of the Graniel Grant December	<b>Φ9 7</b> 50	00	513	50
November 25, one Special Snow Tractor,	\$3,750 750			
Less allowance on old Tractor,	150	00		
			\$3,000	00
		-		
			\$5,077	00
REPAIRS EXPENDED ON MOTO	OR VEH	HIC	LES	
Graham Trucks, No. 3 and 4,			\$632	14
Graham Trucks, No. 5 and 6,			544	30
Best Tractor,			<b>4</b> 96	40
Steam Roller (road),			99	85
Old Buick,				00
Tires and tubes,			1,059	
Ford Jitney,			18	
Ford Trucks, No. 9, 10,			113	
Motor Sweeper,			883	
Chevrolet,				02
Supplies and repairs,			293	09

\$4,204 64

EXPENDED ON ROADS—REPAIRED	NOT	INCLUDING
LABOR BY PATROLME	IN	
Chapman or Mackey Road,		\$60 44
Gilsum Old Road,		151 58

۰

.

1

Graves Road,	168	85
Mathews Road,	27	50
Moore (Walter) Road,	149	55
Meadow or Ash Swamp Road,	13	17
Nims Road,	83	34
Roxbury So. Road,	464	25
Roxbury Middle Road,	23	00
Sullivan West Road,	8	67
Walpole Hill Road,	9	50
Wyman Road,	79	98
Railings for roads,	211	21
EXPENDED FOR LABOR BY PATROLMEN AS F	OLLOV	NS
R. B. Chase, on Upper Court St., Walpole Road and		
Surry Roads,	\$1,298	85
W. C. Hadley, on Concord Road and Branches,	1,114	20
E. E. Russell and helper on Chesterfield Road and		
Branehes,	$2,\!289$	88
Bert E. Gates, on Bradford St., base road and other		

# 1927 EXPENDED ON GRAVEL SIDEWALKS, NOT

INCLUDING REPAIRS BY PATROLMEN

Baker Street, walk,	\$126	73
Barker Street, walk,	67	25
Beaver Street, walk,	20	35
Beech Street, walk,	34	44
Blake Street, walk,	<b>28</b>	08
Bruder Street, walk,	15	00
Butler Court, walk,	71	81
Carpenter St., walk,	116	81
Castle Street, walk,	61	79
Colorado Street, walk,	114	13
Douglas Street, walk,	126	37
Dover Street, walk,	118	65

West Hill Roads,

Edgewood Ave.,	41 38
Emerald St., walk,	$2 \ 00$
Fairview Street, walk,	100 68
Franklin Street, walk,	$140 \ 06$
Gilsum Street, walk,	$134 \ 71$
Grant Street, walk,	$103 \ 14$
Gurnsey Street, walk,	<b>6</b> 9 <b>6</b> 9
Hardy Court, walk,	$14 \ 30$
Howard Street, walk,	$220\ 66$
Kelleher Street, walk,	50 99
Leverett Street, walk,	25 $34$
No. Lincoln Street, walk,	$207 \ 17$
Main Street, walk,	1,692 31
Marlboro Street, walk,	$262 \ 17$
McKinley Street, walk,	$83 \ 61$
Monadnock Street, walk,	$11 \ 06$
North Street, walk,	$11 \ 06$
Page Street, walk,	$40 \ 73$
Pearl Street, walk,	24 00
Pine Avenue, walk,	$164 \ 33$
Portland Street, walk,	$45 \ 79$
Probate Street, walk,	$27 \ 03$
Ralston Street, walk,	$2 \ 00$
River Street, walk,	80 60
Roxbury St., hill,	$20 \ 15$
Upper Washington Street,	$128 \ 62$
Water Street, walk,	$51 \ 82$
West Street, walk,	96 54
Wilber Street, walk,	$294 \ 22$
Wilson Street, walk,	<b>6</b> 6 65
Willow Street, walk,	$19 \ 48$
Winchester Street, walk,	$215 \ 44$
Winter Street, walk,	39 84
Woodburn Street, walk,	89 85
Wyman Way, walk,	79 98
Various other walks,	$275 \ 11$

## EXPENDED IN REPAIRING STREETS NOT INCLUDING LABOR BY PATROLMEN

Arlington Street,	\$4	50
Baker Street,	5	00
Blake Street,	8	55
Bridge Street,	3	00
Butler Court,	8	00
Carpenter Street,	<b>1,</b> 341	92
Church Street,	6	67
Dartmouth Street,	8	67
Dunbar Street,	7	05
Elm Street,	500	40
Eastern Avenue,	744	31
Fairview Street,	133	69
Hardy Court,	135	95
June Street,	21	00
Kelleher Street,	853	23
Kingsbury Street,	303	46
Laurel Street,	9	00
Lower Main Street,	56	10
Monadnock Street,	40	76
McKinley Street,	216	83
North Lincoln Street,	106	54
Park Avenue,	33	00
Pine Avenue,	<b>1,55</b> 9	44
Pitcher Street,	37	36
Railroad Street,	4	17
River Street,	63	71
Roxbury Street,	35	00
Rule Street,	38	54
Russell Street,	64	00
South Street,	14	50
Sullivan Street,	19	33
Water Street,	72	43
Washington Street,	53	10

CITY OF KEENE

West Street,	22 60
Wright Street,	69 33
EXPENDED FOR LABOR ON STREETS AND W CITY BY	ALKS IN
Patrolman Louis Rule,	\$1,193 24
Patrolman R. G. Shattuck,	1,306 45
MISCELLANEOUS EXPENDITURES	
The Park, Cent. Sq., West Court, Washington, and	
Roxbury Streets,	\$2,367 32
Office and supplies,	1,138 03
Garage, Janitor, Coal and Permanent Improvement	
with Concrete,	967 64
City Teams,	1,220 23
General Maintenance, tools and repairs,	3,490 35
Gasoline and oil,	3,214 74
Gravel bills,	$336 \ 35$
Lumber,	487 69
Cleaning Streets, grates and gutters,	2,848 02
Surveying and supplies,	514 57
Street and Traffic signs,	$325\ 48$
Sanding walks,	1,903 10
Culverts (metal),	$318 \ 06$
Main Street Bridge, No. 66,	$871 \ 94$
Winchester Street Bridge, No. 4,	$56 \ 00$
Zone painting on streets, labor and materials,	$576\ 11$
Insurance,	817 74
Cutting brush,	177 89
Patching streets with gravel tarvia and asphalt,	6,404 90
Rubbish collection,	$548 \ 65$
Incinerator labor and insurance,	$1,379\ 92$
Patrol,	7,998 21
Concrete or cement walks,	8,755 74
Forestry, care of trees,	701 99
Oil and tar treatment,	19,484 67

444

### MOVING SNOW

Shoveling and drawing off,	\$2,674 50
Plowing walks,	779 11
Snowing Arch Street Bridge,	$9 \ 25$
Breaking roads,	706 28
Plowing State Road,	216 50

\$4,385 64

# ARTHUR A. WALLACE, Superintendent of Highways

٥

+

Keene, N. H., Dec. 10, 1927.

## REPORT OF PARK COMMISSIONER

To the Honorable Mayor and City Councils:

During the year a considerable amount of preliminary work has been done at Fuller Park in ploughing filling, grading and seeding the lower portion. It has also been surveyed, a large scale plan made and a prominent landscape achitect is now at work on a suggested plan for the future development of this attractive lot for its largest possible use by the people of the city. It is hoped that this plan may soon be presented to your Honorable Board and it is earnestly recommended that an increased or special appropriation will be available in order that a start may be made during the coming year.

As is customary, Wheelock Park has received a considerable portion of the expenditures and with an increased use as the supervised playground during the summer, in addition to a large number of other gatherings, it is felt that the needed trimming, cleaning and supervision is accomplished at a low cost.

Last winter a considerable area in the Drummer pasture was cleared of birch to permit the growth of young pine and at present this work is being continued on a smaller scale. Clearing and cutting of dead wood has also been done in Robin Hood Forest adjacent to North Lincoln Street and it is hoped, in connection with the Highway Department, to make further improvements along this street.

In the Dinsmore and Faulkner tracts adjoining the Five Mile Drive work has been necessarily confined to clearing brush and fallen trees.

It is felt that a largely increased number of people are enjoying the parks and woods each year, and it is hoped that

during the coming year improvements may be made upon roads and paths in the Beech Hill Parks.

Respectfully submitted

ROBERT T. KINGSBURY,

Park Commissioner.

•

Dec. 1, 1927

-

## REPORT OF CITY PHYSICIAN

To the Honorable Mayor and City Government, Keene N. H. I submit my report as City Physician for the year 1927.

We have been free from epidemics. and there have been no deaths among the city poor.

Made house visits, 22.

.

Police department visits, 12.

The following diseases were treated : La Grippe, Cevebral heamorrhage, Infant Colic, Alcoholism, Insanity, Exhaustion, Jaundice, Adenites, Injuries to face.

Respectfully,

CHARLES S. WALKER.

Dec. 1, 1927.

## REPORT OF BOARD OF HEALTH

To His Honor the Mayor and Gentlemen of the City Councils:

We hereby submit the report of the Board of Health, together with the report of Fred C. Nims, Health Officer for the year ending December 1, 1927.

As his report will show the City has been very free from disease. We refer to his report for a detailed account of the doings of the department.

#### FINANCIAL

Balance on hand December 1, 1926,	\$2,350	47		
Appropriation for 1927,	1,500	00		
Cash received from F. C. Nims and de-				
posited with the City Treasurer, for				
fumigating, and rebate on telephone				
calls,	41	85		
-		<u> </u>	\$3,892	32
Paid F. C. Nims, salary,	\$1,600	00		
Aid to Syphilletic cases,	201	35		
Aid to people in quarintine,	80	12		
Bills for supplies, telephone and express,	240	54		
-			\$2,122	01
		_	~~~~~~~~~~~~~~~~~~~~~~~~~~~~~~~~~~~~~~	<u> </u>
Balance on hand December 1, 1927,			\$1,770	31
Respectfully submitted	l,			

A. A. PRATTE, Md., President. PAUL F. BABBIDGE, Secretary. JOHN H. SIMPSON.

# REPORT OF HEALTH OFFICER

To the Board of Health:

It is with a great deal of pleasure that I herewith submit the condition of health, together with the activities of the health department in the City of Keene for the year ending Dccember 1, 1927.

The health record of the City for the year 1927 is one that the citizens of Keene can well be proud of, there has not been a death in the City during the year from any contagious or infectious disease, other than from pneumonia and tuberculosis, there has been only one case of diphtheria during the year and that in Dec. 1926, there were about the average cases of scarlet fever in the first half of the year, but there has not been a case reported since June 20, 1927, there has not been a single case of infantile paralysis reported during the year, although this disease has been quiet prevalent in other sections in the State. There have been only sixty cases of reportable diseases reported in 1927, as against one hundred and fifty-seven in 1926.

> COMMUNICABLE DISEASES REPORTED December 1, 1926—December 1, 1927

	D	J	F	$\mathbf{M}$	A	$\mathbf{M}$	J	J	A	S	0	N	Total
Diptheria	1							[ .		ľ			1
Chicken Pox			1	2									3
German Measles				1				Į			ļ		1
Gonorrehea	1		]									2	3
Ophthalmia					1			Í			l I		1
Influenza	3	1											4
Measles	1	1											2
Mumps				1	4	1	4	2	1		1		13
Scarlet Fever				2	6	5	1						14
Syphillis	]	1	2	] 1	]	2	]	2			1		9
Tuberculosis		1	1	1	1		[			1			4
Typhoid Fever									1	2		1	3
Tetanus	[	[		[					1	1	1	1	1
Whooping Cough	]		1									]	1
Total	6	4	4	8	12	8	5	4	1	4	1	3	60

Deaths from communicable diseases:

Pneumonia	16
Tubereulosis	3
From other eauses	156
Total deaths	175

Total death rate per 1,000 for 1927, 14.5.

Keene with its neat and clean appearance, its excellent water supply, its perfect sewerage system, its garbage collection, together with its efficient school physician, school nurse, three district nurses and a tuberculosis nurse, all of which are of the utmost importance to the health of the City, I can not help but believe that people living in Keene should feel that they are living in one of the best Cities in the State, judging from the health standpoint.

#### SANITARY INSPECTIONS

This important work of the department is increasing from year to year: with the ninety odd stores, located in all parts of the City selling food products, and varying in size from the kitchen groeer to the department store, requires no little attention, while the stores that are kept neat and clean, and display their stock in a sanitary way, are the stores that get the business, there are others that think if they have a store, and keep a stock of goods that it makes no difference how they handle or display their goods in regard to sanitary protection, these are the places that cause the department the most trouble, in trying to protect the health of those who are not as well informed on sanitary requirements.

On Aug. 8, the City councils passed an ordinance relating to the collection of garbage by the City, under the direction of the Board of Health. The contract was let to W. L. Christopherson who started collecting on Sept. 12.

#### CITY OF KEENE

For various reasons it took some time to divide the City into sections so that people would know just what days he was coming, but now I think we have conditions quiet well worked out, and the collector is giving the people very good service and by the time warm weather comes again he will be in a position to take care of all garbage in a sanitary manner, and at a low cost to the City.

I wish on behalf of the collector and myself to thank the people in the City for their very liberal ecoperation in getting this new asset to the City started.

### MILK SUPPLY

During the year I have issued one hundred and thirteen licenses to dealers and producers, and fifty-one to stores, refused four and revoked two. The City is now consuming about 8,655 quarts of milk a day, or a little over a pint a day for each man, woman and child in the City, which is a very good consumption of milk.

It is very unfortunate that we can not have milk analyzed here. On account of the way the trains run it is impossible to get milk to Concord for analysis before it is from twenty-four to thirty-six hours old, unless it is taken there by automobile, which is very expensive, however during the year I have taken to Concord in my own car thirty samples on four different times, of these only two were below standard in butter fat, and a few were higher in bacteria count than they should be. The sourse of trouble from these samples was located, the premises inspected, suggestions made and complied with, which at once reduced the baeteria count. In one case a sample taken on May ninth showed a bacteria count of over 300.000 the premises were at once inspected and the trouble was found to be in the condition of the milking machine and the method of handling the milk, these conditions were remedied, and a sample taken on June 7, which showed a bacteria count of only 11,000. This goes to show how important it is to keep premises, cows, and

452

utensils clean and the milk taken care of in a sanitary manner, and where there are one hundred or more producing milk in small quantities and selling it to a few dealers who mix it all together before it is delivered, it is no easy matter to locate trouble, but if anyone is continually getting unsatisfactory milk I would appreciate it very much if they would report it to this office.

#### INSPECTION OF PLUMBING

Permits issued,	71
Water tests,	64

NATURE OF PLUMBING WORK	
New work,	49
New work in old house,	15
Alterations and additions,	7

#### FIXTURES INSTALLED

Closets,	107
Sinks	77
Baths,	68
Bowls	88
Trays,	4
Urinals.	2

In closing I wish to thank the people of the City for the courtesy shown me while investigating complaints, and for their promptness in correcting them, it is not my desire to make trouble for people, but to try and keep them out of it, and at the same time protect the health of the City as far as possible.

Respectfully submitted,

FRED C. NIMS,

Health Officer.

December 1, 1927.

# REPORT OF TRUSTEES OF KEENE PUBLIC LIBRARY

To the Honorable Mayor and City Councils:

The Trustees of the Keene Public Library submit the following report:

The year just past shows the largest circulation in the annals of the library. The trustees feel that this does not mean an advance in numbers merely but in the real worth and purpose of the work and that this is due to the enthusiasm and ability of the librarian and her assistants. Their work can not be estimated in terms of dollars and cents but its value is known to an ever increasing circle of readers and students. The increased work has been done by the regular staff with extra service during the vacation period and a limited number of hours at other times. Details of the library activities will be found in the Librarian's report and from them an idea of the aims and interests of the Library can be better understood than from any general comments.

There has been one change in the library staff. In July Mrs. Theresa Proctor Greene resigned her position as children's librarian and Mrs. Carolyn H. Wellman was elected in her place. Mrs. Wellman is a graduate of Wheaton College and has had some experience in the Lynn Public Library. She has taken charge of the Children's Room since August first and has shown ability and tact in this most important post.

The picture collection is so much used especially by teachers that educational pictures are constantly collected from all available sources and a new filing cabinet has been bought for them. Some interior painting and cleaning has been done and repairs made upon the roof, further repairs are contemplated

if the increase in the appropriation for expenses permits. More books also are needed to meet the larger demands and the increase in the book appropriation is greatly appreciated.

Mrs. Frank C. Huntress was this year elected by the City Government as a trustee.

The librarian's report with statistics of interest to all patrons of the library is hereby appended.

KATE L. TILDEN,

Acting Secretary.

December 7, 1927.

## REPORT OF LIBRARIAN

To the Board of Trustees of the Keene Public Library:

The report of the librarian for the year 1926-1927 is herewith presented.

It is a satisfaction to report another year of progress. It has been one of quiet growth with no particular emphasis on publicity methods. The daily use of the reading and reference rooms links us with all the schools and many other organizations of the city. There is an increase, among the young people, of appreciation of the library privileges and a gain in ability to use the resources at their disposal, although there has been very little regular instruction to school classes, only three having visited the library for that purpose, but almost hourly through the afternoon and evening instruction and aid is being given.

The increase in circulation for the year has been 7,715 and the number of new borrowers is 828. The per capita circulation is a fraction over seven.

Several events mark the year as different from former ones. First the presence in the city for two weeks of librarians from various parts of the State in attendance at the Library Summer School held, under the auspices of the N. H. Library Commission, at the Keene Normal School. These studentlibrarians were freely in and out of the library, being given the privileges of regular borrowers for the brief period. The lectures on reference work by Mr. W. P. Lewis of the University library at Durham were given in our reference room with our books as examples. Two lectures on children's books by Mrs. Root, another instructor, were held in the children's room with exhibits, covering various topics of her course, arranged from our books. Books for the class in cataloging were

also borrowed from our shelves. These circumstances brought us into a pleasurable contact with workers and teachers of experience and proved an advantage to us of the Keene library. Due to unusual pressure of work during the winter, we had one part-time assistant and a page. The latter was with us helping, in many capacities, through the vacation season. One change in the staff has occurred. Theresa Proctor Greene, who came as assistant in June, 1926, finished her work the last of July and Carolyn Heath Wellman took up the work the first of August. The third innovation was in connection with the Vacation Reading for the children. Before the close of schools, booklets were distributed to young people who filled out the blanks with their comments on the books read. At the gathering, in the fall, when certificates were awarded, Miss Ann Mitchell, teacher of the recently established Montessori School, gave great pleasure to the group by her happily chosen stories. The latest new feature of our work was a little play given in Library Hall on Saturday morning of the last day of Children's Book Week in which the parts of characters from books beloved by young people were taken by children who wished to play these parts. This was conducted as an educational project by Mrs. Wellman and from the greater interest taken by Children in the library, we feel that it accomplished, at least, a part of its purpose.

The library is assisting in the University Extension Course given this winter for the teachers, not only by the purchase of books needed for the supplementary reading but also by acting as deposit station for books sent from University headquarters.

The most notable addition of books to any one department has been that of The Chronicles of America to the history section. This is a set of fifty volumes published by the Yale University Press. The volumes are popular in style and may well be read with pleasure by others than students. The new edition of the World Book, a useful encyclopedia for young people, has recently been purchased, also some especially good books

#### CITY OF KEENE

on advertising, salesmanship and business management. Fiction presents the greatest problem in book buying at the present time and is, perhaps, the field in which we receive the most criticism. An earnest attempt however, is being made to supply notable and good fiction for all elasses of readers. The Reading with a Purpose Series published by the A. L. A. has now reached 32 volumes and represents an outline and suggestive list of books on many important subjects. The popularity of this eourse has not been so great here as in many places, apparently, but it has, nevertheless, proved of value, we feel, and may inerease in use as it becomes better known.

The librarian gave a talk on the library and its use at the Tilden School one morning of Book Week. She attended the annual meeting of the N. H. L. A. at New London, at which also one Trustee was present, and that of the A. L. A. at Toronto from both of which great inspiration and practical help were derived.

As always, the librarian is grateful to the Trustees for cooperation and encouragement, to the staff for faithful work and enthusiastic interest in all undertakings and to the Sentinel Printing Company for generous space in its columns.

The financial report and statistics follow.

Respectfully submitted,

MARY LUCINA SAXTON,

Librarian.

### STATISTICS IN THE FORM RECOMMENDED BY THE AMERICAN LIBRARY ASSOCIATION

Report of the year ending November 30, 1927.	
Population of the eity, eensus of 1920,	11,210
Terms of use: Free to all inhabitants of the city.	
Total number of agencies: One central library.	
Number of days open during year,	302

458

Hours open each week for lending,	66
Hours open each weck for reading, November-June,	74
Hours open each week for reading, July-October	72
Number of volumes at beginning of year,	26,182
Number of volumes added during the year by purchase,	1,374
Number of volumes added during the year by gift,	72
Number of volumes added during the year by binding,	65
Number of volumes lost and discarded during year,	593
Total number of volumes at end of year,	27,100
Number of volumes lent for home use,	79,201
Number of volumes of fiction lent for home use,	56,286
Number of adult borrowers registered during year,	614
Number of juvenile borrowers registered during year,	214
Total number of new borrowers registered during year,	828

RECORD OF CIRCULATION BY CLASSES

General works,	517
Periodicals,	2,650
Philosophy and religion,	1,344
Social sciences,	2,559
Philology,	108
Natural sciences,	1,358
Useful arts,	1,157
Fine arts,	1,446
Literature,	4,399
History,	1,846
Travel,	2,788
Biography,	2,225
Fiction,	56,286

### ADDITIONAL STATISTICS

Total circulation, 1925-1926,	71,836
Total circulation, 1926-1927,	79,551
Increase in circulation,	7,715
Largest number of volumes issued in one month, March,	8,259

### CITY OF KEENE

Largest number of Volumes issued in one day, March	5, 5	10
Average daily circulation,	2	57
Total juvenile circulation,	19,02	28
Increase in juvenile circulation,	2,3-	45
Number of volumes lent to schools,	3	50
Circulation of books from school for home use,	52	23
Number of pictures lent,	3,73	33
Number of Sunday readers,	53	30
CASH ACCOUNT		
Cash on hand Nov. 29, 1926, \$5 00		
Received from fines, non-resident fees, etc., 780 86		
·		
	\$785 8	36
EXPENDITURES		
Deposited with City Treasurer, fines, etc.,	\$754 1	l2
Express, \$2 19		
Freight and truckage, 7 02		
Postals and stamps, 11 11		
Supplies, 4 17		
Shoveling snow, 2 25		
	$26 \ 7$	4
Cash on hand Nov. 29, 1927,	5 0	00
-	\$785 8	36

To be refunded to book account, express, etc., \$26.74.

460

## REPORT OF CITY SOLICITOR

To His Honor the Mayor, and members of the City Councils:

I beg to submit herewith my report as City Solicitor.

I have prosecuted in our Municipal Court violations of the City Ordinances, and such criminal matters as are within my jurisdiction. These have all been disposed of in this court with the exception of two, which by appeal are now pending in the Superior Court. These are offenses against the New Hampshire liquor laws, and are as follows:

1. State vs. Mary Navish.

2. State vs. George Potwine.

Both of these cases should be disposed of by plea or by trial at the present term of the Superior court.

The Zoning Ordinance became effective in this City on January 3, 1927. The application of the principles of this Ordinance to conditions here existing has raised many interesting and difficult questions. I have endeavored to give written opinions upon the most important of these; and without laying down principles too general in their nature have endeavored to apply the Ordinance to each concrete case as it arose. Zoning enactments are relatively new, and the future success of the zoning principle here, as elsewhere, depends upon the equitable application of it. The main purpose of the Zoning Law should be kept clearly in mind, but its application should be as liberal as that purpose will allow. Zoning acts are an admitted interference with the use of one's property, but the principle of these acts has been upheld by the United States Supreme Court in Euclid v. Ambler 71 U. S. (L. Ed.) 171. It has also been upheld in most state courts.

Two petitions for abatement of taxes assessed upon the Keene Country Club were pending on January 1, 1927. These eases were heard before Hon. George A. Wagner, of Manehester, as Master appointed by the Superior Court. Arthur Olson, Esquire, the former City Solieitor, assisted me in trying these cases in behalf of the City. Philip H. Faulkner, Esquire and Chester B. Jordan, Esquire, both of Keene, appeared in behalf of the Keene Country Club, which objected to an assessment upon this property for the years 1925 and 1926 of Fifty Thousand Dollars. Written arguments have been furnished by the attorneys engaged in the ease and an early decision is expected. These eases are on the Superior Court Docket as follows:

Equity No. 869-Keene Country Club v. City of Keene

Equity No. 1038-Keene Country Club v. City of Keene.

A petition for abatement for the year 1927 (Equity No. 1162) has also been filed. The disposition of this case will depend upon the result of the cases already tried.

Two other petitions for tax abatement for the year 1926 are pending against the City. These are:

Equity No. 1048-Demetrius Latchis v. City of Keene.

Equity No. 1126-Demetrius Latchis v. City of Keene.

These eases have not yet been tried. In the first, the petitioner seeks an abatement from a valuation of \$304,100 placed by the Assessors upon his property in Keene. In the second, he appeals from an additional assessment of \$20,000, placed upon a part of his property alleged to have escaped taxation on April 1, 1926.

There is also pending in the Superior Court an action brought by Harry F. Mason against the Portland Construction Company, in which the City of Keene and the Maryland Casualty Company are named as defendants. This suit is brought by the plaintiff to recover for labor and materials furnished the Portland Construction Company in 1922, when that company by contract with the City, did some cement work upon its streets. This claim is for \$1,545.51, with interest from 1922. The Maryland Casualty Company furnished a bond to

protect the City in the completion of the contract. This case should be disposed of before January 1, 1928. It is:

Portland Construction Company Equity No. 1106—Harry F. Mason vs. Portland Construction Company, City of Keene and Maryland Casualty Company. There are no civil actions pending against the City.

Respectfully submitted,

ROY M. PICKARD,

City Solicitor.

# REPORT OF SUPERINTENDENT OF CEMETERIES

To His Honor the Mayor and Gentlemen of the City Councils:

The undersigned respectfully submits the report of the Cemetery Department for the year ending November 30, 1927.

The regular routine work has progressed in the customary manner.

Last Spring all the fences were painted and a new fence was built on Lineoln St.

A new road roller has been purchased which is a great aid in keeping the roads in condition.

All roads in West Keene Cemetery have been graveled and considerable forestry work has been done.

This Fall the truck has been overhauled and four new tires purchased, the first since the truek was bought. The old tires were used for 12,000 miles. Besides using the truck for hauling purposes it is used to scrape, roll and plow the roads, pull stumps and snake logs.

During the year thirty-five new lots have been developed. One thirty-two grave lot was deeded Gordon-Bissell Post American Legion.

There have been one hundred and twenty-nine burials, one reburial and one removal.

The receipts for the year are as follows:	
July, 1927,	\$290 40
August, 1927,	833 00
September, 1927,	$424 \ 25$
October, 1927,	$683 \ 00$
November, 1927,	$335 \ 00$

\$2,565 65

The foregoing amount has been deposited with the City Treasurer and I hold vouchers for the same.

Respectfully submitted,

BESSIE H. WHITE,

Agent.

Keene, N. H., November 30, 1927.

# REPORT OF DIRECTOR OF PUBLIC PLAYGROUNDS

### PLAYGROUND REPORT FOR THE SUMMER OF 1927

For this season the policy of locating playgrounds upon public school grounds was dropped, and Wheelock Park and the Wade Across were used for public play purposes. Both Wheelock Park and the Wade Across were open all day from nine until four every day except Saturday and Sunday, from July 5th to Aug. 27th. weather conditions permitting.

The playgrounds were actually opened thirty-seven full days, or seventy-four sessions, with a total attendance of sixtyfour hundred averaging about one hundred and seventy-five per day, of which approximately one hundred and fifteen were at Wheelock Park and sixty at the Wade Across.

Wheelock Park again proved its great value to the city as a play center, being ideally equipped for the purpose for which it is used. The Wade Across, the city's swimming pool for the children, was very popular, particularly during the hot weather of July, when capacity crowds were a daily occurrence. Approximately twenty children learned to swim and passed the beginners test. As many more passed the advanced Swimmer's test and ten passed the Junior or Senior Red Cross examinations, William Connor, in charge of the Wade Across and swimming activities, successfully passed the test of the Red Cross for examiner in lifesaving.

The old bath house at the Wade Across was destroyed during the winter, and a new one with sections for both boys and girls was installed. The playground season closed August 27th with a big field day at Wheelock Park. Races for all ages were run off, a dodge ball tournament was held and a girls' contest and a boys' contest held in horse shoe pitching.

The horse shoe tournaments were exceptionally interesting and were the feature of the day, there being much spirited competition for the prizes. Refreshments were served to the children at noon.

The playgrounds were again in charge of Mr. Drew, assisted at Wheelock Park by Mrs. Drew, and at the Wade Across, by William Connor and Robert Greene.

Respectfully submitted,

HAROLD F DREW,

Director of Playgrounds.

Dec. 1, 1927.

#### CITY OF KEENE

## REPORT OF OVERSEER OF POOR

To His Honor the Mayor and Gentlemen of the City Councils:

I hereby submit the annual report for the year ending December first, 1927.

I wish at this time, to thank on behalf of the City the Bureau of Public Service, the Keene District or Visiting Nurse Assn. the Cheshire County Humane Society, and all Churehes, societies and private Citizens who have in any way aided the poor people of the City, and I can assure them that their thought and generosity has been greatly appreciated, and I feel that with the very fine cooperation which we have with all of this group, that the poor people of the City are very well taken eare of.

During the year I have furnished aid to City and County dependents, also dependent soldiers and their families, as follows:

### CITY PAUPERS

Bruder, Mrs. Alexander K.,	\$110 00
Breed, Mary E.,	$180 \ 00$
Beauregard, George, (children),	266 67
Breed, John,	$12 \ 00$
Besaw, Mrs. Lawrenee,	$9 \ 49$
Darby, Mrs. Laura,	$315 \ 00$
Doe, John,	$50 \ 00$
Eaton, James,	260 00
Foley, Mrs. William,	$243 \ 18$
Fellows, Mrs. Ellen,	$70 \ 75$
Fisher, Mrs. Rodney,	$25 \ 00$
Gee, Grover,	25 $34$
Hulslander, Mrs. Peter,	$180 \ 00$

Horrigan, Ellen,	180	00
Hubbard, Mrs. William,	35	00
Jonaitis, Elizabeth,	18	00
Locke, Kenneth,	182	75
Lecuyer, Jean,	14	91
Mason, George E.,	150	00
Nickoln, Mrs. Jennie,	37	00
O'Connor, Dennis,	119	12
Parkhurst, Charles,	368	99
Piper, Mrs. Gladys,	35	00
Patterson, Charles E.,	36	00
Punt, Arthur,	26	43
Snow, Olin,	260	00
Smith, Charles S.,	140	00
Stacy, Charles,	260	00
Stone, Mrs. Ella,	159	50
Ward, Ada,	260	00
Wyman, Frank H.,	532	00
Wellington, Mary E.,	192	00
Weeks, Mrs. Ellen,	78	27
Young, William,	132	00

\$4,964 40

CITY DEPENDENT	SOLDIERS	AND W	TIDOWS
Aid to a soldier,		\$107	50
Aid to a soldier,		62	75
Boyle, Mrs. Emily,		6	10
Bradbury, Mrs. Harry,		877	53
Cummings, Mrs. Lucrecia,		10	00

\$1,063 88

During the year I have collected and deposited with the City Treasurer as follows:

.

### CITY OF KEENE

# August first from Dartmouth College

\$50 00

### FRED C. NIMS,

Overseer of Poor.

Keene, December 1, 1927.

COUNTY PAUPERS		
From Oct. 1, 1926 to Oct. 1,	1927	
Arnold, Edeith,	\$7	25
Burke, Effie,	39	61
Barcom, William,	26	50
Curren, Johanna,	144	00
Coffie, Mrs. Edward,	155	00
Cheever, Salma,	117	85
Croteau, Henry,	89	82
Davis, George W.,	48	56
Duplissie, John,	19	00
Davis, Olive,	13	35
Davis, Herbert,	10	00
Duplease, Henry,	40	90
Doe, John,	3	62
Farnum, Mrs. Charles,	144	00
Flibotte, Emma,	120	00
Fisher, Milton,	97	28
Gunnerson, Mrs. George,	27	50
Hall, Frances and Levi,	146	30
Houghton, Mrs. Artemus,	15	00
Higgins, Merrill,	56	71
Hayden, Walter,	15	00
Johnson, Anna,	144	00
Larkin, Annie,	108	00
Longiver, Isaac,	25	00
La Clare, Mrs. Clayton,	12	60
McCauley, Peter,	2	50
McCann, Mrs. Charles,	200	00

### 470

Mahar, Nellie,	$120 \ 00$
Magner, James,	$186 \ 85$
Nickols, Charles,	3 00
Petts, Mrs. Henry,	<b>132 0</b> 0
Puppolos, James	<b>96</b> 36
Pierce, John,	48 00
Purrier, Stephen,	71 04
Robideau, Charlott,	$40 \ 00$
Secore, Lesdore,	$214 \ 42$
Sargent, Harry,	23 5 <b>6</b>
Sprague, Mrs. Roy,	<b>601</b> 57
Trubiano, Frank,	60 00
Turner, Lester,	124 50
Wilmot, Mrs. Vera,	$45 \ 00$

\$3,595 65

COUNTY DEPENDENT	SOLDIERS AND	WIDOWS
Moultrop, Sarah,	\$178	50
Aid to a soldier,	10	74
Aid to a soldier,	20	00

**\$209 24** 

During the year I have collected and deposited with the City Treasurer as follows:

	FROM	CHESHIRE	COUNTY	PAUPER A	CCOUNT
May	14,			\$2,27	3 0 <b>9</b>
Oct.	26,			1,322	2 56

\$3,595 65

#### CITY OF KEENE

### FROM CHESHIRE COUNTY DEPENDENT SOLDIER'S ACCOUNT

.

\$209 24

FRED C. NIMS,

.

Overseer of Poor.

Keene, December 1, 1927.

472

# REPORT OF CLERK OF UNION SCHOOL DISTRICT

To the Honorable Board of Mayor and Aldermen of the City of Keene:

I, Wilton H. Spalter, Clerk of Union School District, hereby certify, That at the Annual Meeting of said district, held on the 24th day of March, A. D., 1927, it was voted to raise and appropriate the current year the following named sums:

	0
For the support of schools, etc.,	\$167,505 00
For construction and equipment,	2,000 00
For per capita tax,	4,064 00
For payment of debt,	30,000 00
For payment of interest,	5,701 25

And I hereby further certify, that Marion B. Nims, Roy M. Pickard and Walter M. Hubbard were duly elected for the term of three years next ensuing; and that Harry C. Shaw was duly elected for the term of one year next ensuing, as members of the Board of education of Union School District.

### WILTON H. SPALTER,

### Attest: WILTON H. SPALTER, Clerk.

Assessment to be raised by taxation, \$209,270.25.

\$209,270 25

# REPORT OF POLICE COMMISSIONERS

To His Honor the Mayor and Board of Aldermen:

The board of Police Commissioners respectfully submit the following report for the quarter ending February 28, 1927.

Number of arrests: Males, 94; Females, 3; Total, 97.

37 1

For the following offences:

	Number
Assault,	6
Assault upon officer,	1
Attempting rape,	1
Breaking and entering,	5
Carrying concealed weapons,	1
Disorderly conduct,	5
Disturbing the peace,	2
Drunkenness,	40
Escaped prisoners,	1
Adultery,	2
Idle person,	1
Insane,	2
Larceny,	8
Non support,	2
Street walking,	2
Stubborn child,	1
Violating liquor law,	15
Violating auto law,	1
Safe-keeping,	1
Returned to County Farm,	1
Number of persons given lodgings,	371

ANNUAL REPORT	475
Lights left burning by mistake,	109
Lights not burning,	-61
Value of goods left out after hours,	\$25 00
Lost and stolen property recoverd,	430 00
Doors, found unlocked and opened,	142
Received for private police work and deposited with	
city treasurer,	\$246 00

# For the Board of Police Commissioners,

## PHILIP H. FAULKNER,

Clerk.

Keene, N. H., March 1, 1927.

# REPORT OF POLICE COMMISSIONERS

To His Honor the Mayor and Board of Aldermen:

The Board of Police Commissioners respectfully submit the following report for the quarter ending May 31, 1927.

Number of arrests: Males, 109; Females, 0; Total 109.

For the following offences:

	Number
Assault,	6
Attempting rape,	1
Auto speeding,	5
Bastardy,	2
Breaking and entering,	1
Disturbing the peace,	2
Drunkenness,	39
Escaped prisoners,	3
Forgery,	1
Over loading,	3
Riding on sidewalk,	1
Adultery,	2
Larceny,	4
Non support,	2
Violating liquor law,	15
Violatng auto law,	6
Driving drunk,	5
Runaways,	2
Setting fires,	7
Violating game laws,	1
Deserter,	1
Number of persons given lodgings,	419

.

Lights left burning by mistake,	122
Lights not burning,	86
Value of goods left out after hours,	\$135 00
Lost and stolen property recovered,	\$370 00
Doors found unlocked and opened,	202
Received for private police work and de-	
posited with city treasurer,	<b>\$101</b> 00

## For the Board of Police Commissioners,

## PHILIP H. FAULKNER,

Clerk.

Keene, N. H., June 1, 1927.

# REPORT OF POLICE COMMISSIONERS

To His Honor the Mayor and Board of Aldermen:

The Board of Police Commissioners respectfully submit the following report for the quarted ending August 31, 1927.

Number of arrests: Males, 133; Females, 2; Total, 135.

Manuhan

For the following offences:

.

	Number
Assault,	4
Auto speeding,	10
Breaking and entering,	5
Carrying concealed weapons,	1
Disorderly conduct,	2
Drunkenness,	45
Escaped prisoners,	3
Forgery,	1
Manslaughter,	1
Violating fish and game law,	3
Speeding,	6
Fugitives from justice,	2
Insane,	1
Larceny,	8
Non support,	2
Obtaining money under false pretenses,	1
Violating liquor law,	21
Violating auto law,	12
Driving drunk,	5
Safe keeping,	1
Vagabond,	1
Arrested for out-of-town officers,	2

ANNUAL	REPORT	479
--------	--------	-----

Number of persons given lodgings,	269
Lights left burning by mistake,	92
Lights not burning,	115
Lost and stolen property recovered,	<b>\$950</b> 00
Doors found unlocked and opened,	139

For the Board of Police Commissioners,

# PHILIP H. FAULKNER,

Clerk.

Keene, N. H., September 1, 1927.

# REPORT OF POLICE COMMISSIONERS

To His Honor the Mayor and Board of Aldermen:

The Board of Police Commissioners respectfully submit the following report for the quarter ending November 30, 1927.

Number of arrests: Males, 154, Females, 0; Total, 154.

For the following offences:

	Number
Auto speeding,	11
Breaking and entering,	2
Disorderly conduct,	2
Drunkenness,	94
Escaped prisoners,	1
Forgery,	1
Manslaughter,	1
Fugitives from justice,	1
Insane,	2
Larceny,	3
Non support,	3
Obtaining money under false pretenses,	2
Violating liquor law,	13
Violating auto law,	9
Driving drunk,	9
Number of persons given lodgings,	324
Lights left burning by mistake,	131
Lights not burning,	72
Value of goods left out after hours,	\$27 00
Lost and stolen property recovered,	\$550 00
Doors found unlocked and opened,	218

Received for private police work and deposited with city treasurer,

\$333 00

For the Board of Police Commissioners,

PHILIP H. FAULKNER,

Clerk.

.

Keene, N. H., December 1, 1927.

.

a

# REPORT OF CHIEF ENGINEER OF FIRE DEPARTMENT AND CITY ELECTRICIAN

To His Honor the Mayor and Board of Aldermen:

Keene, N. H., Nov. 30, 1927

I hereby submit my annual report for the year ending November 30, 1927. The following alarms were answered by the Department:

16 bell alarms; 228 still alarms; 9 out-of-Town calls, making a total of 253 alarms.

The estimated value of buildings damaged by fire,	\$270,800 00
Damage to buildings,	5,244 80
Insurance on said buildings,	205,550 00
Insurance paid,	5,244 80
Value of contents of said buildings,	26,370 68
Damage to said contents,	10,438 74
Insurance on property,	20,400 00
Insurance paid,	10,438 74

## APPARATUS AND FORCE

The apparatus and force of the department under a Chief and three Assistant Chiefs, located on Vernon Street is as follows:

Keene Steam Fire Engine and Hose Company—John A. Denison Captain, and 24 men.

Washington Hook and Ladder Company—Frank W. Streeter Captain, and 19 men.

Deluge Hose Company—Elwin H. Applin Captain, and 19 men.

Kissel Combination chemical and hose.

Mack Ladder Truck and Chemical.

Reo Combination Chemical and Hose.

Ahrens Fox 750 gallon pumping engine hose and booster. Amoskeag Steamer, tractor drawn.

Deluge Combination, horse drawn.

Relief Ladder Truck, horse drawn.

The department has on hand 9,400 feet of serviceable hose, 1,500 feet of linen hose at South Keene, 150 feet of unserviceable hose.

About 600 feet discarded during the year.

The old hose has been turned over to Water Department.

The fire hose thread of the department has been standardized by cutting it to  $7\frac{1}{2}$  threads to the inch which is now the National Standard thread.

As the life of fire hose is about ten years, a thousand feet should be purchased the coming year to offset the amount discarded each year.

During the year a new Chiefs car has been purchased, an Oldsmobile Six Coupe to replace the Overland which has been in service about four years.

The motor apparatus and its equipment, including tools are in very good condition.

The Fire Alarm System and its equipment is also in very good condition. There has been quite a lot of work done on the system during the year. Some of this work is changing over on joint-line construction also where new poles are set, also we had a cross with the Electric Light Co. high voltage circuit which caused damage to the underground wires and the Fire Alarm Repeater.

Box 47 has been placed on a pole near Keene Glue Co's Office, this box was down on the side of the office, its present location is more convenient for the public.

57 permits for new nouses.

70 permits for new garages.

45 permits for other buildings, (sheds, hen houses, etc.)

41 permits for additions.

31 permits for alterations and remodeling. 8 permits for moving and dismanteling.

## RECOMMENDATIONS

The board of Engineers recommend the purchase of 1,000 feet of fire hose.

Also a Fire Alarm Box Pedestal for the corner of Main and Railroad sts., and the removal of the pole where Box 8 is now located.

The replacement of the old flush hydrants by post hydrants on lower Winchester Street and Roxbury Street.

In the near future a Foam Generator should be purchased as this is the only equipment to subdue large gasoline and oil fires, as the City has a large amount of gasoline in storage and quite a number of oil burners.

To His Honor the Mayor and Members of the Joint Standing Committee on Fire Department, Members of the Board of Engineers, Officers and members of the department, and to the public, I extend my sincere thanks and appreciation for the aid and support rendered me during the year.

EUGENE B. RILEY,

Chief Engineer.

### ANNUAL REPORT

## FIRE ALARM TELEGRAPH

- Box 5 Main Street at Community Hospital.
- Box 6 Main Street cor. Emerald.
- Box 7 St. James Street opp. Holbrook Wholesale Grocery.
- Box 8 Main Street corner Railroad.
- Box 9 Central Square on City Hall.
- Box 13 Railroad Street at Beaver Mills.
- Box 14 Water Street corner Grove.
- Box 15 Water Street corner South Lincoln.
- Box 16 Main Street corner Marlboro.
- Box 17 Main Street corner Baker.
- Box 18 Marlboro Street corner Kelleher.
- Box 19 Lower Marlboro Street.
- Box 113 Railroad Street corner 93rd.
- Box 114 Water Street at Keene Woodenware Co.
- Box 115 Church Street corner Valley.
- Box 118 Marlboro Street corner Martin.
- Box 142 Willow Street.
- Box 143 Myrtle Street at Kingsbury Mfg. Co.
- Box 174 Main Street at Edgewood.
- Box 182 Congress Street at Keene Artistic Narrow Webb.
- Box 22 Vernon Street on Fire Station.
- Box 23 Roxbury Street corner Beech.
- Box 24 Beaver Street corner Dover.
- Box 25 Washington Street near Giffin.
- Box 26 Spring Street corner Brook.
- Box 27 Washington Street corner Washington Avenue.
- Box 28 Beaver Street corner North Lincoln.
- Box 31 Washington Street opposite Pine.
- Box 32 Elm Street corner High.
- Box 33 Washington Street corner Cottage.
- Box 35 Court Street corner Prospect.
- Box 36 Elm Street corner North.
- Box 37 Mechanic Street corner Pleasant.
- Box 41 Middle Street corner Centre.

- Box42West Street corner School.Box43West Street corner Ashuelot.Box45Castle Street corner Barker.
- Box 46 Court Street corner School.
- Box 47 Court Street at Glue Co.
- Box 51 Winchester Street corner Blake.
- Box 52 Emerald Street corner Ralston.
- Box 53 Winchester Street corner Winchester Court.
- Box 54 Island Street at New England Box Co.
- Box 57 Pearl Street South of track.
- Box 521 Emerald Street at Boston & Maine Shops.
- Box 65 South Keene at Chair shop.
- Box 72 West Street corner Park Avenue.
- Box 73 Park Avenue corner Arch.

2 blows, still alarm; 3 blows, all out; 12, military call; 122, brush fire call.

# NO SCHOOL STORM SIGNALS

Three (3) blasts, (approximately 5 seconds long at 3 second intervals) on steam whistle at Impervious Package Co. and Keene Woodenware Co. or C. L. Russell Chair Co.

In stormy weather, notice to be telephoned from School Office, as follows:

8:05 a. m. Signal-No forenoon session.

1:05 p. m. Signal-No afternoon session.

11:05 a. m. Signal—One session. Grades above the second will remain at school until one o'clock.

IVE	υ	tic fire imney u't h'se fire roof boiler mat'chs
TUS	Cause of Fire	
27, INC	Cause	Chimney Chimney Unknown Chimney Chi
30, 192	Total or Partial Loss	Partial Fartial
NOV.	Insur- ance Paid	\$96.00 35.00 35.00 35.00 35.00 35.00 35.00 35.00 35.00 35.00 10.438.74 10.438.74
6, TO	rs l nsur- ance	\$1,600 1,000 800 4,000 1,500 1,500
l, 1926	CONTENTS Damage	\$96.00 10.00 35.00 17.50 3,100.24 180.00 10,438.74
DEC. 1	Value	\$1,600.00 2,500.00 1,000.00 1,000.00 1,000.00 5,270.68 5,270.68 5,000.00
FROM	Insur- ance Paid	$\begin{array}{c} \$30.00\\ 15.00\\ 25.00\\ 25.00\\ 25.00\\ 25.00\\ 367.00\\ 367.00\\ 367.00\\ 367.00\\ 100.00\\ 100.00\\ 100.00\\ 100.00\\ 100.00\\ 118.81\\ 17.50\\ 118.81\\ 117.50\\ 118.81\\ 117.50\\ 118.81\\ 117.50\\ 117.50\\ 117.50\\ 117.50\\ 117.50\\ 117.50\\ 118.81\\ 117.50\\ 117.50\\ 117.50\\ 117.50\\ 117.50\\ 117.50\\ 117.50\\ 117.50\\ 117.50\\ 117.50\\ 118.81\\ 117.50\\ 117.5$
ENE	BUILDINGS 1nsur- ance	$\begin{array}{c ccccccccccccccccccccccccccccccccccc$
OF KF	BU Damage	$\begin{array}{c} \$30.00\\ \$330.00\\ 155.00\\ 355.00\\ 255.00\\ 367.00\\ 367.00\\ 367.00\\ 367.00\\ 367.00\\ 367.00\\ 367.00\\ 367.00\\ 75.00\\ 75.00\\ 75.00\\ 75.00\\ 75.00\\ 10.00\\ 17.50\\ 17$
CITY	Value	\$1,200.00 7,500.00 7,500.00 7,500.00 7,500.00 7,500.00 7,500.00 7,500.00 3,500.00 3,500.00 5,000.00 0000000 5,000.00 0000000000
N THE	Occupant	ants
ING I	Ŏ	Same " Tenauts Same Tenants Same
STATEMENT OF FIRES OCCURRING IN THE CITY OF KEENE FROM DEC. 1, 1926, TO NOV. 30, 1927, INCLUSIVE	Owner	<ul> <li>B. Jenkins</li> <li>B. Jenkins</li> <li>H. A. Nims</li> <li>Louis Harper</li> <li>E. M. Wheeler</li> <li>E. M. Wheeler</li> <li>E. &amp; J. Reynolds</li> <li>Keene Home Bldrs</li> <li>Silas Spring</li> <li>E. A. Rudolph</li> <li>T. &amp; M. Gogan</li> <li>T. &amp; M. Gogan</li> <li>L. J. Foster</li> <li>L. G. Sutton</li> <li>F. Steele</li> <li>Britton</li> <li>M. Porter</li> <li>R. F. Carroll</li> <li>B. M. R. R. Porter</li> <li>R. F. Carroll</li> <li>B. M. R. R. Porter</li> <li>R. F. Carroll</li> <li>B. M. R. R. Whipple</li> <li>Burk F. Whipple</li> <li>Burk F. Whipple</li> <li>J. G. Sutton</li> <li>J. G. Sutton</li> <li>J. C. Bracq</li> </ul>
IT OF FIR	How occupied	Dwelling
EMEN	Class of Buildings	Wood Wood Wood Wood Brick Wood
STAT	Date	Jan. 20 Jan. 1926 Jan. 27 Jan. 27 Jan. 27 Kar. 28 Mar. 28 Mar. 28 Mar. 28 Mar. 28 Mar. 28 Mar. 28 Nov. 6 Nov. 6

JOHN H. SIMPSON, Clerk.

# REPORT OF SEALER OF WEIGHTS AND MEASURES

To the Honorable Board of Mayor and Aldermen of the City of Keene:

I have tested and sealed all of the scales, measures and gasoline pumps that are being used. I have not found any serious violation of the laws in relation to Weights and Measures. I would call attention to all dealers and users of gasoline to the ruling that all dealers in gasoline should test their pumps every morning before selling, as all pumps are liable to run down during the night and give short measure the first pumping in the morning.

I am glad to report that Mr. Leon Cummings has installed on Commercial Street, a new 20 ton scale and is ready to do public weighing. I have tested the scales and found them all right in every respect.

### EDWIN D. HAYWARD,

Sealer.

Keene, Dec. 1, 1927.

ANNUAL REPORT

# REPORT OF TAX COLLECTOR

To the Honorable Board of Mayor and Aldermen: I herewith submit the following report: WATER COLLECTIONS Amount collected on meters, \$46,929 44 Deposited with treasurer, \$46,929 44 AUTOMOBILE PERMITS Amount collected, \$25,616 36 Deposited with treasurer, \$25,616 36 1927 TAXES Amount to be collected, \$488,347 23 Discount allowed, \$4,709 06 Collected and deposited, 391,965 06 91,673 11 Uncollected, \$488,347 23 1926 TAXES Balance last report, \$81,599 04 Interest, 1,802 88 \$83,401 92 Deposited, \$77,389 08 Abatements, 1,045 92 Uncollected, 4,966 92 \$83,401 92 1925 TAXES Balance last report, \$1,582 72 Interest, 193 77 \$1,776 49

490	CITY OF KEENE			
Deposited, Uncollected,		\$1,344 432		
				\$1,776 49
	1924 TAXES			
Balance last report, Interest,		\$3,556 142		
				40.000 CF
Deposited,		\$613	27	\$3,698 67
Uncollected,		\$3,085	40	
				\$3,698 67
	1923 TAXES			
Collected and deposite	d,	56 32		
Interest,				
				<b>\$</b> 88 <b>50</b>
Collected and deposite	1922 TAXES	\$79	67	
Interest,	·••,	17		
				<b>\$</b> 97 57
	1921 TAXES			
Collected and deposite	d,	\$50		
Interest,		23		
				\$74 27
	1920 TAXES	<b>*</b>	00	
Collected and deposite Interest,	d,	•	00 65	
				<b>\$</b> 8 65
				φ0 00

## 1919 TAXES

Collected and deposited,	\$3 00	
Interest,	$2 \ 43$	
		\$5 43
1918 TAXES		
Collected and deposited,	\$2 00	
Interest,	1 83	
		10 00

\$3 83

Respectfully,

BERTRAM A. POWERS,

Collector.

Keene, N. H., Nov. 30, 1927.

# REAL ESTATE ABATEMENTS FOR 1926

Ashuelot Citizens National Bank, bank stock, error,	\$100	00
Bigelow, William C., no horse,	1	25
Carney Isabelle, house unfinished,	35	00
Callahan, William J., over assessment,	12	50
Davis, Fred W., watering trough,	3	00
Edson, Lena, watering trough,	3	00
Frink, Carl, over assessment,	3	75
Gane, Hazel, not taxable,	2	50
Grand Union Tea Co., moved to Winchester,	7	50
Hills, C. Austin, D. T.,	65	00
Hulslander, Delia, charity,	5	00
Kingsbury, Charles A., over assessment,	5	00
Kingsbury, Ida, over assessment,	17	50
Krumviede, Otto, over assessment,	<b>37</b>	50
LaPlante, George, not taxable,	7	50
Lombard, Byrdis, over assessment,	25	00

Loranger, Deali, charity,	13	75
Massielo, Mattio, over assessment,	7	50
Nelmes, Thomas, D. Tax,	2	50
Pearson, William and Fred, error,	12	50
Perham, Murray, D. Tax,	15	00
Peterson, Fred, watering trough,	3	00
Peterson, John A., over assessment,	5	00
Redding, Belle, over assessment,	7	50
Scripture, Charles W., Spanish W. Veteran,	25	00
Seitzinger, Alfred, no horse,	2	50
Tetreault, Ceasarie, charity,	17	50
Whipple, George, D. Tax,	2	50
Wood, Frank, timber cut, .	50	67

### POLL TAX ABATEMENTS FOR 1926

Adams, Beatrice B., lives in Boston. Adshade, Grace, moved to Nashua. Adshade, Morley, moved to Nashua. Amlaw, Octavie, not taxable. Antonocoulos, Charles, charity. Applin, Fanny, not taxable. Bagley, Mrs. J. S., dead. Barcomb, Clara, charity. Barcomb, William, charity. Barrett, Emily, lives in New York. Barrett, Frank A., over 70. Bassett, Mrs., not known. Beauregard, George, charity. Beauregard, John, charity. Benson, Hilda, not taxable. Bergeron, Julius, over 70. Bergeron, Mary, not taxable. Beets, Georgianna, error. Bishop, Watson, here temporarily. Blake, Henry, moved to Greenfield, Mass.

Blake, Ruth, moved to Greenfield, Mass. Blythe, Albert, over 70. Boardman, Lizzie, not known. Bodwell, Mrs. Georgia, not taxable. Boin, John, World War Veteran. Bordren, James, duplicate paid. Bourdette, William, here temporarily. Boutelle, John, paid in Nashua. Bowen, Henry, error. Bradbury, Mary, charity. Bradford, Harold, World War Veteran. Brassier, Ola, charity. Brenton, Elsie, unknown. Briggs, William, lives in Portland, Me. Britton, William H., over 70. Broulette, Walter, not taxable. Brown, John, over 70. Buck, Munroe, World War Veteran. Buffum, George, paid in Washington, Buffum, Charlotte, paid in Washington. Burlock, Elsie, unknown. Burlock, Frank, unknown. Call, Harold, not 21. Canaven, Margaret, not taxable. Candello, Domenica, over 70. Carkins, William, paid in Marlboro. Carle, Henry D., World War Veteran. Carter, Daisy, not 21. Cayer, Laura, removed to Fitchburg. Cayer, Odelin, removed to Fitchburg. Clark, Willard D., not 21. Coffey, Margaret, charity. Colby, Clara, not taxable. Colby, Louis, not taxable. Colgrove, Kate, soldiers widow.

Colter, Frank, World War Veteran. Columbus, Elsie, not 21. Conboy, Gordon, not taxable. Corey, Francis, over 70. Corey, Mrs. Francis, not taxable. Cowdry, Charles, paid in Vermont. Cross, Joseph, sickness. Cross, Mary Ann, siekness. Cross, Margaret, removed to Dover. Cummings, Eleanor, paid in Boston. Cummings, Leon, paid in Boston. Curtis, James, unknown. Curtis, Mrs. James, unknown. Davis, George, over 70. Davis, Mrs. George, charity. Dean, Eleanor, not taxable, DeBell, George, paid in Winchester. Dedo, George, duplicate paid. Dedo, Mary, duplicate paid. Derby, Beulah, not taxable. Derosier, Mary, dead. DeSalvio, Pietro, not taxable. DeSalvio, Domenico, not taxable, Derosir, Mary, duplicate. DeZotto, Demosthenes, not taxable. DeZotto, Mrs. Demosthenes, not taxable. Dinkle, Hazel, not 21. Dixon, Lena, left town. Dixon, Otis, left town. Dodge, Merrill, duplicate. Donahue, Albert, lives in Nashua. Donovan, Daniel, home in Haverill. Donovan, Nellie, home in Haverill. Donovan, J. C., not taxable. Doody, Addie, lives in Chicago.

Drown, Earl, removed to Woodsville. Drown, Mabel, removed to Woodsville. Duffy, Mary, not taxable. Dutrizare, Emil, not 21. Elliot, John, World War Veteran. Elliot, Florence, charity. Ellis, Louise, not taxable. Farr, Fred, over 70. Fassett, Laura, soldiers widow. Faulkner, Martha, not taxable. Fitzgerald, Nora, charity. Fortier, Lydia, sickness. French, Mrs. Lester, duplicate. Gardner, Robert, World War Veteran. Goodrich, Wallace, World War Veteran. Gordon, Samuel, World War Veteran. Gorman, Katc, not taxable. Gould, Silas, lives in Connecticut. Gould, Mrs. Silas, lives in Connecticut. Gray, Alfred, World War Veteran. Green, Malcome, paid in Munsonville. Green, Ralph, paid in Munsonville. Guptell, Minnie, unknown. Guptell, Nahum, unknown. Guyette, Joseph, duplicate. Guyette, Marion, not 21. Hadley, William, World War Veteran. Hall, Lucile, not taxable. Harris, George, over 70. Harris, Julia, not taxable. Harrison, Violet, not taxable. Hart, Ai, World War Veteran. Haskell, Eva, not taxable. Hebert, Lionel, duplicate paid. Hebert, Helen, duplicate paid.

Henderson, Alfred, Spanish War Veteran. Henderson, William, duplicate, paid. Hewett, James, lives in Ashuelot. Hodge, Winifred, charity. Hoffman, Royal, not 21. Horne, Maud, not 21. Horrigan, Ellen, charity. Horrigan, John, dead. Houghton, Andrew J., Spanish War Veteran. Hulsander, Delia, charity. Hulsander, Peter, dead. Hunnewell, Lucius, not taxable. Hunnewell, Alice, not taxable. Hunt, Mrs. Jasper, not 21. Huntley, Roy, paid in Marlow. Jackson, A. B., World War Veteran. Jarvis, Mabel, not 21. Johnson, Anna, charity. Johnson, Irene, duplicate. Johnson, Josephine, charity. Johnson, Orville, lives in Maine. Jolly, Grover, not taxable. Jordan, Gladys, not 21. Judd, Fanny, removed to Maine. Judd, Frank, removed to Maine. Karr, Vivian, not 21. Kellogg, William, over 70. Kenney, Ruth, not 21. Keyes, Eugene, over 70. Kidder, M. J., over 70. Knapp, Jonah, not taxable. Knight, Beatrice, paid in Westmoreland. Knight, J. B., paid in Westmoreland. Kover, James A., removed to Lynn. Langaniere, Antoino J., removed to Connecticut.

Lane, John, unknown. Landers, John, unknown. Landry, Dora, charity. Langtry, Ethel J., not taxable. Langtry, Roy, not taxable. LaPlante, Willis, World War Veteran. LaPoint, Evangeline, paid in Harrisville. Lawes, Ada, not 21. LeClaire, Sophie, charity. Locke, Kenneth. Loiselle, Mary, not taxable. Lombard, James, World War Veteran. Lovering, Della, not 21. Lower, Eddie, not taxable. Lynch, John H., charity. Lynch, J. W., World War Veteran. LeFevre, Ruth, moved to Florida. LeFevre, Wilfred, moved to Florida. McCann, Grace, charity. McColly, Mrs. Peter, charity. McDonald, Alexander, over 70. Magner, Amy, charity. Magner, James, charity. Major, Albert, paid in Hinsdale. Melanson, Mamie, duplicate. Merchant, Sophia, not taxable. Merrill, Orrin, not taxable. Millington, Walter J., not taxable. Miner, Abigail, charity. Morenzy, Leen, lives in Derry. Mathews, Frank, paid in Marlboro. Naganznicz, Mike, duplicate. Nagine, Mrs. Frank, duplicate. Nano, Mary, charity. Nash, Edward, home in Swanzey.

Nekoforakely, Emenaul, World War Veteran. Nims, Alice, not taxable. O'Brien, William, duplicate tax. Osgood, George, paid in Nelson. Parker, Beatrice, duplicate. Parker, John H., duplicate. Patridge, Mrs. Frances, not taxable. Piper, George, charity. Piper, Gladys, charity. Porter, Alonzo, unknown. Porter, Albert, over 70. Porter, Mabel, lives in Marlboro. Porter, Mary, dead. Quinn, Madeline, not taxable. Ragne, Madeline, not 21. Reed, Coleman, address unknown. Reed, Lillian, address unknown. Reed, Mary, duplicate tax. Reed, Mrs. Parisina, not taxable. Reed, W. O., not taxable. Reed, Mrs. W. O., not taxable. Renzzulla, Elizabeth, not 21. Reyor, Mrs. Chester, not 21. Richardson, Lillian, error. Riel, Marie, charity. Riley, Ann, charity. Rixford, Madeline, not 21. Robinson, Frank, removed to Pennsylvania. Rogers, Grace, duplicate. Russell, Mrs. John, not taxable. Sanborn, Mrs., charity. Sargent, George M., over 70. Sargent, Walter F., not taxable. Secore, Lesdore, charity.

Secore, Meline, charity.

Sebastian, Sherman, not taxable. Sevigney, Edward, World War Veteran. Short, Mrs. W. J., not 21. Siart, Hugo, Spanish War Veteran. Smith, Mr. C., World War Veteran. Smith, Charles, lives in White River Jct. Stone, Edward, World War Veteran. Sweeney, Frank, dead. Sweeney, Georgianna, not 21. Sweeney, Jesse, World War Veteran. Sylvester, Frank, World War Veteran. Tacy, Annie, not taxable. Tarbox, Alice, address unknown. Tatro, Cesarie, charity. Taylor, Grace, removed to Vermont. Taylor, William, removed to Vermont. Teeha, Philip, address unknown. Thompson, Leon, not taxable. Tolman, Mary, charity. Trombley, Louie, lives in Marlboro. Trubino, Marie, removed to Boston. Trubino, Mary, duplicate. Tufts, Leland, not taxable. Tufts, Arvilla, not taxable. Twitchell, Rena, duplicate. Vigneau, Antonie, over 70. Walch, Lena, lives in Cambridge. Walsh, Rose, lives in Lawrence. Walstrom, Ruth, not taxable. Weeks, Bernard, World War Veteran. Weiner, Edna, not 21. Whitcomb, J. Fred, over 70. White, Charles A., World War Veteran. White, Carl, World War Veteran. White, Pearl, not taxable.

Whittemore, Mrs. C. C., lives in Swanzey.
Wood, Blanche, not taxable.
Wood, Lawrence, not taxable.
Wright, Walter, paid in Marlow.
Wyman, Charles, duplicate.
Young, Earl, not taxable.
Young, Mrs. Earl, not taxable.
Young, William H., World War Veteran.
Zaga, Andrew, address unknown.
Zaga, Grace, address unknown.

# EDWIN D. HAYWARD, GEORGE H. LESURE, RALPH E. PROCTOR,

Assessors of Keene

Dec. 1, 1927.

# REPORT OF CITY AUDITOR

To His Honor the Mayor and Members of the City Councils:

I have examined the bonds, notes, deposit books, and other securities belonging to the City in the hands of the city treasurer and the trustees of trust funds, and find the same correctly set forth in the proper schedules to be printed in the annual report.

I have also examined the books and vouchers of the several officers and find that their collections and deposits for the year ending November 30, 1927, were as follows:

	Receipts	Deposits
Tax collector,	\$544,135 91	\$544,135 91
City clerk,	9,611 10	9,611 10
City messenger,	1,714 00	1,714 00
A. Olsen, rent City Hall,	117 50	117 50
Librarian,	$769 \ 12$	$769\ 12$
C. E. Rodgers, supt. cemeteries,	3,544 00	3,544 00
Bessie H. White, agent cemeteries,	2,565 65	2,565 65
Supt. waterworks, sewers and drains,	9,621 88	9,621 88
Clerk municipal court,	2,996 12	2,996 12
City marshal,	680 00	680 00
Police commissioners,	105 00	$105 \ 00$
Park commissioner,	23 75	$23 \ 75$
Overseer of poor and health officer,	3,896 74	3,896 74
Chief engineer,	74 00	74 00
Supt. highway department,	12,676 93	12,676 93
City treasurer,	286,020 69	286 020 69
	\$878,552 39	\$878,552 39

I have examined, verified and allowed all claims paid by the City during the fiscal year, amounted to \$858,273.32, and the disbursements as reported by the City Clerk agree with the entries made by the Auditor in his book.

Respectfully submitted,

WALTER M. HUBBARD,

Auditor.

# VITAL STATISTICS

To His Honor the Mayor and Gentlemen of the City Councils:

In compliance with an act of the legislature, passed June session, 1887, amended by the legislature of 1889, requiring "clerks of towns and cities to furnish a transcript of the record of births, marriages and deaths to the municipal officers for publication in the annual report," I herewith submit the following:

FRANK H. WHITCOMB,

City Clerk.

.

٠

.

.

.

Age of Mother.	22302188032445123 3 22783333333333328
Age of Father.	2331         2333         2334         288         233<
Birthplace of Mother.	<ul> <li>St. Johnsbury, Vt. Acworth Chesterfield England Antona, N. Y. Brookline, Mass. Canada Marlboro Bangor, Me. Roxbury, Mass. Keene Windsor, Vt. Ireland New Boston Italy</li> <li>Nova Scotia</li> <li>Nova Scotia</li> <li>Nova Scotia</li> <li>Nova Scotia</li> <li>Nova Scotia</li> <li>Nova Scotia</li> <li>Nova Scotia</li> <li>Nova Scotia</li> <li>Nova Scotia</li> <li>Nova Scotia</li> <li>Nova Scotia</li> <li>Nova Scotia</li> <li>Nova Scotia</li> <li>Nova Scotia</li> <li>Nova Scotia</li> <li>Nova Scotia</li> <li>Nova Scotia</li> <li>Nova Scotia</li> <li>Nova Scotia</li> <li>Nova Scotia</li> <li>Nova Scotia</li> <li>Nova Scotia</li> <li>Nova Scotia</li> <li>Nova Scotia</li> <li>Nova Scotia</li> <li>Nova Scotia</li> <li>Nova Scotia</li> <li>Nova Scotia</li> <li>Nova Scotia</li> <li>Nova</li> <li>Nova</li> <li>Nova</li> <li>Nova</li> <li>Nova</li> <li>Nova</li> <li>Nova</li> <li>Nova</li> <li>Nova</li> <li>Nova</li> <li>Nova</li> <li>Nova</li> <li>Nova</li> <li>Nova</li> <li>Nova</li> <li>Nova</li> <li>Nova</li> <li>Nova</li> <li>Nova</li> <li>Nova</li> <li>Nova</li> <li>Nova</li> <li>Nova</li> <li>Nova</li> <li>Nova</li> <li>Nova</li> <li>Nova</li> <li>Nova</li> <li>Nova</li> <li>Nova</li> <li>Nova</li> <li>Nova</li> <li>Nova</li> <li>Nova</li> <li>Nova</li> <li>Nova</li> <li>Nova</li> <li>Nova</li> <li>Nova</li> <li>Nova</li> <li>Nova</li> <li>Nova</li> <li>Nova</li> <li>Nova</li> <li>Nova</li> <li>Nova</li> <li>Nova</li> <li>Nova</li> <li>Nova</li> <li>Nova</li> <li>Nova</li> <li>Nova</li> <li>Nova</li> <li>Nova</li> <li>Nova</li> <li>Nova</li> <li>Nova</li> <li>Nova</li> <li>Nova</li> <li>Nova</li> <li>Nova</li> <li>Nova</li> <li>Nova</li> <li>Nova</li> <li>Nova</li> <li>Nova</li> <li>Nova</li> <li>Nova</li> <li>Nova</li> <li>Nova</li> <li>Nova</li> <li>Nova</li> <li>Nova</li> <li>Nova</li> <li>Nova</li> <li>Nova</li> <li>Nova</li> <li>Nova</li> <li>Nova</li> <li>Nova</li> <li>Nova</li> <li>Nova</li> <li>Nova</li> <li>Nova</li> <li>Nova</li> <li>Nova</li> <li>Nova</li> <li>Nova</li> <li>Nova</li> <li>Nova</li></ul>
Birthplace of Father.	Canada Charlestown Boston, Mass. Keene W. Chazy, N. Y. Keene B. Falls, Vt. Gloucester, Mass. Swanzey Keene Westboro, Mass. Rochester Westboro, Mass. Rochester Nelson Allenburg, N. Y. Jaffrey Russia Orange, Mass. Chicago, III. Dover Elenburg, N. Y. Springfield Keene Keene Keene Keene Keene Keene
Occupation of Father.	Laborer Miner Freight Painter Farmer Shoe worker Mechanic Clerk Clerk Clerk Clerk Clerk Section man Insurance Mechanic Chair maker Laborer Laborer Farmer Laborer Farmer Laborer Farmer Clerk Shoe worker
Maiden Name of Mother.	Laura Dutile Laura Dutile Edith Wood Mabel Fairweather Josephine E. Soucise Painter Josephine E. Soucise Painter Nelie M. Bates Nelie M. Bates Nelie M. Bates Shoe worker Farmer Shoe worker Clerk Ethel Hammond Clerk Ethel Hammond Velma B. Fuller Daisy Casillo Elizabeth A. Mosher Clara Cote Elizabeth A. Mosher Clara Cote Electrician Mildred E. Barber Pamelia J. Alexander Webster Mildred E. Barber Pamer Mildred E. Maynard Laborer Leda Orlen Esther E. Maynard Laborer Leda Orlen Eva D. Lamoureaux Eva D. Lamoureaux Clerk Shoe worker
Name of Father.	<ul> <li>Israel J. Couter</li> <li>Faron W. Fisk</li> <li>Faron W. Fisk</li> <li>Bertrand G. Symonds</li> <li>Bertrand G. Symonds</li> <li>Bertrand G. Symonds</li> <li>Renouf Russell</li> <li>Herbert Fontaine</li> <li>Frank M. King</li> <li>Frank H. Way</li> <li>Philip R. Flanders</li> <li>Philip R. Flanders</li> <li>Charles P. Nash</li> <li>Charles P. Nash</li> <li>Charles P. Nash</li> <li>Charles P. Nash</li> <li>Senest W. Ball</li> <li>John Navish</li> <li>Olin L. Bowers</li> <li>Brank M. Samorungh</li> <li>Frank M. Samorungh</li> <li>Brnest W. Ball</li> <li>John J. McDonough</li> <li>Frank M. Samorungh</li> <li>Brnest M. Samorungh</li> <li>Brank M. Samorungh</li> <li>Brank M. Samorungh</li> <li>Prank M. Samorungh</li> <li>Brank M. Samorungh</li> <li>Prank M. Samorungh</li> <li>Brank M. Samorungh</li> <li>Brank M. Poulin</li> </ul>
Female. Female. Man of Stillborn. No. ofchild Ist, 2d,etc. 1 1 1 1 1 1 1 1 1 1 1 1 1	FFFXFXXXXFXXXX F XFFFXXXX
Name of Child (if any).	Cecile Mary Ann Phyllis Louise Adabelle Ellen Roy Elton Ann Elizabeth — Russell Hubert Joseph Mervyn Charles Keith Calvert Frank Alexander, Jr. Frank Alexander, Jr. Frank Henry Philip Parshley Nina Blanche Russell Leroy Helen Stella — Navish Mare Abbie Samuel Morgan Marih Arline Marih Arline Marih Lester Don Martin, Jr. Don Martin, Jr.
Date of Birth.	<b>1926</b> Nov. 29 bec. 1 bec. 1 12 12 12 1926 11 1926 11 1926 11 1926 11 1926 11 1926 11 22 23 1926 11 23 20 1926 13 20 20 20 20 20 20 20 20 20 20 20 20 20

a

тэцэ.	Age of Mo	<b>32000</b> <b>32000</b> <b>32000</b> <b>32000</b> <b>32000</b> <b>32000</b> <b>32000</b> <b>32000</b> <b>32000</b> <b>32000</b> <b>32000</b> <b>32000</b> <b>32000</b> <b>32000</b> <b>32000</b> <b>32000</b> <b>32000</b> <b>32000</b> <b>32000</b> <b>32000</b> <b>32000</b> <b>32000</b> <b>32000</b> <b>32000</b> <b>32000</b> <b>32000</b> <b>32000</b> <b>32000</b> <b>32000</b> <b>32000</b> <b>32000</b> <b>32000</b> <b>32000</b> <b>32000</b> <b>32000</b> <b>32000</b> <b>32000</b> <b>32000</b> <b>32000</b> <b>32000</b> <b>32000</b> <b>32000</b> <b>32000</b> <b>32000</b> <b>32000</b> <b>32000</b> <b>32000</b> <b>32000</b> <b>32000</b> <b>32000</b> <b>32000</b> <b>32000</b> <b>32000</b> <b>32000</b> <b>32000</b> <b>32000</b> <b>32000</b> <b>32000</b> <b>32000</b> <b>32000</b> <b>32000</b> <b>32000</b> <b>32000</b> <b>32000</b> <b>32000</b> <b>32000</b> <b>32000</b> <b>32000</b> <b>32000</b> <b>32000</b> <b>32000</b> <b>32000</b> <b>32000</b> <b>32000</b> <b>32000</b> <b>32000</b> <b>32000</b> <b>32000</b> <b>32000</b> <b>32000</b> <b>32000</b> <b>32000</b> <b>32000</b> <b>32000</b> <b>32000</b> <b>32000</b> <b>32000</b> <b>32000</b> <b>32000</b> <b>32000</b> <b>32000</b> <b>32000</b> <b>32000</b> <b>32000</b> <b>32000</b> <b>32000</b> <b>32000</b> <b>32000</b> <b>32000</b> <b>32000</b> <b>32000</b> <b>32000</b> <b>32000</b> <b>32000</b> <b>32000</b> <b>32000</b> <b>32000</b> <b>32000</b> <b>33000</b> <b>33000</b> <b>33000</b> <b>33000</b> <b>33000</b> <b>33000</b> <b>33000</b> <b>33000</b> <b>33000</b> <b>33000</b> <b>33000</b> <b>33000</b> <b>33000</b> <b>33000</b> <b>33000</b> <b>33000</b> <b>33000</b> <b>33000</b> <b>33000</b> <b>33000</b> <b>33000</b> <b>33000</b> <b>33000</b> <b>33000</b> <b>33000</b> <b>33000</b> <b>33000</b> <b>33000</b> <b>33000</b> <b>33000</b> <b>33000</b> <b>33000</b> <b>3000</b> <b>3000</b> <b>3000</b> <b>3000</b> <b>3000</b> <b>3000</b> <b>3000</b> <b>3000</b> <b>3000</b> <b>3000</b> <b>3000</b> <b>3000</b> <b>3000</b> <b>3000</b> <b>3000</b> <b>3000</b> <b>3000</b> <b>3000</b> <b>3000</b> <b>3000</b> <b>3000</b> <b>3000</b> <b>3000</b> <b>3000</b> <b>3000</b> <b>3000</b> <b>3000</b> <b>3000</b> <b>3000</b> <b>3000</b> <b>3000</b> <b>3000</b> <b>3000</b> <b>3000</b> <b>3000</b> <b>3000</b> <b>3000</b> <b>3000</b> <b>3000</b> <b>3000</b> <b>3000</b> <b>3000</b> <b>3000</b> <b>3000</b> <b>3000</b> <b>3000</b> <b>3000</b> <b>3000</b> <b>3000</b> <b>30003000</b> <b>3000</b> <b>3000</b> <b>3000</b> <b>3000</b> <b>3000</b> <b>3000</b> <b>3000</b> <b>3000</b> <b>3000</b> <b>3000</b> <b>3000</b> <b>3000</b> <b>3000</b> <b>3000</b> <b>3000</b> <b>3000</b> <b>3000</b> <b>3000</b> <b>3000</b> <b>3000</b> <b>3000</b> <b>3000</b> <b>3000</b> <b>3000</b> <b>3000</b> <b>3000</b> <b>3000</b> <b>3000</b> <b>3000</b> <b>3000</b> <b>3000</b> <b>3000</b> <b>3000</b> <b>3000</b> <b>3000</b> <b>3000</b> <b>3000</b> <b>3000</b> <b>3000</b> <b>3000</b> <b>3000</b> <b>3000</b> <b>3000</b> <b>3000</b> <b>3000</b> <b>3000</b> <b>300013000</b> <b>30001111111111111</b>	32
per.	Age of Fat	33254733328466695233333452525 3525452333358666695233333452525 3525452333388666952333335515233335 352545233335815555155515555155551555551555555 35254525333581555515555155555155555515555555555	39
	Birthplace of Mother.	Portsmouth Portsmouth Retere Philadelphia, Pa. Jersey C., N. J. Keene Keene Keene New Ipswich New Ipswich New Ipswich New Ipswich Sullivan Keene Marlboro Shelburne, Vt. V. Keene Marlboro Shelburne, Vt. Keene Marlboro Shelburne, Vt. Keene Marlboro Shelburne, Vt. Keene Marlboro Shelburne, Vt. Keene Marshfield, Vt. Keene Marshfield, Vt. Keene Marshfield, Vt. Keene Marshfield, Vt. Keene Marshfield, Vt. Keene Marshfield, Vt. Keene Marshfield, Vt. Keene Marshfield, Vt. Keene Marshfield, Vt. Keene Marshfield, Vt. Keene Marshfield, Vt. Keene Marshfield, Vt. Keene Marshfield, Vt. Keene Marshfield, Vt. Keene Marshfield, Vt. Keene Marshfield, Vt. Keene Marshfield, Vt. Keene Marshfield, Vt. Keene Marshfield, Vt. Keene	Lyndon, Vt.
	Birthplace of Father.	Haverhill, Mass. Haverhill, Mass. Allenburg, N. Y. Russia N. Grafton, Ms. Epping Epping Rossory, Conn. Sullivan Keene Keene Fitzwilliam Fitzwilliam Fitzwilliam Fitzwilliam Fitzwilliam Keene	Royalston, Mass.
	Occupation of Father.		Railroad Clerk
•	Maiden Name of Mother.	Florence Lo Florence Lo Alice Carpe Gertrude M. Beatrice E. Beatrice E. Uillian M. Uillian M. Bu Gladys Hevu Meratia L. Horatia L. Leona Polli Emma Mon Mary Devoi Mary Devoi Mary Devoi Christina Crosh Mary Crosh Elizabeth W. Elizabeth W. Evelyn C. Farakevir Paraskevir	Jennett D. Bemis
	Name of Father.	MACHINE CONTRECT OF COLUMN CONTRECT OF CON	2 Charles A. Gale
nd ion.	No. ofchild 1st, 2d,etc.		
Sex and Condition.	Living or Stillborn.		
Co S	Male or Female.	<u> </u>	ليا 
	Name of Child (if any).	1Eleanor Margaret1Harry Joseph1Harry Joseph2William Martin6Dorothy Mae6ERkoy Richard7Herbert Godfrey8Elaine Adeline8Elaine Adeline11Edmund Merwick13Phylis May14Eva Marie13Phylis May14Eva Marie22Howard C., Jr.23Joseph Earle24Martha M.25Richard Daniel26Katherine Marie27Richard Clarence27Richard Clarence	1 Caroline Knapp
.तर	Date of Bir	L 111111000000100004	Dec.

ther.	Age of Mo.	34	37	$\begin{array}{cccccccccccccccccccccccccccccccccccc$
per.	Age of Fat	41	44	242         23333213         249           241         30         2333321         249           242         20         232333         2349           242         23         23233         2349           252         23333         23233         2349           253         23333         23233         2349           253         23333         23233         2349           253         23333         23333         2349           253         23333         233333         2349           253         23333         23333         2349           253         23333         23333         2349           253         23333         2349         2349           253         23333         2349         2349           253         23333         2349         2349           253         23333         2349         2349           253         23333         2349         2349           253         23333         2349         2349           253         2349         2349         2349           253         2349         2349         2499           254
	Birthplace of Mother.		Lyndon, Vt.	Keene Keene Gardner, Mass, Sweden Keene Silsum Bristol Dublin Orange, Mass, Grafton, Vt. Keene Ku
	Birthplace of Father.	Royalston, Mass.	Royalston, Mass.	Sullivan Keene Weare Sweden Keene Gilsum Plattsburg, N. Y. Lynn, Mass. Keene Pollock, Vt. Keene Brooklyn, N. Y. Nashua Boston, Mass. Marlboro Keene Bellows Falls, Vt. Wardsboro, Vt. Harrisville Italy Keene Bellows Falls, Mass.
	Occupation of Father.	Railroad Clerk	Railroad Clerk	Farmer Beaver mills Chair maker Chair maker Electrician Track maker Laborer Chopper Chopper Chopper Clerk Machanic Clerk Machanic Clerk Machinist Telephone Saw mill Farmer Trucking Comb maker Electrician Woolen overseer
4 4 4 4 4 4 4 4 4 4 4 4 4 4 4 4 4 4 4	Maiden Name of Mother.	Jennett D. Bemis	Jennett D. Bemis	Bessie B. Barrett Josephine Shattuck Rose Ledger Machi Machi Frances Smith Frances Smith Frances Smith Frances Smith Electr Frances Smith Track Enma Paso Clarice E. Pope Clarice E. Pope Labord Arvilla Wultrop Arvilla Willett Fannie E. Robbins Machi Blanche Quinn Frances A. Bergeron Agent Etta Whitney Mary P. Lamere Farme France A. Bergeron Agent Etta Whitney Mary P. Lamere Farme France Mary P. Lamere Machi Blanche Quinn France Mary P. Lamere Mary P. Lamere Mildred Oliver Comb Leona Rivers Forence A. Bates Woole Forence A. Bates Woole Frene Loiselle
	Name of Father.	Charles A. Gale	Charles A. Gale	Leston F. Davis Clarence Castor Clayton F. Watkins Verner N. Edoff Robert T. Mills Ernest J. Pratt Charles Boyd Albert Jackson Peter LaBounty Jr. Charles H. Harris Wilfred W. Deyo Walter J. Post Romeo Bleau Christian Nielsen Charles H. Howard Lawrence E. Ellis Henry A. Speckman Elbert Willard Louis Ricci Dennis Keating Robert W. Ewing Robert W. Ewing
.nd tion.	No. ofchild Lst, 2d,etc.			000000000 0 000000 0 00000
Sex and Condition.	Female. Living or Stillborn.	- 	<b>–</b> ––	XFFXXXFFFFFXFXXXX F FFFFX 
~ 0	Name of Child (if any). Male of	54 Ada Amorett	Elmira Jennett F	Sidney Barrett Reta Josephine Alice Ruth Verner N., Jr. Robert T., Jr. John Dudley Richard Ernest Ruth Avis Virginia Estelle — Harris Marylynn Paulla Sybil Una Arthur Husted Pauline Anna Richard Francis Russell Wallace Lawrence Francis Lawrence Henry Ethel Mae Alene Jane Margherita Anna Madelyn Irene Margherita Beverley Hugh Urquhart, Jr.
•цэ	Date of Bir	1866 Nov. 4	Apr. 11	Feb. 44 6 1927 1925 1925 1925 1925 1925 1925 1925 1925 1925 1927

Age of Mother.	<b>528676833117</b> 3550335252523881386883333332153 <b>5286768833117</b> 355033252555555555555555555555555555555
Age of Father.	22222222222222222222222222222222222222
Birthplace of Mother.	Keene Hancock Harrisville Marlboro Gardner, Me. Wilmington, Del. Sullivan Claremont Portsmouth, Eng. Greece Nova Scotia Mount Vernon Chicopee, Mass. Marlboro Keene Eandaff Roxbury Keene Eandaff Keene Keene Eandaff Keene Keene Rowury Keene Reene Keene R
Birthplace of Father.	Keene Caribou, Me. Hinsdale Keene Winchester Aarlow Boston, Mass. Tarrytown, N. Y. New York Greece Keene Keene Keene Keene Keene Chester, Pa. Prince Edw. Is. Prince Edw. Is. Prince Edw. Is. Prince Edw. Is. Reene Keene Keene Keene Keene Keene Keene S. Norwalk, Conn. Roxbury, Vt. Roxbury, Vt. Sullivan Antrim Watervliet, N. Y. Braintree, Vt.
Occupation of Father.	Chair maker Trucking Weaver Weaver Weaver Weaver Shoe maker Laborer Carpenter Clerk Manager Icenan Truckman Cabinet maker Shoe worker Veterinarian Laborer Shoe shop Laborer Shoe shop Laborer Box maker Electrician Shoe shop Manager Laborer Clerk Minister Laborer Clerk Manager Laborer Clerk
Maiden Name of Mother.	Mary A. Bedaw Bertha Chamberlain Helen Halpin Florence E. White Catherine R. Fallon Lenore E. Hutchins Bertha Saltzgiver Helen M. Chapin Hazel Fairbanks Georgia Veva Mary Reid Florence Rivers Esther Fox Helena Foulier Florence Rivers Esther Fox Helena M. Jolly Velma Anderson Lirs G. Wilber Mary Reid Florence Gogan Melinda M. Jolly Velma Anderson Lury F. Kingsbury Jessie L. Lewis Sylvia Castor Rose Lyman Lillian Doody florence Colvin Marion Drew Mary McCartney
Name of Father.	Charles H. Miller Edward Bishop George Sweet Robert H. Malloy Leonard O. Roy Alfred R. Wall Sidney O. Davis George H. Rockwell Theodore Dinkel Vivian Norton Vivian Norton Vivian Norton Wicholas Ganneskis Emons Bent Horace Beauregard Theron L. Yost William V. Toomey Harry C. Briggs Fred'k V. D. Dederick Ernest J. LaBarr Fred'k V. D. Dederick Ernest J. LaBarr Fred'k V. D. Dederick Ernest J. LaBarr Fred'k V. D. Dederick Milliam A. White Allison N. Piper Joseph L. Willett Arthur J. Sharkey Henry Neugebauer Andrew Constine Neil Ashford William Knapp Reginald Sumner Reginald Sumner
Stillborn. It a No ofchild 0 0 1st, 2d,etc.	
Female. 0 %	
Date of Birth Nale of Child (if any).	<ul> <li>Z7 Robert Wallace</li> <li>28 Alice Pauline</li> <li>28 Margaret Helen</li> <li>28 Margaret Helen</li> <li>28 Margaret Helen</li> <li>28 Margaret Helen</li> <li>28 Mariel Alice</li> <li>28 Mariel Alice</li> <li>5 Georgina Jessimere</li> <li>6 Gregory</li> <li>7 Alice Priscilla</li> <li>8 Richard James</li> <li>9 Richard James</li> <li>9 Richard Bernard</li> <li>9 Richard Bernard</li> <li>9 Richard James</li> <li>11 Leonard James</li> <li>11 Leonard James</li> <li>11 Leonard James</li> <li>11 Leonard James</li> <li>11 Ruby Gertrude</li> <li>11 Ruby Gertrude</li> <li>12 Leona Ruth</li> <li>13 Lois K. Piper</li> <li>14 Grace Harriet</li> <li>15 Rose Marie T.</li> <li>17 Barbara Ann</li> <li>18 Flora May</li> <li>20 Barbara</li> <li>20 Barbara</li> </ul>

of Mother.	98 V	368822319663333255555555555555555555555555555555
Age of Father		3322322400 3322400 53223283333256739882288 5322505888333256739882288 53225058888888888 53255555555555555 5325555555555
Birthplace of Mother.		Russia Boston, Mass. Keene Newport, Vt., St. Albans, Vt. Keene Winchester Winchester Keene Leominster, Ms. Southbridge, Ms. Canada Conway Vardsboro, Vt. Wardsboro, Vt. Conway Wardsboro, Vt. Conway Conway Wardsboro, Vt. Wardsboro, Vt. Wardsboro, Ms. Keene Castleton, Vt. Weene Keene
Birthplace of Father.		Russia Vermont Manville, R. I. Mt. Holly, Vt. Vt. Springfield, Vt. Athol, Mass. Ashua Lowell, Mass. Keene New York Cambridge, Mass. Cambridge, Mass. Cambridge, Mass. New York Welter, Vt. Westmoreland Wilder, Vt. Verene New York Nt. Tabor, Vt. Keene Nt. Tabor, Vt. Swanzey Groveton Fitzwilliam Fitzwilliam Fitzwilliam Fitzwilliam Fitzwilliam Fitzwilliam Fitzwilliam Fitzwilliam Fitzwilliam Fitzwilliam Fitzwilliam Fitzwilliam Fitzwilliam Fitzwilliam
Occupation of Father.		Moulder Janitor Shop Laborer Painter Factory Clerk Spinner Farmer Trucking Spinner Lineman Lineman Lineman Lineman Lineman Lineman Laborer Laborer Laborer Laborer Laborer Laborer Laborer Laborer Laborer Laborer Laborer Laborer Laborer Laborer Laborer Laborer Laborer Laborer Laborer Blacksmith Laborer Laborer Laborer Blacksmith Laborer Laborer Blacksmith Laborer Laborer Blacksmith Laborer Laborer Blacksmith
Maiden Name of Mother.		Adeline Kulachic Evelyn Kerr Regina Emmond Pearl Hussey N. May Baker Gladys Estey Ulia Duhaime Edith Aharom Hattie Dyton Isabel Castor Mildred Evans Mary R. Loranger Rose DuBois Flora Banfill Flora
Name of Father.		Kivill Bartashewich John Wilson Ernest Thoin Mardis G. Beam Fred'k D. Baker Arthur Minor Peter Esrow Raymond Trombley Elmer Coburn Cleo Olmstead Elden LaBarre Geo. E. Francoeur Jean Lecuyer Fred C. Wyman Leslie Wilber Peter J. Evans Oliver E. Brusie Charles W. Nichols Oliver E. Brusie Charles W. Nichols Oliver E. Brusie Charles W. Michols Clare Symonds Doseph Voudreau Karl A. Read Joseph B. Brooks Chester L. Bemis Howard Kerbaugh Wm. G. Hickey Harland Sterling Geo. L. Whippie James Cuthbert
ale or male. or or or or or or or or or or	<u>. Г.</u> Эд	XXFFFFFXXXFXXXFXFXFXF           YYYYYYYYYYYYYYYYYYYYYYYYYYYYYYYYYYYY
Date of Blith. (if any).		<ul> <li>30 Alec Pete</li> <li>30 John Ernest</li> <li>30 John Ernest</li> <li>30 Jeanette Rose</li> <li>Apr. 1 Shirley Madeline</li> <li>1 Maude Mae</li> <li>2 Evelyn Corina</li> <li>2 Loraine May</li> <li>3 Carol James</li> <li>5 Shirley Irene</li> <li>6 Eugene Jumior</li> <li>7 Rudolph Joseph</li> <li>8 Chandler John</li> <li>8 Chandler John</li> <li>8 Cherolyn Cora</li> <li>9 Russell William</li> <li>11 Arnold Lloyda</li> <li>11 Arnold Lloyda</li> <li>12 Leonard Frederick</li> <li>20 Mary Alta</li> <li>21 Beverly June</li> <li>21 Beverly June</li> <li>22 Joanne</li> <li>22 Joanne</li> </ul>

Age of Mother.	230333055882232380154223 23033305588223338015523 23033305588223338015523 2303305588223238015523 2303305588223238015523 2303305588223238015523 230330558822323 2305282323328851552 23052822323328851552 23052822323328851552 23052822323328851552 23052822323328851552 23052822323328851552 230528223328851552 230528258232 230527328851552 2305282582 2305273288515 2305282582 2305273288515 2305282582 2305282582 2305273288515 2305282 2305282 2305282 2305282 2305282 2305282 2305282 2305282 2305282 2305282 2305282 2305282 2305282 2305282 2305282 2305282 2305282 230528 2305282 230528 230528 230528 230528 230528 230528 230528 230528 230528 230588 230528 23057 2005 2005 2005 2005 2005 2005 2005 2
Age of Father.	$\begin{array}{cccccccccccccccccccccccccccccccccccc$
Birthplace of Mother,	Barre, Vt. Worcester, Mass. Whitesboro, N. Y. Billerica, Mass. W. N'hfield, Ms. Wova Scotia Nova Scotia, Ms. Chicago, III, Fitzwilliam New York, N. Y. Keene Grafton, Vt. Marlow Keene Crafton, Vt. Harlow Keene Crafton, Vt. Harlow Keene Crafton, Mass. Lowell, Vt. Hinsdale Keene Kun Kun Kun Kun Kun Kun Kun Kun Kun Kun
Birthplace of Father.	Manchester Worcester, Mass, W. Swanzey Forrestville, Conn. Keene Marlboro Keene Swanzey Austria Keene Townshend, Vt. Resia Keene Swanzey Jersey Jersey Swanzey Jersey Chesterfield, N. H. Worcester, Mass. Braintree, Vt. Mass. Hartford, Com. Keene Nova Scotia Nova Scotia Worcester, Mass. Hartford, Com. Keene Nova Scotia Worcester, Mass. Troy Gilsum Worcester, Mass. Troy Greece Bloomfield, Com
Occupation of Father.	Adjuster Pastor Laborer Merchant Werchant Werchant Farmer Printer Printer Bookkeeper Bookkeeper Loom fixer Laborer Laborer Laborer Laborer Blectrician Laborer Business Shoe cutter Truck driver Business Shoe maker Laborer Dusiness Shoe maker Laborer Dusiness Shoe maker Laborer Dusiness Shoe maker Laborer Dusiness Shoe maker Laborer Dusiness Shoe maker Laborer Dusiness Shoe maker Laborer Laborer Dusiness Shoe maker Laborer Dusiness Shoe maker Laborer Dusiness Shoe maker Laborer Dusiness Shoe maker
Maiden Name of Mother.	Lyda French Ruth Clarkson Elizabeth Fecto Clarkson Elizabeth Fecto Gladys A. Scott May E. Aldrich Evelyn Haynes Lilly Lofgren Josephine B. Lafford Evelyn Haynes Lilly Lofgren Josephine E. Shea Hazel L. Beauregard Mildred G. Prouty Nellie F. Howard Mildred G. Prouty Nellie F. Howard Mildred G. Prouty Nellie F. Howard Byrdis M. Safford Marguerite Hopkins Mard J. Croteau Bernice M. Hunter Marion M. Houghton Bernice M. Miner Bernice Gibson Adie Lamere Edith B. Ducette Irene M. Willette
Name of Father.	Wm. A. Fitzsimmons Hunnig Danielson Clarence Whittemore Edwin H. Goranson Walter A. Loiselle Leon O. Bardwell John H. Vigneault Wm. H. Carroll Earl Lane Carl F. Jenisch Frank D. David George C. Stoodley Mike Karshis George C. Stoodley Mike Karshis Guy F. Lombard Joseph S. Wilcox Clifton E. Carey George E. Amour Robert L. St. John John A. Aro Claude S. Faulkner Horace A. Holcomb Chas. E. Whitehouse Maurice J. Comeau Carl Chenery George E. Towne John Koulzeas Wm. H. Kellogg Harry S. Clough
Male or Female. Stillborn. 12t, 2d,etc. 12t, 2d,etc.	AFXFFFFXFFXFXFFFFFFF           AFXFFFFXXFXFXFXFFFFF           747474747474747474747474747474444           00000001004400004444400
Name of Child (if any).	<ul> <li>22 Robert Burton</li> <li>23 Evelyn Ruth</li> <li>25 Clarence Walter</li> <li>25 Margaret Elizabeth</li> <li>27 Ann</li> <li>28 Marion Sarah</li> <li>28 Marion Sarah</li> <li>28 Caroline Blanche</li> <li>28 Roy Phillip</li> <li>29 Lane</li> <li>6 Mildred Athene</li> <li>1 Robert George</li> <li>29 Robert George</li> <li>29 Robert George</li> <li>1 Robert George</li> <li>20 Robert George</li> <li>20 Robert George</li> <li>20 Robert George</li> <li>20 Robert George</li> <li>20 Robert George</li> <li>20 Schorn Mae</li> <li>20 Robert George</li> <li>20 Robert George</li> <li>20 Robert George</li> <li>20 Robert George</li> <li>20 Robert George</li> <li>20 Grand Henry</li> <li>21 Routh</li> <li>21 Routh</li> <li>22 Carl William</li> <li>22 Carl William</li> <li>23 Routhy Harriet</li> <li>24 Mary Elizabeth</li> <li>26 Marjorie Faith</li> <li>26 Marjorie Faith</li> <li>26 Marjorie Faith</li> </ul>
Date of Birth.	Feb May 221 221 221 221 221 221 222 223 223 223

тэц	Age of Mo	23 37 28 28 28 28 28 28 28 28		37 29	$\begin{array}{cccccccccccccccccccccccccccccccccccc$	
	Birthplace of Mother.	Limestone, Me. Winchester Troy Marlboro	Keene	Boston, Mass.	Swanzey Belmont, N. Y. Canada Canada Boston, Mass. Keene Nashua Canada Keene Allston, Mass. Marlboro Chesterfield Swanzey Ontario Boston, Mass.	
	Birthplace of Father.	Munroe, Me. Ellenburg, N. Y. Troy Frankfort, N. Y.	Ottawa, Ca.	Moores F'rks, N Y	Canada Burk, N. Y. Swanzey Canada Worcester, Mass. Boston, Mass. Lebanon Keene Randolph, Vt. Portchester, Com. Westford, Mass. Marlboro Warren, Mass. Reading, Vt. Ontario Nashua Canada	_
	Occupation of Father.	Weaver Laborer Office Merchant	Machinist	Livery	it Lawyer Breene Shoe maker nault Carpenter Pete Mechanic Mechanic Vermouth Business oteau Vermouth Business oteau Vermouth Business oteau Vermouth Business trailor Weaver Veaver Printer Blacksmith mderwood Teamster ymond Shoe worker deau Uaborer trailor	
	Maiden Name of Mother.	Velma E. Griffith Dorothy E. Bragg Bessie Merrifield Cora Chabott	Margaret Reason	Ida M. Gammon	Lelia Durant Myrtle M. Greene Laura Arsenault Laurence Lapete Florence Lapete Florence Kenney Brothere Kenney Brothere Brothere Brothere Mechanic Florence Kenney Brothere Salesman Brainor Weaver Methere Weaver Tailor tailor tailor tailor tailor tailor tailor tailor tailor tailor tailor tailor tailorDilia DurantDulant LaborerDelia DurantLaborer	
<u> </u>	Name of Father.	Clarence L. Chase William Boomer Edward J. Russell Henry Manch	John M. Roger	Frederick E. Estey	David R. Poisson James A. Hazen Edgar G. Helie Sylva J. Brault Blake C. Richards Harry LaCoille Joseph Guyette Millard B. Mullaley Carl F. S. Thomson Ernest W. Goelet Max A. Hall Charles F. Baker Henry D. Houghton Arthur G. Lee Raymond A. Bleau	
nd tion.	No. ofchild 1st, 2d, ctc.		5	-2		
Sex and Condition.	Female. Living or Stillborn.		- F	l L		_
Ű Ű	TO SIRM	ZFFF	M	M	MAFFARFANATF F A FA F	
	Name of Child (if any).	26 Lloyd Harold 27 28 Marion Louise 30 Evelyn Louise	Oct. 14 James Edwin 1904	Aug. 22 Kenneth Frederick	May6Donald JamesJune4Samuel JamesJune4Samuel James6Mary Blanche88Blake Corning, Jr.6Blake Corning, Jr.10Shirley11Robert Norman12Millard Gordon12Lloyd Francis13Phyllis Irene187Cora Isabelle1881Sept. 171927Shirley JuneJune16Sept. 1Donald FrancisJosJonald FrancisSept. 1Donald Francis	
գյ	niff lo stad	May 2 " 22 " 31008	Oct. 1 1904	Aug. 2	May June 1 1 1 1 1 1 1 1 1 2 2 1 1 2 2 1 1 2 2 7 1 1 2 2 7 1 1 2 2 7 2 8 1 1 1 1 2 2 7 1 2 1 2 1 1 1 1 1 1 1 1 1	

other.	Age of Mo	4 200 200 200 200 200 200 200 20	30	31	21 21 23 23 23 23 23 23 23 23 23 23 23 23 23
Age of Father.		44288822222222222222222222222222222222	32	33	2333201284 2333201288 233201288
Birthplace of Mother.		Alstead Fitzwilliam Laconia Ellenburg, N. Y. Brasher F., N. Y. Keene X. Royalston, Ms. Marlboro Ellenburg, N. Y. Lynn, Mass. Keene Keene Keene Keene Keene Sullivan Greece P. E. Is.	Forkners Hill, Ms	Forkners Hill, Ms	Montreal, Ca. Keene Keene Marlboro Pittsfield, Ms. Ellenburg, N. Y. Marlow Athol, Mass. Canada
	Birthplace of Father.	Gilsum Malone, N. Y. Mouson, Mass. Canada Fitzwilliam Keene Keene Keene Keene N. Reading, Mass. Royalston, Mass. Greeol, Mass. Criccol, Mass. P. E. Is.	Lowell, Mass.	Lowell, Mass.	Quebec, Ca. Munson, Mass. Keene Highgate, Vt. Haverhill, Mass. Canada Ledget, Conn. Keene Keene
	Occupation of Father,	Carpenter Chair maker Shoe cutter Comb shop Coal team Fore. Printer Box Co. Laundry Wood worker Shoe worker Mechanic Plumber Merchant Merchant Supt. House Co.	Clerk	Clerk	Dry cleaning Weaver Clerk Truckman Carder Carpenter Laborer Machinist Chauffeur
	Maiden Name of Mother.	Pickering Hattie E. Porter Besaw Cora E. Stone Divo Evelyn B. Hammell O. Goddard Alice Doody Pasno Grace M. Bennett Prentiss Grace M. Bennett Helena M. Little T. Barron Eva J. LaRock Doody Etta Mayou Etta Mayou Boody Etta Mayou Etta Mayou Bueter Hazel L. Olmstead H. MacKenzie Eva T. Trombley A. Lancey Ruth M. Peck X. Lancey Ruth M. Peck Kuth M. Peck Kuth M. Pickox Murford Annie L. Hickox	Linnie L. Harris	Linnie L. Harris	Antoin'te Champague Dry cleaning Regina M. Lovely Weaver Hattie Duffy Clerk Inez E. Champney Clerk Florice L. Gliddon Carder Hattie Pregent Carpenter Ettie Knight Laborer Marion Messenger Machinist Anne Girouard Chauffeur
Name of Father.		Jesse D. Jesse D. Nelson John B. Ernest C Charles Reyal A Merton Wilbur Charles Leon D. Morrell James T Nicholas	William E. Hoyt	William E. Hoyt	Octave J. Rousseau John B. Olivo Leo J. Breen Amthony C. Patterson Adrian Joyal Phillip Rogers Franklin Bond Charles Rivers
Sex and Condition.	Stillborn. No. ofchild 1st, 2d,ete.	ингингилингингингингингингингингингингингингинги	L ] 3	L 4	11112112 00011010
Sex Cond	Male or Female. Living or	FFZAFZZAFFFAFFZ		F	FAMAMAMA
Name of Child (if any).		<ul> <li>21 Dorothy Hattie</li> <li>23 Bettie June</li> <li>23 Bettie June</li> <li>21 Bohn Bastista, Jr.</li> <li>21 Annabel</li> <li>22 Leon John</li> <li>22 Annabel</li> <li>22 Prentiss</li> <li>22 Louise</li> <li>23 June Louise</li> <li>23 Eleanor Margaret</li> <li>25 Beverly June</li> <li>25 Beverly June</li> <li>25 Gerald David</li> <li>26 Arline Grace</li> <li>29 Arline Grace</li> <li>29 Flames Alton</li> </ul>		7 31 Evelyn Lestina	<ol> <li>Ethel Mary</li> <li>John Anthony</li> <li>John Edward</li> <li>Robert John</li> <li>Leon Anthony</li> <li>Joyal</li> <li>Richard Edwin</li> <li>Robert Willard</li> <li>Robert Willard</li> </ol>
•ча	riff to stad	June 21 22222222222222222222222222222222222	1895 Apr_26	1897 Jan_31	

ther.	Age of Mo	31900223333	22222222222222222222222222222222222222	40	26	19 26 25 25 26 26 26 26 26
per.	Age of Fat	53 32 40 22 23 23 23 23 23 23 23 23 23 24 20 23 23 23 24 20 23 23 24 20 23 24 20 23 24 20 23 24 20 23 24 24 24 25 23 24 25 23 24 25 23 25 25 25 25 25 25 25 25 25 25 25 25 25	259 211 229 23 338 25 29 23 29 21 33 25 29 23 29 25 20 20 20 20 20 20 20 20 20 20 20 20 20	41	26	27 25 25 25 25 25
	Birthplace of Mother.		Marlow Sheldon, Vt. Chicago, III. Warren Keene Winchester Leominster, Ms. Keene Dublin	Nashua Ireland	Ireland	Guilford, Vt. Keene Boston, Mass. Marlboro W. Boylston, Ms. Woonsocket, R. I.
	Birthplace of Father.	New Jersey Woodstock, N. B. Keene Canada N. Haverhill N. Haverhill Swanzey Drewsville	Surry Keene Roandlerville, Ill. Boston, Mass. Italy Amherst, Mass. Keene Nova Scotia Keene	Marlboro Keene	Keene	Keene Keene Winchester Italy Keene Woonsocket, R. I.
	Occupation of Father.	Engineer Lineman Salesman Trackman Machinist Toy maker Box Shop Truckman	Mill Grocer Prod. Com'r Salesman Welder Ice man Book binder Shoe cutter Truckman	Piano tuner Clerk	Barber	Truckman Insurance Laborer Comb maker Auto dealer Laundryman
	Maiden Name of Mother.	Georgianna Forlin Theresa Carey Ethel Potter Alma G. DuBois Mina Hunt Ida Husey Ida Husey Sarah Hodgkins Margaret Donovan	Josephine Murdough Mill Bessie Erwin Edith Ayers Gladys Merrill Rose M. Barcomb Laura Hill Evelyn Hewes Margaret Bowker Mildred Willard Truc	Bertha Prescott Rosanna M. Lacev	Μ.	Gladys M. Martin Hazel Fellows Lonise Speckman Anna Candello Isabel Keating Yvonne Landrey
	Name of Father.	Louis B Arthur Harland Joseph J Earl Ri Carl Ri Ernest Richard	<ul> <li>3 Robert Carpenter</li> <li>8 Harold Parker</li> <li>3 Leslie F. McCullough</li> <li>4 Antonio Candelio</li> <li>3 Clyde Goodrich</li> <li>2 Willard Thompson</li> <li>2 Kenneth McClean</li> <li>2 Alexander Bruder</li> </ul>	Fred S. Mason	Edward	Eddie J. Lower1Lawrence H. Russell6Robbie Rixford2Fiore D'Intino1John Giffin2Napoleon Paquet
and ition.	Stillborn. No. ofchild 1st, 2d, etc.					
Sex and Condition.	Male or Female. Living or Stillborn.		H H H H H H H H H H H	M		FAMFNA
	Name of Child (if any).	Ernest Lo Gertrude J Wanon D Joseph Pa James Ha Donald Fr Ernest Jos Richard,	<ul> <li>19 Margaret Arlene</li> <li>19 Robert Mason</li> <li>22 Edith Anne</li> <li>22 Shirley Marie</li> <li>23 Alma Dolores</li> <li>25 Pauline Agres</li> <li>30 Sylvia Claire</li> <li>31 Margaret Bowker</li> <li>31 Marguerite Elizabeth</li> </ul>	Sept. 24 Hubert Basil 1910 110 7 Tohn Francis	Jan. 16 Henry Lawrence	18 Pauline May 22 Lawrence Henry, Jr. 6 Donald Everett 20 Caroline Carmel 1 John Henry 1 — Paquet
.45	niff to stad	;;;;;;;;;;;;;;;;;;;;;;;;;;;;;;;;;;;;;;	000000000	Sept. 24 1910 1910	Jan. 16	June 18 <i>i</i> , 22 <i>i</i> , 20 <i>i</i> , 20 <b>A</b> ug. 1 <i>i</i> , 1

b

Age of Mother.	2000120013300001420202000000000000000000
Age of Father.	3384         3385         3385         3385           3383         3382         3382         3385         3385           3383         3382         3382         3385         3385
Birthplace of Mother,	Springfield, Vt. Scotland Marlboro Malden, Mass, Spofford Bellows Falls, Vt. Bar Harbor, Mass, Keene Swarzey Brockton, Mass, Keene Canada Westmoreland Fitzwilliam Fitzwilliam Fitzwilliam Ludlow, Vt. Vergennes, Vt. Greenfield, Mass. Keene Lynn, Mass. Keene Alstead Sanbornton Keene Alstead Cambridge, Ms. Keene Cambridge, Ms.
Birthplace of Father.	New York State England Springfield, Vt. Melrose, Mass. Marlboro Fitchburg, Mass. Bar Harbor, Me. Canabridgeport, Vt. Swanzey Cambridgeport, Vt. Swanzey Germany Germany Canada Mass. Keene Yarmouth, Me. Winchester Keene Evene Keene
Occupation of Father,	Steam fitter Machinist Shoe maker Machinist Truck driver Carpenter Truckman Office mgr Fireman Laborer Carpenter Foreman Veaver Foreman Carpenter Silk mill Laborer Carpenter Silk mill Laborer Carpenter Foreman Carpenter Foreman Carpenter Foreman Carpenter Foreman Carpenter Foreman Carpenter Foreman Carpenter Foreman Carpenter Foreman Carpenter Foreman Carpenter Foreman Carpenter Foreman Clerk Shoe cutter Shoe maker Driver Fireman Shoe strer Shoe strer Fireman
Maiden Name of Mother.	Alice Pope Annie Henderson Eva M. Lamoureux B. M. Ilamoureux Gladys M. Handerson Flossie M. Earle Flossie M. Earle Flossie M. Earle Ruth J. Castor Mary A. Grogan Mary A. Grogan Mary A. Grogan Mary A. Grogan Mary A. Grogan Mary A. Grogan Marie Haley Melven Derby Alberta Shea Altonia Morin Lillian Howland Catherine Derby Alter Sticklen Alice Fournier Agres H. Kingsbury Nellie M. O'Brien Melven Pollard Helen M. Long Helen M. Long Helen M. Long Octavie J. Bergeron Helen G. Whiston
Name of Father.	George B. Toomey Darius Lachenal Darius L. Athanel Guy E. Gray Allyred W. Getty Forest A. Bullock Dan B. Williams Albert B. Dorr John J. Morris Seth J. Buffum Walter F. Hanrahan Samuel Adams Emile P. Spiess Eugene Desrisseau Winfred Hodge Harry D. Randall Alexander Columbe Ellis P. Bliss Wilbred A. Aubin Paul D. King John Lomasney Samuel J. Aubin Harry Menter Lyman O. Cass Wibert Donahue Henry P. McCarthy Russell F. Batchelder Aldo Bodiali
No. of child 0 2.	44140000000000041400041111100004
Marcon Female. Stillborn. No. ofchild I.iving or No. ofchild I.sting of No. ofchild	
Male or Female.	RFFZXZFZFFZZZZZZFZFFFFZFZFZFFZFF
Name of Child (if any).	<ul> <li>2 Winifred Mae</li> <li>3 Mary Elizabeth</li> <li>4 Rita Doris</li> <li>4 Stanley Richard</li> <li>5 Richard Harlow</li> <li>8 Richard Wellman</li> <li>8 Richard Wellman</li> <li>8 Richard Wellman</li> <li>8 Richard Wellman</li> <li>8 Richard Wellman</li> <li>8 Richard Wellman</li> <li>8 Richard Wellman</li> <li>8 Richard Wellman</li> <li>8 Richard Wellman</li> <li>8 Richard Wellman</li> <li>8 Richard Wellman</li> <li>8 Richard Wellman</li> <li>8 Richard Wellman</li> <li>8 Richard Wellman</li> <li>8 Richard Wellman</li> <li>8 Richard Wellman</li> <li>8 Richard Wellman</li> <li>8 Richard Wellman</li> <li>8 Richard Wellman</li> <li>8 Richard Wellman</li> <li>8 Richard Wellman</li> <li>8 Richard Wellman</li> <li>8 Richard Wellman</li> <li>8 Richard Wellman</li> <li>8 Richard Wellman</li> <li>8 Richard Wellman</li> <li>8 Richard Wellman</li> <li>8 Richard Wellman</li> <li>8 Richard Wellman</li> <li>8 Richard Wellman</li> <li>8 Richard Wellman</li> <li>8 Richard Wellman</li> <li>8 Richard Wellman</li> <li>8 Richard Wellman</li> <li>8 Richard Wellman</li> <li>8 Richard Wellman</li> <li>8 Richard Wellman</li> <li>8 Richard Wellman</li> <li>9 Levent David</li> <li>9 Fino Anne</li> <li>9 Fino Anne</li> <li>9 Fino Anne</li> <li>9 Fino Anne</li> <li>9 Fino Anne</li> <li>9 Fino Anne</li> <li>9 Fino Anne</li> <li>9 Fino Anne</li> <li>9 Fino Anne</li> <li>9 Fino Anne</li> <li>9 Fino Anne</li> <li>9 Fino Anne</li> <li>9 Fino Anne</li> <li>9 Fino Anne</li> <li>9 Fino Anne</li> <li>9 Fino Anne</li> <li>9 Fino Anne</li> <li>9 Fino Anne</li> <li>9 Fino Anne</li> <li>9 Fino Anne</li> <li>9 Fino Anne</li> <li>9 Fino Anne</li> <li>9 Fino Anne</li> <li>9 Fino Anne</li> <li>9 Fino Anne</li> <li>9 Fino Anne</li> <li>9 Fino Anne</li> </ul>
Date of Birth.	

۰

Age of Mother.	41,222,322,332,932,032,332,332,121 41,322,332,332,14,4,532,332,332,332,332,121 41,222,323,322,332,14,4,532,332,332,332,332,121,121,121,121,121,1
Age of Father.	<b>41</b> 332623333312882582826233326414 <b>41</b> 3326233333128825828282828262333264413
Birthplace of Mother.	Manchester Ellenburg, N. Y. Bellows Falls, Vt. Springfield, Vt. Troy Keene Phillipston, Ms. N. Haverhill Belmont, Vt. Marlboro Keene Keene Keene Swanzey Marlboro Greece Swanzey Marlboro Acworth Greece Swanzey Marlboro Acworth Marlboro Greece Swansey Marlboro Keene Keene Keene Greenfeld, Mass. Keene Keene Greenfeld, Mass. Keene
Birthplace of Father.	Concord Keene Ellenburg, N. Y. Derby, Vt. Putney, Vt. Putney, Vt. Byron, Me. Charlemont, Mass. Winchester, Mass. Washington Winchester, Mass. Grafton, Vt. Keene Grafton, Vt. Keene Canada Richmond Troy Greece Keene Canada Richmond Richmond Richmond Richmond Richmond Richmond Mass. Worcester, Mass. Warlow Warlow Outario Burlington, Vt.
Occupation of Father.	Lineman Laborer Shoe worker Shoe worker Shoe worker Shoe maker Cook Shoe maker Cook Plumber Garage Shop Weaver Laborer Cafe Shoe maker Painter Shoe maker Painter Cafe Shoe maker Painter Cafe Mechanic Mechanic Mechanic Mechanic Chair finisher
Maiden Name of Mother.	Mary Cullen Louise Loiselle Helen Hojaboom Etta V. Randall Bertha Freeman Agnes Chandler Ruth Smith Dorothy Hunt Amy Partridge Laura Duhaime Laura Duhaime Losontine Bergeron Catherine Walker Gladys M. Holge Antonia Panopoulos Helen English Florence Peltier Myrtle A. Carpenter Jessie Kinsman Irene M. Albee Flora G. Duncklee Jessie Kinsman Irene M. Albee Flora G. Duncklee Jessie Kinsman Irene M. Albee Flora G. Duncklee Jessie Kinsman Irene M. Albee Flora G. Duncklee Jessie Kinsman Irene M. Albee Flora G. Duncklee Jessie Kinsman Irene M. Albee
Ist, 2d, etc.	<ul> <li>[Carlton B. Perry Wesley J. Peets</li> <li>[Walter J. Loranger</li> <li>[Wesley J. Peets</li> <li>Baul E. Boomer</li> <li>Braul E. Boomer</li> <li>Ray J. Purrington</li> <li>Ray J. Purrington</li> <li>Enest Louiselle</li> <li>Haurice Bragg</li> <li>Lesle W. Thompson</li> <li>Victor P. LeClair</li> <li>Gilbert Dompier</li> <li>Claide F. Rumrill</li> <li>John A. Booras</li> <li>Gilbert Dompier</li> <li>Clifford W. Martin</li> <li>I Nalter J. Perreault</li> <li>Francis Pelkey</li> <li>William M. Jordam</li> <li>Briand F. Smith</li> <li>Heilo Applin</li> <li>Erley H. Champney</li> <li>Floyd A. Robins</li> <li>William S. Martin</li> </ul>
Male or Fremale. Main or Stillborn. No. ofchild No. ofchild Ist. 2d.efc.	XXXFXXFFXXFFXFXFXFXFXFFXFFX JJJJJJJJJJJ
Name of Child (if any).	<ul> <li>31 Carlton Barnard</li> <li>31 Carlton Barnard</li> <li>3 Wesley Joseph</li> <li>4 Shirley Margaret</li> <li>3 Paul Lawrence</li> <li>11 Chandler</li> <li>15 Jeaul Lawrence</li> <li>15 Jeaul Lawrence</li> <li>15 Jeaul Lawrence</li> <li>15 Jeaul Lawrence</li> <li>15 Jeaul Lawrence</li> <li>15 Jeaul Lawrence</li> <li>15 Jeaul Lawrence</li> <li>15 Jeaul Lawrence</li> <li>15 Jeaul Lawrence</li> <li>15 Jeaul Lawrence</li> <li>15 Jeaul Lawrence</li> <li>15 Jeaul Lawrence</li> <li>15 Jeaul Lawrence</li> <li>15 Jeaul Lawrence</li> <li>15 Jeaul Lawrence</li> <li>15 Jeauler</li> <li>17 Carolyn Koltor</li> <li>18 Joseph Walter</li> <li>21 Joseph Walter</li> <li>22 Loois Edua</li> <li>23 Loois Edua</li> <li>24 Henbert Leroy</li> <li>25 Evelyn Irene</li> <li>26 Teresa Gladys</li> <li>26 Mary Ethel</li> <li>27 Floyd Arthur</li> </ul>
Date of Birth.	Q <sub>ct</sub>

лэц	Age of Mot	<b>222833233245</b>
Jor John John John John John John John John	Age of Fat	84712931293329013305884228857286688 8471293129332930588842288507266688 847129312933291330588842288507126628
	Birthplace of Mother.	Acworth Marlboro Swaney Whiddlebury, Vt. Hartford, Vt. Brattleboro, Vt. Troy Keene Cleveland, Ohio St. Albans, Vt. Bingh'pton, N. J. Boston, Mass. Manchester Ellenburg, N. Y. Keene
	Birthplace of Father.	Ephratah, N. Y. Marlboro Marlboro Marlboro Keene Keene Erene Bridgeport, Conn. Westmister, Vt. Salene, Ind. Vt. Salene, Ind. Vt. Salene, Ind. Vt. Salene, Ind. Vt. Salene, Ind. Merene Canada Keene Canada Keene K
	Occupation of Father.	Mill Fireman Fireman Mail carrier Mail carrier Mill Meat cutter P. O. Clerk Painter Radiotrician Wood heel Barber Linotype Ma. Blacksmith Mechanic Shoe maker Ins agent Musician Musician Musician Musician Musician Musician Machinist Canster Laborer Laborer Laborer Laborer Clerk Clerk
	Maiden Name of Mother.	Beatrice Barlow May Mackey May Mackey Blanche Hildreth Dorothy Shaw Lydia H. Shattuck Annie L. Chadon Antoinette Melevia Farodall Craa M. Rice Susie B. Groudle Anna Delligan Craa M. Puquette Mary Gray Gertrude H. Duval Myra Bonner Danche I. Loiselle Lucinda Castaw Mary Gilda Salce Edith Mary Chabott Gilda Salce Edith Mary Chabott Gilda Salce Edith Mary Chabott Gilda Salce Edith Mary Chabott Gilda Salce Edith Mary Chabott Gilda Salce Edith Maryore L. Mansfield Jennie Chase Marion P. Bassett Dorothy Robbins
	Name of Father.	Frank D. Allen Otto Hendrickson Otto Hendrickson Henry F. Holbrook Paul W. Smith George M. Baldwin Edward J. O'Brien Clyde Baldwin Edwin C. Howe Henry A. Harris Roger P. Hoke Victor Bressett Paul L. Bushey John Rich Edward Boucher N. Paul Roy Paul H. Phillips Oscar Bouffard William Di Mecco Weston Braley Albert Lantz Oscar Bouffard William Di Mecco Weston Braley Albert Lantz Mecco William A. Brown Edward E. Brown Edward E. Brown Edward E. Brown Edward E. Brown Edward E. Brown Edward E. Brown Edward E. Brown Edward E. Brown Edward E. Brown Edward E. Brown Edward E. Brown Edward E. Brown
Sex and Condition.	Living or Stillborn. No. ofchild Ist, 2d,etc.	Настринист         Настри
Se Con	Male or Female.	NTTENNATE NEW NATE NATE NATE NATE NATE NATE NATE NATE
	Name of Child (if any).	Maurice Frank Mona Tresa Shirley Ann Nancy Ruth Warren Frances George Melvin, Jr. George Melvin, Jr. William John Nancy Randall Henry Allen Marion Lileth Clifford Ralph Richard Allen Richard Allen Priscilla Gertrude Jennette Veronica Shirley Irene Eli Edward Anna Jessie Eli Edward Anna Jessie Eli Edward Anna Jessie Evelyn May Albert Graden Irene Theresa Theodore Robert William Simpson James Neil Helen Jennie Gerald Eloin Helen Jennie Gerald Eloin Gerald Eloin
•цэ-	Date of Bli	Aug. 23 Sept 88 8722 88 88 88 88 88 88 88 88 88

Age of Mother.	334 219 219 219 219 219 219 219 219 219 219
Age of Father.	2191 2191 2191 2191 2191 2191 2191 2191
Birthplace of Mother.	New Brunswick Melrose, Mass. Keene Franklin Keene Mobile, Ala. Tamworth Virginia Topsfield, Me. Canada Winchester Dublin Wardsboro, Vt. Keene Worcester, Mass. Walpole Walpole
Birthplace of Father.	New Brunswick Barre, Vt. Bekmantown, N Y Claremont Chesterfield Keene Springfield, Vt. Hartford, Vt. Hartford, Vt. Canada Lebanon Wolf Pond, N. Y. Wolf Pond, N. Y. Keene Athol, Mass. Keene Keene
Occupation of Father.	Weaver Office Bill poster Merchant Laborer Screen mfr Toy maker Lumber Electrician Weaver Shoe worker Laborer Laborer Laborer Laborer Painter Chef
Maiden Name of Mother.	Bessie Dunnville Florence I. Merriam Gladys Buskey Margaret Kennedy Minnie E. Robbins Madeline E. Howard Sarah Crosley Dorothy Faunce Dorothy Faunce Toy n Sarah Crosley Olive J. Nichol Electr Vonne Provencher Eva L. Brooks Eva L. Brooks Labort Ruth M. Murray Leone Robinson Labort Ruth M. Murray Teresa M. Hervieux Josephine Duffy Chef
Name of Father.	Reuben 1. Dickey Earle C. Quimby Peter Duquette Edward P. Nolin Lyle C. Rice James H. Fish Cecil E. Miner Max A. Thomas John M. Harper Arthur Forrest Wm. J. Lacoille Louis V. Soucise George M. Kellogg Edward L. Reynolds Michael Casillo Michael Casillo
No. of child 0 d.	40401110180100010
Male Of Fremale. Diving of Stillborn. No of child it a it a it a it a it a it a it a it a	
Male or Female.	PRAFAREFEXXXXFFFXXX
Name of Child (if any).	Jacquelyn MacDonald Elaine Devereux Edward Donald Ruth Margaret Lyle Chester, Jr. Janet Ann Dorothy Alice Virginia Robert John Wilfred William Richard Louis Kathleen Leone Edward Louis Robert Michael Robert Michael
Date of Birth.	3333332833188111 3333333332833191881130

Name,Residence and Official Sta- tion of person by whom mar- ried.	1st Rv. E. P. Wood	Brattleboro, Vt.	2d Rv. C. W. Frye	2d Keene	2d W H Watson, J P	Keene	F H Whitc'mb J P	Keene	1st F H Whitc'mb J P	Keene	1st Rv. C. E. Beals	Manchester	1st F H Whitc <sup>*</sup> mb J P	Keene	1st Rv E H Newcomb	Keene
*.noitibnoD	1st	lst	2d []	2d	2d	2d	2d	2d	1st	lst	1st	lst	lst	3d	1st	2d
Birthplace of Parents.	Fitzwilliam Fitzwilliam	W. Dover, Vt.	Canada N VI.	. H	Canada			Forestdale, Vt. Addison, Vt.	Putnam, Vt. Canada	Littleton	Ireland Corinth, Vt.	Greensboro, Vt.	Essex, vt. Fitchburg, Ms.	Calais, Me.	B. Falls, Vt. Winchester	Franklin Barre, Mass. Irving, Mass.
Names of Parents.	Winfield M. Chaplin Fitzwilliam	per	Alexander Besaw	Robert Stone		Aglvee Lousigant Francis X. Boutin	Phelonise LaPoint Louis Nason	Bertha Severy John Benedict				Annie F. Clark Canada Geo. M. Cuthberts'n Greensboro,	John A. Roman		≥⊢.	Hannah Thompson Everett Archibald Cora F. Dyer
Place of Birth of each.	Fitzwilliam	Brattleboro, Vt.	St. Regis F., N Y	Fitzwilliam	Canada	Lake Megantie	Goshen, Vt.	Cornwell, Vt.	Montreal, Ca.	Manchester	Newport	Greensboro, Vt.	Keene	Winchendon, Ms.	Winchester	Petersham, Ms.
Occupation of Groom and Bride.	27 Civil Eng'r		43 Chair maker		45 Lumberman		Ms. 32 Mechanic		21 Shoe maker		23 Police officer		46 Loco. Engin'r Keene		35 Chair maker	
Age in years.	27	t. 26	43	30	45	39	s. 32	Ms. 37	21	17	23	23		. 29	35	34
Residence of each at time of Marriage.	Keene	Brattleboro, Vt. 26	Keene	Keene	Keene	Keene	Worcester, M:	Worcester, M:	Keene	Keene	Keene	Keene	Fitchburg, Ms.	Fitchburg, Ms.	Keene	Keene
Name and Surname of Groom and Bride.	Daniel R. Chaplin	Minnie A. Cooper	Nelson Besaw	Cora E. Besaw	William Barry	Marie C. Pelletier	Cecil A. Nason	Alice B. Farr	Ferdinand A. Dutrisac Keene	Velma Anderson	Thoms D. Comstock	Ruth M. Cuthbertson	John R. Romans	Julia E. Ellis	Richard L. Pickett	Nellie B. Straight
Place of Marriage.	Brattleboro, Vt. Daniel	>	Dec. 11 Keene		Dec. 14 Keene		Dec. 17 Keene		Dec. 18 Keene		Dec. 21 Manchester		Dec. 22 Keene		Dec. 22 Keene	
Date of Mar- riage.	1926		Dec. 1		Dec. 1		Dec. 13		Dec. 18		Dec. 2		Dec. 2		Dec. 2	

Date of Mar-	<b>Flace</b> of Marriage	Name and Surname of Groom and Bride. of Marriage.		Age in years. Occupation Bride.	Flace of Birth of each.	Names of Parents.	Birthplace of Parents.	* Name, Residence and Official Sta- tion of person by whom mar- conried.
Dec. 21	21 Hinsdale	Blake C. Richards	Keene 2	26 Store mgr	Worce ter, Mass.	Harry B. Richards Worcester,	Worcester, Ms	[2d Rv. D. S. Duffy
		Florence V. Kenney	Swanzey 2	20	Boston, Mass.	Geo. Kenney		1st Hinsdale
Dec. 25 Keene	Keene	Joseph H. LaRock	Keene	22 Janitor	Charlton, Ms.	Henry LaRock	Connecticut	1st D J Williams J P
		Hattie MacDonald	Keene 2	26	Halifax, N. S.	John Wright	Canada	2d Keene
Dec. 27 Keene	Keene	George Ellsworth Cota Keene		25 Truck driver	Keene	George Cote Bridget Gogen	Saxtons R., Vt.	1st Rv HA Blanchard
		Catherine L. Oliver	Keene	19	Keene		Canada	1st Keene
Dec. 28 Keene	Keene	Anthony Cs. Patterson Keene		19 Fibre mill	Haverhill, Ms.	u l	Roxbury	1st Rv HA Blanchard
		Florise L. Glidden	Keene 2	22	Pittsfield, Ms.		53	1st Keene
Dec. 30 Keene	Keene	Howard Denius	Springfield, Ms. 37 Brakeman	37 Brakeman	Canada	Fred Denius	Douglas Faimyra, Me. us Turbotsv'le, Pa.	1st Rv C R Chappell
		Irene B. Buchanan	Springfield, Ms. 27	22	Montpelier, Vt.	Harry Holmes	Cabot, Vt.	2d Keene
Dec. 31 Keene	Keene	Arthur H. Jarvis	Keene	21 Chauffeur	Keene	Alfred E. Jarvis Tocarbine Dula	Ellenburg, N. Y Ellenburg, N. V	1st Rv. P. J. Scott
2001		Celia A. DeLude	Keene	22	Marlboro	Moses DeLude	Canada Canada	1st Keene
Jan. 2	2 Keene	William A. Yardley	Keene	23 Stitcher	Marlow	Wm. H. Vardley	Nelson	1st Rv. A. H. Reed
		Alice G. Bahan	Keene 2	26	Keene	J. Bahan	Harrisville	1st Keene
Jan. 8	8 Keene	Wesley G. Taylor	Worcester Mass 21 Clerk	21 Clerk	Hubbardston, Vt.		Nova Scotia	1st Rev. C. W. Frye
		Eva C. Larson	Holden, Mass.	20	Holden, Mass.	John Larson Matilda Berg	Sweden Sweden	1st Keene

1927
30,
VEMBER
THE YEAR ENDING NO
YEAR
THE
FOR
H.
ITY OF KEENE, N.
OF
CITY
D IN THE
NI
REGISTERE
MARRIAGES

Date of Mar- riage.	Place of Marriage.	Name and Surname of Groom and Bride. of Marriage.		Age in years. Occupation Bride.	Place of Birth of each.	Names of Parents.	Birthplace of Parents.	Condition.* Name, Na Na Na Na Na Na Na Na Na Na Na Na Na	Name, Residence and Official Sta- tion of person by whom mar- ried.
Jan. 10	10 Keene	Arthur J. Hebert	Keene	40 Spinner	Canada	Felix Hebert	Canada	2d Rev. Blanchard	anchard
		Marie A. P. Berard	Keene	35	Lisbon, Me.	Joseph Berard	Canada Canada	1st Keene	
Jan. 15 Keene	Keene	Harry LaCoile	Keene	20 Weaver	Lebanon	Camille LaCoile	Canada	1st Rev. Blanchard	anchard
		Mildred J. Croteau	Keene	21	Keene			1st Keene	
Jan. 17 Keene	Keene	John F. Wood	Keene	39 Salesman	Taunton, Mass.	uo	Saranac, N. Y. Prince Edward I.	2d Rv.C. R	Rv.C. R. Chappell
		Blanche B. Tolman	Keene	44	Brockton, Mass.	Fred S. Tolman	N.Stoughton Mass 2d	2d Keene	
Jan. 22 Keene	Keene	Charles W. Weschrob Mearanack N.Y 24 Engineer	Mearanack N.Y	24 Engineer	Dedham, Mass.	qo	s.	Ist Rev. A. H. Reed	H. Reed
		Helen H. Benson	Hamilton, Md. 21	21	Hamilton, Md.	A. Hall enson	ı, Mass.	1st Keene	
Jan. 21 Keene	Keene	Thomas F. Lydon	Keene	50 Spinner	New Britain, Cn.	Henrietta Michael Lydon		2d Rev. C. W. Frye	W. Frye
		Ada P. Cook	Keene	69	Acworth		gton	2d	Keene
Jan. 22	22 Winchester	Floyd A. Robbins	Keene	18 Carder	Ontario	Robbins	س	1st B. C. Merrill J.P.	errill J.P.
		Gladys I. Loranger	Swanzey	16	Keene	sell	N.Y.	1st V	Winchester
Jan. 22 Keene	Keene	Wm. Brown, Jr.	Keene	30 Salesman	Somerville, N. J.		, N.Y.	lst[Rev. Newcomb	wcomb
		Hazel B. Simpson	Keene	21	Keene	sa Lottus Simpson	N. Y.	1st	Keene
Jan. 31	31 Keene	Thomas R. Walker	Boston, Mass.	28 Salesman	Kansas City. Mo.	ner Valker	Mo. S.	lst Whitcomb,	b, J. P.
		Doris L. Aldrich	Cambridge, M. 21		Westmoreland	Laisy Smith Frank E. Aldrich Lena Wheeler	Halstead, Ks. Westmoreland W.Towns'd,, Vt	lst	Keene
#YEFL									

			-						
Date of Mar- riage.	Place of Marriage.	Name and Surname of Groom and Bride. of Marriage.		Age in years. Occupation Bride.	Place of Birth of each.	Names of Parents.	Birthplace of Parents.	* Name, Residence and Official Sta- tion of person by whom mar- ord.	ar-
3	3 Keene	Geo. E. Gunderson	Keene	27 Plumber	Swanzey	G. P. Gunderson	Norway	2d Rev. C. W. Frye	rye
		Edith Z. Willard	Keene	41	Stoddard		Brattleboro, Vt.	4th Ke	Keene
S	5 Keene	R. J. Trombly	Keene	19 Spinner	Nashua	Nap. A. Trombly	Sciody, N. Y.	1st Rev. Blanchard	Ч
		Edith E. Alstrom	Keene	20	Keene		Sweden	lst Kee	Keene
ŝ	5 Keene	Rodney W. Wheeler	Keene	19 Truck	Troy	Wm. E. Wheeler	England	Ist Rev. J. A. Parent	ent.
		Victoria A. Montrone	Keene	18	Italy	Montrone	Italy	1st Keenen	nen
2	7 Keene	Henry C. Champney	Keene	25 Truck	Fitzwilliam		Fitzwilliam	1st Rev. Chappell	
		Josephine E. Sawin	Keene	31	Ashburnham, M.	Lashua	Kichmond Canaan	2d Ke	Keene
12	Feb. 12 Keene	Ervin Whipple	Gilsum	20 Miner	Gilsum	Bradford Whipple	Littleton	1st Rev. Newcomb	
		Myrtle Fiske	Keene	18	Woburn, Mass.		Saugus, Mass.	1st Kee	Keene
13	Feb. 13 Pembroke	Leon D. Menter	Keene	23 Salesman	Keene	r. Menter		1st Rev. G.W.Farmer	mer
		Hazel L. Olmstead	Keene	14	Keene	Olmstead		1st Pembrooke	oke
18	Feb. 18 Keene	John L. Lawton	Brattleboro, Vt. 52 Salesman	52 Salesman	Marshfield Minn.		Wilmington, Vt.	2d Rv.E.H.Newcomb	quu
		Ethel A. Fisher	Brattleboro, Vt. 42	42	Detroit, Mich.	Dessie Whitcomb Oscar F. Fisher	Townshend, Vt.	1st Ke	Keene
19	Feb. 19 Keene	Walton W. West	Keene	27 Janitor	Plainfield	t	Vershire, Vt.	1st Rv. E.H.Newcomb	dmo
		Georgianna Hill	Keene	28	Marlboro		Franneig Presson, Conn. Groton, Ms.	1st Kee	Keene

Name and Sur of Groom and Anthony C. W Agnes M. Krel William C. K Marian L. Wa Carl D. Roche	name Bride. ydo bo ent	Residence of ar each at time of Marriage. in of Marriage. Keene 26 Ashuelot 19 Leominster, M. 28 Keene 44	Occupation of Groom and Bride. Bride.	Place of Birth of each. Russia Northampton, M. J Gardner, Mass. Scarboro, Me. Keene	mes of rents. Wydo Wydo akvnoich ebo armokowi R. Kent R. Kent R. Kent R. Scothe Roche	Birthplace of Parents. Parents. Russia Russi	Name, Residence and Official Sta- tion of person by whom mar- list Rev. F. J. Maney list Rev. C. W. Frye 2d Rev. C. W. Frye list Rev. Blanchard
Odie A. Desilets Keene Maurice J. Paradise Fitchburg, Gertrude M. Goulding Fitchburg, Everett B. Holt Keene	Vitchl Vitchl Vitchl	Ms. Ms.	Upholsterer Chair maker	Harrisville Gardner, Mass. Fitchburg, Mass. Bennington	e due	Keene Canada Canada Canada Canada N. B. Sherbrooke, Ca. Greenfield	1st Keene 1st F H Whitc'mb J P 1st Kv. C. W. Frye
am erry D	Seene Seene Seene	- Me - Me	Dan	Malden, Mass. Concord Manchester	Wilbur B. Perham B. Harney G. Perry J. Barnard E. Cullen ine B. Riley	Surry Keene New Brunswick Campton E. Weare Salmon Falls Manchester	1st 1st F H Whitc'mb J P 1st Keene 2d D., C W Fwee
Harry J. 1111 Elizabeth A. Thomas No'hamp Joseph E. Morissette Keene Marie Pallazzone Keene	To hamp To hamp Ceene Ceene	tt'n, Ms 29 t'n, Ms 29 24 23			en las dall sette zone	Fall River, MS. Fall River, MS. Hinsdale Chastefield Canada Canada Italy	с. w.

R 30, 1927	Name,Residence and Official Sta- tion of person by whom mar- ried.	Rv. A. H.	1st Rv. W. S. Gooch	t	1st Rv. W. S. Gooch	F H White'n	tKeene	lst Rv. N. D. Witham	Rv E H	Keene	2d   F H Whitc'mb J P 1st Keene	1st F H Whitc'mb J P	Keene
G NOVEMBEI	Birthplace of Parents.		A N M	Eugland Three R., Ms. 1st W. Warren, Ms.	<i>d</i>	11, Vt.		Guilford C., Vt. 1st Calais, Vt. Calais Vt	Vt. ge, Ms.	stria sterfield	Westp't Ms I River, Ms. 7a Scotia	Ellenburg, N Y 1st	St. Albans, Vt. 1st Vermont
I UT NEENE, IN. IJ. FUK IHE YEAR ENDING NOVEMBER	Names of Parents.	Edward Olmstead C Mabel Elliot Ti Chas H Castor W	Fredenburg e Webber	er ote Wotton	W. Smith E. Morey C. Shaw	M. Benedict d Morancy	.е	Ray L. Miner G. Lula B. Nourse Co Olin I. Faunce Co	ying If	Carey J. Colburn	W. Gifford Jones R. Marchant	Mary Ecklund Ca Samuel Peets El	James Hajaboom St Edith Smith Ve
n. FUK IHE	Place of Birth of each.	Keene Keene	ester, Ms.	<sup>7</sup> arren, Ms.	Keene Middlebury, Vt.			Springfield, Vt. Tamworth	Mass.	Chesterfield	Ass.	Ellenburg, N. Y.	Bellows Falls, Vt.
EENE, IN.	Occupation of Groom and Bride.	16 Chair shop 20	Janitor		21 Woolen wkr 22	21 Shoe wkr		19 Heel mkr 18	25 Weaver	19 20 Coach and		23 Shoe mkr	
	Residence of each at time of Marriage. Age in years.	Keene 16 Keene 20	Worcester, Ms. 22 Janitor	ield, Ms.	Keene 21 Keene 22		Keene 17	ė	Keene 25	Keene 19 Fitchburg, Ms. 20		Keene 23	Keene 21
THE ALL OF THE ALL OF	Name and Surname of Groom and Bride.	Cleo V. Olmstead Isabelle M. Castor	с	Beulah A. Forti	Faul W. Smith Dorothy M. Shaw		Mildred L. Leslie	Dorothy H. Faunce	Thomas H. Rudolf	Edna E. E. Carey Edmund W. Gifford	t	Wesley J. Peets	Helen Hojaboom
WINDES IN	Place of Marriage.	26 Keene	Mar. 1 Keene	V anno		5 Keene	Mar. 12 Keene		Mar. 19 Keene	Mar. 24 Keene		Mar. 25 Keene	
	Date of Mar- riage.	Feb.	Mar.	M <sub>c-</sub>	Mar.	Маг.	Mar		Mar. 1	Mar. 2		Mar. 2	

of ne sege sege sefrace serand serand serand serand serand serand se25LaborerKeeneJamesFred sansWarga33SalesmanDorchester, Ms.Herber Bride.Fred Sans34LaborerKeeneJames25LaborerLaborer, Ms.Herber Bread33SalesmanDorchester, Ms.Herber Bread20Leominster, Ms.Desice Sarah21LaborerLeominster, Ms.Desice Sarah21LaborerNeuvuryp't, Ms.Desice Floren23LaborerNeuvuryp't, Ms.Neulis Sarah34Me21Leominster, Ms.Neulis Floren37PrinterKeeneLeominster, Ms.Neulis Floren34Me.21Shoe makerHallowell, Me.Louise Louise35PrinterKeeneLouise FlorenLouise Floren36PrinterKeeneLouise FlorenLouise Louise37PrinterHallowell, Me.Lanrad Louise37PrinterHallowell, Me.Lanrad Louise37PrinterHallowell, Me.Louise Louise37PrinterHallowell, Me.Louise Louise37PrinterHallowell, Me.Louise Louise37PrinterHallowell, Me.Louise Louise37PrinterHallowell	11
KceneJames T. Menter Eva A. Lebourveau Swanzey Fred W. Hodgkins Nalpole Dorchester, Ms.Haverhill, Ms. Roddard Dorchester, Ms.Margaret Greenfield, Mass. Greenli, Ms.Herert L., Kelley Belg'e L's, Me Margaret Webster Dorchester, Ms. Margaret Webster Dorchester, Ms. James J. Hogan Sarah A. Martin	Name and Surname of Groom and Bride. of Marriage.
AlsteadFred W. Hodgkins Norchester, Ms.Walpole Dorchester, Ms.Dorchester, Ms.Herbert L. Kelley Margaret Webster Dorchester, Ms.Greenfield, Mass.War. M. Simpson 	Harry J. Menter Keene
Dorchester, Ms.Herbert L. Kelley Belg'e L's, MeGreenfield, Mass.Wm. M. SimpsonFulton, Mo.Greenfield, Mass.Wm. M. SimpsonFulton, Mo.Lowell, Ms.Jessie F. MartinFulton, Mo.Lowell, Ms.Jessie F. MartinFulton, Mo.Leominster, Ms.Jessie F. MartinFelader, III.Leominster, Ms.Sarah A. MaginnisScotlandLeominster, Ms.Desice F. EmmondQuebecClara B. CastineChary, N. Y.KeeneClara B. CastineFlorence A. GilsonDublinKeeneNewburyp't, Ms.Timo. J. MoynihanFrelandN. Y. StateNoroline F. FisherNewburyp't, Ms.Timo. J. MoynihanReeneNoroline A. ButlerKeeneLouis A. ButlerKeeneLouis A. ButlerKeeneLouis A. ButlerKeeneLouis A. ButlerHampsteadLouis A. ButlerHampsteadLouis A. ButlerHampsteadFrian A. NevasKordonHanysanKeeneLouis A. ButlerLouis A. ButlerConadaLouis A. ButlerNova ScotiaHampsteadLouis A. ButlerHampsteadLouis A. ButlerLouis A. ButlerNova ScotiaLouis A. ButlerNova ScotiaLouis A. ButlerLouis A. ButlerLouis A. ButlerNova ScotiaLouis A. ButlerLouis A. ButlerLouis A. ButlerLouis A. ButlerLouis A. ButlerLouis A. Butler </td <td>Inez A. Hodgkins Keene</td>	Inez A. Hodgkins Keene
34       Greenfield, Mass. Wm. M. Simpson       Fulton, Mo.         28       Salesman       Lowell, Ms.       Jessie F, Martin       Godfrey, Ill.         20       Leominster, Ms.       Jessie F, Martin       Godfrey, Ill.         21       Laborer       Harrisville       Sarah A. Maginnis       Scotland         21       Laborer       Harrisville       Samuel E. Willard       Harrisville         21       Laborer       Ns. Viscond Ouebec       Chazy, N. Y.         21       Keene       Florence A. Gilson Dublin       Ouebec         23       Laborer       Newburyp't, Ms.       Timo. J. Moynihan       Freland         25       Laborer       Newburyp't, Ms.       Timo. J. Moynihan       Freland         37       Printer       Keene       Rodney E. Fisher       Westmoreland         37       Printer       Keene       Louise A. Banyea       Hinsdale         37       Printer       Keene       Louise A. Banyea       Nova Scotia         4       Louise A. Banyea       Nova Scotia       Louise A. Banyea       Nova Scotia         4       Louise A. Banyea       Nova Scotia       Louise A. Banyea       Nova Scotia         5       Laborerererereal       Louise A. Banyea	Frederick W. Kelley Dorchester, N
<ul> <li>28 Salesman Lowell, Ms. James J. Hogan Scotland</li> <li>20 Leominster, Ms. James J. Hogan Scotland</li> <li>21 Laborer Leominster, Ms. Desice F. Emmond Ouebec</li> <li>21 Laborer Harrisville Florence A. Gilson Dublin</li> <li>22 Laborer Newburyp't, Ms. Timo, J. Moynihan Ireland</li> <li>37 Printer Keene Neilie E. Derby Westmoreland</li> <li>37 Printer Keene Neilie E. Derby Westmoreland</li> <li>38 Printer Keene Louis A. Butler Canada</li> <li>39 Printer Keene Neilie E. Derby Westmoreland</li> <li>31 Shoe maker Hallowell, Me. Irvin L. Gordon Randolph, Me. Laura Page</li> <li>31 Shoe maker Hallowell, Me. Irvin L. Gordon Randolph, Me. Laura Page</li> <li>32 Deilia Dupres Monthan</li> </ul>	Jean E. Simpson Malden, Ms.
20     Leominster, Ms.     Desire F. Emmond Quebec       21     Laborer     Harrisville     Samuel E. Vallard       21     Laborer     Harrisville     Samuel E. Vallard       21     Samuel E. Vallard     Harrisville       22     Laborer     George H. Oliver     Highgate, Vi.       25     Laborer     Newburyp't, Ms.     Flora B. Sawyer     Marlboro       25     Laborer     Newburyp't, Ms.     Timo. J. Moynihan     Ireland       26     N. Y. State     Rodney E. Fisher     Marlboro       37     Printer     Rodney E. Fisher     Westmoreland       37     Printer     Louis A. Butler     Canada       21     Shoe maker     Hallowell, Me.     Louise A. Banyea     Nova Scotia       17     Hampstead     Preira Page     Hallowell, Me.     Laura Page       17     Peter Hulslander     Lowa     Lowa	William J. Hogan Keene
21       Laborer       Harrisville         21       Laborer       Harrisville         21       Keene       Florence A. Gilson       Dublin         22       Laborer       A. Gilson       Dublin         23       Laborer       Newburyp't,       Ms.         25       Laborer       Newburyp't,       Ms.         25       Laborer       Newburyp't,       Ms.         26       N. Y. State       Flora B. Sawyer       Marlboro         37       Printer       Newburyp't,       Ms.       Vermon         37       Printer       Newburyp't,       Ms.       Vermon         37       Printer       Newburyp't,       Ms.       Vermon         37       Printer       Newburyp't,       Ms.       Vermon         37       Printer       Newburyp't,       Ms.       Vermon         38       Printer       Novalia       Vermon       Vermon         39       Printer       Louis A. Butler       Canada       Vermon         31       Keene       Jouis A. Butler       Nova Scotia       Vermor         32       Shoe maker       Hallowell, Me.       Louis A. Banyea       Vermor         <	Alice M. Emmond Fitchburg
21     Keene     George H., Oliver Highgate, VI.       25     Laborer     Newburyp't, Ms. Flora B. Sawyer     Marlboro       28     Newburyp't, Ms. Timo, J. Moynihan     Ireland       18     N. Y. State     Rodney E. Fisher     Hinsdale       37     Printer     Keene     Louis A. Butler     Canada       37     Printer     Keene     Louis A. Butler     Canada       21     Shoe maker     Hallowell, Me.     Louise A. Banyea     Nova Scotia       17     Hampstead     Peter Hulslander     Mer. Me.	Samuel E. Willard, Jr. Harrisville
<ul> <li>25 Laborer Newburyp't, Ms. Timo, J., Moynihal Ireland, Narcy Cronin</li> <li>18 N. Y. State Rodney E. Fisher Hinsdale</li> <li>37 Printer Keene Nellie E. Derby Westmoreland</li> <li>38 Louis A. Butler Canada</li> <li>34 Louis A. Butler Canada</li> <li>35 Louis A. Butler Canada</li> <li>36 Louis A. Butler Canada</li> <li>37 Shoe maker Hallowell, Me. Louis A. Neaves Nova Scotia</li> <li>38 Print Canada</li> <li>39 Printer Keene Laura Page</li> <li>30 Peter Hulslander Month, Me. Deia Dupres</li> <li>30 Print Canada</li> <li>31 Printer Keene Laura Page</li> <li>32 Printer Page</li> <li>33 Printer Hallowell, Me. Deia Dupres</li> <li>34 Printer Page</li> </ul>	Mildred A. Oliver Keene
18     N. Y. State     Rodney E. Fisher     Hinsdale       37     Printer     Keene     Nellie E. Derby     Westmoreland       34     Keene     Louis A. Butler     Canada       34     Louis A. Butler     Canada       35     Stone     Nova Scotia       36     Louis A. Butler     Nova Scotia       37     Nova Scotia     Ella M. Neaves       38     Fulla M. Neaves     Nova Scotia       39     Fulla M. Neaves     Nova Scotia       31     Hampstead     Peter Hulslander       32     Peter Hulslander     - Iowa	Timothy J. Moynihan Keene
37PrinterKeeneLouis A. Butler34KeeneLouise A. BanyeaHighgate, Vt.34KeeneJoseph WishartNova Scotia21Shoe makerHallowell, Me.Irvin L Gordon17HampsteadPeter HulslanderHallowell, Me.17Delia DupresMontreal	Nellie E. Fisher Keene
34     Keene     Jourds And Louise Scotia     1st       21     Shoe maker     Hallowell, Me.     Irvin L. Gordon     Randolph, Me.     1st       17     Hampstead     Peter Hulslander     Hallowell, Me.     1st       17     Beita Mr.     Page     Hallowell, Me.     1st       17     Hampstead     Peter Hulslander     Hallowell, Me.     1st	Benj. H. C. Butler Keene
21 Shoe maker Hallowell, Me. Irvin L. Gordon Randolph, Me. 1st 17 Hampstead Deter Hulslander — 1owa 1st Deter Hulslander — 1owa 1st 18t Hampstead Dupres Montreal 1st 1st 1 anut 5 C. Commun.	Clara M. Wishart Keene
Hampstead Peter Hulslander – Iowa Delia Dupres Montreal	Franklin 1. Gordon Hallowell, Me
C C Clamont Pluce I Leavit Crantham	Dorothy G. Hulslander Keene
7+	Edward J. Leavitt Keene
E. Allard Bolton, F. Goddard Claremo	Irma V. Allard Keene

Place of Marriage.	e of age.	Name and Surname of Groom and Bride.	Residence of each at time of Marriage.	Age in years. Occupation of Groom and Bride.	Place of Birth of each.	Names of Parents.	Birthplace of Parents,	* Name, Residence and Official Sta- tion of person by whom mar- ried.
Apr. 17 Keene		Harry B. Brown	Keene		N Vassalb'o Me	Elwood Brown	Unity, Me.	[lst]Rv H A Blanch'd
		Jennie C. Duquette	Keene	20 Woolen Fin'r	r Beekmant'n, N Y	te	Burnham, Me. Plattsburg, N Y	1st Keene
Apr. 21 Keene		Michael J. Casillo	Keene	1010001	Keene	asillo	Kediord, N. Y.	lst Rv. F. 1. Gomo
		Josephine C. Duffy	Keene	19 COOK	Walpole	Mary Leonard William Duffy	Italy Poland	1st Keene
Apr. 22 Keene		Charles R. Judd	Keene	Sheet and a start	Marlboro	Leon B. Judd Newpor	Poland Newport, Vt.	1st Rv. C. W. Frye
		Evelyn R. Holbrook	Keene	18 marker	Charlest'n, Ms.	Addie L. Wiswall Nelson D. Holbrook	Marlboro North'ton, Ms.	1st  Kene
Apr. 23 Keene		Henry M. Williams, Jr. Cambridge, Ms.	Cambridge, Ms.	30 Salesman	Boston, Mass.	Mabel E. Kyder Henry M. Williams Fleavore T Dodd	der Boston, Mass. Iliams Boston, Mass. Dedd Boston, Mass.	lst Rv. M. Simons
		ler	Keene	24	Keene	K. F'kner	Keene Keene San F'risco Cl	1st New York, N. Y.
Apr. 23 keene		Herbert H. Bates	Keene	66 Mechanic	Sullivan		Gilsum Gilsum	2d Rv E H Newcomb
		Jennie M. Capron	h cene	47	ırk		Ausable F., N Y Essex, N, V	2d Keene
Apr. 24 Keene		Alired Johnson		21 Painter	Norway	Axel E. Johnson Inez M Olsen		lst F H Whitc'mb J P
		Hilda G. Vroom	Keene	21	E. Hampton, Ms.	F. Paull	E. H'mpton, Ms	2d Keene
Apr. 25 Keene		Leo D. Devoid	Keene	22 Plumber	Charlotte, Vt.	id	Norway Canada	1st Rv. P. J. Scott
		Marie R. Hilie	Keene	29	Canada	2	Canada Canada	1st Keene
Apr. 26 Keene		Roy J. Walker	Keene	23 Howman	Keene			1st Rv C. R. Chappell
		Clara I. Pasno	Keene	15 1 15	Braser F., N. Y.	Finnie M. Kansier Edward Pasno Fimma R Resource	Fitzwilliam	1st Keene
						TUDAW		

1927
30,
R ENDING NOVEMBER
ENDING
YEAR
THE .
FOR
. Н.
Z
IY OF KEENE, N.
OF
СІТҮ
IN THE
Z
REGISTERED
MARRIAGES R

Date of Mar- riage.	Place of Marriage.	Name and Surname of Groom and Bride. of Marriage.	l	Age in years. Occupation Bride.	Place of Birth of each.	Names of Parents.	Birthplace of Parents.	Condition.*	Name,Residence and Official Sta- tion of person by whom mar- ried.
May 2	2 Keene	Harold M. May	Keene	23 Chauffeur	Athol, Mass.		Boston, Mass.	1st Rv	1st Rv. P. J. Scott
		Dora R. Quintin	Keene	22	Athol, Mass.	Annie Bonner	Chat'ugay, N Y	1st	Keene
May 3	3 Keene	Walter J. Caron	Keene	24 Spinner	Athol, Mass.	Albert Caron		1st Rv	1st Rv. H A Blanch'd
		Beatrice E. Croteau	Keene	18	Keene	Samuel Croteau	Canada Rovbury	1st	Keene
May 5	5 Keene	Lawrence Besaw	Keene	31 Shoe factory	St. Regis F., N V		Canada	2d F ]	2d F H Whitc'mb J P
		Rose B. La Brucque	La Brucque Springfield, Ms 19	19	Springfield, Ms.	Margaret vouren Nap. La Brucque		1st	Keene
May 16 Keene	Keene	Alfred J. Cote, Jr.	Keene	23 Chair finishe	finisher Keene	Alfred J. Cote	Cunada NS.	1st Rv.	. F. I. Gomo
		Irene H. Hamlin	Keene	19	Ellenburg, N. Y.		Dennamora N V	1st	Keene
May 21 Keene	Keene	Carl A. L. Steele	Keene	22 Shipping cler	22 Shipping clerk Northfield, Ms.	Frances Fassette	Dennamora JN Y	1st Rv	1st Rv C. R. Chappell
		Mildred L. Holbrook Keene	Keene	20	Somerville, Ms.	Nelson D. Holb'k		1st	Keene
May 21 Keene	Keene	Perley W. Garfield	Keene	32 Truck driver	Keene	Frank A. Garfield	Eoston, Mass. Keene	3d Rv.	. C. W. Frye
		Mary T. Garfield	Keene	34	Newton, Mass.	Luke Fitzpatrick		3d	Keene
May 25 Keene	Keene	Harold H. Greene	Keene	25 Chiropractor	Boston, Mass.	Margaret Coakley Hibbert A. Greene	Nova	1st R	Rv E H Newcomb
		Theresa M. Proctor	Keene	22	Keene	John D. Proctor	Montreal, Ca.	1st	Keene
May 27 Keene	Keene	Gale C. Holbrook	Keene	23 Shoe cutter	Keene	Henry F. Holbrook	Keene	1st Rv. C.	. C. W. Frye
		Hazel F. Sewall	Keene	20	Keene	Annie Colby John M. Sewall Edith M. Bridge	Lowell, MS. Newton C., Ms Gilsum	lst	Keene

Date of Mar- vage.	Place of Marriage.	Name and Surname of Groom and Bride. of Marriage.		Age in years. Occupation Bride. Bride.	Place of Birth of each.	Names of Parents.	Birthplace of Parents.	* Name, Residence and Official Sta- tion of person by whom mar- cied.
May 28	28 Keene	Frederick Potter	Keene	29 Shoe worker	Keene	Frank A. Potter Melinda Guertin	Ellenburg, N V	1st Rv. P. J. Scott
		Mary E. Bergeron	Keene	35	Keene	Peter Bergeron Clara White		1st Keene
June 2 Keene	Keene	Chester B. Fitzpatrick Worcester,	Ms.	24 Chauffeur	Worcester, Mass.	С. Ч.	Worceste	1st F H White'mb J P
		Elizabeth C. Murray	Worcester, Ms.	19	Worcester, Mass.	i	Ireland	1st Keene
June 6 Keene	Keene	Richard Macki	Chicago, 111.	57 Foreman	Scotland	Elizabeth McKeffey		2d Rv. C. W. Frye
		May T. Chamberlain	Brockton, Ms.	61	Waltham, Mass.	Walter Taylor		2d Keene
June 6	6 Keene	William S. Hughes, Jr. Keene		22 Student	Munson, Mass.			1st Rv. H. A. Blanc'd
		Marcia C. Simeneau	Keene	23	Hardwick, Vt.	Fred'k A. Simeneau Nellie C. Marshall	Fitzwilliam	1st Keene
June 18 Keene	Keene	Wilfrid J. Frappier	Keene	32 Insurance	N. Dighton, Ms.	Toussaint Frappier		2d Rv.C. R. Chappell
		Lillian M. Pelletier	Keene	21	Lewiston, Me.	Peter J. Pelletier	Canac	1st Keene
June 22 Keene	Keene	Floyd A. Tufts	Bridgew'r, Ms.	24 State Farm	Cornville, Me.			1st Rv.C. R. Chappell
		Fanny E. Rogers	Middleb'ro, Ms.	23	Groveneur, N Y	Chas. E. Rogers		2d Keene
June 24	Keene	Roy F. Hemenway	Leominster, Ms	Ms 22 Chef	Leominster, Ms.	Philander C. H'm'y		1st F H White'mb J P
		Clare L. Willette	Fitchburg, Ms.	20	Fitchburg, Ms.	Erosse Willette	Canada Canada	1st Keene
June 24 Keene	Keene	Coran M. Jacobs	Keene	60 Machinist	Barnstead	ы. М.	Canada Barnstead	2d Rv. W. S. Gooch
		Ida D. Wiswall	Marlboro	60	Marlboro	Mary E. Young Isaac A. Davis Melissa Stockwell	Barnstead Roxbury Dalton, N. Y.	2d Keene

Date of Mar- riage.	Place of Marriage.	Name and Surname of Groom and Bride.	Residence of each at time of Marriage.	Age in years. Occupation Bride, and Bride,	Place of Birth of <b>eac</b> h.	Names of Parents.	Birthplace of Parents.	* Name, Residence and Official Sta- tion of person by whom mar- ried.
June 25	25 Keene	Harold W. Crocker	Arlington, Ms.	Ms. 33 Draftsman	Boston, Mass.	Sylvester Crocker	Barnstable, Ms Barnstable, Ms	1st Rv. O. B. Hawes
		Bessie E. Savage	Arlington, Ms. 40	40	Boston, Mass.			1st Keene
June 25 Keene	Keene	Ernest G. Gorges	Keene	32 Monumental	Keene	s		1st RvE. H. Newc'mb
		Virginia E. Abbott	Keene	21	Chester, Vt.	ott	Rutland, Vt.	1st Keene
June 25 Lisbon	Lisbon	Harold L. Carver	Keene	27 Shoe cutter	Nova Scotia	Hiram Carver	Nova Scotia	1st Rv. A. I. Davis
		Ravona L. Skaggs	Lisbon	22	Littleton	Wm. C. Skaggs	rk.	1st Limerick, Me.
June 27 Keene	Keene	Horace H. Joslin	Keene	34 Comb maker	Keene	Jas. F. Joslin	Keene	1st Rv. P. J. Scott
		Gertrude H. Warner	E. Northf'd, Ms 25		Morrisville, Vt.	Herbert Warner	, Vt.	1st Keene
June 27 Keene	Keene	Pierre A. Theberge	Keene	52 Sawyer	Canada	Joseph Theberge	les, vt.	2d Rv H A Blancha'd
		Mary C. Tetreault	Keene	42	Canada	John B. Brault		2d Keene
June 27 Keene	Keene	Francis E. Bourasa	Keene	20 Laborer	Keene	Peter X. Bourassa	Plattsburg, N Y	1st Rv. P. J. Scott
		Mary G. Gamash	Keene	16	Hinsdale	Fred'k Gamash	Ĵ	lst Keene
June 28 Keene	Keene	Ernest A. Zecha	Keene	38 Supt Fac'y	Chelsea, Ms.	Ferdinand Zecha	W increster Austria	2d Rv. C. R. Chappell
		Rosamond R. Pierce	Keene	18	Keene	Fred A. Peirce	Chesterfield	1st Keene
June 29 Keene	Keene	John L. Saunders	Keene	30 Bank clerk	Keene	Saunders	Troy Troy	1st Rv. P. J. Scott
		Vida M. Walsh	Keene	23	Gilsum	Michael J. Walsh Mamie O. Bouret		lst Keene

Date of Mar- riage.	Place of Marriage.	Name and Surname of Groom and Bride.	Residence of each at time of Marriage.	Age in years. Occupation Bride. Bride.	Place of Birth of each.	Names of Parents.	Birthplace of Parents.	* Name,Residence and Official Sta- tion of person by whom mar- ried.
June 17	June 17 Peterboro	Charles A. Milleau	Keene	43 Sawyer	Keene	Charles Milleau	Winchester	3d Rv H G Megathlin
		Rosa M. Jefts	Winchester	31	Winchester		Gilsum	2d Peterboro
July 15	July 15 Walpole	Marshall H. Putnam	Keene	25 Farmer	Winchester	Jessie L. R. Putnam	W inchester W inchester	1st Rv. R. M. L. Holt
		Marion S. Guild	Keene	25	Walpole	Norman Guild	Wunchester	1st Walpole
July 16 Keene	Keene	John C. Meister	Gardner, Ms.	21 Shop	Nova Scotia	John A. Meister		1st Rv. C.R. Chappell
		Geraldine M. Sawyer	Gardner, Ms.	20	Gardner, Ms.	Frank W. Sawyer	Nova Scotia Gardner, Ms.	1st Keene
July 18 Keene	Keene	Clarence R. Ewins	Keene	18 Section man	Sullivan	Homer L. Ewins		lst Rv. O. B. Hawes
		Evelyn I. Wilber	Keene	18	Walpole	Iber	Eden, Vt. Surry	1st Keene
July 18 Keene	Keene	Antoine Beliveau	Keene	33 Woolen mill	St. Eulalie, Ca.	Philippe Beliveau	Gilsum Canada	1st Rv. I. 1. Gomo
		Marie R. Vigneault	Keene	45	Marlboro	Anna Morin Albert Vigneault	Canada Canada	1st Keene
July 22 Keene	Keene	Maurice E. Mecham	Keene	23 Textile	Newport, Vt.	Edwidge Ihibedeau Roy H. Mecham	<u></u>	1st Rv. C. W. Frye
		Frances L. Bemis	Keene	22	Keene	Hervey J. Bemis	er, Ms.	1st Kene
July 25	July 25 Woodsville	Ralph W. Newell	Keene	26 Reporter	Keene	Edw. H. Newall	Untario Chelsea, Mass.	lst Rv. E. May
		Margaret B. Mann	Woodsville	25	Woodsville	a ع	Woodsville	lst Haverhill
July 27	July 27 E. Jaffrey	Sumner P. Fisher	Keene	25 Chair mkr	Nelson	Josephine Inayer Clarence S. Fisher	L.	lst Rv. F. K. Neary
		Priscilla M. Muchmore Keene	Keene	19	Keene	Harry B. Muchmore Minnie F. Hadley	Lowell, Mass.	lst Jaffrey
IW*	hat marriage—	*What marriage—whether 1st, 2d, etc.						

Date of Mar- riage.	Place of Marriage.	Name and Surname of Groom and Bride. of Marriage.		Age in years. Occupation of Groom and Bride.	Place of Birth of each.	Names of Parents.	Birthplace of Parents,	Name, Residence and Official Sta- tion of person by whom mar- of ried.
July 27 Keene		William L. Mosher	Keene	32 Shoe maker	Marlow	Uriah Mosher	Mosher Nova Scotia	2d Rv. C. W. Frye
		Jennie E. Savage	Keene	26	Waldoboro, Me.	77		lst Keene
July 29 Keene	Seene	Ralph H. Knight	Keene	19 Factory	Keene	Harry F. Knight	Keene	1st Rv. C. R. Chappell
		Katherine M. Gale	Keene	21	Marlboro, Ms.	Harry E. Gale	o, Ms.	lst Keene
May 31 B	Srattleboro, Vt.	May 31 Brattleboro, Vt. Albert J. Cloutier	Keene	47 Taxi	Canada	Prosper Cloutier	4 F F F F	3d Rv. E. P. Wood
		Eva M. Spaulding	Keene	32	Brattleboro, Vt.		Boston, Mass.	1st Brattleboro
June 25 E	3rattleboro, Vt.	June 25 Brattleboro, Vt. Edward G. Rothermel	K een <b>e</b>	21 Shipper	Claremont	Fred Rothermel Hthel M Bates		lst C. S. Hopkins J P
		Mary E. Parker	Keene	17	Weston, Vt.	Ray Parker	Vt.	1st Brattleboro, Vt
July 30 Keene	Keene	Ira A. Huntley	Keene	24 Electrician	Marlow	Neton Huntley		1st Rv. L. G. Chase
		Florence G. Underw'd Swanzey		22	Keene	Frank G. Underw'd		1st Claremont
Aug. 6 Keene	Seene	Lenzy J. Mason		27 Chauffeur	Winchester	Martha Lapham Charles J. Mason	l, Vt.	1st Rv. F. I. Gomo
		Florence L. Kingsbury Keene		18	Keene	Agnes M. Harper Chas. A. Kingsbury	Acworth	1st Keene
Aug. 6	6 Keene	Paul S. Wyman	Keene	20 Chauffeur	Lincoln, Me.	Fred D. Wyman	Clinton, Me.	1st Rv. W. S. Gooch
		Mary E. Quinn	Keene	17	Keene	Harold W. Quinn	Swanzey	lst Keene
Aug. 6	6 Marlboro	Raymond H. Goland	Keene	20 Shoe cutter	Keene		e, Ms.	lst Rv. H. J. Foote
		Bertha M. Beteau	Keene	18	Bartonsville, Vt.	Elorence M. Beteau Florence Derosier	Canada Canada Canada	1st Marlboro

						THIN THURSDAY IN A FINDER		EN JU, 174/
Date of Mar- r'age.	Place of Marriage.	Name and Surname of Groom and Bride.	lence of at time arriage.	Age in years. Occupation Bride.	Place of Birth of each.	Names of Parents,	Birthplace of Parents,	* Name, Residence and Official Sta- by whom mar- ried.
Aug. 10	Aug. 10 Walpole	Alexander F. Thomps'n Keene		44 Bookkeeper	Winchester J			3d  Rv. R. M. L. Holt
		Florence R. Christian Westmoreland		26	Carmel, N. Y.	M. Lally Christian	X	1st Walpole
Aug. 18 Keene	Keene	Luther E. Whitcomb Keene		37 Painter	Troy	es nb	F N V	2d F H White'mb J P
		Grace E. Kelley	Keene	28	Malden, Mass.	Chas. O. Emerson Y		2d Keene
Aug. 20 Keene	Keene	Lloyd L. Weill	New York, N Y	York, N Y 26 Manufacturer	New York, N. Y.	_		Ist F H Whitc'mb I P
		Ruth D. Gardner	New York, N Y 24		Chicago, 111.	tte Appel I. Gardner	k, N Y is, Min	2d Keene
Aug. 20	Aug. 20 Manchester	William J. Gilbo	Keene	42 Truck driver	Keene			B. I. Mack
		Bertha N. Frenier	Keene	26	Manchester		Ireland Canada  2	
Aug. 22 Keene	Keene	Antonio Poirier	Manchester	25 Clerk	Canada		ster	Rv. P.
		Onida Melanson	Keene	20	Somersworth	ia Vachon elanson		Ist Kene
Aug. 24	Aug. 24 Manchester	Philip A. Carroll	Keene	26 Mechanic	Keene	()		Ist Rv. J. S. Buckley
		Martha M. Riley	Manchester	23	Manchester J	Jos. T. Riley E	Ms	Ist Manchester
Aug. 29 Exeter	Exeter	Walter L. Greene	Keene	55 Store mgr	Westmoreland E	e	K.	3d Rv. W. S. Gooch
		Jennie P. Wiggett	Keene 4	41	Chesterfield		יס יס	2d   Keene
July 14	July 14 B. Falls, Vt.	Charles W. Prime	Keene 2	25 Engineer	England C	M. Henshaw Prime	otia	1st Rv. L. L. Lewis
		Florence Fuller	Keene 1	15	Weston, Vt.	Bertha Mason  E) Alonzo Fuller  W Carrie Wilder  M	Vt.	1st B. Falls, Vt.
4Wh	*What marriage-whether 1et	whathar lat 32 air					TTP GUILDIN	

ningsKeene18LaborerKeeneFred J.Reene20Keene20KeeneElizabethIsFall River, Ms24TeacherS. Swansea, Ms.CharlesImpsonKeene20Store mgrPelaski, N. Y.CharlesImpsonKeene20Store mgrPelaski, N. Y.Edith F.ImpsonKeene23StudentColubnoukEdith F.Keene23StudentColumbiaEdith F.Keene23StudentColumbiaEdith F.Keene23StudentColumbiaEdith F.Keene23StudentColumbiaEdith F.Keene23StudentSpringfield, Ms.Della R.Keene21Springfield, Ms.John A.Ina M.Keene23MinerKeeneChas. F.IndinKeene25MinerKeeneIndinKeene27Bath, Ms.Chas. K.IndinKeene26Cambridge, Ms.Cambridge, Ms.IndinKeene27Bath, Me.ElizabethIndinKeene27Cambridge, Ms.Cambridge, Ms.IndinBoston, Mass.39SalesmanCambridge, Ms.IndinBoston, Mass.39SalesmanChelsea, Ms.IndinBoston, Mass.33SalesmanChelsea, Ms.IndinBoston, Mass.39SalesmanCambridge, Ms.Indin	Date of Mar- hiage. Marriage of	Name and Surname of Groom and Bride.	Residence of each at time of Marriage. Age in years.	Occupation of Groom and Bride.	Place of Birth of each.	Names cl Bi Parents.	Birthplace of Farents.	* Name, Residence and Official Sta- tion of person by whom mar- of ried.
7       Keene       20       Keene       20         7       Keene       Vendell V. Davis       Fall River, Ms       24       Teacher       S. Swansea, Ms. Charles P. W. Thos. W. Thos. W. Thos. W. Thos. W. Thos. W. Thos. W. Thos. W. Thos. W. Thos. W. Thos. W. Thos. Ms. Ina M. Cutler       Ina M. Cutler       20       Store mgr       Burlington, Vt. Hartland, Me. Edits F. B. Burlington, Vt. Hartland, Me. Edits F. M. Charles P. Chas. F. Ellen Libboro, Vt. 27         3       Keene       20       Springfield. Ms. P. W. M. Scharles P. M. M. Charles P. M. Martles P. Chas. F. Chas. M. M. Mary T. Murphy Cambridge, Ms. 28       Sclerk Ch	Aug. 27 Keene	Cummings		8 Laborer	Keene	Fred J. Cummings Keene	ne	lst Rv. A. H. Reed
7KeeneWendell V. DavisFall River, Ms24TeacherS. Swansea, Ms, Mary E, Mary E, Mary E, Mary E, Mary E, Mary E, Mary E, Mary E, Mary E, Mary E, Mary E, Mary E, Ina M. CutlerZonase J. EdwardsMary E, Mary E, Mary E, Mary E, Mary E, Mary E, Mary E, Mary E, Mary E, Mary E, Mary E, Chais, J. EdwardsMary E, Mary E, Mary E, Mary E, Mary E, Mary E, Mary E, Mary E, Mary E, Mary E, Mary E, Mary E, Mary E, Mary E, Chais, J. EdwardsMary E, Mary E, Mary E, Mary E, Mary E, Chais, N. Y.Delaski, N. Y.Editify F, B, Mary E, Mary E, Chais, D, Editify E, Mary E, Columbia3Brattleboro, Vt.Carl L. MartinColebrook29StudentColumbiaEdita R, Mary E, Columbia4Brattleboro, Vt.Carl L. MartinColebrook29StudentColumbiaEdita R, Mary E, Columbia3Brattleboro, Vt.Guido L. SantacroseBrattleboro, Vt 27SalesmanItalyBeni. Santa4Brattleboro, Vt.Guido L. SantacroseBrattleboro, Vt 27SalesmanDella R. Mary L. Columbia4Brattleboro, Vt.Guido L. SantacroseBrattleboro, Vt 27SalesmanDella R. Mary L. Columbia5KeeneJennie L. BurnhamKeene25MinerKeeneDella R. Mary L. Chas. H. V.6Jennie L. BurnhamKeene27Bath, Me.Chas. H. V.Chas. H. V.7Jennie L. BurnhamKeene28ClerkCambridge, Ms.Della R. Mary L. Chas. H. V.8SteeneJay S. WilliamsBoston, Mass.38SalesmanCambridge, Ms.9Keene <t< th=""><th></th><td>Clarice O. Dow</td><td></td><td>0</td><td>Keene</td><td>WO MO</td><td>c</td><td>1st Keene</td></t<>		Clarice O. Dow		0	Keene	WO MO	c	1st Keene
Marjorie L. Thompson       Keene       20       Hartland, Me.       Thos. W. Thos. W. Thos. W. Thos. W. Thos. W. Thos. W. Thos. D. Edith F. B.         Reene       Thomas J. Edwards       Manchester       20       Store mgr       Pelaski, N. Y.       Edith F. B.         Ina M. Cutler       Keene       23       Burlington. Vt.       Harty E. G       Harty E. G         Brattleboro, Vt.       Carl L. Martin       Colebrook       29       Student       Columbia       Ellen Liby Y. Carl Liby         Brattleboro, Vt.       Gaido L. Santacrose       Brattleboro, Vt. 27       Salesman       Italy       Benj. Santa         I Brattleboro, Vt.       Geide L. Stanton       Keene       21       Springfield, Ms.       John A. Da         Z Keene       Thue       Keene       21       Springfield, Ms.       John A. Da         Z Keene       Keene       21       Salesman       Italy       Benj. Santa         Z Keene       Keene       25       Miner       Keene       Zi       John A. Da         Z Keene       Keene       25       Miner       Keene       Zi       Mary L. G         Z Keene       Jennie L. Burnham       Keene       Zi       Bath, Me.       Ellen Liby       Mary L. G         Z Keene	Aug. 27 Keene	Wendell V. Davis	Fall River, Ms 2	4 Teacher	Swansea,	P. Davis		lst Rv E H Newcomh
0       Keene       20       Store mgr       Pelaski, N. Y.       Eduate, D. F. D.         1       Ina M. Cutler       Keene       23       Burlington. Vt.       Faite S. M.         3       Brattleboro, Vt.       Carl L. Martin       Colebrook       29       Student       Ellen Libby         3       Brattleboro, Vt.       Carl L. Martin       Colebrook       29       Student       Columbia       Ellen Libby         1       Brattleboro, Vt.       Guido L. Santacrose       Brattleboro, Vt       27       Salesman       Ellen Libby         1       Brattleboro, Vt.       Guido L. Santacrose       Brattleboro, Vt       27       Salesman       Ellen Libby         1       Brattleboro, Vt.       Guido L. Santacrose       Brattleboro, Vt       27       Salesman       Italy       Della R. M.         2       Keene       23       Miner       Keene       25       Miner       Ne.       Georgianaa         3       Keene       27       Salesman       Keene       27       Bath, Me.       Elizabeti. V.       Georgianaa         4       Mary T. Murphy       Cambridge, Ms.       28       Clerk       Cambridge, Ms.       Georgianaa         6       George A. Greene		Marjorie L. Thompson		0	Hartland, Me.	W. Thompson	N. B.	1st Keene
3 Brattleboro, Vt.       Ina M. Cutler       Keene       23       Burlington, Vt.       Harry E., M. C., Ibay         3 Brattleboro, Vt.       Carl L. Martin       Colebrook       29       Student       Columbia       Ellen Libby         1 Brattleboro, Vt.       Carl L. Martin       Colebrook       29       Student       Columbia       Ellen Libby         1 Brattleboro, Vt.       Guido L. Santacrose       Brattleboro, Vt       Zalesman       Italy       Della R. M. Ch         2 Keene       30       Gertrude L. Santacrose       Brattleboro, Vt       Zalesman       Italy       Benj. Santa         2 Keene       30       Gertrude L. Santacrose       Brattleboro, Vt       Zalesman       Italy       Benj. Santa         2 Keene       30       Gertrude L. Stanton       Keene       30       Lynn, Ms.       Georgianna         2 Keene       Jennie L. Burnham       Keene       25       Miner       Keene       Mary H. G.         3 Keene       George A. Green       Wary T. Murphy       Cambridge, Ms.       28       Clerk       Cambridge, Ms.         4 Mary T. Murphy       George, Ms.       28       Clerk       Cambridge, Ms.       Elizabeth L.         9       Keene       Jay S. Williams       Boston, Mass. <th>Aug. 30 Keene</th> <td>Thomas J. Edwards</td> <td></td> <td>9 Store mgr</td> <td></td> <td>D. Edwards</td> <td>England N. V.</td> <td>lst Rv E H Newcomb</td>	Aug. 30 Keene	Thomas J. Edwards		9 Store mgr		D. Edwards	England N. V.	lst Rv E H Newcomb
3       Brattleboro, Vt.       Carl L. Martin       Colebrook       29       Student       Columbia       Chas. E. Mathiby         1       Brattleboro, Vt.       Rachael A. Davis       Keene       21       Springfield, Ms.       John A. Da         1       Brattleboro, Vt.       Guido L. Santacrose       Brattleboro, Vt 27       Salesman       Italy       Behla R. M.         2       Keene       30       Lynn, Ms.       Gonda. Ms.       John A. Da         2       Keene       30       Lynn, Ms.       Gonda. Ms.       John A. Da         2       Keene       30       Lynn, Ms.       Gondanna       Angelina Sa         2       Keene       30       Lynn, Ms.       Georgianna       Georgianna         3       Keene       25       Miner       Keene       Chas. H. V.         3       Keene       27       Bath, Ms.       Chas. H. V.         4       John A. Da       28       Clerk       Bath, Ms.         3       Keene       27       Bath, Ms.       Case. H. Goorgiana         4       Mary T. Murphy       Cambridge, Ms.       Clerk       Cambridge, Ms.         6       Mary T. Murphy       Cambridge, Ms.       Clerk       Cambri		Ina M. Cutler		3		E. Cutler	Id. Vt.	1st Keene
1       Brattleboro, Vt.       Rachael A. Davis       Keene       21       Springfield, Ms.       John A. Davis         1       Brattleboro, Vt.       Guido L. Santacrose       Brattleboro, Vt 27       Salesman       Italy       Benj. Santa         2       Keene       30       Lynn, Ms.       Springfield, Ms.       Benj. Santa         2       Keene       30       Lynn, Ms.       Benj. Santa         2       Keene       30       Lynn, Ms.       Benj. Santa         2       Keene       30       Lynn, Ms.       Georgianna         3       Keene       25       Miner       Keene       Chas. F. E         3       Keene       27       Bath, Me.       Chas. F. E       Elizabeh L. Goorgianna         3       Keene       28       Cherk       Cambridge, Ms.       26       Cherk       Mary L. G.         3       Keene       Jay S. Williams       Boston, Mass.       39       Salesman       Chelse, Ms.       Frank H. W.         4       Jay S. Williams       Boston, Mass.       39       Salesman       Chelsea, Ms.       Frank H. W.		. Carl L. Martin		9 Student	Columbia	E. Martin	۲۰ ۲۰	lst Rv J K Montgo'ry
1       Brattleboro, Vt.       Brattleboro, Vt.       27       Salesman       Italy       Benj. Santa         2       Gertrude L. Stanton       Keene       30       Lynn, Ms.       Benj. Santa         2       Keene       30       Lynn, Ms.       Richardson         2       Keene       30       Lynn, Ms.       Richardson         3       Keene       25       Miner       Keene       Georgianna         3       Keene       27       Bath, Me.       Elizabeth L. Gaos. H. W.         3       Keene       27       Bath, Me.       Elizabeth L. Gaos. F. Elizabeth L. Gaos. F. Elizabeth L.         3       Keene       Mary T. Murphy       Cambridge, Ms.       Z6       Chas. F. Elizabeth L. Geo. H. Geo. H. Geo. H. Gor. H. Gaos. F. Elizabeth L. Gaos. Ms.         4       Mary T. Murphy       Cambridge, Ms.       Z6       Chas. Ms.       Faineth M. Geo. H. Geo. H. Geo. H. Gor. H. Gor. H. Gor. H. Gaos. Ms.         9       Keene       Jay S. Williams       Boston, Mass.       39       Salesman       Chelsea, Ms.         4       Meene       Jay S. Williams       Boston, Mass.       37       Salesman       Katherine		Rachael A. Davis		1	Springfield, Ms.		s.	1st Brattleboro, Vt
2 Keene     30     Lynn, Ms.     Rangeuna Schardson       2 Keene     7     30     Lynn, Ms.     Rangeuna Schardson       2 Keene     Frank D. Vigneau     Keene     25 Miner     Keene     Chas. H. V       3 Keene     Jennie L. Burnham     Keene     27     Bath, Me.     Chas. H. V       3 Keene     Mary L. Gi     Bath, Me.     Chas. F. E     Elizabeth L       3 Keene     Janry T. Murphy     Cambridge, Ms.     28     Clerk     Cambridge, Ms.       9 Keene     Jay S. Williams     Boston, Mass.     39     Salesman     Katherine       9 Keene     Jay S. Williams     Boston, Mass.     37     Salesman     Katherine	Aug. 21 Brattleboro, Vt	Guido L. Santacrose		7 Salesman	ltaly	K. Mueler Santacrose	noreland	2d C S.Hopkins, J P
2       Keene       Frank D. Vigneau       Keene       25       Miner       Keene       Chas, H. V. G. Mary, L. G. George, A. Green         3       Keene       27       28       Clerk       Cambridge, Ms.       Elizabeth, L. G. Geo. H. G. Geo. H. G. Geo. H. G. Geo. H. G. Jay, S. Williams         0       Keene       Jay S. Williams       Boston, Mass.       39       Salesman       Chelsea, Ms. Frank, H. W. Martha, K. Martha, M. Martha, K. Martha, K. Martha, M. Martha, M. Martha, M. Martha, M. Martha, M. Martha, M. Martha, M. Martha, M. Martha, M. Martha, M. Martha, M. Martha, M. Martha, M. Martha, M. Martha, M. Martha, M. Martha, M. Martha, M. Marth		Gertrude L. Stanton		0	Lynn, Ms.		Mass.	2d Brattleboro, Vt.
Jennie L. BurnhamKeene27Bath, Me.Mary L. Oras, F. Elizabeth L.3 KeeneGeorge A. GreenWatert'n, Ms. 28ClerkCambridge, Ms.Geo. H. G3 KeeneMary T. MurphyCambridge, Ms. 26Cambridge, Ms.Jeanette Mac9 KeeneJay S. WilliamsBoston, Mass.39 SalesmanChelsea, Ms.Frank H. WAlice F. TarvellRecton Mass.37SalesmanChelsea, Ms.Martha Ke	Sept 2 Keene	Frank D. Vigneau		5 Miner	Keene			1st Rv. A. H. Reed
3     Keene     George A. Green     Watert'n, Ms.     28     Clerk     Cambridge, Ms.     Geo. H. G       Mary T. Murphy     Cambridge, Ms.     26     Cambridge, Ms.     Patrick J.       0     Keene     Jay S. Williams     Boston, Mass.     39     Salesman     Chelsea, Ms.     Katherine       Alize F. Tarvell     Recton Mass.     37     Salesman     Chelsea, Ms.     Martha Ke		Jennie L. Burnham		2	Bath, Me.	<b>C</b> 1	h, Me.	lst Keene
Mary T. Murphy Cambridge, Ms. 26 Cambridge, Ms. Patrick J. Jay S. Williams Boston, Mass. 39 Salesman Chelsea, Ms. Frank H. W. Alice F. Taurall Reston, Mass. 37 Salesman Martha K.	Sept. 3 Keene	George A. Green		8 Clerk	Cambridge, Ms.	Green	_	1st Rv. A. H. Reed
Jay S. Williams Boston, Mass. 39 Salesman Chelsea, Ms. Frank H. W. Martha K. Martha K. Martha K.		Mary T. Murphy	Cambridge, Ms. 2	9	Cambridge, Ms.	<u> </u>	and	Ist Keene
Roston Mace 27 Springfield Mc	Sept 10 Keene	Jay S. Williams		9 Salesman	Chelsea, Ms.	I. Williams	Mass.	2d Rv. C. W. Frye
DOSION, MASS. 01		Alice E. Terrell	Boston, Mass.	37	Springfield, Ms.	H. Terrell .	f. Ms.	lst

1077	1761
30	5
NOVEMBER	
ENDIN	
YEAR ENDING	
R THE	
FOR	
H.	
Ż	
TY OF KEENE, N.	
OF	
СТТУ	
HE C	
F Z	
ED I	
TER	
EGIS	-
IS R	
IAGE	
IARRIAGES REGISTERED IN THE CITY OF	-
Σ	

							THE THE PROPERTY AND THE PROPERTY	ык <b>Э</b> О, 192/
Date of Mar- riage.	Place of Marriage.	Name and Surname of Groom and Bride.	Residence of each at time of Marriage.	Age in years. Occupation Bride.	Place of Birth of cach.	Names of Parents.	Birthplace of Parents,	* Name,Residence and Official Sta- tion of person by whom mar- nied.
Sept. 13 Keene	Keene	Frank F. Stone	Keene	24 Chauffeur	Harrisville	Henry Stone		
		Beula L. McMillan	Keene	18	+	20	ж	Kv. P. J. S
Sept. 12 Keene	Keene	Paul E. Talbot	Keene	22 Foreman		<i>w</i> •	Joplin, Wis.	lst Keene
		Gladys M. Wood	Keene	24	Jursun	A. Robbins	As.	Rv E H New
Sept. 17 Keene	Keene	Charles E. Rowe	Gloucester, Ms.	Gloucester, Ms. 20 Coast Guard		A. Wood I. Bond	Chester, N. S.	1st Keene
		Lillian H. Matson	Lanesv'le, Ms.		Me	rey	ŝ	Rv. C. R Ch
Sept. 17 Walpole	Walpole	Jesse N. Groat	Keene	23 Farmer		c .		1st Keene
		Blanche M. Stevent	Walpole	18	9	Fitch	ity, Ks	lst Rv. R. M. L. Holt
Sept. 22 Keene	Keene	Evelynn W. Russell		Engineer		. Stevens Mellish	e, Vt. ille	1st Walpole
		Grace H. Beal	Keene		N. Y.	. Russell 1. Webster	- un	3d  Rv. C. R. Chappell
Sept. 24 Keene	Keene	Leroy H. Fitts	Keene	Lineman	Mc	. Bryant C. Randall		
		Margaret M. Rafferty	Worcester, Ms.		.em	itts ird	As. N V	1st F H Whitc'mb J P 
Sept. 24 Keene	Keene	Rocco A. DiLuzio		26 Shoe maker		Mary Doon	ester, Ms. ester, Ms.	
		Anna Grossi	Keene			Rosa Touhino Italy		Rv. P. J. S
Sept. 25 Keene	Keene	Daniel W. Howland	Keene	27 Shoe maker	erfield	Mara C, D'Intino I Erisl	;	Ist Keene
		Abigail Miner	Keene	41		s	Chatham, Ms. 18 Chatham, Ms. Hinsdale	Ist F H Whitc'mb <b>J P</b> 2d Keene
*Wha	*What marriage-whether 1st.	hether 1st. 2d. etc.			N.	Burnham		

Image: Specifie of the server of the serv	Date of Mar- tiage.	Place of Marriage.	Name and Surname each at time of Groom and Bride. of Marriage.	Residence of each at time of Marriage. Age in years.	Occupation of Groom and Bride.	Place of Birth of each.	Names of Parents.	Birthplace of Parents.	Condition.* Name, and Of tion of tion of ried.	Name,Residence and Official Sta- tion of person by whom mar- ried.
Madaline L. CarkinKeene21Teamster21Teamster21John PolandKeene21TeamsterSpringfield, Ms.Enter MonetariaJohn PolandKeene21TeamsterSpringfield, Ms.East PolandRose P. GirouardKeene21TeamsterSpringfield, Ms.Esse PolandRose P. GirouardKeene21TeamsterSpringfield, Ms.Esse PolandRuth L. GoodrichKeene23SalesmanTempleton, MsGeorge W. BerryGeorge A. RivardKeene31 <electrical< td="">ManchesterGeorge W. BerryGeorge A. RivardKeene31<electrical< td="">ManchesterGeorge A. BarryMarion M. NimsKeene23AdvertisingManchesterGeorge A. NimsMarion M. NimsKeene23AdvertisingManchesterSoo. Newfane, Vt.Marion M. NimsKeene23AdvertisingManchesterGeorge A. NimsMarion M. NimsKeene23AdvertisingManchesterMario Discid Van AllenMarion M. NimsKeene23AdvertisingManchesterMario MoretMarion M. NimsKeene23AdvertisingManchesterMario MoretMarion M. NimsKeene23AdvertisingMarky, N. Y. BoretMarie MoretMarion M. NimsKeene23AdvertisingMarky, N. Y. BoretMarkeMarion M. NimsKeene21Shoe workerMarke, N. B.MarkeMarie J. G. Ga</electrical<></electrical<>	Sept. 26	Keene	Daniel A. Spellman	New London Ct.		New London, Ct.	Michael L. Spellm'n		1st Rv. P. J. Scott	J. Scott
John PolandKeene21TeamsterSpringfield, Ms.Mattyor, undenRose P. GirouardKeene19St. Hyacinthe, CaJohn B. GirouardRose P. GirouardKeene19St. Hyacinthe, CaJohn B. GirouardAlbert D. BerryBaldw'sv'e, Ms. 26SalesmanTempleton, MsGeorge W. BerryRuth L. GoodrichKeene23So. Newfane, Vt.Robert C. GoodrichRuth L. GoodrichKeene23So. Newfane, Vt.Bobrt C. GoodrichRuth L. GoodrichKeene23So. Newfane, Vt.Bobrt C. GoodrichRuth D. Van AllenOakw'd Hts NY23AdvertisingManchesterRose E. KeeleyManchester27Pauli River, Ms.Maria M. WariaAlbert D. Van AllenOakw'd Hts NY23AdvertisingBrooklyn, N. Y.Marion M. NimsKeene21Rooklyn, N. Y.David George A. NimsFrank W. GilbertWestminst'r Ms.23Paper makerAnlac, N. B.Marion M. NimsKeene21Shoe workerMaria M. SuverCharles L. MackeyKeene21Shoe workerNatlian G. GilbertMarie J. G. GaillardetzSalAnlac, N. B.Natlian G. GilbertMarie J. G. GaillardetzSalStoe workerSt. CelestinMarie J. G. GaillardetzSalSt. CelestinMartie M. BownMarie J. G. GaillardetzSalSt. CelestinMartie M. BownMarie J. G. GaillardetzSalSteeneSt. CelestinMa			Madaline L. Carkin		21		Albert F. Carkin		lst	Keene
Rose P. GirouardKeene19St. Hyacinthe, CaGohn B. GirouardAlbert D. BerryBaldw'sv'e, Ms. 26SalesmanTempleton, MsGeorge W. BerryAlbert D. BerryBaldw'sv'e, Ms. 26SalesmanTempleton, MsGeorge W. BerryRuth L. GoodrichKeene23So. Newfane, Vl.Fobert C. GoodrichRuth L. GoodrichKeene23So. Newfane, Vl.Forence SpauldingGeorge A. RivardKeene23AdvertisingManchesterGeorge E. RivardAlbert D. Van AllenOakw'd Hts NY23AdvertisingProoklyn, N. Y.Brenet LaporteMaria M. NimsKeene23AdvertisingBrooklyn, N. Y.Brizabeth TemettKatherine M. LawrenceFitchburg, Ms. 20Paper makerHawling, Eng.Mine M. GuinseyKatherine M. LawrenceFitchburg, Ms. 20Anlac, N. B.Mine M. GuinseyMarie J. G. GaillardetzKeene21Shoe workerMine M. GuinseyMarie J. G. GaillardetzKeene22Anlac, N. B.Mine M. GuinseyMarie J. G. GaillardetzKeene21Shoe workerMine M. GuinseyMarie J. G. GaillardetzKeene22Shoe workerMine M. BrownMarie J. G. GaillardetzKeene24MineMine M. BrownBernice J. BallouGilsum20MineMine M. BrownBernice J. BallouGilsum20MineMineBernice J. BallouGilsum20MineMineBernice J. Ballou	Sept. 28	Keene	John Poland				Jesse Poland Fils Wheeler	e, N. Y. V. V.	1st Rv. F. I.	I. Gomo
Albert D. BerryBaldw'sv'e, Ms.26SalesmanTempleton, MsGeorge W. BerryRuth L. GoodrichKeene23SalesmanTempleton, MsGeorge W. BerryRuth L. GoodrichKeene23So. Newfane, Vt. Robert C. GoodrichRuth L. GoodrichKeene31 <electrical< td="">BanchesterGeorge E. RivardRose E. KeeleyManchester27Fall River, Ms.Breenee SpauldingRose E. KeeleyManchester27Fall River, Ms.Barnes F. KeeleyMarion M. NimsKeene23AdvertisingBrooklyn, N. Y.David Van AllenMarion M. NimsKeene22AdvertisingAnlect, N.Brizabeth TemetKatherine M. LawrenceFitchburg, Ms.20Anlac, N. B.William G. GilbertMarie J. G. GaillardetzKeene21Shoe workerSt. CelestinMartie M. BrownMarie J. G. GaillardetzKeene22St. CelestinWilliam J. MackieMarie J. G. GaillardetzKeene24KineeSt. CelestinMartie KreeneBernice J. BallouGilsum20Keene24KineeSt. Celestin</electrical<>			Rose P. Girouard					• •	lst	Keene
5       Ruth L, Goodrich       Keene       23       So. Newfane, Vt.         5       Manchester       George A. Rivard       Keene       31       Electrical       So. Newfane, Vt.         1       Keene       Rose E. Keeley       Manchester       27       Fall River, Ms.         1       Keene       Marion M. Nims       Manchester       27       Fall River, Ms.         1       Keene       Marion M. Nims       Keene       22       Fall River, Ms.         1       Keene       23       Paper maker       Hawling, Eng.         1       Keene       23       Paper maker       Hawling, Eng.         3       Keene       21       Shoe worker       Keene         3       Keene       21       Shoe worker       Keene         6       Newport       Philip K. Brown       Keene       22         8       Marrie J. G. Gaillardetz       Keene       21       Shoe worker       St. Celestin         6       Newport       Philip K. Brown       Gilsum       20       St. Celestin       St. Celestin	Sept. 28	Keene	Albert D. Berry	sv'e, Ms.		Ms	-	over, Ms	Ist Rv. C.	W. Frye
5       Manchester       George A. Rivard       Keene       31       Electrical       Manchester         1       Keene       37       Electrical       Manchester       27       Fall River, Ms.         1       Keene       Albert D. Van Allen       Oakw'd Hts NY       23       Advertising       Brooklyn, N. Y.         1       Keene       22       Advertising       Brooklyn, N. Y.       Seene         1       Keene       22       Advertising       Brooklyn, N. Y.         1       Keene       22       Advertising       Brooklyn, N. Y.         1       Keene       23       Paper maker       Hawling, Eng.         3       Keene       21       Shoe worker       Anlac, N. B.         4       Marie J. G. Gaillardetz       Keene       21       Shoe worker         5       Newport       Philip K. Brown       Keene       24       Miner         6       Newport       Philip K. Brown       Gilsum       20       Gilsum			Ruth L. Goodrich			Vt.	Robert C. Goodrich	°.,	lst	Keene
1       Rose E. Keeley       Manchester       27       Fall River, Ms.         1       Keene       Albert D. Van Allen       Oakw'd Hts NY 23       Advertising       Brooklyn, N. Y.         1       Keene       Marion M. Nims       Keene       22       Keene       1         1       Keene       N. Silbert       Westminst'r Ms 23       Paper maker       Hawling, Eng.         3       Keene       22       Roe worker       21       Shoe worker       St. Celestin         3       Keene       21       Shoe worker       22       Anlac, N. B.         6       Newport       Philip K. Brown       Keene       24       Miner         6       Newport       Bernice J. Ballou       Gilsum       20       Gilsum	Sept. 5	Manchester	George A. Rivard				Ĵ,	Canada Canada	1st Rv. E.	J. Kean
1       Keene       Albert D. Van Allen       Oakw'd Hts NY       23       Advertising       Brooklyn, N. Y.         1       Keene       22       Keene       22       Keene         1       Keene       22       Keene       22       Keene         1       Keene       23       Paper maker       Hawling, Eng.         1       Keene       23       Paper maker       Hawling, Eng.         3       Keene       21       Shoe worker       Keene         4       Marie J. G. Gaillardetz       Keene       22       St. Celestin         6       Newport       Philip K. Brown       Keene       24       Miner         50       Gilsum       20       Gilsum       20       Gilsum			Rose E. Keeley		52			s's	lst D	Manchester
1     Marion M. Nims     Keene     22     Keene       1     Keene     Frank W. Gilbert     Westminst'r Ms     23     Paper maker     Hawling, Eng.       3     Keene     Katherine M. Lawrence     Fitchburg, Ms.     20     Anlac, N. B.       3     Keene     21     Shoe worker     Keene       4     Marie J. G. Gaillardetz     Keene     22     St. Celestin       6     Newport     Philip K. Brown     Keene     24     Miner     Keene		Keene	Albert D. Van Allen	Oakw'd Hts NY		N. Y.		Tottenville N Y	1st Rv. O. B.	B. Hawes
1       Keene       Frank W. Gilbert       Westminst'r Ms       23       Paper maker       Hawling, Eng.         3       Katherine M. Lawrence       Fitchburg, Ms.       20       Anlac, N. B.         3       Keene       21       Shoe worker       Keene         6       Newport       Philip K. Brown       Keene       24       Miner         6       Newport       Bernice J. Ballou       Gilsum       20       Gilsum			Marion M. Nims		22		-	Waynesboro, Fa Keene	1st	Keene
3 KeeneKatherine M. LawrenceFitchburg, Ms.20Anlac, N. B.3 KeeneCharles L. MackeyKeene21Shoe workerKeene6 NewportPhilip K. BrownKeene22St. Celestin6 NewportPhilip K. BrownKeene24MinerGilsum		Keene	Frank W. Gilbert	Westminst'r Ms	23 Paper maker		William G. Gilbert	Eng	Ist Rv. C. R. Chappell	. Chappell
3Keene21Shoe workerKeene3Keene21Shoe workerKeene4Marie J. G. GaillardetzKeene22St. Celestin5NewportPhilip K. BrownKeene24MinerKeene8Bernice J. BallouGilsum20Gilsum			Katherine M. Lawrence	$M_{\rm S}.$	30	B.	rence	Sackville, N. B.	lst	Keene
6Marie J. G. GaillardetzKeene22St. Celestin6NewportPhilip K. BrownKeene24MinerKeeneBernice J. BallouGilsum20Gilsum		Keene	Charles L. Mackey		21 Shoe worker		Villiam J. Mackie	Elgon, N. B. Keene	1st Rv H A Blanch <sup>9</sup> d	Blanch <sup>*</sup> d
6 Newport Philip K. Brown Keene 24 Miner Keene Winfred M. Brown Charlotte King Bernice J. Ballou Gilsum 20 Gilsum 100 Gilsum 20 Bernice F. Ballou Gilsum 20			Marie J. G. Gaillardetz				Jean B. Gaillardetz	Swanzey St. Celestin, Ca	1st	Keenè
Gilsum 20 Gilsum Bernis F. Ballou		Newport	Philip K. Brown		24 Miner			Marlow	1st Rv. F. E. Bigelow	f. Bigelow
Josephine Warner			Bernice J. Ballou	Gilsum		Gilsum	ou	ster	Ist	Newport

<sup>.</sup> 

Place of Marriage	Name and Surname of Groom and Bride.	Residence of each at time of Marriage.	Age in years. Bride.	Place of Birth of each.	Names of Parents,	Birthplace of Parents.	*. Name, Residence and Official Sta- tion of person by whom mar- ried.
-	Jerome E. Houghton	Keene	20 Chair shop	Keene	Andrew Houghton Putney,	Putney, Vt.	1st Rv. C. R. Chappell
	Saima Aro	Keene	20	Finland	John Aro	Finland Finland	1st Kene
	Francis S. Sinclair	N'hampton N Y	29 Administrator	Schenley, Pa.	Frank M. Sinclaire	Emitand Brooklyn, N Y Collinglis O	1st Rv. A. H. Reed
	Phyllis E. Bullard	Keene	23	Keene	Walter E. Bullard		1st Keene
	Robert C. Rike	Worcester, Ms.	26 Sales mgr	Randleman, N C	Sam'l McK. Rike	Chesterneld Surry Co., N C	1st Rv. W. S. Gooch
	Caroline A. Dorman	Keene	24	Batavia, N. Y.	Cleveland Dorman	Batavia, N. Y.	1st Keene
	Edward F. Dolan	Keene	42 Weaver	Marcellus, N. V.		Scotland Celumas, N. Y.	2d F H White'mb J P
	Annie Williams	Keene	33	Manchester, Eng.	Fred'k Millins	ŝ	2d Keene
	Harry E. Howard	Monatel, Fla.	62 Welder	Landsgrove, Vt.	David P. Howard	£ .	3d Rv. C. W. Frye
	Henrietta E. Hoyt	Springfield, Ms.	53	Chatham, N. B.	Emily E. Coolidge Wm. Sinclair		3d Keene
	Arthur R. Landry	Keene	29 Salesman	Collinsville, Ct.	Janet Steele Louis Laudry	Chatham, N B Collinsv'e, Ct.	2d F H White'mb J P
	Hazel M. Shea	Winchendon Ms	29	Winchendon, Ms.	Emma Bennison Jas. H. Shea	Portland, Ct. Winchend'n, Ms	lst Keene
	Lester D. Trombly	Keene	22 Shoe worker	Keene	Agnes V. Evans David J. Trombley	W. Warren Ms Adamsvie, P.Q	1st Rv J A McCarthy
	Mildred E. Rollins	Keene	19	Keene	Jennie L. Hamelin Wm. H. Rollins	Ellenburg, N Y Lynn, Mass.	1st Keene
	John Emil Johnson	Keene	31 Teamster	Keene	Kosanna M. Durant Carl Johnson	heene Sweden	2d A F Thomps'n J P
	Ina P. Donaldson	New York N Y 18	18	Chicago, 111.	Jas. Donaldson Nellie Stomgren	Sweden Scotland Mountable Ct	Ist

<sup>\*</sup>What marriage-whether 1st, 2d, etc.

Date of Mar- riage.	Place of Marriage.	Name and Surname of Groom and Bride.	Residence of each at time of Marriage, Age in years.	Occupation of Groom and Bride.	Place of Birth of each.	Names of Parents.	Birthplace of Parents.	Name, Residence and Official Sta- tion of person by whom mar- ried.
Oct. 29	29 Keene	Antoine J. LaBounty	Keene :	53 Wood worker   Keene	Keene	Antoine LaBounty	Canada	3d Rv. O. B. Hawes
		Elvira Schafer	Keene	36	Ellenburg, N. Y.	Nelson Barcombe	Cherebasco, NY	3d Keene
Oct. 31 Keene	Keene	Raymond W. Ward	Keene	20 Teamster	Keene	Fred H. Ward	Fitzwilliam	1st Rv. P. J. Scott
		Anna E. Tetreault	Keene	18	Brattleboro, Vt.	John Tetreault	Canada Canada	1st Kecne
Oct. 31 Keene	Keene	Louis A. Pelkey	Keene	42 Comb mkr	Keene	Henry A. Pelkey Flizzheth F Rarrus		2d Rv. O. B. Hawes
		Hazel E. McArthur	Keene	36	Proctorsville, Vt.			3d Keene
Sept. 27	Sept. 27 B. Falls, Vt.	James D. Ryan	Keene	36 Office Mgr	Keene	William H. Ryan	Saxonville, Ms.	1st Rev. E. Cray
		Madeline E. Cray	B. Falls, Vt.	32	Bellows F., Vt.	Stephen J. Cray	Leland Difference	1st Barre, Vt.
Sept. 5	Keene	William R. Mitchell	Keene	38 Chauffeur	Marlboro	Robert Mitchell	Canada Marca	2d Rv. C. W. Frye
		Mabel Durant	Keene	42	Lempster	a		2d Kene
Nov. 3	Keene	Herbert F. Farwell	Roslindale, Ms.	27 Civil Engr	Roslindale, Ms.	ore	Winchester Bethel, Me.	1st Rv E H Newcomb
		Ethel F. Hemenway	Keene	23	Shrewsbury, Ms.	Seth Hemenway	w ellesley, Shrewsb'y,	1st Keene
Nov. 4	4 Keene	Bertram C. Holmes	Manlius, N Y	25 Pipe fitter	Littleton	Wallace L. Holmes	Fetersnam, Lunenburg,	1st Rv E H Newcomb
		Ella W. Davis	Keene	26	Keene		Snerbrooke, Ca Roxbury	1st Keene
Nov. 5	5 Keene	Ansel N. Anderson	Keene	23 Electrician	Sweden	Nils E. Anderson	Eugland Sweden	1st Rv E H Newcomb
		Helen C. Phillips	Keene	18	Roxbury	<b>—</b> A	Nelson Palmer, Ms	1st Keene

Date of Mar- riage.	Place of Marriage.	Name and Surname of Groom and Bride.	Residence of each at time of Marriage.	Age in years. Occupation Bride.	Place of Birth of each.	Names of Parents.	Birthplace of Parents.	* Name, Residence and Official Sta- tion of person by whom mar- cied.
Nov. 10 Keene	[ Keene	John J. Graham	Keene	29 Plumber	Ireland	Owen J. Graham	Ireland	st kv H A Blancha'd
		Agnes P. Marnell	Keene	26	Lowell, Mass.	Jas. J. Marnell Mary A. Dutlor	Ireland	lst Keene
Nov. 13	Nov. 13 Newport	Leon E. Randall	Keene	24 Carpenter	Bellows F., Vt.	Chas. M. Randall	Vt.	1st Rv. H. W. Wajen
		Sarah E. Redstone	Clinton, Mass.	22	Clinton, Mass.	Alfred J. Redstone		1st Newport
Nov. 14 Keene	Keene	Richard J. Keyes	Keene	32 Clerk	Keene	Amanda J. Cameron Eugene M. Keyes	Orland, Me.	lst Rv. P. J. Scott
		Catherine L. Hayes	Keene	29	Jaffrey	Jas. H. Hayes		1st Keene
Nov. 19 Keene	Keene	Harold H. Sweet	Greenfield, Ms.	33 Laundryman	Greenfield, Ms.	Cather Frank	Jattrey Shelburne F Ms	1st Rv. A. H. Reed
		Margu'te Christophers'n Keene	Keene	29	Keene	Flora A. Cook W. Christophers'n		1st Keene
Nov. 21 Keene	Keene	James A. Winn	Keene	32 Lino opr	Keene	Jennie A. Eklund Wm. T. Winn		1st Rv. P. J. Scott
		Irene E. Stanton	Keene	29	Swanzey	Chas. Stanton	F. Kiver, MS. Fitzwilliam	Keene
Nov. 24 Keene	Keene	Charles S. Wright	Keene	37 Carpet	Washington	Margaret U'Brien Amory P. Wright	Kutland, Vt. Washington	Rv. W S Gooch
		Helen A. Conant	Keene	24	Keene	Frank E. Conant	Fitchburg, Ms.	Keene
Nov. 24	Keene	Malbert G. Major	Keene	26 Spinner	Hinsdale	Archie J. Major	Moores F., N. Y	Rv. P. J. Scott
		Margaret E. Joyal	Keene	19	Keene	Octave Levasseur Matthias Joyal Mary A. Viens	Canada Canada Canada	Keene
M*	hat marriage-	*What marriage—whether 1st, 2d, etc.						

	¥	Agc.		Sex Coi	Sex and Cond 'n	Place o	Place of Birth.		
Name and Surname of the Deceased.	Years.	Months. Days.	Place of Birth.	Male or Female.	*'M''W''S	Father.	Mother.	Name of Father.	Maiden Na <b>me of</b> Mother.
Clyde E. Wood Harry Nelson Addie L. Jenkins Albert E. Wilder	44 71 80	2 12 2 21 2 21 2 31 2 31 2 32 2 31 2 32 2 32	Langdon Nelson	XXLXX	¥≷¥		Derry .	Fred N. Wood Harry Nelson Daniel Towne Ezra Wilder	Towne Emily S. Rugg Elizabeth Hathorn
George M. Reed Renouf Russell		10 29 4 3			222	Rutland, <b>Ms.</b> [Winchester	Marsnneid, VL. Swanzey Keene	Joseph Wilder J. Mason Reed Burton C. Russell	Lydia Powers Calista T. Aldrich Eliza Renou:
Michael J. Carey Flora A. Bissell		3 26 1 27	Fitchburg, Mass. Winchester	2212 	28¥	Ireland	Ireland Swanzey	Oliver S. Lawrence	Martha Bourne
William M Foley	86		Alstead F Wallingford	E W M A A	≥¤	Alstead	Marlboro	William Richardson	Ruth Hemenway
M.W.		10	Swanzey Brandon, Vt. Keene			Swanzey Chesterfield	Swanzey Troy	George Whitcomb Jacob Wetmore George Pierce	Amelia Goddard Esther Pettengill Betsey F. Sherman
Frank A. Davis	49 1 1 1 1 1 1 1 1 1 1 1 1 1 1 1 1 1 1 1	11 6			32	Canada	Burlington, Vt.	Smith Cressy Alphouse David	Patty Bubee Malinda White
Latrick H. Kobbins Lettie A. Mansfield John Cullinane McI anghlin	73 86	4 22 2 21	Dannemora, N. Chesham Ireland Keene	ZLZL	<u>N</u> v	Chesham Ireland Rovhirv Ms	Marlboro Ireland N Hawarhill	Stephen S. Mason — Cullinane Clarence McLaughlin	Lucy A. McCollister
Harriet E. Leach Winslow F. Harris Kate C. Frye	83 74 55 1	9 27 5 30 28		LEZE:	2882			Nicholas Trask Sylvanus Harris Horatio Colony	Abigail Smith Emeline E. Joslin
Fred Powers Martha L. Kellogg Lottie L. Sumner Alice M. Hart Margaret E. Crown		10 29 10 30 10 5	Southwick, <b>Ms.</b> Keene Westboro, <b>Mass.</b> Keene		\$2¥0} 	Vermont Ireland	Mooretown, Vt. Walpole Ircland	Thomas Lescord Harvey Ross Michael Bowen	Phoebe Phicto Harriet Elizabeth Flynn

Cond'n Place of Birth.
Father.
Royalston, Ms.
W  Surry
W  Canada W  Palmira, Me.
W Rock'gham, Vt
S  Canada M  Carlisle, Ms.
W W W. Rindge
lreland
M   Wardsboro, Vt S  Canada
S Roxbury, Vt.
m   m
M Surry M New York, NY
S [Chesterfield S [Winhall, Vt.
S  Keene

	Maiden Nam <b>e of</b> Mother,	Ann Fitzpatri:k Gertrude W. Keed	Sophronia Hanmend Ellen Finn	Anna Dickinson Lillian Chinell Irene Howard Mary Dunbar	Caroline Farrar Clarissa Copeland Phoebe Goodyear	Mary P. Edson Bethainia Macomber Nellie Brown	Susan C. Smith Bridget Kepple	Margaret Lahiff Amanda Lorring	Adelaide Desilet Sarah Baker Mildred Martin
	Name of Father.	John Connor Gale E. Hill	Martin Mason — Donovan	Charles Paige Frank Murray Neal C. Ashford Jonathan Brown	John Chamberlain Silas Dinsmore Charles Tucker	John H. Caldwell Amos Hildreth Charles E. Woods	Ferdinand Petts George L. Ellis Cornelius Sullivan	Edward D. Avery John H. Charleton	St. Jean B. Charest Josiah Kingsbury Chester Bemis
Place of Birth.	Mother.	lreland Bath, Me.	Swanzey Ireland	Swanzey Boston, Mass. Keene Cornish	Stoddard Middlebury, Vt.	Chester, Vt. Bridgewater, Ct Leominster, Ms.	Mason Ireland	Keene Lorring, Ohio	Canada Westminster, Ms. Winchendon, Ms.
Place	Father.	l reland Kcene	Swanzey	M  Swanzey S  Pittsfield, Ms. S Antrim M  Cornish	Antrim Middleb'y, Vt.	Bridgew'r, Ms Townsend, Ms Keene	  Keene  New York	Granville, NY   Was'gton, Pa	r  Canada  Keene  Fitzwilliam
Sex and Cond 'n	*.W,.M,.8	- No			38x	MM	M	M M	 ≶∄∾
Sex	Male or Female.	NM	EZ L	EZZZF:	ZEEZ:		ZZZĿĿ	HZF	FAX MF
ai	Place of Birth.	12 Malone, N. Y. 25 Keene		8 Swanzey 9 Keene 17 Keene 28 Contoocook	<ul> <li>22 Westmoreland</li> <li>15 Antrim</li> <li>23 Middlebury, Vt.</li> </ul>	29 W. Bridgewater, Ms. 9 New Boston Keene	29 13 Keene 8 Keene	3 9 Swanzey 9 27 Washington, Pa.	2 2 2 2 2 2 2 2 2 2 3 Xeene
Age.	Ycars.	_	00 22 6 0 0 0 1 0 0 0 1	54 22 59 11 59 11	200 0 0 0 0 0 0 0 0 0 0 0 0 0 0 0 0 0 0	71 11 229 71 11 71 15	67 660 51 881 3 51 881 3 51 881 3 51 881 3 51 881 3 51 881 3 51 881 881 881 881 881 881 881 881 881		88 88 88 88
.fħ.	Date of Deceased.		28 Charles H. Mason 30 Katherine Donovan	August Steman Wallace J. Paige John M. Murray Ernest N. Ashford Minnie G. Kimball	Michael Murphy Caroline C. Bolster Clara M. Wright Julius F. Tucker	12 Agnes L. Richards 13 Mary F. Weston 14 Wm. B. Hildreth 15 Mary A. Whitcomb	<ul> <li>15 Frank D. Atwood</li> <li>n. 22 Sanford F. Petts</li> <li>pr. 18 Lewis Ellis</li> <li>17 Kate S. Hayes</li> <li>17 Veronique Ricker</li> </ul>	17 Frances J. Knapp 18 Robert J. Avery 19 Addie H. Bowker	Apr. 19 Ada L. King 21 Helen Durant 22 Edward A. Kingsb <sup>1</sup> y 8 23 Chester L. Bemis

	her. Malden Name of Mother,	Lorina M. Davis Pamelia Carpenter Lilly Lofgren y Joanna Wilson	<ul> <li>Amelia Ackley</li> <li>Carrie L. Abell</li> <li>Carrie L. Abell</li> <li>Ter Maria Litchfield</li> <li>Katherine Callahan</li> <li>Sarah J. Newcomb</li> <li>Sarah J. Newcomb</li> <li>Sophia Starkey</li> <li>Ruth Farrar</li> <li>Helen C. Jigger</li> <li>Helen C. Jigger</li> <li>Hannah J. Paul</li> <li>Gertrude Runrill</li> <li>Phoebe Lamory</li> <li>Mary La Pointe</li> <li>Mary La Pointe</li> </ul>
	Name of Pather.	John N. Blake Gardner Phillips Earl Lane Edward F. Berry	Samuel Bardwell Silas Fuller William P. Sawyer Michael King Josiah Woodward Charles Appleton Stanford Bowles Elijah N. Gunn Henry D. Carle James H. Marvell Chas. E. Vigneau Louis St. John Joseph N. Nims Fleifield Patenode Gregory Carpenter
Place of Birth.	Mother.	Vt Grafton, Vt. Montpelier, Vt. Chicago, III. Hudson	Littleton, Ms. Ireland Roxbury Dublin Swanzey Sullivan Hyde Park, Ms. Fairhaven, Ms. Baldwinsv'e, Ms. Canada Canada Vergennes, Vt. Sullivan Manchester, Vt.
	Father.	Derby Line,  Fitzwilliam  Swanzey	Westm'ster Ms Ireland Roxbury Dublin Richmond Winchester Hyde Pk, Ms. Fairhaven, Ms. Canada Canada Vermont Vermont Canada
Sex and Cond 'n	*'M''M''S	M <sub>N</sub> NN	
	Male or Female.	HRXX R	E ZZLZLLZLLZZZZZLZLZZZZ
	Place of Birth.	Grafton, <b>Vt.</b> Keene Keene Hudson	2 2 2 2 2 2 3 3 4 5 5 5 5 5 5 5 5 5 5 5 5 5
Age.	Months.	3 15 3 15 4 19	6         0         0         1         1         1         2
Υ	Ycars.	74 82 88 53	68 68 68 68 68 68 68 68 68 68
	Name and Surname of the Deceased.	<ul> <li>26 Lizzie B. Maynard</li> <li>26 Fannie M. Phillips</li> <li>29 George W. Berry</li> <li>1920</li> <li>Oct. 26 Carrie I. Cooley</li> </ul>	<ul> <li>1921 May 10 1927 Mar. 11 John D. Cooley Mar. 11 Cocar Bardwell Mar. 2 Oscar Bardwell Harold M. Marion 7 Luella M. Sawyer 7 Luella M. Sawyer 7 Luella M. Sawyer 8 Clement J. W'dward 8 Estella C. Harding 9 Ellen A. Gleason 8 Estella C. Harding 9 Ellen A. Gleason 8 Estella C. Marvell 16 Watter W. Marvell 16 Walter W. Wigneau 23 Fred Bergeron 25 Helen I. Austin 26 Helen V. Patenode</li> </ul>
• <b>प</b> ्र	Date of Dea	26 26 26 1920 0ct. 26	1921 May 10 May 10 May 2 May 2 May 12 May 12 16 16 16 16 16 16 16 16 16 16 16 16 16

\*Single, married or widowed.

9

		Maiden Name of Mother.	W. Demerse Eululoo White	Mary Bestian Annie Fallon Sarah Pratt Relief Gladys L. Mosher Eva M. Vose Betsey Dolohury Amelia Arms Emma Perley Sophia P. Hyde Lizziebelle Cumm'gs Beatrice Raymond Myrtle Green
		Name of Father.	Willie E. W. Demerse l	Joseph Cloutier Michael L. McCarthy Charles Moultrop Asaph Knapp Wm. P. Johnson George H. Vose Michael Kepple Charles A. Rodgers Arthur Fisher Samuel P. Ellis Fred J. Merrill Arthur G. Lee James Hazen John W. Prentiss Will Perham John Haslae Jas. C. Austin Antoine Bushey Thos. Hardenburg Clarence W. Downing
	Place of Birth.	Mother.	Alstead	Canada Ireland Walpole Stoddard Collis, Vt. Ireland S. Deerfield, Ms. Panton, Vt. Warren Canada Belmont, N. Y. So. Royalston, Ms Keene Newbury Newbury, Vt. Canada Reene Newbury, Vt. Springfield, Vt.
	Place o	Father.	Alstead	Canada Ireland E. Haven, Vt. Wells R., Vt. Keene Ireland Willamsb'g Ms Hinsdale Runney Runney Canada Berk, N. Y. Keene Runney Berk, N. Y. Feene Keene
-	Sex and Cond 'n	*'M''W''S	~~	ZEE REEENSONSENSEE SEE
	Ser Cor	Male or Female.	<u>لتا</u> لتا	LEXNANARAREEREARAREEREARAR
		Place of Birth.	Keene	Canada Ireland Alstead Marlboro, Vt. Keene
	je.	Days.	7 19 1 26	23321         5         0         1256         3357         1225
	Age.	Years. Months.	22 7 61 11	73         73         2           88         337         4         8           88         7         8         7         9           88         7         8         7         9         9           88         7         8         7         9         9         1         9         1         1         9         1
		Name and Surname of the Deceased.	Wilma E. Demerse Edith R. Crain	Mary Vigneault Eleanor A. Tighe Alfred G. Moultrop A. Clark Knapp Raymond R. Johnson William H. Allen Clarence E. Vaughan Evan M. Brown Edward F. Kepple Charles E. Rodgers Alice M. Brown Anna P. Thayer Phyllis P. Merrill Shirley J. Lee Samuel J. Hazen Elizabeth C. Gane – Prentiss Lucina H. Pickering Jennie B. Kennedy James C. Austin Junis Callaghan Rodney E. Fisher Rodney E. Fisher Rodney E. Fisher Rodney E. Fisher Wilbur F. Chandler Wilbur F. Chandler
	.dta.	Date of Dea	" 31 1926 Oct. 25	July 309 1115 11221115 1125115115 1125115 1125115 1125115 1125115 1125115 1125115 112511

		-		-		1	-				
ינזי.			Age.			Sex and Cond'n	n'l	Place	Place of Birth.		
Date of Des	Name and Surname of the Deceased.	v Years.	Months.	Days.	Place of Birth.	Male or Female.	*'M''N''S	Father.	Mother.	Name of Father,	Maiden Name of Mother,
* * *	5 Robert J. Castor 7	73		lý2h Keene Keene	K eene K eene	ZZG	sos	Highgate, Vt. Canada	Marlow Ellenburg, N. Y.	Amos B. Castor Adrien Joyal	Inez Champney Hattie Pregent
	4 William W. Bradford		3	13 Kee 23 Pla	Keene Plainfield, Vt.	- L Z L	s N Z Z	Three R's, Ca Plainfield, Vt.	Plainfield, Vt.	Antoine Lower Milton Bradford William D. Davis	Tryphena Walbridge
*****	Janet Bag Abbie A. 1 Sophie C. Mersilvia J	72 86 91	10 13 11	$\binom{7}{13}$ N. $\binom{13}{13}$ Pea $\binom{13}{3}$ Rin	7 N. Cruster, vr. 13 Peabody, Mass. 13 Hinsdale 3 Rindge	- La La La La La		Vermont Lynn, Mass. Hinsdale Rindge	Vermont Peabody, Mass. Guilford, Vt.	Edgar Hoyt Zachariah Goodridge Alonzo Wellman Moses Hale	Martha Bosworth Martha Bosworth Abigail Bancroft Lydia J. Packer Ruth Town
****	25 Unknown Man 25 Frank O. Scott 29 Carrie G. Knowlton 31 Harry N. Hund	74 89 61	10 6	11 Che 7 Kee 26 Gil	Chesterfield Keene Gilsum	EZZEZ	NUS	Chesterfield Keene  Gilsum Hinsdala	Chesterfield Shrewsbury, Mass. Surry	Otis H. Scott Abel Blake, Jr. Ira D. Gates	Maria Hill Hannah T. Monroe Augusta Webster Olivo Toolin
Aug.	1 Louis F. Perkins 1 George Cota 1 — Paquet 3 Charles Parkhurst	57 56 69	۰ <u>۵</u>	16 Saxtor 0 Keene Fitchb	Aconcolory, N. Y. Sartons R., Vt. Keene Fitchburg, Mass.	ZZZZ	NN KNN	Olney, Me. Roxbury W'nsocket R I	cet, R. I.	Robert Perkins Robert Perkins Edward Cota Napoleon Paquet Lincoln Parkhurst	Melvina Jastin Eva Landry Eliza N. Pratt
: : : : :		20 20 20 20 20 20 20 20 20 20 20 20 20 2	1249	15 24 Winche 3 Stanste	Winchendon, Mass. Keene Stansted, Que.	ZFZFI	ZZZ;	Hub'dston, Ms. Sullivan Stanst'd, Que	Winchendon, Ms. Wilbraham, Ms. Stansted, Que.	Ansel Bishop Geo. W. Buckminster Moses Hastings	Sarah Stockwell Fannie Colton Alice Hastings
" 1901	Annie H. Kaymond 11 Wilford E. Parker	67	14	11 Holy 5 Troy	oke,	ΞZ		Troy	Fitzwilliam	Edward Hartnett Hamilton Parker	Eunice Sweetzer
Feb. 1 1927	Feb. 16 Alonzo O. Brown 1927	71	2	10 Sul	Sullivan	M	Z	Swanzey		Oliver Brown	
Aug. 1	Aug. 12 Carrie A. Page 4 14 Louisa Rule	68 67	900	13 Troy 6 Canada	oy nada		≥¤	Jaffrey Canada	Jaffrey Canada	George Adams Charles Amlaw	Josephine Cutter Louise
1	-	-	-	-		-	-				

e

	Maiden Name of Mother	Mary Emma Flagg Emma F. Norwood Martha A. Bragg I Bertha Chase Helen Pollard Amy Harkness Jane Pomeroy Harriet Willard Helen M. Long Sophina Lawrence Sophia Warner Marriet Marsh Lucy Austin Fanny Thompson Fanny Thompson Flizabeth Barrus Julia Silsby Mice M. O'Dell Noris Freeman	Lucia B. Palmer
	Name of Father.	Joseph Burick Sinneo Dickey Chas. N. Metcalf Stephen Rice Alfred Schaltenbrand Charles Koski Wilbert Donahue Otus Whipple Dana Huntley Prentis Whiting H. P. McCarthy S.las Willard William Scaver Martin Stone Thomas Hanley Asa P. Perley Edwin Carleton Henry A. Perley Edwin Carleton Henry A. Perley Edwin Carleton Henry A. Perley Edwin Carleton Henry A. Perley Edwin E. Thornton Rebert R. Eastman Edward Fleming William J. Dergeron	James H. Nolan
Place of Birth.	Mother.	Poland Boston, Ms. Sandwich, Ms. Keene N. H. Cambridge, Ms. Ashburnham, Ms. hreland Surry Berlin, Vt. Winchester Sweeth Acworth Sussex, N. B. Troy	Sutton
	Father.	Poland Bradford, Vt. Swanzey Natick, Ms. Finland Mass. Worcester, Ms. Ashburnh'm Ms Irenalet'n, Ms. Barre, Vt. Barre, Vt. Barre, Vt. Sweden Acworth St. John, N B Winchester	Boston, Mass.
Sex and Cond 'n	Female. S , M., W.*	<sup>−−−−−−−−−−−−−−−−−−−−−−−−−−−−−−−−−−−−</sup>	
Sec. Co	Male or	REAR AREAS A AREAS AREAS A	M
	Place of Birth.		
çe.	Months.		10 29
Age.	Years.	74         74         75         74         75         74         75         74         75         74         75         74         75         74         75         74         75         74         75<	28 1
	Name and Surna ne of the Deceased.	Sephie B. Pelis J. Frank Dickey (Seorge I. Metcalf Janette E. Baker Helen Schaltenbrand William koski – Donahue Joseph L. Whipple Clarence A. Huntley Harriet F. Whiting – McCarthy Emedio Pasquarelli Enatio Pasquarelli Enatio Pasquarelli Lizzie S. Caswell Lizzie S. Caswell Dizzie S. Caswell Dizzie S. Caswell Dizzie S. Caswell Dizzie S. Caswell Dizzie S. Caswell Charles A. Willard Dizzie S. Caswell Charles A. Willard Lizzie S. Caswell Charles A. Willard Dizzie S. Caswell Charles A. Willard Lizzie S. Caswell Dizzie S. Caswell Charles A. Willard Lizzie S. Caswell Dizz	1927 Sept. 16 Nelson H. Nolan
.d3s	sou to oted		1927 Sept. 16

JEN JU, 1747		Maiden Name of Mother,	Jane Kellogg Aurea Lanviere Eliza A. Allen Grace L. Whipple Mary Elizabeth Weir Sarah Weir Sarah Cheney Katherine Nestorios Sarah Cheney Katherine Nestorios Sarah Cheney Katherine Nestorios Mary Isham Abigail Tarbell Mabel Flint Sarah Fife Louisa Dyer	Elizabeth Robinson Harriet Morse
INFACT DUITIN		Name of Father.	John Proctor Fred Manning Walter Perreault Levi W. Farwell Raphael C. Pitcher William L. Martin Charles Chapin Villiam L. Martin Paul A. Jarvis Apostolos Kazanas Jehiel White William Dort Apostolos Kazanas Jehiel White William Dort Henry Lyman Kendall Nichols Alvin S. Cram Martin C. Sunner William A. Harris Franklin Woodward	George D. Dort John Gleason
	Place of Birth.	Mother.	Ogdensb'g, N. Y. Lowell, Mass. Salcm, Mass. Keene Russia So. Boston, Mass. Ireland Keene Greece Russia Russia Rufalo, N. Y. Reene Greece Greece Greece Greece Greece Chelsea, Mass. Goshen Gilsum Langdon Braintree, Vt. Troy	Surry Dublin
		Father.	Sulfivan Troy Greene, Mc, Keene Russia Burlingt'n, Vt, Treland Keene Greece Greece Greece Surry De Pepter, NY De Pepter, NY De Pepter, Vt, Surry Barintree, Vt, Swanzey Marlboro	
	Sex and Cond 'n	Female.	"IN"S NEWNE WEEKS WEEKS WEEKS	
DEATHS NEGISTERED IN THE CITL OF NEENE, 14. 11., FOR THE TEAN ENDING NOVEMBER JU, 122/	<u>C x</u>	Place of Birth. Male or	<ul> <li>8 Keene</li> <li>8 Sharon, Vt.</li> <li>9 Sharon, Vt.</li> <li>9 Sharon, Vt.</li> <li>13 Canada</li> <li>15 Canada</li> <li>13 Canada</li> <li>13 Canada</li> <li>13 Canada</li> <li>13 Canada</li> <li>13 Canada</li> <li>13 Canada</li> <li>13 Keene</li> <li>26 Westmoreland</li> <li>7 keene</li> <li>22 Keene</li> <li>22 Keene</li> <li>22 Keene</li> <li>23 Keene</li> <li>24 Surry</li> <li>25 Nelson</li> <li>25 Keene</li> <li>26 Winchester</li> <li>27 Nelson</li> <li>27 Surry</li> <li>27 Surry</li> </ul>	
	Age.	Months.	$\begin{array}{c ccccccccccccccccccccccccccccccccccc$	
	Ā	Years.	552 338 661 661 661 661 77 77 71 77 71 71 71 71 71 71 71 71 71	
DEALES NEGIST		Name and Surname of the Deceased.	George B. Proctor Bertha A. Batchelder Perreault Thomas J. Donovan Paul C. Spencer Everett W. Farwell Harriet Nye – Pitcher Saboteviski Willis S. Martin Maria H. Decker Willis S. Martin Maria H. Decker Hannah C. Sullivan Ronald P. Jarvis Charles C. Tobias Lucy E. Bundy Charles C. Tobias Lucy E. Bundy Charles C. White Ella A. Dort Morma E. Bristol Mayflower Webster Helen J. Hayward Vira Etta Clark Peter McCauley Rexford Sunner Fred A. Harris Hattie W. Henessey James W. Woodward Sarah E. Minard	
	. <b>A</b> †s	Date of Dee	2927232222202386447655444 2927232222023886427655444 29272322222023886427655444	3.3

	Name of Father. Maiden Name of Mother.	<ul> <li>Patrick Pender</li> <li>Patrick Pender</li> <li>Bridget Hagan</li> <li>Bridget Hagan</li> <li>Good Tose</li> <li>Good Tose</li> <li>Good Tose</li> <li>Good Tose</li> <li>Good Tose</li> <li>Good Tose</li> <li>Good Tose</li> <li>Good Tose</li> <li>Good Tose</li> <li>Good Tose</li> <li>Good Tose</li> <li>Good Tose</li> <li>Good Tose</li> <li>Good Tose</li> <li>Good Tose</li> <li>Good Tose</li> <li>Good Tose</li> <li>Good Tose</li> <li>Good Tose</li> <li>Good Tose</li> <li>Good Tose</li> <li>Good Tose</li> <li>Good Tose</li> <li>Good Tose</li> <li>Good Tose</li> <li>Good Tose</li> <li>Good Tose</li> <li>Good Tose</li> <li>Good Tose</li> <li>Good Tose</li> <li>Good Tose</li> <li>Good Tose</li> <li>Good Tose</li> <li>Good Tose</li> <li>Good Tose</li> <li>Good Tose</li> <li>Good Tose</li> <li>Good Tose</li> <li>Good Tose</li> <li>Good Tose</li> <li>Good Tose</li> <li>Good Tose</li> <li>Good Tose</li> <li>Good Tose</li> <li>Good Tose</li> <li>Good Tose</li> <li>Good Tose</li> <li>Good Tose</li> <li>Good Tose</li> <li>Good Tose</li> <li>Good Tose</li> <li>Good Tose</li> <li>Good Tose</li> <li>Good Tose</li> <li>Good Tose</li> <li>Good Tose</li> <li>Good Tose</li> <li>Good Tose</li> <li>Good Tose</li> <li>Good Tose</li> <li>Good Tose</li> <li>Good Tose</li> <li>Good Tose</li> <li>Good Tose</li> <li>Good Tose</li> <li>Good Tose</li> <li>Good Tose</li> <li>Good Tose</li> <li>Good Tose</li> <li>Good Tose</li> <li>Good Tose</li> <li>Good Tose</li> <li>Good Tose</li> <li>Good Tose</li> <li>Good Tose</li> <li>Good Tose</li> <li>Good Tose</li> <li>Good Tose</li> <li>Good Tose</li> <li>Good Tose</li> <li>Good Tose</li> <li>Good Tose</li> <li>Good Tose</li> <li>Good Tose</li></ul>
Place of Birth.	Mother.	Ireland Canada Canada England Townsend, Ms, Mar Puti North Adams, Ms, Mar Fer Canada Ireland Ireland Ireland Kussia Russia Jah
Place o	Father.	Ireland Westport Canada England Sterling, Ms. Ireland Canada Ireland Killaney, Irc. Canada Ireland Reene Russia
Sex and Cond 'n	*.W.,.M.,.2	Max a Max Max Max Max Max Max Max Max Ma
Sex Cor	Male or Female.	NNFFNKFFFNNFMF
	Place of Birth.	11Keene11Keene12St. Albans, Vt.13Berkshire, Vt.5Paterson, N. J.3Milford4Winchester3Canada13Canada3Keene14Russia
Age.	Months.	8 199121954483550 113334483550 113334483550 113334483550 1133346 113346 113456 1135666 113566 1135666 1135666 1135666 1135666
A£	Years.	75 887 887 756 61 1 1 444 1 1 57 559 57 57 57 57 57 57 57 57 57 57 57 57 57
	Name and Surname of the Deceased.	Charles H. Curtis Edward P. Pender Mary B. Edson Rosetta DesRoches George E. Findon Benjamin F. Tyler Mary E. Cunningham Lydia E. Fortier Ellen M. Patten Nellie E. Amiss Joseph Bruce Willia L. Foley Mulla I. Finkelstein Julia I. Finkelstein
•प्रभ	Date of Dea	3887855446665559759 3887855446665555

## CITY OF KEENE

I hereby certify that the foregoing transcript of births, marriages and deaths is correct, according to the best of my knowledge and belief.

.

## FRANK H. WHITCOMB,

City Clerk.

Keene, N. H., December 1, 1927.

546

## INDEX

Abatements, 1926 Poll Tax	<b>49</b> 2
Abatements, 1926 Tax	491
Altitudes	29
Assessors, Report of	402
Board of Health, Report of	449
Bridges	31
Bridges, Map with Location ofop	p. 31
Building Code	109
Cemeteries, Superintendent's Report of	464
City Auditor, Report of	501
City Clerk, Report of	421
City Government	15
City of Keene, Map ofopp	title
City Messenger, Report of	422
City Physician, Report of	448
City Solicitor, Report of	461
City Treasurer, Report of	310
Dinsmoor Woods and Faulkner & Colony gift, Map ofop	p. 25
Drain Department, Superintendent's Report of	388
Electric Lights	44
Finance Committee, Report of	153
Assets	210
Estimated Expenses for 1928	307
Expenditures	205
City Indebtedness	208
Water Works Indebtedness	209
Liabilities	211
Polls, Valuation and Taxes	306
Property Belonging to Keene Taxed in Roxbury, Nelson	
and Harrisville	302
Property Belonging to City	301
Recapitulation	203
Schedule of Trust Funds	283
Trust Funds	212
Trustees of Trust Funds, Report of	298
Fire Alarm, Superintendent's Report of	482

.

## CITY OF KEENE

Fire Alarm Telegraph, Box Numbers	485
Fire Department, Chief Engineer's Report of	482
Health Officer, Report of	450
Highways, Table of	37
Highways, Superintendent's Report of	424
Librarian, Report of	<b>45</b> 6
Mayor's Address	8
Meter Department, Report of	362
Ordinances and Joint Resolutions	65
Organization of City Government	5
Overseer of Poor, Report of	468
Parks, City Lands and Cemeteries, Area of	25
Parks, Commissioners Report of	446
Plan for Vicinity of Central Park, showing proposed island of	
Safetyopp	344
Planning Board, Report of Arthur A. Shurtleff	317
Police Commissioner's, Report of	474
Public Library, Trustees' Report of	454
Public Playground Director, Report of	466
Roads	37
Sealer of Weights and Measures, Report of	488
Schoolhouses and Lands, Value of, Area of Lots	303
School Storm Signals	486
Sewer Department, Superintendent's Report of	381
South Green, Proposed, map of	335
Street lights, map ofopp	
Symond's Fund, Trustees' Report of	314
Tax Assessment, 1927	306
Tax Assessment, 1874-1927	306
Tax Collector, Report of	489
Through Streets, proposed, map ofopp.	
Union School District, Bonded Indebtedness of	304
Union School District, Property of	303
Union School District Clerk, Report of	473
Vital Statistics	503
Water Department, Superintendent's Report of	358

.

e

.

•

.

.

.

.

. •

•



J

,



