NH 352.07 Ram, 1967

SPECIAL FOURTH CLASS RATE-BUUKS Report

PLYMOUTH

NEW HAMPSHIRE



YEAR ENDING

December 31, 1967

Digitized by the Internet Archive in 2013

Outstanding Service to Town, State and Nation

Mrs. Eva A. Speare, Plymouth's beloved nonagenarian, is possessed of a wisdom, and willingness to share her wealth of knowledge with others.


Blessed with fine health and consumed of youthful energy Mrs. Speare involves herself in the multiactivities of civics and club. All endeavors are better for her participation.



Worthy recipient of the coveted Charles Holmes Pettes award in 1965, "For Outstanding Service to the State and Nation," she has been honored as well on similar other occasions and has, in her 92 short years, earned the sincere respect of grammar school pupils, townspeople and literarati.

In like fashion she has been equally bestowed of literary honor via a most favorable review of her famous "New Hampshire Folk Tales" in London. "Indians of New Hampshire" was published last year as Mrs. Speare proves age to be little obstacle.

Her host of admirers, neighbors and students, to whom she has given so much, join with the town of Plymouth in paying this humble tribute.



ANNUAL REPORT

OF THE

OFFICERS

OF THE

Town of Plymouth, N. H.

YEAR ENDING

December 31, 1967

THE RECORD PRINT, INC. Plymouth, N. H.

TRUET LIVE

202000

11-1----

P73 1967

INDEX

Town Officers	4
Results of Town Vote on 1966 Warrant	6
Warrant	12
Town Budget	
Town Inventory	21
Statement of Appropriations & Taxes	22
Financial Statement	
Statement of Bonded Indebtedness	26
Tax Collector's Report	27
Town Treasurer's Report	29
George G. Clark Account	32
Report of Town Clerk	33
Comparative Statement of Appropriations and Expenditures	34
Selectmen's Detailed Statement of Payments	
A - Town Officers' Expenses	
	44
C - Fire Department Expenses	46
D - Highway Department Expenses	48
Police Department Report	
Fire Department Report	
Report of Overseer of Poor	
Property Belonging to Town	
District Court Report	
Report of Library Trustees	
Report of Librarian	
Civil Defense Report	70
Report of Park and Recreation Commission	72
Report of Information Booth Committee	74
Plymouth Airport	75
Home-Health Agency Report	76
Trust Funds Reports	78
	85
Forest Fire Warden's Report	86
Vital Statistics:	
Births	87
Marriages	
Deaths	

TOWN OFFICERS

Selectmen:

Madison W. Sears Carl J. Britton Norman L. Samaha Term Expires 1968 Term Expires 1969 Term Expires 1970

Moderator — George T. Ray

Town Clerk — Helen F. Person

Town Treasurer — Helen F. Person

Tax Collector — Virginia M. Wood

Supervisors of Check List:

Marion C. Wood
Polly A. Forbes
Suzanne Loizeaux
Term Expires 1968
Term Expires 1970
Term Expires 1972

Overseer of Poor — Arthur L. Carpenter, Jr.

Health Officer — Arthur L. Carpenter, Jr.

Auditors — Leon M. Huntress, Samuel H. Dreghorn, Edith R. Smith, appointed.

Library Trustees:

William F. Batchelder	Term	Expires	1968
Juliet B. Rand	Term	Expires	1969
Kenneth R. Bartlett	Term	Expires	1970

Trustees of Trust Funds:

Maurice Muzzey	Term	Expires	1968
Luther J. Pollard	Term	Expires	1969
Polly A. Forbes	Term	Expires	1970

Chief of Police — Raymond E. Welch

Police Officers — Ernest Paquette, Guy Magoon, John Cloud, John Smart

Budget Committee:

William Loomis (resigned) Walter Cheney Henry Ahern Robert Frey	Term Expires 1968 Term Expires 1969 Term Expires 1970 Term Expires 1971
Adjustment Board: William H. Noyes	Term Expires 1968
Fred W. Klose, Chairman Clarence H. Jones George H. Bartlett G. Allen Foster Bruce Ryan Suzanne Loizeaux	Term Expires 1969 Term Expires 1970 Term Expires 1971 Term Expires 1972 Alternate Member Alternate Member
Park and Recreation Commission	1:
Mark Sylvestre (appointed) Bruce Ryan Elizabeth Batchelder Robert Wherland Priscilla Guinan John R. Wood, Sr. (resigned)	Term Expires 1968 Term Expires 1968 Term Expires 1969 Term Expires 1969 Term Expires 1970 Term Expires 1970
Planning Board:	
Julius Richelson Walter Murphy Alida W. Buckland Fred W. Klose	Term Expires 1968 Term Expires 1969 Term Expires 1970 Term Expires 1971
Arthur F. Hanson	Term Expires 1971
	Term Expires 1971 Term Expires 1972
Harold Trojano, Chairman	Term Expires 1912

TOWN MEETING — MARCH 14, 1967

At a legal meeting of the inhabitants of the Town of Plymouth, N.H. held in the Guy E. Speare Auditorium on the above date, the meeting was opened at 10:00 o'clock in the forenoon by the Moderator, Attorney George T. Ray, Jr. The reading of the 1967 warrant was voted to be dispensed with until 7:30 in the afternoon. Polls were declared open to ballot on Articles 1 and 2; all remaining articles to be considered beginning at 7:30 o'clock.

At 7:30 o'clock the meeting was opened with a salute to the flag lead by Leon M. Huntress. Moderator, George T. Ray, Jr. explained that the polls would remain open as long as there were people who wished to vote. He then appointed Arthur L. Carpenter, Jr. Assistant Moderator to receive and count the ballots when the polls were officially closed. Mr. Carpenter was sworn in by the Moderator and at 7:30 P. M. the polls were officially closed and counting was begun.

Again it was moved, seconded and carried that the reading of the lengthy warrant be dispensed with. The articles, beginning with number three, were then considered.

Article 3. Town Charges

Voted to raise		\$81,957.84
This sum to be apportioned	as follows:	
Officers' Salaries	\$ 4,700.00	
Officers' Expenses	10,205.85	
Election & Registrations	350.00	
Plymouth District Court	4,900.00	
Rent & Expenses	1,450.00	
Street Lights	13,300.00	
Vital Statistics	250.00	
Town Poor	5,000.00	
Old Age Assistance	10,000.00	
Town Dump	3,500.00	
Insurance	4,000.00	
Motor Vehicle Permits	1,100.00	
Legal Expenses & Surveys	500.00	

Soc. Sec.—Witholding—	
Retirement	6,000.00
Zoning & Planning Board	100.00
Interest	3,716.99
Long Term Notes	12,885.00

\$81,957.84

Article 4.—Library Trustee:

Kenneth R. Bartlett was elected for a term of three years.

Article 5.—Park Commissioners:

Mrs. Priscilla Guinan and John R. Wood, Sr. were each elected for 3 year terms.

Article 6—Trustees of Trust Funds:

Mrs. Polly Forbes was elected for a term of 3 years and Maurice H. Muzzey for a term of 1 year.

Article 7.—Police Department Expenses for Year:

Police Chief, Raymond Welch, explained that the budget included a 10c per hour raise for members of the department and trading the present cruiser for a new one.

Voted to raise and appropriate

\$28,530.00

Article 8.—Free Public Library:

Voted to raise and appropriate

\$6,648.00

Article 9.—Zoning Board of Adjustment:

G. Allen Foster was elected for a five year term, George H. Bartlett for a four year term and William H. Noyes for a one year term.

Article 10.—Maintenance and Construction of Highways:

Voted to raise

\$62,955.00

Article 11.—Sidewalks:

Voted to raise and appropriate

\$1,500.00

Article 12.—State Aid Highway Maintenance:

Voted to raise

\$604.14

Article 13.—Fire Department—Expenses for Year:

Fire Chief, Guy Andrews, explained the budget which for the first time included the salary of a full time fire chief and four permanent firemen.

Voted to raise \$29,134.00

Article 14.—Care of Shade Trees:

Voted to raise and appropriate

\$2,500.00

Article 15.—Sceva Speare Memorial Hospital:

Voted to raise

\$2,500.00

Article 16.—Civil Defense:

Voted to raise

\$700.00

Article 17.—N. E. Tel. & Tel. Company:

Voted to grant the Telephone Co. a right of way to maintain its underground lines across the Town property known as Plymouth Airport, said right of way subject to the vote of the town at its annual meeting.

Article 18.—Plymouth Airport: Maintenance and Improvement:

Voted to raise and appropriate

\$200.00

Article 19.—Park and Recreation Commission for Development and Maintenance of Recreation Areas and Conducting a Year Round Community Public Recreation Program.

Voted to raise and appropriate

\$9,931.00

Article 20.—Authority for Selectmen to Borrow

Money in Anticipation of Taxes:

Voted to so authorize

Article 21.—Band Concerts:

Voted to raise \$700.00

Article 22.—Memorial Day:

Voted to raise \$175.00

Article 23.—Cemeteries:

Voted to raise \$300.00

Article 24.—Town Advertising—Attendant at Information Booth:

Voted to raise \$300.00

Article 25.—Authorization for Selectmen to Handle Real Estate Acquired by Tax Collector's Sale:

Voted to so authorize

Article 26.—Budget Committee:

Robert H. Frey was elected for a term of four years.

Article 27.—White Mountains 93 Association:

Voted to raise and appropriate \$300.00

Article 28.—Lakes Region Association:

Moved to pass over this article

Article 29.—Authorization for Selectmen to Employ an Architect for Planning, Drawings and Cost Estimates for a New Fire Station Building on the Present Site of the Fire Department:

Voted to so authorize and raise for same \$1,000.00

Article 30.—Authorization for Selectmen to Apply for and Expend Any Federal, State or Other Governmental Funds Which Now or Hereafter May Become Available for the Planning of the Proposed New Fire Station Building and for the Development by the Planning Board of a Master Plan for the Town of Plymouth:

Voted to so authorize.

At this time the results of the balloting on Articles 1 and 2 were announced by the Moderator as follows:

SELECTMAN FOR 3 YEARS

SELECTMAN FOR 1 YEAR

Madison W. Sears

TAX COLLECTOR

Virginia M. Wood

TOWN CLERK

Helen F. Person

Helen F. Person

ROAD AGENT

Fred C. Hussey

OVERSEER OF POOR

Arthur L. Carpenter, Jr.

FOR BEANO Yes 355 No 62

A true Record: attest

AUDITORS

HELEN F. PERSON Town Clerk

Samuel H. Dreghorn

Leon M. Huntress

The following newly elected or reelected Town Officers were sworn in by the Moderator—Virginia Wood, Helen Person, Norman Samaha and Madison Sears. Article 31.—To See If the Town Will Vote to Raise and Appropriate the Sum of \$1,335.00 to be used by the Pemi-Baker Home Health Agency to help defray the expenses of establishing and operating a Visiting Nurse and therapeutic service in Plymouth and surrounding towns.

Voted to so do and appropriate

\$1,335.00

Article 32.—Any Other Business:

Mr. George Lacourse moved as follows: "that it be the sense of this meeting that the Planning Board re-examine the possibilities of the Town participating in Site 12 of the Baker River Watershed Project of the U.S. Soil Conservation Service." Motion was seconded and voted on.

Motion was defeated.

At the request of the Moderator a rising vote of thanks was given former Selectmen, Lee S. Buckland and R. Preston Martin for their services to the Town of Plymouth.

The meeting was adjourned at 10:10 o'clock in the afternoon.

A true record: attest

HELEN F. PERSON

Town Clerk

WARRANT FOR THE 1968 ANNUAL MEETING OF THE TOWN OF PLYMOUTH

To the inhabitants of the Town of Plymouth in the County of Grafton and State of New Hampshire qualified to vote in Town affairs:

You are hereby notified to meet at the Guy E. Speare Auditorium in said Plymouth on Tuesday, the twelfth of March, 1968, polls to be open for voting on Articles 1, 2, and 3 at 10:00 o'clock in the forenoon and to close not earlier than 6:00 o'clock in the afternoon, with action on the remaining articles to be taken commencing at 8:00 o'clock in the afternoon.

- Article 1. To elect all Town officers which appear on the official Town ballot for the ensuing year.
- Article 2. To elect delegates and alternate delegates to the National Political Conventions to be held to nominate party candidates for President and Vice President of the United States, in accordance with RSA 57.
- Article 3. Shall the provisions of Chapter 287 of the Revised Statutes Annotated, relative to playing games of Beano be adopted in this Town?
- Article 4. To raise such sums of money as may be necessary to defray Town charges for the ensuing year and make appropriations of the same.
- Article 5. To choose one Library Trustee for a term of three years.
- Article 6. To choose two Park Commissioners, one for a term of three years and one for a term of two years.
- Article 7. To choose one Trustee of Trust Funds for a term of three years.

- Article 8. To see what sum of money the Town will vote to raise and appropriate to defray the costs of operating the Police Department during the current year.
- Article 9. To see what sum of money the Town will vote to raise and appropriate for the support of the Free Public Library.
- Article 10. To choose one member of the Zoning Board of Adjustment for a term of five years.
- Article 11. To see what sum of money the Town will vote to raise for the maintenance and construction of highways.
- Article 12. To see what sum of money the Town will vote to appropriate to purchase a new sidewalk snowplow and to raise the same by authorizing the Selectmen to borrow a sum not in excess of the sum so appropriated through the issuance of a note or notes of the Town in accordance with the New Hampshire Municipal Finance Act.
- Article 13. To see what sum of money the Town will vote to raise and appropriate for sidewalks.
- Article 14. To see what sum of money the Town will vote to raise and appropriate for Town highway maintenance in cooperation with the State.
- Article 15. To see what sum of money the Town will vote to raise and appropriate to defray the costs of operating the Fire Department during the current year.
- Article 16. To see what sum of money the Town will vote to appropriate to build a new Fire Station on the site of the existing Fire Station on Highland Street and to raise the same by authorizing the Selectmen to borrow sums not in excess of the total amount so appropriated through the issuance of notes or bonds of the Town, all in accordance with the New Hampshire Municipal Finance Act.

Article 17. In the event of a negative vote on Article 16, to see what sum of money the Town will vote to appropriate to repair, rebuild and renovate the existing Fire Station on Highland Street and to raise the same by authorizing the Selectmen to borrow sums not in excess of the total amount so appropriated through the issuance of notes or bonds of the Town, all in accordance with the New Hampshire Municipal Finance Act.

Article 18. To see what sum of money the Town will vote to raise and appropriate for the care of shade trees.

Article 19. To see what sum of money the Town will vote to raise and appropriate for the Sceva Speare Memorial Hospital, Plymouth, New Hampshire.

Article 20. To see what sum of money the Town will vote to raise and appropriate for Civil Defense.

Article 21. To see if the Town will vote to grant to the New England Telephone and Telegraph Company a right-of-way to maintain its underground lines across the property of the Town known as Plymouth Airport an approximate distance of 2,498 feet, said right of way subject to the vote of the Town at its Annual Meeting.

Article 22. To see what sum of money the Town will vote to raise and appropriate for maintenance and improvement of the Plymouth Airport.

Article 23. To see what sum of money the Town will vote to raise and appropriate for the Park and Recreation Commission to develop and maintain recreation areas and facilities and conduct a year-round community public recreation program.

Article 24. To see if the Town will vote to authorize the Selectmen to borrow money in anticipation of taxes, and pay the obligations of the Town.

Article 25. To see what sum of money the Town will vote to raise and appropriate for band concerts during the summer of 1968 by the Plymouth Community Band.

Article 26. To see what sum of money the Town will vote to raise and appropriate for Memorial Day.

Article 27. To see what sum of money the Town will vote to raise and appropriate for cemeteries.

Article 28. To see what sum of money the Town will vote to raise and appropriate for the purpose of publicizing and promoting the natural advantages and resources of the Town through the Information Booth, so-called, situate on Main Street.

Article 29. To see if the Town will vote to authorize the Selectmen to administer, lease, rent, sell and convey or otherwise dispose of any real estate acquired by the Town by any Tax Collector's deed.

Article 30. To choose one member of the Budget Committee for a term of four years.

Article 31. To see if the Town will vote to raise and appropriate the sum of \$300.00 to be used by the White Mountains 93 Association for publicity and other promotional activities, calling attention to the resources and natural advantages of the membership area of said Association which extends from Plymouth to Littleton.

Article 32. To see if the Town will vote to raise and appropriate sum of \$281.07 which is 1/2,000ths of 1% of the equalized evaluation of the town, to be used by the Lakes Region Association for the purpose of publicizing and promoting the natural advantages and resources of the Town in cooperation with other towns in the Lakes Region.

Article 33. To see if the Town will vote to raise and appropriate the sum of \$1,335.00 to be used by the Pemi-Baker Home Health Agency as Plymouth's share in helping to defray the expenses in operating a Visiting Nurse and therapeutic service in the area.

Article 34. To see if the Town will vote to raise and appropriate the sum of \$2,000.00 for the Lakes Region Mental Health Center of Laconia, New Hampshire.

Article 35. To see if the Town will vote to raise and appropriate the sum of \$25.00 to be expended in cooperation with the New Hampshire Forestry Division for the opening and maintaining of trails and old roads for forest fire protection, the Forestry Division to provide a matching sum not in excess of \$25.00 for the same purposes.

Article 36. To Transact any other business that may legally come before said meeting.

Given under our hands this 26th day of February, 1968.

MADISON W. SEARS
CARL J. BRITTON
NORMAN L. SAMAHA

Selectmen of the Town of Plymouth

BUDGET OF THE TOWN OF PLYMOUTH, N. H.

Estimates of Revenue and Expenditures for the Ensuing Year January 1, 1968 to December 31, 1968 Compared with Estimated and Actual Revenue, Appropriations and Expenditures of the Previous Year January 1, 1967 to December 31, 1967.

Estimated

Actual Estimated

SOURCES OF REVENUE:

	Estimated	Actual	Estimatea
	Revenu e	Revenue	Revenue
	Previous	Previous	Ensuing
	Year	Year	Year
	1967	1967	1968
FROM STATE:			
Interest and Dividends Tax	\$ 9,587.40	\$ 9,587.40	\$ 8,000.00
Railroad Tax	474.96	474.96	400.00
Savings Bank Tax	3,191.95	3,191.95	3,000.00
Blister Rust Refund		8.00	
Head Tax Refund		64.75	
Yield Tax Refund		71.11	
Gas Tax Refund		1,298.78	
Head Tax Refund	300.00	•	
For Fighting Forest Fires		12.25	
National Forest Reserve		.15	
Town Road Aid		1,960.30	
TROM TORIN GOVERNMEN		,	
FROM LOCAL SOURCES			
EXCEPT TAXES:			
Dog Licenses	750.00	908.85	800.00
Business Licenses, Permits			
and Filing Fees	100.00	160.00	100.00
Fines & Forfeits, Dist. Cou	rt 6,000.00	7,234.88	6,000.00
Rent of Town Hall and			
Other Buildings		70.00	
Interest Received on Taxes	3,000.00	3,112.39	3,000.00
Income of Departments—			
(a) Highway Departmen	nt.	3,209.76	
(b) Police Department	•	1,453.50	
(c) Fire Department		1,488.46	
(d) Airport		358.38	
(d) III por t		000.00	
Income from Municipally o Utilities—	wned		
(a) Water & Sewer Dep	nt	2 100 00	
Parking Meters	J 6.	2,100.00	
Motor Vehicle Permit Fees	24 500 00	12,367.00	25 000 00
Trotor Venicle 1 erinit Fees	24,000.00	25,132.09	25,000.00

Junk Yard Permit Sale of Town Property Town Clerk Fees Social Security—Withholding Small Claims Refund	25.00 1,275.00 1,091.00 2,029.76 21.60
Toll Call Uncashed Check Civil Defense Income	.35 44.00 85.04
AMOUNT RAISED BY ISSUE OF BONDS OR NOTES:	10,000.00
Tax Anticipation Note Plymouth State College—Fire Truck Interest from Fire Truck Account	155,000.00 30,000.00 1,814.75
CASH SURPLUS 2,000.00	
FROM LOCAL TAXES OTHER	

THAN PROPERTY TAXES:

(a) Poll Taxes— Reg. at \$2	2,322.00	2,207.00	2,000.00
(b) National Bank	2,022.00	2,201.00	2,000.00
Stock Taxes	500.00	589.20	500.00
(c) Yield Taxes	782.21	1,004.74	700.00

TOTAL REVENUES FROM ALL

SOURCES EXCEPT PROPERTY TAXES:

\$53,508.52 \$279,452.40 \$ 49,500.00

*Amount to be raised by Property Taxes

\$466,256.34

TOTAL REVENUES

^{*}Total estimated "Revenues From All Sources Except "Property Taxes" deducted from Total Estimated "Expenditures" should give estimated "Amount to be raised by Property Taxes".

PURPOSES OF EXPENDITURES

	Appropria- ations Previous Year 1967	Actual Expendi- tures Previous Year 1967	Estimated Expendi- tures Ensuing Year 1968
GENERAL GOVERNMENT	:		
Town Officers' Salaries Town Officers' Expenses Election & Registration	4,700.00 \$ 10,205.85	4,700.00 12,718.48	\$ 4,700.00 11,932.85
Expenses Municipal and District	350.00	485.75	1,200.00
Court Expenses Expenses of Town Buildings Employees' Retirement and	4,900.00 1,450.00	4,930.65 1,460.44	5,500.00 1,500.00
Social Security	6,000.00	8,000.17	6,250.00
PROTECTION OF PERSON AND PROPERTY:	S		
Parking Meter Expense Police Department Fire Department Blister Rust & Care of Trees Insurance Planning and Zoning Legal Expenses Civil Defense Bounties Forestry	28,530.00 29,134.00 2,500.00 4,000.00 100.00 500.00 700.00	701.51 36,839.02 28,552.06 2,467.53 4,056.50 18.76 201.10 785.04 1.50	30,386.00 31,445.00 2,500.00 4,700.00 100.00 500.00 700.00
HEALTH:			
Health Dept., including Hospitals Vital Statistics Pemi-Baker Home Health Agency	2,500.00 250.00 1,335.00	2,500.00 164.75 1,335.00	2,500.00 250.00 1,335.00
Town Dump	3,500.00	3,254.41	3,500.00
HIGHWAYS:			
Street Lighting Expenses of Highway Dept. Town Road Aid	13,300.00 62,955.00 604.14	11,780.32 66,594.17 604.14	13,300.00 69,460.00 672.90
LIBRARIES	6,648.00	6,648.00	7,015.00

PUBLIC WELFARE:			
Town Poor Old Age Assistance	5,000.00 10,000.00	1,338.06 8,728.05	2,500.00 10,000.00
PATRIOTIC PURPOSES: Memorial Day	175.00	175.00	175.00
RECREATION: Band Concerts White Mt. 93 Assoc. Parks and Playgrounds	700.00 300.00 9,931.00	700.00 300.00 9,931.00	700.00 300.00 11,980.00
PUBLIC SERVICE ENTERPRISES: Cemeteries Airport Advertising & Regional Asso	300.00 200.00 c. 300.00	300.00 628.38 300.00	300.00 350.00 581.07
TAXES BOUGHT BY TOW		17,133.44	301.01
INTEREST: On Temporary Loans	3,000.00	1,997.40	3,000.00
On Long Term Notes and Bonds	716.99	704.77	2,005.59
MOTOR VEHICLE PERMIT	TS 1,100.00	1,117.00	2,400.00
SIDEWALK CONSTR'CTIO	N 1,500.00	1,100.00	2,000.00
ARCHITECT COSTS FOR FIRE STATION	1,000.00	1,000.00	
NEW EQUIPMENT		42,414.75	
ABATEMENTS & REFUN	DS	7,777.52	
PRECINCT		10,300.00	
TAX ANTICIPATION		155,000.00	
HEAD TAXES		7,037.55	
BOND & DEBT RETIREMI	ENT TAX	204.79	
PAYMENTS ON PRINCIPA OF DEBT:	AL		
Long Term Notes	12,885.00	12,885.00	13,839.70
COUNTY TAXES	18,617.04	18,617.04	25,000.00
SCHOOL TAXES	252,276.91	276,609.16	241,153.23
TOTAL EXPENDITURES	\$502,163.93	\$775,098.21	\$515,756.34

SUMMARY INVENTORY OF VALUATION 1967

	Town	Precinct
Property	\$11,698,357.	\$ 9,408,255.
Factory Bldg. & Land	385,811.	365,921.
Factory Machinery	138,899.	122,899.
Electric Plants	328,782.	189,710.
Trailers (37)	105,453.	76,840.
Merchants Stock in Trade	1,068,151.	1,016,761.
Manufacturers Stock in Trade	401,918.	367,700.
Boats (25)	5,400.	3,550.
Dairy Cows (139)	25,475.	3,000.
Other Cattle (14)	2,425.	325.
Poultry (9475)	4,737.	4,737.
Pumps & Tanks	30,130.	27,923.
Road Machinery	39,796.	3,050.
Lumber	1,895.	
	\$14,237,229.	\$11,590,671.
Veterans Exemptions	177,000.	136,000.
Cattle Exemptions	6,350.	1,000.
Poultry Exemptions	350.	350.
	\$14,053,529.	\$11,453,321.

STATEMENT OF APPROPRIATIONS AND TAXES ASSESSED FOR THE YEAR 1967

Town Officers' Salaries	\$4,700.00
	10,205.85
Town Office Administrative Expenses	350.00
Election and Registration Expenses Municipal Court European	4,900.00
Municipal Court Expenses Town Hall and Buildings Maintenance	1,450.00
	•
Social Security and Retirement Contribution	
Police Department	28,530.00
Fire Department	29,134.00
Blister Rust-Moth Extermination and Care of Trees	2,500.00
Insurance	4,000.00
Planning and Zoning	100.00
Legal Expenses	500.00
Civilian Defense	700.00
Pemi-Baker Home Health Agency	1,335.00
Hospitals	2,500.00
Vital Statistics	250.00
Motor Vehicle Permits	1,100.00
Dump Expenses	3,500.00
Street Lighting	13,300.00
General Expenses of Highway Dept.	62,955.00
Town Road Aid	604.14
Libraries	6,648.00
Old Age Assistance	10,000.00
Public Relief	5,000.00
Memorial Day	175.00
Parks and Playgrounds	9,931.00
Band Concerts	700.00
Cemeteries	300.00
Airport	200.00
Information Booth	300.00
Information poorn	300.00

	ation \$12,885.00 3,716.99	300.00 1,500.00 1,000.00
	,	16,601.99
Total Town Appropriations		\$231,269.98
LESS: Estimated Revenues and Interest and Dividends Tax Railroad Tax Savings Bank Tax Revenue from Yield Tax Sources	Credits \$ 9,587.40 474.96 3,191.95 782.21	
Interest Received on Taxes and Deposits Business Licenses, Permits and Filing Fees Dog Licenses Motor Vehicle Permit Fees Fines and Forfeits— Municipal Court National Bank Stock Taxes Poll Taxes at \$2.00 Cash Surplus Head Tax Compensation Total Revenues and Credits	3,000.00 100.00 750.00 24,500.00 6,000.00 500.00 2,322.00 2,000.00 300.00 \$53,508.52	
Net Town Appropriations Net School Appropriations County Tax Assessment		\$177,761.46 252,276.91 18,617.04
Plus Overlay		\$448,655.41 2,462.87
Taxes to be Committed		\$451,118.28

Taxes to Be Committed to Collector

Property Taxes	\$451,118.28
Precinct Taxes	10,307.98
Total Property Taxes	\$461,426.26
1967 Poll Taxes at \$2.00	2,322.00
National Bank Stock Taxes	500.00
Total Taxes to be Committed	\$464,248.26
TAX RATES:	
Town	3.21
Precinct	.09
	3.30
PRECINCTS:	
Plymouth Village Fire District	
Valuation	\$11,453,321.00
Taxes	10,300.00
Rate	.09

1967 FINANCIAL STATEMENT

Assets George Clark Common Fund 437.23 Interest on Fire Truck Fund 1,814.75 1966 Levy Unredeemed Taxes 11,955.00 1965 Levy Unredeemed Taxes 6,687.57 1967 Levy Uncollected Taxes 1966 Levy Uncollected Taxes 77,439.36 2,686.91 1965 Levy Uncollected Taxes 1,940.00 Previous Levy Uncollected Taxes 728.00 1967 Levy Uncollected State Head Taxes 2,290.00 Cash on Hand December 31, 1967 94,476.02 \$200,454.84 Liabilities Due to State: State Head Taxes 1967 Uncollected 2,290.00 Collected, not remitted to State Treasurer 180.00

Yield Tax: Bond and Debt	2,470.00
Retirement Uncollected Collected, not remitted to	79.30
State Treasurer	167.45
Due to School District Highway Equipment Notes Fire Dept. Equipment Note Excess of Assets over Liabilities	246.75 142,276.91 6,839.70 19,000.00 29,621.48
	\$200 454 84

STATEMENT OF BONDED INDEBTEDNESS AND NOTES OF TOWN OF PLYMOUTH

296
31, 1
ecember

th the 00.000,012 % is 4%	4,000.00	0,000,0
Twom of Plymouth Truck Truck Truck Pept. 4%	3,000.00 3,000.00 3,000.00	9,000.00 10,000.00
ntuomyly to nwoT by huny Note no Grader \$19,540.048,4%	4,885.00	4,885.00
htuomylA to nwoT stoN ypwhyiH hguoH no hguoH	1,954.70	1,954.70
loodo S. Atuomyl Plymouth Bond bno B. 2000,000,27\$	5,000.00 5,000.00 5,000.00 5,000.00	20,000,00
Plymouth School District Vocational Bldg.	10,000.00 10,000.00 10,000.00 10,000.00	40,000.00 2
Toniosy Re usy Lagoon % % & 1s. 45.007,82\$	4,100.00 4,100.00 1,200.64	9,400.64
Helocation Account Sewer Dept. \$19,137.75 at 4%	3,500.00 3,500.00 3,500.00 3,500.00	0 14,000.00 9
Precinct New Well \$25,000.000,84 31/8%	3,125.00 3,125.00 3,125.00	9,375.00 1
Relocation Account Water Dept. \$20,181.03 at 4%	2,000.00 2,000.00 2,000.00 2,000.00 2,000.00 2,000.00 2,000.00	
Precinct Water Bonds \$300,000,008	15,000.00 15,000.00 16,000.00 16,000.00 16,000.00	\$78,000.00 \$18,000.00
$Date_{\downarrow}$	1968 1969 1970 1971 1972 1973 1974 1976	

REPORT OF TAX COLLECTOR

For Year Ending Dec. 31, 1967

Warrant \$ Yield Taxes	3461,426.68 \$ 938.65	7,300.00 \$	2,322.00	\$471,048.68 938.65
National Bank Ta Added Taxes	10.42 55.50	90.00	32.00	589.20 132.42 55.50
Interest Penalties	99.90	15.50	6.50	22.00
TOTALS	463.020.45	7,405.50	2,360.50	472,786.45
Collected and Pai Treasurer	id 386,284.31	5,115.50	1,616.50	393,016.31
Abated Uncollected	40.78 76,695.36	2,290.00	744.00	40.78 79,729.36
TOTALS	463,020.45	7,405.50	2,360.50	472,786.45
TEXX OF 10cc				
LEVY OF 1966 Uncollected				
Jan. 1, 1967	68,390.67	2,260.00	729.00	71,379.68
Added Taxes	230.70	130.00	48.00	408.70
Interest	1,948.16	100 50	74.05	1,948.16
Penalties		193.50	74.25	267.75
	70,569.54	2,583.50	851.25	74,004.29
Collected and Paid				
Treasurer	67,604.75	2,133.50	671.25	70,409.50
Abated	277.88	450.00	180.00	907.88
Uncollected	2,686.91			2,686.91
TOTALS	70,569.54	2,583.50	851.25	74,004.29
LEVY OF	1965	LEVY	OF 1964	
**	Prope			Property
Uncollected	0.00	Uncoll		1 004 00
Jan. 1, 19 Interest		.07	. 1, 1967	1,024.00
111001050				1,024.00
TOTALS	\$2,749		ted and	,
Collected an			reasurer	200.00
Treasurer Abated		0.07 Abate 0.00 Uncoll		96.00 728.00
Uncollected	1,940		ected	120.00
O neonected	1,040			1,024.00
	\$2,749	.14		

SUMMARY OF TAX SALES ACCOUNTS

	1966	1965	1964
Taxes sold to Town During Fiscal Year Balance of Unredeemed Taxes	17,133.44	9,667.06	4,242.88
Interest Collected		9,007.00	4,242.00
after Sale	52.64	269.69	642.58
TOTALS	17,186.08	9,936.75	4,885.46
Collected and Paid Treasurer	5,231.08	3,249.18	4,885.46
Abated Uncollected Jan. 1, 1968	11,955.00	6,687.57	
TOTALS	17,186.08	9,936.75	4,885.46

REPORT OF THE TREASURER

For the Year Ending December 31, 1967

RECEIPTS

Cash on hand January 1, 1967	\$	119,333.56
Tax Collections		477,701.60
State of New Hampshire Forest Fire Refund Gas Tax Refund (Highway) Head Tax Refund Yield Tax Refund Interest & Dividends Blister Rust Refund Railroad Tax Town Road Aid Savings Bank Tax Salting & Sanding Plowing at Armory	\$ 12.25 1,298.78 64.75 71.11 9,587.40 8.00 474.96 1,960.30 3,191.95 1,925.35	
(Highway) White Mountain Nat. Fo re st Res. fund	.15	
		18,715.00
Plymouth Village Fire District Water Dept.—Salaries— Secretary & Assistant Sewer Dept.—Salaries—	\$1,050.00	
Secretary & Assistant	1,050.00	
_		2,100.00
Registration of Motor Vehicles— Town Permits	-	25,132.09
Bicycle Registrations		57.00
Dog Licenses		908.85
Filing Fees—Town Meeting		10.00

Municipal Court Fines	7,234.88
Highway Department	1,118.73
Town Clerk Fees	1,091.00
Civil Defense Income	85.04
Beano Permits	150.00
Junk Yard Permit	25.00
Parking Meters	12,367.00
Meter Fines	1,171.50
Tax Anticipation Notes	155,000.00
Reimbursements: Police Department Pistol Permits \$38.00 Damaged Meters 87.00 Police Base Station 100.00	
	225.00
Social Security & Withholding	2,029.76
Blue Cross & Insurance Refund	45.68
Small Claims Fees—Refund	21.60
Toll Call	.35
Sale of Town Property	675.00
Uncashed Check	44.00
Plymouth Airport Transferred—Airport checking account Rent of Airport land Tie-Down fees Airport—State Funds Miscellaneous Income \$ 52.38 200.00 43.75 62.25	428.38

Fire Department Burner Permits Out-of-Town fires Fires without a permit Miscellaneous Income	\$100.00 994.23 204.89 189.34	
		1,488.46
New Ladder Truck—Fire Department State of N. H.—Plymouth State College Interest—Plymouth Savings Bank Sale of old truck Long Term Note— Pemigewasset National Bank	artment \$30,000.00 1,814.75 600.00	
		42,414.75
		\$869,574.23
Payment	S	
Selectmen's Orders		\$775,098.21
Cash on hand December 31, 1	1967	94,476.02
		\$869,574.23

GEORGE G. CLARK ESTATE

Special Common Account

Receipts

On deposit, January 1, 1967 in Plymouth Guar. Savings Bank Interest to April 1, 1967 Interest to October 1, 1967 Share of Income from Trust for 1967	\$ 199.03 3.35 6.31 234.85 443.54
Payments	
None Balance in Plymouth Guar. Sav. Bank	\$ 443.54

REPORT OF THE TOWN CLERK

For the Fiscal Year Ending December 31, 1967

Receipts

Dog Licenses Auto Permits 1966 Auto Permits 1967 Auto Permits 1968	\$ 287.20 24,630.84	
Auto Permits 1968	214.05	
Filing Fees—Town Meeting		25,132.09 10.00
		\$26,050.94
Payments	S	
Paid to Town Treasurer		\$26,050.94

COMPARATIVE STATEMENT APPROPRIATIONS AND EXPENDITURES Fiscal Year Ending December 31, 1967

		000000000000000000000000000000000000000
	8861 snoitsirqorqqA	\$ 4,700.00 11,932.85 1,200.00 5,500.00 1,500.00 13,300.00 2,500.00
	Liabilities 8991 of bebrawro¶	
	stlanbrevO	\$ 135.75 30.65 10.44
	Unexpended Balance	\$ 743.12 1,519.68 85.25 3,661.94 1,271.95
	Expenditures	\$ 4,700.00 12,718.48 485.75 4,930.65 1,460.44 11,780.32 1,638.06 8,728.05
!	tnuomA IstoT 9IdslisvA	\$ 4,700.00 75 13,461.60 350.00 4,900.00 1,450.00 13,300.00 5,000.00
	Receipts & atnemerrudmieA	3,255.
	anoitsirqorqqA	\$4,700.00 10,205.85 350.00 4,900.00 1,450.00 13,300 250.00 5,000.00
	Liabilities Forwarded	tion ourt
	To 9ltiT anoitsirqorqqA	TOWN CHARGES: Officers' Salaries Officers' Expenses Election & Registration Plymouth District Court Rent & Expenses Street Lights Vital Statistics Town Poor Old Age Assistance

3,500.00 4,700.00 2,400.00 500.00 6,250.00 1,00.00 5,005.59 13,839.70	\$87,178.14	25.00 69,460.00 2,000.00 672.90 175.00 300.00 11,980.00 30,386.00 2,500.00 30,386.00 1,335.00 700.00
56.50 17.00	250.34 \$	
245.59 298.90 29.59 81.24 1,014.82	\$ 8,952.08 \$	5,895.35 400.00 1,744.29 32.47
3,254.41 4,056.50 1,117.00 201.10 8,000.17 18.76 2,702.17	\$78,541.61	6,648.00 66,594.17 1,100.00 604.14 175.00 300.00 2,500.00 9,931.00 785.04 36,839.02 701.51 2,467.53 155,000.00 300.00
3,500.00 4,000.00 1,100.00 500.00 8,029.76 100.00 3,716.99 12,885.00	\$87,243.35	6,648.00 72,489.52 1,500.00 604.14 175.00 300.00 2,500.00 9,931.00 785.04 38,583.31 2,500.00 155,000.00 1,335.00 700.00
2,029.76	57.84 \$ 5,285.51	9,534.52 10,053.31 701.51 155,000.00
3,500.00 4,000.00 1,100.00 500.00 t. 6,000.00 3,716.99 12,885.00	\$81,957.84	6,648.00 1,500.00 1,500.00 604.14 175.00 300.00 2,500.00 28,530.00 2,500.00 2,500.00 1,335.00 1,335.00
Town Dump Insurance Motor Vehicle Permits Legal Expenses Soc. Sec Withholding - Ret. Zoning & Planning Board Interest Long Term Notes	TOTAL TOWN CHARGES	Forestry Libraries Libraries Highway Dept. Sidewalks Town Road Aid Memorial Day Cemeteries Hospital Park & Recreation Comm. Civil Defense Police Dept. Parking Meters Care of Trees Temporary Loans White Mt. 93 Assoc. Pemi-Baker Home Health Agency Band Concerts

581.07	350.00 25,000.00	142,276.91 241,153.23	250.34\$142,276.91\$515.756.34
2,082.65			319,106.84 \$ -250.34
300.00 28,552.06 17,133.44 7,777.52 7,037.55	204.79 628.38 18,617.04 10,300.00 1.50	276,609.16 1,000.00 42,414.75	,463.93\$257,158.53\$936,231.62 \$775,098.21 \$19,106.84 \$
300.00 30,634.71 17,133.44 7,777.52 7,037.55	204.79 628.38 18,617.04 10,300.00 1.50	418,886.07 276,609.16 1,000.00 1,000.00 42,414.75 42,414.75	936,231.62
1,500.71 17,133.44 7,777.52 7,037.55	204.79 428.38 1.50	42,414.75	257,158.53\$
300.00 29,134.00	200.00 18,617.04 10,300.00	166,609.16 252.276.91	.16\$512,463.93\$
Information Booth & Regional Assoc. Fire Dept. Taxes Bought by Town Abatements & Refunds Head Taxes. Rond & Debt Retirement	Tax Airport County Tax Precinct Tax Bounties	Plymouth School District Architect Cost for New Fire Station New Ladder Truck	GRAND TOTAL \$166,609.16\$512,

SELECTMEN'S DETAILED STATEMENT OF PAYMENTS

Town Officers' Salaries: Norman Samaha	\$	800.00	
R. Preston Martin	Ψ	150.00	
Madison W. Sears		450.00	
Carl J. Britton		600.00	
Helen F. Person:			
Town Clerk	1	,000.00	
Treasurer		300.00	
Virginia M. Wood,			
Tax Collector		800.00	
Arthur L. Carpenter, Jr.			
Overseer of Poor and			
Health Officer		200.00	
Leon Huntress—Auditor		100.00	
Samuel Dreghorn—Auditor		100.00	
Luther J. Pollard—			
Trustee of Trust Funds		150.00	
Polly A. Forbes—			
Trustee of Trust Funds		25.00	
Maurice H. Muzzey—			
Trustee of Trust Funds		25.00	
			\$ 4,700.00
Town Officers' Expenses:			
See detailed Report: A			12,718.48
Elections and Registrations	S:		
Moderator: George Ray		50.00	
Supervisors of Check List:			
Marion C. Wood	35.00		
Suzanne Loizeaux	35.00		
Polly A. Forbes	35.00		
		105.00	
Inspector of Ballots:		200.00	
Arthur L. Carpenter, Jr.	10.00		
Marilyn Foley	10.00		

Edith Smith George Lacourse	10.00 10.00		
		40.00	
Expenses:		40. 00	
Record Print	132.00		
Frank Allen	25.00		
Marilyn Foley	10.00		
Record Print	33.75		
Blake's Restaurant	80.00		
Thomas Goulart	10.00		
		290.75	
			485.75
Plymouth District Court			
Leonard Sawyer—Justi		2,580.00	
Walter Murphy — Ass			
Philip Tapply—District			
Richard Collins—Distr	ict Police	500.00	
Rent—Grafton County		120.00	
Ellen Tapply		89.00	
Ruth Horowitz		70.00	
Plymouth District Cou	rt	13.65	
			4,930.65
Town Duildings and Dan	4.		
Town Buildings and Ren White Mt. Power Co.	ι:	94.64	
N.H. Electric Co-op.	-	1,320.00	
Harold Long, Sr.	_	45.80	
maroid Bong, Sr.		49.00	
			1,460.44
			1,100.11
Police Department:			
See Detailed Report:	В		36,839.02
Parking Matara			
Parking Meters: Robert Foote, Inc.		9.06	
Traf-O-Teria, Inc.		79.20	
Sanel Auto Parts, Inc.		289.31	
Rand's		52.37	
Teanu S		02.01	

Prescott Lumber Co. Labor, Painting Streets		3.32 268.25	
			701.51
Fires: See Detailed Report: C			28,552.06
Care of Shade Trees: Batchelder Tree Service			2,467.53
Bounties:			1.50
Insurance: Moses Insurance Agency Noyes Insurance Agency Ayer Insurance Agency		543.50 889.00 2,624.00	
			4,056.50
Civil Defense: Allen K. MacNeil Record Print Charles Greenblatt Cochran Market Kale Uniforms Northeast Communicatio Service	ns	45.84 15.50 358.47 5.17 341.70	
			785.04
Sceva Speare Memorial H	ospital		2,500.00
Vital Statistics: Helen F. Person			164.75
Pemi-Baker Agency, Inc.			1,335.00
Town Dump: Labor: Edward Latuch Carlos Boardman Rene LaPoint Roger Champney	700.00 250.00 ,314.30 335.70	9.600.00	
04		2,600.00	

Expenses:		
White Mt. Power Co.	63.46	
New England Tel.	119.40	
Madison Sears	30.00	
Fred Hussey	10.50	
Record Print	6.50	
Merrimack Farmers'	96.53	
Warner Morrill, Inc.	14.70	
Milton Huckins	45.00	
Durgin Oil Co.	62.51	
Lakeshore Glass Co. William Carpenter	$9.34 \\ 63.00$	
Campton Sand &	03.00	
Gravel	12.50	
Fred Speed, Inc.	16.16	
Merlond McLoud &	10.10	
Sons	96.00	
Rand's	8.81	
	654.4	11
		3,254.41
Zoning and Planning Board	1.	
Zoning Bulletin	15.0	00
	TO.	
The Record Print		7.6
The Record Print	2.	
Board of Adjustment	2.	76 00 —
	2.	
Board of Adjustment	2.'	00
Board of Adjustment White Mountain 93 Associ	2.'	00
Board of Adjustment White Mountain 93 Associ Town Road Aid:	2.'	18.76 300.00
Board of Adjustment White Mountain 93 Associ Town Road Aid: State Treasurer	2.'	00
Board of Adjustment White Mountain 93 Associ Town Road Aid: State Treasurer Street Lights:	2.' 1.' ation:	18.76 300.00 604.14
Board of Adjustment White Mountain 93 Associ Town Road Aid: State Treasurer Street Lights: White Mountain Power	2.' 1.0 ation: Co. 11,757.	18.76 300.00 604.14
Board of Adjustment White Mountain 93 Associ Town Road Aid: State Treasurer Street Lights:	2.' 1.' ation:	18.76 300.00 604.14
Board of Adjustment White Mountain 93 Associ Town Road Aid: State Treasurer Street Lights: White Mountain Power	2.' 1.0 ation: Co. 11,757.	18.76 300.00 604.14
White Mountain 93 Associ Town Road Aid: State Treasurer Street Lights: White Mountain Power N. H. Electric Co-op.	2.' 1.0 ation: Co. 11,757.	18.76 300.00 604.14
Board of Adjustment White Mountain 93 Associ Town Road Aid: State Treasurer Street Lights: White Mountain Power N. H. Electric Co-op. Highway Department:	2.' 1.0 ation: Co. 11,757.	18.76 300.00 604.14 92 40 11,780.32
White Mountain 93 Associ Town Road Aid: State Treasurer Street Lights: White Mountain Power N. H. Electric Co-op.	2.' 1.0 ation: Co. 11,757.	18.76 300.00 604.14
Board of Adjustment White Mountain 93 Associ Town Road Aid: State Treasurer Street Lights: White Mountain Power N. H. Electric Co-op. Highway Department:	2.' 1.0 ation: Co. 11,757.	18.76 300.00 604.14 92 40 11,780.32
Board of Adjustment White Mountain 93 Associ Town Road Aid: State Treasurer Street Lights: White Mountain Power N. H. Electric Co-op. Highway Department: See Detailed Report: D	2.' 1.0 ation: Co. 11,757.	18.76 300.00 604.14 92 40 11,780.32 66,594.17

Town Poor:		
Expenses: Farley's Rexall Pharmacy	101.33	
Grafton County Farm	234.72	
Adams Super Market	762.57	
White Mt. Power Co.	29.44	
Dr. Frederick McIver Dr. Reginald DeWitt	$\begin{array}{c} 5.00 \\ 15.00 \end{array}$	
Rent	190.00	
		1,338.06
Band Concerts:		700.00
Memorial Day: Durand-Haley Post No. 66		175.00
Park & Recreation Commission		9,931.00
Cemeteries:		300.00
Legal Expenses: Wakefield & Ray		201.10
Advertising: Salary for Information Booth	Attendant	300.00
Taxes Bought by Town:		17,133.44
Abatements and Refunds:		7,777.52
Retirement and Social Security:		8,000.17
Architect Costs of Proposed New		on:
Harold Trojano Raymond Concrete Pile Co.	137.50 429.00	
Carter & Woodruff	433.50	
		1,000.00
Interest:		
Long Term Notes Temporary Notes	704.77 1,997.40	
		2,702.17
Motor Vehicle Permits:		
Helen F. Person		1,117.00

Head Taxes:		
State of New Hampshire	6,817.50	
Virginia M. Wood	220.05	
		7,037.55
New Ladder Truck:		
Timmons Metal Products		42,414.75
Sidewalk Construction:		
A. J. Paquette, Inc.		1,100.00
Airports:		2,20000
Expenses:		
White Mt. Power		
Co. 38.25		
Rand's 3.46		
Lewis Downing 135.10		
Merrimack Farmers 7.65		
Chester Hinkson 83.00		
Ply. Building Supplies 14.96 Prescott Lumber Co. 5.04		
Joel Barney—mowing 30.00		
Highway Dept.—		
plowing 15.75		
	333.21	
Plymouth's Aeronautic's Fund	295.17	
		628.38
Temporary Loans:		155,000.00
Long Term Notes:		
Highway Dept. Notes	9,885.00	
Fire Dept. Note	3,000.00	
		12,885.00
Bond and Debt Retirement Tax:		204.79
County Tax		18,617.04
Precincts:		10,300.00
Plymouth School District:		276,609.16
Watala		977F 000 01
Totals		\$775,098.21

TOWN OFFICERS' EXPENSES

Officers' Expenses: Town Clerk Tax Collector Selectmen Bonds Dues	\$ 289.60 124.00 157.43 236.00 16.00	
		\$ 823.03
Office Expenses:		Ψ 0
White Mountain Power Co.	202.01	
New England Telephone	349.00	
General Office Supplies	467.97	
Janitor Supplies	190.94	
Postage & Envelopes	169.40	
Secretary's Salary	4,365.00	
Office Assistant's Salary	1,981.00	
New Office Equipment	200.00	
Miscellaneous Expenses:		7,925.32
Town Clerk Misc. Fees	1,091.00	
Town Clerk—Dog Fees	67.60	
Cost of Posting, Tax Sales,		
Redemption of Property	426.45	
N. H. Municipal Dues	136.85	
Town Reports	1,720.25	
Postage of Town Reports	61.30	
Assessing of Town Properties	466.68	
	_	3,970.13
TOTAL		\$12,718.48
CREDITS: See Comparative Sta	atement	
Plymouth Water & Sewer De		
(1/3 Clerk's Salaries)	2,100.00	
Town Clerk's Misc. Fees	1,091.00	
Head Tax Refund	64.75	
i	010	
		\$3,255.75

—B—

POLICE DEPARTMENT

Payments

Labor: Chief of Police Regular Police Special Police	\$ 6,500.00 22,278.16 1,476.81
C- All Cl.'-C	\$ 30,254.97
Car Allowance—Chief Car Allowance—Regular	520.00 Police 33.60
	553.60
Station Expenses:	
Rent	365.00
New England Telephone	570.45
Office Supplies	325.87
Radio Repairs	161.20
Janitor Supplies	88.86
Water Rents	28.76
Stenographic Services	637.58
Snow Plowing	39.00
	2,216.72
Miscellaneous Expenses:	
Uniforms	502.20
Care of Prisoners	12.71
Bicycle Plates	108.06
Police School	80.00
Police Dues	40.00
Camera & Supplies	83.53
Insurance	60.00
Dog Account	147.40
Blood Tests	100.00
	1,133.90

New Equipment:		
Finger Print Kit	38.00	
Office Furniture	161.10	
Walkie-Talkie	172.95	
New Cruiser	1,200.00	
		1 570 05
		1,572.05
Cruiser Expenses:		
Tires	273.56	
Gas & Oil	523.57	
Repairs	141.13	
Misc. Expenses	169.52	
		1,107.78
TOTAL	\$	36,839.02
POLICE CREDITS; See Compa	rative Staten	nent
Bicycle Registration	57.00	
Parking Meters	8,599.81	
Parking Meter Fines	1,171.50	
Pistol Permits	38.00	
Damaged Meters	87.00	
Police Base Station	100.00	
		10000
	\$	10,053.31

FIRE DEPARTMENT

PAYMENTS

_		_			
L	വ	n	Λ	70	
	а.	.,	.,		_

Fire Chief	\$ 5,068.50
Regular Firemen	14,621.41
Week-end Firemen	374.88
Call Firemen	2,785.45
Misc. Labor at Station	215.00

\$ 23,065.24

Station Supplies and Expenses:

General Office Supplies	122.33
Printing	24.25
White Mt. Power Co.	357.02
Heat	1,459.81
New England Telephone	381.27
Janitor Supplies	52.10
Water Rents	42.00
Maintenance	101.44

2,540.22

Apparatus Supplies and Expenses:

Scott Air Packs	14.85
Misc. Supplies and Expenses	299.30
Radio	47.49
Fire Coats	116.05
Hose	597.50
Nozzles	26.41
Fire Tools and Appliances	110.00
Fire Alarm System	286.57

1,498.17

Large Equipment Repairs and Expen	nses:	
Gas and Oil	85.72	
1929 Maxim Truck	31.00	
1949 Mack Truck	107.64	
1936 Ford Pumper	10.82	
1964 Maxim Truck	321.47	
1953 Light Truck	30.25	
1935 Ladder Truck	7.15	
1967 Ladder Truck	46.54	
Generator	11.30	
Auxiliary Generator	28.00	
Auxiliary Generator	20.00	
		679.89
Miscellaneous Accounts:		
Mutual Aid	50.00	
Forest Fires	268.28	
Oil Burner Inspection	50.00	
On Burner Inspection	30.00	
		368.28
		000.20
New Equipment and Expenses:		
New Ladder Truck	185.25	
Training Aid Expenses	69.31	
Uniforms	145.70	
	140.70	
		400.26
		400.20
TOTAL	\$ 2	28,552.06
INCOME: See Comparative	Statement	
income. See comparative	Statement	•
State of N. H. Forest Fire Refund	12.25	
Burner Permits	100.00	
Out of Mount Divor	004.00	

47

994.23 204.89

189.34

1,500.71

Out of Town Fires Fires without Permit

Misc. Income

HIGHWAY DEPARTMENT

PAYMENTS

Labor: Road Agent Labor Common Labor	\$ 6,185.00 27,693.74 646.50	
	\$	34,525.24
Small Equipment Repairs And Expenses:		
Steamer	12.50	
Bucket	139.69	
Power Saw	104.56	
Lawn Mower	18.60	
Plows and Pusher Frames	514.32	
Sander	184.27	
Cutting Edges	570.01	
Radio Repairs	71.61	
		1,615.56
Supplies & Expenses—Town Sl	heds:	
Bookkeeping Supplies	52.65	
New England Telephone	196.30	
White Mt. Power Co.	238.11	
Heat	689.70	
Repairs	38.27	
Furnace Repairs	8.05	
		1,223.08
Repairs to Highways & Sidewa		
Sand and Gravel	3,291.86	
Cold Patch and Asphalt	3,540.98 143.59	
Bridge Sidowells Potching	143.59 32.23	
Sidewalk Patching Railings	32.23 1.79	
Culverts	656.45	
Ourverts	000.40	

Catch Basins Truck Equipment Rental (Summer) Signs Common Repair	1,024.00 231.33 173.92	
		9,544.87
Snow Removal Expenses:		
Expense of Snow Dumping Ramp Truck Equipment Rental (Snow) Salt and Chloride Chains	.70 1,253.72 1,688.09 549.59	
		3,492.10
Maintenance Supplies & Expens	es:	
Miscellaneous Supplies Gas and Oil Tires Small Tools Small Parts for Equipment Gas Pumps Rags	407.56 3,201.89 2,042.05 208.96 300.15 9.51 98.07	
		6,268.19
Large Equipment Repairs		
& Expenses: 1963 Hough 1966 Dodge Truck 1964 Dodge Truck 1956 Hough 1957 Sidewalk Tractor 1967 Dodge Dump Truck 1964 Grader Road Drag 1957 Civil Defense Chevrolet 1956 Sweeper	775.86 106.34 109.48 590.80 374.53 323.84 780.20 2.62 78.25 270.02	

1952 Snow Loader	410.15	
1965 International Truck	761.04	
		4,583.13
		2,000
New Equipment:	200.00	
Pusher Frame	390.00	
New Radio	175.00	
1967 Dodge Dump Truck	4,777.00	
		X 0.40.00
		5,342.00
MOM A T	-	ecc =0.4.17
TOTAL		\$66,594.17
INCOME: See Comparative State	ement:	
TOWN LABOR:		
Henry Kelley	5.00	
Pleasant Valley Cemetery Assoc.	21.00	
George Gilman	12.50	
Ruby Sargent	6.25	
Sherburn Ramsay	21.75	
Tenney Mt. Inc.	285.00	
Andrew Tkack	43.75	
Henry Fracher	12.50	
Annie Dustin	15.00	
Wayne Knight	6.25	
Fausty's Diner	12.50	
Edward St. Clair	12.00	
Miriam Keniston	75.30	
Harold Day	8.00	
State of New Hampshire	120.00	
Ivanetta Morrison	3.00	
A. M. Rand	6.25	
William Barrett	50.00	
William Green	25.00	
George Lacourse	12.50	
Donald Campbell	5.00	
Ayer Ins. Agency	9.98	
Frederick LaFontaine	63.10	
Richard Bruce	15.00	
Lester Mitchell	11.95	
Plymouth Village Fire District	16.15	
_		

State of New Hampshire: Salting and Sanding Gas Tax T. R. A.	1,925.35 1,298.78 1,960.30		
1. 10. 11.			5,184.43
Miscellaneous Income:			0,101.10
Sale of Batteries Workmen's Compensation	2.50 252.00		
Town of Wentworth	109.50		
Refund—Blue Cross and Ins.	45.68		
METER CREDITS			409.68 3,065.68
		•	
		\$	9,534.52

PARKING METER ACCOUNT

Receipts for 1967	\$12,367.00
EXPENDITURES	
Transferred to Highway Dept. Transferred to Police Dept. Transferred to Parking Meter Expenses	3,065.68 8,599.81 701.51
	\$12 367 00

PLYMOUTH POLICE DEPARTMENT BREAK-DOWN OF COURT OFFENSES FOR THE YEAR 1967

Minor in Possession	66
Drunk	30
Derisive Words	8
Disorderly Conduct	7
Procuring	7
Obstructing an Officer	6
Malicious Damage	4
Shoplifting	4
Disobeying Officer	4
Assault	4
Larceny	2
Throwing Rubbish	2
Excessive Noise	2
Displaying Fireworks	2
Breaking and Entering	1
Petty Larceny	1
Brawl	1
Vagrancy	1
TOTAL	152

POLICE DEPARTMENT—PLYMOUTH, N. H. BREAK-DOWN OF COURT OFFENSES FOR YEAR 1967

Motor Vehicle Violations:	
Speeding	75
Illegal Parking	33
Solid Line	32
Stop Sign	24
Driving While Intoxicated	12
Overnight Parking	9
One-Way	9 8 8 7
Operating to Endanger	8
Tires	7
Allowing unlicensed to operate	5 6 5
Failure to display plates	6
Uninspected vehicle	5
Red Light	4
Operating without lights	6
Misuse of plates	4
Conduct after accident	3
No license on person	3
Obstructing Private Way	4 3 3 2 2 2 2 2 2 2 2 2 2 2
Driving after Revocation	2
Failure to Yield	2
Reckless Driving	2
Unregistered Vehicle	2
Obstructing Traffic	2
Operating without Financial Respons.	2
Operating without corrective lens	2
Operating without protective goggles	2
Overheight	. 2
Loaded gun in vehicle	1
Windshield Obstruction	1
Failure to keep right	1
Following too closely	1
Passing on hill	1
Unattended vehicle	1
TOTAL	271

PLYMOUTH FIRE DEPARTMENT REPORT

This year we have had a chance to see several changes in the Fire Department, such as the addition of two more trucks, more equipment, a full time dispatcher and permanent Fire Chief, making a total of four permanent firemen, giving the town 24-hour a day coverage.

We acquired a 1000 gallon tank truck to be built into a truck for forest fire fighting. This truck will also be used to carry water for any rural fire fighting problem we may have when it is completed. The truck was made available to us by the N. H. State Dept. of Resources and Development at no cost other than insurance and routine maintenance.

The new Seagraves Aerial was delivered in the middle of November and the factory representative stayed a week to instruct the men in its use.

We are continuing our training on this unit whenever it is possible and we have already found it very useful at chimney fires.

The old 1935 Ford Ladder truck was put up for bid when we received the Aerial and Ralph Bean of Waterville having the highest bid bought it.

The Plymouth State College executive staff have been very cooperative having had an access drive built to the high rise dormitories so that the Aerial can be used with no question on these buildings.

They are also in the process of installing stand pipes in these two buildings. This will make a fireman's work easier if we have to fight a fire in the buildings.

Firemen are now having two meetings a month the year round; this will give the men another training session each month throughout the winter.

In April we hope to start another course in firefighting and proper use of equipment under the State Financed Training Program. This will be a refresher course for some and new to the new members.

Our fire report for 1967 was 72 calls as follows:

- 4 Structural Fires
- 9 Chimney Fires
- 2 Out of town calls
- 2 Mutual Aid calls
- 13 False Alarms
 - 8 Car Fires
 - 6 Flooded oil burners
- 21 Misc. calls

Miscellaneous calls are classified as gas spills, smoke investigations, accidents, sprinkler alarms, etc.

Respectively submitted,

GUY ANDREWS
Fire Chief

FIRE DEPARTMENT INVENTORY

1929 Maxim Engine No. 1	\$ 1,000.00
1936 Ford Forestry Truck	1,500.00
1949 Mack Engine No. 2	4,000.00
1953 Ford Pickup and Generator	1,000.00
1964 Maxim Engine No. 4	15,000.00
1968 Seagraves Ladder No. 1	42,600.00
1961 Chevrolet Tanker on loan	
from the Forest Service	1,500.00
1 Kohler Auxiliary Generator	
for the Station	800.00
Forest Fire equipment	
(hand tools and pumps)	1,000.00
• • •	
	\$68,400.00
	•

TOWN OF PLYMOUTH — FIRE TRUCK ACCOUNT

Receipts

On deposit, January 1, 1967	
in Plymouth Guar. Sav. Bank	\$30,318.75
Interest to April 1, 1967	720.05
Interest to December 8, 1967	775.95
Sale of old truck	600.00
Received from Fire Department	185.25
Long Term Note - Pemi. Nat'l Bank	10,000.00
	\$42,600.00

Payments

Timmons Metal Products Co., New ladder truck Balance	\$42,600.00 000.00
	\$42,600.00

REPORT OF THE OVERSEER OF THE POOR

For the Year Ending December 31, 1967

Paid out for Town Poor as Per Vouchers

\$1,338.06

ARTHUR L. CARPENTER, JR.

Overseer of the Poor

PROPERTY OWNED BY TOWN OF PLYMOUTH 1967 Appropriations

Highway Department:		
Tool House \$		1,000.00
Tar Sprayer and Kettle		100.00
Road Machine Pull Grader		100.00
Electric Welder		200.00
Small Tools		200.00
Snow Plows		400.00
Sanders		400.00
Trailer at Dump		300.00
Steamer		300.00
1956 Hough Payloader		3,000.00
1963 Hough Payloader		15,000.00
1953 Snow Loader		1,000.00
1957 Oliver Sidewalk Tractor & Plow		500.00
1963 Grader		15,000.00
1956 Elgin Street Sweeper		3,000.00
1965 International Truck		3,500.00
1957 Chevrolet Sedan		100.00
1966 Dodge Truck		2,000.00
1967 Dodge Truck		7,300.00
9	3	53,400.00
Selectmen's Offices:		-
4 Royal Typewriters	3	250.00
Burroughs Adding Machine		100.00
Todd Checkwriter		50.00
Furniture		700.00
1 Remington Rand Calculator		500.00
(co-owned with Water & Sewer Dept.))	
1 Underwood-Olivetti Adding Machine		175.00
1 Tax Form File		50.00
Uniform Commercial Code System		400.00
Addressograph & Graphotype		1,000.00
(co-owned with Water & Sewer Dept.))	
2 Air Conditioners		200.00
1 Duplicator		200.00
	\$	3,625.00

Fire Department:		
1967 Seagrave Ladder Truck	\$	42,600.00
1931 Maxim Fire Truck		1,000.00
1949 Mack Fire Truck		5,000.00
1964 Maxim Fire Truck		15,000.00
1953 Ford Pickup with Auxiliary Electric Generator		1,000.00
Electric Generator		1,000.00
	\$	64,600.00
Police Department:		
1 Coin Counter	\$	20.00
1 Coin Cart	Ψ	10.00
1 Halicrafter Radio		25.00
2 Desks		25.00
1 Two-way Radio (State Police Frequenc	v)	
1 Small Steel File Cabinet	<i>J</i>)	20.00
3 Standard File Cabinets		175.00
1 Storage Cabinet		45.00
1 Emergency Kit		10.00
1 Speed Timer		100.00
3 Two-way Radios (Interdepartmental)		400.00
1 Base Station		400.00
3 Walkie Talkies (Interdepartmental)		400.00
2 Typewriters		50.00
1 Camera (Polaroid)		75.00
1 1967 Dodge Cruiser		2,000.00
1 Public Address System		125.00
2 Fire Extinguishers		20.00
2 Riot Guns		100.00
1 Tranquilizer Gun & Accessories		
(for animals)		200.00
1 Tape Recorder		75.00
1 Finger Print Kit		40.00
Office Furniture		150.00
*	;	4,715.00

Real Estate - Town Owned:

Airport Land, South Side	\$ 3,500.00
Airport Land, North Side	1,500.00
Winter Street Park	500.00
Fox Pond Area	33,700.00
Highland Street Lot	2,950.00
Whitney Lot (Rear Batchelder St.)	270.00
	\$ 42,420.00

REPORT OF PLYMOUTH DISTRICT COURT Plymouth, New Hampshire As of December 31, 1967

RECEIPTS:		
Fines and Bail	\$16,710.54	
Refunds from State of N. H.	149.83	
Writs	5.80	
Small Claims Collections	137.74	
TOTAL RECEIPTS	\$17,003.91	
PAYMENTS:		
Fines paid State of N. H.	\$ 4,182.00	
Fines paid Town of Plymouth	8,104.33	
Bail refunded	2,031.54	
Bail to Superior Court	1,800.00	
Court forms	205.63	
Stamps	25.00	
Supplies	152.39	
New Hampshire Statutes	68.00	
Witness fees	229.32	
Bad check	15.00	
Bond for Clerk	10.00	
Small Claims remitted	138.15	
Blood test	15.00	
Dues	5.00	
Bank Service charges	10.55	
Miscellaneous	12.00	
TOTAL PAYMENTS	\$17,003.91	

REPORT OF THE LIBRARY TRUSTEES

Year Ending December 31, 1967

RECEIPTS

Cash on Hand January 1, 1967 Town of Plymouth	\$6,648.00	\$ 163.99
Book Fines	328.36	
Friends of Plymouth Library	250.00	
Gifts:		
In Memory of		
Leon Huntress \$15.00		
Young Ladies		
Library Asso. 400.00		
Greater Books		
Foundation Collection 77.00		
Misc. Gifts for Books 14.00		
	2000	
70.1	506.00	
Endowments:		
George Clark Fund \$234.85	222 22	
Helen Clark Fund 55.50	290.35	0.000.51
		8,022.71
TOTAL RECEIPTS		\$8,186.70

DISBURSEMENTS

Salaries:		
Alice Dickinson	\$2,415.00	
Barbara Nims	1,872.00	
William Tuttle	600.00	
Substitutes	88.75	
Travel exp., Meetings, etc.	27.00	
Fuel	236.66	
Electricity	196.19	
Telephone	126.60	
Insurance	212.00	
Bank Service charges	5.99	
Supplies, Misc. Expense	474.93	
Equipment	124.43	
Books and Subscriptions	1,643.61	
Water and Sewer	42.00	
TOTAL DISBURSEMENTS		\$8,065.16
Cash on Hand December 31,	1967	121.54
		\$8,186.70

PLYMOUTH PUBLIC LIBRARY ANNUAL REPORT — 1967

A program of varied activities has marked the year.

The Friends of the Plymouth Public Library group has sponsored a production of "Peter and the Wolf" by the Charles St. Players of Boston; provided window box plantings and interior decorations at Thanksgiving and Christmas; provided or helped with refreshments for various activities. They have held five meetings at the library.

The Junior Great Books discussion group met at the Library on Tuesday afternoons during the Fall semester under the leadership of Mrs. Barbara Whitwell and Mrs. Helen Soanes. Young people from sixth through ninth grades attended.

Fourteen story hours conducted by Mrs. Charlotte Noyes and Mrs. Cynthia Faust, for children from kindergarten through the third grade, were scheduled on Saturday afternoons for an hour before opening time.

The Headstart class of small children visited us twice during the summer for an introduction to the library and a story or two. A kindergarten class visited us in the Fall.

The Librarian was invited by the professor, Dr. Stearns, to give a talk to each of the two Plymouth State College classes in children's literature. She enjoyed a discussion with the students about ways in which teachers and librarians together can serve the children.

Thirty children through the eighth grade participated in the summer reading program under the direction of our assistant librarian. Prizes were given to those who read the most books at a party held at the end of the summer.

Special exhibits on books on "Contemporary Art" and "Freedom of the Mind" were borrowed from the Bookmobile and displayed. Other timely and seasonal collections from our own library were exhibited.

Our program at 3:45 on alternate Fridays continued on Station WPNH throughout the year except through the summer months. It included a tape of one of the Junior Great Books discussions; tapes of the High School prize-speaking contest winners; talks on topics of general interest to the community by people competent to give them. A committee of the Friends of the Plymouth Library also helped in this area. We are indeed grateful to all those who assisted in this way. Your librarian also gave some talks on topics to acquaint listeners with the services of the library.

The Young Ladies Library Association, in addition to keeping the building in repair, contributed \$150 to the book fund and financed refreshments for story hours and the summer reading program party.

A high school girl, Sue Connors, contributed 21 work hours during the summer without compensation. Several other friends have given time to work on the picture collection and assist at the times of the Bookmobile visits.

Our thanks are due to all these kind and helpful people.

Our library has been host to two meetings of the Advisory Council of the North Country District of the Statewide Library Improvement Organization, and two book-buying meetings for our area. The assistant librarian entertained, as our guest, one of our

legislative representatives at the "Legislator's Luncheon" sponsored by the N. H. Library Association. The librarian has attended three professional meetings and the annual dinner meeting of the North Country section of the Friends of N. H. Libraries.

The year has seen an increase of the use of adult fiction books by 158. Other categories decreased by 679 books. The growth and increased use of school libraries probably explains this. The result is beginning to be seen in the use by more adults of the reference service available. We are pleased to report that more people are coming to us for information of all sorts. We are answering such questions as these over the phone: What is the speed of light? Who said "To thine own self be True?"

Respectfully submitted,

ALICE B. DICKINSON, Librarian

PLYMOUTH PUBLIC LIBRARY

Annual Report 1967

Books on hand Jan. 1, 1967 Added by purchase - adult - children	229 98	8,668
Added by gift - adult - children	327 85 2	
Total added in 1967	87	414
Discarded - adult - children	110 31	9,082
		141
Books on hand Dec. 31, 1967 Worn-out books replaced by gift		8,941 10
Books loaned Adult Children Magazines	10,609 8,765 1,914	
		21,198
Pictures loaned Records loaned		71 38

PLYMOUTH PUBLIC LIBRARY

Annual Report

1967

Requests sent to State Library Books received in answer to requests Books borrowed from Bookmobile Borrowing members 1966 adults 1967 new adults Transferred from child	231 283 4,038 1,412 203 11
Withdrawn Total new adults 1966 children 1967 new children Transferred to adult Total new children	214 101 113 661 57 11 46
Grand total membership	2,232

1967 REPORT OF THE PLYMOUTH CIVIL DEFENSE UNIT ACTIVITIES

I was very happy to have been appointed as your Town Civil Defense Director and was also happy to have been given as much support as I got.

This type of activity is always looked upon as a place to spend money and the service is never used. I will agree that it costs money to have this unit and my first duty was to submit a budget to the Selectmen and then the Budget Committee for rework, if necessary, then approval. As you all know the budget was approved at Town Meeting and I then embarked on the task of picking a team of men who would give their time, without compensation to a program and an endeavor that may never be used. I found such a group of men and sent for and received, equipment for this team and proceeded to have these men look like professional, working men; which they do. Then classes were set up for their training and with the kind help of some of our fine professional men in Town my team started on the road to becoming and are still becoming, through continuous training a very highly trained and efficient team. They will be standing by to take charge of evacuation, communication, running the shelters, fighting floods and any and all disasters, natural or unnatural that may arise. These men are willing and able to do just this and will remain at this position in the event they are needed. When you see one or more of these men in their uniforms working with the regular police, (more of their training) it will make them feel much better if you gave them a vote of thanks.

Equipment for such a team and program is very costly, and to supplement our budget monies, my men proceeded to raise money through two events that we undertook this past year. We were able to raise

more funds and we bought more equipment and by this time next year, all things going as planned, we will be completely outfitted.

I want to thank all the Towns' folks that supported our programs and if it hadn't been for them, our program would not have gone as it has in such a short period of time. I also want to thank team members listed below for their continued support.

Niels Nielsen Henry Boyce Francis Fellows Eugene Morton Douglas Dreghorn Thomas Goulart Richard Burrows Horace Morse Robert Keeney Keith Cochran Howard Minnon Earl Young Brian Parris

I will continue to serve in this capacity as Director and will give Plymouth the best Civil Defense Team in the State.

Respectfully submitted,

Allen K. MacNeil, Director

Plymouth, N. H. Civil Defense Unit

PLYMOUTH PARK AND RECREATION COMMISSION FINANCIAL REPORT For the Year Ending December 31, 1967

RECEIPTS

Balance on Hand January 1, 1967 Town of Plymouth	\$ 2,213.06 9,931.00
· · · · · · · · · · · · · · · · · · ·	•
Canteen	1,227.17
Gifts	200.00
Ski Program	56.00
Refunds	17.51
Loan	1,723.48
	\$15,368.22

PAYMEN	NTS
Wages	\$ 6,138.69
Utilities	314.07
Insurance	84.30
Office Supplies	51.24
Professional Memberships	45.55
Conference and mileage	27.89
Park supplies, maintenance a	nd
repairs	268.99
Truck expenses	110.90
Special programs	1,172.11
Capital expenditures	107.95
Sport Equipment	281.97
Loan repaid	1,723.48
Bank service charges	9.83
	\$ 10,336.97
Balance on Hand December	31, 1967 5,031.25

A bequest of \$1,000.00 received in 1966 from the estate of Persis Brown for Fox Pond is on deposit in Plymouth Guaranty Savings Bank.

\$ 15,368.22

PLYMOUTH PARK AND RECREATION COMMISSION REPORT OF THE PARK AND RECREATION DIRECTOR

I was appointed as the second Director of Parks and Recreation of Plymouth on December 1, 1967. Jerry Kozusko, the first director resigned early last fall and is continuing in the field of recreation in Pennsylvania. It gives me great pleasure to submit

this annual report to you.

The various recreation programs sponsored by this department have generally gone very well this past year. These programs are: Senior High Canteen, Playground, Swimming, Ice-skating, Baseball, Skiing at Tenney Mt., Adult Volleyball and Basketball. It is to be remembered that as time goes by with your support to these programs we will be able to make available more and more activities, so that all townspeople will find a greater interest in part or all of our overall program. Because of your support in the past we now hope to be able to initiate programs in badminton, touch football, tennis, and hockey in the new future.

Last fall the Charlie Brown Hangout was organized, and it has been quite successful thus far. This is a program for high school teen-agers in which they can enjoy all the facilities of the usual type of recreation room, such as pool, ping-pong, small table games, etc. While this organization is not sponsored by this department it is part of my job to help in this effort to involve the high school

students in worthwhile activities.

The members of the Park and Recreation Commission and I wish to thank all of you who gave of your time and efforts to our programs this past year. We will appreciate your continued support and suggestions as to how our department can serve you better in the year to come.

Respectfully submitted, David H. Blake Park and Recreation Director

INFORMATION BOOTH REPORT

January 22, 1968

Board of Selectmen Town of Plymouth Plymouth, N. H.

Gentlemen,

The Information Booth was opened June 24, 1967 and closed September 3, 1967.

Miss Hazel Downing was in attendance daily from 9:00 A. M. to 12:00 noon, 1:00 P. M. to 5 P. M. and Sundays from 1:00 to 5:00 P: M.

She serviced 5,535 cars carrying 23,148 people. There was a decrease of 17 cars from the previous year but an increase of 4,577 people indicating that much larger parties were traveling.

The booth continues to prove its worth and necessity by servicing tourist routing them, guiding them to places to eat and secure overnight accommodations in addition to aid them in their shopping needs.

The entire appropriation was paid directly to Miss Downing as part of her salary.

The Chamber of Commerce wishes to thank the people of Plymouth for their support of the booth.

Respectfully submitted, Clarence H. Jones, Secretary

PLYMOUTH AIRPORT

INCOME

Balance January 1, 1967 Tie Down Fees Plowing State Funds Rent of Airport Town Appropriation	\$ $52.38 \\ 200.00 \\ 62.25 \\ 43.75 \\ 70.00 \\ 200.00$
	\$ 628.38
PAYMENTS	
Chester Hinkson - Plowing White Mt. Power Co. Town Plowing Mowing Cutting Brush Misc. Expenses	\$ 83.00 38.25 15.75 30.00 135.10 31.11
Balance December 31, 1967	\$ 333.21 295.17
	\$ 628.38

HENRY FRACHER
Airport Manager

ANNUAL REPORT TO THE TOWN OF PLYMOUTH

-1967

It was at the very end of June that we received a grant of \$9500 through the New Hampshire Department of Health and Welfare. Committees which had been organized previously and had plans in readiness swung into action immediately.

An office at 47 Main Street was rented, furnished and equipped. A nurse and office clerk were hired and contractual agreements were negotiated for the services of two therapists. The agency opened its doors July 17th.

We were fortunate to secure the services of Mrs. Dorothy Westberg, R.N., as our Nurse-Director. She was formerly a Director of Nurses at Sceva Speare Memorial Hospital and is a life-long resident of this area. She has the personal friendship as well as the respect and confidence of her patients and the Medical Doctors under whose orders she performs her duties.

The agency was able to contract for the services of Mrs. Henrietta White, Physical Therapist, and Miss Minnie Witham, Occupational Therapist. For the first time rehabilitative treatments have been made available to the people of this area right in their own homes without trips to distant rehabilitation centers.

Effective July 19th the agency was officially recognized as being qualified to care for Medicare patients.

As residents of the area have become accustomed to having a visiting nurse available, requests for services have increased. During the month of December, Mrs. Westberg made 178 visits (61 in Ply-

mouth); and during the Flu outbreak in January, she sometimes made as many as 10 visits in a single day.

It is to relieve this heavy work-load on Mrs. Westberg that the agency is looking for a part-time nurse who will become a full-time member of the staff as future situations demand.

The Agency Board of Directors and Staff hope that they will continue to be of increasing service to the people of the area by helping them to care for sick ones in their homes.

Respectfully submitted,

MADELEINE VAN HAGEN,

Representative of Plymouth on Board of Directors

REPORT OF THE TREASURER TRUST FUNDS OF PLYMOUTH, N. H.

RECEIPTS

RECEIPTS	
Balance on Hand, January 1, 1	.967:
Check Book Balance Dec. receipts deposited 1-3-67 Cash on Hand	\$1,254.49 297.38 1.71
	\$ 1,553.58
Care of Lots	847.00
Opening Graves	2,319.00
Grading Foundations	83.00
Lime, Loam, Grass Seed, Etc.	49.00
Sale of Lots	172.00
Sale of Grave	50.00
Town of Plymouth	300.00
Liners	145.00
Refund from Plymouth Water Department	26.50
Miscellaneous	2.00
Withdrawn from the Invested I Plymouth Guaranty Savings I purpose of buying Shares	
of a Mutual Company	16,082.90
1,	20,076.40
Dividends:	
Broadstreet Investing Corporation	200.90
Whitehall Fund, Inc.	144.73
Fidelity Fund, Inc.	465.06

Puritan Fund, Inc.	521.01
New England Fund	195.32
George Putnam Fund of	
Boston	399.36
Canadian Fund	51.20
Nation-Wide Securities Co., Inc.	126.54
National Investors Corporation	82.55
Eaton & Howard Balanced Fund	278.08
	-

2,464.75

Total Receipts

\$ 24,094.73

TRUST FUNDS OF PLYMOUTH, N. H.

Payments

	Paid	478.04	614.00	1,491.22	111.17	49.71	49.71	18.00	32.98	11.47	222.20 \$ 2,999.70
neld	Income	0.00 \$	0.00	212.20	10.00	0.00	0.00	0.00	0.00	0.00	222.20 \$
Withheld	Social Security	\$ 21.96 \$ 6.60	28.25	78.19	5.58	2.29	2.29	0.00	1.52		147.21 \$
	Earned	\$ 500.00 150.00	642.25	1,781.61	126.75	52.00	52.00	18.00	34.50	12.00	\$ 3,369.11 \$
	Salaries:	George H. Tobey, Superintendent Gloria C. Tobey, Clerk to Superintendent Labor:	George H. Tobey	Clayton N. Evans	Rene Lapoint	Harvey Stewart	Aural Chasson	Robert Clay	Edna Flanders	Gloria C. Tobey	

215.40 281.05	230.04	15.00	353.01	45.00	60.50	30.00
Other Payments: Gasoline and Other Supplies Lime, loam, grass seed, etc.	Repairs to equipment Office Supplies	Plymouth Water Dept. water charge Flowers: by contract	New Equipment and Tools Insurance	Liners Garage rental	Snow removal at Cemetery Mutual Funds Purchased	Refunds: Eva Brunt Plymouth Guaranty Savings Bank

	₩	1
Miscellaneous: Pemigewasset National Bank: vault safe rental State of New Hampshire: List of Legal Investments Lawn Mower rentals: George Tobey Robert Clay Additional Social Security	Total Payments Check Book balance, Dec. 31, 1967	
0.0		

5.00 3.00 12.00 6.00 .26

TRUST FUNDS OF PLYMOUTH, N. H. INVESTMENTS

Beginning of the Year 1967						End of Year	Year
No. of Description of Investment Shares	Balance	Capital Gains Invested	No. 0) Share	No. of Cost Shares Per Share	Proceeds from Sales	Gains or No. of Losses Shares from Sales	of Bal- res lance
632 Eaton & Howard Bal. Fund 1,011 Fidelity Fund, Inc. 832 Geo. Putnam Fund of Boston 1,150 Puritan Fund, Inc. 464 Nation-Wide Sec. Co., Inc. 353 Whitehall Fund, Inc. 410 Broad St. Invest. Corp. 514 New England Fund	\$ 5,820.76 9,797.75 7,900.65 8,449.31 5,495.81 5,233.76 6,807.09	\$ 311.36 454.78 149.58 296.31 433.80	28 39 14 21 30	\$11.12 11.66 10.68 14.11 14.46		660 1,011 832 1,189 478 374 440 514	\$ 6,132.12 7,900.65 8,904.09 5,645.39 7,240.89 6,090.90
5,366 New Investments:	\$55,596.03	\$1,645.83	132	\$62.03		5,498	\$57,241.86
1/3 256 Canadian Fund, Inc. 3/16 635 National Investors Corp.	\$ 4,994.56 4,997.45	\$ 178.55 217.00	10 28	\$17.855		266	\$ 5,173.11 5,214.45
	\$ 9,992.01	\$ 395.55	38	\$25.605		929	\$10,388.56

TRUST FUNDS OF PLYMOUTH, N. H. Plymouth Guaranty Savings Bank Invested Funds: Book 30580

Beginning of the Year 1967						
Invested Funds	Balance	New Funds	Capital Bank Gains Interest	Bank $nterest$	Sale of Shares	
	\$8,399.22	\$4,063.66 2,282.50	\$3,253.44 134.81	174.10 121.87	908.02 1,880.46	
Withdrawn		6,346.16 6,346.16	3,388.25	295.97 257.59	2,788.48	Balance at
				38.38	2,788.48	- End of Year 2,826.86
	TRU	TRUST FUNDS OF PLYMOUTH, N. H. Plymouth Guaranty Savings Bank General Account: Book 30713	OF PLYN aranty Sa	TOUTH, N vings Bank	. H.	
Beginning of the Year 1967	Balance	Sale Sale of of Lots Graves	Sale of Graves	Bank Interest	Dividends	Balance at End of the Year

2,246.09

112.64

81.09

\$12.50

250.00

\$1,789.86

AUDITORS' REPORT

As prescribed by law, we have examined the books and records maintained by the Selectmen, Town Treasurer, Town Clerk, Trustees of Trust Funds, Treasurer of the Library Trustees, Treasurer of the Park and Recreation Commission, Justice of the District Court, and Tax Collector.

The records of the individual receipts were found to be correctly cast and properly vouched. We have verified cash balances and reconciled bank statements for such officials as have town business accounts.

We have examined the securities in the Trust Funds. We have inspected the surety bonds of the Town Treasurer, Tax Collector, Town Clerk, Trustees of the Town Trust Funds, Road Agent, Chief of Police, Town Secretary and Clerk of the District Court.

SAMUEL H. DREGHORN EDITH R. SMITH

Auditors

REPORT OF FOREST FIRE WARDEN AND DISTRICT CHIEF

After several successive years of drought, the rains of 1967 came as a welcome change. Our record of the past fire season is good. Our thanks to all who contributed to achieve this good record. Continued improvement in the matter of accurate, prompt detection and rapid effective suppression action can help to maintain this good, worthwhile record even though we do not have an abundance of rain as in the fire season of 1967.

It will help if we follow these simple suggestions:

- 1. No burning of debris and waste between the hours of 9:00 A. M. and 5:00 P. M. and then only with a written permit from the Forest Fire Warden.
 - 2. Take debris and waste to the town dump.
 - 3. Maintain a clean, safe dump.
 - 4. Keep matches away from young children.
- 5. Be sure matches and smoking material are dead out when we discard them.
 - 6. Set good example for others in fire prevention.

NUMBER OF FIRES & ACRES BURNED IN 1967

	Fires	Acres
State	408	520
District	34	$12\frac{1}{8}$
Town	4	$3\frac{3}{4}$

District Chief, Hubert C. Hartwell, Jr. Warden, Glenn L. Williams

Births Registered in the Town of Plymouth, N. H., for the Year Ending December 31, 1967

Date of Birth			Sex, Cond				stre			
19	f Birth 1967	Name of Child (If any)	Female S'brn Ghild	Name of Father		Maiden Name of Mother	If Residence of Parents	of Father	Birthplace of Father	Birthplace of Mother
			Male, I.iv. or No. of Color				ToloD			
Jan 22		Irene Michelle	F L IW	W James A L	Laauwe R	Roberta E Thompson W Plymouth	son W Plymouth		Hackensack N J	Plymouth
Jan 6		Guy Bradley Jr	MILIW	W Guy Bradley	7 Torsey	Bradley Torsey Betty Lucy Merrill		Press operator	Laconia	Holderness
Jan 15		Casey Craig	M	John D Durgin	E	r reda Avery	W Plymouth		Woodsville	Woodsville
Jan 20				Wilbur E. Coffee	for	Sandra A Butler	WPlymouth		Plymouth	Plymouth
Feb 1		Jill Marie	FL IW.	John J Donnelly		Ann Marie Miller			Chicago Ill	Plymouth
Feb 5		Donald Lawrence	M L 6 W I	David D Th	norne Sr N	Thorne Sr Marcia A Woodward			~	Augusta Me
Feb 25		Heidi Ann	F L 1W	Tommy G	Tompkine J	G Tompkins Judy Ann Adams			Madison Wis	Lebanon
Mar 23		Christopher Wayne	M, L/ 1/W/	W Carroll W	Hanson L	Linda Susan Kelley	ey		Littleton	Woodsville
Mar 25		David James	M L IW	W James Alan Davis		Mary Ellen Clark				Laconia
Apr 11		Elizabeth Hope	F L 3 W	W Ernest L Bennett		Carolyn G Dickinson			Groveland N Y	Hornell N Y
Apr 28		Reginald Anselm	M L 7 W	W Lawrence	rassa	Theresa B Chabot	W Plymouth		Cascade	Berlin
May 12		Cheryl Ellen	F L 2 W	Peter Pinc		¥.	ard W Plymouth		Colebrook	Laconia
June 9		Timothy Lee	M L IW	Robert L					Plymouth	
June 22		Harald Kenneth Jr	M L IW	M	u.	Mary C Geismer	W Plymouth		74	Port Arthur Tex
July 13		Elisabeth Jean	7.	M F			W Plymouth	Accountant	Pittsburg Fa	New York IN I
July 12		Missouri Emerson	TIME TO TAKE	W Oscar E. J	Jones L	Logn W Woir	W Dlymouth		Thornton	Teconia
		Kaymond Calvin er	4 10	Dishard To	Tought Mouroon		W I Iyinouch		Concord	No Concord Vt
July 28		Ctenhen Denid	MIT 9 W	Dovid C	itzor		WIPlymouth		Portland Me	East Orange N J
Tune 4		Randall Paul Richards M	1 1	4 W Hollis R Hall	4				Keene	Mariaville Me
June 10		Michael Scott	'n	1 W Richard J	vers	Ann Emilie Congdon	don W Plymouth	Student	Lancaster	Lancaster
Sept 9		Darren Lee	MIL I'W'I	. 7	Wescott	Casandra Milette	W.Plymouth	Laborer-Student	Keene	Woodsville
Sept 19		Wendy	FL IW Garrett		20	Linda C Dyer	W Plymouth	Student	Paterson N J	Dover

BIRTHS (Continued)

The state of the s	The state of the s					The state of the s				
Oct 4	David Foster	M L 6 W	Wm F	Batchelder	Elizabeth	Hayward	Elizabeth Hayward W Plymouth	Attorney	Holderness	Montpelier Vt
Oct 5	Michael Leonard	M L 4 W	Leonard	A Newell	Cynthia A	Babcock	W Plymouth	Forester	Detroit Mich	Detroit Mich
Oct 29		M L 5 W	Gerritt	M L 5 W Gerritt J Farina	June L E	3rooks	June L Brooks W Plymouth	Sheet Metal	Meredith	Quincy Mass
Nov 1	Scott Chandler	M L 3 W	Boyd M	M L 3 W Boyd M MacDonald	AnnMarie Howes	Howes	W Plymouth	Tree Surgeon	Plymouth	Lincoln Me
Nov 1	Stephen Richard	M L 4 W	Clarence	E Coursey	Betty Jun	Betty June Wilson	W Plymouth	Salesman	Plymouth	Exeter
Nov 14	c	F L 4 W	Stephen	W Smith	Dorothy L Merris	Merris	WPIymouth	Self-Employed	Chicago Ill	Bluffs III
Nov 15		F L 2W	Douglas	A Faretra	Patricia Hubbard	Tubbard	W Plymouth	Dept. Head	Concord	Hartland Me
Nov 15		F L 5W	Leon L	Turmelle	Helen L Heineman	Heineman	W Plymouth	Mill-Worker	Holderness	Roxbury Mass
Nov 20	е	F L 2 W	Clifton	R Moody	Carol A Puffer		W Plymouth	Maintenance Man	Plymouth	Brisbane Aust
Nov 30		FL 4W	Stuart	A Sherburne	Barbara A	1 Sullivan	Barbara A Sullivan W Plymouth	Foreman	Concord	Concord
Nov 9		M I 3 W	George 7	Ray	Doris L	Sorel	Doris L Sorel W Plymouth	Attorney	Plymouth	Holyoke Mass
Nov 28		M L 7 Y	Vivian	So-Sing-Loy	Gwendolin	B McGie	Gwendolin B McGie Y Plymouth	Clerk	British Guiana	British Guiana
Dec 11		M L 4W	David M	Adams	Catherine	MacDonald	Catherine MacDonald W Plymouth	Store Clerk	Plymouth	Plymouth
Dec 19	Margaret Ann	F L 1W	Peter J	F L 1 W Peter J Lacombe	Joyce L Towle		W Plymouth	Carpenter	Berlin	Bridgeport Conn
Dec 13	Karen Lynne	F L 1W	Charles	W Bowie	Susan M Lieberg	Lieberg	W Plymouth	Spec. Writer	Portsmouth	Harlem N Y
Dec 13	Allyson J	F L 1W	Richard	1 W Richard J Feinstein	Lynne S Rothman		WPlymouth	College Instructor	New York City N Y New York City N Y	New York City N Y

Marriages Registered in the Town of Plymouth, N. H. for the Year Ending December 31, 1967

	_							
Date—1967 Place of of Groom Each at time and Bride of Marriage			د ه	of Groom	Place of Birth of Each	Names of Parents Pr	Birthplace of H portional Parents H portson	Name Residence and official station of person by whom married
				oloJ Age			miT	
Moultonboro Edwin A Wakefield Moultonboro	Edwin A	Moultonboro		20 W Const	Laconia	Arthur A Wakefield N H	1 Kennet	1 Kenneth Smith Sr
Priscilla J Cheney Plymouth		Plymouth		19 W Student	Littleton	Walter A Cheney N H	1 Moultonboro	foultonboro
Ashland Paul Edw Bilodeau Ashland	Paul Edw Bilodeau Ashland	Ashland		26 W Lift opr	Plymouth	Theodore P Bilodeau N H	1 Thomas Savage	Savage
Sandra C Inkell Plymouth		Plymouth		20 W Mill emp	Plymouth		Catholic Plymouth	Catholic Priest lymouth
Plymouth Ronald A Paquette Plymouth	Ronald A Paquette Plymouth	Plymouth		21 W Mill worker	Plymouth	zz	1 Bayard	1 Bayard Hancock
Marguerite Moulton Plymouth	Marguerite Moulton Plymouth	Plymouth		20 W Factory worker Rumney	Rumney	ns Iton	Clergyman	rman h
Ashland Barry Lee Wescott Plymouth		Plymouth		22 W Student	Keene	Dora A Clark Merle Wescott	1 Thomas Pryor	Pryor
Casandra M Millette Flymouth	Casandra M Millette Flymouth	Flymouth		20 W Student	Woodsville	ZZ:	Justice	Justice of Feace shland
Plymouth Darrel Dean Sodren Minneapolis Minn 21 W Navy	Darrel Dean Sodren Minneapolis Mi	Minneapolis Mi	ū	21 W Navy	Minneapolis Minn	right		Kenneth R Boyden
Susan A MacDonald Plymouth		Plymouth		21 W Secretary	Laconia	dabel Pearson Wisconsin Alan P MacDonald Vt	in Clergyman	an Ah
Rumney Joseph Harry Gray Plymouth	Joseph Harry Gray Plymouth	Plymouth		20 W Tire shop	Lowell Mass	Arline Kimball Me Joseph E Gray Mass	1 Andrew	Andrew L Peters
Charlotte E Piper Campton		Campton		22 W Sprague Elec	Elec Plymouth	Amanda Henderson Mass Andrew S Kimball N H Alice E Whittemore N H	Clergyman 2 Rumney	/man

2 Thomas Pryor Justice of Peace	2 Ashland	1 Kenneth R Boyden Clergyman	1 Plymouth	1 Charlotte Straw Justice of Peace	2.Meredith	3 Frank II Gross Clergyman	1 Plymouth	1 Norman W Gibbs		2 Frank H Gross Clergyman	$\begin{vmatrix} 3 P y mouth \\ \end{vmatrix}$	1'John L Mitman Clergyman	1 Lebanon	Kenneth R Boyden Clergyman	1 Plymouth
Bernard G King N H Lucille M Hamm N H		James C Havlock Maine Marjorie Phinney Maine	Roy Barlow Vermont Ardvs Wilcox Vermont	r Jr Iton	Robert Henderson Canada Cleo G Tuttle Maine	ne	Arthur L Howlett N H Sylvia K Hammell Vt	Guy C Jaquith N H Winifred E Brown N H	Robert L Keeney Massachusetts Jeannette F Harvey N H	Alton T Russell Maine Bertha Calderwood Maine	Alvin C Brainerd N H Roxie Stillings N H	N Fauver N H Hofstra N J	Donald M Taber Mass Betty Lewis N H	Robert P Cass N H Margaret S Jenness N H	Howard K Hutchins N H Beatrice M Wilkie N H
	Plymouth John A	Concord James	Barton Vt Roy Barlow	Laconia (Carroll Jean V		Warren Milton	Lebanon Arthur Sylvia	Plymouth Guy C		Warren Me Alton 7	Plymouth Alvin C	Hanover Alfred Bertha	Hanover Donald M Ta	Plymouth Robert Margare	Plymouth Howard Beatrice
30 W Factory worker Meredith	35 W Inspector P	25 W Const worker C	20 W Prac nurse B	18 W Student L	24 W Social worker Minneapolis Min	31 W Mechanic W	24 W Tester Le	25 W Construction Pl	21 W Shipping clerk Laconia	57 W Laborer W.	57 W Reg nurse Pl	19 W Student Hs	18 W Student H2	20 W Construction Pl.	22 W I P C PI.
Ashland	Plymouth	Plymouth	Rumney	Anhland	Plymouth	Plymouth	Plymouth	Rumney	Plymouth	Plymouth	Plymouth	Plymouth	Lebanon	Bridgewater	Plymouth
Wayne George King Ashland	Gladys Lucetta Sears Plymouth	Paul F Havlock	Norma J Barlow	Carroll I Ober III	Gayle C Henderson Plymouth	Milton E Greene	Theresa J Howlett	Douglas A Jaquith Rumney	Julie Harvey Keeney Plymouth	Alton R Russell	Doris Irene Sheltry Plymouth	Peter H Fauver	Maryann Taber	Robt Peter Cass Jr Bridgewater	Barbara J Hutchins Plymouth
Ashland		Plymouth		Meredith		Plymouth		Glencliff		Plymouth		Hanover		Plymouth	
Mar 3		Mar 11		Mar 18		May 12		May 27		June 17		June 17	:	July 16	

July 29	Plymouth	Edwin	Edwin Wm Heal	Plymouth	uth	22 W Ga	rarage ow	owner Laconia	conia	Edwin L Heal	7 Heal Haskell	Maine N H	I Frank H Gross
		Diane 1	Diane Ellen Howes Plymouth	res Plym	outh	20 W At home	home	Br	Brockton Mass	Forrest Olive E	Forrest C Howes	Mass Maine	1 Plymouth
July 28	Bristol	Harry .	Harry Alfred Frye Bristol	ye Brist	7	27 W Te	Feacher	Z	Nashua	Alfred F Frye Ruth E Scott	Frye	H	1 Joseph W Bradley Clergyman
		Doris P	Doris P Roberts	Plymouth	owth	26 W Teacher	acher	益	Everett Mass	Frederick Evelyn I	Frederick E Roberts Mass	Frederick E Roberts Mass	1 Bristol
Aug 6	Hinsdale	Richard	Richard T Somerset Plymouth	rset Plym	outh	28 W Fin	Finance mgr		S Berwick Me	Roland	Roland J Somerset Maine Juliette A Demers N H	Maine N H	2 Gerald Hawkes
		Cherryl	Cherryl Ann Rice	e Hinsdale	ale	21 W CI	Clerk	W.	Waverly N Y	Arthur W Rice		H >	1 Hinsdale
Aug 19	Bristol	Wm Ro	Wm Robert Barrett Plymouth	ett Plym	owth	48 W Pr	Professor	FIC	Florence S C	Frances William Mary J	E Foenm R Barrett Queen	Kentucky Kentucky	2 Richard W Clancy Justice of Peace
		Nancy	Nancy W Benning Concord	ng Conc	rd	22 W Student	dent	3	Concord	Charles	A Benning	Lithuania N H	1 Bristol
Aug 19	Plymouth	Sidney	Sidney L Howlett	Plymouth	outh	22 W Ri	Rigrer	Ca	Canaan	Arthur L Sylvia K	Arthur L Howlett Sylvia K Hammel	H Z H	Harold Henderson Justice of Peace
		Marion	Marion L Beckley	Plymouth	outh	22 W W	Waitress	La	Laconia	Willard	Willard H Beckley	Vt N H	1 Campton
July 29	Rumney	Wyatt 1	Wyatt Wm Brown	Rumney	ley	20 W Ap	Apprent eng		Woodsville	Earland	Earland V Brown Hildegarde Gould	Mass N H	
		Mary J	Mary J-A Sweeney Plymouth	ey Plym	outh	20 W Off	20 W Office clerk		Plymouth	Thomas C Eda M	Thomas C Sweeney Sr Wars	Mars N H	1 Ossining N Y
Aug 26	Plymouth	Bruce W	W Yeaton	Concord	rd	26 W Student	ldent	Pit	Pittsfield	Bernard Fether I	Bernard J Yeaton Fether M Sanborn	田田	1 Frank H Gross Clergyman
		Susan F	E Pugh	Plymouth	uth	20 W Te	Co serv	rep Ch	20 W Tel Co serv rep Chicago Ill	Robert C	C Pugh Blanchard	Illinois Illinois	1 Plymouth
Aug 27	Plymouth	David I	David Harold Blake Plymouth	ake Plymo	uth	23 W Tre	23 W Tree worker		New Bedford Mass		Blake Pierce	Vermont Mass	1 Frank H Gross
		Cynthia	Cynthia Jane Elliott Plymouth	iott Plyme	outh	21 W H8	Hairdresser		Hanover	Henry D Eleanor	Elliott Ramsay	HHZ	Clergyman 1 Plymouth

TTI OF MINT	repron	David	David Whittier Farr Flymouth	Farr		AT MARIE OF		DOSCOIL MASS	Tolonalu C z ari		1 A A A
						-			nall	Maine	Everett A Gassett
		Judith 1	Judith Ann Gibbs		Plymouth	20 W Waitress		Plymouth		H Z	Justice of Peace
				_					Faye G Ingram	HZ	1 Hebron
Sont 1 S	Salem	Herman	Herman J Esninola Salem	Solonia	Salem	43 W Plumbing		Lawrence Mass	Enzileno Espinola	Portugal	
				3		-			Mary C Piexhote	Unknown	2 John H Lamprey
		Judith 1	Judith Helen Aver		Plymouth	25 W Beautician		Plymouth	_		Justice of Peace
									Marjorie E Chabot	Mass	1 Salem
A110 21 P	Plymouth	Dennis	Hardin	Plant	Dennis Hardin Plant Holderness	23 W Student	5	Clifton Tenn		HZ	
		2		2					_	Tenn	1 Albert W Snow
		Jean DeWitt	eWitt.	-	Plymouth	21 W Nurse	PI	Plymouth	itt	Vermont	Epis Priest
									_	Maine	1 Durham
Sant o Pl	Plymouth	John R	John Roland Cloud Plymouth	Hond E	Nymouth	28 W Police	Z	N Woodstock	Edward C Cloud	一	
									Gertrude Bellerose	HZ	1 Eayard Hancock
		Lauralee	Lauralee Willard		Beebe River	23 W Clerk	2	Manchester	Hollis S Willard	Canada	Clergyman
		The same				_			Alice W MacFarlane Vermont	Vermont	1 Plymouth
Sont o	Plymonth	Harold	Harold E. Olson		Bristol	26 W Supervisor	_	Independence Iowa	Norman G Olson	Wisconsin	_
			10000						Iva I Kress	Iowa	1 Bayard Hancock
		Dehorsh	Deborah I Hodgleins Plymouth	Tring	Jymonth	21 W Student	M	Winthrop Mass	Willard H Hodgkins Mass	Mass	Clergyman
				San Andrews				•	Helen A Kershaw	Mass	1 Plymouth
Con+ 18 W	West Rumney Harold G Patterson Rumney	Harold	G Patte	nosu.		21 W Maintenance		Plymouth	Horace G Patterson N H	HZ	
	test reassisted		1					,	Mary G Gould	Maine	1 Marion J Creger
		Sandra	Sandra J. Prescott		Plymouth	18 W Secretary		Plymouth		HZ	Clergyman
									u.	HZ	1 Plainfield
	Plymouth	Ronald	Ronald M Bovce		Thornton	21 W Mill worker		Plymouth		HZ	
Sept to			. ()						ar	HZ	1 Kenneth R Boyden
		Rosella	Rosella M Pittsley		Plymonth	17 W'At home		Franklin		Mass	Clergyman
		1100011	-						zn.		1 Plymouth
Cont 30 P	Plymouth	Wm Le	Wm Lewis Veasev		Meredith	27 W Technician		Meredith	Lewis W Veasey	— Н Z	
	7								Gladys Sargent	HZ	1 Kenneth R Boyden
		Betty-Jo	Bettv-Joyce Lamott Plymouth	nott I		25 W Seamstress		Plymouth	Evan C Lamott	H	Clergyman
									Helen L Fogg	HZ	3 Plymouth

Oct 7	Plymouth	Howell V I	ivingston	Howell V Livingston Anaheim Calif	28 W Postman	Knoxville Tenn	Howell Livingston	Tenn	Thomas Savage
		Marilyn F Goodrich Plymouth	Goodrich	Plymouth	22 WAt home	Boston Mass		N H Canada	Catholic Priest
Oct 11	Plymouth	Wm Edward Corliss Alexandria	d Corliss	Alexandria	25 W Machinist	Franklin	Leo L Corliss Elsie M Pecknam	N H N I	2 Kenneth R Boyden
		Victoria J Lamott Plymouth	Lamott	Plymouth	20 W At home	Plymouth	Evan C Lamott	HH	Clergyman 2 Plymouth
Oct 15	Plymouth	Albert Lee Clogston Plymouth	Clogston	Plymouth	21 W Laborer	Plymouth	Albert W Clogston Ruth E Smith	HHZZ	 1 Clarence H Jones
-		Bonnie L Brosseau Plymouth	Brosseau	Plymouth	18 W At home	Plymouth	Louis A Sleeper Alma A Whitehead	HH	Justice of Peace
Oct 21	Plymouth	Donald W Wiggett Plymouth	Wiggett	Plymouth	31 W Produce clerk Plymouth	Plymouth	Willard F Wiggett Frances W Stiles		Anselm Morrison
		Mary M Hayes	layes	Holderness	22 WAt home	Plymouth		Mass	Catholic Priest
Oct 21	Milford	Paul Edw Snook Jr Plymouth	snook Jr	Plymouth	22 W Student	Portsmouth	Paul E Snook Sr Frances R Rand	HH	1 George B Higgins
		Theresa J Stitham Milford	Stitham	Milford	20 W Student	Nashua		HH	Clergyman 1 Dover Del
Oct 27	Warren	Peter B Thompson Plymouth	hompson	Plymouth	20 W Navy	Plymouth	H	HH	 1 Kenneth R Boyden
		Marcia Alessandrini Plymouth	sandrini	Plymouth	16 W Student	Plymouth	Bernard' Alessandrini Vermont Marion E Oliver N H	Vermont N H	Clergyman
Nov 18	Plymouth	Steven D	D Rodimon Plymouth	Plymouth	20 W Laborer	Boston Mass	Eldon F Rodimon June A Tremblay	N H Mass	 1 Bayard Hancock
		Victoria L Andrews Plymouth	Andrews	Plymouth	21 W Waitress	Plymouth	Philip J Andrews Mass Amanda J Simoneau N H	Mass N H	Clergyman
Dec 2	Concord	Philip R Andrews Plymouth	Andrews	Plymouth	22 W Truck driver	Plymouth	Philip Andrews Amanda Simoneau	Mass Canada	Marjorie B Foote
		Elaine Huntoon	toon	Penacook	21 W At home	Nyack N Y	Arthur Park Elizabeth deHaro	N Y Mass	Justice of Peace

		1 Harry R Flad Clergyman 1 Woodstock
	Edward J Fitzmorris Maine	Doris Brown Raymond A Holbrook Vermont Phyllis E. Holbrook N H
	Plymouth	Plymouth
	[19 W Air Force	19 W Student
	Dec 9 W Inornton David E Fitzmorris Plymouth	Evelyn F Holbrook Thornton
	David E	Evelyn
ATT ON	w Inornton	1.
0	Sec 3	10 17

Deaths Registered in the Town of Plymouth, N. H. for the Year Ending December 31, 1967


	o o					las	rthy		Labosiere	air	ner				wcombe		su		c	8.4		بر		
	Maiden Name of Mother		Marsha Elkins	EIIIS	rue	Jeanette Douglas	Edith Noseworthy	wn		Henrietta Belair	Julliette Skinner	Lary	Ryan	Evans	Josephine Newcombe	Wall	Gammons	Sarah Haynes	Arvenia Mullin	Andrews	Goodall	Ruderick		Ethel Crowell
	Maid	_	Marsh	Lottie Ellis	Lura True	Jeanet	Edith	Unknown	Josephine	Henrie	Julliett	Eunice Lary	Nellie	Alma Evans	Joseph		Adele	Sarah	Arvenia	Emma	Elma	Mary		Ethel
	ather		ø,	£.	L.	ore	Ollain		mers	rey				rgent	Alexander A Ramsay	an	ayhew	ıse	bert	u	B Eastman	teiger	:	118
	Name of Father		Cayes	Messer	hidder.	Frank Dinsmore	mith	wn	Benjamin Demers	Jeffrey Romprey	Hines	Viggett	Horne	Charles R Sargent	der A	James Grennan	Clifford H Mayhew	Jonathan Chase	Oscar S Lambert	Lockli	H B	Benno Weinsteiger	5	Crowe
	Name		Nathan	Daniel	Oliver	Frank	Ora Smith	fire'n Unknown	Benjan	Jeffrey	Orin Glines	Fred Wiggett	John Horne	Charles	Alexan	James	Clifford	Jonath		David Locklin	Richard	Benno	-	Harold Crowell
	Occupation		vife	nan	wire.	vire	n	fire'n	wife	ın	viife	do ou	vife	ď		orker		vife	viife	polish'	kpr	vife	y dpt	vife
-	Single,mar.w O		F W W Housewife	AV Godsman	nonse	F W WHOUSewife	Forema	Boiler	F W W Housewife	Yardma	F W W Housewife	Telepho	F W M Housewife	Tel. re	Nurse	Woodw	Student	F W W Housewife	F W M Housewife	Stone		F W M Housewife	Highwa	F W M Housewife
-	Sex,Cond Male,Female Color	FW	F W W	TY TY	T W W Housewife	T W IN	M W M Foreman	M W Boiler	F W W	M W W Yardman	FWW	F M STelephone	FWM	M W M Tel. rep	F W W Nurse	M W M Woodworker	MWS	FWW	FWM	M W M Stone polish'	F W W Hotel	FWM	M W M Highway	FWM
-	Birth					1 0		Vt	Q Can	-									/a					SS
	of B		ţЪ				lm l			u	다.	Me	ille M	ess		Masi		g Pa	M	ald Vt	u	wn Pa		y Mass
	Place of		89 Plymouth	82 Sutton	66 Groton	73 Hudson	55 Stockholm	86 Essex Jct	Sutton	76 Campton	Sandwic	58 Bethel Me	73 Somerville Mass	73 Holderness	76 Pike	70 Melrose Mass	17 Plymouth	97 Pittsburg	48 Justice W	75 Northfield	75 Jefferson	71 Pottstown	60 Beverly	55 Roxbury
	Age in years	179	83	× 5 7 8	9 6	200	0 rc	86	ne 93	92	ee 82	70 00	73	73	92	7.0		97	48					
	and Surname Deceased	Kirkoran	ie	Messer	Matava	Durgin	I. Smith	Ackerson	Josephine Lafontaine 93 Sutton P	Romprey	A Beardslee 85 Sandwich	پہ	Merrill	Sargent	R Сhаве	Grennan	Jas Mayhew	Jewell	L Crowell	H Locklin	Carpenter	Hammond	A Hayes	Regina Pike
	Section 1		~		> 1	ر م	2		ine]	P Re		Vigget	2	В	×						臼	•	AI	Regin
	Name of	Alice S	Emma	Eben F	Lillian	Gladys	Arthur	Rodney	Joseph	Peter P	Julliette	Ina Wiggett	Grace	Leslie	Minnie	James	Michael	Ellen L	Belvia	Malcolm	Sarah	Anna M	Joseph	Alice
	Place of Death	Mass			don													nway					83	
	e of	Winthrop	Concord	Plymouth	New London	Plymouth	Hanover	aconia	Laconia	Plymouth	Plymouth	Plymouth	Plymouth	Plymouth	Plymouth	Jakeport	Plymouth	North Conway	Plymouth	Plymouth	Plymouth	Plymouth	Holderness	Plymouth
		Win	Con	Ply	New	Plyl	Han	[,ac	Lac	Plyr	Plyı	Plyn	Ply	Ply	Plyn	Lak	Ply	Nor	Ply	Plyl	Ply	Ply	Hol	Ply
	Date of Death																					A		
	of 15	8	9 1	10		1 27	7 -	9	23			r 31	2 1	r 9	r 12	r 5	r 14	r 18	25	r 25	r 26	r 28	r 30	y 11
1	Dat	Jan	Jan	Jan	Jan	Jan	Feb	Feb	Feb	Feb	Feb	Mar	Mar	Mar	Mar	Apr	Apr	Apr	Apr	Apr	Apr	Apr	Apr	May

DEATHS (Continued)

i e	su			1
Margaret McLaren Minnie Carr Dora Clement Sarah Clement Esther Hartwell	Unknown Laura Ellen Perkins Jennie Daye Beatrice Wilkie Sarah Wood Unknown Ada Getchell	Martha Swinden Hannah Peach Lydia Watson Jane McNamara May L Melendy Minnie Adams Jessie M Stevens	Sarah Rich Eliza? Lucy Willoughby Hattie Sawyer Sarah Morse	Unknown Margie Dearborn Doris A Landon Ida May Cayes Harriett Hobart Charlotte Grass
Wade Hunt Bolton Geaman J. Day	un ns grill	Robt E Bannister James K Corey True W Rand Michael O'Donnell Edward J Nelson Edward A Rand Willard E Huntress	mpronie iott nith en etcher	Levie Wood Unknown Martin Merrill Oscar E Jones Frank H Smith George W Gore Calvin T Hatch
F W S Hairdresser M W M Foreman M W M Supt F W M Housewife M W M Unemployed F W M Payroll clk	M W M Gauger M W M Repairman B M W D Parts clerk F W M Store Mgr F W W Housewife	F W W Housewife F W W Housewife M W M Ret postm er M W M Laborer M W M Trucking M W M Trucking M W M Retired	pr nd	F W W Indusewife Y M W I Inspector F W W S Infant F W W Unknown F W W Tourist B M W W Farmer
35 Plymouth 61 Manchester 67 Landaff 70 Laconia 88 Haverhill 62 New York	z	68 Sidney Australia 91 Newbury Ctr Vt 79 Marshfield Vt 76 Lancaster 68 Campton 69 Meredith	55 Italy 91 Maple Grove Que 79 Rumney 84Woodstock 90 Greensboro Vt	or N
Wade ick B Hunt C Bolton S Caverhill Freeman Day Marie Homer	: McFarland B H Eastman I F Bolster Seen B Sharp W Pettengill Foster	Elsie Swinden Eliza Jane Eastman 91 Newbury Glea Lewis Rand 79 Marshfield Hubert F O'Donnell 76 Lancaster Carl A Nelson 68 Campton Wilfred Adams Rand 78 N Adams Leon M Huntress 69 Meredith	le McBride Bell Elliott W Smith S Allen Fletcher	Geo F Massie 77 N York (Brite F M Woods 76/Thornton M Emerson Jones 2mo Laconia Hazel Mae Buckman 70/Plymouth Eliza G Foster 89/W Plymo Geo Alfred Hatch 97/Frederict
er	sss r	Tanover Plymouth Plymouth Plymouth Plymouth Plymouth Plymouth	_	Concord Plymouth Medford Mass Plymouth Concord Plymouth Plymouth
Apr 27 Apr 29 May 13 May 19 May 20 May 20	May 23 May 25 May 25 June 11 June 17 June 27 June 30	July 3 July 13 July 15 July 15 July 27 Aug 13 Aug 23		Sept 10 Sept 13 Sept 20 Oct 1 Oct 11 Oct 16 'ct 23

DEATHS (Continued)

Oct 17 Oct 26 Nov 21 Nov 21 Nov 24 Nov 24	Meredith Plymouth Haverhill Plymouth Boscawen Plymouth Plymouth	Gertrude R. Francis 81 Rockland Maine F W W Sales mgr Ababel C Whitchead 80 Woburn Mass F W W Housewife 79 Groton Reginald Edw Cayes 62 Plymouth Susana Swett 88 Baltimore Md F W M Housewife 57 Andover Mass M W M Housewife 67 Andover Mass F W M M Housewife 67 Lord Bartlett 67 Roburn Mass F W M M Housewife 67 Lord Bartlett 67 Roburn Mass F W M M Housewife 67 Lord Bartlett 67 Roburn Mass F W M M Housewife 67 Lord Bartlett 67 Roburn Mass F W M M Housewife 67 Lord Bartlett 67 Roburn Mass F W M M Housewife 67 Lord Bartlett 67 Roburn Mass F W M M Housewife 67 Lord Bartlett 67 Roburn Mass F W M M Housewife 67 Lord Bartlett 67 Roburn Mass F W M M Housewife 67 Roburn M M M M M M M M M M M M M M M M M M M	th Mass Ir Mas	F W W Sales mgr F W W Housewife F W D Housewife M W D Carpenter F W W Housewife M W M Prop	William L Roxes Sarah Sherman Charles E Clark Harriett Leathe Joseph Poitrois Unknown Edward N Cayes Harriett L Dexter Wm Klingenberger Delphine Schoel Nathaniel J Bartlett Anne Ward Poole Charles Clark Hattie Leathe	Sarah Sherman Harriett Leathe Unknown Harriett L Dexter Delphine Schoel Anne Ward Poole Hattie Leathe
Sec 7		Flora MacPherson 75 Brae 1	El Can	F W W Housewire	Archibald MacCallum	Elizabeth Henry
Dec 21		Vernon G Kelly 55 Laconia	7	M W M Supt PSC	George E Kelly	Ethelyn G Goodwin
Dec 28		Elizabeth Gaffney 74 Stratfo	rd	F W M Housewife	Albert Willaker	Bennett
Dec 28		Clayton Griffin 80 Canada		M W M Custodian	Alphonse Griffin	Abbie Davis



Annual Report PLYMOUTH FIRE DISTRICT

THE PERSONAL PROPERTY OF THE PERSONAL PROPERTY

INDEX

Warrant
Report of Treasurer, Sewer Department 6
Report of Treasurer, Water Department 8
Report of Sewer Department Proposed Sewage System
Report of Fire District Well Testing Account
Water Work Report 14
Sewer Dept. Work Report
Auditors' Report

THE STATE OF NEW HAMPSHIRE

To the Inhabitants of Plymouth Village Fire District Qualified To Vote In District Affairs:

You are hereby notified to meet at the Guy E. Speare Auditorium on Thursday, the 14th day of March, next, at 7:30 o'clock in the afternoon to act on the following subjects:

- ARTICLE 1. To choose a Moderator for the ensuing year.
- ARTICLE 2. To choose a Clerk for the ensuing year.
- ARTICLE 3 To choose a Treasurer for the ensuing year.
- ARTICLE 4. To choose one District Commissioner for the ensuing three years.
- ARTICLE 5. To choose Auditors for the ensuing year.
- ARTICLE 6. To see what sum of money the District will vote to raise for fire protection for the ensuing year. (Hydrant rental).
- ARTICLE 7. To see if the District will vote to authorize the Commissioners to borrow such sums of money as may be necessary to pay debts of the District and to give notes therefore, countersigned by the District Treasurer.
- ARTICLE 8. In the event that further design or financing is required with respect to construction of the District's sewage disposal treatment system and collection system in Ward Hill area, to see what sum the District will vote to appropriate for constructing said municipal sewage disposal and treatment system, including sewerage, interceptors, pumping stations, treatment works, and such other related facilities including the entire Ward Hill collection system,

and inclusive of land acquisition, easements and rights of way, as are required, and to determine whether such sums will be raised by borrowing under the Municipal Finance Act or otherwise, and pass any vote or votes relating thereto.

ARTICLE 9. To transact any other business that may legally come before said meeting.

Given under our hands and seals this 28th day of February, in the year of our Lord nineteen hundred and sixty-eight.

/s/ WARREN BLAKE (Seal)

/s/ GROVER DOLLOFF (Seal)

/s/ JOHN NOSEWORTHY (Seal)

Commissioners

A true copy. Attest:

WARREN BLAKE GROVER DOLLOFF JOHN NOSEWORTHY

Commissioners

PLYMOUTH VILLAGE FIRE DISTRICT Report of Treasurer—Sewer Department

For the Year Ending December 31, 1967

Cash on hand January 1, 1967		\$ 263.55
INCOME:		
Sewer Assessments Well Testing Account Treatment Construction Acct. Savings Account Interest Savings Account	2,000.00 8,050.00 521.40 11.72	17,727.64
		10,583.12
TOTAL INCOME:	_	28,574.31
Uncollected Sewer Accounts		54.17
		28,628.48
PAYMENTS: Mains and Manholes: Superintendent Labor: Mains Manholes Supplies and Expenses: Mains Manholes Equipment Repairs: Mains Manholes Mains Manholes	268.86 52.02 57.11 21.25 5.85 27.74 333.95 18.97	
Equipment —	4.30	
		790.05
Structures and Lagoon: Superintendent Labor:	84.58	
Lagoon	103.02	

Supplies and Expenses:		
Lagoon	3.25	
Equipment	.98	
		191.83
Other Expenses:		
Salaries of District Officers	550.00	
Auditors	24.00	
Moderator	12.00	
Salaries of Clerks	1,050.00	
Office Rent and Expenses	206.92	
Other General Expenses	132.49	
Insurance	134.90	
Printing	64.30	
Shop Expenses	59.84	
Garage Expenses	354.27	
Interest	1,273.01	
Loans:	1,210.01	
Water Department	5,000.00	
vv aver Beparement		
		8,861.73
Fixed Assets:		
Manholes	311.07	
Bonds Paid	4,100.00	
Notes Paid	8,637.73	
Other Equipment	3,258.00	
Other Equipment	0,200.00	
		16,306.80
TOTAL PAYMENTS		26,150.41
Cash on hand Dec. 31, 1967	2,423.90	
Uncollected Sewer Accounts	54.17	
Chesiletta Sevel Hecodilis	04.11	
		2,478.07
		\$28,628.48

PLYMOUTH VILLAGE FIRE DISTRICT

Report of the Treasurer - Water Dept.

For the Fiscal Year Ending December 31, 1967

Cash on hand January 1, 1967 Petty Cash on hand January 1, INCOME:	1967	$1,379.61 \\ 25.00$
Water Rents		50,863.56
New Services	200.00	00,000.00
Outside Labor and Materials	2,060.50	
Junk Sold	31.00	
Savings Account	817.70	
~~~~~~~~~~~~~~~~~~~~~~~~~~~~~~~~~~~~~~		
		3,109.20
Town of Plymouth—Hydrants	10,300.00	,
Interest Savings Account	18.38	
Plymouth Sewer Dept.—Note	5,000.00	
Pemigewasset National Bank—		
Note	10,000.00	
New Land—Note	5,594.20	
		30,912.58
	_	86,289.95
TOTAL INCOME:		
Uncollected Water Accounts	186.34	
Uncollected Misc. Accounts	189.30	
		375.64
	_	
		86,665.59

### PAYMENTS:

W	ater	Suppl	v Exp	enses:
		~ CAL	J F	

Superintendent	2,162.87	
Labor: Source of Supply Pumping Station Purification Miscellaneous	356.04 921.01 17.50 46.09	
Supplies and Expenses: Gravity System Pumping Station Purification System Power Purchased	78.15 150.49 3,329.51 5,450.85	
Repairs: Water Supply Structures & Equip. Rumping Station Structures and	4,056.43	
Pumping Station Structures and Equipment	329.02	
Purification System Structures and Equipment	190.23	
		17,088.19
Distribution Expenses: Superintendent	5,283.69	17,088.19
	5,283.69 2,886.34 225.20	17,088.19
Superintendent  Labor: Distribution	2,886.34	17,088.19
Superintendent  Labor:    Distribution    Meters  Supplies and Expenses:	2,886.34 225.20	9,679.71

650.00 13.00 26.00 1,050.00 730.40 1,034.40 431.10 64.31 335.82 605.68 3,010.99	
5,594.20 553.89 5,036.66 11,581.55 273.60 152.62 410.86 899.81 514.31 20,000.00 5,306.03	7,951.70 \$50,323.53
	\$85,043.13
1,221.82 25.00 186.34 189.30	1,622.46 \$86,665.59
	13.00 26.00 1,050.00 730.40 1,034.40 431.10 64.31 335.82 605.68 3,010.99 5,594.20 553.89 5,036.66 11,581.55 273.60 152.62 410.86 899.81 514.31 20,000.00 5,306.03 

### PLYMOUTH VILLAGE FIRE DISTRICT SEWER DEPARTMENT

### Special Account for Proposed System and Treatment Plant

### RECEIPTS

Cash on hand January 1, 1967 Notes:	\$ 481.01
Plymouth Sewer Department	8,050.00
Bond Anticipation Note: National Shawmut Bank Plymouth Village Fire District	100,027.08
Bond Issue	571,740.21
	\$680,298.30
PAYMENTS	
Batchelder & Murphy:	
Legal Services	5,644.43
Pemigewasset National Bank: Interest	280.19
Pemigewasset National Bank:	200.13
Principal	11,800.00
National Shawmut Bank: Interest	559.72
National Shawmut Bank:	555.12
Principal	100,000.00
National Shawmut Bank:	1.07
Bank Service Charges National Shawmut Bank:	1.07
Bond Issue Expenses	2,015.04
Telephone Expenses	.90
Record Print—Printing	28.98
Travel Expenses:  Commissioners and Superintendent  Plymouth Sawar Department:	128.95
Plymouth Sewer Department: Loan Repayment	8,050.00
Check Books	10.70
	<u></u>
	\$128,519.98

Cash on Hand Pemigewasset	
National Bank 12-31-67	80,597.83
Cash on hand National	
Shawmut Bank 12-31-67	29,981.99
U. S. Treasury Bills held in Safekeeping	
Account National Shawmut	
Bank 12-31-67	441,198.50
	2
	\$680,298.30

### PLYMOUTH VILLAGE FIRE DISTRICT Well Testing Account

### Total Costs of

### INCOME

Cash on hand January 1, 1967 State of New Hampshire	\$1,998.76 1,270.68
	\$3,269.44
PAYMENTS	
D. L. Maher Co. Plymouth Sewer Dept.	\$ 1,269.44 2,000.00
	\$3,269.44

### PLYMOUTH VILLAGE FIRE DISTRICT

### **Total Costs of**

### Well Testing Account

### INCOME

State of New Hampshire	\$21,013.70
Plymouth Sewer Dept.	3,300.00
Plymouth Water Dept.	4,795.05

\$29,108.75

### **PAYMENTS**

D. L. Maher Co.	17,271.15
Express Charges	36.54
Miscellaneous	14.24
New England Telephone	17.45
Whitman & Howard, Inc.	3,674.32
Plymouth Water Dept.	
(Payment of Loan)	4,795.05
Plymouth Sewer Dept.	
(Payment of Loan)	3,300.00

\$29,108.75

### PLYMOUTH VILLAGE FIRE DISTRICT —WATER DEPARTMENT

### 1967 Work Report

New Water Service Lines Installed	9
New Water Meters Installed	7
Old Water Service Lines Replaced	3
Service Lines Repaired	2
Old Water Meters Replaced	14
Meters Junked	2
Meters Checked	42
New Water Mains Installed 154 feet of pipes of all sizes installed in 1967	
Main Water Lines Repaired	11
Hydrants Repaired	22
Hydrants Replaced	2
Hydrants Moved	1
Frozen Meters	4
Frozen Mains	
Frozen Hydrants	3
Frozen Services	

### PLYMOUTH VILLAGE FIRE DIST.—Sewer Dept.

### 1967 Work Report

New Connections to Sewers	4
Sewer Manholes Rebuilt	6
New Sewer Manholes Installed	$\overline{1}$
Sewers Repaired or Cleaned	28
New Sewer Lines Installed	

The old Pump installed in 1949 was replaced with a 600 G.P.M. Turbine Pump. An addition was built on the Lower Pump house and the old gas engine that ran the old Pump was replaced with a 85 K.W. Generator, which will run all controls, lights, heat, treatment house and either pumping unit. This makes the Lower Pumping Complex for the first time completely self-sustained.

This work should meet our water requirements at the Lower Pumping Station for as far as we can foresee.

The Upper Pumping Station was equipped with a 15 K. W. Generator, which makes this Station completely self-sustained.

An 8" line was run by Plymouth State College to the new Field House in Holderness and has two fire hydrants located on their property.

The algae and bacteria gave us considerable trouble in the summer of 1967. This can be brought in by birds, ducks or even in rainfall and the sun and warm water then makes it grow. The only way to remedy this is to cover the reservoir, which may have to be done in the near future to insure a good supply of pure water without chlorination.

### **AUDITORS' REPORT**

We have audited the cash books of the Treasurer of the Plymouth Village Fire District for the year ending December 31, 1967, and have found the entries to have been correctly cast and properly vouched.

We have examined the surety bonds of the Treasurer and Secretary of the District.

We have burned fifteen (15) Water Dept. Bonds numbered 208-222, inclusive, and five (5) Water Dept. Bonds numbered 61-65, inclusive, totalling \$20,000.00.

We have burned the following coupons:

Five (5) numbered 238-242, inclusive, totalling \$50.00—October 1966.

Ninety-three (93) numbered 208-300, inclusive, totalling \$930.00—April 1967.

Five (5) numbered 61-65, inclusive, totalling \$56.25—May 1967.

SAMUEL H. DREGHORN EDITH R. SMITH

January 21, 1968

Auditors

### Annual Report Eighty-Third TOWN SCHOOL DISTRICT



### EIGHTY-THIRD ANNUAL REPORT TOWN SCHOOL DISTRICT

Table of Contents	
School District Officers	1
Warrant from March 9, 1967	5
EXECUTIVE REPORTS	
Superintendent of Schools	3
Principal of High School 13	3
Sports Financial Statement 18	5
Principal of Elementary School 17	7
Adopted School Calendar 18	3
School Nurse Report 19	9
FINANCIAL REPORTS	
School District Treasurer	
July 1, 1965—June 30, 1966 23	L
Auditors' Certificate 22	2
School Lunch Program 27	7
Balance Sheet 28	3
District Budget 30	)

### SCHOOL DISTRICT OFFICERS

Moderator

LEON M. HUNTRESS (deceased 8-23-67)

Clerk and Treasurer
JOSEPHINE B. LARGENT

School Board

PHYLLIS SUTHERLAND, Chairman

DONALD B. WHITESELL, D.D.S.

JOHN C. FOLEY

Auditors
SAMUEL DREGHORN
LEON M. HUNTRESS
(deceased 8-23-67)

Truant Officer

RAYMOND E. WELCH, Jr.

Superintendent of Schools

M. WAYNE BOWIE

### THE STATE OF NEW HAMPSHIRE

To the inhabitants of the School District in the Town of Plymouth Qualified to vote in District Affairs:

You are hereby notified to meet at the Guy E. Speare Auditorium in said District on the seventh day of March, 1968, at eight o'clock in the afternoon, to act upon the following subjects:

- Article 1. To choose a Moderator for the ensuing year.
  - Article 2. To choose a Clerk for the ensuing year.
- Article 3. To choose a member of the School Board for the ensuing three years.
- Article 4. To choose a Treasurer for the ensuing year.
- Article 5. To hear the reports of Agents, Auditors and Committees or Officers chosen, and pass any vote relative thereto.
- Article 6. To choose Agents, Auditors and Committees in relation to any subject embraced in this warrant.
- Article 7. To see if the District will raise and appropriate the sum of Five Hundred Thirty-Nine Thousand Three Hundred Thirty-Five Dollars and Twenty-Nine Cents (\$539,335.29) for the support of schools, and for the payment of statutory obligations of the District, and to authorize the application against said appropriation of such sums as are estimated to be received from State Foundation Aid Fund together

with other income; the School Board to certify to the Selectmen the balance between the estimated revenue and the appropriation which leaves an estimated balance of Two Hundred Forty-One Thousand One Hundred Fifty-Three Dollars and Twenty-Three Cents (\$241,153.23) to be raised by taxes by the town.

Article 8. To see if the District will vote to authorize the School Board to make Application for and to accept on behalf of the District any and all grants or offers for educational purposes which may now or hereafter be forthcoming from the State of New Hampshire and/or the United States.

Article 9. To see if the District will establish a contingency fund to meet the cost of unanticipated expense which may arise during the year in an amount not exceeding One Thousand Dollars (\$1,000.00), all in accordance with Revised Statutes Annotated 198:4-b.

Article 10. Shall the School District accept the provisions of New Hampshire Revised Statutes Annotated Chapter 195-A (as amended) providing for the establishment of an Area School located in Plymouth to serve Grades 9-12 from the School Districts of Wentworth and Plymouth, which Area Plan presently includes the School Districts of Campton, Holderness, Rumney and Plymouth, in accordance with the Plan on file with the School District Clerk.

Article 11. To hear reports of the School Board and School District legal counsel concerning negotiations for the Coffin property as school building site and pass any vote or votes relating thereto.

Article 12. To hear reports from the School Board and School Building Committees concerning progress of Planning and financing the proposed new school facilities and to pass any vote or votes relating thereto.

Article 13. To see what sums the School District will appropriate for acquiring land and for constructing and originally equipping and furnishing school facilities to serve the pupils from the district in Grades K-8 and the pupils from the district and the other members of the Plymouth Area Plan in grades 9-12; to determine whether such facilities shall be financed by borrowing and by using the sums received or to be received from the state as payment for the district's present school facilities, or in any other manner; to take any action with respect to the district's capital reserve fund which may be necessary or desirable in connection with financing the said facilities; and to pass any other votes relating thereto.

Article 14. To see if the School District will vote to authorize the School Board to appropriate and expend for the purposes of site purchase, development and construction of new buildings any interest earned on proceeds of any sale of serial bonds or notes in connection with the project.

Article 15. To transact any other business which may legally come before said meeting.

Given under our hands and seals this 21st day of February, in the year of our Lord nineteen hundred and sixty-eight.

PHYLLIS SUTHERLAND DONALD B. WHITESELL JOHN C. FOLEY

Plymouth School Board

A true copy, Attest:

PHYLLIS SUTHERLAND DONALD B. WHITESELL JOHN C. FOLEY

Plymouth School Board

### REPORT OF SUPERINTENDENT OF SCHOOLS

Hereby submitted is my annual report as your Superintendent of Schools.

During the past year there has been much activity and progress within the district toward a changing school situation. Little did most people realize when the school meeting was held last March that so much would be accomplished in a year. Plans are complete for the sale of our school properties to the University system and a four-town Authorized Regional Enrollment Area (AREA) high school has been approved. There has been hours of work and dedicated service by the school boards as well as building committees from towns involved. Needless to say, the preliminary work is behind us and various committees can now get down to serious business of planning the construction of the building. First sketches are expected to be ready the latter part of February and from that time weekly meetings will be held until final approval of plans by the Plymouth School Board and committees. The public will be kept informed at all stages of the development through various news releases. The time schedule calls for the bond issue article to be inserted in the school warrant for the March meeting. However, to allow for a complete presentation to the district so they may have full information before voting, the vote on the bond issue probably will be taken at an adjourned meeting. The information should be collated so this vote can be taken by the time school closes in June. I would urge you to attend public meetings that will be held later in the spring when hearings are held. Plymouth has never taken a more important forward step. It is the duty of each citizen to keep informed.

The architects' preliminary schedule would have a vote on bonding taken June, 1968, preparation of working drawings July through November, bidding on the project in January 1969 and construction to begin in March 1969. This would allow sixteen months for construction and completion date about July first, 1970. I believe this to be a sensible schedule and one that can be met. Occupancy of the new schools would be September 1970.

The school budget which was presented to the town budget committees met with their approval. The board has taken into consideration the fact we will be evacuating the buildings and are recommending only necessary repairs and maintenance. The purchase of equipment wherever possible has been postponed until it can be obtained under the building project. In times of ever-rising costs, your school board has done its best to make a reasonable budget. The district is fortunate in receiving a substantial increase in Foundation Aid and for the first time benefit from 'Incentive Aid' for becoming an AREA school. These increases have made a balanced budget possible.

It is expected there will be some curriculum changes in the high school next year. Our Latin teacher is retiring and this course will be replaced by adding Spanish. Provisions have been made if enough Latin students wish to continue one more year they may do so. To meet state recommendations we will add more guidance and more time for a trained person in the library. Some areas in science will be upgraded and it is intended to have an added staff member in mathematics and guidance.

I am sure many people are excited about the success of our Varsity high school athletic teams during the past year. The players and their coaches are certainly a credit to our town. The baseball team

played in the finals for the State Championship in their division, our football team won the Division IV football championship and at present the boys basketball team will be in the state basketball tourney. The high school girls' basketball team have been in a class by themselves. They have gone undefeated in three seasons of competition. The cheerleaders should not be forgotten. They too are in a class by themselves. We can rightfully be proud of our young people who represent the school. Our representatives have been ladies and gentlemen wherever they have gone. We cannot always expect to be as successful but these young people and the school deserve your support.

This has been a busy, fruitful year for the district. I am sure there are many more in the future.

Respectfully submitted,

M. WAYNE BOWIE, Superintendent

### EXPLANATION OF SUPERINTENDENT'S SALARY

Chapter 189, Section 48 Revised Statutes Annotated of the State of New Hampshire, requires that the school district annual report show the total amount paid to the superintendent of schools as per the following quotation: "Reports. Each superintendent of a supervisory union shall annually prepare a report of the total salary paid to the superintendent showing in detail the amount paid by the state and each local school district, and their share of same. Said report shall be filed with the school board of each school district involved and shall be included in the annual report of the respective school district as a separate entry. A like report and entry shall be made for each assistant superintendent, teacher consultant, and business administrator, if any is in service in the union."

One half of the supervisory union expenses is prorated among the several school districts of the union on the basis of adjusted valuation. One half is pro-rated on the basis of average daily membership in the school for the previous school year ending June 30th. The salary of eleven thousand dollars (\$11,000.) which was received by the Superintendent of Schools of Supervisory Union No. 48 during the 1966-67 school year was made up as follows: \$5000. paid by the State of New Hampshire and \$6000. pro-rated among the several school districts which comprise the union. Allowances of \$1300. for travel within the union was also pro-rated as stated above.

	Salary	Travel
Campton	\$1,080.00	234.00
Plymouth	2,940.00	637.00
Rumney	822.00	178.10
Thornton	492.00	106.60
Warren	372.00	80.60
Wentworth	294.00	63.70
	\$6,000,00 \$	1.300.00

M. WAYNE BOWIE
Superintendent of Schools

### PLYMOUTH HIGH SCHOOL

### Principal's Annual Report

I hereby submit my sixteenth annual report as Principal of Plymouth High School.

Our staff has had ten new members this year: Mr. Raduazo has replaced Mr. McCloud; Mrs. Place replaced Mrs. Gifford; Mr. Olson replaced Mr. Dutton; Mr. O'Brien replaced Mr. Barlow; Miss Demarini replaced Mrs. Van Vliet; Mr. Ross replaced Mr. Faust, and Mr. Vacca was a new addition to the staff. We were very fortunate in being able to obtain replacements that have the promise and experience to help us in our school system.

The students and the staff are enthusiastic about the concept of the Area School and with the plan to have the new building ready for occupancy by 1970. A number of people are devoting many hours working on the project,

Special note should be made of our football team that won the State Division IV Championship; our girls' basketball team that has not lost a game, and our boys' basketball team that is assured of an invitation to the State Tournament. Also we must remember that our 1967 baseball team won the Central League Championship and was defeated in the State Tournament by Pinkerton, the champion.

Congratulations to all the players and coaches for a very successful year!

The estimated enrollment figures for the school year 1968-69, as of February 1, 1968 are as follows:

Class of 1969	116
Class of 1970	132
Class of 1971	112
Class of 1972	125

### GRADUATES OF THE CLASS OF 1967

Four year college	31
Two year college	31
Armed Forces	13
Employment	17
Homemaker	4
Post graduate	3
	99

I wish to express my appreciation to the school board, Superintendent Bowie, teachers, students, parents, and citizens for their help and cooperation during the past year.

Respectfully submitted,

GEORGE C. ZOULIAS

Principal

### PLYMOUTH HIGH SCHOOL SPORTS FINANCIAL STATEMENT

This report covers the receipts and expenditures from September 1, 1966 to June 30, 1967.

FOOTBALL

Receipts: Gate Admissions Berlin Game Kingswood Game Newport Game Littleton Game	\$414.00 311.10 356.00 399.80	\$1,480.90		
Season Ticket Sales Program Sales		251.50 5.50		
Total Receipts Expenditures: Officials Police Officers Postage and Envelop Out-of-town Meals Ticket Sellers and Ta Picture Taker		360.00 28.00 17.50 202.50 50.00 21.50	\$	1,737.90
Total Expenditures				679.50
BALANCE		_	\$]	1,058.40
В	BASKETBAL	L		
Gate Admissions Ashland Game Littleton Game Lebanon Game Franklin Game Newfound Game Hanover Game Kingswood Game Interlakes Game Kennett Game Penacook Game	ASKETBAL Receipts	\$154.10 64.50 110.20 67.50 54.25 58.26 69.75 84.50 40.50 66.80	\$	770.36

Expenditures:		
Police	70.00	
Ticket Seller	50.00	
Ticket Taker Timer	50.00 50.00	
Scorer	50.00	
Officials	362.90	
Oranges	24.51	
Total Expenditures		657.41
DALANCE		110.05
BALANCE		112.95
BASEBA	LL	
Receipts:		
Sale of hats	22.00	
Bus fares by students	23.75	
Total Receipts		45.75
Expenditures:		40.10
Luncheons	33.00	
Officials	100.00	
Total Expenditures		133.00
DEFICIT		\$87.25
TRACE		
Expenditures: Meals		90 00
DEFICIT		\$9.00 <b>9.00</b>
DEFICIT		3.00

- 7. .

### NON-GRADED SCHOOL

The organization of your elementary school is now in its third year of change from the old graded system, kindergarten through the old fourth grade.

We, the faculty, through our reading, research and study of how a child learns, feel that by adoption of this system of continual evaluation and testing can then place the child according to his needs. This will greater serve the educational goals of this child than the graded system.

It is the philosophy of your elementary school faculty to attempt to meet and fulfill the needs of each individual child. The organization of the levels is just one way of accomplishing this goal.

We are interested and concerned with each child that attends the Plymouth Elementary School.

W. MALCOLM BOWNES, Principal

### SUPERVISORY UNION NO. 48 SCHOOL CALENDAR

1968-1969

September 3, 1968—Teachers' Meetings

September 4, 1968—Schools Open

October 18, 1968—Teachers' Convention. Schools Closed

November 11, 1968—Veterans' Day. Schools Closed

November 27, 1968—Thanksgiving Recess. Schools Close 3 p. m.

December 20, 1968—Christmas Recess. Schools Close 3 p. m.

January 6, 1969—Schools Reopen

February 21, 1969—Winter Recess. Schools Close 3 P. M.

March 3, 1969—Schools Reopen

April 25, 1969—Spring Recess. Schools Close 3 P. M.

May 5, 1969—Schools Reopen

May 30, 1969—Memorial Day. Schools Closed.

June 20, 1969—Summer Vacation. Schools Close 3 P. M.

This calendar allows for 183 school days. If more than three days are lost because of bad weather or other emergencies, schools will remain open beyond the above date.

### REPORT OF SCHOOL NURSE

The following is the report of the Plymouth school health program for 1967.

Dr. F. D. McIver, school physician, completed physical examinations on 328 pupils, including 21 preschool children. Dr. McIver administered and read the intra-dermal tuberculin test for a total of 292 children. At the beginning of the present school year, he tested 45 kindergarten children for amblyopia.

On registration day in April, Mrs. Herberta Stark, R.D.H. of the N. H. Bureau of Dental Public Health, completed dental examinations for 21 pre-school children. Mrs. Alice Fogg assisted on this day.

Tuberculin test programs were held in February and December of 1967, sponsored by the N. H. Tuberculosis & Health Association. In February, volunteer assistance was given by Mrs. Elsie Letendre, Mrs. Janet McCormack, and Mrs. Meredith Sherman R.N.; in December by Mrs. Anne Webster, R.N.

During 1967 the following contributions were made to the health program:

The Business & Professional Women's Club of Plymouth made a special contribution to the dental clinic; Crippled Children's Services, authorized Speech evaluation for one child at the Hitchcock Clinic; the Home-Schools Association voted to contribute to the Matching Fund Dental Health Program for 1967-68; the Lindsay Fund (administered by ARC) provided three dental appointments for high school students; the Plymouth Lions Club provided new glasses for three pupils and an eye examination for one child.

In addition to her work on registration day, Mrs. Herberta Stark conducted a program on dental health for the elementary grades.

### School Nurse's Work

Vision tests	430
Hearing	215
Dental inspections	151
Head inspections	411
Home Visits	87

Chicken pox - 26
"Flu" Virus - 122 plus
German measles - 6
Infectious mononucleosis - 1
Impetigo - 6
Mumps - 21
Streptococcal sore throat - 1
Whooping cough - 1

At this time I wish to express my sincere appreciation to the volunteer workers and contributors to this program.

Respectfully submitted,

DOROTHY J. MORRIS, R.N.

School Nurse

# REPORT OF SCHOOL DISTRICT TREASURER

## IN ACCOUNT WITH

# PLYMOUTH TOWN SCHOOL DISTRICT

## July 1, 1966 to June 30, 1967 INCOME AND RECEIPTS

231.609.16	308.46 748.26	1,140.00	139.66 $25,321.48$	9,845.86 9,845.86 10,766.17	348.00	2,558.67 142,331.23
Cash on hand—July 1, 1966 1966-1967 Appropriation as set by State Tax Commission TOTAL RECEIVED FROM TOWN OF PLYMOUTH	Received from State of New Hampshire: Fed Reimb Salary Economic Teacher 1956-66	Reimbursement Title V	Driving Training Reimbursement Intellectually Retarded Reimbursement	State Foundation Aid School Building Aid Sweepstakes	Federal Reimbursement Title I Project Fed. Reimbursement Salary Economic Teacher 66-67	TOTAL RECEIVED FROM STATE OF NEW HAMFSHIRE Tuitions—Elementary High School

8.2	£0.	39.6	,789.3 ,845.8	,766.1 348.0	1	2,558.67

231,609.16

\$ 2,991.58

144,889.90

55,227.25

Total Received from Tuitions

	2,069.90	\$4		3,312.29	49.00	$\begin{array}{c} 40.00 \\ 517.22 \\ 412.05 \end{array}$	71.42 16.00 876.59	$\begin{array}{c} 3.95\\ 28.00\\ 118.30\\ 4.15 \end{array}$
<b>408.60</b> 136.20 1,525.10								
Miscellaneous Income: Rent Sale of Equipment Athletic Student Fund	TOTAL RECEIVED FROM MISCELLANEOUS INCOME TOTAL RECEIVED INCOME OTHER THAN FROM TOWN OF PLYMOUTH	TOTAL INCOME	Receipts other than income (Reimbursecments for Disbursements of equal amounts, distributed	State of New Hampshire—for Hot Lunch and Milk Program Hot lunch program for withholding and Social Security taxes	Ayer Insurance Agency—Compr. Lia. and Work Comp. Audits	Plymouth School District Reimbursement Coop. Program Treasury of United States—Tax Refund Blue Cross Supervisory Union No. 48 etc.	(Secretary and others)  New Hampshire Insurance Co.—Reimb. Custodial Salaries Refund for Convention Expenses—Welsh Title 1, Reimb. Supervisory Union No. 48— Library Refund	Title 1, Book Refund Toll Calls Hillyard—Refund Duplicate Payment Cash—Napkin Dispenser

\$436,787.79

202,187.05

Flick-Ready Corp.—Refund Duplicate Payment

Reimbursement for Janitorial Supplies

TOTAL RECEIPTS OTHER THAN INCOME TOTAL INCOME AND RECEIPTS

16.84 154.21

6,321.02 \$443,108.81

### DISBURSEMENTS

	ınt
pplies	icate Paymen
sement for Janitorial Supplies	-Refund Duplicate Par
Reimbursement for	Flick-Reedy Corp.—Refu

16.84 154.21

6,321.02

\$443,029.86 \$443,108.81 443,029.86

\$78.95

TOTAL DISBURSEMENTS OTHER THAN EXPENSES

TOTAL DISBURSEMENTS PER ORDERS OF THE SCHOOL BOARD TOTAL INCOME TOTAL DISBURSEMENTS

CASH ON HAND—June 30, 1967

The above is a true and correct statement of the transactions of the Treasurer for the fiscal year ended June 30, 1967.

JOSEPHINE B. LARGENT, District Treasurer Plymouth, New Hampshire We have today examined the foregoing account, the books of Josephine B. Largent, Treasurer of the Plymouth Town School District, and found them correctly cast and properly vouched. We have this day destroyed bonds and interest coupons presented for payment to the District, as follows: 10 bonds Nos. 41-50 at \$1,000.00 each due 7-15-66 totaling \$10,000.00; 35 coupons at \$1,000.00 each due 9-1-66 totaling \$10,000.00; 60 coupons at \$15.00 each due 9-1-66 totaling \$10,000.00; 50 coupons at \$15.00 each due 9-1-66 totaling \$412.50; 50 coupons at \$15.00 each totaling \$750.00 due 3-1-67, Nos. 81-130.

LEON M. HUNTRESS SAMUEL H. DREGHORN

Auditors

### SCHOOL LUNCH PROGRAM

September 1, 1966—June 30, 1	967
Cash Balance, Sept. 1, 1966	\$ 48.95
RECEIPTS	Ψ -5
Lunch Sales \$9,088.3 Children \$8,680.95	5
Adults 407.40	
Federal Reimbursement \$2,940.1	
District Appropriations 4,741.7	
Miscellaneous 1,491.0	2
Total Receipts	18,261.29
Total Balance and Receipts	18,310.24
EXPENDITURES	
Food 11,458.9	5
Labor 6,190.2	
Adult 5,353.64	
Children 836.60 Equipment 5.4	0
Other 642.2	-
	_
Total Expenditures	18,296.79
BALANCE	13.45
MEALS SERVED	
Children Paid	34,095
Children Free	2,103
Adults	1,015
TOTAL	37,213

## BALANCE SHEET—JUNE 30, 1967

## Assets

Cash on Hand June 30, 1967 General Fund Accounts Due to District: From State From Federal Agency N. H. I. A. A. Team Expenses Tuitions from Parents	\$ 78.95 550.11 571.95 74.40 500.34
TOTAL ASSETS Net Debt (Excess of Liabilities Over Assets)	1,775.75 77,711.19
GRAND TOTAL	\$79,486.94
Accounts Owed by District:	
Liabilities	
Leon Huntress, Moderator Internal Revenue—tax refund Title I Balance School Lunch Program Campton School District, tuition refund Holderness School District, refund Kendrick Oil Co. Morse's Bus Service, sports trips Record Print, Inc. Notes and Bonds Outstanding  TOTAL LIABILITIES	25.00 517.22 2,165.01 150.10 138.75 277.50 230.43 905.85 77.08 75,000.00 \$79,486.94
GRAND TOTAL	

### Status of School Notes and Bonds


Name of Building or Project		
for which Notes or Bonds were issued:		
Vocational Building	50,000.00	
Locker Addition	35,000.00	
		95,000.00
Total (2 plus 3):		
Vocational Building	60,000.00	
Locker Addition	35,000.00	
		95,000.00
Payments of Principal		
of Debt:		
Vocational Building	10,000.00	
Locker Addition	10,000.00	
		20,000.00
Notes and Bonds Outstanding		20,000.00
at End of Year		
(4 minus 5):		
Vocational Building	50,000.00	
Locker Addition	25,000.00	
		\$75,000.00

# COMPARATIVE BUDGET SCHOOL DISTRICT OF PLYMOUTH

#### EXPENDITURES

Number	r—Item			
		Expendi-	Approved	Proposed
		tures	Budget	Budget
		1966-67	1967-68	1968-69
110.	Administration			
	Salaries	\$ 865.00	\$ 1,075.00	\$ 1,075.00
135.	Contracted Services	225.00	180.00	225.00
190.	Other Expenses	1,876.39	1,415.00	1,815.00
210.	Instruction Salaries	181,754.88	193,500.00	211,740.00
215.	Textbooks	2,422.10	1,823.50	3,675.20
220.	Library and	,	,	,
	Audiovisual Materia	ls 1,197.45	2,012.67	1,977.69
230.	Teaching Supplies	13,446.11	14,612.18	18,892.23
235.	Contracted Services	606.97	335.00	400.00
290.	Other Expenses	1,985.40	1,243.45	1,829.45
300.	Attendance Services	100.00	100.00	100.00
400.	Health Services	8,467.27	4,650.00	5,375.00
500.	Pupil Transportation	,	13,300.00	13,300.00
610.	Operation of Plant	•	,	
	Salaries	17,809.15	17,000.00	18,100.00
630.	Supplies	3,265.98	4,527.45	3,748.09
640.	Heat	8,630.75	8,200.00	8,700.00
645.	Utilities	7,454.35	6,500.00	7,500.00
700. 850.	Maintenance of Pla	nt 7,941.26	10,185.00	6,822.00
890.	Fixed Charges District Ret. & FIC.	A 1457775	15,869.58	17,693.72
855.	Insurance	3,704.81	4,768.70	3,736.00
860.	Rent	-,	1,000.00	1,000.00
900.	School Lunch and			
1000	Spec. Milk Program		8,000.00	8,350.00
1000. 1265.	Student Body Active Capital Outlay	ities 500.00	11,000.00	
1200.	Sites		3,000.00	
1266.	Buildings			2,200,000.00
1267.	Equipment	4,292.99	6,743.96	3,394.22
1370.	Debt Service—	20.000.00	4 5 0 0 0 0 0	<b>4</b> = 000 00
1971	Principal	20,000.00	15,000.00	15,000.00
1371. 1477.1	Interest Tuition—In State	2,640.00 109,850.59	2,092.50 $107,432.95$	52,177.50 116,119.03
1477.3	Supervisory Union	100,000.00	101,402.00	110,110.00
	Expenses	7,445.66	8,133.91	8,750.16
1477.5	Payments into			
	Cap. Res. Funds			500,000.00

1478.1 Tuition—Out of Sta Contingency Fund		401.00 1,000.00	
1981. Refunds—monies reduring current;			7,400.00
Cash on hand June 30, 1967	\$440,522.15 78.95	\$465,101.85	3,239,335.29
	\$440,601.10		
REVENUES			
State Sources—Sweepstakes Foundation Aid School Building Aid Driver Education	9,845.86 25,321.48 4,789.36 1,820.00	5,048.85 20,331.64 4,005.95 1,800.00	4,500.00
Intellectually Retarded Other—Incentive Aid 1966-67 Excess Building Ai	139.66	1,154.50	10,856.00
Federal Sources— NDEA—Tital III	748.26	1,600.00	1,800.00
NDEA—Title V Vocational Education	1,140.00 656.46	450.00	650.00
School Lunch and Special Milk Program PL 89-10 (ESEA) Other Federal Sources—	3,312.29 10,766.17	3,250.00 11,000.00	3,400.00 7,400.00
Refund Check	517.22		
Local Revenue except Taxes Tuition Income from Invested Fund	144,889.90	161,184.00	166,845.00 50,400.00
Rent Other—Sale of equipment	408.60 120.00	1,200.00	800.00
Athletics Portion, Sale of Property Bonds—Notes and Cap.	1,525.10	1,800.00	1,850.00 500,000.00
Res. Funds— Bond or Note Issues			2,200,000.00
Total Revenues & Credits District Assessment to be raised by Property Taxes		\$212,824.94 \$252,276.91	
Brought Forward July 1, 1966	2,991.58		
Total Appropriation \$	3440,601.10 \$	3465,101.85 \$	33,239,335.29



# **DETAILED INVENTORY**

OF THE

# TOWN OF PLYMOUTH

NEW HAMPSHIRE

FOR THE YEAR ENDING

**DECEMBER 31, 1967** 

Abar, Clayton & Pearl Abbott, Samuel Jr. & Elizabeth Timberlands, AB % Fletcher Adams Adams, Edward Adams, Edward Adams Locker Service, Inc. Adams Super Market Adams Locker Service, Inc. Adams, W. Carleton Ahern, Henry D. & Erma Ahern, Mary % Omer C. Ahern Ahern, Omer C. Alern, Omer C. Aler	NAME	DESCRIPTION AND VALUE OF REAL AND PERSONAL PROPERTY	TOTAL
Elizabeth			5,060
% Fletcher Adams         25A Land Chaisson Rd.         500           Adams, Edward         50 Russell Street         6,850           Adams Locker Service, Inc.         L&B 75 Main Street         71,690           Adams Super Market Adams Locker Service, Inc.         Stock in Trade         40,000           Adams, W. Carleton Ahern, Henry D. & Erma         117 Highland St.         30,330           Ahern, Henry D. & Erma         L&B on Route 3         9,050           Ahern, Mary         % Omer C. Ahern         32A Land Cummings Hill Road         320           Ahern, Omer C.         314A L&B E/S Rte. 3         14,300           12A Dupuis Land         120           3A Thompson Land         30           4A Morse Land         40           Alkey, Cecile         4 Avery Street         7,910           Albee, Parker B.         377A Land off Pike Hill Road         1,890           Albee, Parker B.         25A Land Route 3A         200           Aldrich, Locke H. & Carol A.         L&B Fairgrounds Rd.         10,810           Allen, Fred R. & Lynn         L&B Fairgrounds Rd.         10,810           Allen, Fred R. & Lynn         L&B Fairgrounds Rd.         10,810           Allen, Fred R. & Lynn         L&B Route 25 North         5,580 <td< td=""><td>Elizabeth</td><td>L&amp;B 143 Highland Street</td><td>12,980</td></td<>	Elizabeth	L&B 143 Highland Street	12,980
Adams Locker Service, Inc.         L&B 75 Main Street         71,690           Adams Super Market Adams Locker Service, Inc.         86 Highland St.         5,950           Adams, W. Carleton Ahern, Henry D. & Erma         L&B on Route 3         9,050           Ahern, Henry D. & Erma         L&B on Route 3         9,050           Ahern, Mary         % Omer C. Ahern         32A Land Cummings Hill Road         320           Ahern, Omer C.         314A L&B E/S Rte. 3         14,300           12A Dupuis Land         120           3A Thompson Land         30           4A Morse Land         40           Akey, Cecile         4 Avery Street         7,910           Albee, Parker B.         377A Land off Pike Hill Road         1,890           Allen, Emma L.         L&B Fairgrounds Rd.         10,810           Allen, Emma L.         L&B Fairgrounds Rd.         10,810           Allen, Fred R. & Lynn         L&B Fairgrounds Rd.         10,810           Allen, Guy H. & Ethel F.         L&B Route 25 North         5,580           Allen, Maurice E. & Romola         L&B Fairgrounds Road         13,140           Allen, Russell & Mary         L&B Fairgrounds Road         13,140           Allen, Cullom L. & Mary         L&B 1 Pearl St.         11,130	% Fletcher Adams		
Adams Super Market Adams Locker Service, Inc.         86 Highland St.         5,950           Adams, W. Carleton Ahern, Henry D. & Erma         L&B on Route 3         9,050           Ahern, Henry D. & Erma         200A L&B E/B Rt. 3         7,040           Ahern, Mary % Omer C. Ahern         32A Land Cummings Hill Road         320           Ahern, Omer C.         314A L&B E/S Rte. 3         14,300           12A Dupuis Land         120           3A Thompson Land         30           4A Morse Land         40           Akey, Cecile         4 Avery Street         7,910           Albee, Parker B.         377A Land off Pike Hill Road         1,890           Allen, Locke H. & Carol A.         L&B 24 Langdon Street         9,600           Allen, Ethel F.         L&B Fairgrounds Rd.         10,810           Allen, Fred R. & Lynn Allen, Guy H. & Ethel F. Allen         L&B 71 Langdon St.         11,770           Allen, Maurice E. & Romola         L&B 71 Langdon St.         11,770           Allen, Russell & Mary         L&B Fairgrounds Road         13,140           Allen, Russell & Mary         L&B Fairgrounds Road         19,290           Alsop, Cullom L. & Mary         L&B 1 Pearl St.         11,130           Alsop, Cullom L. & Mary         L&B 1 Pearl St.         11,130 <td>·</td> <td>50 Russell Street</td> <td>6,850</td>	·	50 Russell Street	6,850
Adams Locker Service, Inc.  Adams, W. Carleton Ahern, Henry D. & Erma Ahern, Henry D. & Erma Ahern, Mary % Omer C. Ahern  Ahern, Omer C.  Ahern, Omer C.  Albee, Parker B. Albee, Parker B. Aldrich, Locke H. & Carol A. Allen, Ethel F. Allen, Fred R. & Lynn Allen, Guy H. & Ethel F. Allen Allen, Maurice E. & Romola Alsop, Cullom L. & Mary  Alen, Ethel F. Allon, Ethel S. Alsop, Cullom L. & Mary  Alen, Alsop, Cullom L. & Mary  Alsop, Cullom L. & Mary  Alen, Alsop, Cullom L. & Mary  Alsop, Cullom L. & Mary  Alen, Alsop, Cullom L. & Mary  Alsop, Cullom L. & Mary  Alen, Alen, Alendon St. L&B 1 Pearl St. L&B 1 Pearl St.  117 Highland St. 30,330  Algapla  49,050  Allen Route 3  9,050  Alen Route 3  9,050  11,704  14,490  14,490  14,490  14,490  14,490  14,490  14,490  14,490  14,490  14,490  14,490  14,490  14,490  14,490  14,490  14,490  14,490  14,490  14,490  14,490  14,490  14,490  14,490  14,490  14,490  14,490  14,490  14,490  14,490  14,490  14,490  14,490  14,490  14,490  14,490  14,490  14,490  14,490  14,490  14,490  14,490  14,490  14,490  14,490  14,490  14,490  14,490  14,490  14,490  14,490  14,490  14,490  14,490  14,490  14,490  14,490  14,490  14,490  14,490  14,490  14,490  14,490  14,490  14,490  14,490  14,490  14,490  14,490  14,490  14,490  14,490  14,49			
Adams, W. Carleton       117 Highland St.       30,330         Ahern, Henry D. & Erma       L&B on Route 3       9,050         Ahern, Henry D. & Erma       200A L&B E/B Rt. 3       7,040         Ahern, Mary       % Omer C. Ahern       32A Land Cummings       320         Ahern, Omer C.       314A L&B E/S Rte. 3       14,300         12A Dupuis Land       120       3A Thompson Land       30         4A Morse Land       40       14,490         Land E/S Route 3       40       14,490         Akey, Cecile       4 Avery Street       7,910       7,910         Albee, Parker B.       377A Land off Pike Hill Road       1,890         Albee, Parker B.       377A Land Soute 3A       200         Aldrich, Locke H. & Carol A.       L&B Fairgrounds Road       10,810         Allen, Ethel F.       Land N/S Pleasant St. Ext.       650         Allen, Fred R. & Lynn       45A L&B Rte. 25 West       51,800         Allen, Iva       L&B Route 25 North       5,580         12A Land N/S Tenney Mt.       120       5,700         Allen, Russell & Mary       L&B Fairgrounds Road       13,140         Allen, Russell & Mary       L&B Fairgrounds Road       19,290         Alsop, Cullom L. & Mary       L&B I	Adams Locker Service,		
Erma L&B on Route 3 9,050  Ahern, Henry D. & Erma 200A L&B E/B Rt. 3 7,040  Ahern, Mary % Omer C. Ahern 32A Land Cummings Hill Road 320  Ahern, Omer C. 314A L&B E/S Rte. 3 14,300 12A Dupuis Land 120 3A Thompson Land 30 4A Morse Land 40 14,490 Land E/S Route 3 40  Akey, Cecile 4 Avery Street 7,910 7,910  Albee, Farker B. 377A Land off Pike Hill Road 1,890 Albee, Parker B. 25A Land Route 3A 200  Aldrich, Locke H. & Carol A. L&B 24 Langdon Street 9,600 Allen, Emma L. L&B Fairgrounds Rd. 10,810 Allen, Fred R. & Lynn Allen, Guy H. & Ethel F. Land N/S Pleasant St. Ext. 650  Allen, Fred R. & Lynn Allen, Guy H. & Ethel F. Allen L&B 71 Langdon St. 11,770  Allen, Maurice E. & Romola L&B Fairgrounds Road 90A L&B E/S Rte. 3A 19,290  Allen, Russell & Mary Alessandrini, Bernardino & Marion L&B 1 Pearl St. 11,130  Alsop, Cullom L. & Mary Loon Lake Lot 450	Adams, W. Carleton		5,950 <b>30,330</b>
Erma Ahern, Mary % Omer C. Ahern    Same	Erma	L&B on Route 3	9,050
% Omer C. Ahern       32A Land Cummings Hill Road       320         Ahern, Omer C.       314A L&B E/S Rte. 3       14,300         12A Dupuis Land       120         3A Thompson Land       30         4A Morse Land       40         14,490       14,490         Land E/S Route 3       40         Akey, Cecile       4 Avery Street       7,910         Albee, Parker B.       377A Land off Pike Hill Road       1,890         Albee, Parker B.       25A Land Route 3A       200         Aldrich, Locke H. &       25A Land Route 3A       200         Allen, Emma L.       L&B Fairgrounds Rd.       10,810         Allen, Ethel F.       Land N/S Pleasant St. Ext.       650         Allen, Fred R. & Lynn       45A L&B Rte. 25 West       51,800         Allen, Guy H. &       L&B 71 Langdon St.       11,770         Allen, Iva       L&B Route 25 North       5,580         12A Land N/S Tenney Mt.       120       5,700         Allen, Russell & Mary       Aless Fairgrounds Road       13,140         Allen, Russell & Mary       L&B Fairgrounds Road       13,140         Allen, Russell & Mary       L&B Fairgrounds Road       13,140         Allen, Russell & Mary       L&B Fairgrounds Road </td <td>Erma</td> <td>200A L&amp;B E/B Rt. 3</td> <td>7,040</td>	Erma	200A L&B E/B Rt. 3	7,040
Ahern, Omer C. 314A L&B E/S Rte. 3 14,300 12A Dupuis Land 120 3A Thompson Land 30 4A Morse Land 40 14,490 Land E/S Route 3 40 Akey, Cecile 4 Avery Street 7,910 7,910 Albee, Parker B. 377A Land off Pike Hill Road 1,890 Aldrich, Locke H. & 25A Land Route 3A 200 Allen, Emma L. L&B Fairgrounds Rd. 10,810 Allen, Ethel F. Land N/S Pleasant St. Ext. 650 Allen, Fred R. & Lynn Allen, Guy H. & 24A L&B Rte. 25 West 51,800 Allen, Maurice E. & Romola L&B Fairgrounds Road 12A Land N/S Tenney Mt. 120 5,700 Allen, Russell & Mary Alessandrini, Bernardino & Marion L&B 1 Pearl St. 11,130 Alsop, Cullom L. & Mary Loon Lake Lot 450			0.00
3A Thompson Land 40 14,490 Land E/S Route 3 40 Akey, Cecile 4 Avery Street 7,910 7,910 Albee, Parker B. 377A Land off Pike Hill Road 1,890 Albee, Parker B. 25A Land Route 3A 200 Aldrich, Locke H. & Carol A. L&B 24 Langdon Street 9,600 Allen, Emma L. L&B Fairgrounds Rd. 10,810 Allen, Ethel F. Land N/S Pleasant St. Ext. 650 Allen, Fred R. & Lynn Allen, Guy H. & Ethel F. Allen L&B 71 Langdon St. 11,770 Allen, Maurice E. & Romola L&B Fairgrounds Road 13,140 Allen, Russell & Mary Alessandrini, Bernardino & Marion L&B 1 Pearl St. 11,130 Alsop, Cullom L. & Mary Loon Lake Lot 450	Ahern, Omer C.	314A L&B E/S Rte. 3 14,300	320
Akey, Cecile 4 Avery Street 7,910 7,910 Albee, Farker B. 377A Land off Pike Hill Road 1,890 Albee, Parker B. 25A Land Route 3A 200 Aldrich, Locke H. & Carol A. L&B 24 Langdon Street 9,600 Allen, Emma L. L&B Fairgrounds Rd. 10,810 Allen, Ethel F. Land N/S Pleasant St. Ext. 650 Allen, Fred R. & Lynn 45A L&B Rte. 25 West 51,800 Allen, Guy H. & Ethel F. Allen L&B 71 Langdon St. 11,770 Allen, Iva L&B Route 25 North 5,580 12A Land N/S Tenney Mt. 120 5,700 Allen, Maurice E. & Romola L&B Fairgrounds Road 90A L&B E/S Rte. 3A 19,290 Alsop, Cullom L. & Mary Loon Lake Lot 450		3A Thompson Land 30	4.4.400
Albee, Parker B. 377A Land off Pike Hill Road 1,890 Albee, Parker B. 25A Land Route 3A 200 Aldrich, Locke H. & Carol A. L&B 24 Langdon Street 9,600 Allen, Emma L. L&B Fairgrounds Rd. 10,810 Allen, Ethel F. Land N/S Pleasant St. Ext. 650 Allen, Fred R. & Lynn 45A L&B Rte. 25 West 51,800 Allen, Guy H. & Ethel F. Allen L&B 71 Langdon St. 11,770 Allen, Iva L&B Route 25 North 5,580 12A Land N/S Tenney Mt. 120 5,700 Allen, Maurice E. & Romola L&B Fairgrounds Road 13,140 Allen, Russell & Mary Alessandrini, Bernardino & Marion L&B 1 Pearl St. 11,130 Alsop, Cullom L. & Mary Loon Lake Lot 450		Land E/S Route 3	40
Albee, Parker B. Aldrich, Locke H. & Carol A. L&B 24 Langdon Street P,600 Allen, Emma L. L&B Fairgrounds Rd. Allen, Ethel F. Allen, Fred R. & Lynn Allen, Guy H. & Ethel F. Allen Allen, Iva L&B 71 Langdon St. L&B Route 25 North L&B Route 25 North 12A Land N/S Tenney Mt. 120 5,700 Allen, Maurice E. & Romola Allen, Russell & Mary Alessandrini, Bernardino & Marion L&B 1 Pearl St. Alsop, Cullom L. & Mary Loon Lake Lot  10,810 10,810 10,810 10,810 10,810 10,810 10,810 10,810 10,810 10,810 10,810 10,810 10,810 10,810 10,810 10,810 10,810 10,810 10,810 10,810 10,810 10,810 10,810 10,810 10,810 10,810 10,810 11,770 11,770 11,770 11,770 11,130 11,130 11,130			
Carol A.       L&B 24 Langdon Street       9,600         Allen, Emma L.       L&B Fairgrounds Rd.       10,810         Allen, Ethel F.       Land N/S Pleasant St. Ext.       650         Allen, Fred R. & Lynn       45A L&B Rte. 25 West       51,800         Allen, Guy H. &       L&B 71 Langdon St.       11,770         Allen, Iva       L&B Route 25 North       5,580         12A Land N/S Tenney Mt.       120       5,700         Allen, Maurice E. &       Romola       L&B Fairgrounds Road       13,140         Allen, Russell & Mary       90A L&B E/S Rte. 3A       19,290         Alessandrini, Bernardino       L&B 1 Pearl St.       11,130         Alsop, Cullom L. & Mary       Loon Lake Lot       450	Albee, Parker B.	25A Land Route 3A	
Allen, Ethel F. Allen, Fred R. & Lynn Allen, Guy H. & Ethel F. Allen Allen, Iva  L&B 71 Langdon St. L&B Route 25 North 12A Land N/S Tenney Mt.  L&B Fairgrounds Road Allen, Russell & Mary Alessandrini, Bernardino & Marion Alsop, Cullom L. & Mary Land N/S Pleasant St. Ext. 650 51,800  L&B Route 25 North 5,580 12A Land N/S Tenney Mt. 120 5,700  L&B Fairgrounds Road 13,140 19,290 11,130 11,130 11,130	Carol A.	L&B 24 Langdon Street L&B Fairgrounds Rd.	
Allen, Guy H. & Ethel F. Allen Allen, Iva L&B 71 Langdon St. L&B Route 25 North 12A Land N/S Tenney Mt.  Allen, Maurice E. & Romola Allen, Russell & Mary Alessandrini, Bernardino & Marion Alsop, Cullom L. & Mary Loon Lake Lot  L&B 71 Langdon St. 11,770 12,770 12,770 12,770 12,770 12,770 12,770 12,770 12,770 12,770 12,770 12,770 12,770 12,770 12,770 12,770 12,770 12,770 12,770 12,770 12,770 12,770 12,770 12,770 12,770 12,770 12,770 12,770 12,770 12,770 12,770 12,770 12,770 12,770 12,770 12,770 12,770 12,770 12,770 12,770 12,770 12,770 12,770 12,770 12,770 12,770 12,770 12,770 12,770 12,770 12,770 12,770 12,770 12,770 12,770 12,770 12,770 12,770 12,770 12,770 12,770 12,770 12,770 12,770 12,770 12,770 12,770 12,770 12,770 12,770 12,770 12,770 12,770 12,770 12,770 12,770 12,770 12,770 12,770 12,770 12,770 12,770 12,770 12,770 12,770 12,770 12,770 12,770 12,770 12,770 12,770 12,770 12,770 12,770 12,770 12,770 12,770 12,770 12,770 12,770 12,770 12,770 12,770 12,770 12,770 12,770 12,770 12,770 12,770 12,770 12,770 12,770 12,770 12,770 12,770 12,770 12,770 12,770 12,770 12,770 12,770 12,770 12,770 12,770 12,770 12,770 12,770 12,770 12,770 12,770 12,770 12,770 12,770 12,770 12,770 12,770 12,770 12,770 12,770 12,770 12,770 12,770 12,770 12,770 12,770 12,770 12,770 12,770 12,770 12,770 12,770 12,770 12,770 12,770 12,770 12,770 12,770 12,770 12,770 12,770 12,770 12,770 12,770 12,770 12,770 12,770 12,770 12,770 12,770 12,770 12,770 12,770 12,770 12,770 12,770 12,770 12,770 12,770 12,770 12,770 12,770 12,770 12,770 12,770 12,770 12,770 12,770 12,770 12,770 12,770 12,770 12,770 12,770 12,770 12,770 12,770 12,770 12,770 12,770 12,770 12,770 12,770 12,770 12,770 12,770 12,770 12,770 12,770 12,770 12,770 12,770 12,770 12,770 12,770 12,770 12,770 12,770 12,770 12,770 12,770 12,770 12,770 12,770 12,770 12,770 12,770 12,770 12,770 12,770 12,770 12,770 12,770 12,770 12,770 12,770 12,770 12,770 12,770 12,770 12,770 12,770 12,770 12,770 12,770 12,770 12,770 12,770 12,770 12,770 12,770 12,770 12,770 12,770 12,770 12,770 12,770 12,770 1	Allen, Ethel F.	Land N/S Pleasant St. Ext.	650
Allen, Iva  L&B Route 25 North 12A Land N/S Tenney Mt.  Allen, Maurice E. & Romola Allen, Russell & Mary Alessandrini, Bernardino & Marion Alsop, Cullom L. & Mary Loon Lake Lot  L&B Route 25 North 5,580 12A Land N/S Tenney Mt. 120 5,700 13,140 13,140 19,290 11,130 11,130	Allen, Guy H. &		
Allen, Maurice E. & Romola L&B Fairgrounds Road 13,140 Allen, Russell & Mary 90A L&B E/S Rte. 3A 19,290 Alessandrini, Bernardino & Marion L&B 1 Pearl St. 11,130 Alsop, Cullom L. & Mary Loon Lake Lot 450		L&B Route 25 North 5,580	·
Allen, Russell & Mary Alessandrini, Bernardino & Marion Alsop, Cullom L. & Mary Loon Lake Lot  19,290  11,130  11,130			
& Marion L&B 1 Pearl St. 11,130 Alsop, Cullom L. & Mary Loon Lake Lot 450	Allen, Russell & Mary		
	& Marion		

NAME	DESCRIPTION AND VALUE REAL AND PERSONAL		TOTAL
Anderson, John & Rebecca	L&B RR. Square		19,120
Anderson, Manfred &			Í
Helen	61 Main St. Block Stock in Trade	26,480 500	26,980
Andrews, Guy & Maxine		2,950	20,000
	Stock in Trade	700	3,650
Annis, William E. & Pauline Annis	L&B 59 Pleasant St.		6 250
Anthony, David N. &	Lad by Fleasant St.		6,250
Gene Gene	25A Land Rte. 3A		500
Anthony, Luther J. Jr.	2½A L&B 4 Weeks St.		17,350
Archibald, Fortika Archibald, Hilda J.	L&B Highland Street L&B 3 Hawthorne St.		95,660 9,310
Archibald, John &	D&D 5 Haw morne 56.		2,010
Fortika	40A Land Smith Bridge I and Fairgrounds Road	Rd.	1,200
Archibald, John F. &	Land Hawthorne St.	860	1,200
Fortika B.	L&B 87 Highland St.	29,590	
	Bldg. Rogers St. Lot Emerson Street	5,060 2,980	38,490
Archibald, John &	T 0 D 00 A Cu	ŕ	10.510
Fortika Archibald, John F. &	L&B 20 Avery St.		16,710
Fortika B.	L off S/S Highland St.		1,000
Archibald, Stanley L. & Margaret	L&B 25 Pleasant St.		8,890
Armstrong, Charles F.	L&B 10 Pleasant Street		15,770
Arsenault, Mrs. Charles Ash, Cora M.	4A L&B 3A & 25 West Caldon Lot		6,480 400
Atlantic Refining Co.	Stock in Trade	900	400
Atwood, Est. of Donald	Pumps and Tanks	1,200	2,100
E.	150A Wood Lot off		
	Reservoir Road	1,500	
	150A Wood Lot on Plymouth Mt.	750	2,250
Avellino, Michael &			·
Constance Avery, Arthur M. &	L&B 49 Langdon St.		14,310
Katherine Katherine	L&B E/S Route 3	7,060	
	10 L&B W/S Route 3 Burleigh Lot	640	7,700

NAME	DESCRIPTION AND VALUE	OF	TOTAL
	REAL AND PERSONAL PROPE	ERTY	TO
Avery, Arthur P. &			
Margaret S.	35A L&B Beech Hill Rd. House Trailer	9,937 1,173	11,110
Avery, Arthur P.	L&B Fairgrounds Rd.		11,750
Avery, Bernard	100A Fletcher Land Texas Hill Road		1,000
Avery, Geraldine F.	Land & Trailer Loon Lake Road		2,060
Ayer, Helen F. Ayer, Robert H.	L&B 16 Pleasant Street		13,600
and Angela C.	L&B 40 Pleasant St.		8,750
Bagley, Norton R. Bailey, Clarence W. &	1½ A L&B Rte. 3A & 25 Wes	st	7,650
Beverly	L&B 10 Hawthorne St.		8,580
Bailey, Clarence Bailey, Merle C. &	L&B 4 School Street		13,100
Gertrude V.	L&B 61 Pleasant St.		8,870
Baker, Est. Fred Balkam, Horace & Ruth	L&B Loon Lake Road		5,360 2,410
Barber, Mary S.	L&B 31 Russell Street		7,530
Barney, Joel	2A L&B Fairgrounds Rd.		6,450
Barney, Joel & Ruth	130A L&B Quincy Rd. 61 Cows	36,500 13,725	
	Other Cattle	300	50,525
Barrett, William R. &			
Madie Barron, Stanley	2½ A L&B Stony Brook Rd. Cabins D. W. Highway		16,550 3,000
Bartlett, George H. &	Cabins D. W. Highway		3,000
Emily	L&B 24 High Street		12,190
Bartlett, John & Dorothy	L&B D. W. Highway	22,420	
· ·	Stock in Trade	13,970	36,390
Bartlett, Kenneth R. & Roberta	L&B 4 Garland Street		14 440
Bartlett, Nancy E.	1 Boat		14,440 100
Bartram, Homer W. &	TOD Nome II.		0.000
Dorothy Batchelder, Arthur M.	L&B New Hebron Rd. Lot Fairgrounds Rd.		3,280 650
Batchelder, R. Hilton &	L&B 14 Emerson St.		
Glenda Batchelder Tree Service,			16,480
Inc. Batchelder Tree Service,	L&B 29 Russell St.		19,780
Inc.	L&B 55 Main Street		93,650

NAME	DESCRIPTION AND VALUE		TOTAL
Batchelder, William F. &			
Elizabeth	L&B 35 Langdon St.		18,680
Batchelder, William	L&B 14 Wentworth St.		9,680
Bates, Dorothy S.	L&B 44 Russell Street		10,590
Bates, Richard &	Lab 44 Russell Street		10,000
Margaret	3A L&B Cummings		
	Hill Road		11,120
Baxter, Francis and			
Cecile	1½ A L&B Cooksville Rd.		5,960
Bayley, Arthur T. &	T O D O O DI		10.400
Amanda Bayley, Gladys S.	L&B 26 Pleasant St.		10,460 9,870
Bean, Ray C. & Arlene	L&B 22 Merrill Street ½A L&B Fairgrounds Rd.		4,190
Beardslee, Heirs of Chas.	/2A Lab Fangiounds icu.		4,100
c/o Mrs. Willard Beckley	2A L&B E/S Old Rte. 3		5,660
Beaubien, George and			
Constance	L&B Loon Lake		3,190
Beauchemin, Louis	L&B Loon Lake		7,040
Beauchemin, Louis	4A Land—Loon Lake	04 000	1,800
Beauchemin, Louis	L&B Route 1	24,630 6,820	
	Furniture Store Parkway Plaza	45,600	77,050
Beauchemin, Louis	Parkway Plaza, Inc.	10,000	,,,,,,,,
	Stock in Trade		25,000
Beauchemin, Louis	Western Auto Inc.		
T) 11 A11 1 T	Stock in Trade		20,000
Beaulieu, Albert L.	L&B 14 Pleasant St.		13,190
Beckley, Harold M. & Irene	39A L&B River Road		11,520
Beckley, Willard H.	2A L&B W/S Rte. 3	3,310	11,020
	Stock in Trade	1,250	4,560
Bell, Arthur	Bldg. only ES Rte. 3	_,	350
Bell, Kenneth G.	244A L&B Rte. 3A South		12,260
Bell, Kenneth and Anna	15A Land off Rte. 3A So.		230
Berg, Daniel A. &	4A L&B W/S Rte. 3		F 090
Evelyn Borg R A Inc	4A L&B W/S Rte. 3		5,630 2,668
Berg, R. A., Inc. Beveridge, Irving C. &	Stock III Trade		2,008
Susanne	L&B Loon Lake	5,760	
	L&B Loon Lake	4,730	10,490
Bickford, Robert O. &			
Geraldine	2A L&B Rte. 3A South		4,670
Bills, Wallace and Lillian	L&B Loon Lake		3,550
Binette, Bernadette I.	L&B Emerson St.		9,650

NAME	DESCRIPTION AND VALUE		TOTAL
Binette, Bernadette I. Biondo, Peter F. & Mary Bishop, Marjorie &	L&B 35 South Main St. L&B 6 Maple Street		3,950 15,060
Sharon Bisson, Alfred H. &	L&B Smith Street		5,280
Lorraine Bixby, Leroy C. and Eva	259A Avery Land-Rt. 3 L&B W/S Rte. 3	CEO.	1,300 5,650
Blair, Herbert P. & Doris Blair Co., H. P. & R. P.	Lot and Trailer Fairgrounds Road Bldg. Pleasant Street	650 4,820 1,800	5,470
Blair, Marguerite J.	Stock in Trade Land & Trailer Tobey Rd.	250	2,050 4,220
Blair, Richard P. & Evelyn Blaisdell, Daniel C. &	L&B 29-31 Pleasant St.		11,860
Grace Blake, Everett & Flora Blake, Lester G. and	10A L&B Beech Hill Road 7A Land-Hoyt's Hill		7,000 110
Lorraine Blake, Lillian Blake's New Plymouth	L&B 22 Highland Ave. L&B 28 Emerson St.		7,850 14,980
Restaurant, Inc. Blake, Rolla W. & Hattie Blake, Viola	Block 81 Main St. L&B Highland St. L&B 17 Broadway		42,040 7,790 9,270
Blanchard, John and	L&B Loon Lake	3,800	13,070
Mary Lou Blood, Albert H. &	L&B Crescent Street	9,740	9,740
Margaret Bolton, William R. &	L&B D. W. Highway		4,100
Marjorie Bontemps, Benjamin W.	64A L&B Reservoir Rd.		3,900
and Doreen Est. of James Bosence Boston & Maine R. R.	75A L&B Bell Road L&B 188 No. Main St. Land near Depot Freight House and	1,100	10,100 5,430
Boucher, Jeanne Bourassa, Lawrence E.	Plymouth Grain Bldg. Land, No. Main St. L&B 2 Edmonds Ct.	1,700 890	3,690 8,910
and Theresa Bourassa, Lawrence E. Bowie, M. Wayne and	L&B 18-20 Merrill St. Stock in Trade		8,780 4,100
Edith	L&B Smith Bridge Rd. One Boat	12,290 25	12,315

NAME	DESCRIPTION AND VALUE		TOTAL
Bowles, Charles Bownes, W. Malcolm	L&B 2 Russell Street		21,110
and Arline Bownes Boyce, Henry I. Boyd, Robert L. and	L&B 8 Maple Street L&B 27 Merrill Street		14,420 9,550
Katherine Bozarth, Est. Ruth	4A L&B Smith Bridge Rd. Lot S/S Pleasant St. Ext. L&B 9 Highland Ave.		9,220 680 12,250
Brian, Norris A. and Ruth Brian Britton, Carl J. Sr. and	L&B W/S Rte. 3		5,070
Marilyn Britton Brown, Eliza J. Brown, Floyd M. Brown, Lena A.	L&B 4 Pearl Street L&B Rear of 4 Merrill St. L&B 24 Highland Ave. L&B 23 High Street		9,350 5,070 11,750 9,510
Brown, Est. Persis % Robert Wakefield Meredith Clark, Sylvia Brown and Wilma	L&B 3 Stony Brook Rd.		13,790
Thompson, Bruce, Richard and	10A L&B Old Hebron Road		840
Phyllis Buckland, Lee S. & Alida Buckland, Lee & Alida Burghardt, Corwin	2A L&B S/S Parker St. L&B 26 Russell Street L&B 17 High Street Lot 11—Randolph Street	730	12,490 15,650 15,070
Burrows, Richard and	Lots 32-33 Silver St.	1,770	2,500
Joanne Butterfield, Warren H. and Priscilla	L&B Rte. 3 Falls Rd.  Land-Highland St.		10,040
Caldon, Heirs of Chas. B.	20A Fellows Land		200
Caldon, Lee F. Campbell, Donald A. and	5 Emerson Street		12,200
Mina Bezanson, Margaret	L&B 8 Winter St.		11,550
& Jennie Campbell	L&B 4 Merrill Street		12,980
Cardon, Gabrielle Carlin, Andrew B. and Edith	L&B W/S Rte. 3 L&B 38 Pleasant Street		25,550 9,040
Carpenter, Arthur B. & Alice	L&B 2 Langdon Park Rd.		14,920
Carpenter, Jr., Arthur L. & Bette	L&B 12 Pleasant St. Stock in Trade	14,050 800	14,850

NAME	DESCRIPTION AND VALUE		TOTAL
Carpenter, Sarah E.	L&B 3 Webster St.		7,870
Carpenter, Sarah E. & J. Calvin Carpenter	Plymouth Inn		
	L&B 52 Main Street		28,780
Carpenter, William M.	L&B Cooksville Road		6,990
Carpenter, Zelma B. and William M.	10A L&B Cooksville Rd. 1½A L&B Cooksville Rd. 35A L&B Downing Land	800 80	
	on Cooksville Road	1,300	2,180
Carpenter, Zelma & William	6A Cook Land		
,,,,,,,,,,,,,,,,,,,,,,,,,,,,,,,,,,,,,,	off Beech Hill Road		300
Carpenter, Zelma	93A L&B Cooksville Rd. 10A Hobbs Land		17,910 100
Carrington, Robert	Stock in Trade		7,200
Carter, Benjamin C. & Geneva Carter	L&B 67 Langdon Street		11,970
Carter, Benjamin C.	L&B 37 Highland St.		11,980
Caverly, Gladys Cayes, Malcolm C. and	5A L&B Texas Hill Rd.		3,850
Marion	L&B 10 Bayley Ave. L&B 18 Winter St.	15,100	
	L&B 20 Russell St.	13,220 14,220	
	L&B 1 High St.	15,900	58,440
Cayes, Reginald	L&B 12 Avery Street  L&B 3 Avery Street	9,880	9,880 9,540
Heirs of Clarence			·
Chapman, Sr. Chapman, John W.	80A Y&B New Hebron Rd. L&B 12 Merrill St.		9,310 13,180
			10,100
Chase, Anthony B.	L&B 1 So. Main Street L& B 3and 5 Warren St.	7,990 6,930	
	3/4A L&B 1 Warren St.	11,320	00.100
Chase, Anthony B.	L&B 7 Warren Street 20A Rogers Land	6,920	33,160
	off Thurlow Street		200
Chase, Anthony	200A Russell and Glynn Land—off Thurlow St.	1,000	
	8A Russell Land	·	4.000
Chase, Anthony B.	off Pleasant Street 120 A Currier & Gorley	80	<b>1,08</b> 0
	Land—So. Plymouth		1,200

NAME	DESCRIPTION AND VALUE REAL AND PERSONAL PROP		TOTAL
Chase, Anthony B.	L&B 7 So. Main Street 1A Jones Orchard	16,020	
	Route 3 Baird Lot—Warren St.	60 1,370	17,450
Chase, Arthur R. &		<b>-,</b>	,,
Helen	L&B 153 Highland St. Stock in Trade	17,150 400	17,550
Chase, Flora	L&B 25 Russell St.		11,660
Chase, Fred	L&B 32 Emerson St		13,710
Chase, Jessie W.	L&B 23 Russell St.		16,020
Chase, Lee Heirs of Robt. M. Chase	25A Kidder Land—Rte. 3A 10A Part of Robie Land		250
110115 01 10000. 111. 011400	Thurlow Street		100
Chellis, Delbert I.	L&B 29 Merrill Street		9,580
Cheney, Walter A. & Anita	L&B Yeaton Road		15,240
Cheney, Walter A. &	T 0 D T 0 3 F 1 G		
Anita Chaiggan Tamas	L&B 58 Main Street L&B Crescent Street		28,310
Chaisson, James Chaisson, Est. Patrick	L&B Cookville Rd.		7,870 5,150
Chivell, Joseph G. & Louise	3A L&B Fairgrounds Rd.		
Churchill, George L. &	on Lab Paligiounds Rd.		8,550
Clarine	L&B 2 Bridge Street		4,070
Churchill, Morris & Ruth	1A L&B S/S Cummings		
Clapper, Ernest W. and	Hill Road		5,290
Winifred	5A L&B Cummings Hill Rd.		6,990
Clark, Leroy S. & Etta A.	½ A L&B Loon Lake Rd.		3,010
Clark, Roger C. & Ruth	15A L&B Loon Lake Rd.		4,620
Clark, Veranus &	L&B Loon Lake		4,740
Carolyn	I P.D 12 Troughours Ct		0.000
Clay, David	L&B 13 Hawthorne St. L&B 39 Merrill St.		8,890 4,920
Clay, David	L&B Loon Lake	3,150	1,020
~! <b>~</b>	Lot Loon Lake	250	3,400
Clay, David & Ruby	L&B 28 Merrill St.		10,760
Clay, Heirs of Elmer	40A Land—S/S Old Hebron Road		400
Clay, Frances F.	L&B Highland Street		20,670
Clay, John G. and Jessie	L&B 56 Langdon St.		15,420
Clay, Sam	L&B Loon Lake		3,050
Clay's News Stand Clement, F. W.	Stock in Trade 100A Pasture & Wood Lot		13,000
Cicinonia, 1. W.	Took Lasture & Wood Lot		500

Cleweland, Carl 36A L&B Reservoir Rd. 1,070 Cleveland, William W. 17A Land Reservoir Rd. 170 Clifford, Arnold B. & 5A L&B New Hebron Rd. 6,760 Clifford, Chester B. 80A L&B New Hebron Rd. 8,860
Cleveland, William W. 17A Land Reservoir Rd. 170 Clifford, Arnold B. & Glenna 5A L&B New Hebron Rd. 6,760
Clifford, Arnold B. & Glenna 5A L&B New Hebron Rd. 6,760
Clifford, Chester B. 80A L&B New Hebron Rd. 8.860
Clifford, Earl L&B New Hebron Rd. 7,320
Stock in Trade 3,000 Clifford, Earl M. and
Virginia L. 2½ A L&B New Hebron Rd. 4,040
Coburn, Frederick H. &
Hazel 3A L&B Reservoir Rd. 3,654
Trailer 4,166 7,820
Cochran, Elmore K. &
Patricia L&B 1 Wentworth St. 9,540
Coffey, Earl A. L&B 14 Russell Street 9,460
Coffin, Scott 68A L&B 96 Highland St. 15,770 20 Cows 3,000
Other Cattle 325 19,095
Colbath, Robert D. and
Eleanor L&B Tenney Mountain 19,050
Colburn, Earl K. &
Erma 3A L&B Fairgrounds Rd. 6,180
Cole, Katherine L&B 8 Pleasant St. 12,940
Coleman, Chalice B. Trailer—20 High St. 3,490
College Motors Stock in Trade 5,000 Comeau, Joseph L&B 191 No. Main Street 1,630
Comeau, Joseph L&B 191 No. Main Street 1,630 Concannon, Anna H. L&B Main Street
First National Store 93,110 93.110
Connary, Merlin F. and
Jeanette L&B 31 Emerson St. 15.710
Conner, Ethel F. L&B 12 Bayley Ave. 13,580
Conrad, Doris B L&B 61 Langdon St. 11,930
Conway, Natalie L&B 4 Cooper Street 8,400
Corbat, Marcel 4A L&B Rte. 3A South 1,900
Corliss, Mabel and Leonard King L&B D. W. Highway 6,750
Leonard King L&B D. W. Highway 6,750 Corson, Richard A. and
Leila Corson Lot—Fairgrounds Road 500
1A L&B Cooksville Rd. 12,330
Cote, David G. & Joan L&B Cooksville Road 9,220
Coursey, Clarence & Betty Jane 4A L&B Quincy Road 7.610
Betty Jane 4A L&B Quincy Road 7,610

NAME	DESCRIPTION AND VALUE		TOTAL
Covill, Theodore M. and Ilene	L&B Fairgrounds Road		11,840
Cowan, Leonard & Betty	L&B Garland Street		12,050
Crane, Henry D. Jr. and Emily	L&B 9 Rogers Street		21,180
Cresswell, Charles E. & Florence			
Cromey, Frank W. and	L&B 18 Highland Ave.		11,320
Margaret Cromey, Frank &	62A L&B Rte. 3A South		13,980
Margaret Cronin, John	½ Int. Knight Field 22A Land Cummings		510
Cronin, John J. and	Hill Road		100
Marjorie	1A L&B N/S Cummings H Road	7,140	
Crowell, Edward B	½A Land S/S 12A L&B Weeks Street	100	7,240 26,350
Crowley, Robert J. Cummings, Heirs of Iva		8,010	10,960
Currie, James E. and Margaret K.	40A Land—Rte. 3A South	400	8,410
Currier, Mary H. Currier, Preston B.	L&B Maple Street L&B 53 Langdon Street		17,450 8,450
and Mary Currier, Richard G.	1A L&B Highland St.		17,290
and Jeannette	L&B Chiasson Road Lot Chiasson Rd.	<b>5,</b> 630 50	5,680
Curtis, Raymond and Louise	3A L&B Hunt Road		4,060
Roger, Roy and Oscar Cushing	48A L&B Reservoir Rd.		4,570
Cushing, Oscar and Eleanor M.	L&B Fairgrounds Road		10,000
Cushing, W. C. & Son	L&B 41 Merrill Street Stock in Trade	3,240 1,900	5,140
Cushing, Wallace C., Sr.	L&B 42-44 Merrill St.	11,210 16,310	
G 11 WY	L&B 46 Merrill Street L&B 48 Merrill St.	12,270 9,840	49,630
Cushing, William	1 Boat		300

NAME	DESCRIPTION AND VALUE		TOTAL
Cutter, Richard	L&Trailer Fairgrounds Rd.		3,000
Daigneault, Martin J. & Dorothy	L&B Highland Street		21,980
Davis, Abraham L.	12A L&B Yeaton Road		1,990
Davis, Alan H. & Ann Davis, Frank K. and	L&B 30 Pleasant St.	2.010	10,870
Edith	L&B Cummings Hill Road L&B Route 25 North	6,910 5,360	12,270
Davis, James & Mary	Trailer Loon Lake Road		3,200
Davis, Raymond F.	100A Robie Lot		
	Pike Hill		700
Davis, William	15A L&B Bell Road	4 = 0	2,600
Davison, Jane B.	15A Wood Lot—Bell Rd. 20A Land Rte. 3A South	150 300	450
Day, Heirs of Donald	L&B 32 Pleasant Street	000	8,010
Day, Gladys	L&B 8 Cooper Street		8,540
Day, Heirs of James F.	L&B 28 Pleasant St. L&B 17 Pleasant Street		6,060
Deachman, Harriet Dearborn, Barbara	Land-Buckland Ave.		9,340 1,270
Dearborn, Dennis C. and Barbara S.	L&B 10 Wentworth Street		20,410
Dearborn, Earl J. &		0.00	
Marion	Lot 5 Loon Lake Lot 6 Loon Lake	860 520	1,380
Dearborn, Earl J. &	Lot o Loon Lake	520	1,500
Marion	Lot 1 & Camp—Loon Lake Lot 8	$3,780 \\ 250$	
Deceleration Banks & Marian	Lot 9	250	4,280
Dearborn, Earl & Marion	Lot 10—Loon Lake Lot 12	$\begin{array}{c} 250 \\ 250 \end{array}$	
	Lot 13	250	
	Lot 7	730	1,480
Dearborn, George L.	Lot—Loon Lake		130
Dearborn, Janet C. Dearborn, Lillian	L&B Highland Street L&B Loon Lake	2,250	3,690
	Land Loon Lake	450	2,700
Dearborn, Robert W.	104 T 0 D 00 T 1		44.000
& Adeline Deming, Lawrence E. &	10A L&B off Thurlow St.		11,830
Celian	L&B 7 Wentworth Street		7,900
Desmarais, Arthur J.	5A L&B 11-13 Warren St.		11,320
Dewitt, Reginald F.	L&B 30 Emerson Street Lots 12-13 Randolph St.	17,950 1,460	19,410

NAME	DESCRIPTION AND VALUE OF REAL AND PERSONAL PROPERTY	TOTAL
DeWitt, Reginald F. &		
Phyllis	L&B 174 No. Main Street	20,420
Dicey, Arthur R. Sr.	40A Mitchell Lot of Bridgewater Mt.	200
Dickinson, Marion	L&B Reservoir Rd.	7,000
Dolloff, Grover and		
Eleanor	L&B 9 Pleasant Street	12,700
Evans, Virginia and Eugene Dooley	L&B Loon Lake	3,940
Dore Diner, Inc.	L&B 105 No. Main St.	29,020
Dow Associates, Inc.	L&B North Main Street	20,020
	Jenny Station 26,640	0-040
Description D	Stock in Trade 600	27,240
Dow, Jr., Willie B. Downing, Edward and	1 Boat	25
Julia Julia	15A L&B Fairgrounds Rd. 7,050	
D T. 1: 35 1	Lot Fairgrounds Rd. 560	7,610
Downing, Leslie M. and Thelma	60A Renfrew Lot	
2 11C11114	Beech Hill Road	600
Downing, Lewis R. and		
Rosalie	L&B 18 Thurlow Street L&B 8 Garland Street	9,310
Draper Corp. Drea, John P.	9A Land—Rte. 3A South	13,750 740
Driscoll, Paul F. Trustee	L&B 4 Bridge Street	5,210
Driscoll, William J. &	I O D O Douglalate Ct	10.790
Virginia Drown, Reginald E. &	L&B 2 Randolph St.	12,720
Maria	10A L Rt. 3A, South	990
Duguay, William &	T 0 D 00 D1 1	
Elizabeth	L&B off Right of Way Loon Lake	5,050
Duncan, Geraldine	Trailer Fairgrounds Rd.	4,670
Dunlap, Laurice and		,
Helga	Land—Crescent Street 650 Trailer 2,800	3,450
Dunn, Robert G. and	1 raner 2,000	3,400
Virginia	L&B 21 Wentworth Street	11,590
Dunsmore, Alan N. &	Hill Dood	4 050
Mabel G.	Hill Road Lot & Trailer Beech	4,850
Durand-Haley Post		
No. 66	Land—South Main Street	1,680

NAME	DESCRIPTION AND VALUE OF REAL AND PERSONAL PROPERTY	TOTAL
Durand, Otto D. and		
Constance	L&B 4 Maple Street	12,320
Durgin, Charles B.	Stock in Trade	6,000
Durgin, Charles & Elizabeth	I & D. Cummings St	14,330
Durgin, George	L&B Cummings St. L&B 12½ Green Street	4,050
Durgin Oil Co.		690
Dargin On Co.		175 5,865
Durgin, Paul	10A Part of Holmes Lot	100
Dustin, Anna E.	6A L&B Loon Lake Road	7,580
Eagan, Earline F.	L&B 19 Maple Street	15,400
Eastman, Clifton K.	35A L&B Rte. 25 North	9,580
Eastman, Grace M. Alice Eastman	L&B 12 Hawthorne St. L&B 6 Hawthorne Street	11,420 8,280
Ecker, J. Leonard	L&B Loon Lake	8,280
Edgar, Thomas M. &		
Almeria	L&B Loon Lake	5,600
Edgell, Charles Edgell, Wilhelmina	L&B 56 Highland St. L&B 73 Highland St.	13,120 12,250
Ehrlich, Gert and	ECD to Highland St.	12,200
Anne A.	5A Land—Rte. 25 North	100
Elliott, Donald & Carol Elliott, Eleanor M.	L&B Fairgrounds Rd. L&B 22 Highland St.	8,520
Elliott, Malcolm E. &	L&D 22 Highland St.	11,530
Josephine	100A L&B Texas Road	8,710
Elliott, Perley &	F4 7 0 D 0 111 D 11 D 1	0.000
Nancy Wright Elliott, Robert J. &	5A L&B Smith Bridge Rd.	3,820
Carole	L&B 1 Edmunds Ct.	5,390
Elliott, Ruby B.	2A L&B E/S Rte. 3	5,190
Ennor, Lewis M.	7A L&B 225 No. Main St.	9,730
Esty, Alan E. Evans, Donald E. and	75A Land—Hoyt Hill	380
Priscilla A.	L&B 7 Avery St.	8,960
Evans, Josephine	2A L&B Texas Hill Rd.	6,390
Evans, Heirs of Mary L.	30A L&B Nutting Land	150
Evans, Theodore H. &		
Stella	L&B Cummings Street	14,020
Ewens, Eric C. and Ellen	1A L&B W/S Route 3 7, 12A Land E/S Rte. 3	510 80 7,590
Farina, Gerritt & June	L&B Fairgrounds Road	11,640
Farley, James	Stock in Trade	31,500

NAME	DESCRIPTION AND VALUE		TOTAL
Farley, James F.	L&B 36 Langdon St.		10,870
Farley, James Farmar, Arthur G. &	L&B 14 Hawthorne St.		23,820
Mary	8A L&B W/S Rte. 3 Stock in Trade	13,560 400	13,960
Farrington, Hugh and Clara	40 L&B E/S Route 3		19,850
Faust, John R. and Cynthia	2½A L&B W/S Route 3		10,660
Fauver, Alfred N. & Bertha	100A L&B Old Hebron Rd.		24,100
Fauver, Alfred N.	L&B School Property	1,980	
Fauver, Alfred N.	100A Wood Lot, Texas Hill 100A Land, Texas Hill Rd.		2,980 1,000
Feinen, George	L&B 40 Highland St.		16,130
Fellows, Francis and			
Maxine	2A L&B 8 Emerson St. Stock in Trade	21,230 500	21,730
Fellows, Robert	Trailer Texas Hill Road		400
Ferguson, John M. and Bertha	7A L&B Route 3A South		2,690
Finn, Raymond T.	6A Land Route No. 3		11,580
First National Stores, In Fitch, Corliss F. &	c. Stock in Trade		39,800
Clarese	<b>1A L&amp;B</b> E/S Rte. 3	10,710	10.000
Fitzgerald, Gerald D.	1A Land W/S Route 3	210	10,920
& Helen C. Fitzmorris, Edward J.	L&B 80 Langdon St.		10,450
& Doris	L&B D. W. Highway		8,610
Flanders, Clarence Flanders, Edna, Mario Osborne and Dorothy	80 L&B Smith Bridge Rd.		4,190
Wright	62A L&B Fairgrounds Rd.		1,790
Flanders, Gladys Flanders, Lawrence H.	Lot W/S Avery Street L&B 10 Winter Street		820 8,980
Flanders, Lawrence L.	Land—Kimball Lot—Rte. 3	150	
Flanders, Marion and	L&B E/S Route 3	1,040	1,190
Sadie Flanders, Richard A.	L&B 39 Langdon St.		10,520
and Edna May	L&B Fairgrounds Road		14,670

NAME	DESCRIPTION AND VALUE OF	Y	TOTAL
Fleming, Stella A. Fletcher, Fred		,260 ,040 560	7,180 14,860
Fletcher, Roscoe P.	65A L&B Yeaton Road 8 150A Morse Pasture off Rte. 3A South 1	,890 ,500	
Fligg, J. Howard and Gertrude	28A Wood Lots—Rte. 25 No.  2A L&B Texas Hill Road	140	10,530 6,060
Flynn, Mrs. Robert M. Fogg, Daniel S. and Alice	L&B D. W. Highway  L&B 1 Langdon Park Rd. 9	,510	11,140
Fogg, Robert & Irene I.	1 Boat 6A Land W/S Chaisson Rd.	100	9,610 120
Foley, John C. and Marilyn Forbes, Bertram L. Jr.	L&B 18 Langdon St.		10,640
and Polly Forbes Forbes, David C.	L&B 20 Pleasant Street 1500A Land S/S Route 25 & 3A		7,770 3,000
Fortune, James M. & Genevieve	95A Campbell Land & Nichols Pasture		950
Fosio, Horbert C.	Stock in Trade 5	,960 ,000	26,960
Fosie, Herbert C. Foster, Heirs of Christabel	L&B 17 Langdon St.  L&B 180 North Main St.		6,580 17,770
Foster, Est. of Edwin J. Foster, Eliza & Alice P.	L&B 178 No. Main St. 37½A Land off Highland St. 2½A L&B 150 Highland St. 16.	950 230	15,060 17,180
Foster, Frank H. & Millicent	L&B 49 Merrill Street 9	,600	
Fracher, Edmund L. Fracher, Mrs. Emma Fracher, Mrs. Emma	Lots 4-5-8-9 on Merrill St. 2 Land rear 103 Main St. L&B 103 No. Main St. L&B 8 Gould Terrace	,410	12,010 1,810 25,110 12,210
Fracher, Henry and Margaret Francesco, Louis and	107A L&B Oak Ridge Rd.		17,120
Dorothy Dorothy	L&B 32 Merrill St.		14,030

NAME	DESCRIPTION AND VALUE REAL AND PERSONAL PRO		TOTAL
Francis, Charles &			
Gladys Engagin John D	L&B Loon Lake	000	5,400
Francis, John D.	Lot Loon Lake 1 Boat	200 <b>275</b>	475
Franconia Paper Corp.	1231A Chase, Berry & Sargent Land		6,155
Franusiak, Walter J. and			16,300
Pauline Freeman, Harold C. and	L&B 71 Highland St.		10,500
Glenn	L&B 1 Cummings Street		11,750
Freeto, Neale and Barbara	T 0 D F1 Dl. amant Charlet		10.020
French, Beatrice J.	L&B 71 Pleasant Street L&B 39 Pleasant Street		10,920 8,520
French, John and Hope	3A Franconia Lot		100
Frey, Robert H. and Joan	7A L&B Reservoir Rd.	10,950	
	1 Boat	50	11,000
Frontenac Ski Area, Inc.	70A L&B off W/S Rte. 3 S/S Parker Street		27,800
Fuller, Chester &	5/5 Tarker Street		21,000
Eleanor	L&B 38 Merrill Street		6,900
Gadd, Thomas Gallagher, John and	45 L&B D. W. Highway		38,100
Vivian	L&B D. W. Highway		10,010
Gallinger, Janice Geissler, Herman A.	L&B 11 Rogers St. Factory Building	1,100	22,970
	Stock in Trade	850	1,950
Geissler, Hermann P.	180A L&B off Rte. 3A South		9,030
Gekas, Anthony G. and			
Irene C. Gemmellaro, Dr. Salva-	L&B 51 Main Street		13,090
tore P.	L&B D. W. Highway		14,740
Gendron, Heirs of Ovila	L&B 218 No. Main St.		3,220
General Electric Pension	Leb 210 IVO. Main 50.		0,220
Trust c/o The Atlantic			
Refining Co.	L&B 139 North Main St.		39,050
George, Gertrude	L&B 144 Highland St.		9,100
Gerry, Herbert A. and Harriet	5½ A L&B D. W. Highway		41,890
Geyer's Drug Store	Stock in Trade		16,000

NAME	DESCRIPTION AND VALUE REAL AND PERSONAL PROP		TOTAL
Geyer, John A. and Ida	L&B Stage Coach Rd. L&B Cummings St. Stock in Trade	26,650 2,640 1,240	30,530
Geyer, Leonard	Land Stage Coach Rd.		1,000
Gilbert, Alfred P. and Marion	L&B 18 Warren St.		8,960
Gilbert, O'Rundle and Ann W.	4A Land—rear D. W. Hwy.	510	
Gilbert, Robert M. Gilman, Alice	Ell & Barn—D. W. Hgwy 125A L&B Chiasson Rd. L&B 12 Randolph St.	7,050	7,560 9,020 12,530
Gilman, George & Eleanor	L&B 6 Crawford St. Stock in Trade	10,550 250	10,800
Gilman, Harry & Evelyn	I & D. 40 Diagram Ct		
Gilpatrick, Ralph and	L&B 42 Pleasant St.		10,700
Edith Gisler, Joseph & Hedwig Glidden, Thomas W. and	100A L&B Texas Hill Rd. L&B Fairgrounds Road		3,520 7,920
Bobette Glover, Elmer	L&B Reservoir Road 10A L&B New Hebron Rd.		7,820 2,600
Glover, Harold Gobbler Dining Room	L&B Texas Hill Road 11A L&B Rte. 25 North Stock in Trade	8,850 500	2,950 9,350
Godbout, Gerald L. Goulart, Thomas F. and	Stock in Trade		6,900
Mary Gould, Charles A.	L&B Tamarack Drive	4.040	15,260
· ·	L&B No. Main Street Stock in Trade	4,640 2,000	6,640
Gould, Charles A. and Meda	L&B Reservoir Rd.		11,160
Grant, Arnold J.	Land—Thurlow Street		1,360
Grant, Christine S. Grass, James E. and	Land—Texas Hill Rd.		150
Esther Graves, Allard	L&B Crescent St. Ext. L&B South Main Street		11,420
Graves, Sherburn R. Graves, Theodore and	Theatre 9A Land—Thurlow St.		<b>2</b> 9,620 90
Dorothy Gray, Althea G.	25A L&B N/S Parker St. Land Beech Hill Rd.		7,030 100
Gray, Arthur F. & Marcia	L&B 48-50 Highland St.		10,570

NAME	DESCRIPTION AND VALUE REAL AND PERSONAL PROF		TOTAL
Gray, Bernard N. and			
Althea	3A L&B Fairgrounds Rd.		7,860
Gray, Joseph & Amanda	3A L&B Smith Bridge Rd.		5,890
Gray, Lewis M. Jr. and Elizabeth	L&B 6 Pleasant St. Ext.		9,160
Green, Reginald P. and			
Jane	L&B 10 Broadway		6,200
Green, William &			40 = 40
Annette	L&B Maple Street		19,760
Greene, Milton E.	L&B 46 Pleasant St.		7,660
Greenwood, Gladys	Land Beech Hill Rd.	500	4.000
	Trailer	3,560	4,060
Gross, Clarence E. and Edith Gross	10 L&B Rte. 3A and		
Edith Gloss	25 West		11,640
Guemple, C. E.	38A Jenkins Lot		390
Guinan, Dorothy	L&B 80-82 Highland St.		16,600
Guinan, Theodore A. Jr.	Stock in Trade	10 0 4 0	24,850
Gulf Oil Corp.	L&B So. Main Station L&B R. R. Square	18,240 6,690	
	Pumps and Tanks	2,000	
	Oil Tanks	9,620	36,550
Gulf Oil Corp.	Stock in Trade		8,300
Gulf Oil Corp.	Stock in Trade		4 500
	At Main St. Station		1,500
Gushea, Emmett and Anne	L&B N/S Parker Street		8,700
Haartz, Luther	1 Boat		25
Hadley, Stanley	L&B 1 Crawford Street		6,960
Hale, Robert F. &			
Beverly	L&B 19 Broadway		10,440
Haley, Donald and Pearl	3A Land—Rte. 3A Trow land and Jones Lot		30
Hall, D. Sheldon	25A L&B Beech Hill Rd.		9,270
Hall, Ethel S.	L&B 14 Broadway		10,970
Hall, Est. of Harley W.			0.450
c/o Mrs. Lona Hall	1A L&B E/S Rte. 3		2,450
Hall, Samuel G. &			
Berenice & John R. & Hope French	715A Land off Rte. 3A		
comi in a grope i renen	South		13,390
Hammond, Everett F. and			·
Anna	10A L&B Beech Hill Rd.		11,925

NAME	DESCRIPTION AND VALUE		TOTAL
Hammond, Everett G. & Norma	L&B Batchelder St.	13,100	
11011114	1 Boat	425	13,525
Hanaford, Frank	4A L&B W/S Rte. 3		9,470
· ·	1A Land—Texas Hill Rd.		350
Hansen, Relma S.	1A L&B S/S Cummings		
	Hill Road		7,180
Hanson, Arthur and Elizabeth	1 A T CD Thurston Street		22.050
	1A L&B Thurlow Street		33,850
Harding, Harry H. Harding, Jessie	Land—Cummings Hill Rd. L&B Cummings Hill Rd.		110 7,010
Harold, Herbert	Trailer Fairgrounds Rd.		3,830
Harris Bros.	Stock in Trade		15,500
Hart, A. Roger	1 Boat		175
Hartman, Paul E. & Jane D.	L&B 18 High Street		12,950
Hartman, Van A. and			12,000
Beatrice	L&B Stage Coach Rd.	17,020	
Hanvoy Est of Esthon	Land Stage Coach Rd.	1,000	18,020
Harvey, Est. of Esther	1A L&B Highland St. Stock in Trade	12,420 $1,400$	13,820
Haskell Toy Shop, Inc.	Stock in Trade	2,100	8,800
Haskell, Robert A. and	T 0 To 4 E 2 TT 11 1 0 0		
Joyce	L&B 151 Highland St.		13,170
Hastie, W. Glen and Gladys	L&B 19 Wentworth St.		10,670
Hatch Dairy, Inc.	Machinery	6,000	20,010
	Stock in Trade	300	6,300
Hatch, Cecil	L&B Rte. 3A & 25 West		16,210
Hatch, G. Cecil Havlock, Elwood & Aletea	L&B Rte. 3A&25 West		15,850 8,620
Hawes, Linwood A. and			0,020
Margaret	L&B 33 Merrill St.		12,690
	L&B 1 Randolph St. L&B 28 So. Main St.	44.000	22,270
Heal, Edwin L. & Son	Stock in Trade	44,200 38,450	82,650
Heal, Edwin L. & Gladys	L&B 140 Highland St.	21,140	02,000
	Smith St. Lot	200	
	3A Richards Lot off Tamarack Drive	150	21,490
Heal, Edwin L., Gladys	Tamarack Drive	100	21,430
& Edwin W.	Lot Smith Street		200
Heinstrom, Edward R.	25 A Lond Dt- 0		0.40
and Theda	35A Land Rte. 3		840

NAME	DESCRIPTION AND VALUE O	* .	TOTAL
Henderson, George F.	L&B Maple Street		13,100
Noseworthy, John & Ruth and Harry and	Lab Maple Street		13,100
Edna Herbert	L&B 88 Langdon St.		14,720
Hicks, Vivian L,	5 3/4A L&B Fairgrounds Road		2,950
Hill, Katherine	2A Land rear Fairgrounds Road		20
Hillier, Clifford and			
Helen M.	L&B 25 Wentworth St.		9,530
Hinds, Bernard C.	L&B 9 Bayley Ave.		12,740
Hixon, Dawn R.	9A Cummings Hill Rd.		90
Hoagland, Hazel	1A L&B Texas Hill Rd. 5A L&B 9 Thurlow St.		5,620 8,590
Hobart, Hazel Hobart, Kenneth A.	3A L&B 9 Thurlow St. 3A L&B E/S Rt. 3		10,290
and Hazel			
Hodgkins, Willard H. and Helen M.	L&B 37 High Street		11,330
Hogan, James J. and	7.0 D 40 35		10.000
Nancy Holland, Raymond B. and	L&B 16 Merrill Street		10,920
Carolyn	L&B 27 Highland Ave.		14,560
Holland, Robert C. and	Dab 21 Highland 1110.		11,000
Clarice	L&B 17 Thurlow St.	7,020	
	1 Boat	50	7,070
Holt, Grace	1A L&B W/S Rte. 3		2,410
Holt, Woodbury and	1 A I am J W/G Damba 9		640
Jacqueline Holt, Woodbury and	1A Land W/S Route 3		640
Jacqueline	1A L&B W/S Rte. 3		5,370
Homer, Russell S.	L&B 35 Merrill Street		10,960
Houghton, Harry B. and			15 500
Alice Houghton, Herbert W. &	L&B 13 So. Main St.		15,700
Grace Grace	L&B & Trailer Pleasant St.	6,900	
G-1000	Lot N/E Pleasant Street	690	7,590
Houston, Ellen Jane	L&B 13 Pleasant St.		6,660
Houston, Norman J. and			
Rose Marie	L&B 4 Gould Terrace		9,180
Howard, Wesley C. Sr.	T&D 11 Dlongant Ct		14 000
and Dora Howe, Margaret	L&B 11 Pleasant St. L&B 91 Highland St.		14,900 15,750
iiowe, margaret	Las of Highland Do.		10,100

NAME	DESCRIPTION AND VALUE		VALUATION
Howes, Forrest C. and Olive	L&B 28 Winter St.		5,760
Howes, Forrest E. and	L&B 26 Willier St.		5,700
Louis	L&B Texas Hill Road		7,390
Hubert, Marilyn and	T 0 D 00 M 11 Ct 1		0.100
Conrad	L&B 23 Merrill Street L&B 107-109 No. Main		9,190
Huckins, Charles N. Huckins, Edith M.	L&B 8 Rogers Street		42,030 5,000
Huckins, Edwin and	Lab o Rogers Street		0,000
Norma	1A Land W/S Rt. 3	10	
	80A Land E/S Rt. 3	1,480	1,490
Huckins, Milton W.	15A Pasture Land L Great Horse Pasture	$\begin{array}{c} 150 \\ 360 \end{array}$	510
Huckins, Stanley H. and	L Great Horse Fasture	300	310
Nina	34A Land Dick Brown Rd.		
	3 Cows Other Cattle	$\begin{array}{c} 450 \\ 650 \end{array}$	10,210
Hudson, Marion	L&B 8 Merrill Street	000	10,560
Humble Oil and			,
Refining Co.	L&B 131 North Main St. Pumps and Tanks	39,580	19 165
Hunt, Lawrence	L&B Fairgrounds Road	2,585	42,165 9,600
Hurme, Veikko O. and			
Eugenia Hussey, Harold O. and	3A L&B Thurlow Street		19,590
Harriett	38A L&B Quincy Road	10,490	
	55A Land Quincy Rd.	450	10,940
Hussey, Harold O. and Harriett	22 Cows	2 200	
Harriett	2 Reg. Cows	$3,300 \\ 450$	3,750
Hutchins, Harry R. and			
Shirley Hutchins, Howard K.	L&B 12 Wentworth St.		12,530
and Beatrice	L&B W/S Rte. 3	7,100	
	Land E/S Rte. 3	80	7,180
Hutchins, Royce H. and Barbara	23A L&B Fairgrounds Rd.		10.000
Hyland, Kerwin E. and	23A Lab Pangrounds Rd.		10,980
Jean	25A Land Chaisson Rd.		500
Inkell, Oscar Ireland, Chester and	1A L&B Beech Hill Rd.		6,650
Lois Lois	2A Land Pike Hill Rd.	100	
	35A Land Fairgrounds		450

NAME	DESCRIPTION AND VALUE REAL AND PERSONAL PROP		TOTAL
Ireland, Chester and			
Lois	L&B Yeaton Road	10,180	
	2A L&B Yeaton Rd. Home	16,690	
	30A Gibson Lot Res. Rd.	300 d. 180	97 950
Ireland Lumber Co., Inc.	7A Johnson Lot—Yeaton R Saw Mill	a. 180 7,310	27,350
Tretand Edinber Co., Inc.	Stock in Trade	18,000	25,310
Jackson, Stanley W. and		ĺ	
Susan W.	75A Land Rte. 3A South		750
Jacques, Donald Jacques, Josephine B.	Stock in Trade L&B 3 Langdon Park Rd.	12,170	2,200
acques, aosephine B.	L&B Merrill Street	600	12,770
Jacques, Nelson A.	L&B 34 High Street	11,300	, , ,
	20A L Cummings Hill Rd.	190	10.000
Inaguag Malgan	100A W/S Rte. 3 Road Machinery	1,200	12,690 2,400
Jacques, Nelson Jacques, Nelson	1A Land for TV Tower		2,400
Jacques, Neison	Stage Coach Road		2,000
Est. of Elmer Jenness	6 2/3A, 1/3 Int.		_,,,,,
	Roger Intervale Lot	70	
	10A Mitchell & Glynn Lots	100	050
T T1. T 1	Atwood & Forbes Land	180	350
Jenness, John L. and Clara	6 2/3A, 1/3 int. Rogers		
Olara	Intervale Lot		70
Jenness, Kenneth A. and Nellie E.	45A L&B Texas Hill Rd.		4,900
Jenny Mfg. Co.	Pumps & Tanks		1,200
Jenness, Est. of Nora	10A Holmes Lot		100
Johnson, John	L&B 7 Crawford Street		10,740
Johnson, Ray C.	55A Land D. W. Highway		550
Jones, Clarence H.	L&B Fairgrounds Road		11,640
Jones, George and Alice	7A L&B Cummings Hill Rd.		4,360
Jones, Newell H. &			
Norma M. Gleason	L&B Loon Lake	3,630	,
	10A L, Loon Lake	400	4,030
Jordan, Albert D. and	TODET DI D. I		19 500
Louize	L&B 5 Langdon Pk. Road		13,580
Jordan, Heirs of Clara	3A L&B River Road		1,610
Jordan, Clarence C. and Mary	Land E/S Rt. 3		1,000

NAME	DESCRIPTION AND VALUE REAL AND PERSONAL PROPE		TOTAL
Jordan, James R. and			
Marguerite B.	Back Land Loon Lake	750	
	Let 1—Loon Lake L&B Loon Lake	$500 \\ 2,770$	
	Lot 2—Loon Lake	1,980	6,000
Joyce, Sumner W. and	not 2 Hoon hanc	1,000	0,000
Phyllis E.	6A L&B off Quincy Rd.		6,600
Kaiser, Wolfgang W.	Trailer on N. Jacques Land		200
Kearney, Marcia	L&B 55 Langdon Street		7,510
Keeney, Robert L. &			
Jeannette	L&B 55 Pleasant St.	8,740	10740
Kegan, Edith M.	Stock in Trade 10A L&B Rt. 3A South	8,000	16,740 7,690
Kelley, Henry T. and	TOA L&B Rt. SA South		1,000
Mary	23A L&B off 3A 25 W	5,960	
	1A Garage & Land	6,200	
	Stock in Trade	3,500	
Vollar Managers	Pumps and Tanks	800	16,460
Kelley, Margaret	L&B Russell Terrace Stock in Trade	7,120 $400$	7,520
Kelley, Willis and	Stock in Trade	400	1,020
Carolyn	Land & 2 Trailers		
	Quincy Road		5,350
Kelly, Vernon G.	L&B 83 Langdon St.		14,670
Kelsey, Eliza	L&B 8½ Rogers Street	1 440	7,970
F. W. Kendrick Co., Inc.	Sheds and Tanks R. R. Sq. Stock in Trade	1,440 1,400	
	L&B Rear So. Main St.	2,240	5,080
Keniston, Heirs of	nen neur pot mann pot	2,210	0,000
Everett A.	120A L&B Hebron Rd.	1,200	
	50A Yeaton Pasture	500	
Koniston Haine	50A Day Farm & Mt. Lot	500	2,200
Keniston, Heirs of Everett A.	71/ A Avery Let Ovill Pig	80	
Liverett A.	7½ A Avery Lot—Quill Pig 14A Kenrick—Cayes Lot	140	
	8½ A Russell Lot	90	
	9A Second Cutter Lot	90	400
Keniston, Heirs of			
Everett A.	20A 2 Swett Lots	200	
	25A Morse Lot 8A First Cutter Lot	250 80	530
Keniston, Malcolm L.	L&B 7 Garland St.	80	11,320
Keniston, Miriam and			11,020
Rachel	140A Y&B W/S Thurlow		
	Street		23,880

NAME	DESCRIPTION AND VALUE OF REAL AND PERSONAL PROPERTY		TOTAL
Kenneson, Guy	22A L&B Highland St.	14,180	4 F 000
V C: 1 D	Road Machinery	1,150	15,330
Kenney, Sidney R. Kenyon, John and Jeanne	L&B 141 Highland St. Loon Lake		7,490 50
Kerr, Donald W. and Alice	L&B 44 Langdon St.		13,360
Kidder, Maurice A.	8A L&B Rt. 3A South	7,190	·
King, John W. and June		800	7,990
Kingsley, Darwin P.	Hill Road Lot and Trailer		5,820
Kinsley, Chester and	Fairgrounds Road		6,520
Ethel	17A L&B Tenney Mt. Rd.		2,700
Kivi, Eino and Araminta	125A L Rt. 3A South		1,250
Klaybor, Margaret Klose, Fred W. and	1A L&B E/S Rt. No.		2,400
Bertha	100A Wescott Lot 90A L&B Old Hebron Rd.	$500 \\ 22,550$	23,050
Knight, Frederick and		,	
Nora Knight, Wayne H. and	3A L&B Rt. 3A South		10,520
Janet G.	5A L&B Yeaton Road		10,590
Kochellek, Jessie M.	L&B Reservoir Road		2,390
Kruger, Albert and Doris	Lot—Langdon Street		1,670
Laauwe, William and	Lot—Languon Street		1,010
Sadie	L&B E/S Rte. 3A		11,150
Lacourse, George A. and Ethel	6A L&B Cooksville Rd.		8,080
LaCroix, Lionel	L&B 137 Highland St.	17,250	0,000
I - El O-b W	Stock in Trade	4,560	21,810
LaFleur, Osborne W. and Mildred	L&B 47 Highland St.		13,790
LaFontaine, Frederick	Leb 4, Highland St.		10,100
L. and Patricia	Lot Avery Street		210
LaFontaine, Frederick L. and Patricia	L&B 63 Highland St.		10,670
LaFontaine, Frederick	Las of Highland St.		10,010
and Patricia	L&B Highland St.	24,900	97.000
Lamere, Blanche	Stock in Trade L&B 69 Langdon St.	3,000	27,900 8,500
Langlois, Edward	1 Boat		100
Lanoie, Émile	L&B 6 Gould Terrace		8,950

NAME	DESCRIPTION AND VALUE REAL AND PERSONAL PROP		TOTAL
LaPoint, John A. and			
Doris	L&B River Road		9,450
LaPoint, Rene and Ellen	L&B Fairgrounds Rd.		6,150
Largent, John R. Jr. and Josephine	L&B 12 Cooper St.		10,270
Largent, John R. Jr.	Stock in Trade		800
Lasher, J. Gordon and	200011		
Claire	L&B 54 Langdon St.	10,470	17 470
Latuch, Marguerite	Stock in Trade L&B Avery Street	7,000	17,470 3,160
Latulippe, Rene	40A Land off Rt. 25		200
Learned, Clifford B.	41/ A I and NI/C Itiahland	130	
and Hazer	4½ A Land N/S Highland 5A L&B 97 Highland St.	5,180	5,310
Learned, Hazel	L&B 99 Highland St.	7,030	
Leduc, Paul D. and	L&B 97 Highland St.	17,790	24,820
Florence	Lot N/S Rt. 25		400
Leduc, Paul D. and			
Florence	29A L&B Chiasson Rd. L&B Chiasson Rd.	5,950 3,600	9,550
Lenentine, Guy P. and	L&B Chiasson Rd.	3,000	9,000
Mary	L&B 4 Merrill Terrace		19,850
Lenentine, Halston O. & Jean	I f-P Stage Coach Pd		91 950
Lenentine, Halston	L&B Stage Coach Rd. Land Rte. 3 South		21,250 1,000
Lessard, Edgar W. Jr.	Trailer	1,820	,
	L&B 25 High St. Stock in Trade	15,670 15,000	32,490
Lessard, Heirs of	Stock in Trade	15,000	32,430
Edgar W.	L&B 117-121 No. Main St.	38,680	
Letendre, Gerald	Bldg. 121 No. Main St. Stock in Trade	6,710	45,390
Letendre, Gerald E.	Stock in Trade		16,700
and Elsie	L&B Stage Coach Rd.		22,800
Levoy, Milan C. and Doris	L&B 31 Merrill St.		11 220
Lewison, Wayne C. and	Lab of Merrin St.		11,330
Opal L.	1½ A Land N/S Stony		4 20
Lewison, Wayne C. and	Brook Road		150
Opal	3A L&B 1 Stony Brook Road		19,350
Linton, George H. and	I ID		4 50
Priscilla	Land Reservoir Road		150

NAME	DESCRIPTION AND VALUE REAL AND PERSONAL PROP		TOTAL
Little, Henry A. and			
Marion	L&B 63-65 Langdon St.		10,490
Little, Robert H. and Irene	L&B Loon Lake		4,000
Littlefield, Joseph &	2001 2011		-,
Edith	Langdon Land—Texas Rd.		600
Ljunggren, Elvira V.	13A L&B off Rt. 3A So.		2,470
Locklin, Estella Logan, Frank A. and	L&B D. W. Highway		11,130
Hilda	L&B 12 Broadway	11,060	
	L&B Hawthorne St.	360	11,420
Logan, Fred and Amanda Loizeaux, Suzanne	L&B 54 Pleasant St. L&B 70 Highland St.	17,330	7,000
Doizeaux, Duzanne	L&B 1 Summer Street	18,780	
	L&B 3A & 25 West	13,200	20.020
Loizeaux, Suzanne	L&B 8 Cummings St. 50A Land W. Plymouth	14,550	63,860 500
Lonergan, Joseph A.	oon hand w. Trymouth		000
and Mary	L&B S/S Pleasant St. Ext.		9,930
Long, Harold C. and Doris M.	L&B 15 High St.		14,440
Long, Joseph and Emma	L&B Highland St.		16,450
Loomis, William T. Sr.		10.000	
and Altha	L&B 37 Langdon St. Stock in Trade	13,330 200	13,530
Loon Lake Conservation	Stock III Trade	200	10,000
Assoc. Inc.	144 T 1611 D1		140
% Mrs. Gert Ehrlich Lovett, Ralph	14A Land-Chiasson Rd. L&B 23 Broadway	12,450	140
Lovett, Kaipii	1 Boat	150	1 2,600
Lower Intervale Grange	L&B E/S Rt. 3		3,310
Lurie, Samuel and Ruth Lyon, Marion	L&B 3 Weeks Street 5A Blodgett Place		13,490
•	Old Hebron Road		5,820
MacConnell, William P.	I PD I con I also		4 220
and Shirley MacDonald, Alan and	L&B Loon Lake		4,330
Arlene	2A L&B S/S Cummings		
M. D. 136	Hill Road		3,870
MacDonald, Boyd M. and Ann	Land	650	
*****	Trailer, Fairgrounds Road	5,670	6,320
MacDonald, John and	OAT OD TO O		10.400
Joan	8A L&B E/S Rt. 3		10,400

NAME	DESCRIPTION AND VALUE		TOTAL
MacDonald, William Jr. MacGregor, Caswell E.	L&B D. W. Highway		19,670
and Mabel MacKenzie, Malcolm C.	L&B Old Hebron Rd.		18,740
and Mildred	L&B 59 Langdon St.		11,480
MacLeod, Wendell C. and June	L&B 15 Langdon St.		7,500
MacNeil, Allen K. and Evelyn	L&B 24 Russell St.		11,400
MacPherson, Keith and Phyllis	L&B 100 Tobey Road		16,450
McAulay, Hazel	L&B off Smith Street		9,620
McCarthy, Constance	L&B 27 Russell Street		9,710
McCarthy, Thomas P. McCormack, Richard S.	L&B 22 High Street		17,730
and Janet	L&B Pleasant Street		9,800
McCrillis, Ruth	L&B 32 Highland St.		17,360
McCutcheon, Celia McCutcheon, Stanley McDevitt, William J.	L&B 29 Langdon St. 3A Land-Beech Hill Rd.		10,430 320
and Faith	L&B Loon Lake		5,290
McElroy, Dorothy W. McFarland, Ethel McGill, Sheldon R. and	140A L&B Hunt Road L&B Crescent St.		3,275 5,150
Miriam	L&B 5 Avery Street		7,020
McGlone, Barbara	L&B 10 Cummings St.		10,810
McIver, Frederick D. McIver, Frederick & Pauline	L&B 1 Garland St. 7A L&B off Smith St.		14,960 23,500
McLoud, Charles R. and			
Lois	L&B Fairgrounds Rd.	10,150	10.050
McLoud, Merlond E. Sr.	Stock in Trade Land Chiasson Rd.	2,500 160	12,650
·	10A L&B Fairgrounds Rd.	5,680	5,840
McLoud, Merlond McWilliams, Norman B.	Road Machinery	11	13,968
and Micheline Mackay, Blanche A.	3/4 A L&B D. W. Highway		15,830
Macri, Salvatore & Irene Madore, Percy and	8A L&B Fairgrounds Rd Lot Crescent Street		6,340 300
Theresa Marco, Lena D.	L&B 15 Wentworth St. 3A L&B Rt. 3A		9,300 1,260

NAME	DESCRIPTION AND VALUE		TOTAL
Marrer, Kenneth P. and Mary Jane	L&B Randolph St.		10 070
Marriott, Robert J. and			18,870
Freda A.	L&B Silver Street 1 Boat	17,720	10.000
Marsden, Harold and	1 Doat	300	18,020
Gloria	L&B Cummings Hill Rd.		160
Martel, Alice Martin, Leslie A. and	L&B 10 Rogers St.		9,670
Annie	100A L&B off Dick		
Martin, R. Preston	Brown Road 42A L&B Dick Brown Rd.	13,570	2,230
11410111, 10. 11050011	L&B Dick Brown Rd.	7,810	
Matthews, Harold W.	1 Cow L&B 43 Pleasant St.	200	21,580
Mayhew, James	Stock in Trade		9,940 9,000
Mayhew, James F.	Land Maple St. and Pleasant St. Ext.		2.000
Mayhew, James F. and	rieasant St. Ext.		3,960
Eileen	L&B Silver Street	18,530	
	Lots McLean Street 1 Boat	1,480 600	20,610
Mayhew, Kelsie W. and			
Mabel Maynard, Evelyn	L&B 61 Highland St. L&B 3 Keeble St.		12,650 10,040
Maynard, William and			
Henrietta White Mayo, Leo J. and	Shop—R. R. Square		600
Loraine M.	L&B 32 Russell Street		10,790
Melanson, Roy E. Merrill, Joan L.	75A Land, Plymouth Mt. L&B 51 Highland St.		380 20,680
Merrill, Leonard O.	L&B Highland Street		12,570
Merrill, Richard I.	50A Land S/W Plymouth		500
Merrill, Russell & Edna Merrimack Farmers'	L&B Batchelder St.		12,680
Exchange, Inc.	L&B R. R. Square	24,820	41 000
Miclon, Delphia &	Stock in Trade	17,000	41,820
Gertrude	7A Land W/S Rt. 3		820
Millar, James Miller, O. A., Inc.	L&B 11 Rogers St. L&B 150 No. Main St.	103,400	10,230
	Stock in Trade	90,000	193,400
Minickiello, Antonio and Doris	L&B 34 Pleasant St.	10,790	
	L&B 167 No. Main St.	14,340	25,130

NAME	DESCRIPTION AND VALUE REAL AND PERSONAL PRO		TOTAL
Minickiello, Dario L. &			
Elizabeth J.	L&B 7 Pleasant Street		17,500
	Land-Buckland Ave.		1,230
Minickiello, Dario and			
Elizabeth	L&B 13 Russell Street		7,920
Minickiello, Faust and			5,440
Dario	L&B 45 Main Street		32,800
Minickiello, Est. of	T 0 D F4 D 11 C1	10.000	
Marie F.	L&B 51 Russell St. Lot, Ashland Rd.	13,890 400	14,290
Minnon, Howard F.	Lot, Ashland Rd.	400	14,200
& Lois	L&B 6-8 School Street		12,590
Mitchell, Heirs of			
Leonard	175A Brown Land		880
Mitchell, Neal D. & Viola	L&B 13 Thurlow Street		11,240
Monroe, Beryl C.	L&B Quincy Rd.		1,050
Monroe, Raymond	Trailer Quincy Rd.		2,200
Moody, Grace P. Moore, William T. &	L&B Highland Street		10,150
Moore, William T. &	T 0 D D 11 - 1 A		10.000
Jane Ellen Moore, William T.	L&B Buckland Ave. Stock in Trade		18,690 7,000
Morrill, Alice C.	L&B 18 Wentworth St.		8,420
Morrill, Inc., Warner	Land-Burtt Lot		380
Morris, Thomas L.			
& Dorothy	L&B 32 Merrill Street	40.000	11,330
Morrison, Ivanetta	L&B 78 Highland Street Stock in Trade	13,390 1,500	14,890
Morrison, Nyleen	6 2/3 A, 1/3 Interest	1,000	14,000
1,710012	Rogers Int. Land		70
Morse, Charles H.	L&B 50 Merrill St.		2,990
Morse, Charles H. and			,
Marion	L&B 52 Merrill Street		10,660
Morse, Charles H. and			
Marion	L&B 40 Russell Street	10,800	177.040
**	L&B Cummings Hill Road	6,440	17,240
Morse, Horace and Norma	L&B 212 No. Main St.		5,400
Morse, Tommy &	Lod 212 No. Main St.		0,400
Phyllis	L&B 12 Cummings St.		10,520
Morton, Eugene D. &	2002 12 0000000000000000000000000000000		10,020
Patricia	L&B 36 Pleasant St.		8,230
			-,

NAME	DESCRIPTION AND VALUE REAL AND PERSONAL PROP		TOTAL
Moses, Harold A. &	T.O.D. 4.4 G		10.010
Sara Moses, Morton & Ella	L&B 14 Cummings St. L&B 201-203 No. Main Lot 197 No. Main Street	110	10,640 2,430
Moses, Roland G.	Lot 193-195 No. Main St.	160	270
and Janet	L&B 11 Cummings St.		10,720
Moulton, Clifton R. and Annie Mudgett, Keith A. and	L&B Cummings Hill Rd.		7,310
Wayne Munro, Henry G. and	L&B 20 So. Main St.		10,010
Dorothy Murgatory, Bernard B.	L&B 79 Highland St.		32,150
and Mabel	L&B 24-26 Merrill St.		12,270
Murphy, Walter L. & Joan E.	L&B 10 Randolph St. Lot Batchelder St.	15,500 770	16,270
Muzzey, Maurice H. and Elva	L&B 1 Foster Street		10,720
Muzzey, Wesley and Patricia	L&B Foster Street		12,550
Nelson, Carl A. Nelson, Carl E. and	L&B 42 Langdon Street		5,190
Beulah Newberry Plymouth	L&B Maple Street		11,390
Corp. Newberry Plymouth	Main St.—Rollins Block		46,790
Corp. J. J. Newberry Co.	Store—Main Street Stock in Trade		270,200 227,000
New England Tel. & Tel. Co.	L&B High & Langdon St.		73,220
N. H. Electric Cooper-	L&B 2 Post Office Sq.	62,230	10,220
ative, Inc.	Electric Property	16,750 900	
	Stock in Trade Wood and Lumber	1,895	81,775
Nielsen, Niels F. Jr. & Louise	L&B Fairgrounds Rd.	12,450	
	Trailer	300	12,750
Nims, Raymond C.	152A L&B Fairgrounds Rd. 20A Land Chiasson Rd.	$14,070 \\ 200$	14,270
Nims, Raymond	19 · Cows	2,850	
Malan Danstha D	6 Other Cattle	600	3,450
Nolan, Dorothy B.	Lot Bristol Road 38A L Blake Pasture	380 190	570

NAME	DESCRIPTION AND VALUE REAL AND PERSONAL PROP		TOTAL
Norco Corp.	197A L Fairgrounds Rd. 27A L Fairgrounds Rd.	4,370 1,080	5,450
Noseworthy, Greta Noseworthy, John and	L&B 25 Merrill Street	1,000	10,420
Ruth Noyes, E. L. & Co., Inc.	L, Cor. Merrill and Langdon Streets 437A Land Cummings		870
Noyes, William E.	Hill Road L&B Crescent Street		4,370 8,650
Noyes, Wm. H. & Anyce	L&B Parker St. Lot Parker Street	23,340 500	23,840
Noyes, Wm. H. and Anyce	L&B Loon Lake	000	2,810
Nutting, Lawrence H. and Mary E. Moody Nutting, L. H.	80A Hussey Land 10A Flyn Lot		800 100
O'Leary, Dennis	L&B Loon Lake 1 Boat	5,250 50	5,300
Oliver, Raymond Olmstead, Shirley H. Orr, Rosamund S.	L&B Loon Lake L&B 46 Highland St. 52A L&B Texas Hill Rd.		4,320 19,740 10,330
Orzano, John	Machine Shop & Machinery Stock in Trade	21,480 5,500	
O'Shea, Mary C. O'Sullivan, James T.	4A L&B Rte. 3A & 25W L&B 23 Langdon Street Trailer R. F. D. No. 2	15,120	42,100 8,500 250
Palmer, Ida & Harold H. Paquette, A. J. and	L&B 36 So. Main Street		9,560
Charlotte Paquette, Maurice G. and Sylvia	L&B 1 Merrill Street  2A L&B S/S Parker St.	10,550	20,930
Parris, Brian and	Road Machinery	10,992	21,542
Marjorie Parrott, Richard H. and Beulah	L&B Crescent Street  L&B 13 Langdon Street		9,150 9,450
Patterson, Robert and Marilyn	L&B E/S Rte. 3A		6,330
Pease, Bessie F. Pease, Bessie F.	Block—Corner Main & Highland Sts. L&B 3 Russell St.	23,590	75,870
	8A Fox-Richardson Land Langdon Ave.	2,020	25,610
Pease, Eva	L&B 36 High Street		9,610

NAME	DESCRIPTION AND VALUE		TOTAL
Pease, Stella	L&B 24 Warren Street		13,830
Pease, Stella	L&B 14 Thurlow Street		13,350
Peaslee, Pearl G.	L&B 25 Langdon St.		7,090
Pell, Cecilia A.	L&B 83 Highland St.		11,570
Pemi Enterprises, Inc. Pemigewasset Broad-	L&B 20 Highland St.		24,650
casters, Inc.	L&B High Street	8,480	
	L&B Fairgrounds Rd.	3,510	11,990
Pemigewasset National	T. D f. D l.		700
Bark Pemigewasset National	L Rear of Bank		500
Bank & Plymouth			
Guar. Savings Bank	Bank 1-3 Highland St.		156,120
Pem. Nat. & Ply. Guar.	9		•
Savings Bank	L. Highland St.,		
Pease, Bessie	Corner Main Street	00.000	1,000
Perry, Inc., Norman	L&B Railroad Square Stock in Trade	30,620 60,000	90,620
Person, Helen F.	L&B Randolph St.	00,000	9,310
Philbrick, Edgar H. &	Zez Zendorph Su		0,010
Lillian	L&B 1 Broadway		11,080
Philbrick, Wilbur S.	L&B Reservoir Rd.		6,230
Phillips, Robert R.	1 Boat		100
Phippard, George and	TOD Manla Charat		15 650
Eileen Pickering, Ellsworth and	L&B Maple Street		15,650
Elvira	L&B Ward Hill, Old Rd.		4,290
Pierce, Lawson D.	L&B 17 Cummings St.		12,000
Pike, Alma	L. Parker Street	300	
<b>D T</b>	Trailer	1,030	1,330
Pike, John A.	3/4A L&B Parker Street		2,730
Pinching, Gladys D. Pinemere Properties, Inc.	L&B 50 Pleasant Street L&B 9-11 Russell Street		4,990 20,000
Pinker, John J. Jr.	L&B 5-11 Russell Street		20,000
& Virginia	L&B 21 Broadway		10,320
Pittsley, Alva & Velma	L&B No. Main Street	4,350	,
	Lot. No. Main St.	230	4,580
Placentino, Guiseppe	35A Land Texas Rd.		350
Plume, Bernard	L&B Loon Lake Road 3A L&B Reservoir Road		6,470 3,860
Plummer, Lillian Plymouth's Corner	on hoservoir moad		5,000
Atlantic Station	Stock in Trade		4,800
Plymouth Furniture Co.	Stock in Trade		47,400
Plymouth Grange 239	L&B Rear So. Main St.		8,800

NAME	DESCRIPTION AND VALUE		TOTAL
Plymouth Lingerie, Inc.	Stock in Trade	20,000	
	Machinery	2,000	22,000
Plymouth Masonic Assn.	L&B 42 So. Main St.		12,310
Plymouth Thrift Shop	Stock in Trade	0.000	500
Plymouth Tire Co.	L&B Smith Bridge Road Stock in Trade	8,690 25,000	33,690
Poelman, Marjorie W.	1A L&B S/S Cummings Hill Road		6,150
Poley, Pearl	L&B Loon Lake		3,150
Pollard, Luther J.	L&B 2 Garland Street		10,580
Pothier, Robert and			
Celine	106½A L&B Bell Road		4,520
Potter, Edward S. Jr. & Mildred Potter	L&B 6 Garland Street		8,750
Potter, Sarah	L&B Rt. 3A South		5,960
Powell, Robert E.	L&B 19 Thurlow Street		7,320
Powers, Oscar	L&B 4 Wentworth St.		9,810
Pratt, Louise	L&B 37 Pleasant St.		6,330
Prescott Lumber Co.	Stock in Trade		11,150
Prescott Lumber Co.	L&B Tenney Mt.		19,760
Proulx, Charles J. and	I OD F Count Store t		11 040
Esther	L&B 5 Court Street		11,840
Proulx, Harold Prunean, Arthur L.	Stock in Trade		6,000
and Mary	75A L&B Mountain Rd.		2,750
Public Service of N. H.	Electric Property		67,500
Pugh, Robert C. &	L&B 7 Webster Street		16 220
Marion Purvis, John L. & Doris			16,330 16,960
Putnam, Frances W.	L&B 131 Highland St.		21,650
Putnam, William C. &	4 A T ( D D)	04.000	
Pauline	4A L&B Rte. 3A West Stock in Trade	24,390 8,000	32,390
Pryofax Gas Corp.	Stock in Trade	8,000	390
Racette, Normand R.			
& Priscilla	L&B 5 Bayley Ave.		10,930
Radcliff, Bert	30A Ciri Lot Pike Hill		150
Ramsay, Sherburn C.			100
Jr. & Sally	L&B 65 Pleasant St.		10,380
Ramsay, Sherburn C., Sr. and Maude	L&B 11 Hawthorne St.		7,710
Si. and madde	Led II Hawthorne St.		1,110

	_		Z 0
NAME	DESCRIPTION AND VALUE	OF	TOTAL
	REAL AND PERSONAL PRO	PERTY	TOTAL
			>
Rand, Olive, Robert,			
Watson and Eleanor			
Dolloff	Lot Highland & Emerson	1,550	110 760
Dand A M Co	Block 67-69 Main St.	109,210	110,760
Rand, A. M. Co.	Block—Main St. Stock in Trade	54,670 60,000	114,670
Rand, A. M. Co.	Land Route 3	2,510	114,010
Italiu, A. M. Oo.	L& Storage Shed, Rt. 3	5,230	
	L. Rear of Main St.	1,610	9,350
Rand, A. M. Co.	Land rear of Armory		350
Rand, Blanche E.	L&B 32 High Street		18,770
Rand, Martha A.	L&B Pleasant St. Ext.		18,600
Rand, Olive	L&B 33 So. Main St.		10,670
Rand, Robert H. and			,
Juliet	L&B Tamarack Drive		18,380
Rand, Robert and Watson	2 A Pobio I of Tomoroals		
vv atson	3A Robie Lot, Tamarack Drive		3,310
Rand, Watson A.	L&B 52 Highland St.	16,790	0,010
·	Shed-Highland St.	100	16,890
Randlett, Warren &			4 220
Gladys	Stock in Trade		1,550
Ray, Florence M. Ray, George T. Jr.	L&B 75 Highland St.		8,830
& Doris	L&B 182 No. Main Street		16,360
Ray, Malcolm and Jean	L&B D. W. Highway		13,730
Ray, Robert E. and			
Janice	3A L&B Rt. 3A South		4,350
Raymond, Chester & Mabel	L&B Rte. 3A South	4,450	
Wabei	100A Lot Tenney Mt.	1,000	
	Lot W/S Route 3A	500	5,950
Raymond, Heirs Frank	34A Rte. 3A South		850
Raymond, Kenneth	6A Land, River Road		60
Real Vest, Inc.	15A Land 3A South	00 450	300
The Record Print, Inc.	Machinery Stock in Trade	20,450	24,450
Recos, Gabriel and	Stock in Trade	4,000	24,400
Virginia	7.5A L&B Fairgrounds Rd.		7,950
Reed, Clarence J.	L&B 51 Langdon St.		11,870
Reed, Roger and	T OD T		
Charlotte	L&B Loon Lake		3,820
Reilly, Julia	L&T Fairgrounds Rd. 6A Land Texas Rd.		5,200
R. H. R. Assoc., Inc.	on Land Texas Itu.		550

NAME	DESCRIPTION AND VALUE REAL AND PERSONAL PRO		TOTAL
Richelson, Irwin and Evelyn	L&B 8 Randolph St. Lots 14 & 15 on	18,390	
Richelson, Julius and Florence	Randolph Street  L&B 14 Rogers Street	1,470	19,860 20,550
Richelson, Louis Richelson Dept. Store	L&B 3 Wentworth Street L&B 149 Main Street Stock in Trade	31,430 36,250	9,610 67,680
Ritchie, Donald J. and Virginia	L&B Loon Lake L&B Loon Lake	2,460 1,070	3,530
Riverside Land, Inc. Riverside Lands, Inc.	80A L&B Great Horse Pasture & Hazeltine Islan 62.5A Land Fairgrounds		3,980
Roach, John M. and	Road 51A N/S Rte. 3A & 25	3,130 5,100	8,230
Margaret Roberts, Edmund L. and Rose	L&B Yeaton Road		2,590 8,870
Roberts, Edmund L. Roberts, Jennie Robertson, Douglas L.	Lot Yeaton Road 4A L&B Rt. 3A, South		100 3,140
and Phyllis Robertson, Paul & Sylvia Robie, Kenneth Robinson, Evelyn Robinson, Evelyn Rollock, Richard A.	L&B rear Weeks St. L&B Buckland Ave. 46A L&B Smith Bridge Rd. L&B 4 Pleasant St. Bldg. W/S Rte. 3		13,100 15,760 12,860 19,740 3,230
and Ethel Romprey, Alexas P.	L&B 9 Crawford Street		7,890
and Justine G. Ross, Eugene W. and Constance	L&B 8 Crawford St.		7,610 8,700
Roy, Thomas W. and Carol  Russell, Doris Sheltry Ryan, Bruce G. and	L&B Fairgrounds Rd. Road Machinery Land D. W. Highway	10,830 800	11,630 500
Roberta Ryea, Harold Ryea, Lawrence A. and	L&B 3 Bayley Ave. Boat		15,450 175
Beverly Ryea, Lawrence H.	2A L&B S/S Parker St. 3A L&B River Road		12,120 4,190

NAME	DESCRIPTION AND VALUE REAL AND PERSONAL PR		TOTAL
Saliba, Moses	L& Block 73 Main St. L & Block 77 Main St. Stock in Trade	29,730 28,680 46,300	104,710
Saliba, Moses and		20,000	29,820
Mary Samaha, Harleen and	L&B Highland Street		29,020
Ardele	L&B 2 Maple Street Stock in Trade 1 Boat	11,060 700 175	11,935
Samaha, Harry G. and Edna Samaha, Harry G. and	L&B 55 Main Street		16,940
Irene Samaha, Irene Samaha Store, Louis	L&B 16 Highland Street Stock in Trade L&B 137 No. Main St.	23,770	18,080 5,000
Samaha, Madeline	Stock in Trade L&B 40 So. Main Street	12,500 12,150	36,270
~	100A Wood Lot	7,000 1,000	20,150
Sanborn, John C. and Nance	L&B 20 Warren St.		8,210
Sanborn, John C. and Nance	Lot off Warren Street		500
Sanel Realty Co., Inc.	L&B 135 No. Main St. Stock in Trade	45,450 33,725	79,175
Sanford, Roy J. and Etta Sargent, Heirs of	5A Hawkins Land		250
Benjamin Sargent, Della D. &	L&B 36 Emerson St.		12,100
Wm. R. Jones Sargent, Frances Sargent, Frances Sargent, Kenneth Sargent, Romilla Sargent, Leslie B. Jr. Sargent, Ruth F. Sawyer, Leonard S.	L&B 202 No. Main St. L&B 6 Pleasant St. L&B 75 Langdon St. Trailer Fairgrounds Rd. L&B D. W. Highway Bldg. D. W. Highway 5A L&B 24 Winter St.		6,450 8,670 5,720 2,800 9,880 330 8,780
& Caroline Schofield, Ray F.	L&B 13 Cummings St. L&B Loon Lake 10A Back Land Loon	5,450	10,890
G 11 D 11 1	Lake	500	5,950
Scott, David A. and Barba <b>ra</b>	L&B 6 Winter Street		9,250

NAME	DESCRIPTION AND VALUE REAL AND PERSONAL PROP		VALUATION
Scott, Robert K. and			
Virginia D.	L&B 37 Winter Street		5,200
Scott, Virginia D. Sears, Madison W.	L&B 33 Winter Street		9,960
& Natalie	L&B 26 Winter Street	7,820	
	7½ A Lot—Reservoir Road	75	9.005
Seguin, Henry	Road Machinery 14A L&B Reservoir Rd.	1,100	8,995 930
Shanker, Benjamin H.	14A L&B Reservoir Rd.		930
& Gwendolyn	L&B 7 Rogers Street		20,710
Shaw, Est. of Arthur Sherburn, Harold G. Jr.	L&B D. W. Highway		17,660
and Ruth	L&B 135 Highland St.		8,210
Sherburn, Harold G. Sr. & Lavinia	24A L&B Rt. 25 North		9,470
Sherman, Dean F. and			0,110
Meredith	L&B 7 Bayley Ave.		10,100
Sherman, Leon E. and Myra	L&B 28 High Street		10,880
Sherman, Myra	L&B 30 High St.		13,390
Silver, Gertrude Simoneau, Est. of	L&B 5-7 Summer St.		14,670
Albert	L&B 7 Bridge Street		11,970
Simpson, Edna P.	L&B 3 Crawford Street	10 100	8,020
Sippell, Edith	L&B D. W. Highway Stock in Trade	10,190 2,140	12,330
Sirrine, George E.	L&B R3A South	_,	7,080
Slate, Robert J. and Jocelyn	20A Land Loon Lake	200	
and bocciyii	Land, Loon Lake	460	
Cl T	L&B Loon Lake	5,970	6,630
Sleeper, Louis	L&B Texas Hill Road 2A L&B Texas Hill Road	2,960 2,070	5,030
Sleeper, Louis	Stock in Trade	6,700	
Sleeper, Wendell	L&B South Main St. 10A L&B Texas Hill Rd.	5,890	12,590 $2,170$
Smart, John &			2,110
Barbara Walter	L&B 14 Winter Street		7,230
Smialek, Walter and Jennie	L&B 42 Russell Street		8,690
Smialek, Walter &			-,
Jennie	L&B 14 Cooper Street Trailer Avery St.	9,290 3,630	12,920
Smith, Denzil	Trailer Crescent St.	0,000	4,180

NAME	DESCRIPTION AND VALUE REAL AND PERSONAL PROP		TOTAL
Smith, Florence	L&B 3 Pearl Street		12,330
Smith, Gertrude	L&B 58 Langdon St.		9,570
Smith, Manson	15A L&B Rt. 3A South 90A Davis Lot,	630	1 500
a	Rt. 3A South	900	1,530
Smith, Martha	Trailer Texas Hill Rd.		3,200
Smith Co., Ralph, Inc.	Trailers for storage		1 100
Smith, Richard	Crescent St. Ext. 55A L&B Reservoir Rd.		1,180 10,360
Smith, Richard	Various Wood Lots & Camp		2,650
Smith, Richard	Ward Hill Sub-Division		5,200
Smith, Stephen W. and			
Dorothy	L&B 115 Highland St.	25,430	00.000
Smith, Walter P. and	5A Lots Highland St.	3,500	28,930
Marylon	L&B 5 Garland St.		14,120
Smith, Wendell A.	½A L&B Texas Road		5,920
Smith, Winnie	L&B 72 Highland St.		8,310
Socony Mobile Oil Co.,	C. M.:. Ct Ctation	10 500	
Inc.	So. Main St. Station Pumps & Tanks	18,500 3,685	22,185
Socony Mobile Oil Co.,	Tumps & Tames	0,000	22,100
Inc.	No. Main Station		20,440
Sorrell, David W. and			
Bessie	120A L&B Fairgrounds		1 5 270
Sorrell, David and	Road		15,370
Bessie	Land Bldg. Rt. 3		2,200
Spaulding, Dayton M.			·
& Conchita M.	L&B 7 Randolph St.		19,290
Spaulding, Philip D. Spaulding, Philip D.	L&B 4 Armory Road L&B 30 Russell St.		17,180
Speed, Dorris and	Lord 30 Russell St.		10,530
Dianne S.	129A L&B Rt. 3A &		
	25 West		16,550
Speed, Fred H., Inc.	Coal Sheds—RR Square	3,260	
	Bldge. Rear 107 Main Stock in Trade	11,340 15,000	
	Gas Pumps & Tanks	3,415	33,015
Spencer, Arnold W. &		-,	, , , , ,
Evelyn	5A Land Rte. 25		150
Spencer, James C. and	I &P Fairmounda Pand		9 000
Ilene Sprague Electric Co.	L&B Fairgrounds Road L&B Route 25		8,000 238,560
			,,-

NAME	DESCRIPTION AND VALUE OF REAL AND PERSONAL PROPERTY	TOTAL
Sprague Electric Co.	Stock in Trade	175,000
St. Albans Grain Co.	Poultry	4,737
Staples, Beatrice	3A L&B Quincy Road	9,200
St. Clair, Edward J. St. Cyr, Clauvis E.	L&Trailer Loon Lake Rd.	2,120
and Shirley	L&B 219 No. Main St.	2,040
Stearns, Gertrude E.	L&B 6 Rogers St.	10,210
Stearns, Joseph & Marilyn	L&B 1 Keeble St.	6,240
Steele, George H.	L&B 66 Highland St.	12,190
Steinman, Leo	L&B 38 Highland St.	15,540
Steinman, Leo, Samuel and Ruth Lurie Steinman, Leo, Betty	L&B 5 Weeks St.	13,620
Cowan and Ruth Lurie Steinman, Leo, Betty	Warehouse-Weeks St.	4,460
Cowan and Ruth Lurie	L&B 151 Main St.	37,440
Stetson, Daniel W. and Margaret Stevens, Caroline R.	L&Trailer Smith St. 195A L&B Rte. 25	4,680 18,250
Stevens, Roland E. and Edith	L&B Chiasson Road	5,010
Stevenson, Joseph H. and Elsie Stewart, Alec W. and	L& B 60 Highland St.	18,690
Ellen V. Stewart, Alvin Jr.	L&B Route 3 L&B Loon Lake	8,730 3,620
Stifel, John J. and Irene	540A Huckins Land	3,020
Stiles, John F. and	Plymouth Mt. Pasture	2,700
Maud Stimson, Wm. H.	7A L&B Fairgrounds Rd . 55A Land So. West Plymouth	5,730 550
Stone, Philip and Marguerite	L&B Loon Lake	2,110
Stormont, Donald R. and Edna Strain Pager M and	L&B 18 Emerson St.	15,050
Strain, Roger M. and Mary	Land—So. Main St.	1,680
Straw, David E. and Patricia A.	L&B 26 Highland Ave.	15,100

NAME	DESCRIPTION AND VALUE REAL AND PERSONAL PRO		TOTAL
Stuhlmann, Eleanor M.	1/ A T 0 D ml 1 G		2 222
and Janet Conway Sturtevant, Lois	½A L&B Thurlow St.  Thompson Lot		6,620 200
Suburban Propane Utility Gas Co.	Stock in Trade		1,500
Sullivan, Nora	30A L&B Loon Lake Rd.		3,610
Sullivan, Walter P. and Helene G.	L&B 37 Merrill St.		6,570
Sun Oil Co.	L&B 176 No. Main St. Pumps and Tanks	21,490 985	22,475
Sunshine Laundries,	L&B 23 So. Main Street		8,420
Sunshine Laundries,			,
Inc. Sunshine Laundries,	L&B 25 Main St.		21,860
Inc. Suratteau, Andre L.	L&B 21 So. Main St.		17,700
& Anne M. Suratteau, Andre	L&B Rte. 3A South L&B Rte. 3A South		9,800 17,660
Sutherland, Robert E. and Lucy	L&B Cor. Rte. 3		11,000
	Fairgrounds Road		13,000
Sutherland, Samuel A. Sweeney, Thomas C.	90A L&B Fairgrounds Rd.		10,770
and Eda M. Sylvester, Mark and	L&B 190 No. Main St.		9,450
Katherine Symonds, Kenneth G.	L&B Broadway		11,050
and Jane Tapply, Philip and	L&B 28 Langdon St.		15,460
Ellen	L&B Stage Coach Road		23,110
Tapply, Philip and Ellen	L&B 34 Russell St.		13,160
Tapply, Philip and Ellen S.	L&B 19 Russell St.		19,790
Tatara, Walter T. and Madeline	L&B 6 Maple St.		15,000
Taylor, Beatrice C.	L Cor. Thurlow & Texas Hill Rd.		1,440
Taylor, Guy Jr. and Lucille	L&B 3 Maple Street		15,540
Taylor, Lyman	Stock in Trade		1,100
Teacher's Clam and Dairy Bar	L&B D. W. Highway	, n	14,960

NAME	DESCRIPTION AND VALUE REAL AND PERSONAL PROP		TOTAL
Tear, Carolyn	L&B 2 Gould Terrace		8,610
Tefft, Est. of Harold	L&B Fairgrounds Rd.	1,100 400	1 500
Telfer, Ina	Cabins D. W. Highway 72A L&B W/S Rt. 3	400	1,500 15,200
Telfer, Perley	8A Land off E/S Rt. 3		160
Temple, Frederick A.	40A L Thurlow Street		400
Tenney Mt. Corp.	Bldgs. & Chairlift off Rt. 3A South		138,880
Tenney Mt. Corp.	Road Machinery		9,050
Thibeault, Armand J.			44400
and Janet	L&B 5 Maple St.		14,120
Thomas, Bruce S. and Constance Thompson, Dora	L&B 26 Langdon St. L&B D. W. Highway		16,030 10,060
Thompson, John O. and			
Arberta	2A L&B E/S Rt. 3 5A Part Burleigh Land	3,940 250	
	50A Land, Dick Brown	200	
/DI	Road	500	4,690
Thompson, Rachel Thompson, Robert L.	L&B 82 Langdon St. 19A Land off Quincy Rd.		11,580 310
Thompson, Terrance	Trailer & Bldg. Avery St.		2,600
Thompson, Vesta B.	1A L&B Quincy Road		2,800
Thorne, David D. and Marcia	L&B 36 Emerson St.		8,210
Tide-Water Oil Co.	Pumps and Tanks		1,785
Tillotson, Dwight and			
Lola Titus, Clifford B. and	L&B Smith Bridge Rd.		9,250
Geraldine	L&B Highland St.		32,540
C. B. Titus, Inc.	Stock in Trade		15,000
Tivey, Richard and Catherine	L&B 3 Edmunds Ct.		12,690
Tobey, David P. and	Deb o Damands Ot.		12,000
Janice	L&B 6& 8 Tobey Rd.		27,580
Tobey, Fred C. and Grace	L&B 50 Tobey Rd.		14,710
Tobey, George H. and	Las of root, real		
Gloria Tohey Grace M	L&B 60 Langdon St.	1 200	13,100
Tobey, Grace M.	15A Land Tobey Road Land, Cor. Tobey &	1,290	
70	Weeks St.	740	2,030
Tompkins, Victor	10A Land Fairgrounds Rd.		940

NAME	DESCRIPTION AND VALUE OF REAL AND PERSONAL PROPERTY		TOTAL
Tompkins, Victor	65A L&B Cor. Rt. 3 & Fairgrounds Road Stock in Trade	218,460 1,000	219,460
Tompkins, Victor	1A L&B Fairgrounds Rd.		10,960
Topham, Arnold L. and Dorothea Topham	L&B 15 Broadway Stock in Trade	9,890 4,000	13,890
Topham, Richard L. & Patricia	L&B 26 High St.	,	12,340
Townsend, Barbara Trinity Church Yard	Land, Loon Lake		1,000
Assoc.	L&B 17 Warren St.		2,490
Trojano, Harold D. and Marjorie Trow, Henry G.	L&B E/S Rt. 3A 125 AL&B Quincy Rd.	10,120	9,530
	12 Cows Other Cattle	1,800 100	12,020
Tuck, Raymond and Dolores	L&B Loon Lake	200	1,740
Turmelle, Leon and Lois	L&B Fairgrounds Road		9,480
Turmelle, Lester E. and Lucille	L&B 99 Main—Block		66,770
Turmelle, Wilfred and Elsie	L&B 2 So. Main St.		13,150
Turner, Paul A. and Beatrice W. Tuttle, William A.	L&B 4 Russell St.		15,380
and Margaret Union Grange Fair	L&B 77 Langdon St.		9,410
Assoc.	30A L&B Fairgrounds Road	25,000	
	Land	1,510	26,510
United Shoe Machinery Corp.	Factory Stock in Trade	53,000 22,700	75,700
United Shoe Machine Corp.	6 Foster	4,660	
	8 Foster 10 Foster	4,510 4,660	
	12 Foster 14 Foster	4,560 4,510	22,900
Valliere, Lawrence A. and Helen	L & B Green St.		6,550

NAME	DESCRIPTION AND VALUE REAL AND PERSONAL PRO		TOTAL
Valliere, Roy J. and			
Rachel	100A L&B Rt. 3A So.	150	11,590
Valliere, Roy J.	Turnpike Lot Melvin Land	150 100	
	50A Land Bell Rd.	500	750
Van Hagen, Charles S. and Madeline	L&B D. W. Highway		10.250
Village Shop	Stock in Trade		10,350 28,550
Virtue, Frank E. and			20,000
Dorothy	Trailer, Crescent St. Extension		4,720
Vittum, Henry E.	13.10CHS10H		4,120
and Ethel	L&B 5 Keeble St.		14,750
Volpe, Angelo	L&B Fox St. Lots Fox St.	$15,860 \\ 2,000$	17,860
Volpe, Angelo	L&B 16 Langdon Street	2,000	6,800
	L&B 47 So. Main St.		16,690
Volpe, Angelo care Norman Glidden	L&B 81 Langdon St.		6,840
Wade, Est. of Norman			·
F. Wakefield, Robert G.	L&B Rt. 3A & 25 West L&B Stage Coach Rd.		8,420 18,500
Walker, Erwin L. and			10,000
Ina	L&B 63 Pleasant St. 1 Boat	$10,\!540$ $250$	10,790
Walker, Mary A.	L&B 131 Highland St.	200	5,470
Wallace, Ernest	L&B Highland St. (Old Road)		250
Wallace, Harold G.	L&B 3A & 25 West		5,750
Warren, Heirs of	I (D 90 D 11 Ct		·
Beatrice	L&B 38 Russell St.		13,030
Washburn, Claude W.			2.100
and Madeline Washburn, Sherman P.	2A L&B Fairgrounds Rd.		6,180
and Laurie	9A L&B Rte. 3A South		5,400
Watts, John C. and Marion	14A L&B D. W. Highway		43,910
Wayne, Anthony B.	zaz zaz zi iii iiigiiiaj		20,020
Sr., Joan & Anthony Wayne, Jr.	1A Land Texas Rd.		200
Webb, William M.	1 Boat		25
Weeden, John S. and Betty	L&B Texas Hill Road		4,600
Detay	LCD TEXAS IIII RUAU		4,000

NAME	** DESCRIPTION AND VALUE REAL AND PERSONAL PRO	15	TOTAL
Walsh Hanny E and	t ex		
Welch, Harry E. and Amelia	L&B 23 Highland Ave.	13,070	
11110114	Land Fairgrounds Rd.	1,570	14,640
Welch, Raymond E. Jr.	3	,	•
and Leota	34 L&B Smith Bridge Rd.	9,060	
	L&B Smith Bridge Rd.	1,540	44 000
	1 Boat	1,000	11,600
Wells, H. E.	L&B 11 Wentworth St.		7,760
Wherland, Doris M.	Land, Maple St. Ext.		520
Wherland, Robert E. and Joan	L&B 3 High Street		14,050
White Mt. Power Co.	L Fairgrounds Rd.	1,750	14,000
wante hit. I ower co.	L. Rte. 25	500	2,250
White Mt. Power Co.	L&B Green St.	11,040	
	Electric Property	244,532	
11/1 · / 101 · / 1	Stock in Trade	4,951	260,523
White, Philander Whitehead, Elmer and	Bldg. Rte. 3A, South		100
LeRoy and Alma			
Sleeper	1A L&B Texas Hill Rd.		4,370
Whitehead, Madeline			
and Elmer	1A L&B Texas Hill Rd.		1,030
Whitehouse, Ethel Whitehouse, Stewart	L&B Fairgrounds Road L&B Cummings Hill Rd.		8,700 440
Whitesell, Donald B.	L&D Cummings IIII Itu.		440
and Hazel	L&B 116 Highland St.		27,690
Whittall II, Matthew J.	Stock in Trade	2,000	
*******	1 Boat	300	2,300
Whittemore, Carl W.	L&B 45 Pleasant St.		9,080
Whittemore, Raymond L.	174A L&B Jct. Rtes.		
2.	3A and 25		13,550
Whitwell, Wm. L. and			
Barbara Ann	50A L&B Texas Hill Rd.		7,220
Wiggett, Roger I. and	L&B Texas Hill Rd.		4,270
Georgia Wiles, Loys A. and	Lab Texas IIII Iu.		4,210
Alice	L&B 20 High St.		12,860
Wilkie, Floyd W. and			40.000
Irene	L&B 16 Emerson St.		10,890
Wilkie, Glea B. and Nina	L&B 15 Cummings St.		10,190
Wilkins, Heirs of			
Harold	L&B 4 Hawthorne St.		11,690

NAME	DESCRIPTION AND VALUE		TOTAL
Wilkins, Heirs of Harold E. Wilkinson, William I. & Geraldine	L&B 111 Main St.		40,790
Wilkinson Williams, Glenn Williams, Glenn and	L&B 47 Pleasant St. Stock in Trade		13,940 250
Enid Williams, Tracy and	L&B 23 Pleasant St.		12,170
Dorothy Williamson, Marion Willoughby, Heirs of	5A Land, Texas Hill Rd. L&B 6 Langdon Park Rd.		7,800
Grace Winnebluffs, Inc. Winnebluffs, Inc. Winnebluffs, Inc.	L&B 74 Highland St. L&B 140 No. Main St. L&B Highland St. 150A Land, Reservoir		11,010 18,500 3,240 1,500
Wiseman, Douglas C. & Bonnie Witham, Minnie F. Witherow, Vivian B. Wixon, Eldwin A. and	L&B Batchelder St. L&B Smith Bridge Rd. L&B 20 Highland Ave.		19,480 6,920 15,470
Rowena P. Wood, John A. and	L&B 52 Langdon St.		10,470
Marion Wood, John R. and	100A L&B New Hebron Road 1 Cow	13,620 150	13,770
Virginia M.	L&B Smith St. L&B Smith St. 1 Boat	8,350 3,440 25 750	12,565
Woodbury, Edward F. & Geraldine G.	Lots Smith Street  1A L&B E/S Rte. 3	190	6,390
Woodrow, Lyndon and Myra	L&B 66 Langdon St.	14,670	16,960
Woodward, Robert U.	L&B Rogers St. L&B 20 Winter St. Part Whitney Lot	2,290 8340 200	8,540
Worthen, Bertha	175A L&B Fairgrounds Road		11,480
Yeaton, Dean Yeaton Oil Co.	66A Land—So. Plymouth Road Machinery Stock in Trade	660 336 1,500	996
	Bulk Tanks Pumps and Tanks	800 615	2,915

NAME	DESCRIPTION AND VALUE REAL AND PERSONAL PROP		TOTAL
Yeaton Oil Co.	3A Land Route 3A South		150
Yeaton, Doris	L&B Yeaton Rd.— Stony Place	12,560	
	Land—Yeaton Rd.	400	12,960
Yeaton, Doris	346A L&B Yeaton Road	23,920	
Yeaton, Doris	40A Cayres L—Texas Hill	400	
	14A Clark Land—Rte. 3A 80A Blake Lot	210	
	W/S Rt. 3A	800	
	70A Draper Land-Hebron	700	2,110
Yeaton, Doris	½ int. Knight Field		510
Yeaton, Heirs of E. C. Yeaton, Phillip E.	20A Rogers Land 1½ A L&B Yeaton Rd.	17.050	1,000
reaton, Finnip E.	18A Land Yeaton Rd.	$17,050 \\ 360$	17,410
R. S. Yeaton Inc.	20A Blodgett Land	300	11,110
	50A Ormand Ld. Rte. 25	500	
	5 Kendrick L off 3A	50	4.000
Young, Earl and Gladys	L&B Yeaton Road L&B 9 Hawthorne Street	3,410	4,260 9,000
Young, E. Ashton and	Eas o Haw mother purect		3,000
Nellie	L&B 9-11 So. Main St.		21,620
Young, Emmons A.	T O D O MI 11 CI		0.080
and Nellie Young, E. Ashton and	L&B 2 Wentworth St.		9,070
Nellie	L&B 98 Highland Street		9,980
Young, Fred and			-,
Muriel	7A L&B D. W. Highway	25,830	
Vounce Inc. Fred and	1 Boat L&B 18 Russell Street	600	26,430
Young, Inc., Fred and Muriel	L&B 16 Russell Street		9,290
Youngman, Mary	L&B 11 Broadway		13,360
Zampieri, Angelo R. &			
Beverly	L&B 5 Webster Street		11,870
Ziane, Louis Campos and Joseph M.	Land—Loon Lake		380
Zoulias, Geo. C. and	name name		900
Irene	L&B 22 Emerson St.		3,670
Zoulias, Geo. C. & Irene	L&B 10 Crawford St.		8,040
Zoulias, Geo. and Irene Zoulias, Geo. and Irene	L&B 40 Langdon St. L&B Highland St.		9,220 9,660
Zoulias, Geo. and Irene	Trailer—Cummings Street		680
Zoulias, Geo. and Irene	Trailer, Cummings Street		1,130
	L&B 24 Emerson Street		15,210

## VETERANS EXEMPTIONS - 1967

Ahern, Henry Alessandrini, Bernardino Avery, Arthur M. Ayer, Robert H. Bagley, Norton Bailey, Merle Baker, Lillian Barrett, William Bartlett, George Bartlett, Kenneth Bean, Ray C. Beaulieu, Albert Berg, Daniel Blair, Richard Blair, Evelyn Blake, Lester Bontemps, Benjamin Bowie, M. Wayne Bownes, W. Malcolm Boyce, Henry Boyd, Robert Britton, Carl Bruce, Richard Buckland, Lee Carlin, Andrew Chapman, John Chivell, Joseph Churchill, George Clapper, Ernest Clark, Roger Clifford, Arnold Clifford, Earl Sr. Cochran, Elmore Cochran, Patricia Coleman, Chalice Covill, Theodore Crane, Henry Currier, Preston Davis, Abraham Deachman, Harriet Deming, Lawrence
Downing, Edward
Downing, Lewis
Driscoll, William
Durand, Otto Durgin, Charles Eastman, Clifton

Elliott, Donald Elliott, Malcolm Evans, Donald Ewens, Eric Fellows, Francis Fogg, Daniel Foley, John Forbes, Bertram Fosie, Herbert Freeman, Harold Gilbert, Robert Gilman, Alice Glover, Elmer Goulart, Thomas Graves, Theodore Gray, Lewis Green, Reginald Hadley, Stanley Hale, Robert Hall, D. Sheldon Hall, Ethel Hammond, Everett G. Hartman, Van Haskell, Robert Hastie, Glen Henderson, George Hillier, Clifford Hillier, Helen Hogan, James Holt, Woodbury Howes, Forrest E. Hussey, Harold Hutchins, Harry Kelly, Vernon Knight, Wayne Lacourse, George LaFontaine, Frederick LaPoint, John LaPoint, Rene Largent, John Learned, Hazel Lenentine, Halston Lenentine, Jean Locklin, Malcolm Logan, Frank Logan, Fred Long, Joseph

MacKenzie, Malcolm MacLeod, Wendell MacPherson, Keith McWilliams, Norman Madore, Percy Marrer, Kenneth Marriott, Robert Martel, Alice Mayhew, James Merrill, Joan Morse, Horace Morse, Tommy Moses, Roland Moulton, Clifton Muzzey, Maurice Muzzey, Wesley Parrott, Richard Person, Helen Philbrick, Edgar Philbrick, Wilbur Pike, Alma Pinker, John Pittsley, Alva Plume, Bernard Poelman, Marjorie Potter, Edward Powers, Oscar Pugh, Robert Ramsay, Sherburn Ray, Florence Recos, Gabriel Reed, Clarence Roberts, Edmund Romprey, Alexas Roy, Thomas

Ryan, Bruce Samaha, Harleen Sargent, Leslie Sargent, Ruth Sawyer, Leonard Sherburn, Harold Jr. Sherburn, Harold Sr. Smith, Wendell Sorrell, David Spaulding, Dayton St Clair, Edward St Cyr, Clauvis Stearns, Joseph Stetson, Daniel Stevens, Roland Stormont, Donald Straw, David Sweeney, Thomas Tatara, Walter Tillotson, Dwight Tobey, George Van Hagen, Charles Vittum, Henry Walker, Erwin Washburn, Sherman Welch, Raymond Whitesell, Donald Wiggett, Roger Wilkie, Floyd Wilkinson, William Williams, Glenn Wood, John A. Wood, John R. Zampieri, Angelo

## CATTLE EXEMPTIONS

Barney, Joel Coffin, Scott Huckins, Stanley Hussey, Harold Martin, R. Preston Nims, Raymond Trow, Henry Wood, John A.

POULTRY EXEMPTION St. Albans Grain Co.



